

040087810112

WYOMING EXECUTIVE DEPARTMENT CHEYENNE

1001

RECEIVED

SEP 1 3 1982 >

U. S. NUCLEAR REGULATORY

COMMISSION NMSS

Mail Section

40-8781

119111

DOCKETED

SEP 1 NMSS

USNAC

ED HERSCHLER GOVERNOR

August 26, 1982

Mr. Ross A. Scarano, Chief Uranium Recovery Licensing Branch U.S. Nuclear Regulatory Commission Washington, D.C. 20555

Dear Mr. Scarano:

The draft environmental statement related to the operation of the Tetor Uranium Project in Converse County, Wyoming (Docket No. 40-8781) has been circulated for state agency review. Copies of agency comments are enclosed for your consideration and use.

The environmental analysis supports the issuance of a combined Source and Byproduct Material License. subject to specific licensing conditions and conformity with other local, state and federal standards and regulations. Several of the necessary state permits have already been issued. However, since Teton has opted not to commence "mining" at this time, these permits may require extension or re-approval by the time the operation begins. The applicant should keep the pertinent state agencies abreast of the actual development and operation plans, to avoid unnecessary delay in starting up the project.

Thank you for the opportunity to review and comment on this document. Please keep me informed of the progress in this effort.


Elever

EH:pcl Enclosures

FEE LATIN

20696 Comment 11

OFFICIAL DOCKET COPY 8210260095 820826 PDR ADOCK 04008781 PDR



ED HERSCHLER GOVERNOR

Alle

Department of Environmental Quality

Water Quality Division

1111 EAST LINCOLNWAY

CHEYENNE, WYOMING 82002

TELEPHONE 307 777-7781

MEMORANDUM

Robert E. Sundin, Director, DEQ TO:

THROUGH: William L. Garland, Administrator, WQD

A.J. Mancini, Groundwater Supervisor, WQDGBM FROM:

July 15, 1982 DATE:

SUBJECT: Comments on Draft ES Related to the Operation of the Teton Project, NUREG-0925 (NRC Docket No. 40-8781

Comments are not provided because the DEQ has already permitted the ISL operation, and WQD has permitted pond construction.

Even though DEQ permits have been issued, Teton has opted not to commence "mining" at this time. When and if Teton does want to begin the ISL operation, Teton will have to receive prior DEQ approval.

OFFICIAL DOCKET COPY Original Not Ree'd

>



OF WYOMING

State Engineer's Office

BARRETT BUILDING

CHEYENNE, WYOMING 82002

All

ED HERSCHLER

GOVERNOR

MEMORANDUM

August 4, 1982

State Planning Coordinator TO:

FROM: Richard G. Stockdale, Ground Water Geologist, State Engineer's Office


SUBJECT: Review of Draft Environmental Statement for Teton Project, Teton Exploration Drilling, Inc. (State Identifier No. 82-134)

A review of the subject Environmental Statement has revealed the following:

(1) It appears that appropriate permits have been obtained through the State Engineer's Office for the Water facilities. It was noted, however, that some permits expire at the end of 1933. Extensions of time may be needed if the project is not completed by the expiration date of the permits.

(2) The report indicates that approximately 645 ac-ft of water will be utilized during the life of the project. The report is unclear, however, as to whether additional water would be needed for aquifer restoration in addition to the 645 ac-ft.

(3) It should be noted that the necessity for protecting existing water rights, or the compensation and/or the providing of an alternate water supply if there is injury, must be considered.



ED HERSCHLER GOVERNOR

Game and Fish Department

CHEYENNE, WYOMING 82002

DIRECTOR

July 23, 1982

EIS 801/L3 USNRC Teton Project Docket No. 40-8781 Converse County

Mr. Dick Hartman State Planning Coordinator 2320 Capitol Avenue Cheyenne, Wyoming 82002

Dear Dick:

In our letter of June 18, 1981 relating to the scoping of this project we recommended that two issues be addressed prior to approval of the proposed project.

- 1. Impacts on North Platte River.
- 2. Relationship between the proposed monitoring plan and plans to correct any potential problems or impacts to fism and wildlife.

Though these issues were addressed, fish and wildlife concerns were only covered in a perfunctory manner.

P. 4-27, 4-28 stated that if a pond fails and the contents reach the North Platte River, the impacts on water quality would "probably" not be serious. It further states that only TDS would likely exceed the Wyoming DEQ criteria for wildlife and livestock (5,000 mg/L). Since more definite impacts on water quality are not known (it is dependent on soil conditions and weather), maybe there should be some mention of the impacts on the fish and wildlife of the river if the worst possible water quality alterations were to occur.

P. 4-45. The draft states that if a spill reached Little Sand Creek, the applicant would be required to clean up the contaminated materials and dispose of them in the evaporation reservoir or in an off-site licensed disposal facility.

OFFICIAL DOCKET COPY

Original Not Recid

0400 8781 011 E

Mr. Dick Hartman July 22, 1982 Page 2, EIS 801/L3

This would evidently involve considerable ground and soil disturbance to Little Sand Creek itself and to its drainage basin. The occurrence of a runoff event could cause considerable increase in erosion of the drainage basin and a subsequent increased sediment load to the North Platte River. The possible impact this could have to the fisheries of the North Platte River should be addressed. To cover the possibility of such an event, plans are needed for immediate revegetation and stabilization of the watershed.

P. 4-10. The applicant is committed to sampling Little Sand Creek quarterly, or when surface water is flowing, at three locations: (1) Upstream from the permit area, (2) within the permit area upstream of the windmill, and (3) downstream from the windmill at the stock pend. Since the waters of Little Sand Creek would eventually flow to the North Platte River, there should be some mitigating measure in the event it is found that the creek is being contaminated by the operation. The present draft contains no cleanup plan or corrective measure, but only a plan for sampling of the creek.

Comments are offered to help make the final EI more complete and accurate in considering the wildlife resources. Please contact us if we may be of further help.

Sincerely,

W. DONALD DEXTER, DIRECTOR, WYOMING GAME AND FISH DEPARTMENT

WDD: HBM:mlr

cc: Game Division cc: Fish Division

Original Not Recid

040087810112



THE STATE

COMMISSION OFFICERS OF WYOMING

JUL 2 1 1932

ED HERSCHLER GOVERNOR

Wyoming Recreation Commission

1920 THOMES

CHEYENNE, WYOMING 82002

JAN L. WILSON Director 777-7695

July 16, 1982

Mr. Dick Hartman State Planning Coordinator 2320 Capitol Avenue Cheyenne, Wyoming 82002

Dear Mr. Hartman:

The Draft ES related to the Operation of the Teton Project was received in this office on July 13, 1982. Thank you for giving us the opportunity to review the report.

Enclosed is a memorandum from our staff archeologist who reviewed the materials. He indicates that provision must be made for cultural resources. Therefore, the Wyoming State Historic Preservation Officer (SHPO) recommends cultural clearance for the purposes of applicable state and federal laws only if the archeologist's recommendations are followed. In the event that his recommendations are not followed, clearance will be void.

If you have any questions concerning these recommendations please contact the appropriate member of our staff.

Sincerely,

21/aligunge

Mark Junge, Deputy State Historic Preservation Officer

FOR:

Jan L. Wilson, Director and State Historic Preservation Officer

MGJ:klm Encls.

OFFICIAL DODUCT COPY Original Not Rec'd

20696

E. LAWSON SCHWOPE PRESIDENT 900 Foyer Avenue Chevenne 82001 RICK KILMER VICE PRESIDENT P.O. Box 51 Lunk 82225 MRS. ROBERT FRISBY TREASURER 2007 Newton Ave Cody 82414 MEMBERS CHARLES H. JOHNSON 821 Alder Rewlins 82301 FLOYD BARTLING P.O. Box 172 Douglas 82633 LARRY BIRLEFF 929 E. Apache Cheyenne 82001 JACK D. OSMOND P.O. Box 216 Thayne 83127 ALBERT PILCH

P.O. Box AF Evaluation 82930

1017 Victoria Sheridan 82801

AUG 1 1 1982

3110187810112

DEPUTY DIRECTOR AND STAFF GEOLOGIEY GARY B. GLASS STAFF GEOLOGISTS JAMES C. CASE RODNEY H. DE BRUIN W. DAN HAUSEL ALAN J. VER PLOEG TECHNICAL EDITOR DAVID A. COPELAND



THE GEOLOGICAL SURVEY OF WYOMING

UNIVERSITY OF WYOMING BOX 3008, UNIVERSITY STATION LARAMIE, WYOMING 82071

Serving Ryoming Since 1933

(307) 742-2054 (307) 766-2286

TELEPHONES:

SURVEY ADVISORY BOARD

D. L. BLACKSTONE, JR., LARAMIE A. THOMAS GRAHAM, JR., GREEN RIVER EDMUND L. (ROY) HEISEY, CASPER ROBERT S. HOUSTON, LARAMIE BAYARD D. REA, CASPER

20696

August 9, 1982

Dick Hartman State Planning Coordinator Wyoming State Clearinghouse 2320 Capitol Avenue Cheyenne, Wyoming 82002

Dear Mr. Hartman:

Ray Harris, Staff Minerals Geologist, has reviewed the draft E.I.S. for the Operation of the Teton Project--Teton Exploration Drilling, Inc. (State I.D. No. 82-134) and his comments are attached.

If you need further information on any of the comments, please let me know.

Sincerely,

James C. Case

James C. Case Staff Environmental Geologist

JCC/nb Encl.

OFFICIAL DOCKET COPY

Original Not Rec'd Seclogy-Interpreting the past to provide for the future



WYOMING RECREATION COMMISSION

STATE HISTORIC PRESERVATION OFFICE

REVIEW AND COMPLIANCE

040081810112

Interdisciplinary Staff Comments

Archeology • History • Historical Architecture • Recreation Planning

Mark Junge, Chief

OFFICIAL DODUCT COFY Original NotRec'd

TO

Richard Bryant, Archeological Compliance Officer RB

FROM:


July 16, 1982 (district #7)

RE:

Draft ES related to the Operation of the Teton Projects (NW of Douglas) A-95/82-134

The Draft EA incorporates the concerns of the Wyoming SHPO and makes provision for protection of the cultural resources in the project area. If the stipulations for cultural resource site protection are fulfilled, we have no objections to the project and recommend cultural resource clearance.

20696



Ed Herschler, Governer Leno Menghini, Superintendent end Chiel Engineer

Wyoming State Highway Department

P. O. BOX 1708

CHEYENNE, WYOMING 82002-9019

July 16, 1982

EIS Comments Teton Project State ID 82-134

Mr. Dick Hartman State Planning Coordinator Wyoming State Clearinghouse 2320 Capitol Avenue Cheyenne, WY 82002

Dear Mr. Hartman:

We have reviewed the Draft EIS for the Teton project and offer the following comments.

- There should be little or not impact on traffic operation of State Highways in the area.
- 2. There is not sufficient information to determine if there are likely to be other impacts. More information is needed to determine whether there is likely to be subsidence along or near the road; or whether leaks, spills or other drainage could affect the highway roadside. A good site location map would, perhaps, answer most of these questions.

Very truly yours,

William P. King, P. E. Environmental Services Engineer

WPK/mg

DOCKET CUPY

Not Reed