Risk Assessment: Impact of Climate Change on Coastal Protection

Major Risk 👘 Moderate Risk 👘 Minor Risk

Gradual Sea level rise Sea level rise Increased precipitation Higher average temperature Minimal impact Extreme Events Storm surge Heavy downpour Heat wave Minimal impact Minimal impact		
Increased precipitation Higher average temperature Minimal impact Extreme Events Storm surge Heavy downpour Heat wave Minimal impact	Gradual	
precipitation Minimal impact Higher average temperature Minimal impact Extreme Events Minimal impact Storm surge Risk likely would increase as sea levels rise Heavy downpour Minimal impact Heat wave Minimal impact	Sea level rise	Could cause daily or weekly tidal flooding in low-lying neighborhoods
temperature Minimal impact Extreme Events Impact Storm surge Risk likely would increase as sea levels rise Heavy downpour Minimal impact Heat wave Minimal impact		Minimal impact
Storm surge Risk likely would increase as sea levels rise Heavy downpour Minimal impact Heat wave Minimal impact		Minimal impact
Heavy downpour Minimal impact Heat wave Minimal impact	Extreme Events	
Heat wave Minimal impact	Storm surge	Risk likely would increase as sea levels rise
	Heavy downpour	Minimal impact
Uich winde	Heat wave	Minimal impact
nign winds Minimal impact	High winds	Minimal impact

As for wetlands, their ability to reduce damage depended on their specific characteristics. Tidal wetlands on their own have little ability to stop the volume of water seen during Sandy. However, those that had been constructed with elevated edges proved capable of retaining some floodwaters in places such as Alley Creek, in Queens. In these cases, the elevated edges kept floodwaters from infiltrating neighborhoods and critical infrastructure while the wetlands attenuated waves, actually reducing the velocity and destructive force of incoming waves, a role that wetlands are well-suited to serve.

D

D

D

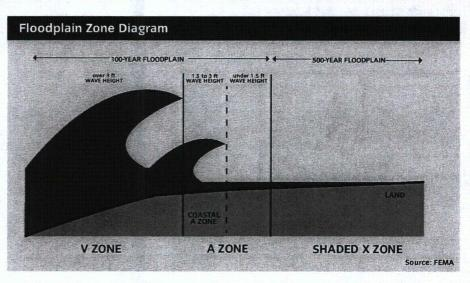
 \square

0

Finally, in some places, bulkheads also were able to break waves and reduce the destructive energy of the storm surge. Although the storm surge did sweep over bulkheads in many areas, those in Lower Manhattan, and along the Belt Parkway near Bay Ridge, helped to disperse wave energy and act as a "shock absorber" for adjacent areas.

What Could Happen in the Future

Going forward, New York City's coastline and waterfront infrastructure face significant climate risks, chief among them risks associated with storm surge and wave action. The New York City Panel on Climate Change (NPCC) proj-

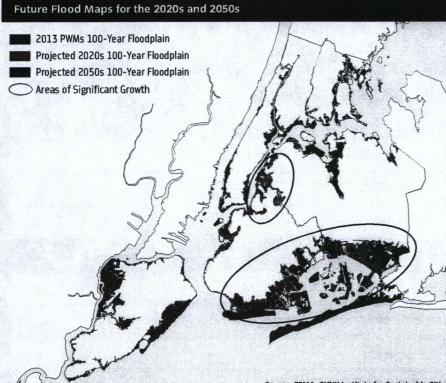


ects that the frequency of the most intense storms by the 2050s will increase (see Chapter 2, *Climate Analysis*). Storms packing even the same or lesser power than Sandy, though, will pose greater risk to the area as sea levels raise the base level of water around the five boroughs. All of this is expected to result in inundation, destructive waves, and erosion of the coastline on a more regular basis. At the same time, as sea levels rise, this in and of itself could pose threats to low-lying areas of the city, even in the absence of storm conditions. (*See chart:* Risk Assessment: Impact of Climate Change on Coastal Protection)

Major Risks

The greatest risk to coastal areas in New York City is storm surge.

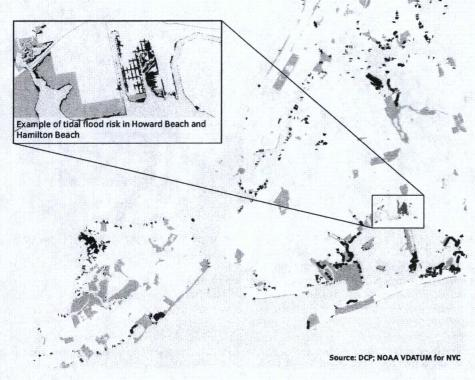
To understand why and to what extent, it is first helpful to understand the Federal Emergency Management Agency's (FEMA) Flood Insurance Rate Maps (FIRMs). The FIRMs, which have not significantly changed for New York City since



ource: FEMA; CUNY Institute for Sustainable Cities

Sea Level Rise Analysis

High Tide with 2020 Sea Level Rise Projections (High-End) High Tide with 2050 Sea Level Rise Projections (High-End) – At Risk Shorelines



1983, represent the Federal government's assessment of coastal flood risk. They serve multiple purposes, including helping to determine premiums under the National Flood Insurance Program (NFIP) and triggering certain flood insurance requirements on Federally backed mortgages (See Chapter 5, *Insurance*). These maps divide coastal areas into several zones of vulnerability: C

C

C

C

C

C

C

- A Zones: the 100-year floodplain—an area that has a 1 percent or greater chance of flooding in any given year;
- V Zones: the portion of the 100-year floodplain subject to high-velocity wave action (defined as a 3 foot or greater breaking wave);
- **Coastal A Zones**: the portion of the 100-year floodplain subject to breaking waves between 1.5 and 3 feet; and
- Shaded X Zones: the 500-year floodplain an area that has a 0.2 percent or greater chance of flooding in any given year. (See graphic: Floodplain Zone Diagram)

The 1983 FIRMs indicate a 100-year floodplain in New York City of 33 square miles, or 11 percent of the city's land area. Prior to Sandy, FEMA had already begun the process of updating the 1983 FIRMs with new maps, intended to reflect current flood risks more accurately. In June 2013, new maps, known as Preliminary Work Maps (PWMs), were released by FEMA and reflect an expansion of the city's 100-year floodplain by 15 square miles, or 45 percent, over the 1983 FIRMs. The new floodplain consists of larger portions of all five boroughs, with significant expansion in Brooklyn and Queens. The new 100-year floodplain on the PWMs now includes 67,700 structures (an increase of 91 percent over the number of structures in the 100-year floodplain in the 1983 FIRMs). It is expected that the 100-year floodplain will continue to expand due to sea level rise at a steady pace over the course of the next decade and beyond, eventually reaching 72 square miles, or 24 percent of the city's land area, by the 2050s, with corresponding increases in wave zones. These future floodplains are illustrated on future flood maps that the City has created in collaboration with the NPCC for this report. (See map: Future Flood Maps for the 2020s and 2050s)

The V Zones on the PWMs include only slightly more buildings than the V Zones on the 1983 FIRMs. However, these zones are expected to grow further as sea level rise expands the floodplains in areas citywide, potentially including areas such as those south of and within Great Kills Harbor in Staten Island. Since stronger waves are projected to exert more destructive forces on the city's existing coastal edges, the wave action, in addition to being spread over a wider area, is also likely to cause greater damage and erosion.

The foregoing risks of flooding and wave action can be found in many parts of the five boroughs, but are most acute in certain coastal areas of New York City, as indicated in a comprehensive analysis of the coastline that the City undertook as part of the planning for this report. These especially vulnerable areas include exposed neighborhoods of the Rockaway Peninsula, the Coney Island peninsula, and the East Shore of Staten Island, which share a common geologic heritage and therefore a common flood profile. A similar profile is found in several Upper Bay neighborhoods, including Red Hook, East Harlem, Lower Manhattan, the Lower East Side, and the communities adjacent to Newtown Creek and the Gowanus Canal. Flooding is expected to pose a significant risk in these areas through the 2050s as sea levels rise. (See sidebar: Analysis of Coastal Vulnerabilities and Resiliency Measures)

Other Risks

Sea level rise in and of itself—even without the impact of coastal storms—is a growing risk that already affects certain low-lying neighborhoods. These include Broad Channel in Queens and other areas where homes and other structures in some cases are lower in elevation than corresponding roadway infrastructure, exacerbating flooding. These areas today experience flooding at the highest range of the regular tidal cycle. As sea levels continue to rise, these neighborhoods will flood more frequently, while other low-lying neighborhoods that do not flood regularly with the tides will start to do so. (See map: Sea Level Rise Analysis; see chart: Potential Sea Level Rise Impacts)

In fact, current projections indicate that, by the 2050s, approximately 43 miles of coastline— 8 percent of the city's total excluding beaches and wetlands—could be at risk of daily or weekly tidal inundation during non-storm conditions. The risk of regular tidal flooding will be most pronounced in neighborhoods around Jamaica Bay in southeastern Queens, particularly Howard Beach and Broad Channel, and on portions of the Rockaway Peninsula, which has the lowest-lying topography in the city. It also will impact neighborhoods along the East River in Brooklyn and Queens. In addition to this regular flooding, sea level rise could also:

- damage buildings by weakening structural elements (particularly in wood-frame structures) and interfering with critical building systems (such as electrical panels, boilers, and hot water heaters);
- increase erosion on the city's beaches, reducing the level of protection provided by beach nourishment programs;
- damage coastal roads, eroding their base layers, leading to sinkholes, potholes, and other roadway failures;

Potential Sea Level Rise Impacts Waterfront At Risk of Tidal Flooding (miles) (miles) 86.7 6.2 7% 113.3 11.5 10% 1.3 44.8 3% 21.4 14% 155.1

120.1

520

Source: DCP

2%

8%

 impair stormwater systems and raise groundwater levels, increasing flooding during heavy downpours;

Total

- increase groundwater salinity, threatening native plant species and leading to a loss of vegetation in wetlands and on dunes, which, in turn, could impair the flood protection offered by these features; and
- exacerbate the effects of storms, particularly higher frequency events such as Nor'easters.

Although a less-significant risk to coastal areas than storm surge and sea level rise, heavy downpours and high winds also could minimally impact these areas in the future by eroding certain coastal protection elements, such as dunes or beaches.

Coastal Protection Strategies

As Sandy illustrated, the forces of nature can be significant, sometimes overwhelming even welldesigned coastal defenses. That said, the future of the city lies along its coastline—something that has always been true, but is especially true given the nearly 535 million built square feet lying within the city's 100-year floodplain on the PWMs and the million more residents that will move to the already densely settled five boroughs in the coming decades. Given this reality, the City's plan for coastal protection focuses not on retreat—a strategy that may make sense in only very limited circumstances, but is neither possible nor desirable on a larger scale—and instead focuses on the following strategies:

Increase coastal edge elevations

Sea level rise threatens to inundate some neighborhoods with daily or weekly tidal flooding by the 2050s. To address this risk, the City will increase the height of vulnerable coastal edges with bulkheads, beach nourishment and other measures over time. This adaptive strategy allows for ongoing monitoring of sea level rise and investment as and where needs arise.

Minimize upland wave zones

2.6

43

Storm waves, which are projected to increase in size and strength over time, threaten to cause neighborhood damage, erosion, and the loss of beach sand in vulnerable areas. To address this risk, the City will work to provide significant attenuation of waves-that is, to knock down waves, or diminish their velocityboth off and onshore, before they reach neighborhoods. This approach will reduce potential damage to structures, reduce erosive forces on the shoreline, and protect infrastructure. Moreover, this approach should also influence the delineation of high-risk V and Coastal A Zones on FEMA's future FIRMs, especially if measures are built where possible, to the 100-year flood elevation with an additional allowance for future sea level rise. This, in turn, potentially could reduce the costs of flood insurance and mitigation within protected areas (See Chapter 5).

Protect against storm surge

To address the risk of storm flooding, the City will work to keep water from storm surge out of vulnerable neighborhoods and away from critical infrastructure. To do this, the City will use flood protection structures, such as floodwalls, levees, and local storm surge barriers built, where possible, to the 100-year flood elevation with an additional allowance for future sea level rise. Generally, the City will seek measures that minimize damage if overtopped.

Improve coastal design and governance

To ensure the successful implementation of the strategies outlined above, the City will make improvements to the design and governance of coastal areas. Specifically, the City will study how natural areas and open space can be used to protect adjacent neighborhoods and maintain neighborhood quality of life, and will work to manage its own waterfront assets more effectively, while also developing partnerships to improve permitting and study innovative coastal protections.

0

 \bigcirc

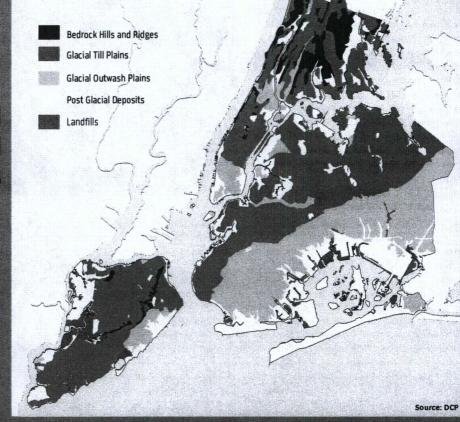
D

D

D

Geologic Landforms of New York City

Coastal Geomorphology




Analysis of Coastal Vulnerabilities and Resiliency Measures

The City's proposals for coastal protection measures are based on a multi-faceted analysis. This analysis considered factors ranging from the nature and likelihood of coastal hazards (such as destructive waves or flooding), to the possible impact of these hazards on the built environment and critical infrastructure, to the likely effectiveness of certain protective measures. The City also considered whether an area included high concentrations of particularly vulnerable populations, such as the elderly or those with disabilities, that would be at greater risk during a storm event.

Another important consideration was the underlying geomorphology of the regions examined, as well as the coastal features already in place. This analysis drew upon the work contained in the Department of City Planning's groundbreaking *Urban Waterfront Adaptive Strategies* (UWAS) study. The UWAS study, which was funded by a US Department of Housing and Urban Development Sustainable Communities Regional Planning grant and will be released shortly after this report, explores how the coastline was shaped by glacial processes, more recent coastline modifications, and other relevant coastal forces.

Among the elements of the UWAS study that proved most useful in the creation of this report were three discrete but related UWAS work streams. The first of these work streams involved extensive review of existing soil data, which allowed the UWAS study to map the underlying geology of the city's coast. Based on this survey, the UWAS study was able to demonstrate that certain low lying land formations—such as Jamaica Bay and its surrounding neighborhoods, the East Shore of Staten Island, Lower Manhattan, East Harlem, and the areas adjacent to Newtown Creek—largely consist of outwash plains and post-glacial deposits, which makes them vulnerable to continued flooding and erosion. By contrast, the UWAS





Geomorphology Type	Geology	Elevation	Fetch	Rein- forced	Soils
Oceanfront Beaches	Glacial outwash plains	Low	High	No	Soft
Coastal Marshes	Glacial outwash plains	Low	Low	No	Soft
Hardened Sheltered Bay Plains	Glacial outwash plains	Low	Low	Yes	Soft
Hardened Oceanfront Plains	Glacial outwash plains	Low	High	Yes	Soft
Hardened Sheltered Bay Slopes	Glacial till plains & hills	Medium	Low	Yes	Mix of soft & dense
Rocky Sheltered Bay Slopes	Glacial till plains & hills	Medium	Low	No	Mix of soft & dense
Unreinforced Slopes	Glacial till plains & hills	Medium	High	No	Mix of soft & dense
Sheltered, Rocky Bluffs	Sheltered bedrock controlled hills & ridges	High	Low	No	Mix of soft & dense
Sheltered, Hardened Bluffs	Sheltered bedrock controlled hills & ridges	High	Low	Yes	Mix of soft & dense

D

D

0

Source: DCP

study also demonstrated that other areas consisting of harder soils and rock at steeper slopes are much less susceptible to flood hazards. Not surprisingly, during Sandy, the inundation area closely matched the lowest-lying areas with the softest soils. (See map: Geologic Landforms of New York City)

Additionally, the UWAS study evaluated the distance over which waves could develop due to the affects of wind ("fetch") to evaluate each area's susceptibility to wind driven wave action.

A second important work stream of the UWAS study involved an examination of the entirety of the city's shoreline using aerial photography and other data sources to determine whether sections were reinforced with coastal structures—such as revetments, bulkheads, or piers—or were in a more natural state, with either rocky, sandy, or marshy edges. This work was particularly relevant to this report, given that areas that are not reinforced or vegetated tend to be more vulnerable to erosion (except in ocean facing areas prone to wave action, where structures may actually increase erosion and interrupt natural sediment transport processes). This, together with the aforementioned study of the city's underlying geology, allowed the UWAS study to create a unique and useful map dividing the city's coastline into nine discrete geomorphology types. (See map: Coastal Geomorphology)

The third important work stream of the UWAS study involved an evaluation of the coastal esiliency measures suitable for the different ypes of areas observed. This work involved lividing the various types of defenses into everal relevant reaches, or categories, including "upland," "coastline," and "in-water." t then assessed the applicability of these ategories of defenses to various physical conditions, looking at factors such as the consistency of various defenses with adjacent and use; cost (both upfront and long term); potential barriers to implementation, risk reduction and other cultural, social, or economic benfits, and potential unintended consequences uch as environmental impacts. (See chartypical Coastal Resiliency Measures)

hus, the work of the UWAS study provided in analytically rigorous and replicable approach or matching applicable coastal resiliency neasures to vulnerable areas of the city, hereby informing the development and doption of the goals, strategies, and initiatives in this report.

Harborwide Storm Surge Barriers

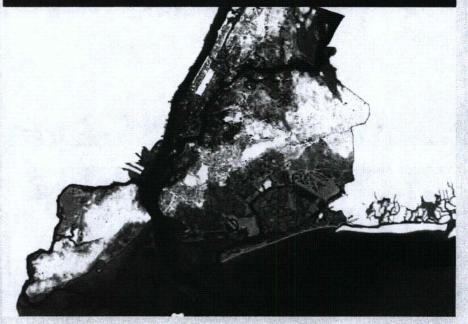
A variety of observers have raised the idea of harborwide storm surge barriers in response to the threat of coastal storms faced by New York City. One proposal that has been put forth, for example, calls for a three-part design, consisting of closure gates at the Narrows, the Arthur Kill, and the upper reaches of the East River. A second proposal would require two barriers, one at the upper reaches of the East River and one connecting Sandy Hook, NJ with the Rockaway Peninsula. In each case, the closure gates would be navigable channel openings, allowing ship traffic and water to flow through under ordinary circumstances. During storm events, however, the gates would be closed, in theory, blocking surge waters. To make either of these proposals work, a series of levees extending out from the closure gates would need to be constructed to ensure that displaced water is not simply pushed into low-lying areas adjacent to the closure gates. (See map: Alternative 1: Three Barriers; See map: Alternative 2: Two Barriers)

For some observers, the idea of constructing a single piece of engineering offers the appeal of seeming simplicity, as compared to a suite of a more targeted, localized protections. However, the construction of such harborwide storm surge barriers actually presents many complications:

- First, such a system of barriers would be extraordinarily expensive—perhaps costing \$20 to \$25 billion to build, with substantial operating and maintenance costs substantially more than the City's proposed Phase 1 coastal protection initiatives and substantially more than any source of funding currently identified.
- Second, harborwide barriers would require a design, approval, and construction process that could, based on past experience with major in-water engineering projects in the New York City area and elsewhere around the globe, take two to three decades to complete.
- Third, the possible hydrodynamic and environmental impacts (on fish migration, siltation, river flow, and water quality) of harborwide barriers are likely to be substantial, are not yet known, and would require extensive study, potentially derailing or requiring substantial redesign of the project. These impacts also could be the subject of lawsuits—which have, in New York's relatively recent past, led to the cancellation of major in-water projects.
- Fourth, as mentioned above, to make a project such as this work, there likely would need to be massive levees (20 feet or more



Alternative 2: Two Barriers



above grade) along adjacent coastal areas, including on the Rockaway Peninsula and possibly Coney Island and Staten Island, depending on which barrier option is chosen. These levees would have dramatic impacts on the character of the beaches and adjacent neighborhoods that may prove to be highly disruptive.

- Fifth, any barriers would create an "insiders/ outsiders" dynamic, with only those behind the barriers receiving maximum protection, leaving densely developed communities along the South and North Shores of Long Island and the Jersey Shore outside the protected zone.
- Sixth, a harborwide barrier project may also cause additional flooding in areas outside the barriers (especially in tighter waterways, such as the Upper East River), thus making those communities more vulnerable than they would be without such barriers.

C

C

C

C

C

C

 Seventh, and finally, since the barriers would be open most of the time (to allow navigation), it would represent a major public investment that would end up doing nothing to address the growing problem of rising sea levels.



D

0

D

D

D

Comprehensive Coastal Protection Plan

In theory, one way to achieve the City's goals for its coastline may be the construction of massive protective infrastructure, such as harborwide storm surge barriers at the entrances to New York Harbor. As attractive as the concept of a single "silver bullet" solution may be, though, a closer examination of this strategy strongly suggests that relying on such a solution would pose significant risks to the city that far outweigh its theoretical benefits. (See sidebar: Harborwide Storm Surge Barriers)

Given this, the City believes that the right approach to coastal protection is an integrated system of discrete coastal projects, that together would constitute the elements of a multilayered approach also involving resiliency measures for buildings and protections for critical infrastructure. The advantage of this approach is three-fold. First, it diversifies the city's exposure to given technologies, reducing the chance of devastating failure, as occurred in New Orleans during Katrina, when the city's main defensive system, its levees, failed, leaving many parts of the city completely unprotected. Second, the City's proposed approach also has the advantage of being scalable to available resources, rather than requiring all resources to be secured before anything moves forward. Finally, certain elements of the City's plan can begin almost immediately, making New Yorkers safer today, rather than waiting years or perhaps even decades for a solution that may never be completed.

Therefore, to achieve its ambitious goals, the City is proposing a broad range of coastal protection measures. This breadth reflects the fact that different coastal areas in the city face different risks and therefore require protection that is specifically tailored to their needs.

Some of the proposed measures mimic existing coastal features that performed well during Sandy. Others have been proven to be successful elsewhere. Where possible, the City has derived inspiration from the historic natural features that once protected the coastline throughout the city. Elsewhere, both traditional and newly developed technologies have been considered.

Coastal protection measures first will be designed to match the risks facing a given area. For example, in areas where land is very lowlying and exposed to daily fluctuations in tide levels, the City will seek to increase edge elevations with bulkheads, revetments, and beach nourishment. Where wave action is expected, wave attenuation measures—such as dunes, offshore breakwaters, wetlands or oyster reefs, and groins—likely will be more suitable. Where stretches of very low-lying land are highly vulnerable to storm surge, protection measures including higher floodwalls, levees, and local storm surge barriers—are proposed to increase coastline elevations and prevent inundation.

Measures also will consider the geomorphology and land use of neighborhoods. For oceanfacing beaches, beach nourishment and dune construction are viewed as most appropriate. because these areas already feature natural sand movement, sandy soils, and supporting topography. For locations along the Upper Bay with existing built edges (and space constraints), proposed measures include floodwalls and levees. Along the protected coves of the Upper East River and within Jamaica Bay, strengthened or new wetlands and other measures that break waves are likely to be effective. Finally, in areas where small inlets and other passages have served or could serve as "backdoors" for flooding of large inland areas, measures that address these passages, such as local storm surge barriers, are proposed.

In evaluating each risk-reduction measure, and groupings of measures, the City employed sophisticated storm surge modeling to explore the performance of coastal protection measures. The City used these digital hydrodynamic models to test the effectiveness of each measure in reducing wave heights and storm surge levels in Sandy-like storms, as well as in scenarios of future 100-year and 500-year storms assuming the sea level rise projections from NPCC. This analysis informed the location and configuration of each measure, including heights of proposed floodwalls and dunes.

After modeling the effectiveness of different coastal protection options, the next step in the City's analysis was an evaluation of the costeffectiveness of the approach. Both upfront construction costs and long-term maintenance costs were estimated to calculate total lifecycle expenses. Benefits were then quantified based on each measure's ability to reduce risk, decrease damage, and increase resiliency, based on commonly accepted insurance industry models and predictions. When evaluated at specific locations, cost-benefit ratios were developed and used for comparison with other measures.

Finally, the City also evaluated measures in light of other important public considerations. These included waterfront access, navigation impacts, recreational benefits, environmental impact, contribution to ecosystem restoration, social and environmental justice, and impact on neighborhood character and quality of life for residents and businesses.

Full-Build Recommendations

The following measures will, at full build, form the city's comprehensive coastal protection system. Though, some of these measures can begin immediately, many will require partnerships with other governmental entities, including, perhaps most importantly, the USACE.

To ensure that this plan can be implemented as quickly as possible, the City is therefore calling on the USACE to place the measures that make up the City's proposed plan at the core of any subsequent evaluation or study of flood risk within the five boroughs of New York City that the USACE (or other agencies) undertake. For example, the USACE will complete a North Atlantic Coast Comprehensive Study, or NACCS, which is intended to address the flood risks of vulnerable coastal populations in areas affected by Sandy. The NACCS will guide future Federal investment in flood protection for the entire Northeast region of the United States. It is imperative that the NACCS build upon the work of this report to generate Federally funded projects and to ensure that projects are constructed in New York City on an expedited timeframe.

The City's recommended coastal protection measures are described below, grouped by strategy. (See map: Comprehensive Coastal Protection Plan | Full-Build Recommendations)

Strategy: Increase coastal edge elevations

Beach Nourishment

Beaches are an important recreational and economic resource for the city. They are also a critical part of the City's coastal defense network. Regular wave action and the natural sediment transport process (the ongoing movement of sand following the dominant wave direction) continue to erode beaches over time, however. Storms only accelerate this process. A regular program of beach nourishment—that is, adding large quantities of sand to widen and elevate beaches on a regular cycle, as well as after significant storm events—



Comprehensive Coastal Protection Plan | Full-Build Recommendations

Phase 1 Initiatives

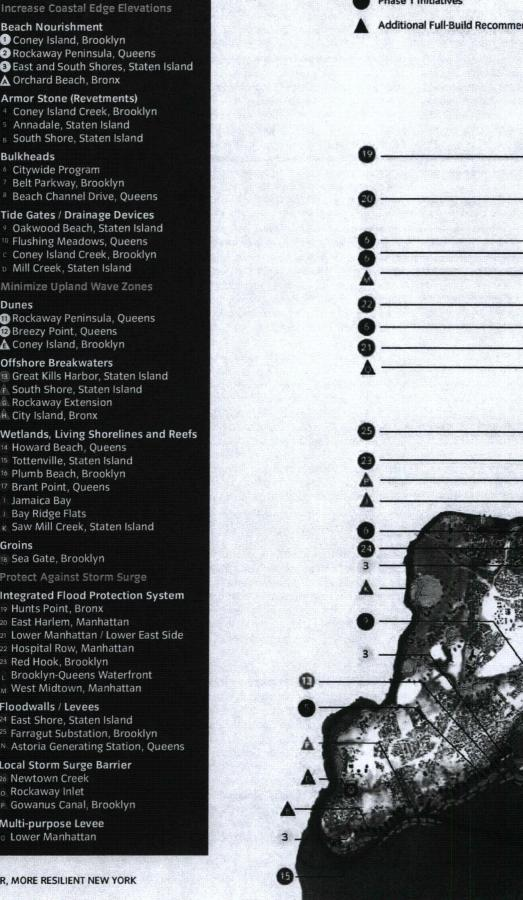
Additional Full-Build Recommendations

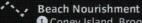
C

C

C

C





- 1) Coney Island, Brooklyn
- 2 Rockaway Peninsula, Queens
- 3 East and South Shores, Staten Island A Orchard Beach, Bronx

Armor Stone (Revetments)

- 4 Coney Island Creek, Brooklyn
- 5 Annadale, Staten Island
- B South Shore, Staten Island

Bulkheads

- 6 Citywide Program
- 7 Belt Parkway, Brooklyn
- ⁸ Beach Channel Drive, Queens

Tide Gates / Drainage Devices

- 9 Oakwood Beach, Staten Island
- ¹⁰ Flushing Meadows, Queens
- c Coney Island Creek, Brooklyn
- D Mill Creek, Staten Island

Minimize Upland Wave Zones

Dunes

1 Rockaway Peninsula, Queens Breezy Point, Queens A Coney Island, Brooklyn

Offshore Breakwaters

- 13 Great Kills Harbor, Staten Island
- A South Shore, Staten Island
- & Rockaway Extension
- A City Island, Bronx

Wetlands, Living Shorelines and Reefs

- 14 Howard Beach, Queens
- 15 Tottenville, Staten Island
- ¹⁶ Plumb Beach, Brooklyn
- 17 Brant Point, Queens
- 1 Jamaica Bay
- Bay Ridge Flats
- к Saw Mill Creek, Staten Island

Groins

18 Sea Gate, Brooklyn

Protect Against Storm Surge

Integrated Flood Protection System

- 19 Hunts Point, Bronx
- 20 East Harlem, Manhattan
- 21 Lower Manhattan / Lower East Side
- 22 Hospital Row, Manhattan
- 23 Red Hook, Brooklyn
- L Brooklyn-Queens Waterfront
- M West Midtown, Manhattan

Floodwalls / Levees

- ²⁴ East Shore, Staten Island
- ²⁵ Farragut Substation, Brooklyn
- N Astoria Generating Station, Queens

Local Storm Surge Barrier

- 26 Newtown Creek
- o Rockaway Inlet
- P. Gowanus Canal, Brooklyn

Multi-purpose Levee o Lower Manhattan

Note: Though all projects indicated on this map are recommended in the full-build scenario, not all are individually labeled in the key.

٨

14

E

is critical to ensuring that city beaches continue to serve their vital coastal protection role.

Selected Locations: Rockaway Peninsula; Coney Island peninsula; East Shore and South Shore of Staten Island; and Orchard Beach in the Bronx. (See photo: Beach Nourishment)

Armor Stone (Revetments)

Hardening exposed shorelines with armor stone (various kinds of massive rocks, including granite), or revetments can protect against erosion caused by storms and rising sea levels. Revetments, also known as rip-rap, are a proven coastal protection technique in New York City and can also be used to raise edge elevations. Experience has demonstrated that revetments require minimal maintenance. In addition, the shallow slopes of revetments can provide near-shore habitat for marine organisms and vegetation. Selected Locations: Bay side of the Rockaway Peninsula, Broad Channel, and Howard Beach in Queens; West Midtown and Sherman Creek in Manhattan; Locust Point in the Bronx; Greenpoint in Brooklyn; and in the North Shore of Staten Island; as well as other locations that will be evaluated. (See photo: Bulkheads)

Tide Gates/Drainage Devices


Tide gates, "duckbill" valves, which seal a pipe end but still allow water to drain, and other backflow-prevention devices are used to ensure that water does not flow backwards through drainage infrastructure. These commonly used devices, although not universally applicable, can be used to improve the performance of the city's drainage network and reduce flood risk, though they must be evaluated on a site-specific basis so as not to impede the ability of upland areas to drain stormwater.

Armor Stone (Revetments)

Selected Locations: South Shore of Staten Island and Coney Island Creek. (See photo: Armor Stone (Revetments))

Bulkheads

Historically, bulkheads (or structures, usually made of stone or concrete, at the water's edge) have been installed to hold shorelines in place and provide land for commerce adjacent to the city's rivers. They are also used to protect exposed shorelines from erosion. Over time, these bulkheads have taken on an expanded role—supporting parks, esplanades, and highways. Raising bulkheads in targeted locations citywide would mitigate the effects of rising sea levels in low-lying areas shown to be prone to future tidal flooding.



Tide Gates/Drainage Devices

Selected Locations: Oakwood Beach and Mill Creek in Staten Island; Coney Island Creek; Flushing Meadows Corona Park in Queens; and Beach Channel Drive on the Rockaway Peninsula. (See photo: Tide Gates)

Strategy: Minimize upland wave zones

Dunes

Dunes-reinforced sand mounds typically located along the back edge of a beach-help break waves and keep floodwaters from inundating neighborhoods. Dunes can be "sacrificial," designed to allow sand to wash away as storm waters recede. Generally, they require maintenance and sand replenishment from time to time, especially after storms. Dunes work well when planted (because plant roots help hold the sand in place) and reinforced (with a structural inner core of rock or geotextiles, on which the sand sits). In some locations, they work even better when there is enough land to allow for both primary and secondary dunes (a double-dune system), which also provide redundant coastal protection.

Selected Locations: Rockaway Peninsula and the Coney Island peninsula. (See rendering: Primary and Secondary Dune System)

Offshore Breakwaters

Offshore breakwaters—features typically composed of rock or other robust materials located in an ocean or bay—attenuate wave energy offshore, thereby absorbing the force of destructive waves before they reach the coast and adjacent neighborhoods. By calming nearby waters, these structures also can provide new habitat for in-water organisms such as oysters. Although expensive, offshore breakwaters can reduce risks significantly for areas exposed to significant wave action and erosion.

Selected Locations: Rockaway Extension; City Island in the Bronx; South Shore of Staten Island; and Upper Bay. (See rendering: Offshore Breakwaters)

Wetlands, Reefs, and Living Shorelines

Wetlands—swamps, marshes, and bogs—are areas that are inundated or saturated by surface or groundwater sufficiently frequently to support vegetation that thrives in wet soil conditions. Reefs are an offshore feature typically below sea level. Living shorelines are coastal edges that incorporate a combination of reefs, breakwaters, maritime or coastal forests, and tidal wetlands to reduce wave action and erosion. These natural features are known to offer significant ecosystem and water quality benefits, and also to aid in the retention of stormwater, sediment, nitrogen, and other nutrients.

What is less well-understood is their ability to reduce waves during storms, although anecdotal evidence indicates that they can perform this function. More analytical research, including the City's storm surge modeling completed for this report, has shown that, when placed appropriately, wetlands, oyster reefs, and living shorelines, including coastal forests, possess effective wave-attenuation properties. Those properties may be improved even further by altering the depth at which these features are placed or modestly increasing the inclusion of hardened elements such as rock.

Selected Locations: Jamaica Bay; Tottenville in Staten Island; Bay Ridge Flats; along the Arthur Kill and Kill van Kull; and along Long Island Sound. (See rendering: Wetlands with Wave Attenuation)

Groins

These installations of rocks or timber, perpendicular to the shoreline, are often referred to as jetties. They can help retain sand from beach nourishment projects on-site and also serve to break waves and absorb wave energy. Though



C

C

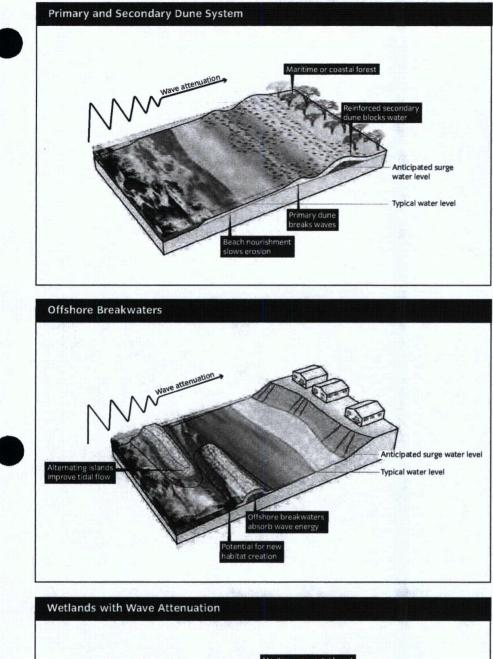
C

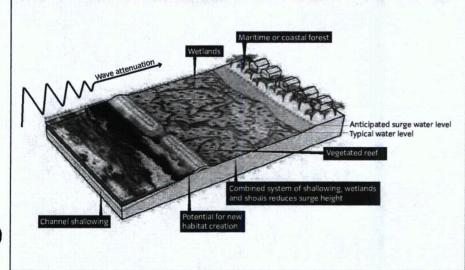
C

C


C

C





groins must be carefully evaluated because they have the potential to disrupt natural sediment transport processes, with careful planning, they can serve a vital function in protecting oceanfront communities.



Selected Locations: Sea Gate in Brooklyn and the Rockaway Peninsula (See photo: Groins)

Strategy: Protect against storm surge

Integrated Flood Protection Systems

Flexible and adaptable, integrated flood protection systems are composed of a variety of elements that can be combined and customized in areas where critical infrastructure or vulnerable neighborhoods require a high level of flood protection. Such systems have evolved from traditional floodwalls and can include landscaping features, such as terraced berms at the back end of a waterfront park; benches, park walls, flood-proofed buildings or bridge abutments; drainage improvements, including valves and gates; and temporary features such as deployable floodwalls, which can be erected in advance of an extreme weather event. Passive elements that float into position during flood conditions by reacting to floodwaters can also be a part of an integrated flood protection system in discrete areas such as the entrances to underground parking garages.

In the case of areas that are subject to the risks posed by infrequent, but damaging, extreme weather events-but where permanent features are undesirable or infeasible-one solution is to rely more heavily on deployable floodwalls. These systems, which consist of moveable posts and panels which are, at times of vulnerability, affixed to permanent, in-ground foundations, can be removed immediately after a threat recedes. The advantage of deployable systems is, of course, the fact that they allow the waterfront to remain open and accessible at all times, except during weather events. However, the systems do pose maintenance and operating challenges (e.g., the deployable elements need to be stored, deployment often requires heavy equipment and a sizeable workforce, and regular drills are required to ensure readiness during storms). (See photos: Deployable Floodwalls)

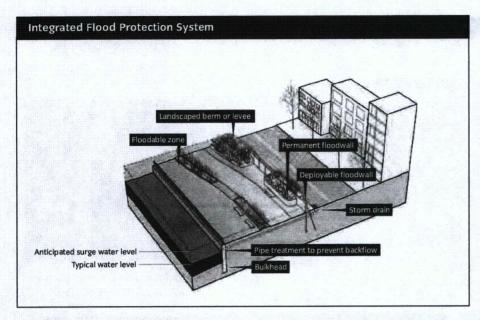
0

0

0

0

D



Selected Locations: Red Hook in Brooklyn; East Harlem, Lower Manhattan, and the Lower East Side in Manhattan; Hospital Row in Manhattan; Hunts Point in the Bronx; Long Island City and Astoria in Queens; and Stapleton, Staten Island. (*See rendering: Integrated Flood Protection System*)

Floodwalls/Levees

Floodwalls, or permanent vertical barriers, are designed to provide a higher level of surge protection for vulnerable neighborhoods and critical infrastructure, attenuating waves and blocking surge.

Selected Location: Con Edison's Farragut substation on the East River in Brooklyn.

Meanwhile, levees, a traditional approach to flood management, are impervious earthen or



C

C

C

C

C

C

C



0


 \mathbb{D}

0

D

D


D



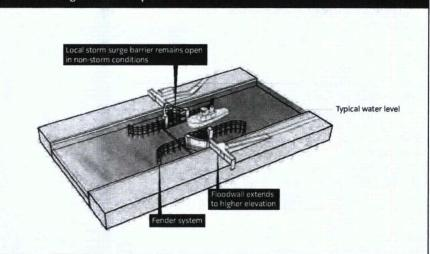


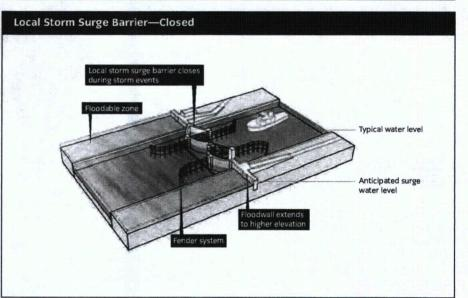
rock embankments that also provide a greater degree of flood protection. However, unless intelligently integrated into the urban landscape, floodwalls and levees can cordon off communities from the water. Strategies designed to reduce obtrusiveness include incorporating walkways or esplanades along the top of levees.

Selected Locations: East Shore of Staten Island and Coney Island Creek. (See photo: Levees)



Local Storm Surge Barrier—Open





Local Storm Surge Barriers

Local storm surge barriers consist of large movable in-water gates and connecting levees or floodwalls on adjacent shores. These barriers are constructed in navigable water bodies to allow for normal maritime commerce and boating in non-storm conditions. However, the barriers also can be closed in advance of an extreme weather event to protect the inland neighborhoods behind them. Although these installations are expensive, local storm surge barriers that are more modest in scope could enhance protection in significant parts of the city in a cost-effective manner.

Selected Locations: Newtown Creek; Rockaway Inlet; and the Gowanus Canal in Brooklyn. (See rendering: Local Storm Surge Barrier— Open; See rendering: Local Storm Surge Barrier—Closed)

Multi-Purpose Levees

Multi-purpose levees function much like a simple levee but play additional roles, serving, for example, as transportation infrastructure, providing parking, supporting residential, retail or commercial uses, or serving as open space. In certain high-density locations, multi-purpose levees can serve not only as flood protection for adjacent neighborhoods, but also can provide a cost-effective mechanism to pay for coastal protection by creating land for development, which is also elevated and thus itself not at risk of flooding.

Selected Location: Lower Manhattan.

PHASE 1 INITIATIVES

This chapter contains a series of initiatives that are designed to strengthen New York's coastal defenses. In many cases, these initiatives are both ready to proceed and have identified funding sources assigned to cover their costs. With respect to these initiatives, the City intends to proceed with them as quickly as practicable, upon the receipt of identified funding.

Meanwhile, in the case of certain other initiatives described in this chapter, though these initiatives may be ready to proceed, they still do not have specific sources of funding assigned to them. In Chapter 19 (Funding), the City describes additional funding sources, which, if secured, would be sufficient to fund the full first phase of projects and programs described in this document over a 10-year period. The City will work aggressively on securing this funding and any necessary third-party approvals required in connection therewith (i.e., from the Federal or State governments). However, until such time as these sources are secured, the City will only proceed with those initiatives for which it has adequate funding.

New York City's Collaboration with the USACE

The USACE, which has broad authority over the waters of the United States, including responsibility for executing Federal flood protection projects, has been an important partner for New York City in the past. The importance of this partnership will only grow as the City seeks to implement the coastal protection projects described in this report. To this end, it is imperative that the initiatives outlined in this report be incorporated into the USACE's overall strategy for the city (including as part of the North Atlantic Coast Comprehensive Study) and into the planning, design, and implementation of any USACE-constructed projects. The City looks forward to continuing to work collaboratively with the USACE to make New York a safer and more resilient city.

While the City's comprehensive plan for coastal protection includes all of the tactics described above and shown on the Full-Build Recommendations map, implementation of all of these tactics simultaneously would be an expensive proposition. Furthermore, in many cases, it may make sense to monitor the actual rising sea levels before making some of the aforementioned investments where associated risks may not be felt for several decades.

Coastal Risk Map

However, the risks faced today coupled with the expected increase in these risks in the years ahead, *do not* give the City the luxury of deferring investment indefinitely. Thus, while the resources available to the City today may be limited, it is incumbent upon—and possible for—the City to think ambitiously and make substantial improvements in its existing coastal defenses in the near-term.

To evaluate where to make its proposed initial set of investments, the City started by developing a Coastal Risk Map. This map analyzed the likelihood of flooding and wave action across all five boroughs and then layered onto this the density of current development, the presence of critical infrastructure and other factors, including the presence of vulnerable populations. (See map: Coastal Risk Map)

Based on the City's Coastal Risk Map, the feasibility of potential protective measures, and other considerations, the City is proposing a highly ambitious first phase of its comprehensive coastal protection plan, consisting of 37 projects drawn from its full-build recommendations.

C

C

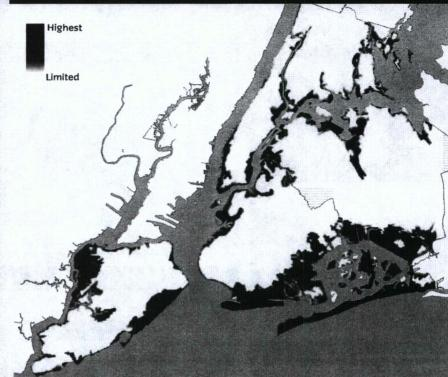
C

C

C

These 37 initiatives include pre-Sandy USACE projects that are now fully funded as well as other projects, some of which will require cooperation with the USACE and other partners, and others that can be implemented by the City alone. Many will also require environmental review. Together, these initiatives will not only significantly reduce the vulnerability of hundreds of thousands of New Yorkers, but also will demonstrate the effectiveness of a wide range of coastal protection technologies that could be scaled up in the future. (See map: Comprehensive Coastal Protection Plan | Phase 1 Initiatives)

The City subjected these projects to a costbenefit analysis to determine how effective they were at reducing future risks. Based on estimated lifecycle costs and using insurance industry-based predictive models, the City concluded that the package of Phase 1 Initiatives has an aggregate cost-benefit ratio that supports moving forward with its implementation.



Strategy: Increase coastal edge elevations

Beach Nourishment

In several parts of the city, beach sand served as a key line of defense when Sandy hit. During the storm, however, large quantities of this sand were washed away. To close the defensive breach created by this loss, the City will support the work of the USACE to complete emergency beach nourishments-replacing not only sand lost during Sandy, but also sand lost since earlier USACE nourishment of these beaches, in some cases many years ago. DPR will ensure that this work makes effective use of existing Federal appropriations and enhances protection during the 2013 hurricane season and bevond. The City also will work with the USACE to develop a plan for ongoing beach maintenance, so that a sand restoration plan is in place in anticipation of future storms.

Initiative 1

Continue to work with the USACE to complete emergency beach nourishment in Coney Island

The City will support the work of the USACE to complete emergency beach nourishment from Corbin Place to West 37th Street, expected to include 1 million cubic yards of sand. This project will start in July 2013, with completion targeted for December 2013.

Initiative 2

Continue to work with the USACE to complete emergency beach nourishment on the Rockaway Peninsula

The City will support the work of the USACE to complete emergency beach nourishment from Beach 19th Street to Beach 149th Street, expected to include 3.6 million cubic yards of sand. This project will start in June 2013, with completion targeted for December 2013.

Initiative 3

Complete short-term beach nourishment, dune construction, and shoreline protection on Staten Island

The loss of sand in Staten Island has left several neighborhoods exposed and vulnerable to future storms. The City, therefore, will complete interim beach nourishment and short-term dune improvements in Staten Island, including beach nourishment in South Beach, Crescent Beach, and Tottenville; dune construction from New Dorp Beach to Oakwood Beach; and shoreline stabilization to close the breach at Wolfe's Pond Park. DPR will ensure that this work, which began in May 2013 and will end by October 2013, makes effective use of existing Federal appropriations and enhances protection during the 2013 hurricane season and beyond.

Initiative 4 Install armor stone shoreline protection (revetments) in Coney Island

Coney Island Creek provides a pathway for the "backdoor flooding" of much of Southern Brooklyn. Subject to available funding, the City, therefore will raise the Creek's lowest edge elevations to a consistent grade with revetments to reduce the risk of flooding and erosion at low spots bordering the Creek. The Mayor's Office of Long-Term Planning and Sustainability (OLTPS) will work with the New York City Economic Development Corporation (NYCEDC) to complete this project. The goal is to begin design work in 2013 and complete the project in three years.

Initiative 5

Install armor stone shoreline protection (revetments) on Staten Island

The South Shore of Staten Island continues to be at risk for future erosion of its beaches and bluffs. Subject to available funding, the City, therefore will implement shoreline protection using revetments in vulnerable locations on the South Shore of Staten Island, such as Annadale. OLTPS will work with NYCEDC to complete this project. The goal is to begin design work in 2013, with completion within three years.

Initiative 6

Raise bulkheads in low-lying neighborhoods across the city to minimize inland tidal flooding

Eight percent of the city's shoreline will be at risk of daily tidal flooding by 2050. Subject to available funding, the City, therefore, will implement a program to raise bulkheads and other shoreline structures to minimize the risk of regular flooding in targeted neighborhoods, including the bayside of the Rockaway Peninsula. Broad Channel and Howard Beach in Oueens. West Midtown in Manhattan, Locust Point in the Bronx, Greenpoint in Brooklyn, the North Shore of Staten Island, and other low-lying locations. OLTPS will work with NYCEDC and other agencies to implement this program in conjunction with a new citywide waterfront inspections program that will assess needs throughout the five boroughs. The goal is to begin the first phase of evaluations in 2013.

Initiative 7

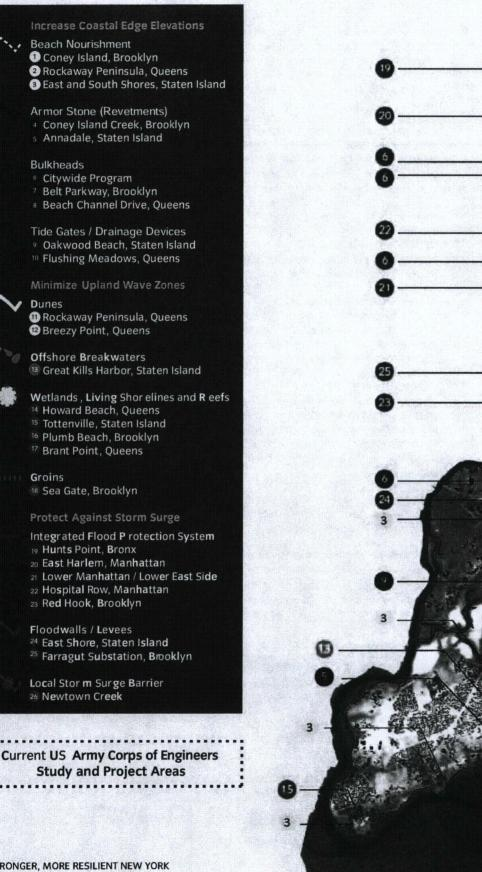
Complete emergency bulkhead repairs adjacent to the Belt Parkway in Southern Brooklyn

The failure of bulkheads adjacent to the Belt Parkway has left several portions of this vital roadway exposed and vulnerable to future storms. The City, therefore, will complete bulkhead repairs in areas damaged during Sandy, including at 14th Avenue, 17th Avenue, and 95th Street. DPR will complete this work by December 2013, making effective use of existing Federal appropriations and enhancing protection during the 2013 hurricane season and beyond.

Beach Restoration for Summer 2013

Following Sandy, Mayor Bioomberg made a commitment to open New York City's eight public beaches in time for Memorial Day weekend 2013. However, several key facilities necessary to meet this goal—including bathrooms, lifeguard stations, maintenance and operations offices, and concessions—had been completely destroyed or significantly damaged in the storm. In a coordinated interagency effort led by the Department of Parks & Recreation, with the Department of Design and Construction and other City. State and Federal partners, the City invested over \$270 million that not only removed debris, corrected hazardous conditions, restored beach access and renovated damaged buildings, but also replaced the key facilities that were destroyed with new facilities designed to withstand future storms. These 35 prefabricated modular buildings will be used as bathrooms and lifeguard stations on the Rockaway Peninsula, Coney Island, and Staten Island and were designed and constructed to a height ranging from 7 to 14 feet above the existing grade to ensure maximum resiliency. Having met the Memorial Day opening date, the City. State, and Federal governments are now working to restore sand and other protective elements on the beaches.

Comprehensive Coastal Protection Plan | Phase 1 Initiatives



C C





Post-storm flooding and erosion along Coney Island Creek, Brooklyn

Initiative 8

Complete bulkhead repairs and roadway drainage improvements adjacent to Beach Channel Drive on the Rockaway Peninsula

The flooding of neighborhoods along Beach Channel Drive on the Rockaway Peninsula exposed additional vulnerabilities along several portions of this vital roadway. The City, therefore, will complete bulkhead repairs from Beach 143rd Street to Beach 116th Street and install duckbill tide gates within a portion of the roadway drainage network in that area, reducing the risk of "backdoor" flooding. NYCEDC will ensure that this work, which began in 2011 and will be completed in 2014, will make effective use of existing funding and enhance protection during the 2013 hurricane season and beyond.

Initiative 9

Continue to work with the USACE to complete emergency floodgate repairs at Oakwood Beach, Staten Island

The failure of a floodgate in Oakwood Beach on Staten Island has left this neighborhood vulnerable to future storms. OLTPS, therefore, will call upon the USACE to complete floodgate repairs at this location, ensuring that this work, which is expected to begin in June 2013 and end by December 2013, makes effective use of existing Federal appropriations and enhances protection during the 2013 hurricane season and beyond.

Initiative 10 Complete tide gate repair study at Flushing Meadows Corona Park, Queens

The malfunction of a tide gate system within Flushing Meadows Corona Park in Queens has left this important public asset vulnerable to future storms and impacts from sea level rise. Subject to available funding, the City, through DPR, therefore will complete a tide gate repair study at this location to identify Credit: Charles Denson/Coney Island History Project

С

С

С

С

C

C

C

C

options to reduce the risk of future flooding. The goal is to complete this study in 2014.

Strategy: Minimize upland wave zones

Initiative 11

Continue to work with the USACE to complete existing studies of the Rockaway Peninsula and implement coastal protection projects

The entire Rockaway Peninsula faces continued risk of floods and wave action. The City, therefore, will call on the USACE to complete the Rockaway reformulation study started in 2003. This authorized study offers an expedited path to rethinking and improving the current flood protections on the Rockaway Peninsula. DPR will ensure that this work makes effective use of existing Federal appropriations to advance meaningful flood protection projects. It is expected that the reformulation study will be completed by 2015. The goal is to complete this project within four years of completing the USACE study. Consistent with this study, the City also will call upon the USACE to implement further beach



nourishment and dune construction projects in the area, working with DPR to complement its future boardwalk restoration plans. DPR also will work with the USACE to determine the feasibility and effectiveness of expanding or strengthening the existing groin fields on the Rockaway Peninsula. In the interim, DPR will complete short-term dune improvements on the Rockaway Peninsula from Beach 9th Street to Beach 149th Street in 2013, using low-cost and readily available solutions to mitigate the effects of storm waves on adjacent neighborhoods during the 2013 hurricane season and beyond.

Initiative 12

Call on and work with the USACE to study and install primary and secondary dune systems in vulnerable Rockaway peninsula neighborhoods (such as Breezy Point)

Neighborhoods such as Breezy Point suffered devastating damage from Sandy and remain exposed to extreme weather events, particularly along the ocean. Subject to available funding, the City, therefore will call on the USACE to study and construct a dune project to protect this neighborhood and to demonstrate the general effectiveness of primary and secondary dune systems as a defense against storm waves and flooding. OLTPS will oversee these efforts. The goal is to complete this project within four years of completing the USACE study.

Any such project would, if federal funding is involved, require public access to impacted areas. Accordingly, before this project could advance, the Breezy Point Cooperative would have to agree to that condition.

Initiative 13

Call on and work with the USACE to study and install offshore breakwaters adjacent to and south of Great Kills Harbor

The area of Staten Island adjacent to and south of Great Kills Harbor faces an increasing risk of wave action and erosion during extreme weather events that could undermine the shoreline bluffs and damage homes. Subject to available funding, the City, therefore will call on the USACE to study and construct a demonstration offshore wave attenuation project in this area, both to offer a first line of protection and to test the effectiveness of such a system. OLTPS will oversee these efforts. The goal is to complete this project within four years of completing the USACE study.

Initiative 14

Call on and work with the USACE to study and install wetlands for wave attenuation in Howard Beach and to study further flood protection improvements within Jamaica Bay

Howard Beach and Hamilton Beach, two Oueens communities along the northern coastline of Jamaica Bay, are highly exposed, low-lying neighborhoods. Subject to available funding, the City, therefore will call on the USACE to implement a wetlands restoration project designed to attenuate waves. This project will build upon the existing work of the Hudson-Raritan Estuary Comprehensive Restoration Plan and leverage planning work done by the Nature Conservancy. It will not only protect the two aforementioned neighborhoods, but also will allow the effectiveness of such wetland restorations to be tested. DPR will oversee these efforts. The goal is to complete this project within four years of completing the USACE study.

Subject to available funding, the City also will call upon the USACE, simultaneous with the Howard Beach-Hamilton Beach wetlands restoration, to restart existing studies of the Rockaway Peninsula and of Jamaica Bay. These authorized studies offer an expedited path to project completion. Following completion of these studies, the USACE should implement coastal protection projects to provide flood protection and reconstitute some of the city's most important historic protective wetlands and marsh islands. DPR will ensure that this project makes effective use of existing Federal appropriations to advance combined flood protection and ecosystem restoration projects. If restarted now, this study should be completed by 2016 and would expedite restoration of Jamaica Bay wetlands, improvements to bulkheads in lowlying neighborhoods, and implementation of a local storm surge barrier for Rockaway Inlet.

Initiative 15

Call on and work with the USACE to study and install living shorelines for wave attenuation in Tottenville

Tottenville, the southernmost community in Staten Island, remains vulnerable to wave action in future extreme weather events. Subject to available funding, the City, through DPR, therefore will call on the USACE to develop and implement a living shoreline project, both to protect the neighborhood and to demonstrate the effectiveness of this approach to wave attenuation on the open Lower Bay. This living shoreline project, consisting of oyster reef breakwaters, beach nourishment, and maritime forest enhancements, will be located in an area adjacent to Conference House Park in Tottenville. The goal is to complete this project within four years of completing the USACE study.

Initiative 16

Continue to work with the USACE to complete its Plumb Beach breakwater and beach nourishment project in Southern Brooklyn

During Sandy, the first phase of the Plumb Beach nourishment project along the Belt Parkway in Southern Brooklyn likely prevented a breach of the adjacent highway, thus protecting a vital transportation link. The City will, therefore, call on the USACE to complete the second phase of this project, including the installation of offshore breakwater and additional beach nourishment components. DPR will ensure that this project makes use of existing Federal appropriations to provide meaningful protection to this critical asset. This project will be completed in 2014.

Initiative 17 Complete living shorelines and floating breakwaters for wave attenuation in Brant Point, Queens

Brant Point, on the eastern edge of the Rockaway Peninsula in Jamaica Bay, is a low-lying natural area that faces potential impacts from sea level rise and, during coastal storms, wave action. Subject to available funding, the City, through the Department of Environmental Protection (DEP), therefore will construct and evaluate living shorelines and floating breakwaters in Jamaica Bay. In addition to providing protection to Brant Point, this project will demonstrate that floating breakwaters can attenuate waves during non-storm conditions, protecting existing wetlands and marsh islands from the erosive forces of waves associated with sea level rise. The goal is to complete this project in 2014.

Initiative 18

Continue to work with the USACE to complete its Sea Gate project in Southern Brooklyn

The neighborhood of Sea Gate remains vulnerable to waves and flooding during extreme weather events. The City will, therefore, call upon the USACE to complete its existing groin project to protect this neighborhood. These groins, and associated beach nourishment, are primarily intended to protect the terminal groin at West 37th Street, but will also provide a first line of protection to the neighborhood against wave action. DPR will monitor this project so that it makes use of existing Federal appropriations to provide meaningful protection to an exposed neighborhood. This project will be completed in 2014.

CHAPTER 3 | COASTAL PROTECTION

Strategy: Protect against storm surge

Integrated Flood Protection Systems

In several parts of the city, flood risk associated with extreme weather events remains high. Yet, in these areas, existing conditions and land uses preclude the deployment of traditional measures such as levees or permanent floodwalls to reduce this risk. To address this challenge, the City proposes installing integrated flood protection systems.

These systems have been demonstrated to be effective at reducing flood risk around the world, including in the Netherlands, the United Kingdom, and parts of the Midwestern United States. To ensure that the systems constructed in New York City follow the best and latest practices and ideas, and subject to available funding, OLTPS will work with NYCEDC to conduct a global design competition that will seek partners to design these systems to be as efficient and cost-effective as possible. The goal is to launch the competition in 2013, and upon designation of winning ideas, will proceed into design and construction in 2014.

Initiative 19 Install an integrated flood protection system in Hunts Point

Hunts Point in the Bronx is home to the Hunts Point Food Distribution Center, an important part of the city's food supply chain, and is at risk of flooding during extreme weather events. Subject to available funding, the City, therefore will install an integrated flood protection system in Hunts Point. OLTPS will work with multiple agencies to design and construct this project. The expected alignment will be along the future Hunts Point greenway and along the water's edge between the New Fulton Fish Market and the Hunts Point Produce Market and may be designed to protect other adjacent city infrastructure, subject to available funding, include other adjacent City infrastructure. The goal is to complete design in 2014 with project completion by 2016.

Initiative 20 Install an integrated flood protection system in East Harlem

East Harlem is at risk for flooding during extreme weather events. Subject to available funding, the City, therefore will install an integrated flood protection system in East Harlem. OLTPS will work with multiple agencies to design and construct this project. The expected alignment will be along the Franklin D. Roosevelt East River (FDR) Drive esplanade between East

63

90th Street and East 127th Street, or could potentially follow the highway dividing wall. The goal is to complete design in 2014 with project completion by 2016.

Initiative 21 Install an integrated flood protection system in Lower Manhattan, including the Lower East Side

The Lower East Side includes not just a very large residential population, but also one that lives at among the highest densities in the United States. The area is also home to among the largest numbers of low and moderate income households in Southern Manhattan, with many housing NYCHA housing units alone located in the floodplain. This neighborhood, meanwhile, is the location of critical infrastructure that, if compromised, could have citywide impacts. These include support structures for the subway system. Con Edison substations, a DEP pumping station, and the FDR Drive. Subject to available funding, the City, therefore will install the first phase in the Lower East Side and Chinatown of what is intended eventually to be an integrated flood protection system for all of Southern Manhattan. The protection would be designed to produce only a minimal impact on. and generally support, neighborhood fabric during non-storm conditions. The expected alignment of this first phase would start north of the Brooklyn Bridge and continue north to approximately East 14th Street. The goal is for design work on this first phase to begin in 2014, with completion in 2016.

In addition to the foregoing, the City also will. consider extending the first phase of this integrated flood protection system south from the alignment described above to Lower Manhattan, including the Financial District. This is because, though the area contains a smaller and less economically vulnerable residential population and is less densely-populated than the Lower East Side and Chinatown, it is a major hub of commercial activity for the region and, like the Lower East Side and Chinatown, contains vital infrastructure. Accordingly, the City will work with the local community, including the local business community and property owners, to explore alternative, private financing sources for the aforementioned southern extension that could be leveraged to secure new sources of public financing. By way of example, such private sources could include a modest per-square-foot assessment on commercial space that would be protected by this extension. When completed, the expected alignment of this extension would start at the southern end of the system proposed for the Lower East Side and Chinatown and would run south along South Street to Battery Park, with a small

section running across West Street, north of Battery Park City. If funding were identified, the timing for the southern extension could be consistent with the schedule above.

Initiative 22

Install an integrated flood protection system at Hospital Row

Bellevue Hospital and its neighboring healthcare facilities flooded during Sandy and remain at risk of flooding during extreme weather events. Subject to available funding, the City, therefore will install an integrated flood protection system at Hospital Row north of 23rd Street in Manhattan. OLTPS will work with multiple agencies to design and construct this project. The expected alignment will be along the service road of the FDR Drive, utilizing floodwalls and other localized measures where appropriate to integrate the system. The system will specifically enhance protection to Bellevue Hospital, a critical trauma facility, and could potentially integrate with existing plans by neighboring facilities operated by New York University and the Veterans Administration. The goal is to complete design in 2014 with project completion by 2016.

Initiative 23 Install an integrated flood protection system in Red Hook

Red Hook is prone to coastal flooding and is home to vulnerable populations at risk during extreme weather events. Subject to available funding, the City, therefore will install an integrated flood protection system in Red Hook. OLTPS will work with multiple agencies to design and construct this project. The expected alignment will use a portion of the Brooklyn Waterfront Greenway and otherwise likely will follow the first mapped street inland of the waterfront. The goal is to complete design in 2014 with project completion by 2016.

Initiative 24

Continue to work with the USACE to complete existing studies on Staten Island and implement coastal protection projects

Sandy demonstrated the significant flood and wave risk on the East and South Shores of Staten Island, where much of the damage to structures and loss of life in the city occurred during the storm. Without additional protective action, those coastal communities remain vulnerable to future storms. The City will, therefore, call on the USACE to expedite the completion and implementation of its flood risk reduction study applicable to the East Shore of Staten Island, authorized by Congress in 1993.



C

С

C

C

C

C

C

.С

DEP and DPR will work with the USACE to ensure that this work will make effective use of existing Federal appropriations to advance meaningful flood protection and inland drainage projects. It is expected that the first phase of this study will be completed in 2014 and will recommend elements such as buried levees and floodwalls between Fort Wadsworth and Great Kills. The City will work with the USACE to determine the approach and specific location for these protections. As part of this initiative, the City will call on the USACE to develop a plan for ongoing beach nourishment to restore sand rapidly after extreme weather events. The second phase of this study is expected to be completed in 2016, recommending the installation of flood protection projects between Great Kills and Tottenville. The City will call upon the USACE to implement recommended projects along the South Shore of Staten Island. The goal is to complete these projects within four years of completing the USACE studies.

Initiative 25

0

Call on and work with Con Edison to protect the Farragut substation

Con Edison's Farragut substation came close to flooding during Sandy. This vital element of the city's power distribution network, serving almost 500,000 customers (or approximately 1.25 million people), sits in an area of growing risk from storm surge. The City, therefore, will call on Con Edison to protect this vital electrical substation from the impacts of storm surge. To accomplish this, Con Edison could consider floodwalls along the perimeter of the facility or other measures to meet a higher design standard for flood protection. This project could be incorporated into Con Edison's upcoming rate case at the State's Public Service Commission. OLTPS will monitor and support with technical assistance the rapid implementation of this project.

Initiative 26

Call on and work with the USACE to study and install local storm surge barriers at Newtown Creek

Newtown Creek was the source of extensive flooding during Sandy, providing a prime example of the significant "backdoor flooding" risk posed by inlets and waterways citywide. Subject to available funding, the City, through OLTPS, therefore will call on USACE to implement a project that will minimize damage within Newtown Creek during storm events through the installation of a local storm surge barrier with gates and connecting levees at the mouth of Newtown Creek. These gates will close in advance of an extreme weather event to keep flood waters from flowing into Newtown Creek and its adjacent neighborhoods. As Newtown Creek is a Superfund site, proper coordination with the Environmental Protection Agency and others will be required to ensure successful project implementation. DEP will assist in the evaluation of potential water quality impacts. The goal is to complete this project within six years of completing the USACE studies.

Strategy: Improve coastal design and governance

Initiative 27

Continue to work with the USACE to complete its comprehensive flood protection study of New York Harbor

The USACE is required by statute to conduct a comprehensive study to address the flood risks of vulnerable coastal populations in areas that were affected by Sandy. This study is a unique opportunity to guide Federal investment designed to reduce the future risks of climate change to the region. The recent experience in Louisiana has shown this type of study requires robust local partnership to ensure success. To this end, the City will call on the USACE to: expedite its comprehensive study of flood protection in New York City; adopt this report's goals, strategies, and initiatives for New York City as a key element of its own comprehensive study; and ensure that the comprehensive study translates into projects ready for Congressional authorization. To ensure that all of the foregoing measures are taken, OLTPS, working with DCP, DPR, NYCEDC, DEP, and the New York City Department of Transportation (NYCDOT), will lead the City's collaboration with the USACE in the development of its study. By statute, the USACE must deliver this comprehensive study to Congress by January 2015.

Initiative 28 Implement the WAVES Action Agenda

Although Sandy exposed vulnerabilities on the city's waterfront, the storm did not diminish the City's resolve to continue using this waterfront for a variety of recreational, commercial, and natural purposes. In fact, the City's prior policy objectives on the waterfront, highlighted in Vision 2020: The NYC Comprehensive Waterfront Plan, remain critical to the city's future, emphasizing and building upon the coastal resiliency elements contained in PlaNYC. The City will, therefore, redouble its commitment to implementing the entire WAVES Action Agenda, completing several particularly relevant projects in 2013, including the Urban Waterfront Adaptive Strategies study, and revisions to the City's Waterfront Revitalization Program to address sea level rise.

Initiative 29 Implement citywide waterfront inspections to better manage the City's waterfront and coastal assets

The City currently conducts waterfront inspections in a decentralized manner, and according to inconsistent standards. Subject to available funding, the City, therefore will implement a centralized waterfront inspection program for its entire portfolio of coastal and waterfront assets. This program, managed by NYCEDC, will improve safety for the public, apply a consistent set of standards for all inspections, and allow for more cost-effective procurement of inspection contracts. It also will lead to better understanding of the state-ofgood-repair of City assets, more effectively maintained waterfront assets, and reduced lifecycle costs. As part of the program, NYCEDC will update the inventory of the City's coastal and waterfront assets and will also update the inspection guidelines manual to incorporate inspection procedures for new asset types, such as beaches, wetlands, integrated flood protection systems, and boardwalks. Funding for subsequent repair and rehabilitation work will be assessed based on the inspection program's findings. The goal is to begin the first round of inspections in 2014.

Initiative 30

Study design guidelines for waterfront and coastal assets to better mitigate the effects of flooding

While Sandy exposed many areas of vulnerability within the city, it also identified effective protections that should be incorporated elsewhere. Subject to available funding, the City, through DPR, therefore will study the costeffectiveness of new waterfront and coastal asset design guidelines for open spaces and natural areas, assessing whether and how best to use these areas to protect adjacent neighborhoods, to improve landscaping to direct and store excess floodwaters, to ensure that new open space and park designs allow for maximum resiliency of parkland after an extreme weather event, and to build upon existing DPR highperformance landscape guidelines. These projects will improve the predictability of regulatory permitting and provide for better habitat considerations in future designs. The goal is to complete the study in 2014.

Initiative 31

Evaluate soft infrastructure as flood protection and study innovative coastal protection techniques

In the course of developing this comprehensive coastal protection plan, several new and innovative coastal protection ideas emerged that warrant further long-term study to determine whether they could be cost-effective and successful in New York City. Subject to available funding, the City, therefore will partner with academic institutions, the planned the Science and Jamaica Bay Science and Resilience Center, and other interested organizations to evaluate innovative coastal protection techniques, such as employing sand engines (a means of nourishing beaches and supplementing dunes by utilizing natural ocean currents) in areas such as the Rockaway Peninsula, and "shallowing" (reducing the depth of) bays, such as Jamaica Bay, for flood and wave risk reduction. These partnerships, led by OLTPS, working with DEP and DPR, will develop or identify appropriate scientific procedures to evaluate the effectiveness of these and other soft infrastructure investments for flood protection and wave attenuation and will advance other innovative coastal protection ideas. The goal is begin the study in 2013.

Initiative 32

Evaluate the city's vulnerability to drainage pipe flooding and identify appropriate solutions to minimize those risks

Many of the coastal protection measures proposed herein include barriers against storm surges. In connection with these initiatives, existing or proposed drainage infrastructure will be reviewed on a project-by-project basis to evaluate whether tide gates, valves, or other backflow prevention devices could help to reduce the possibility of flood exposure, without impeding stormwater drainage from upland areas. Subject to available funding, the City, through OLTPS and working with DEP, NYCEDC, and NYCDOT, therefore will study how those site-specific pipe networks are likely to perform during extreme surge events and will seek to identify a range of cost-effective proposals to address identified risks. Current plans to install "duckbill" tide gates on existing roadway drainage networks, such as along Beach Channel Drive on the Rockaway Peninsula, also will be monitored to evaluate their effectiveness as protection against storm surge. The goal is to complete these evaluations concurrent with the design of these coastal protection projects.

Initiative 33

Evaluate strategies to fund wetland restoration and explore the feasibility of wetland mitigation banking structures

As discussed earlier in this chapter, wetlands can act as a natural buffer to protect upland communities by retaining some floodwaters and attenuating waves during storm conditions. New York City has thousands of acres of degraded wetlands that could provide increased coastal resiliency if they were restored and expanded. Financing for such projects, however, has proved challenging. Subject to available funding, the City, therefore will work with State and Federal agencies to examine the feasibility of wetland mitigation banking in New York City-an approach to ecosystem restoration that offers greater ecologies and economies of scale than traditional approaches to mitigation. If feasible, the City will pilot a mitigation bank to help fund a restoration project at Saw Mill Creek in Staten Island. The goal is for the first pilot project to be implemented by NYCEDC in 2014.

Initiative 34 Work with agency partners to improve the in-water permitting process

The current waterfront permitting system in New York City requires those seeking permits to navigate an often-confusing series of requirements from multiple agencies. The process to obtain proper permits can stretch for years and is costly, leading, among other things, to delays in the repair and development of waterfront infrastructure necessary for flood protection. The City will, therefore, work with State agency partners to explore development of a one-stop waterfront permitting website that will help applicants better understand the process, answer specific application questions, and facilitate approval of worthy applications. NYCEDC will provide support in the technical development of the website, which is expected to be managed subsequently by the State. The site will launch in 2014.

Initiative 35

Enhance waterfront construction oversight by strengthening the City's waterfront permit and dockmaster units

The City's waterfront permit and dockmaster units oversee waterfront structures that, in addition to their other functions, play an important role in flood protection during both storm and non-storm conditions. The City will explore options to enhance waterfront permitting and strengthen this function. SBS will update its fee schedule in 2014 to offset some of the costs of providing these services. The City also will explore moving waterfront permitting and dockmaster responsibilities from SBS to another agency with a more closely aligned mission.

Initiative 36

Identify a lead entity for overseeing the collaboration on the USACE comprehensive study and for overseeing the implementation of coastal flood protection projects

Without an appropriate investment in governance and oversight, the risk is high that coastal investments requiring long planning and implementation schedules will lose momentum and will not be completed on schedule or in concert with the City's resiliency goals. Therefore, OLTPS will assume the coordination role on coastal protection projects immediately.

Initiative 37

Call on and work with the USACE and FEMA to collaborate more closely on flood protection project standards

Federal investments in coastal protection typically are implemented by the USACE, while the National Flood Insurance Program is managed by FEMA. In certain instances, Federal investments in flood protection projects have not resulted in revised flood maps nor have they reduced the cost of flood insurance for property owners in newly protected areas. The City, therefore, will call on the USACE and FEMA to collaborate more closely on flood protection project standards to ensure that Federal investments that meet appropriate risk-reduction standards, produce a corresponding reduction in flood insurance rates in affected areas. OLTPS, working with DCP, will also call for closer project development coordination between these two Federal agencies to ensure improved project outcomes for those in affected areas. Additionally, OLTPS will call upon FEMA to recognize a variety of effective, yet temporary, deployable floodwall systems in future revisions to FIRMs.

65



С

C

C


C

Ċ

С





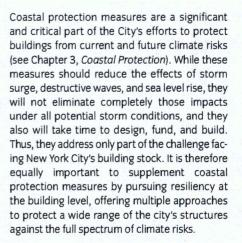


Bungalows in New Dorp Beach. Rowhouses in Sheepshead Bay. Office towers in Lower Manhattan. Industrial warehouses along the waterfront in Sunset Park. New York City has a diverse building stock encompassing approximately 1 million structures of almost every imaginable type and combination of uses. These buildings are New York City's homes, work places, museums, historic landmarks, community centers, and places of worship—and they are also critical contributors to the rich and varied character of communities across the city.

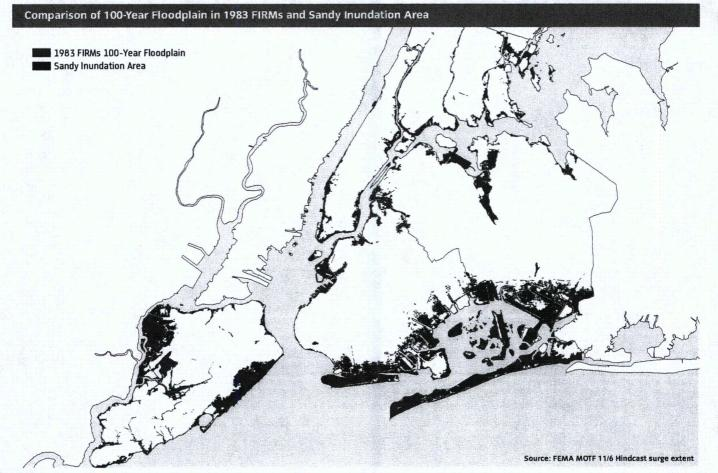
However, because New York is a coastal city, its buildings have long been subject to climate risks, particularly the flooding associated with storm surge and sea level rise. In fact, when the Federal Emergency Management Agency (FEMA) released its first Flood Insurance Rate Maps (FIRMs) for New York City in 1983, it defined the 100-year floodplain-the area that has a 1 percent or greater chance of flooding in any given year-as an expanse that today includes approximately 35,500 buildings with more than 376 million square feet of space. While these maps demonstrated the city's longstanding vulnerability to flooding, Sandy showed that New York's buildings are even more vulnerable than previously thought. Sandy's floodwaters inundated an area that included approximately 88,700 buildings, more than half of which were located outside the 1983 floodplain boundaries that were in effect when the storm arrived. These buildings encompassed roughly 662 million square feet of space and housed more than 443,000 residents and 245,000 jobs. (See map: Comparison of 100-Year Floodplain in 1983 FIRMs and Sandy Inundation Area)

Sandy's impact is illustrative of the city's growing climate risks. For example, the 100-year floodplain, defined on recent Preliminary Work Maps (PWMs) created by FEMA, now encompasses more than 67,700 buildings, nearly twice the number of buildings in the 1983 FIRMs. In addition to the risks that the PWMs indicate these buildings now face, many of these properties also will be subject to significant new Federal flood insurance requirements.

However, even the revised FEMA flood maps do not reflect the full risk to New York City's building stock. That is because these maps are based on historical storm profiles and do not take into account potential changes in coastal storms or projected sea level rise, which, based on recent high end projections for sea level rise, could expand the size of the city's floodplain to include more than 88,000 buildings by the 2020s and more than 114,000 buildings by the 2050s (see Chapter 2, *Climate Analysis*). They also do not take into account other risks that climate change could exacerbate, including storm-related wind gusts.



That is why this chapter proposes a two-part strategy for the city's building stock that is in keeping with the overarching goals of this report—to reduce the impacts of climate change, while also enabling the city to bounce back quickly when such impacts are felt. The two-part strategy seeks to strengthen new



C

C

Ċ

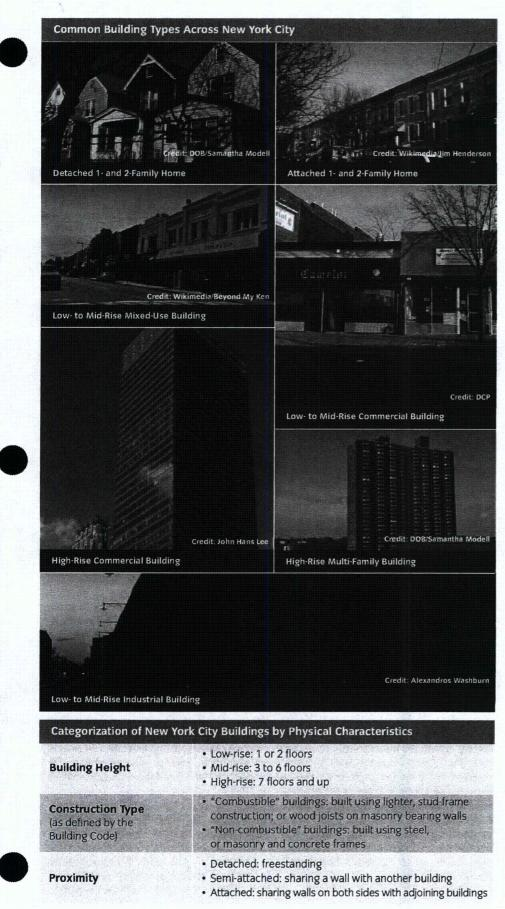
C

C

C

C

 \mathbb{D}



and rebuilt structures to meet the highest available standards and to facilitate the retrofitting of as many existing buildings as possible so that they become significantly more resilient than they are today. This approach will benefit a full range of buildings—those that are and may become vulnerable; those that are new and preexisting; those that are residential and non-residential; those that were impacted by Sandy and those that were not.

How the Building System Works

Any understanding of the vulnerabilities of New York's buildings must start with an understanding of the types of structures in the city and how they are regulated.

Structural Characteristics and Uses of New York City's Building Stock

New York City's buildings can be categorized by the following attributes, all of which are relevant for resiliency:

- physical characteristics;
- building use; and
- building age.

(See photos: Common Building Types Across New York City)

New York's buildings can be categorized by building height, construction type (as defined by the Building Code), and proximity to other structures. Building height ranges from low-rise (1 or 2 floors) to mid-rise (3 to 6 floors) to high-rise (7 floors and up). Meanwhile, there are two main construction types: so-called "combustible" buildings that are built using lighter stud-frame construction or wood joists on masonry bearing walls; and "non-combustible" buildings that use steel or masonry and concrete frames. Buildings in New York also can be characterized by their proximity to each other: they can be detached (freestanding); semi-attached (sharing a wall with another building); or attached (sharing walls on at least two sides with adjoining buildings). (See table: Categorization of New York City Buildings by Physical Characteristics)

Finally, buildings in New York also can be categorized by their age. This is a key factor because it correlates to the rules applicable at the time of the building's construction—and therefore the type of construction used.

Ever since Peter Stuyvesant instituted the first building regulations in New York in 1648 (appointing fire wardens to inspect buildings for fire hazards), the City's regulations governing the construction and the location of buildings have evolved, ensuring that new buildings meet

CHAPTER 4 | BUILDINGS

increasingly high safety standards. While this approach has improved building safety over time, the corollary of this is that many older structures in the city were built according to codes that leave them more vulnerable to extreme weather events than buildings constructed to more modern standards.

Regulatory Framework for New York City's Building Stock

Buildings in New York City are governed by a wide variety of rules and regulations. Two City agencies share primary responsibility for overseeing New York's buildings: the Department of Buildings (DOB) and the Department of City Planning (DCP).

DOB regulates construction standards to ensure safe and lawful building use. DOB accomplishes its mission by enforcing several codes and regulations, including the City's Construction Codes (of which the Building Code is a part), the Electrical Code, and the Zoning Resolution. DOB also is responsible for enforcing the New York State Multiple Dwelling Law, which governs the habitability of multi-family buildings in New York City.

DCP, meanwhile, establishes citywide regulations for building use, density, and bulk through the Zoning Resolution. DCP also initiates planning and zoning changes for individual neighborhoods and business districts to promote the orderly growth and development of the city. Any changes to the Zoning Resolution initiated by DCP require the approval of the City Planning Commission and the City Council.

In addition to DOB and DCP, many other City agencies play critical roles in overseeing New York's building stock. These include the Fire Department of New York (FDNY), the Department of Housing Preservation and Development (HPD), and the Board of Standards and Appeals (BSA). (See table: City Agencies That Regulate New York's Building Stock)

Thanks to the efforts of these agencies and others, New York has a long history of working to improve the resiliency of its buildings. For example, the building codes and land use laws enacted in the 1960s (including a new Zoning Resolution passed in 1961 as well as critical building code revisions that culminated in a new Building Code in 1968) contained many measures that, while not explicitly designed to protect buildings from climate risks, did seek to make building generally safer, and thus also had the effect of improving flood protection.

As larger buildings continued to be constructed to accommodate the city's growing population, the City amended its Building Code to increase

Agency	Regulatory Role	 Applicable Regulations Construction Codes (of which the Building Code is a part) Electrical Code Zoning Resolution New York State Multiple Dwelling Law 		
Department of Buildings (DOB)	 Regulates construction standards to ensure safe and lawful building use 			
Department of City Planning (DCP)	 Regulates building uses, density, and bulk through the Zoning Resolution Initiates planning and zoning changes for individual neighbor- hoods, as well as citywide changes, subject to the approval of the City Planning Commission and the City Council 	Zoning Resolution		
Fire Depart- ment of New York (FDNY)	 Regulates the maintenance and safe use of buildings with regard to fire hazards 	• Fire Code		
Department of Housing Preservation and Develop- ment (HPD)	 Maintains and administers basic standards for the safety and habitability of housing 	Housing Maintenance Code		
Board of Standards and Appeals (BSA)	 Adjudicates appeals of interpretations of the Zoning Resolution, as well as variances and certain special permits 	Zoning Resolution		

fire protection requirements in areas with high concentrations of residents. This resulted in heavier buildings that were constructed of non-combustible materials such as steel, concrete, and masonry—materials that also reduced vulnerability to structural damage during storm surge and flooding events. Over time, older, light-frame buildings in central portions of the city tended to be replaced by bigger, heavier buildings, while light-frame, low-density buildings remained more common on the edges of the city.

The City began actively and deliberately incorporating resiliency into its building regulations in 1983, when FEMA first released its FIRMs for New York City, which set the boundaries of the 100-year floodplain (see Chapter 2). In the FIRMs, the 100-year floodplain itself is divided into subzones that further delineate the level of risk, including V Zones, in which the physical impact of waves during flooding is expected to be greatest, and A Zones, where waves are expected to be less significant. These maps also show the associated Base Flood Elevations (BFEs), or the height to which floodwaters potentially could rise.

These maps are relevant to New York's building regulations because of the role they play in the National Flood Insurance Program (NFIP), which allows property owners to purchase flood insurance from the Federal government. First, properties in the 100-year floodplain are required to carry flood insurance, usually from the NFIP, if they are encumbered by Federally backed mortgages (see Chapter 5, Insurance). Additionally, under Federal law, if jurisdictions such as New York want their citizens to be able to purchase insurance from the NFIP, then these jurisdictions must incorporate nationally recognized flood-resistant construction standards into their own building codes. Generally, these standards apply to new and substantially improved buildings (i.e., buildings for which the cost of alteration is greater than 50 percent of their value, prior to improvement) in the floodplain. The City adopted these standards in 1983.

In addition to adhering to requirements established by the NFIP, New York City also is required to comply with a State regulation that mandates that New York City's local building codes be at least as protective as the State's own Building Code. This is relevant because, in C

C

C

C

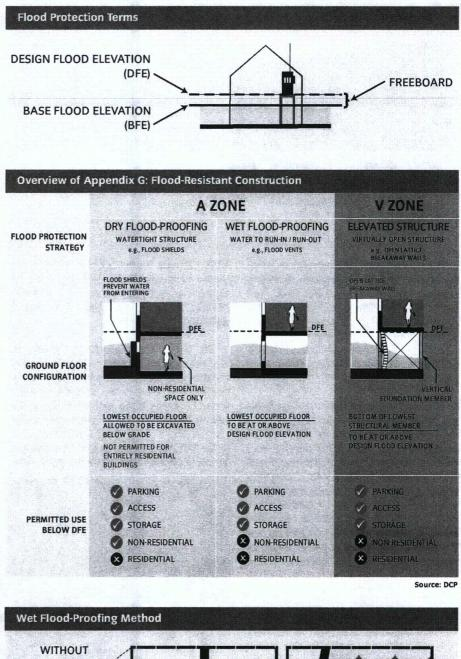
2010, New York State adopted an even higher elevation standard than was required under the NFIP, mandating that new and substantially improved buildings in the 100-year floodplain must include "freeboard"-an incremental elevation above the BFE to which a building must be flood-protected. Freeboard is one way to compensate for uncertainties relating to flood modeling and to future sea level rise. Pursuant to this State requirement, 1- and 2-family homes were required to add 2 feet of freeboard to the BFE, while most non-residential buildings were required to add one foot of freeboard. The applicable elevation, BFE plus freeboard, is referred to as the Design Flood Elevation (DFE). New York City adopted the State's standard as part of an Emergency Rule issued by DOB in January 2013. (See graphic: Flood Protection Terms)

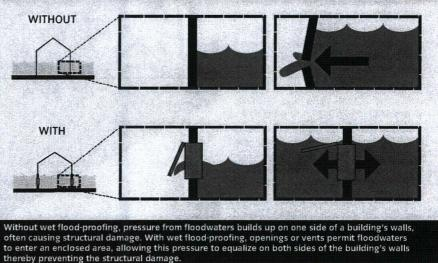
In New York City, these Federal, State, and local standards are incorporated into Appendix G of the Building Code, which outlines the flood-resistant construction techniques that are required for new and substantially improved buildings in the 100-year floodplain. Appendix G is therefore a critical tool for protecting vulnerable buildings. (See chart: Overview of Appendix G: Flood-Resistant Construction)

Pursuant to Appendix G and consistent with the standards above, in residential buildings anywhere in the 100-year floodplain, living areas are not permitted below the DFE. Only parking, building access, and storage are permitted below such elevations. For residential buildings in A Zones, any area below the DFE must be "wet flood-proofed," a technique designed to allow floodwaters to enter and leave a structure through flood openings or vents. This approach allows hydrostatic forces-the pressure exerted by the sheer weight of water-to equalize on both sides of building walls and thus prevents structures from collapsing. Residential buildings in A Zones also may comply with Appendix G by elevating their lowest floor above the DFE. (See graphic: Wet Flood-Proofing Method)

For a residential building in a V Zone, the entire structure must be elevated on piles to prevent the lateral force of waves from damaging the structure. In addition, areas below the DFE are required to be open or built with "breakaway" walls, such as non-supporting open-lattice walls, that can give way under water pressure without causing the building to collapse.

Requirements for commercial buildings differ from those of residential buildings. In A Zones, commercial buildings must have their lowest floor elevated above the DFE or be "dry floodproofed" (made watertight) below the DFE. Dry flood-proofing techniques are designed to prevent water from entering a structure (using,





72

0

0

D


 \square

0

 \supset

0

Dry Flood-Proofing Method Using Temporary Flood Shields



One method of dry flood-proofing is a temporary flood shield that can help prevent low-level flooding from entering through an opening such as a door or window.

Source: FEMA

for example, sealants, flood shields, or aquarium glass) and to strengthen structural components to resist hydrostatic forces from floodwaters. In V Zones, such dry flood-proofing of commercial uses is not permitted. Instead, as with residential buildings, the lowest occupied floor must be elevated above the DFE. (See graphic: Dry Flood-Proofing Method Using Temporary Flood Shields)


For all new and substantially improved buildings, Appendix G further requires that, regardless of intended use, flood damage-resistant materials must be used below the DFE. Such materials must be capable of withstanding direct and prolonged contact with floodwaters, without sustaining any damage that requires more than cosmetic repair. In addition, pursuant to Appendix G, mechanical equipment (electrical, heating, ventilation, plumbing, and air conditioning systems) either must be located above the DFE or, if located below the DFE, must be protected so as to prevent it from being inundated with water.

Under Mayor Bloomberg, the City has been even more aggressive about building resiliency, focusing not just on surge and flood but also on other climate risks. For example, in 2008, the Mayor and the City Council Speaker convened the Green Codes Task Force-an expert panel of architects, engineers, regulators, and other stakeholders-to recommend changes to the City's codes and regulations to make buildings more sustainable. The group's 111 recommendations included proposals to augment building standards in the 100-year floodplain to account for rising sea levels and to ensure "passive survivability"-providing residents with safe living conditions in the event of citywide utility failures. To date, 39 of the group's recommendations have been adopted by City agencies and the City Council. Meanwhile, in 2011, DCP released Vision 2020: New York City Comprehensive Waterfront Plan, a 10-year plan for the

city's 520-mile waterfront that explicitly included increasing climate resiliency as one of eight overarching goals, addressing in detail the need to consider climate risks as a part of waterfront development.

In the immediate aftermath of Sandy, the City reexamined its existing flood-resistant construction rules so that rebuilding and new construction would reflect the best available data on coastal flood risk. As a result, on January 13, 2013, in collaboration with the City Council, Mayor Bloomberg issued Executive Order 230, "An Emergency Order to Suspend Zoning Provisions to Facilitate Reconstruction in Accordance with Enhanced Flood Resistant Construction Standards." This emergency order suspended height and other zoning restrictions so that buildings could meet new advisory flood elevation standards published by FEMA in February, without being penalized under the Zoning Resolution (for example, if elevation put a structure into conflict with zoning height limitations). This measure was designed as a temporary tool so that buildings being built or retrofitted post-Sandy would be constructed safely, according to the then-best available information.

In an effort to further promote resiliency, the Mayor and the City Council Speaker convened the Building Resiliency Task Force (BRTF), an expert panel of engineers, architects, developers, and property owners, along with representatives of City government. The BRTF, which worked closely with those involved in developing this report, was charged with undertaking a comprehensive review of current code standards and proposing changes with the goal of ensuring that, going forward, buildings would be constructed to the most modern standards of resiliency. Managed by the Urban Green Council, the local chapter of the US Green Building Council, the BRTF is developing proposals that will be released in 2013. These proposals will expand upon and complement the recommendations outlined in this chapter.



A STRONGER, MORE RESILIENT NEW YORK

C

C

C

C

C