



 <b>ENERCON SERVICES, INC.</b>	<b>PROJECT REPORT</b>	No. TXUT-001-PR-019
		REV. 0
		PAGE NO. 2 of 98

PROJECT REPORT REVISION STATUS

REVISION	DATE	DESCRIPTION
0	2/8/2013	Initial Issue

PAGE REVISION STATUS

<u>PAGE NO.</u>	<u>REVISION</u>	<u>PAGE NO.</u>	<u>REVISION</u>
All	0		

APPENDIX REVISION STATUS

<u>APPENDIX NO.</u>	<u>PAGE NO.</u>	<u>REVISION NO.</u>	<u>APPENDIX NO.</u>	<u>PAGE NO.</u>	<u>REVISION NO.</u>
Figures	1-70	0	E	1-1788	0
Tables	1-15	0	F	1-40	0
A	1-22	0			
B	1-37	0			
C	1-80	0			
D	1-309	0			

**TABLE OF CONTENTS**

<b>Section</b>	<b>Page</b>
1.0 Introduction .....	5
2.0 Groundwater Gauging Activities.....	6
2.1 Manual Monthly Groundwater Gauging.....	6
2.2 Data Processing .....	6
2.2.1 Groundwater Data .....	6
2.2.2 Precipitation Data .....	6
2.2.3 Squaw Creek Reservoir Data .....	7
2.3 Groundwater Elevation Assessment .....	7
2.3.1 Regolith Wells .....	7
2.3.2 Shallow Bedrock Wells .....	7
2.3.3 Bedrock Wells .....	8
2.3.4 General Vertical Gradients .....	8
3.0 Squaw Creek Reservoir ELEVATION Assessment .....	9
3.1 Squaw Creek Reservoir Elevation Data .....	9
3.2 SCR Elevation Trends .....	10
3.3 Precipitation Data .....	11
3.4 Precipitation-SCR Elevation Assessment.....	11
4.0 CONCLUSIONS.....	12
5.0 References.....	13

**Figures**

- Figure 1: Groundwater Monitoring Well Locations
- Figure 2: MW-1200 Water Levels (3 Sheets)
- Figure 3: MW-1201 Water Levels (3 Sheets)
- Figure 4: MW-1202 Water Levels (3 Sheets)
- Figure 5: MW-1203 Water Levels (3 Sheets)
- Figure 6: MW-1204 Water Levels (3 Sheets)
- Figure 7: MW-1205 Water Levels (3 Sheets)
- Figure 8: MW-1206 Water Levels (3 Sheets)
- Figure 9: MW-1207 Water Levels (3 Sheets)
- Figure 10: MW-1208 Water Levels (3 Sheets)
- Figure 11: MW-1209 Water Levels (3 Sheets)
- Figure 12: MW-1210 Water Levels (3 Sheets)
- Figure 13: MW-1211 Water Levels (3 Sheets)
- Figure 14: MW-1212 Water Levels (3 Sheets)
- Figure 15: MW-1213 Water Levels (3 Sheets)
- Figure 16: MW-1214 Water Levels (3 Sheets)
- Figure 17: MW-1215 Water Levels (3 Sheets)
- Figure 18: MW-1216 Water Levels (3 Sheets)
- Figure 19: MW-1217 Water Levels (3 Sheets)
- Figure 20: MW-1218 Water Levels (3 Sheets)
- Figure 21: MW-1219 Water Levels (3 Sheets)
- Figure 22: Squaw Creek Reservoir Elevation (2 Sheets)
- Figure 23: NOAA Precipitation Gauge Locations
- Figure 24: SCR Elevation During the September 1986 Extreme Rainfall Event

 <b>ENERCON SERVICES, INC.</b>	<b>PROJECT REPORT</b>	<b>No. TXUT-001-PR-019</b>
		<b>REV. 0</b>
		<b>PAGE NO. 4 of 98</b>

- Figure 25: SCR Elevation During the May 1989 Extreme Rainfall Event  
Figure 26: SCR Elevation During the December 1991 Extreme Rainfall Event  
Figure 27: SCR Elevation During the July-August 1995 Extreme Rainfall Event  
Figure 28: SCR Elevation During the October 2011 Extreme Rainfall Event

### Tables

- Table 1: Groundwater Monitoring Wells Installation Details  
Table 2: CPNPP Groundwater Elevation Table – November 2006 to June 2007  
Table 3: CPNPP Groundwater Elevation Table – May 2007 to November 2007  
Table 4: CPNPP Groundwater Elevation Table – January 2008 to May 2008  
Table 5: CPNPP Groundwater Elevation Table – August 2012 to December 2012  
Table 6: Change in CPNPP Groundwater Elevations  
Table 7: Average Rate of rise in Non-Equilibrium Groundwater Monitoring Wells  
Table 8: Squaw Creek Reservoir Elevation Assessment  
Table 9: SCR Elevation Interpolated from SCR Storage Volume  
Table 10: Elevation-Precipitation Comparison - September 1986 Extreme Rainfall Event  
Table 11: Elevation-Precipitation Comparison - May 1989 Extreme Rainfall Event  
Table 12: Elevation-Precipitation Comparison - December 1991 Extreme Rainfall Event  
Table 13: Elevation-Precipitation Comparison - July-August 1995 Extreme Rainfall Event  
Table 14: Elevation-Precipitation Comparison - October 2011 Extreme Rainfall Event

- Appendix A Groundwater Field Measurement Data Sheets – 2012  
Appendix B Opossum Hollow (Glen Rose, Texas) Weather Station Precipitation Data  
Appendix C USGS Historic Squaw Creek Reservoir Website Data – 1994 to 2012  
Appendix D USGS Historic Squaw Creek Reservoir Data – 1977 to 1994  
Appendix E NOAA Weather Station Precipitation Data
  - Glen Rose, Texas
  - Rainbow, Texas
  - Cresson, Texas
  - Lippan, Texas
  - Morgan Hill, Texas
  - Chalk Mountain, Texas
Appendix F RFI HYD-12 Response and FSAR Table 2.4.12-209

 ENERCON SERVICES, INC.	<b>PROJECT REPORT</b>	No. TXUT-001-PR-019
		REV. 0
		PAGE NO. 5 of 98

## 1.0 INTRODUCTION

Groundwater monitoring wells were installed at the Luminant, Inc. (Luminant) Comanche Peak Nuclear Power Plant (CPNPP) to support determination of groundwater elevation and hydraulic gradients for the Units 3 and 4 Combined Operating License (COL) Application. A total of 47 single and clustered groundwater monitoring wells at 20 locations were installed in October 2006 in support of the COL Application groundwater investigation.

Monitoring wells were designated as follows, where XX denotes the well or cluster number with wells installed in one or more of three subsurface zones specified by letter:

- *Regolith Wells (A-zone wells)*: Regolith or undifferentiated fill monitoring wells (MW-12XXa) were installed if greater than 10 ft of saturated soil was encountered above hollow-stem auger refusal.
- *Shallow Bedrock Wells (B-zone wells)*: Shallow bedrock monitoring wells (MW-12XXb) were generally completed in the upper 40 to 65 ft of bedrock in an apparent zone of alternating stratigraphy; i.e., claystone, mudstone, limestone, and shale sequences.
- *Bedrock Wells (C-zone wells)*: Bedrock monitoring wells (MW-12XXc) were generally completed in deeper bedrock zones consisting of alternating stratigraphy and competent bedrock.

Groundwater monitoring well locations are shown in Figure 1 with installation details presented in Table 1.

Following installation, development, and surveying of the groundwater monitoring wells, the groundwater monitoring wells were gauged monthly from November 29, 2006 through November 15, 2007, to determine depth to groundwater. Due to apparent non-equilibrium conditions in some of the monitoring wells, the wells were gauged for an additional 5 months between January 23, 2008 and May 28, 2008. Based on subsequent requests from the US Nuclear Regulatory Commission (NRC) staff for additional groundwater elevation data, the wells were again gauged for an additional 5 months between August 17, 2012 and December 5, 2012.

To determine trends in the elevation of Squaw Creek Reservoir (SCR), historic data was obtained from the US Geological Survey (USGS) for Gauge Station 08091730 at Squaw Creek Reservoir, Texas (USGS 2012b).

No operable precipitation gauges with a significant recorded history are installed within the Squaw Creek Watershed above SCR. To allow for evaluation of precipitation effects on the groundwater and surface water elevations, rainfall data was obtained from several rainfall gauges surrounding the CPNPP site for selected historic extreme weather events.

This Project Report was Independently Reviewed to ensure that;

- a. Water level gauging field data has been accurately translated into the Project Report.
- b. Mathematical calculations to obtain Project Report water elevations are accurate.
- c. Approach: For Steps a and b, data shall be verified by reviewing an initial 10% sample of the data, and if errors are identified, then the verification shall be expanded to a 25%

 ENERCON SERVICES, INC.	<b>PROJECT REPORT</b>	No. TXUT-001-PR-019
		REV. 0
		PAGE NO. 6 of 98

sample. If significant errors are discovered in the 25% sample, then all data is reviewed for accuracy.

- d. Result: For Steps a and b, no errors were identified for the 10% sample.
- e. Data processing methods and references are reasonable and appropriate.
- f. Results are reasonable and consistent with input data.

## **2.0 GROUNDWATER GAUGING ACTIVITIES**

### **2.1 Manual Monthly Groundwater Gauging**

For the August 17, 2012 through December 5, 2012 gauging events, the depth to water measurements in each groundwater well monitored was measured with a groundwater interface probe to the nearest 100<sup>th</sup> foot. Prior to use, markings on the groundwater interface probe were compared to a steel tape as an accuracy check. Prior to each gauging event, a daily operation check was performed to ensure the interface probe was operational. Measurements for depth to water were then obtained from a surveyed location on each well casing, denoted by a pre-cut notch on the top of each groundwater well PVC casing.

Copies of the field data sheets from the August 17, 2012 through December 5, 2012 monthly gauging events are included as Appendix A.

### **2.2 Data Processing**

#### **2.2.1 Groundwater Data**

Depth to water measurements obtained between November 29, 2006 and November 15, 2007 are presented in the CPNPP Units 3 and 4 Final Safety Analysis Report (FSAR), Revision 3, Table 2.4.12-209 (Luminant 2012a). Depth to water measurements obtained between January 23, 2008 and May 28, 2008 were presented in the response to NRC Request for Information (RFI) HYD-20 (Enercon 2009). Depth to water and groundwater elevation information from these historical events are included for comparative analysis in Tables 2 through 4. FSAR Table 2.4.12 and the RFI HYD-12 response are included as Appendix F.

Groundwater measurements were processed in an Excel spreadsheet by subtracting the depth to water from the surveyed reference elevation to obtain the groundwater elevation above mean sea level (msl). Monthly groundwater elevations for the August 2012 to December 2012 gauging events are presented in Table 5.

Groundwater elevation vs. time graphs for each well or well cluster (MW-1200 through MW-1219) are presented as Figures 2a through 21a. Due to the interval without data collection between the May 2008 gauging event and the August 2012 gauging event, the graphs are further divided between the historic (pre-2012) gauging events (Figures 2b through 21b) and the current 2012 gauging events (Figures 2c through 21c) for clarity.

#### **2.2.2 Precipitation Data**

No operable precipitation gauging station is located at the CPNPP site; therefore, rainfall data were obtained from the National Oceanic and Atmospheric Administration (NOAA) station at Opossum Hollow (Glen Rose), Texas (WU 2012), approximately 5 miles to the south (Figure 23). Daily rainfall totals from November 29, 2006 to May 28, 2008 and from August 17, 2012 to

 <b>ENERCON SERVICES, INC.</b>	<b>PROJECT REPORT</b>	No. TXUT-001-PR-019
		REV. 0
		PAGE NO. 7 of 98

December 5, 2012 are included on the groundwater elevation vs. time graphs (Figures 2b, c through 21b, c). A copy of the Opossum Hollow, Texas, precipitation records from May 6, 2006 to December 5, 2012 are included as Appendix B.

### **2.2.3 Squaw Creek Reservoir Data**

In order to compare groundwater elevations to local surface water elevations, SCR elevation data was obtained online from the USGS for Gauge Station 08091730 at Squaw Creek Reservoir, Texas (USGS 2012b). The daily SCR elevation from November 29, 2006 to May 28, 2008 and from August 17, 2012 to December 5, 2012 is presented on Figures 22a and 22b with a comparison to daily rainfall for the same period of record (described in Section 3.2 of this report).

## **2.3 Groundwater Elevation Assessment**

Changes in groundwater elevations within the monitoring wells are presented in Table 6. The change between the last month of monitoring in 2008 (April 25, 2008 to May 28, 2008) is included to show the relative magnitude of change prior to the hiatus in monitoring. The change in water levels between May 28, 2008 and August 17, 2012, as well as the monthly change between the August 2012 measurement and December 5, 2012 are also presented and assessed in the following subsections.

### **2.3.1 Regolith Wells**

During the November 2006 to May 2008 groundwater gauging activities, all 12 regolith monitoring wells (MW-12XXa and MW-1211b) showed signs of equilibrium groundwater conditions (fluctuations in elevation without consistent rise or fall) over the monitoring period. Groundwater elevations remained relatively consistent between May 2008 and August 2012. Both MW-1211a and MW-1211b are completed in the eastern existing fill swale with overlapping screen intervals and maintained water levels at the approximate elevation of SCR, indicating that they are in hydraulic communication with SCR through the existing fill (Figure 13b).

During the most recent monitoring period (August to December 2012), groundwater elevations in the regolith wells (excepting MW-1211a and MW-1211b) showed a general declining trend, most likely due to the severe extended drought (approximately 2 years) conditions currently in experienced throughout the north Texas area.

### **2.3.2 Shallow Bedrock Wells**

During the November 2006 to May 2008 groundwater gauging activities, seven of the shallow bedrock (B-Zone) monitoring wells (MW-1201b, MW-1203b, MW-1207b, MW-1209b, MW-1212b, MW-1215b, and MW-1217b) consistently exhibited equilibrium water levels (Figures 3b, 5b, 9b, 11b, 14b, 17b, and 19b). MW-1209b maintained water levels at the approximate elevation of SCR, indicating the well is in hydraulic communication with SCR (Figure 11b).

Between May 2008 and August 2012, the above-mentioned shallow bedrock wells showed little variation in water levels with only minor fluctuations observed in 2012, indicating the wells remain at equilibrium conditions (Figures 3c, 5c, 9c, 11c, 14c, 17c, and 19c). Water levels in 3 additional wells (MW-1200b, MW-1202b, and MW-1210b, Figures 2c, 4c, and 12c) showed a slight to significant water level rise between 2008 and 2012 (2.41 to 31.30 ft change) and now show equilibrium indications (declining or fluctuating water levels since August 2012). MW-1216b exhibited a rapid rise between November 2006 and May 2008 (average 16.07 ft/yr rise, Figure 18b), a significant reduction in the rate of rise between 2008 and 2012 (average 0.91 ft/yr

 <b>ENERCON SERVICES, INC.</b>	<b>PROJECT REPORT</b>	No. TXUT-001-PR-019
		REV. 0
		PAGE NO. 8 of 98

rise), and then a rapid rise between August and December 2012 (Figure 18c). While still exhibiting a general increase in water level, it is expected MW-1216b is most likely at equilibrium conditions.

The four remaining shallow bedrock wells (MW-1204b, MW-1205b, MW-1206b, and MW-1213b) showed a slight to moderate water level rise between 2008 and 2012 (6.70 to 21.23 ft change) (Figures 6b, 7b, 8b, and 15b). Water levels within these four wells have continued to exhibit a slow, steady rise in water level between August and December 2012 (Figures 6c, 7c, 8c, and 15c); however, all four wells show a slowing trend in the average groundwater rate of rise (calculated in average ft per year) from the historic (pre-2012) gauging events to the current monitoring period (Table 7). Although still rising, the slowing trend in water level rise shows these wells are nearing equilibrium conditions.

The average rate of rise in the wells exhibiting non-equilibrium conditions for the historic (pre-2012), May 2008 to August 2012 monitoring hiatus, and the August to December 2012 monitoring period is presented in Table 7.

### **2.3.3 Bedrock Wells**

During the November 2006 to May 2008 groundwater gauging activities, one bedrock (C-Zone) monitoring well (MW-1205c) remained dry for the entire monitoring period (Figure 6). The remaining 14 bedrock monitoring wells exhibited steady increases in water levels with no indications of equilibrium conditions within the well.

MW-1205c remained dry during the May 2008 to August 2012 monitoring hiatus and for the 2012 gauging period. Between May 2008 and August 2012, all other bedrock wells showed a slight to significant water level rise (2.70 to 28.60 ft change); however, water levels in 2 wells (MW-1207c, and MW-1209c; Figures 9c and 11c) have shown declining or fluctuating water levels since August 2012 and indicate equilibrium conditions. In particular, MW-1209c has equalized to the water level in MW-1209b and SCR, noting a hydraulic connection between the near-shore weathered bedrock and SCR in this vicinity.

Water levels within the remaining 12 bedrock wells have continued to exhibit a slow, steady rise in water level between August and December 2012 with no indications of equilibrium conditions.

None of the bedrock monitoring wells shows a correlation between precipitation events and change in the rate of increases in water level within the well.

### **2.3.4 General Vertical Gradients**

Hydraulic heads observed at the site primarily decrease downwards, indicating downward vertical gradients in the subsurface materials underlying the site. Figures 2a through 21a present the water levels for each well, with the position of each well screen and approximate elevations of the various stratigraphic units intersected by the well. Gradients are downward from the regolith into the Engineering "A" bedrock at all but one location (Section 2.3.2). Gradients are also downward from the Engineering "A" bedrock unit into the Engineering "B" bedrock unit. Similarly, hydraulic gradients from the shallow bedrock of Engineering "A" and "B" units to the deeper bedrock within the Glen Rose (identified as Engineering "C-F") are consistently downward.



 <b>ENERCON SERVICES, INC.</b>	<b>PROJECT REPORT</b>	No. TXUT-001-PR-019
		REV. 0
		PAGE NO. 9 of 98

### 3.0 SQUAW CREEK RESERVOIR ELEVATION ASSESSMENT

SCR is directly adjacent to the CPNPP Units 3 and 4 site and forms a downgradient hydraulic boundary for groundwater flow. Normal pool elevation is approximately 775 ft msl with a minimum operating level for CPNPP Units 1 and 2 of 770 ft msl (Luminant 2012b); however, a maximum reported elevation of 779.14 ft msl occurred on December 19, 1991 during an extreme rainfall event (NOAA 2012b).

In order to determine a conservative downgradient boundary elevation for the groundwater pathway and maximum groundwater elevation evaluation, SCR elevations and precipitation data were used to assess the relationship between extreme rainfall events and SCR elevations as well as the duration of elevated SCR water levels.

#### 3.1 Squaw Creek Reservoir Elevation Data

Construction for Squaw Creek Dam began on November 17, 1974, and was completed on June 16, 1977. Squaw Creek Dam and appurtenant structures consist of a 4360 ft long earthfill embankment with a maximum height of 159 ft and a crest elevation of 796 ft. The service spillway is an uncontrolled concrete ogee type located between the right (southwest) end of the embankment and abutment. The crest of the main spillway is at elevation 775 ft msl with an emergency spillway crest elevation of 783 ft msl. The service outlet structure consists of a concrete tower housing three gate-controlled outlets with invert elevations of 764 ft, 715 ft and 666.5 ft. The 30-in diameter low-flow outlet has an invert elevation of 653 ft. All discharges from the outlet tower pass through a six-foot diameter concrete-encased conduit, released downstream of the embankment (Luminant 2012a, Section 2.4.1.2.3.4).

Deliberate impoundment began in February 1977. Normal full pool elevation (first measured instance above 775 ft msl) was reached on May 3, 1979 (USGS 2012b). A summary of SCR construction and dam data are presented in Table 8.

The USGS maintains an elevation gauging station (USGS Gauge 08091730) on the downstream side of the dam outlet tower (USGS 2012b). Daily data on SCR pool elevation for this evaluation was obtained from two sources:

- Data after October 1, 1994 were obtained from the USGS via the online National Water Information System (NWIS) Web Interface (USGS 2012a). Daily elevation data were retrieved for the period from October 1, 1994 to December 5, 2012 (final date of groundwater elevation measurements). The maximum recorded daily data from the downloaded records were used in this assessment. Data downloaded from the USGS NWIS Web Interface are included as Appendix C.
- Data prior to October 1, 1994 were provided by the USGS via email (USGS 2012b) in the form of tabulated daily storage volume observations for each water year from 1977 to 1994 (October 1 to September 30). Capacity tables were also included, which correlated reservoir storage volume to SCR pool elevation. These capacity tables have been summarized and extrapolated in Table 9 to approximate the change in SCR elevation for each 100 acre-ft of storage change from 773 ft msl to above the maximum recorded elevation of 779.14 ft msl. Data received from the USGS are included as Appendix D.

 <b>ENERCON SERVICES, INC.</b>	<b>PROJECT REPORT</b>	No. TXUT-001-PR-019
		REV. 0
		PAGE NO. 10 of 98

The data retrieved from both sources described above provides a record of daily SCR elevations from the start of impoundment to December 5, 2012. For the period between May 3, 1979 (date of first elevation above 775 ft msl) and December 5, 2012, there have been 12,270 total days. During that time frame, only 79 data points were noted as missing from the records, resulting in only a 0.64% loss in data.

### 3.2 SCR Elevation Trends

To determine the normal operating history of SCR, the daily elevation data (USGS 2012a, USGS 2012b) were reviewed to assess the number of days and duration above normal pool elevation. This assessment only considers the data following the initial full pool date (May 3, 1979; date SCR elevation first exceeded 775 ft msl) to the last groundwater gauging event on December 5, 2012. These results are summarized in Table 8 and discussed below:

- Since the initial full pool date, there has been no recorded SCR elevation below 772 ft msl.
- SCR elevation was reported below 773 ft msl a total of 546 days, or 4.48% of the recorded data days.
- SCR elevation was reported below 774 ft msl a total of 3493 days, or 28.7% of the recorded data days.
- SCR elevation was reported below 775 ft msl a total of 7333 days, or 60.2% of the recorded data days; only 39.8% of the time has SCR elevation been above 775 ft msl.
- SCR elevation was reported below 775.5 ft msl a total of 11,557 days, or 94.8% of the recorded data days. Therefore, the normal operating level of SCR is usually below 775.50 ft msl with a significant amount of time below 775 ft msl.
- SCR elevation was reported above 775.5 ft msl a total of 634 days, or 5.2% of the recorded data days. The longest recorded duration above 775.5 ft msl was 28 days between January 9, 2012 and February 5, 2012.
- SCR elevation was reported above 776 ft msl a total of 129 days, or 1.06% of the recorded data days. The longest recorded duration above 776 ft msl was 12 days between April 26, 1990 and May 7, 1990.
- SCR elevation was reported above 777 ft msl a total of 20 days, or 0.16% of the recorded data days. The longest recorded duration above 777 ft msl was 5 days between June 26, 2006 and June 30, 2006.
- SCR elevation was reported above 778 ft msl only one day, or 0.01% of the recorded data days. This occurred on December 19, 1991 during an extreme rainfall event across north central Texas. This event also produced the maximum recorded SCR elevation of 779.14 ft msl at 11 am on December 19, 1991. The water level was above 779 for less than a day and quickly receded below 778 ft msl.

The above assessment shows that SCR elevations are normally below 775.5 ft msl with occasional and short-lived excursions above 775.5 ft msl. This elevation is below the

 ENERCON SERVICES, INC.	<b>PROJECT REPORT</b>	No. TXUT-001-PR-019
		REV. 0
		PAGE NO. 11 of 98

groundwater elevations observed in the regolith wells (with the exception of MW-1211a and MW-1211b, completed in the existing fill of the eastern swale). MW-1209b (shallow bedrock well) has equalized at the approximate elevation of SCR and appear to be influenced by SCR water levels. MW-1209 is located approximately 150 feet from the SCR shoreline. Other shallow bedrock wells near the SCR shoreline (MW-1206b and MW-1212b) typically have water levels approximately 8 to 17 ft higher than SCR elevations.

### 3.3 Precipitation Data

As discussed in Subsection 2.2.2, there is no operable precipitation gauging station at the CPNPP site. The previously discussed Opossum Hollow precipitation station provides historic data to May 2006 only; therefore, additional data were requested from the NOAA National Climate Data Center (NCDC).

There are no precipitation gauging stations with a significant recorded history located in the Squaw Creek Watershed (Figure 23); therefore, data were obtained from six NOAA weather stations surrounding the Squaw Creek Watershed and CPNPP (NOAA 2012). Data from these six stations are presented in Appendix E.

Intense storms in North Central Texas tend to be concentrated in small area storm cells and rainfall amounts can vary widely within a short distance; therefore, with the lack of a gauge within the watershed, assessing the data from areas surrounding the site may give a general insight as to the rainfall and storm events in the vicinity of the site which may possibly influence water levels within SCR.

### 3.4 Precipitation-SCR Elevation Assessment

To determine if extreme rainfall events have a significant effect on SCR elevation, rainfall data from the six NOAA weather stations were reviewed to find the most extreme precipitation events recorded at these stations. Rainfall and SCR elevations were compared for 21 days surrounding the main rainfall event to assess both SCR response prior to, during, and after the event. Five extreme rainfall events, which represent the five highest rainfall events since the initial full pool date, were chosen for this assessment. These five events are discussed below and shown in Figures 24 through 28:

#### ***September 1986 (Table 10, Figure 24)***

Very little rainfall (less than 0.20 inches) was recorded by the surrounding gauges prior to the main storm event starting on September 3, 1986. The Glen Rose station recorded a one-day rainfall total of 6.90 inches. Surrounding gauges recorded between 1.53 and 5.25 inches. SCR elevation was below 774 ft msl prior to the storm event and rose to a maximum of 775.19 ft msl by September 8, 1986 before receding.

#### ***May 1989 (Table 11, Figure 25)***

Occasional light to moderate rainfall was recorded prior to the main storm event starting on May 18, 1989. The Glen Rose station recorded a one-day rainfall total of 5.92 inches. Surrounding gauges recorded between 0.15 and 5.63 inches. The Rainbow station recorded a daily rainfall total of 5.75 inches on May 20, 1989 with no recorded precipitation at any other station. SCR elevation was 775.38 ft msl prior to the storm event and rose to a maximum of 777.73 ft msl during the event before receding to below 776 ft msl by May 22, 1989.

 ENERCON SERVICES, INC.	<b>PROJECT REPORT</b>	No. TXUT-001-PR-019
		REV. 0
		PAGE NO. 12 of 98

***December 1991 (Table 12, Figure 26)***

Known as the 1991 Christmas Floods, occasional light to moderate rainfall was recorded several days prior to the main storm event starting on December 18, 1991. The Glen Rose station recorded a one-day rainfall total of 7.14 inches. Surrounding gauges recorded up to 4.80 inches over the next two days. SCR elevation was 775.22 ft msl prior to the storm event and rose to a maximum of 779.14 ft msl at 11 am on December 19, 1991 (historic maximum recorded SCR elevation), then subsequently receded to below 776 ft msl by December 27, 1991.

***July-August 1995 (Table 13, Figure 27)***

Occasional light rainfall was recorded prior to the main storm event starting on July 31, 1995. The Glen Rose station recorded a one-day rainfall total of 8.48 inches (maximum one day precipitation total). Surrounding gauges recorded between 0.32 and 7.55 inches with rainfall totals up to 6.90 inches over the next two days. SCR elevation was 775.09 ft msl prior to the storm event and rose to a maximum of 776.93 ft msl on August 2, 1995 and then receded to below 776 ft msl by August 6, 1995.

***October 2011 (Table 14, Figure 28)***

Occasional light rainfall was recorded several days prior to the main storm event starting on October 8 to 9, 2011. The Glen Rose station recorded a one-day rainfall total of 3.31 inches with surrounding gauges recording up to 6.10 inches the following day. SCR elevation was 775.45 ft msl prior to the storm event and only rose to a maximum of 775.59 ft msl before receding.

Based on the above assessments, it appears extreme storm events do have an effect on SCR elevations during the storm event; however, the rise in SCR level is relatively short-lived and water elevation returns to approximately normal operating levels within a few days, depending on the storm conditions (Figures 24 through 28).

**4.0 CONCLUSIONS**

The additional groundwater gauging activities in 2012 show that most of the intermediate (shallow bedrock or 'b' series) wells are at equilibrium. Many of the deep bedrock wells ('C-Zone) exhibit only very slow rises (in the tenths to hundredths of a foot per month) in water level, indicating that these wells are likely approaching equilibrium conditions. With the exception of one well pair (MW-1216a and MW-1216b), ground water levels at CPNPP Units 3 and 4 continue to show a downward hydraulic gradient based on lower groundwater elevations in deeper wells of each clustered well group.

Based on the results of this assessment, further short-term (monthly) groundwater gauging is not warranted. It is concluded that additional measurements of the pre-construction monitoring well groundwater levels will not result in additional, significant data.

The assessment of SCR water levels provides a basis for the conservative operating level for SCR to be used in the groundwater modeling calculations. Based on the review of the historical elevation data and extreme rainfall event comparison, normal SCR elevations tend to be below 775 ft msl with occasional and short-lived excursions above 775.5 ft msl due to rainfall events. The data further indicate that water levels in SCR do not affect groundwater elevations within the shallow bedrock except in the close proximity, near shore weathered zones and the existing swale fill below the elevation of SCR.

 ENERCON SERVICES, INC.	<b>PROJECT REPORT</b>	No. TXUT-001-PR-019
		REV. 0
		PAGE NO. 13 of 98

**5.0 REFERENCES**

(Enercon 2009) Enercon Services, Inc., Response to NRC Request for Information HYD-12, ADAMS Accession numbers ML093290471 and ML093290472, 4/22/2009.

(Luminant 2012a) Luminant Inc., "Comanche Peak Nuclear Power Plant Units 3 and 4 – Combined License Application, Part 2: Final Safety Analysis Report," Revision 3, June 2012.

(Luminant 2012b) Luminant Inc., Abnormal Conditions Procedure Manual, Acts of Nature, Section 4.0, Revision 13, 6/14/2012.

(NOAA 2012) National Oceanic and Atmospheric Administration, National Climate Data Center, Map and Application Search, <http://www.ncdc.noaa.gov/oa/climate/climatedata.html#daily>, Accessed 11/19/2012.

(USGS 2012a) Personal Communication, email from Mr. Roger K. Trader, United States Geological Survey, to Mr. Randall N. Lantz, Enercon Services, Inc., Squaw Creek Reservoir Daily Observations, 1977 to September 1994, received 11/14/2012.

(USGS 2012b) "USGS National Water Information System, USGS 08091730 Squaw Ck Res nr Glen Rose, TX, Website, [http://waterdata.usgs.gov/tx/nwis/dv?referred\\_module=sw&site\\_no=08091730](http://waterdata.usgs.gov/tx/nwis/dv?referred_module=sw&site_no=08091730), Accessed 12/06/2012.

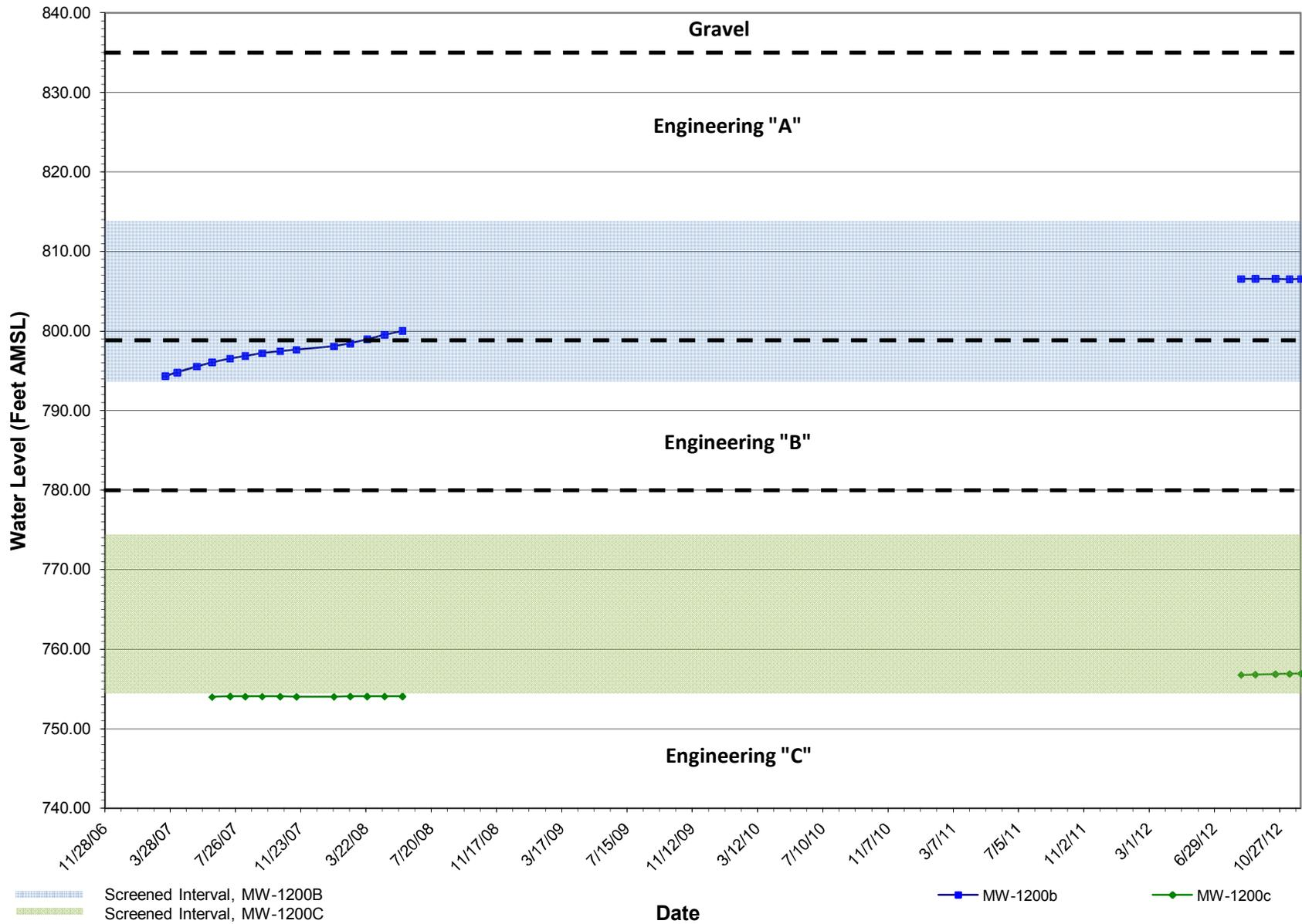
(WU 2012) Weather Underground, Glen Rose, TX weather station, weather data for period May 6, 2006 to December 6, 2012. Website, <http://www.wunderground.com/weatherstation/WXDailyHistory.asp?ID=KTXGLENR1&graphspan=custom&month=5&day=6&year=2006&monthend=12&dayend=6&yearend=2012&format=1>, Accessed 12/6/2012.

## Figures

**Figure 1**  
**CPNPP Monitoring Well Locations**



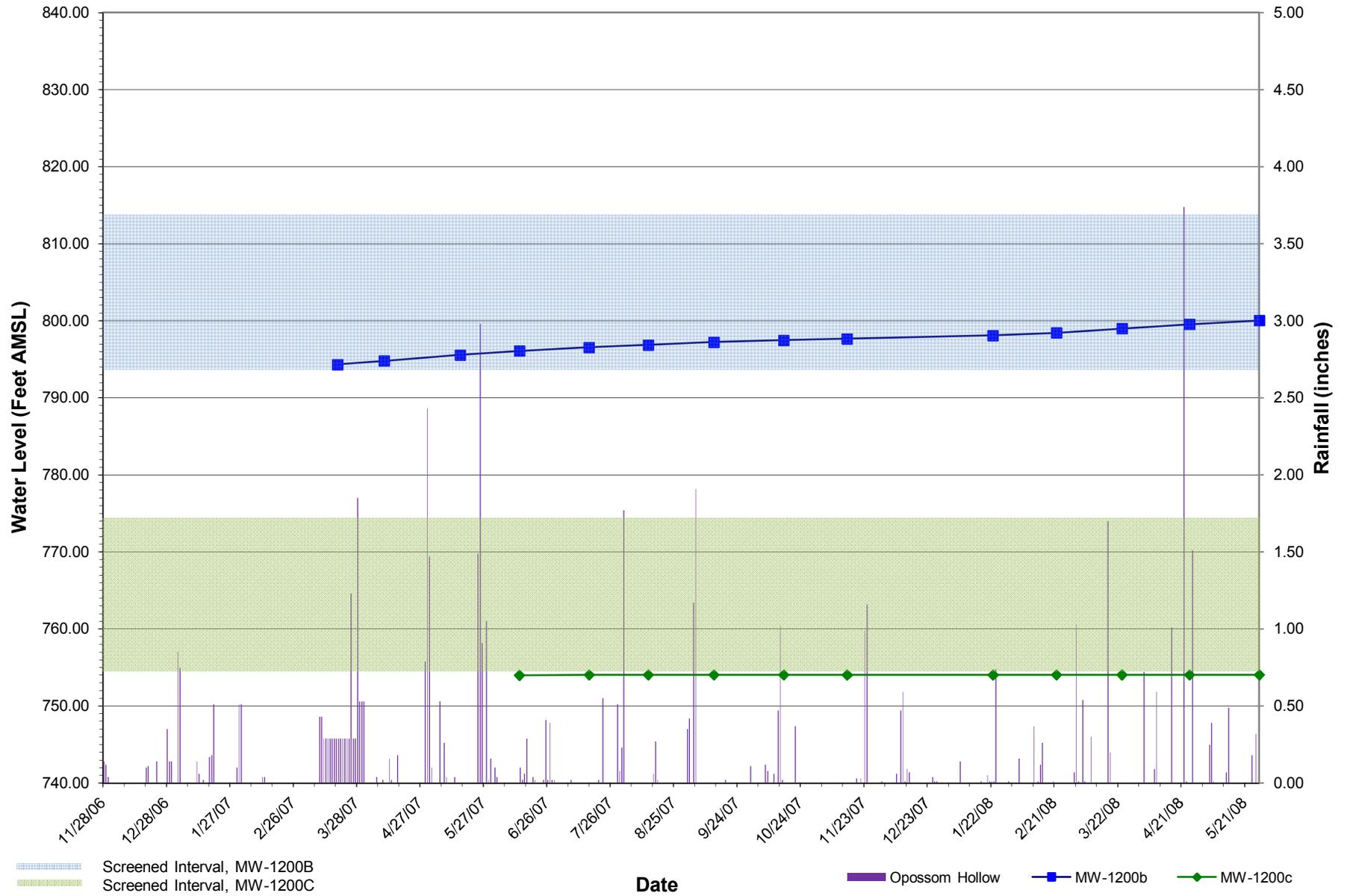
**Figure 2a**  
**MW-1200 Water Levels**



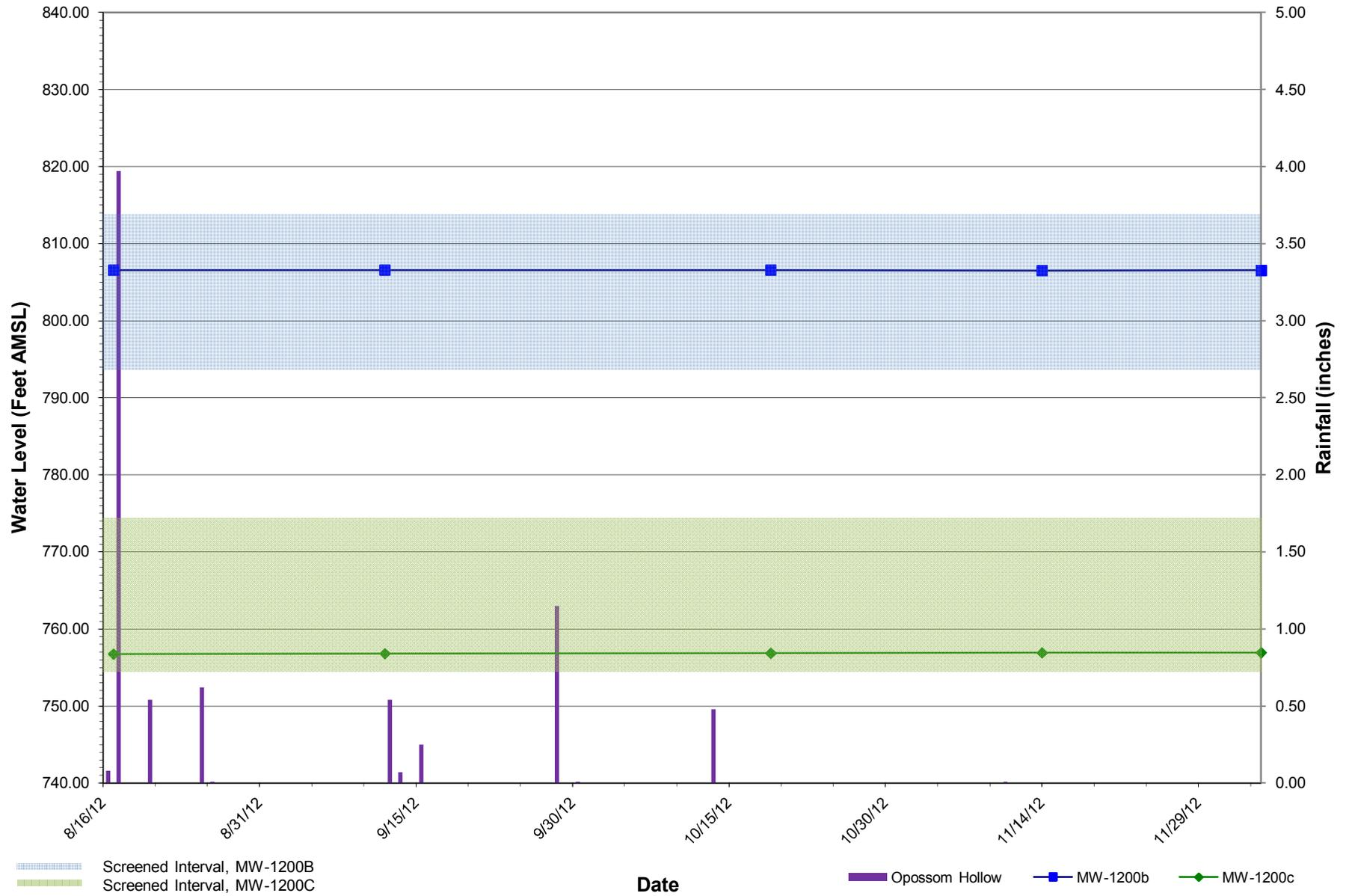
Stratigraphic elevations are approximate.



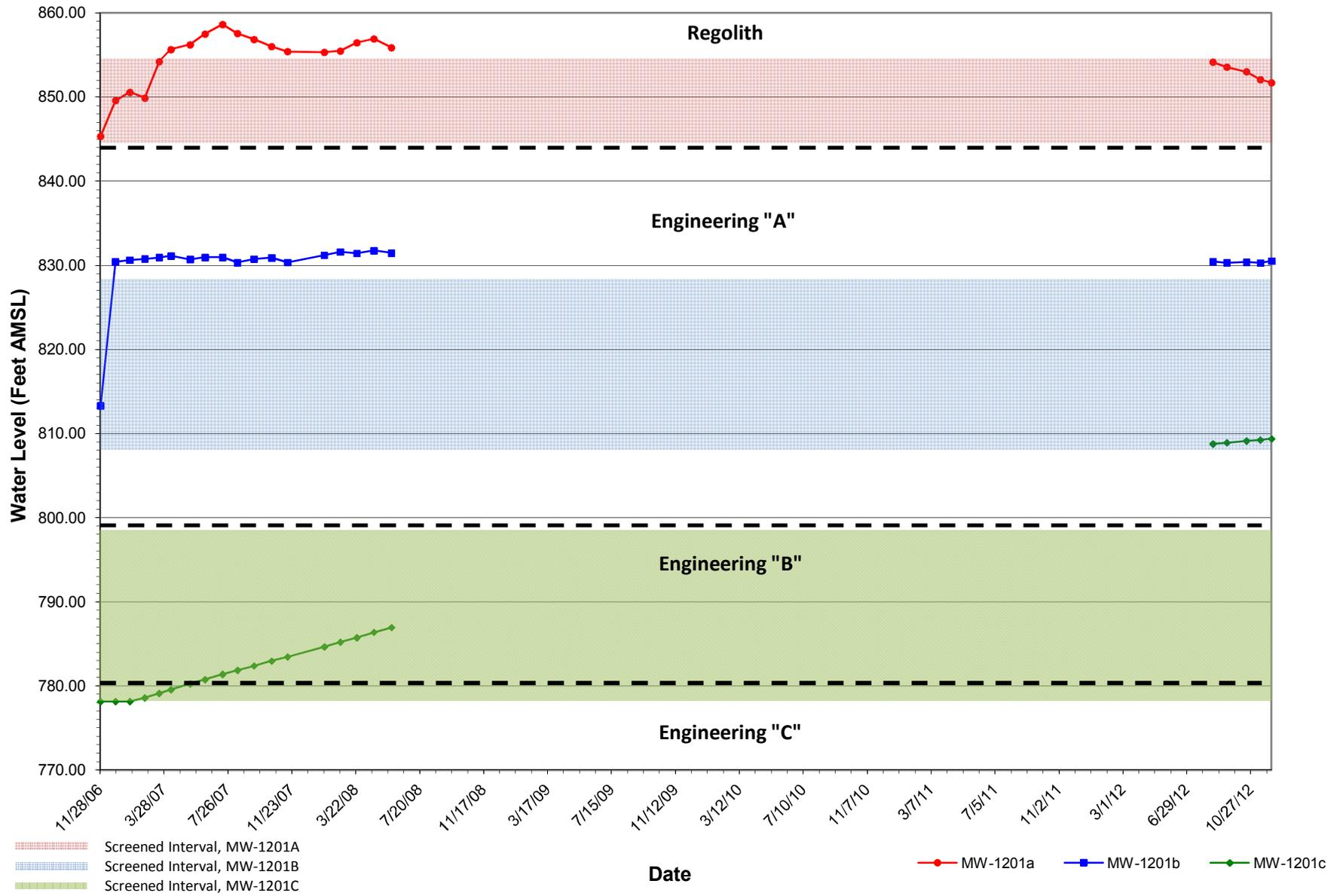
**Figure 2b**  
**MW-1200 Water Levels (2006 to 2008)**



**Figure 2c**  
**MW-1200 Water Levels (2012)**

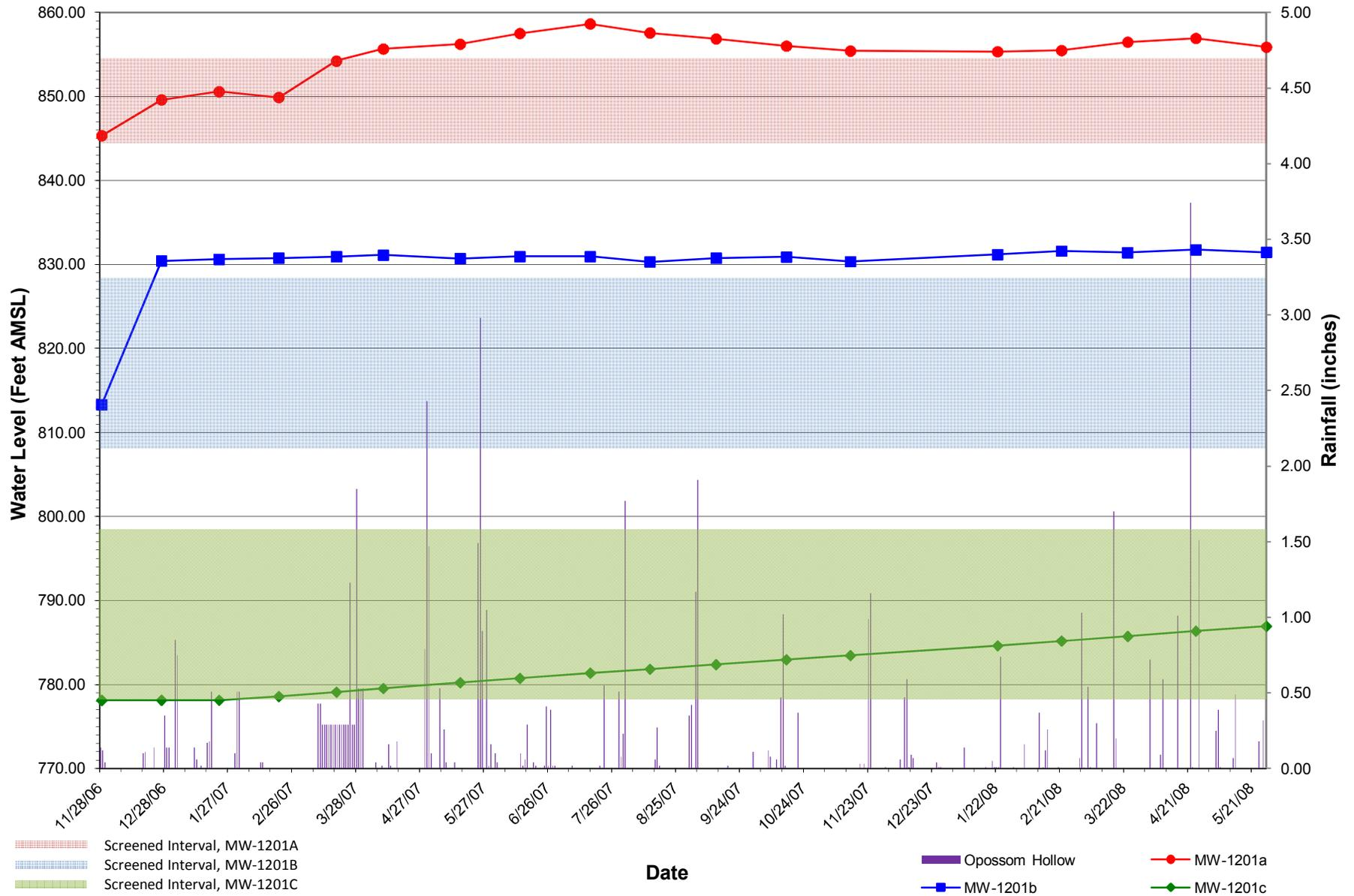


**Figure 3a**  
**MW-1201 Water Levels**

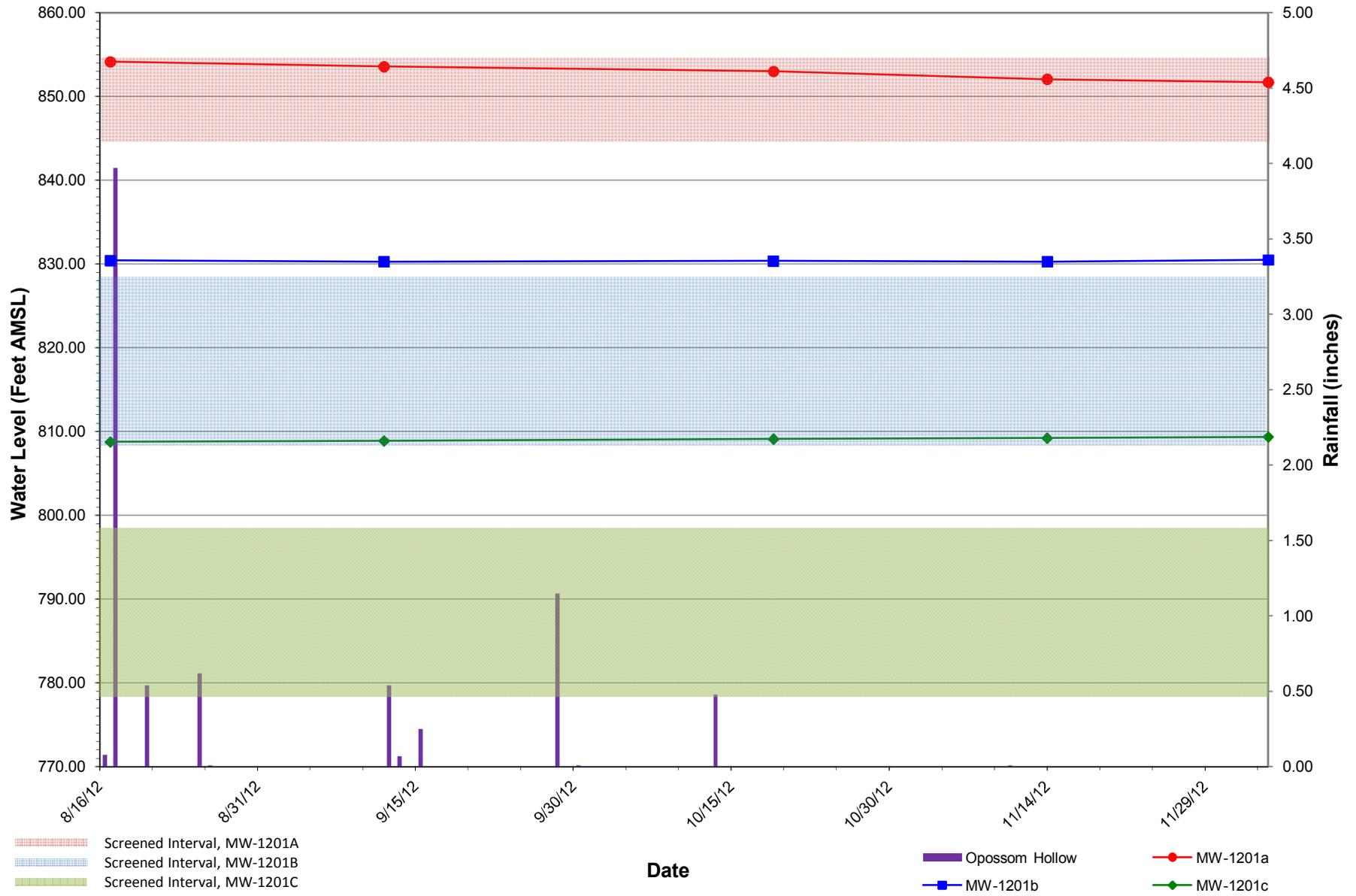


Stratigraphic elevations are approximate.

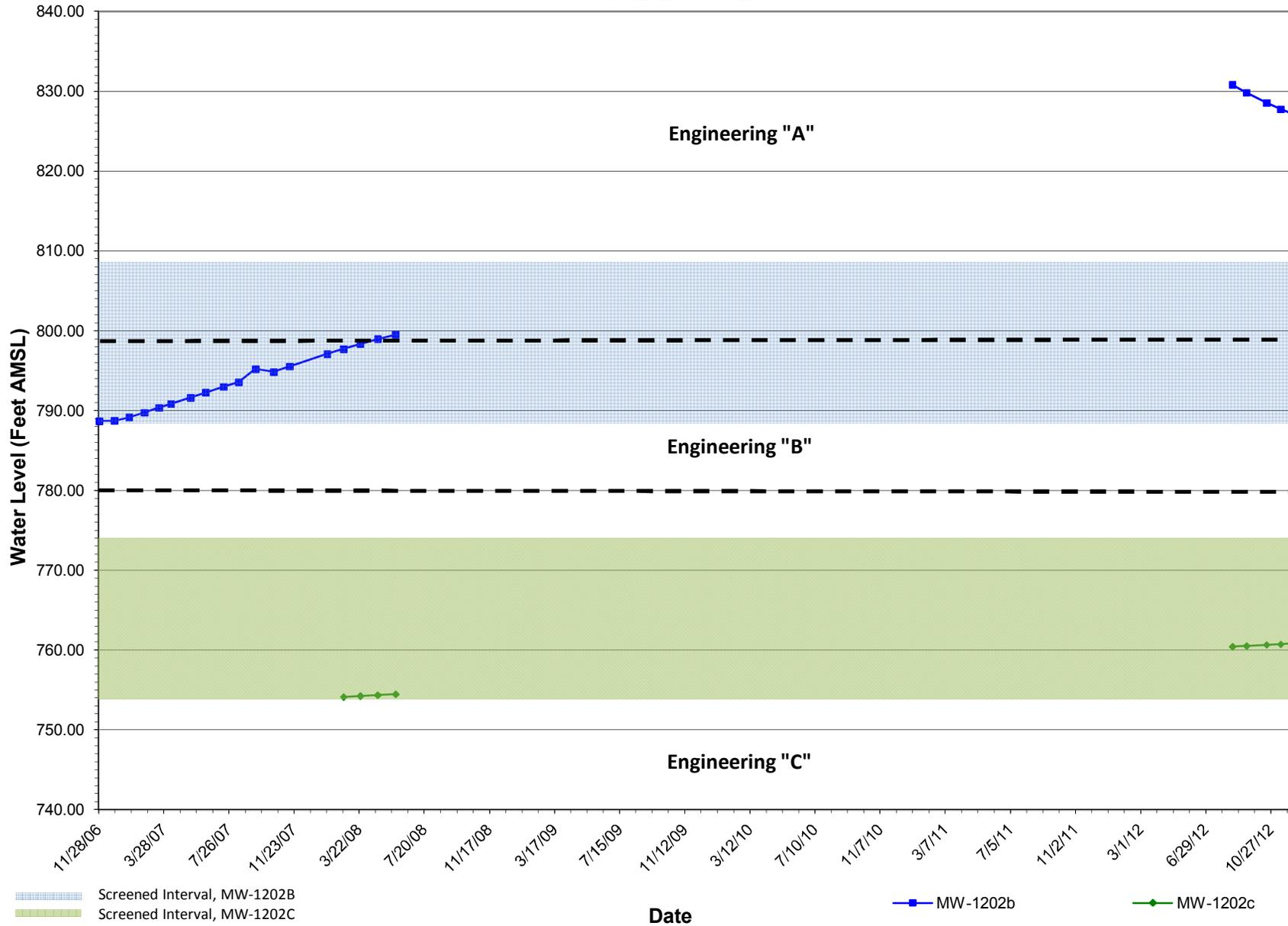
Figure 3b  
MW-1201 Water Levels (2006 to 2008)



**Figure 3c**  
**MW-1201 Water Levels (2012)**

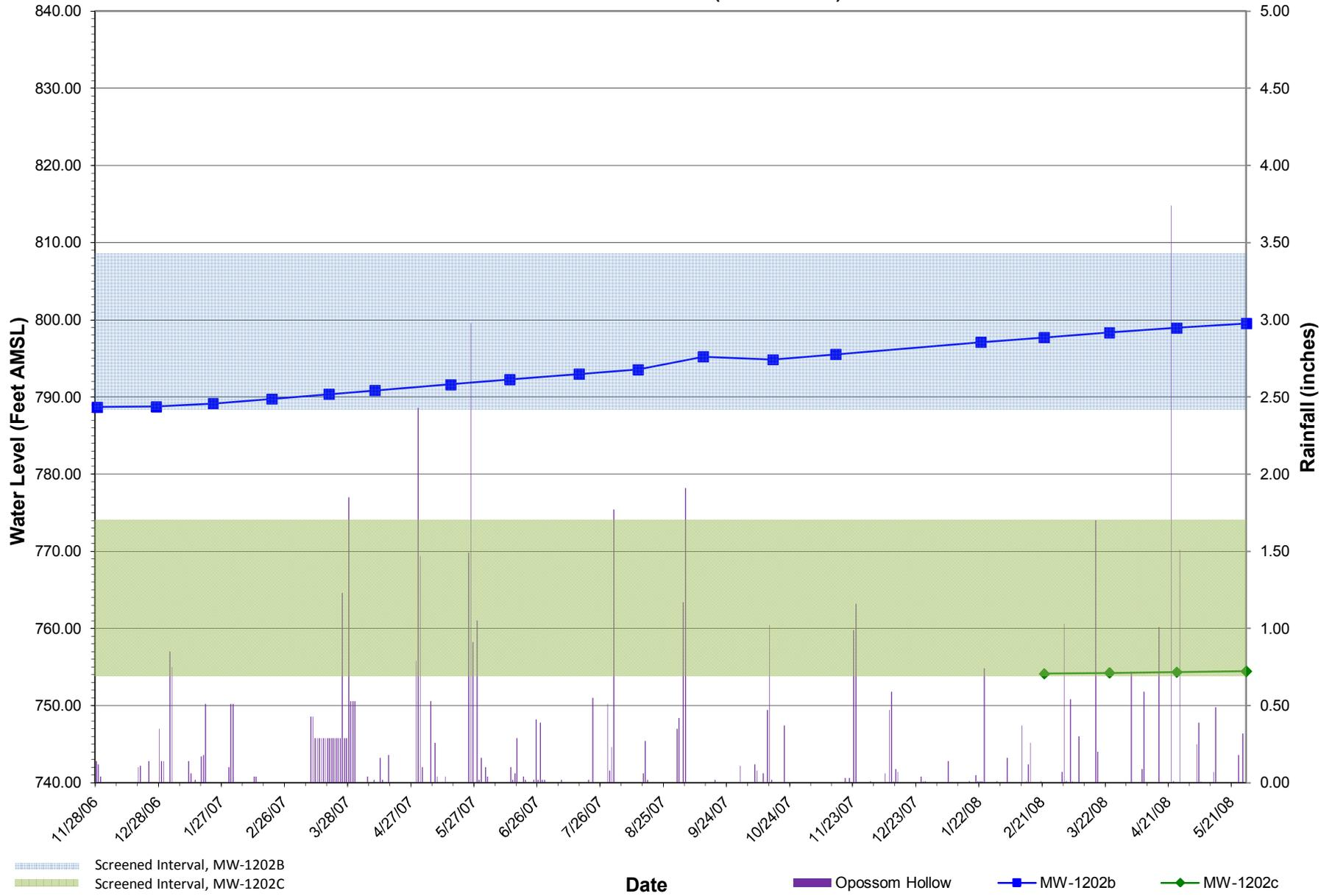


**Figure 4a**  
**MW-1202 Water Levels**

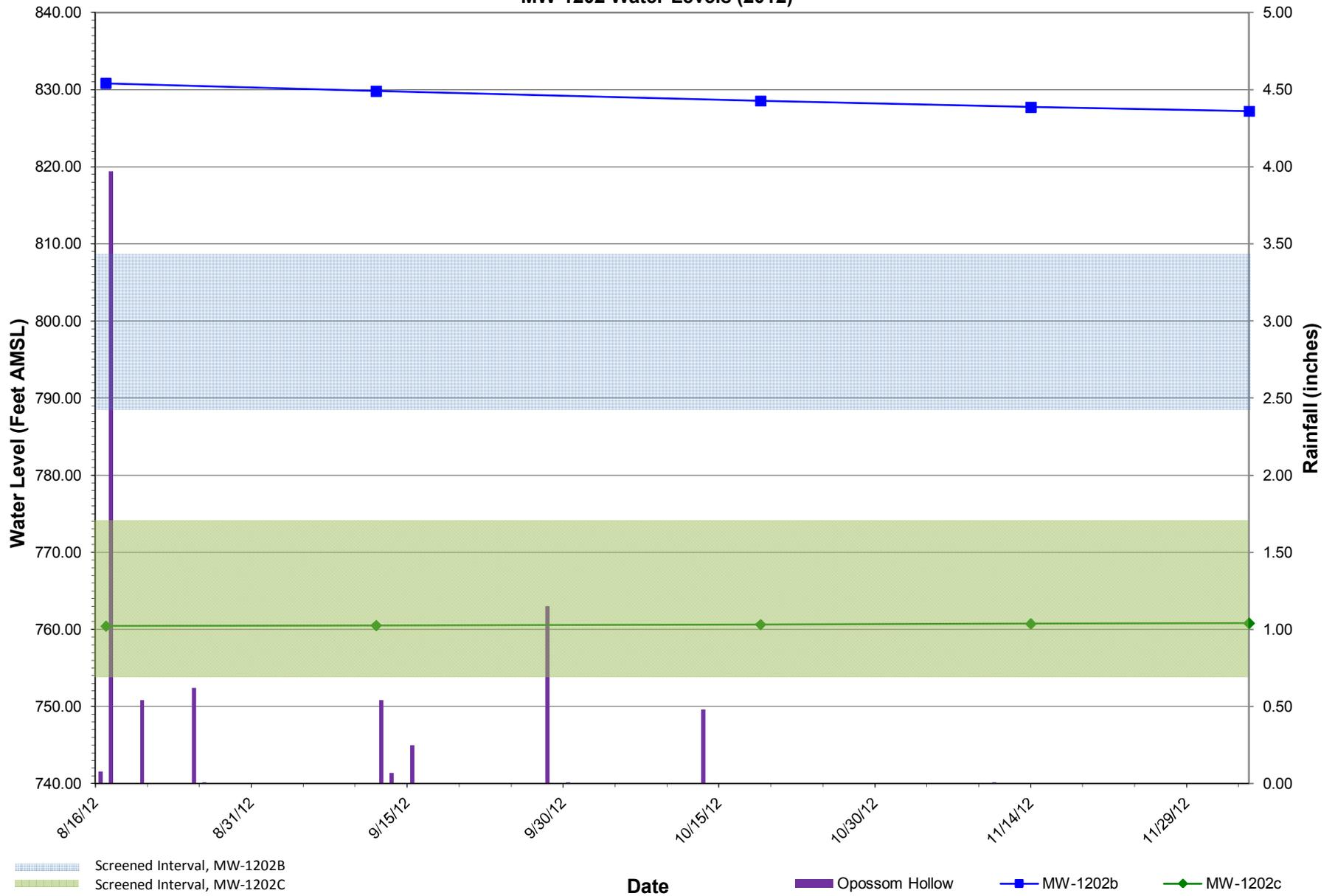


Stratigraphic elevations are approximate.

Figure 4b  
MW-1202 Water Levels (2006 to 2008)

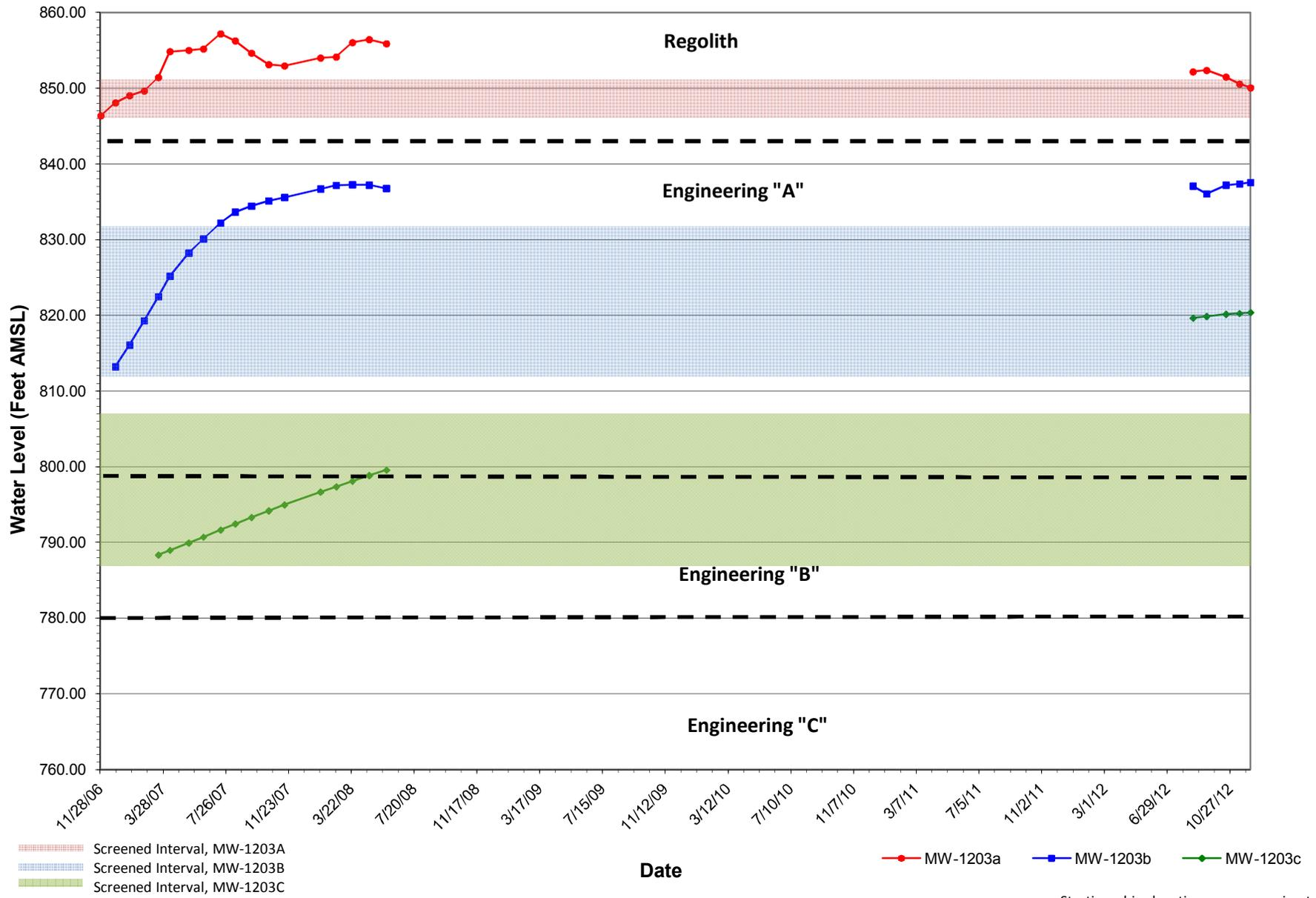


**Figure 4c**  
**MW-1202 Water Levels (2012)**



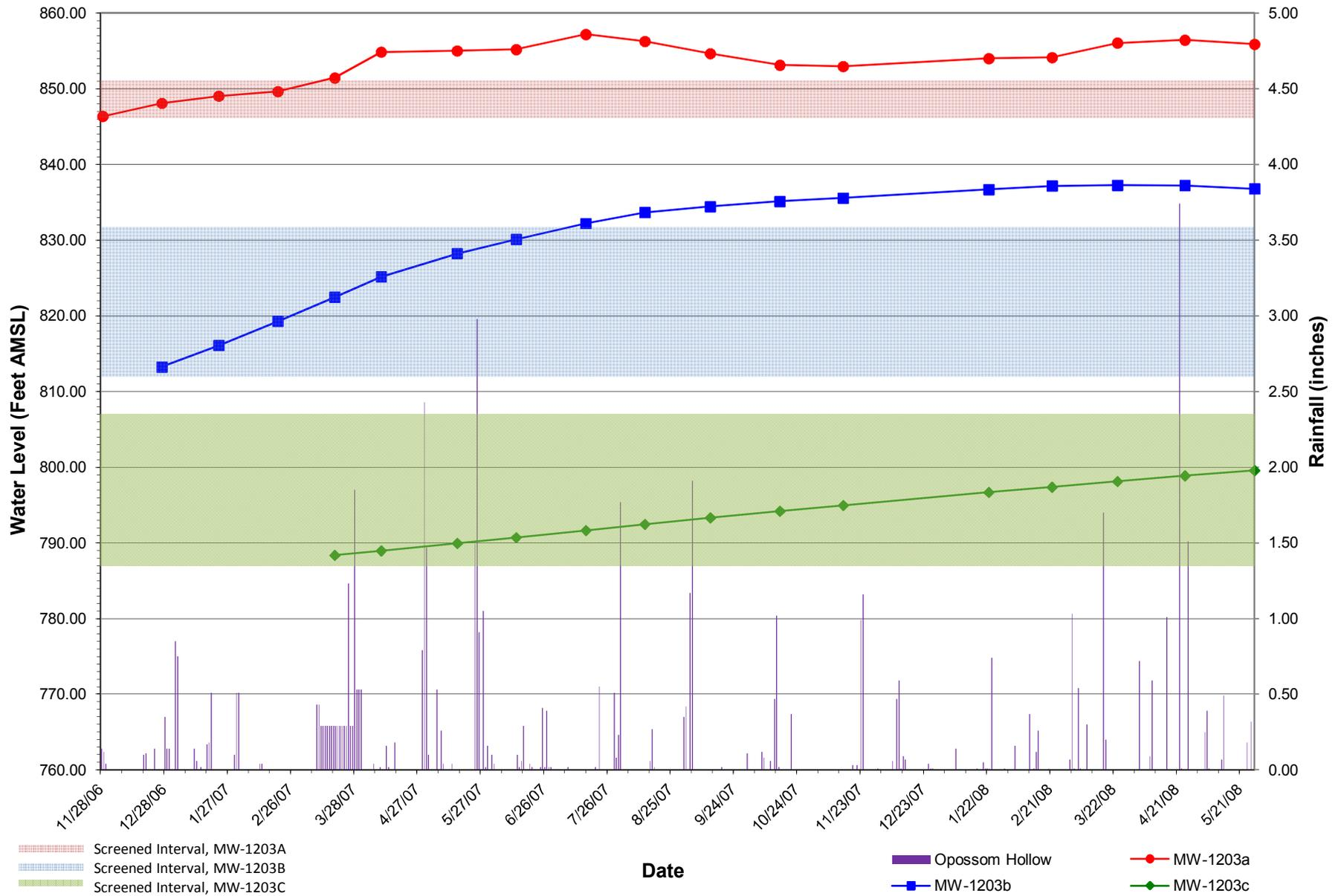


**Figure 5a**  
**MW-1203 Water Levels**

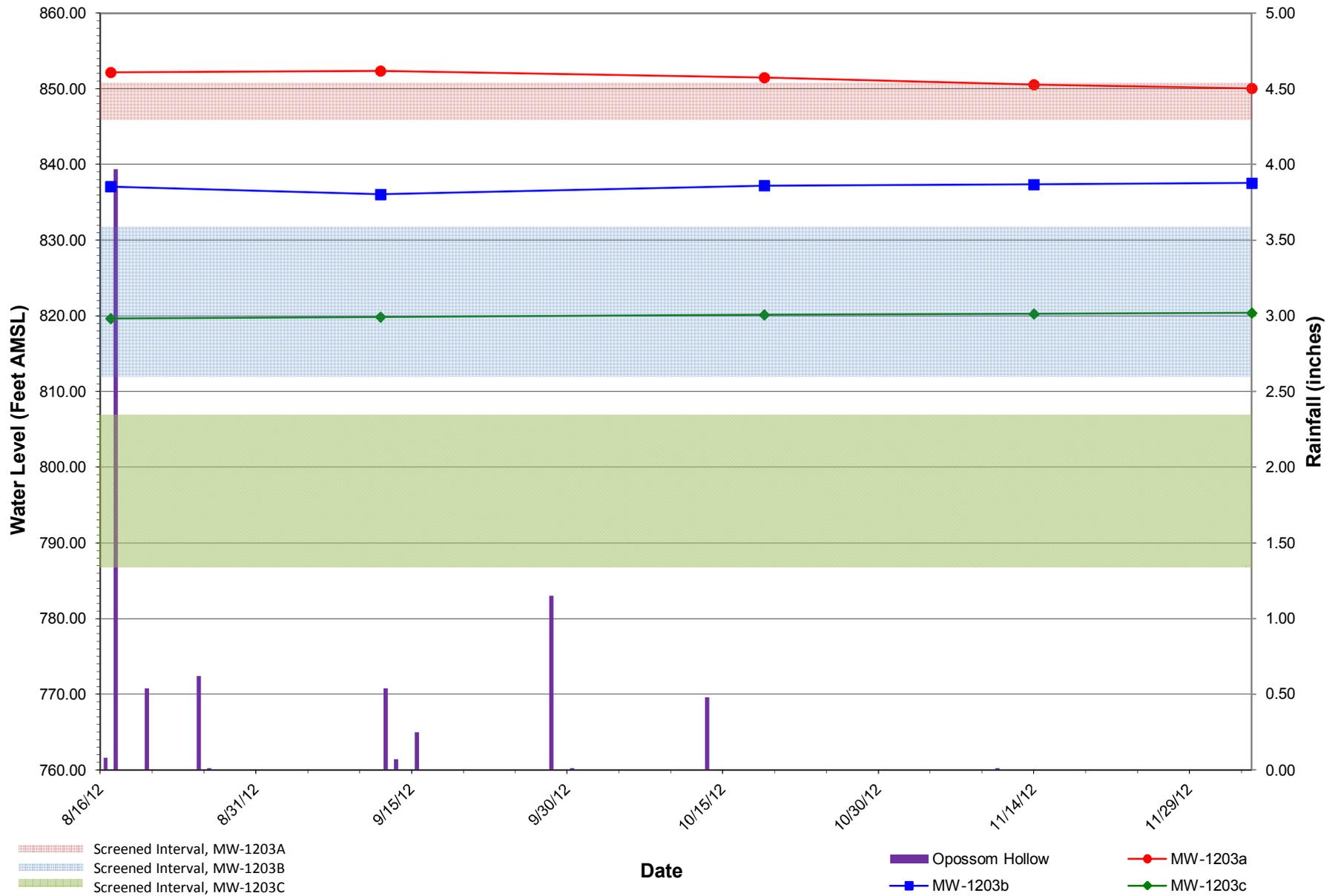


Stratigraphic elevations are approximate.

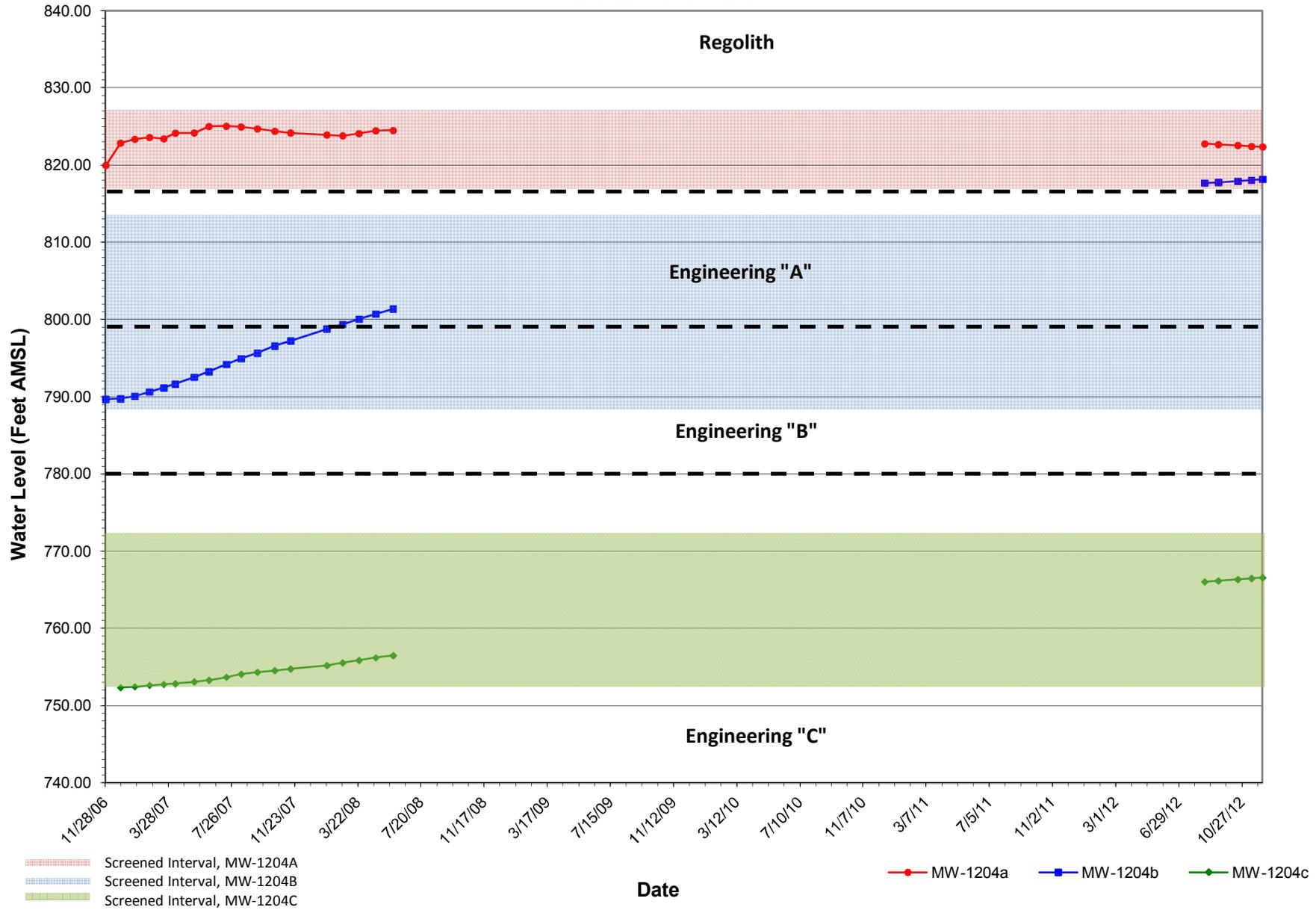
**Figure 5b**  
**MW-1203 Water Levels (2006 to 2008)**



**Figure 5c**  
**MW-1203 Water Levels (2012)**

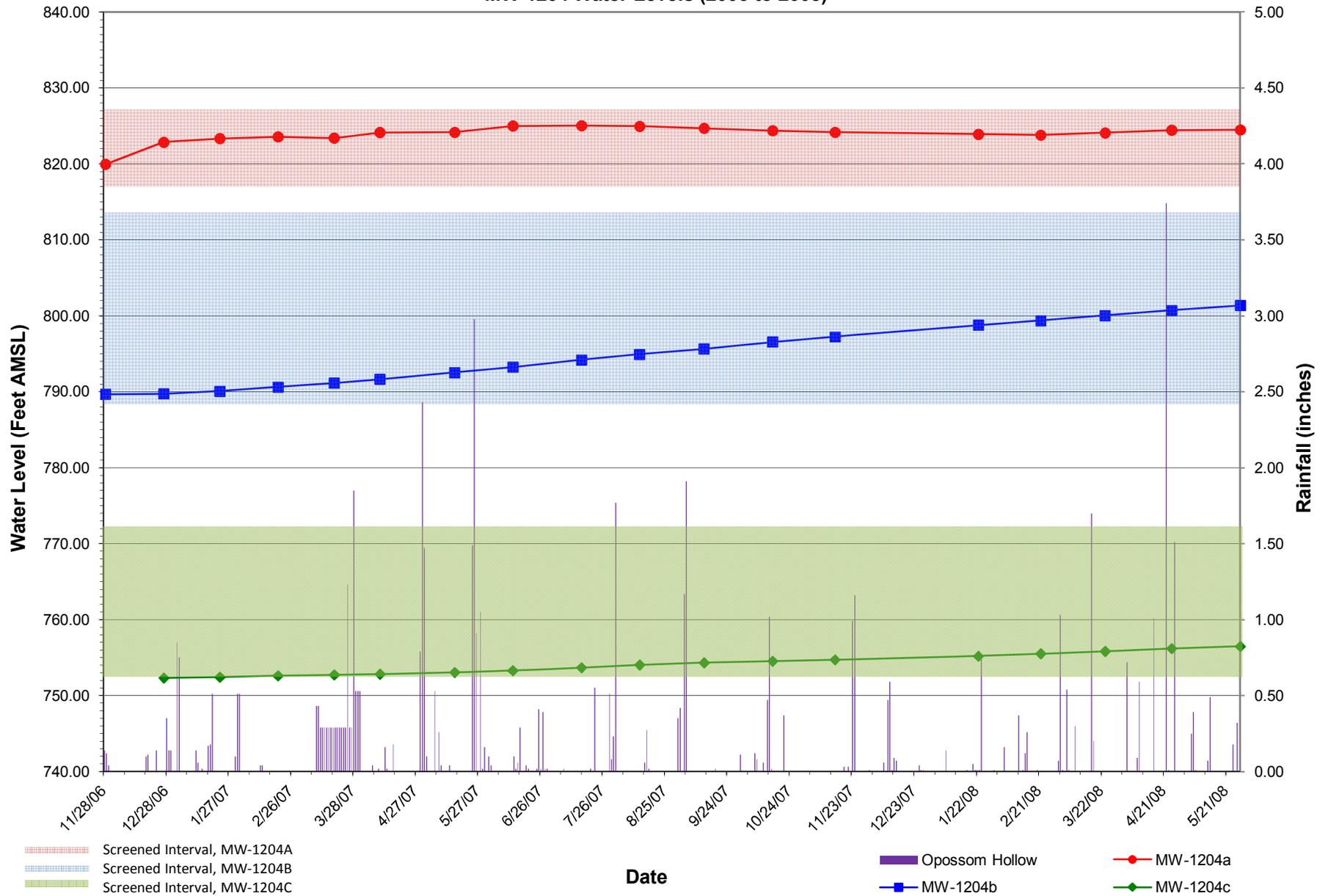


**Figure 6a  
MW-1204 Water Levels**

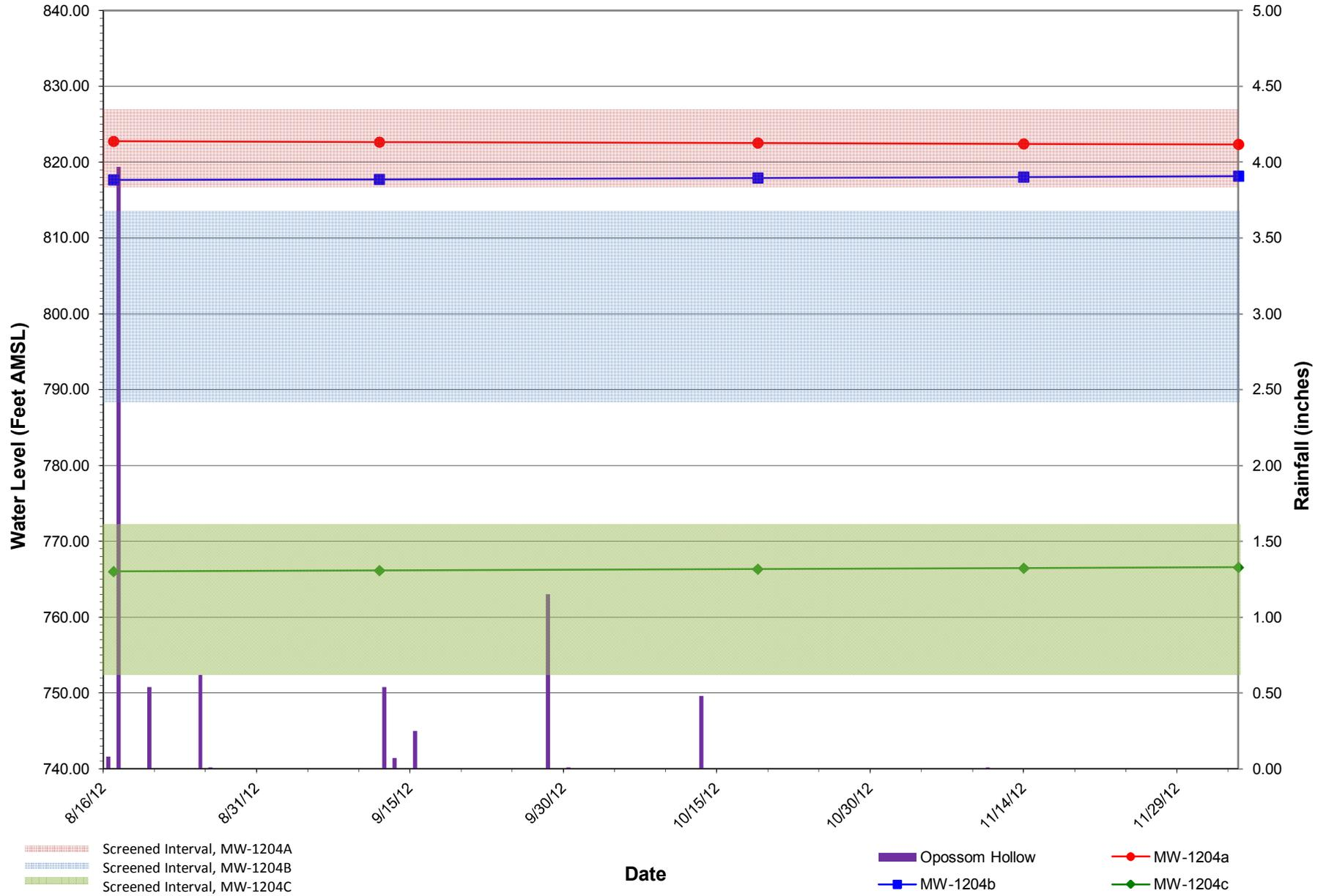


Stratigraphic elevations are approximate.

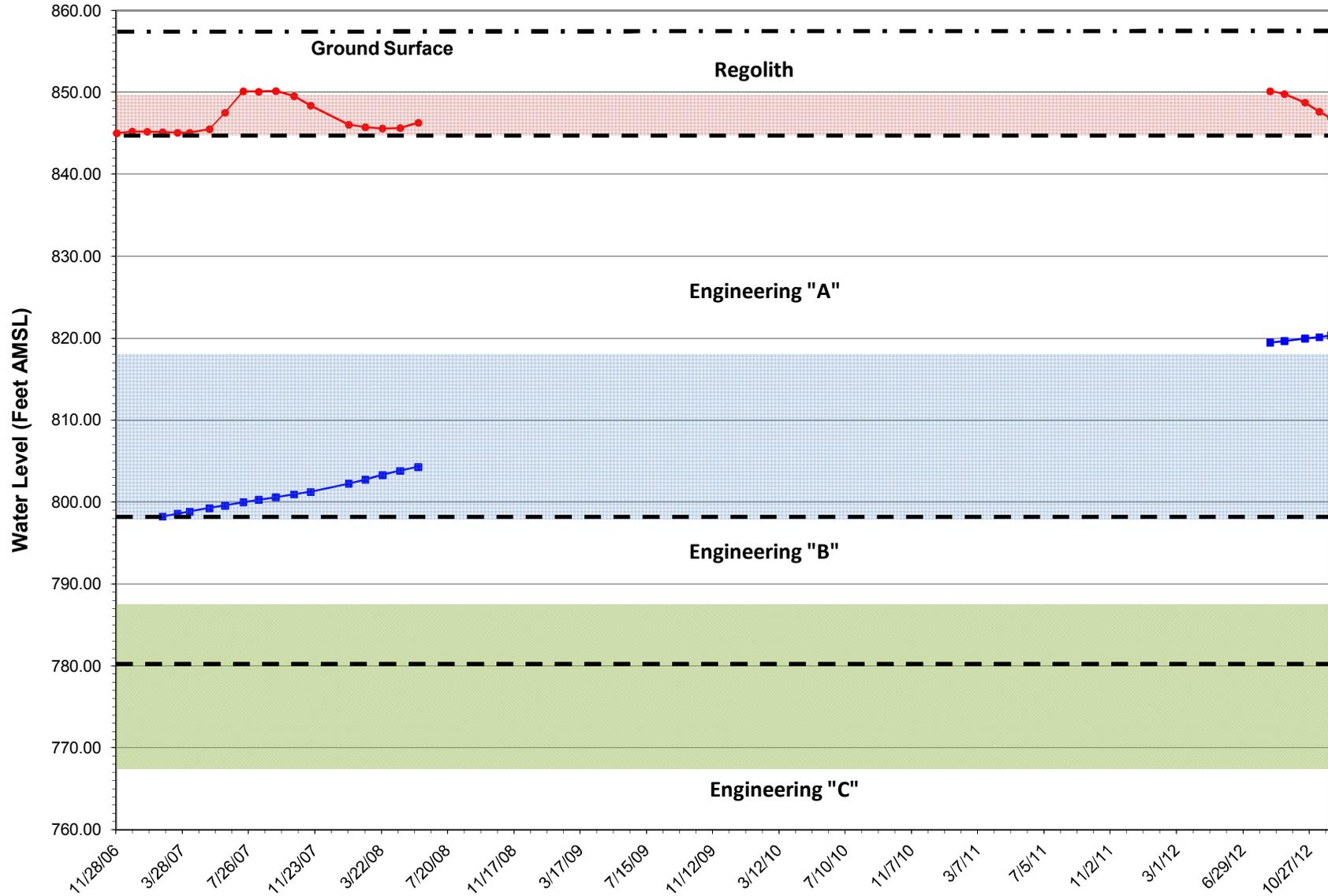
**Figure 6b**  
**MW-1204 Water Levels (2006 to 2008)**



**Figure 6c**  
**MW-1204 Water Levels (2012)**



**Figure 7a**  
**MW-1205 Water Levels**



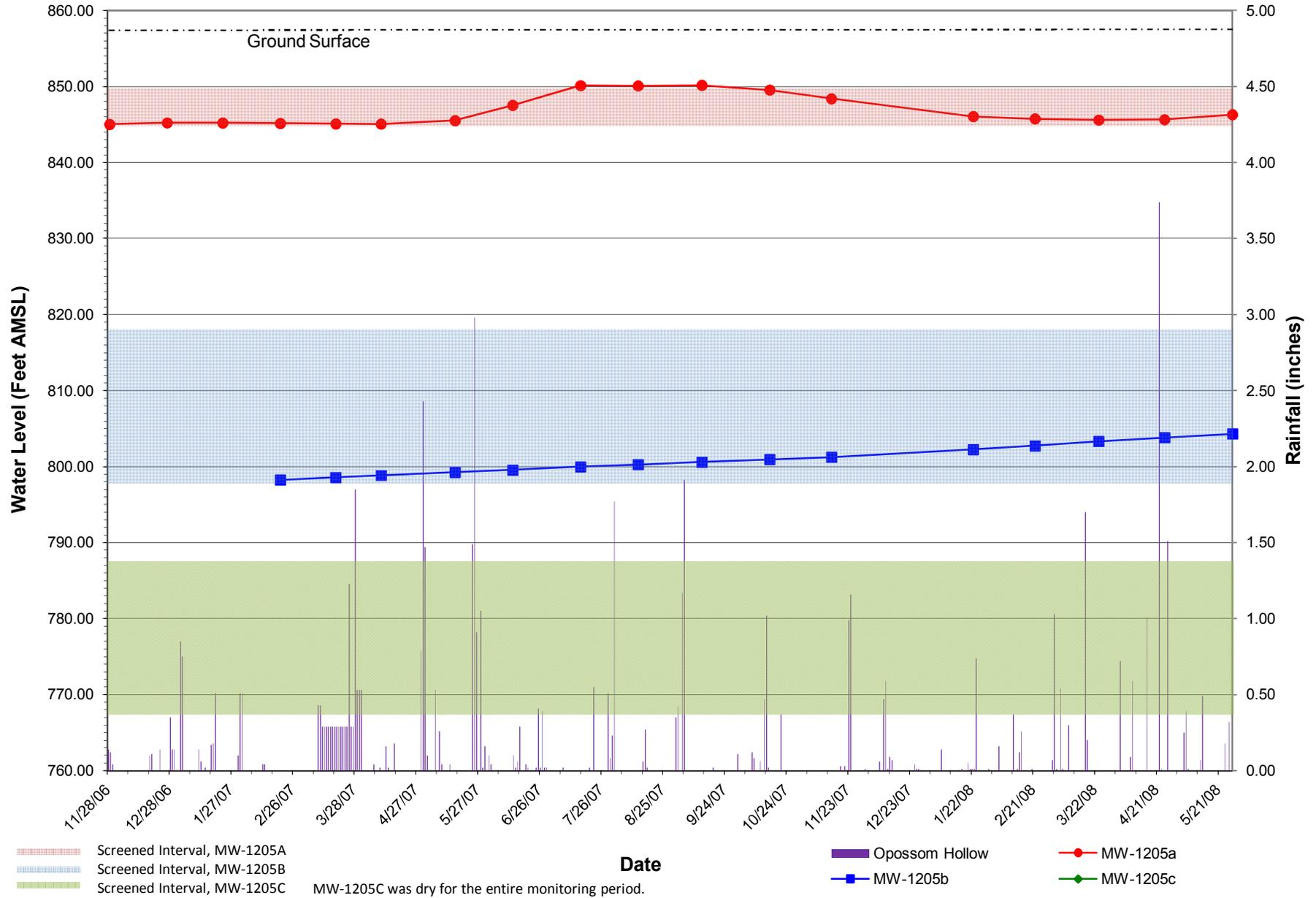
■ Screened Interval, MW-1205A  
■ Screened Interval, MW-1205B  
■ Screened Interval, MW-1205C

MW-1205C was dry for the entire monitoring period.

—●— MW-1205a    —■— MW-1205b    —◆— MW-1205c

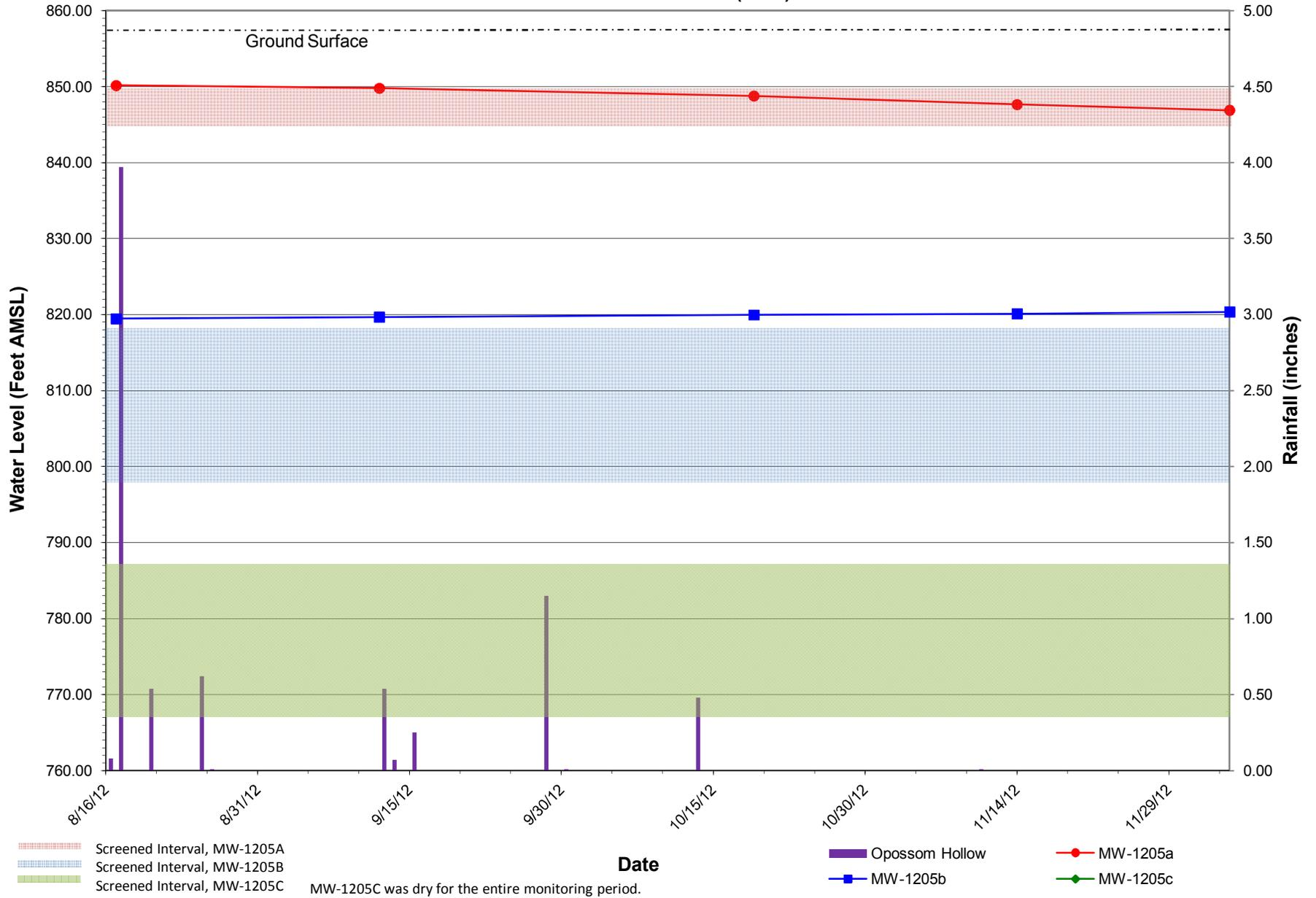
Stratigraphic elevations are approximate.

**Figure 7b**  
**MW-1205 Water Levels (2006 to 2008)**

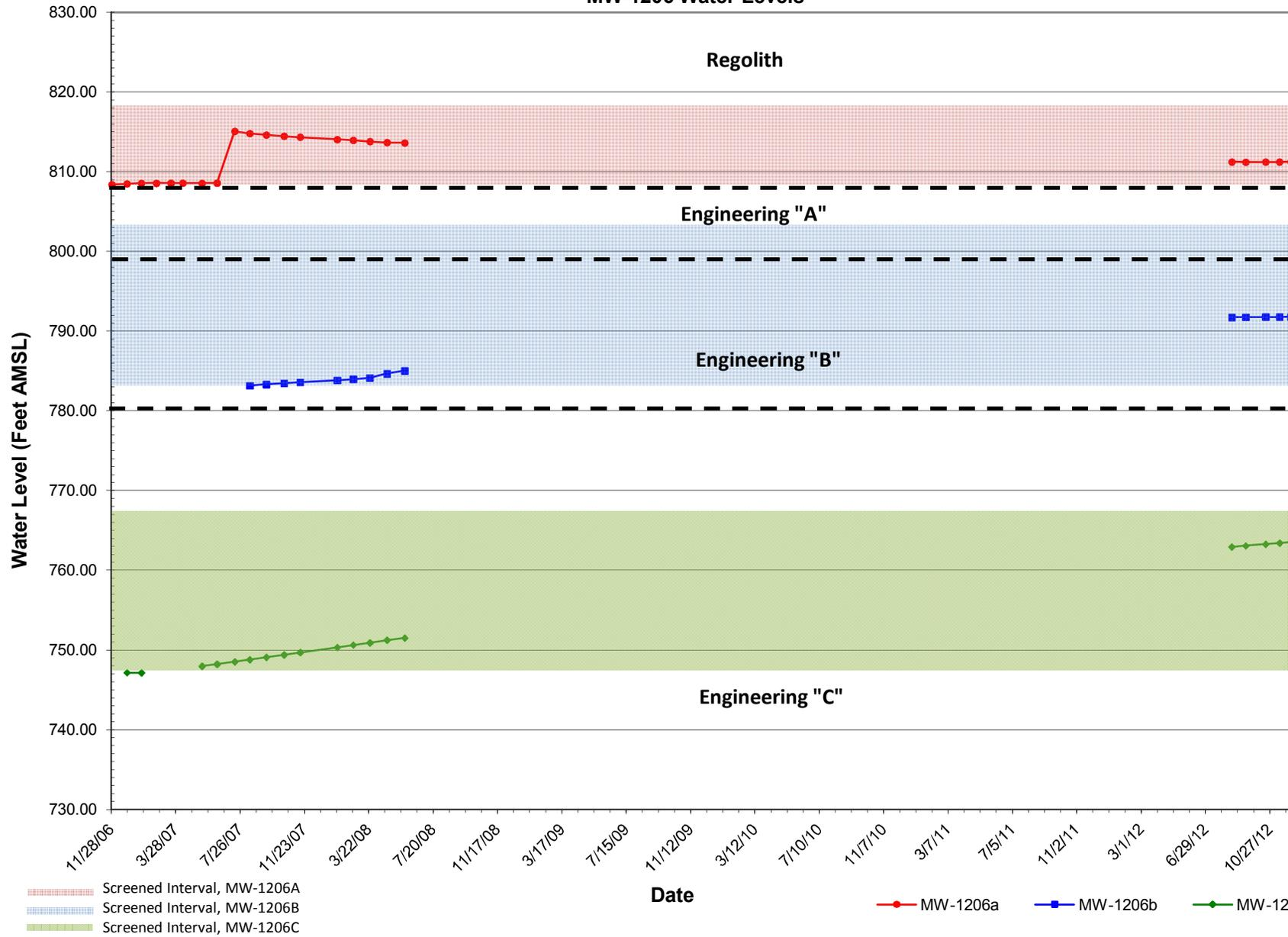




**Figure 7c**  
**MW-1205 Water Levels (2012)**

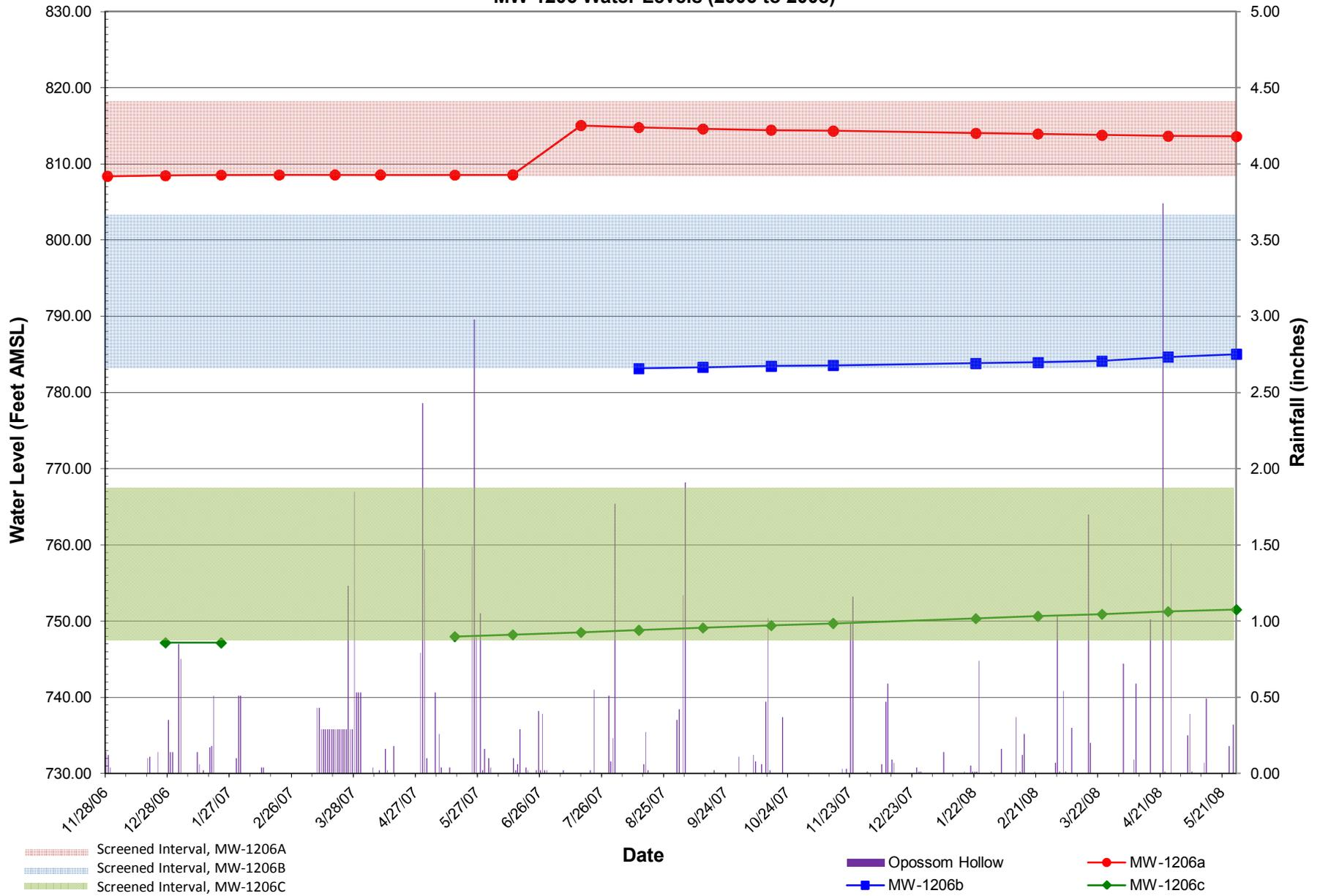


**Figure 8a**  
**MW-1206 Water Levels**

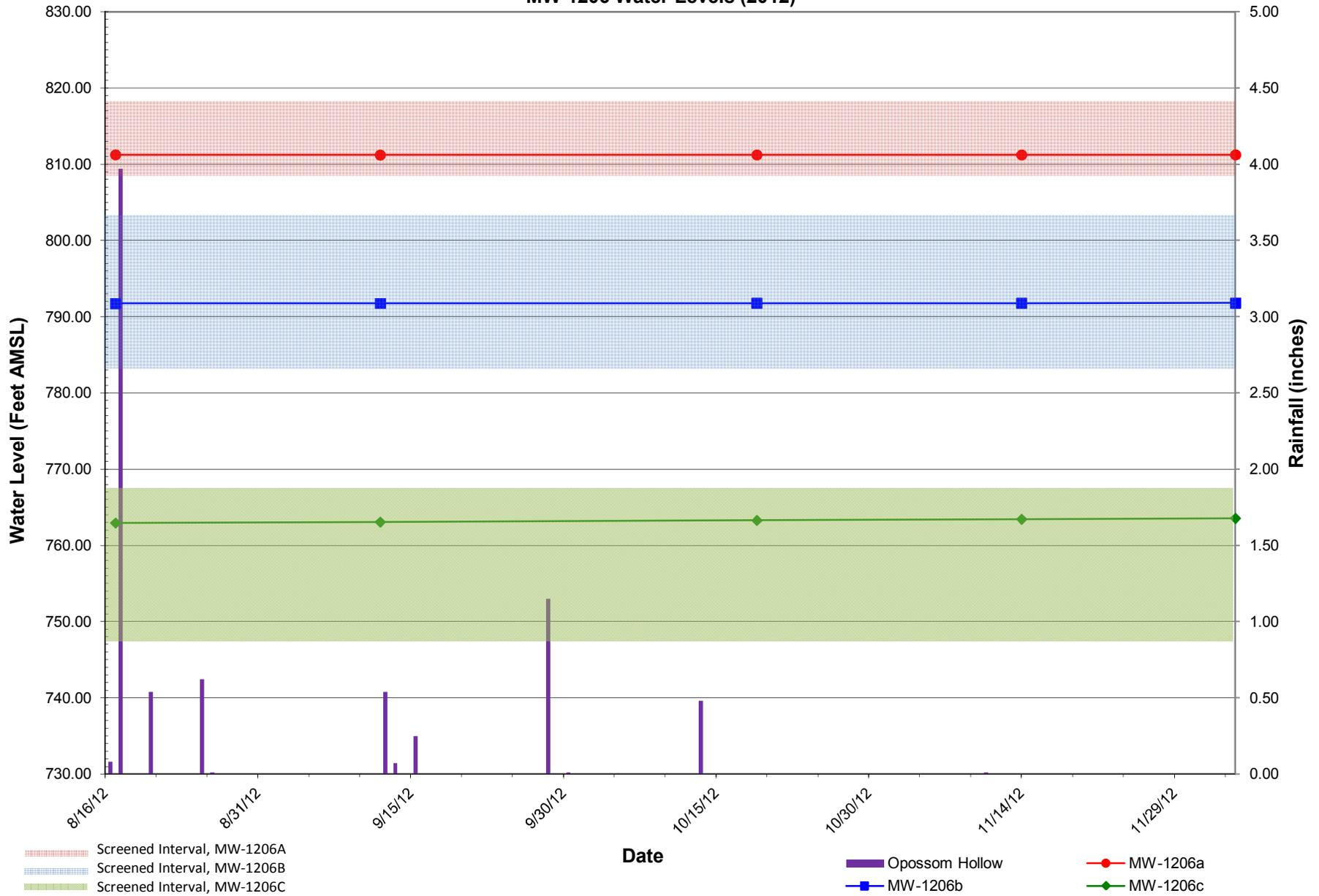


Stratigraphic elevations are approximate.

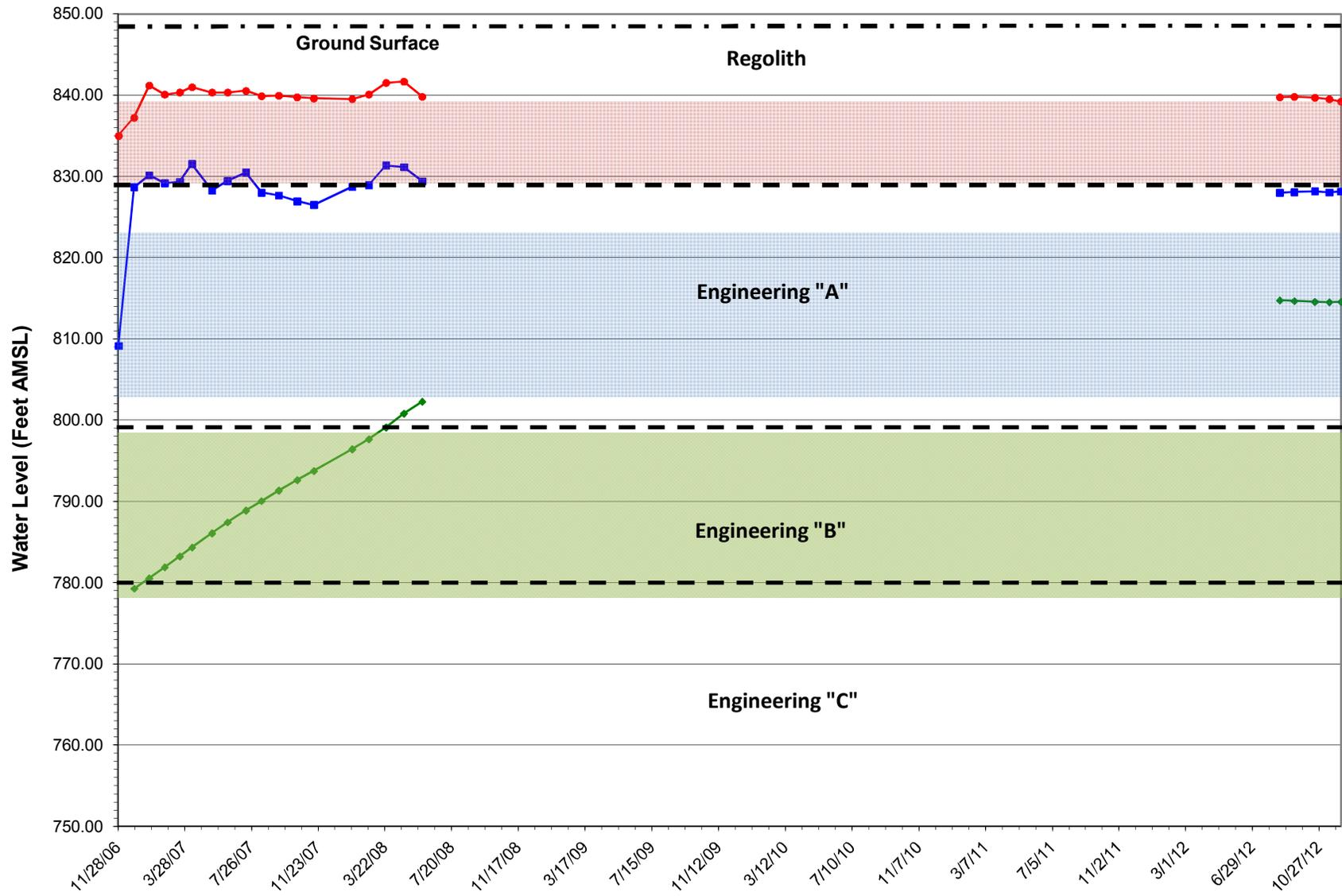
Figure 8b  
MW-1206 Water Levels (2006 to 2008)



**Figure 8c**  
**MW-1206 Water Levels (2012)**



**Figure 9a  
MW-1207 Water Levels**

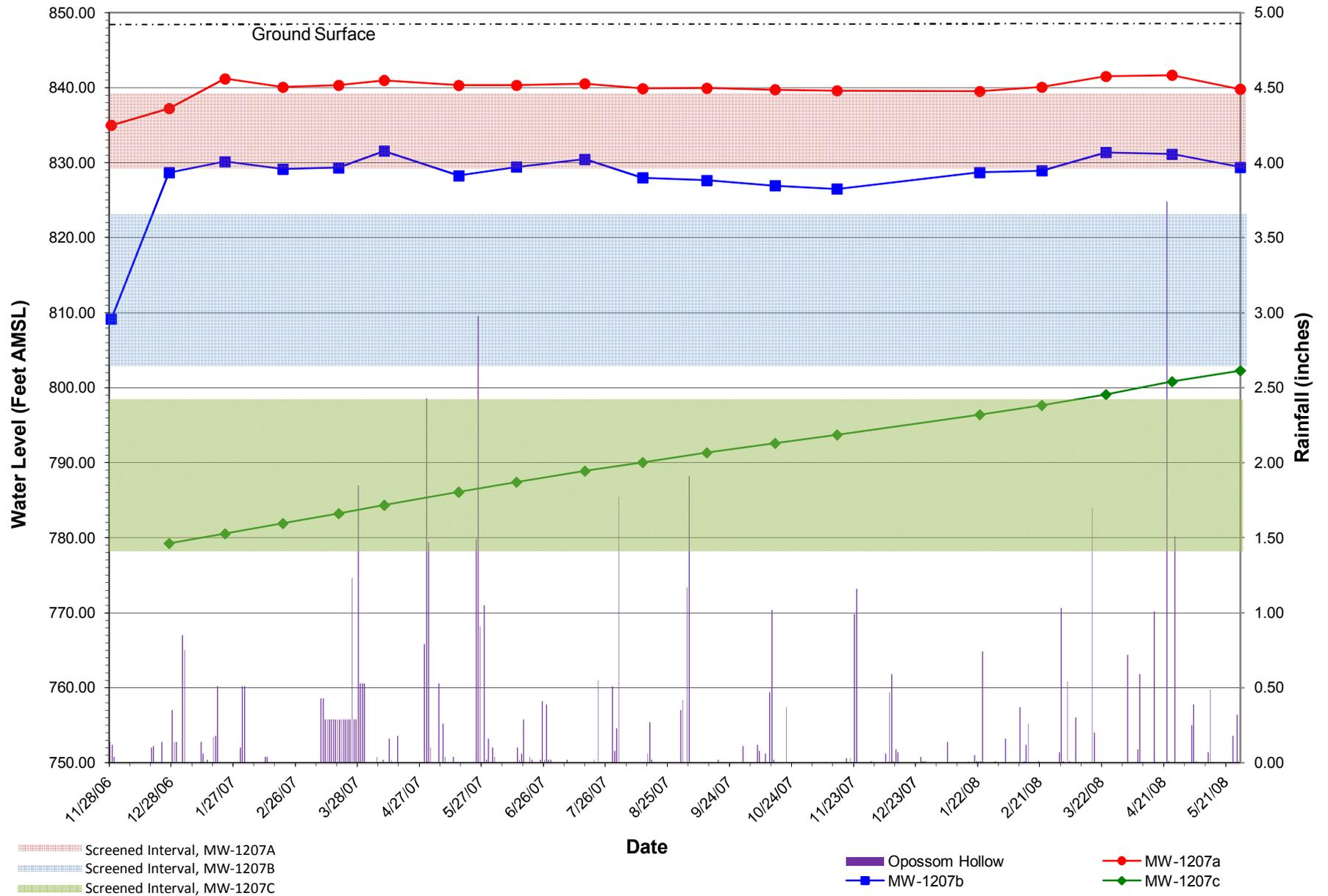


Screened Interval, MW-1207A  
Screened Interval, MW-1207B  
Screened Interval, MW-1207C

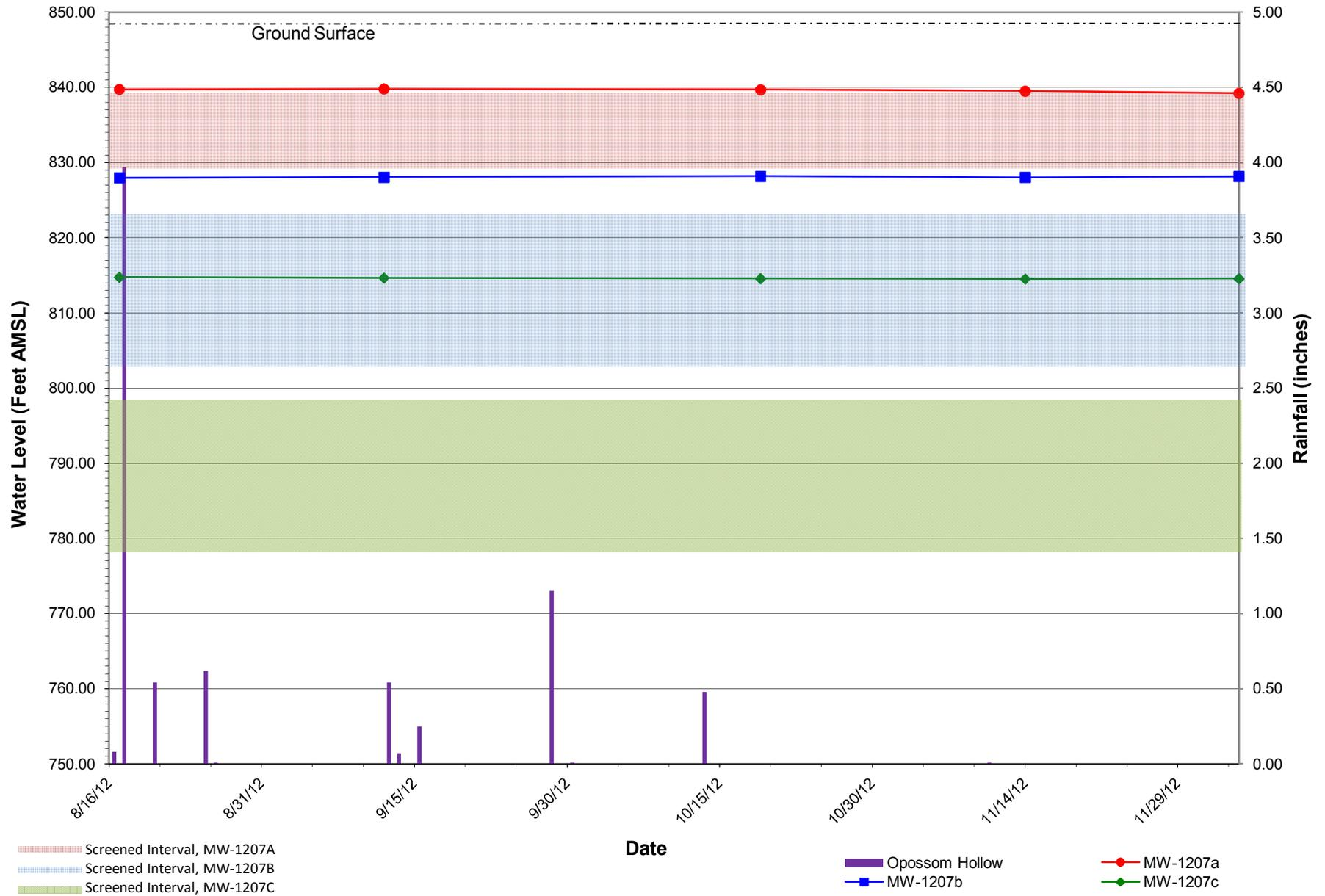
MW-1207a MW-1207b MW-1207c

Stratigraphic elevations are approximate.

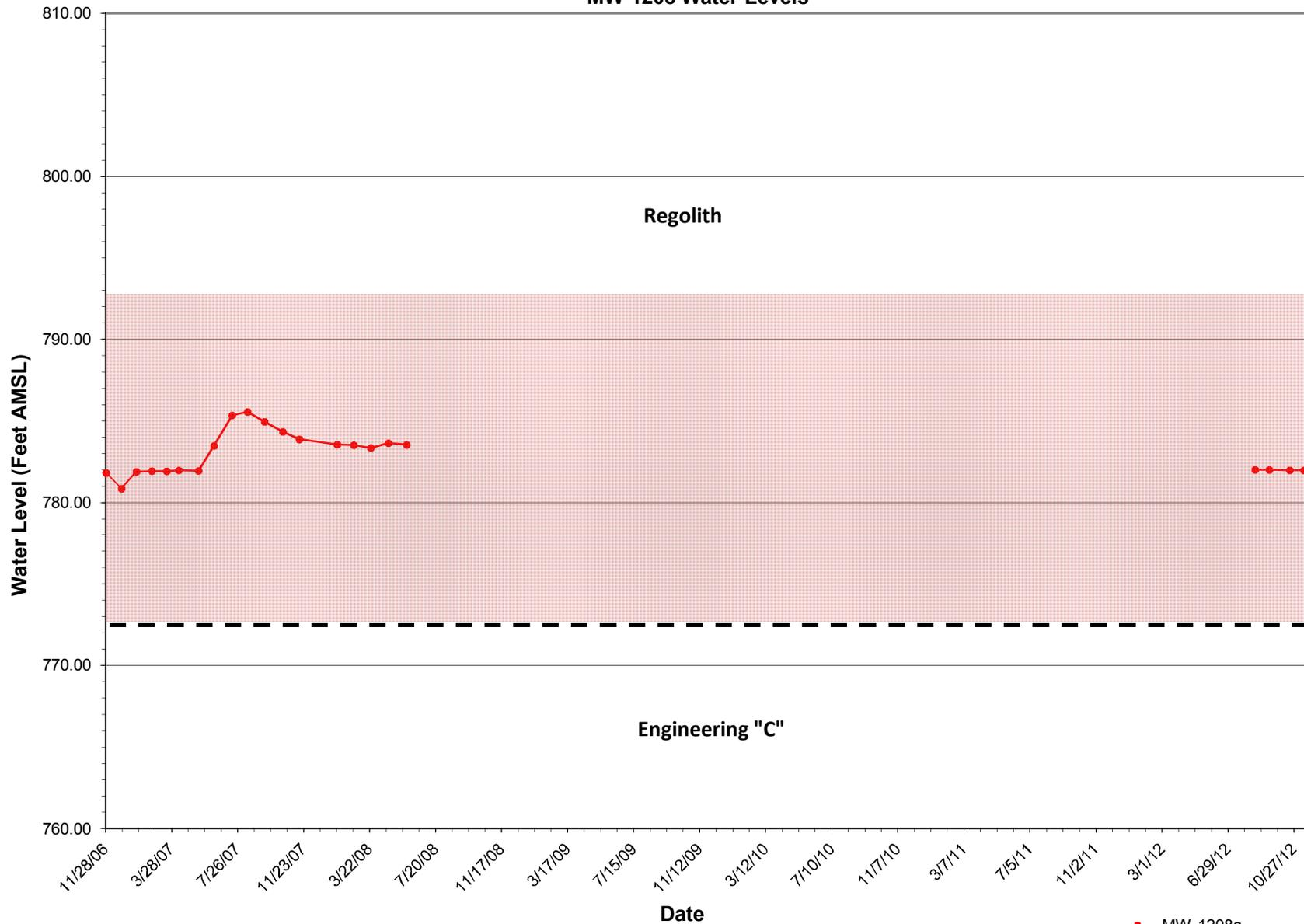
**Figure 9b**  
**MW-1207 Water Levels (2006 to 2008)**



**Figure 9c**  
**MW-1207 Water Levels (2012)**



**Figure 10a**  
**MW-1208 Water Levels**



Screened Interval, MW-1208A

MW-1208a

Stratigraphic elevations are approximate.



**Figure 10b**  
**MW-1208 Water Levels (2006 to 2008)**

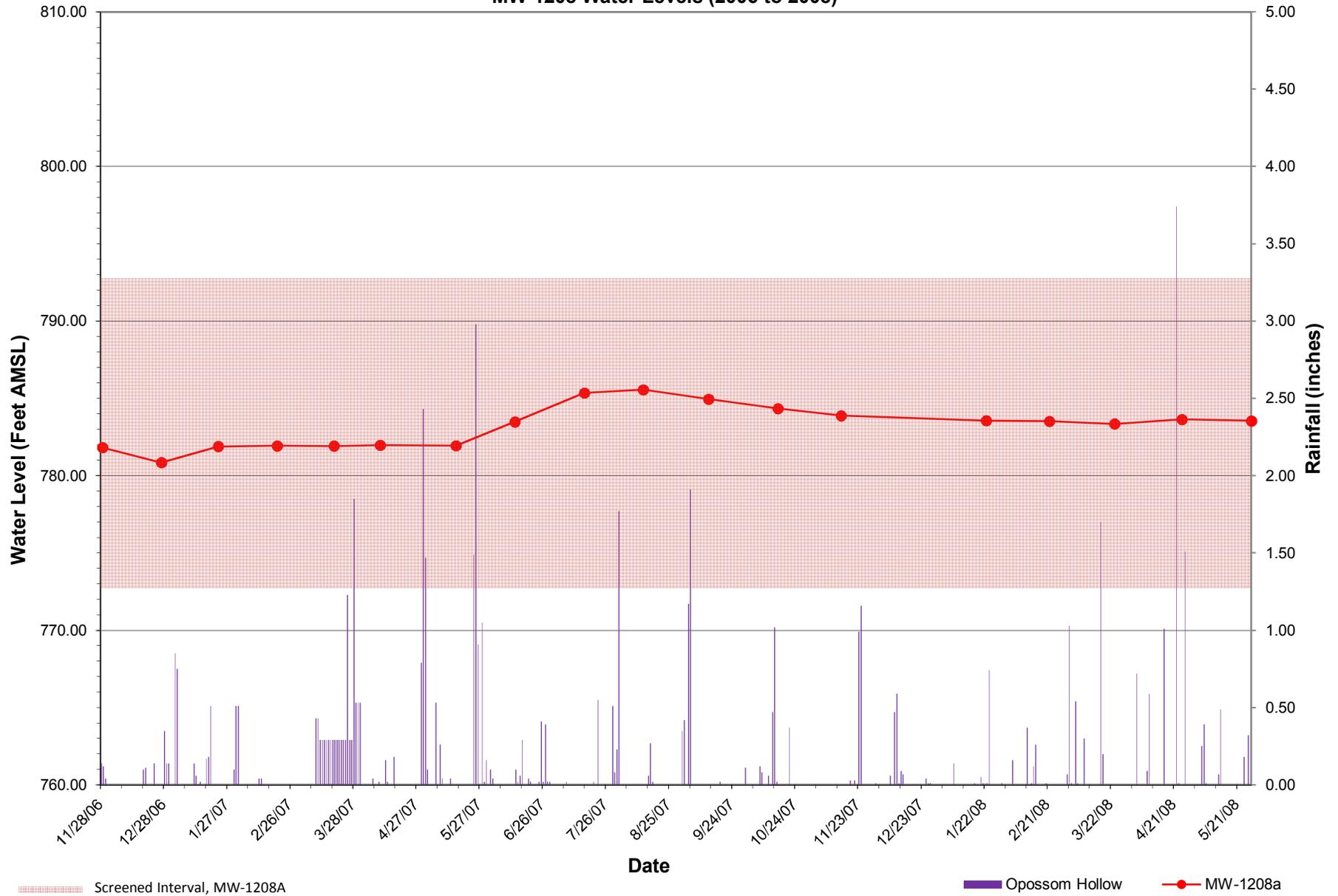
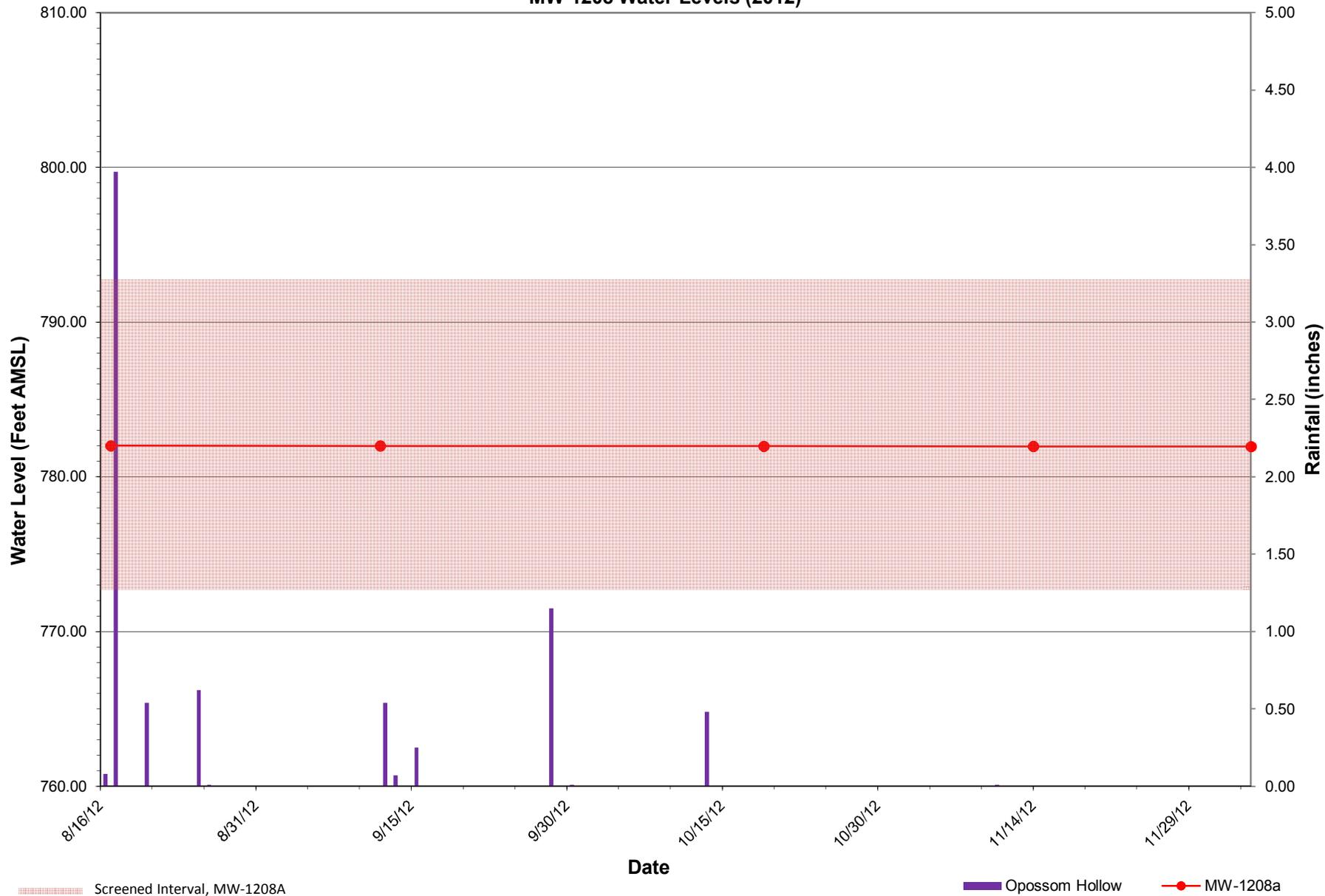


Figure 10c  
MW-1208 Water Levels (2012)



**Figure 11a**  
**MW-1209 Water Levels**

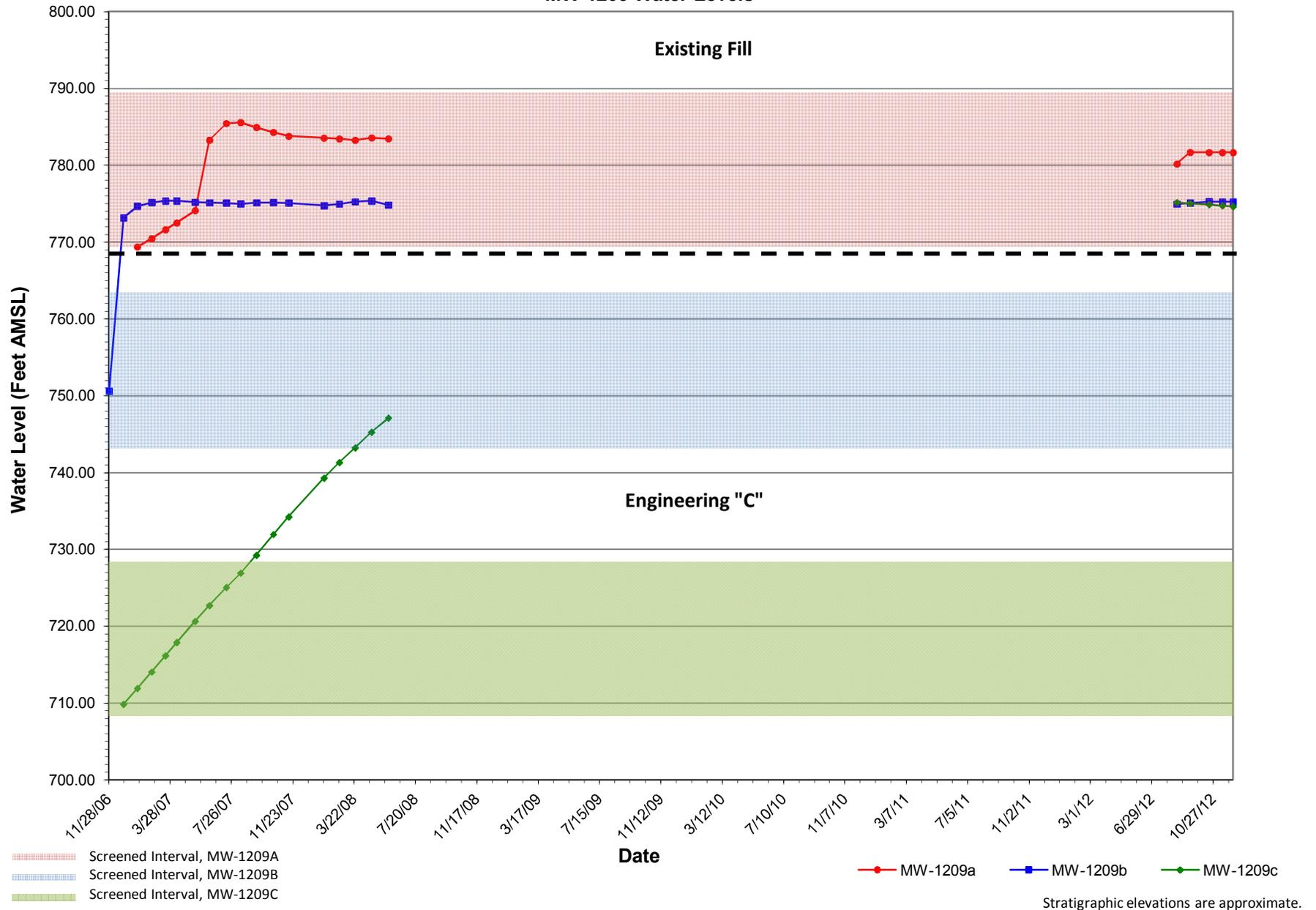
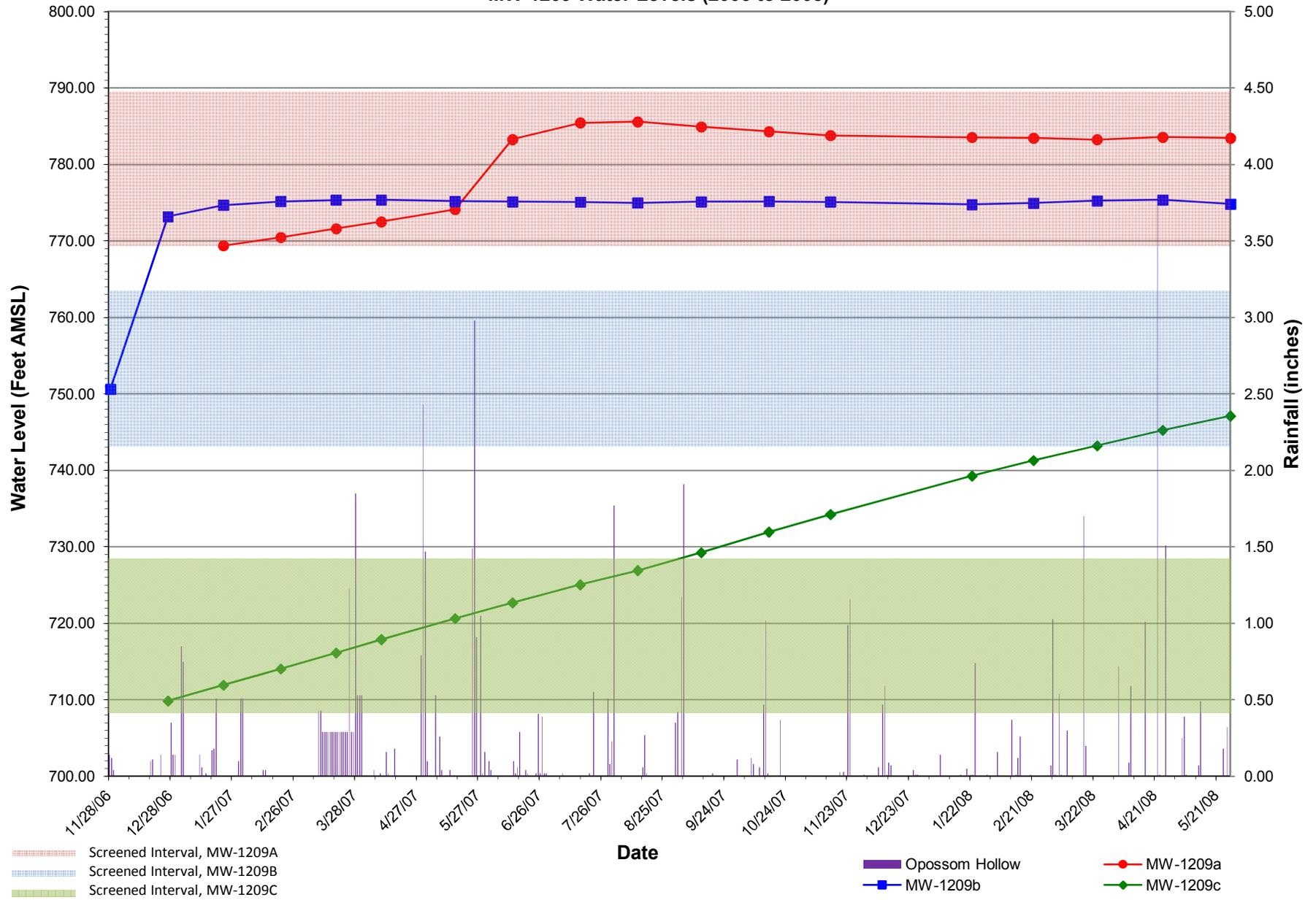


Figure 11b  
MW-1209 Water Levels (2006 to 2008)



**Figure 11c**  
**MW-1209 Water Levels (2012)**

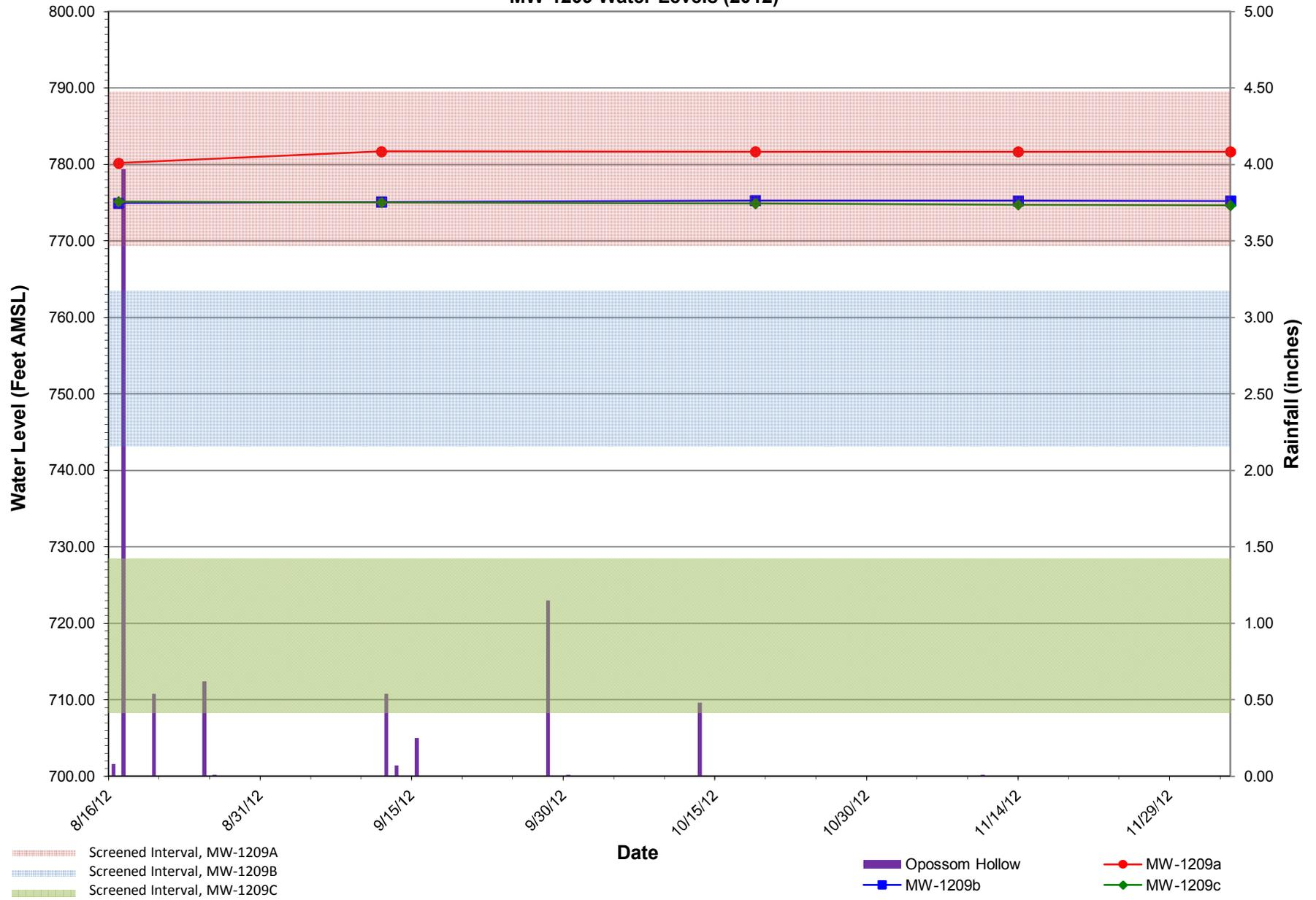
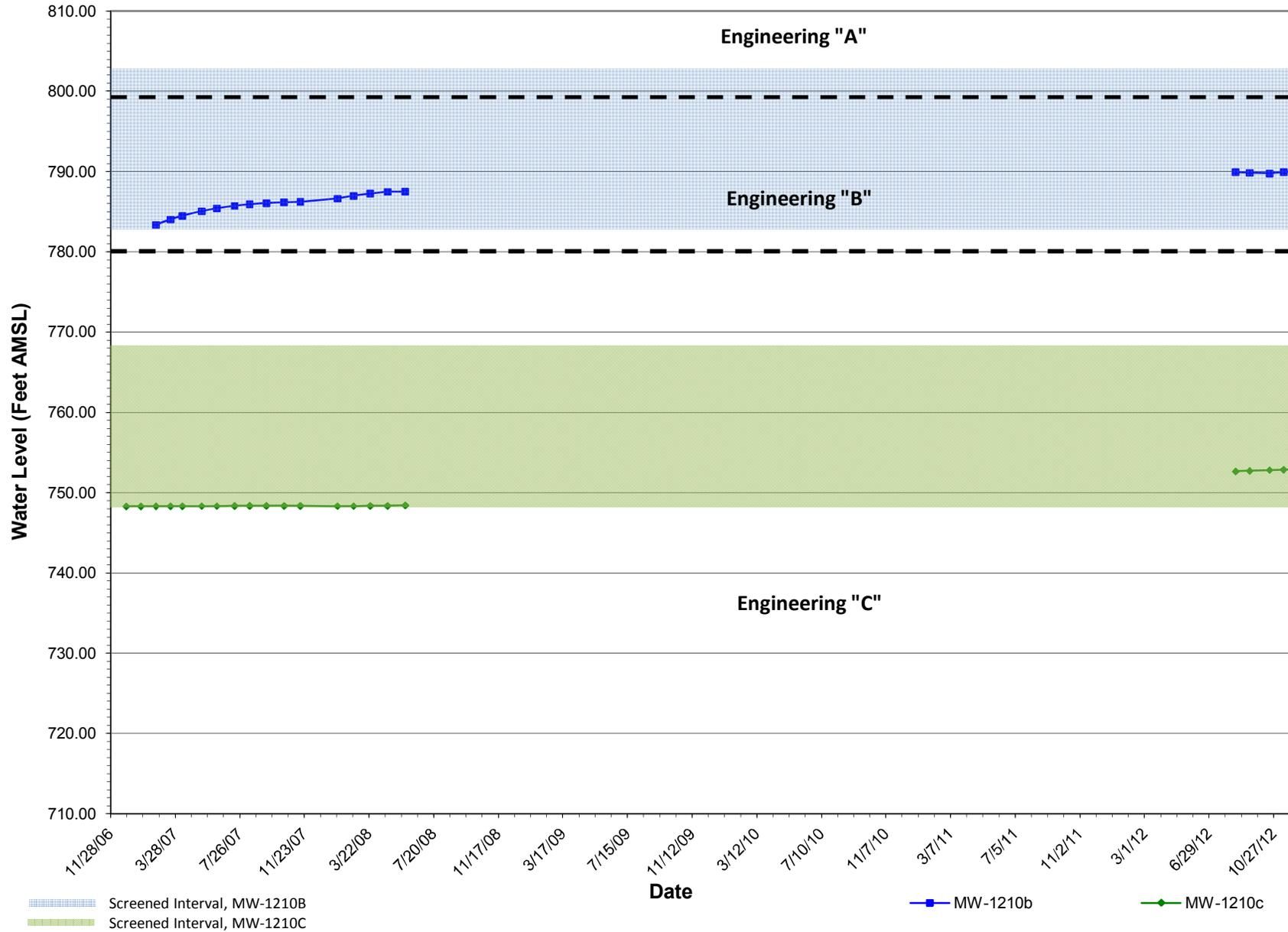


Figure 12a  
MW-1210 Water Levels



Stratigraphic elevations are approximate.

**Figure 12b**  
**MW-1210 Water Levels (2006 to 2008)**

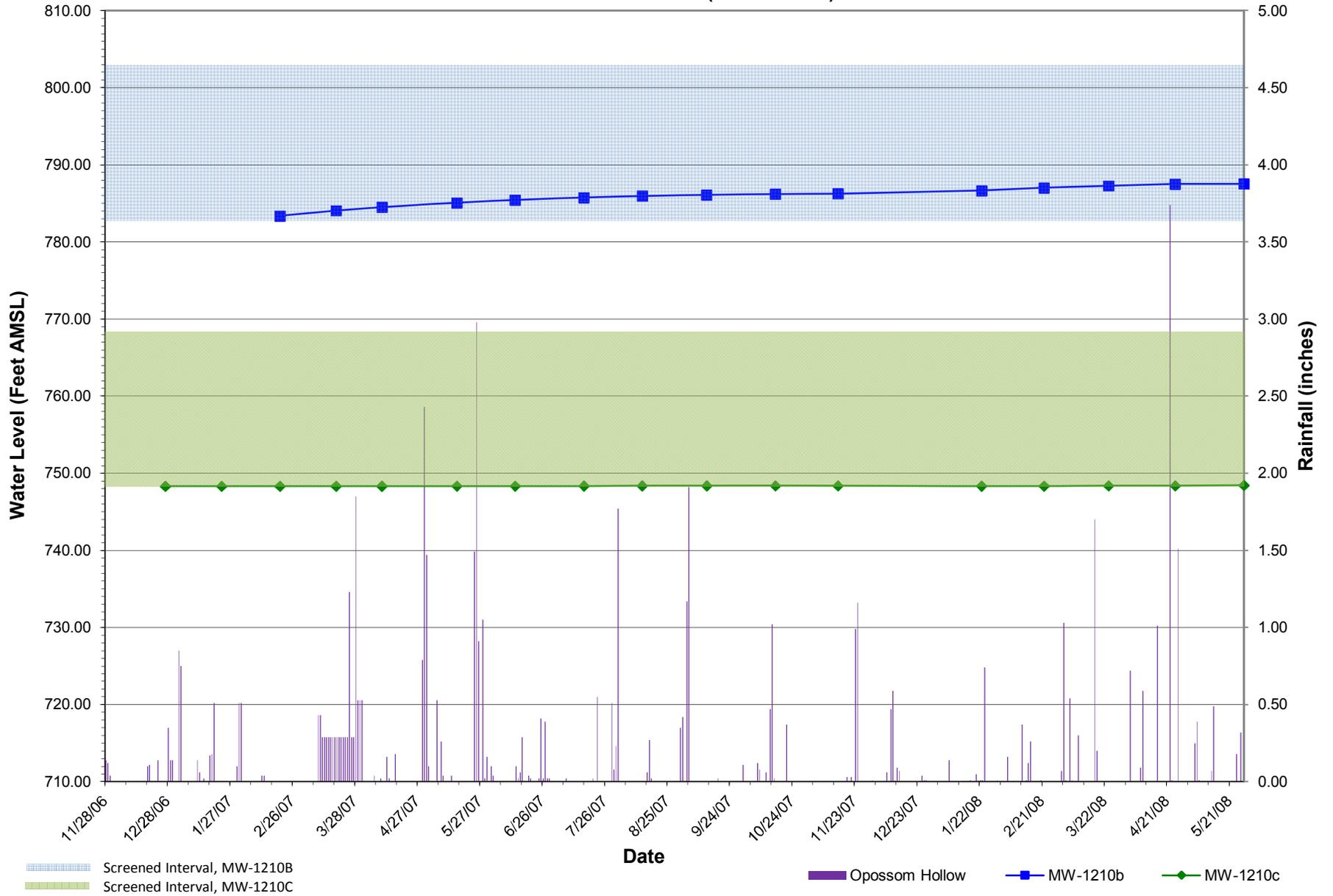


Figure 12c  
MW-1210 Water Levels (2012)

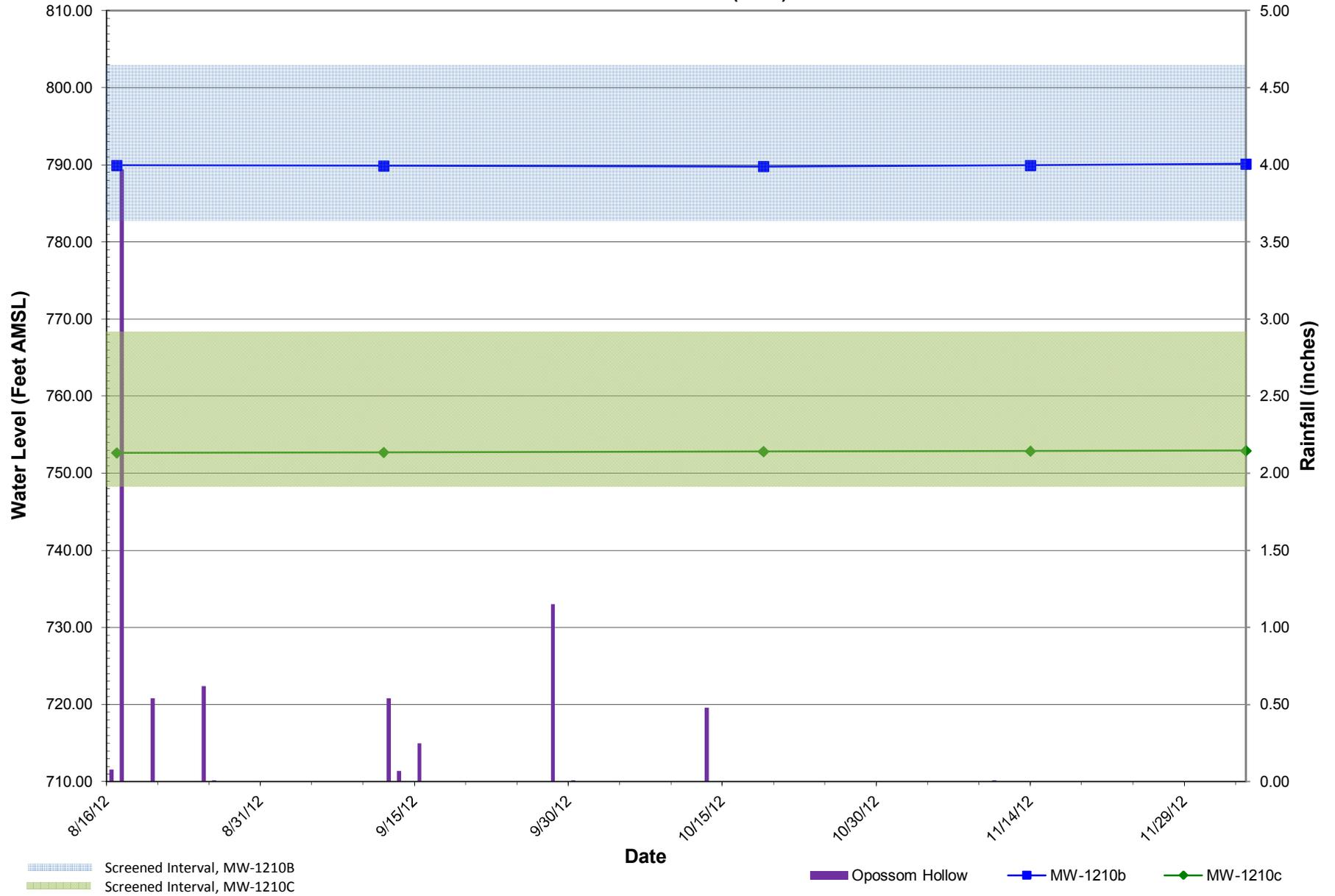
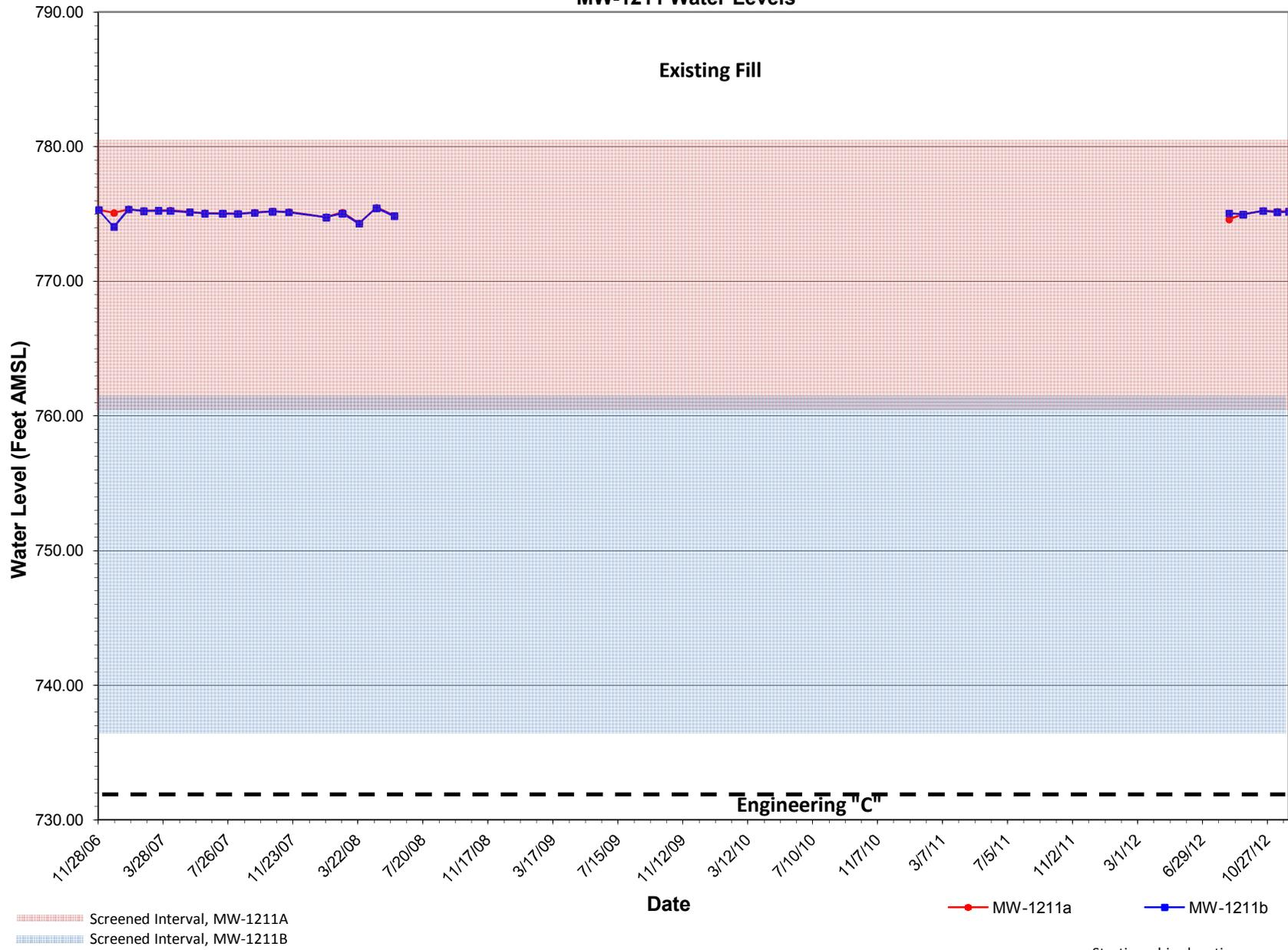




Figure 13a  
MW-1211 Water Levels



Stratigraphic elevations are approximate.

Figure 13b  
MW-1211 Water Levels (2006 to 2008)

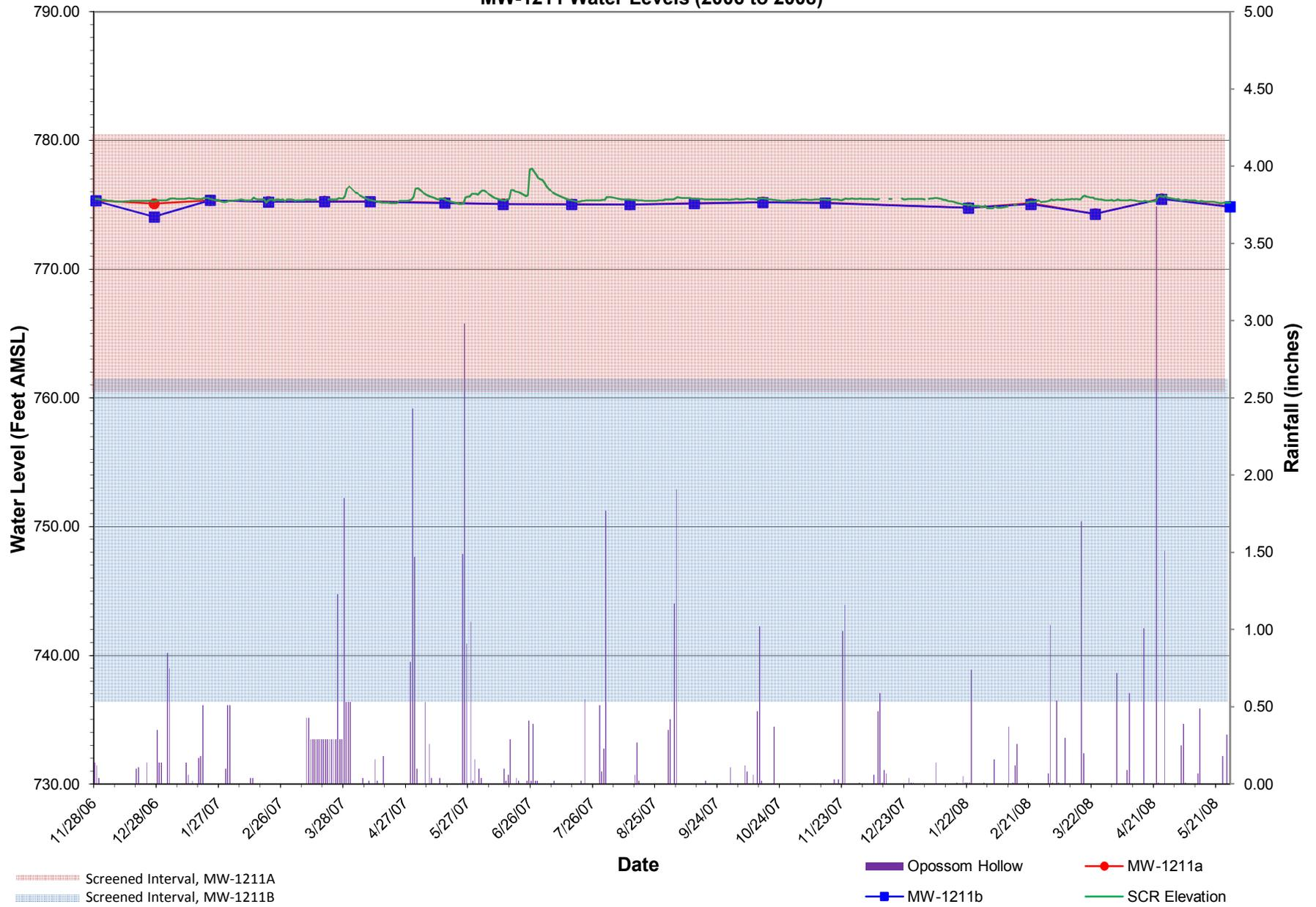
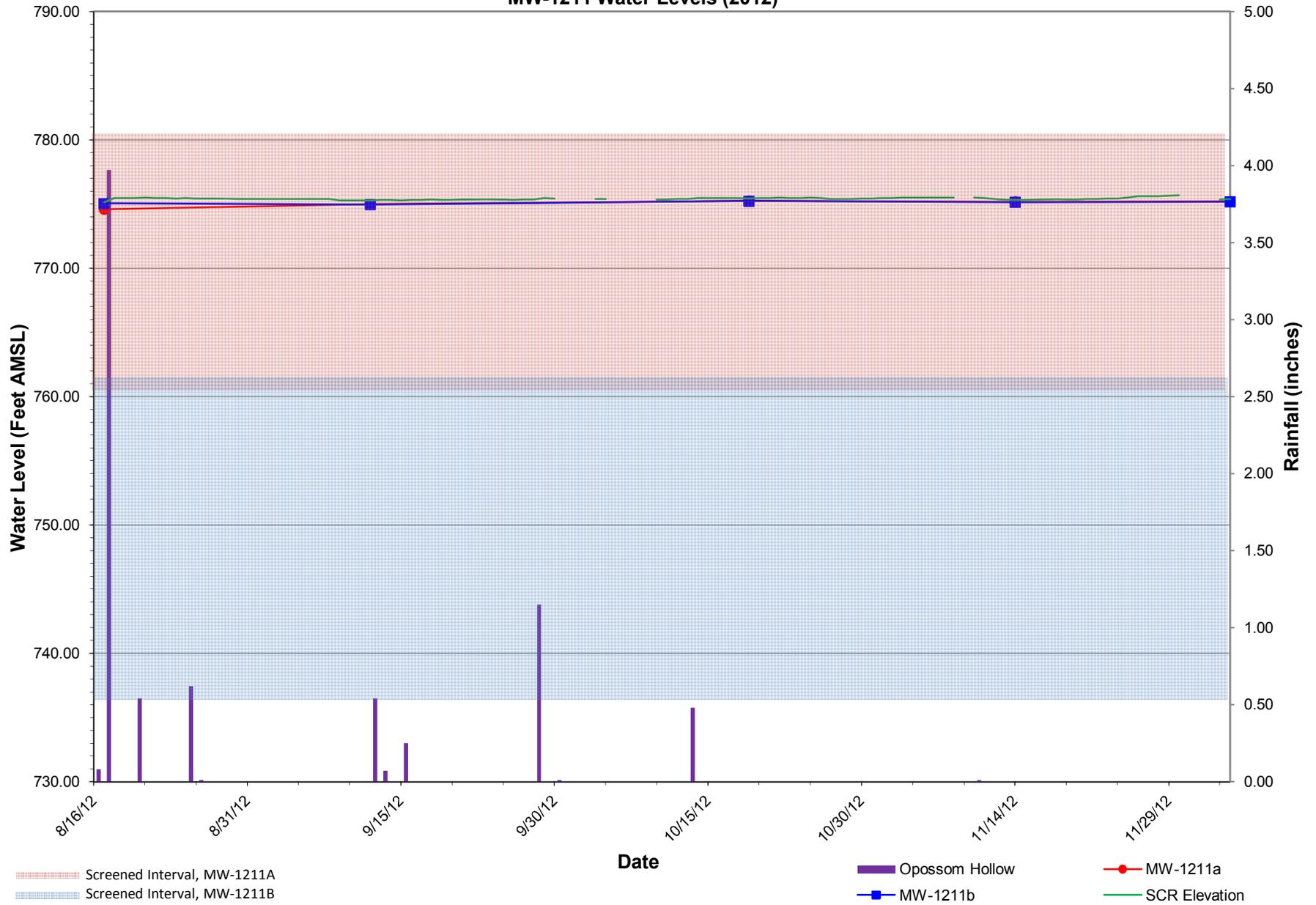
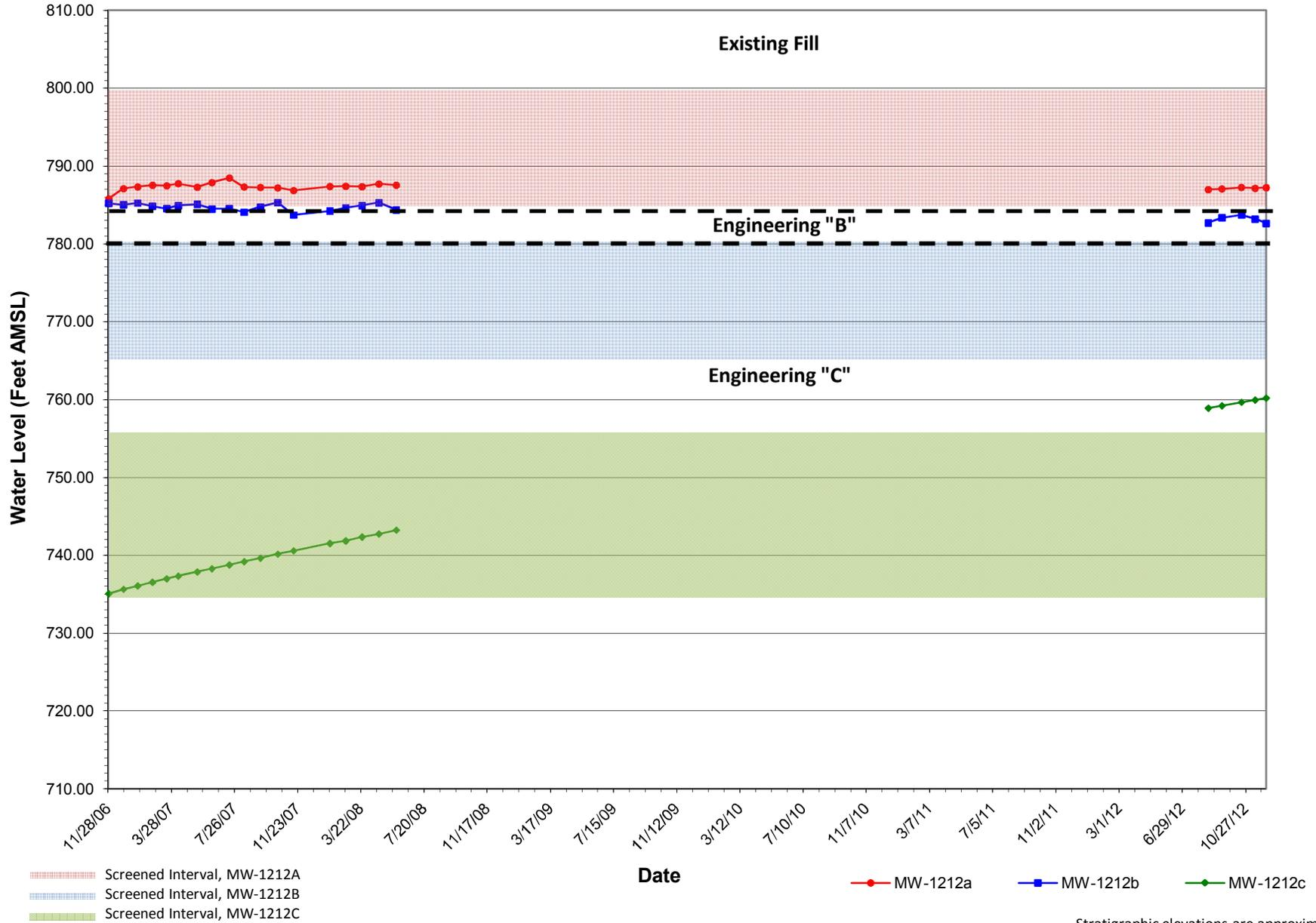


Figure 13c  
MW-1211 Water Levels (2012)

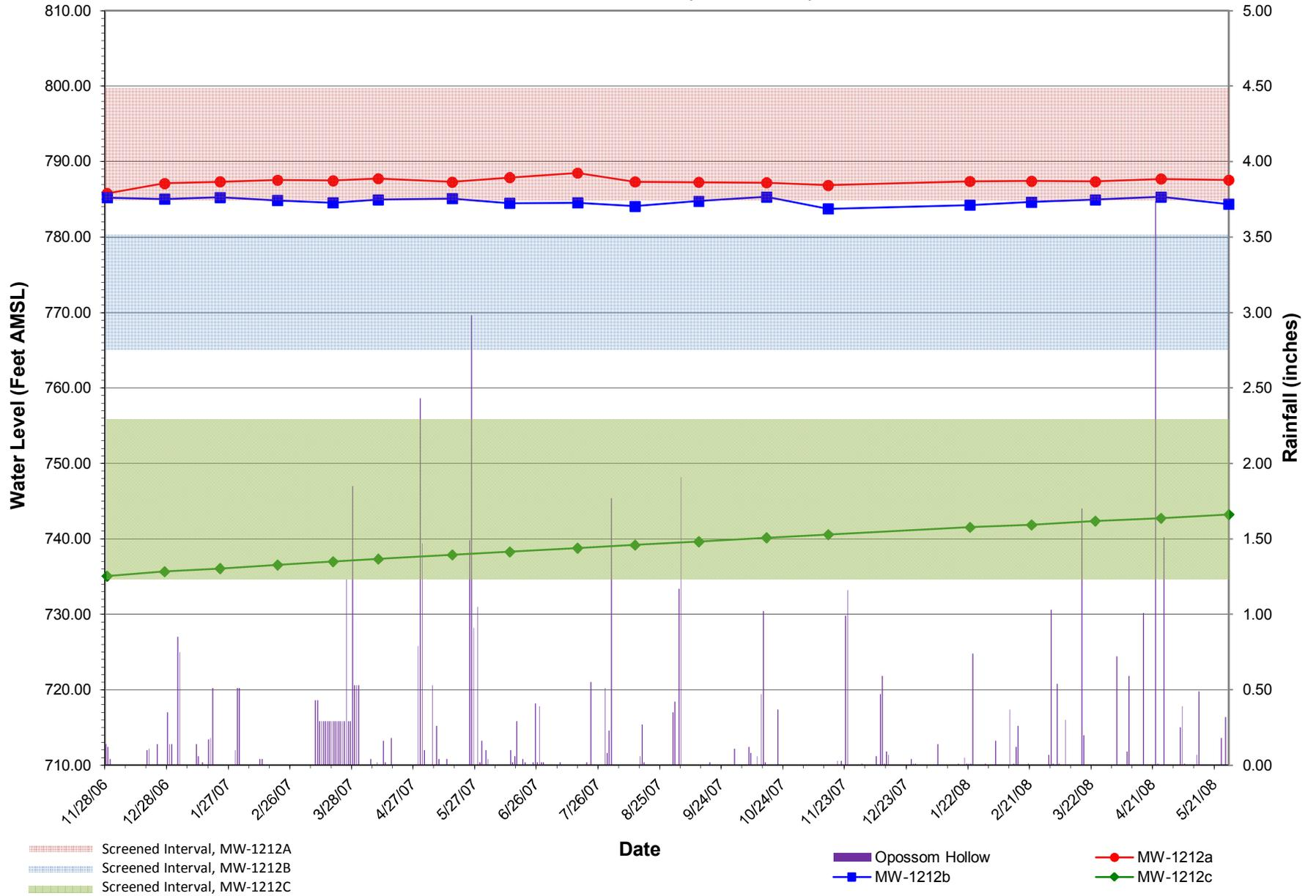


**Figure 14a**  
**MW-1212 Water Levels**



Stratigraphic elevations are approximate.

Figure 14b  
MW-1212 Water Levels (2006 to 2008)



**Figure 14c**  
**MW-1212 Water Levels (2012)**

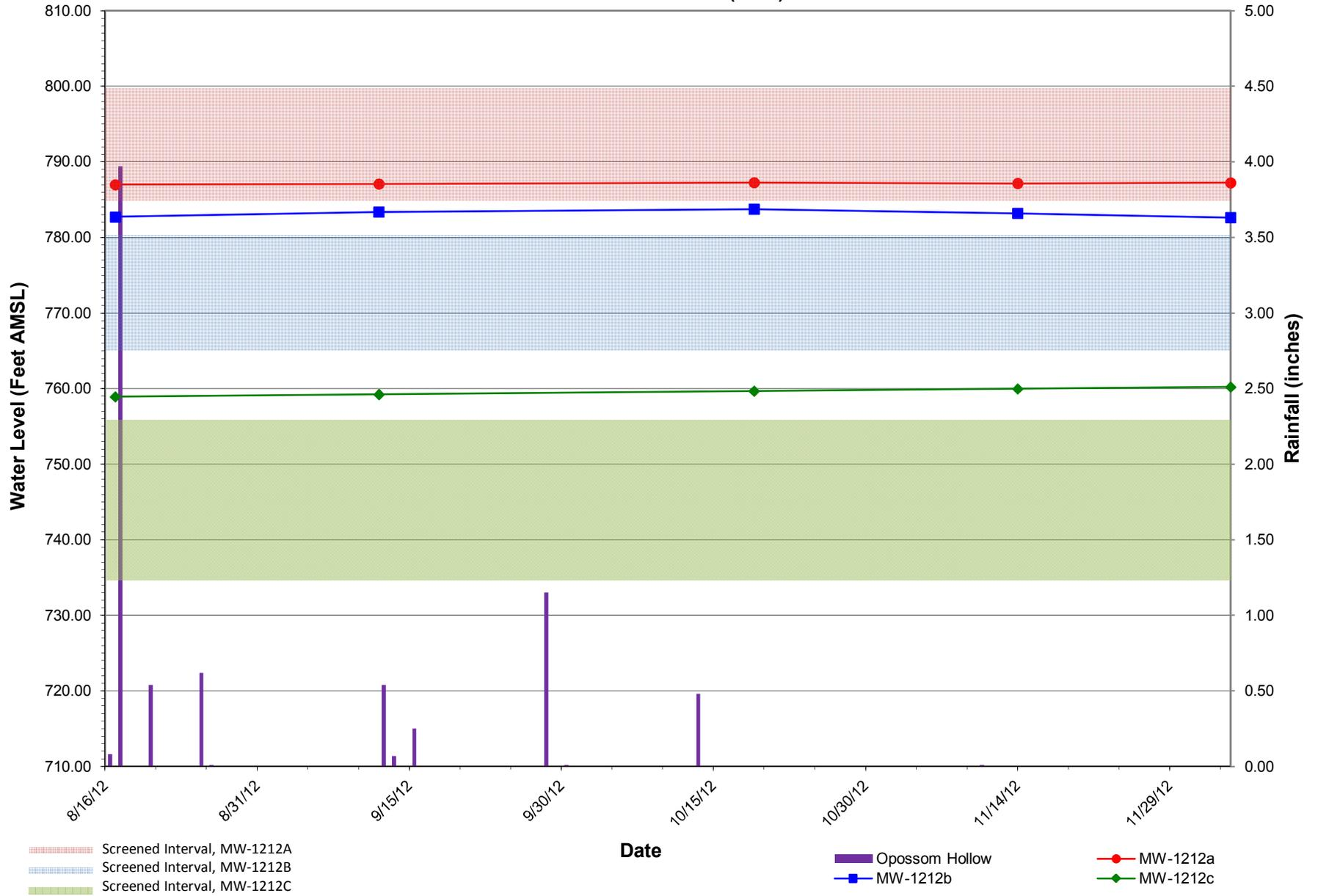
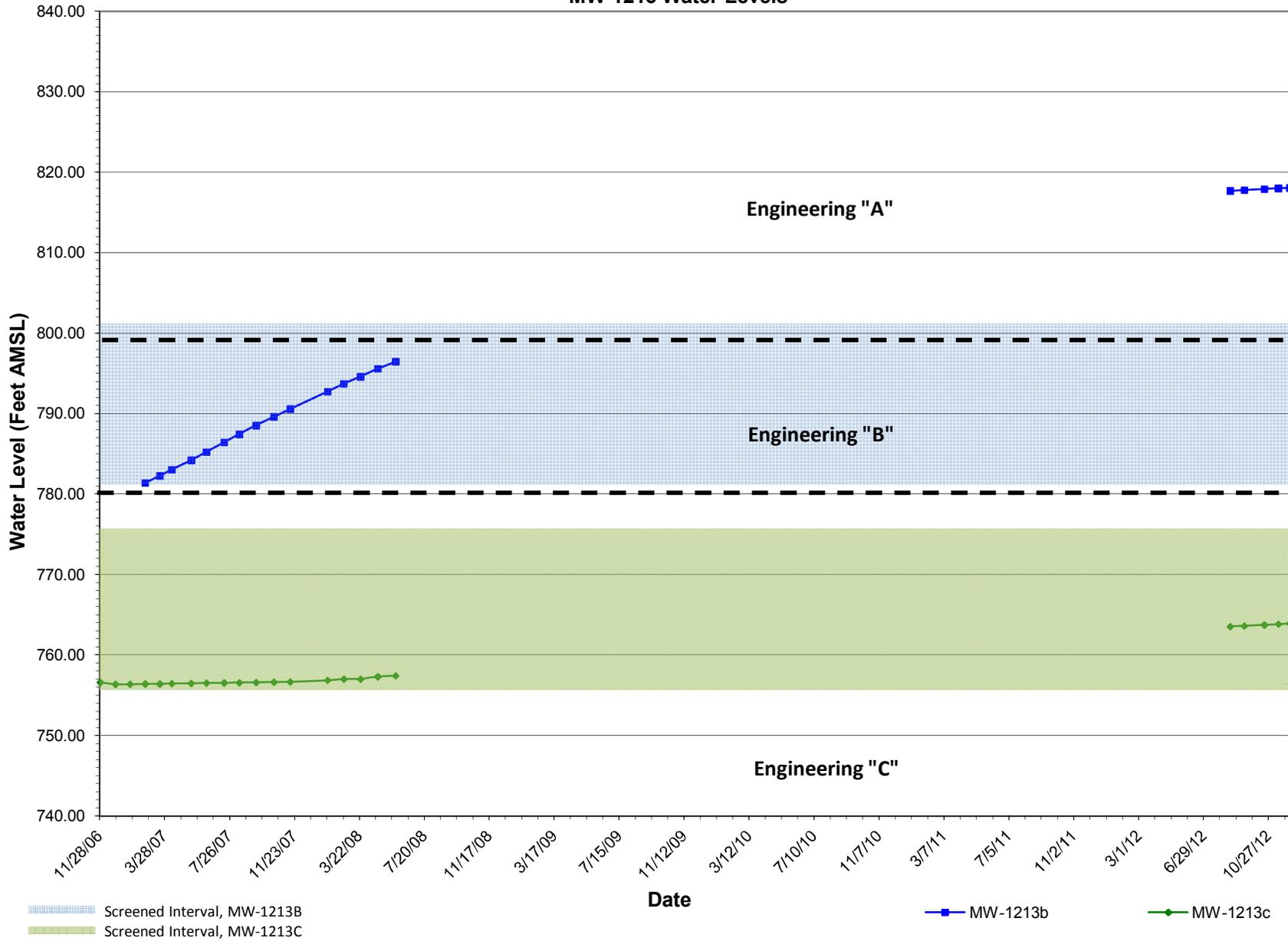


Figure 15a  
MW-1213 Water Levels



Stratigraphic elevations are approximate.

Figure 15b  
MW-1213 Water Levels (2006 to 2008)

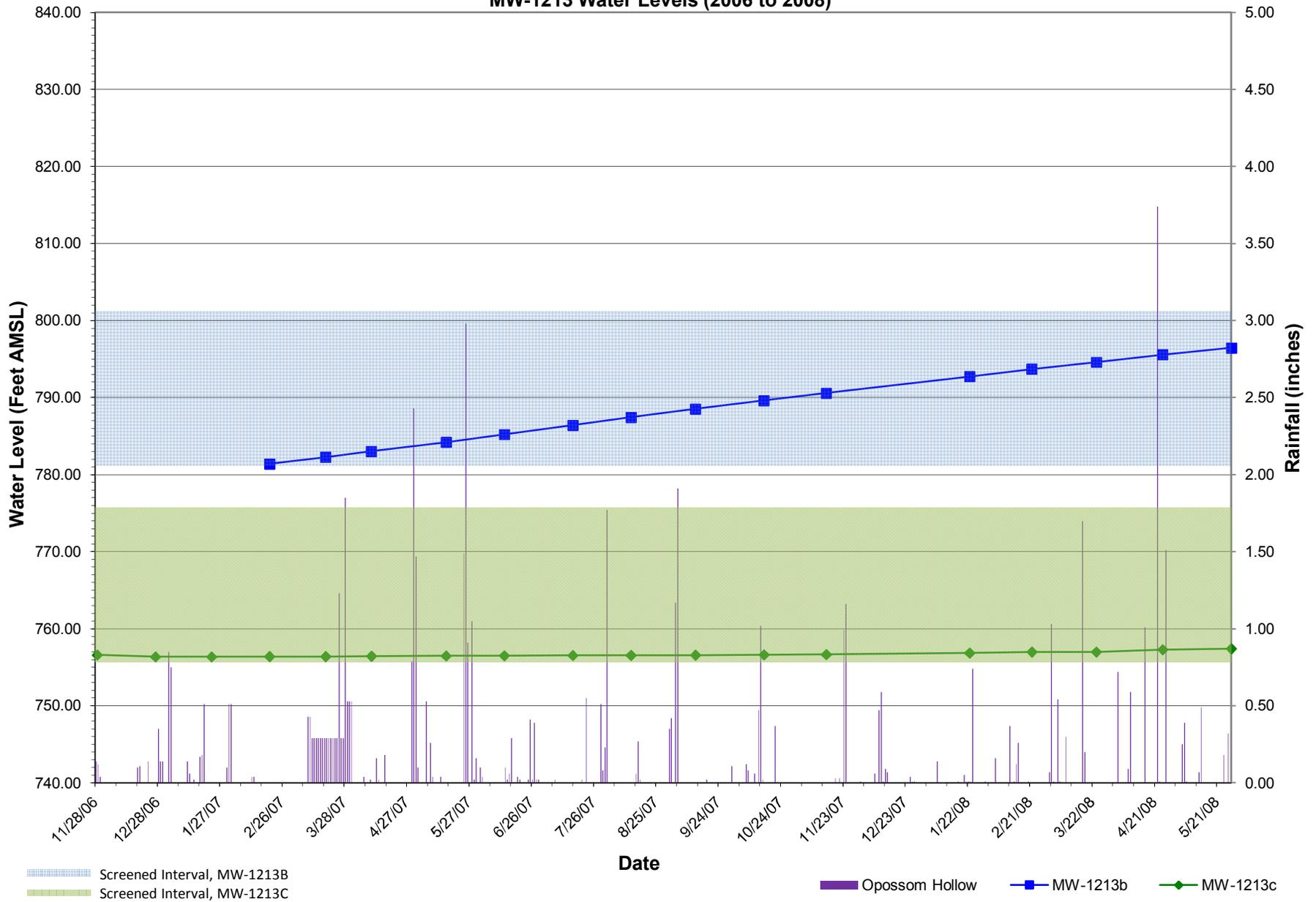
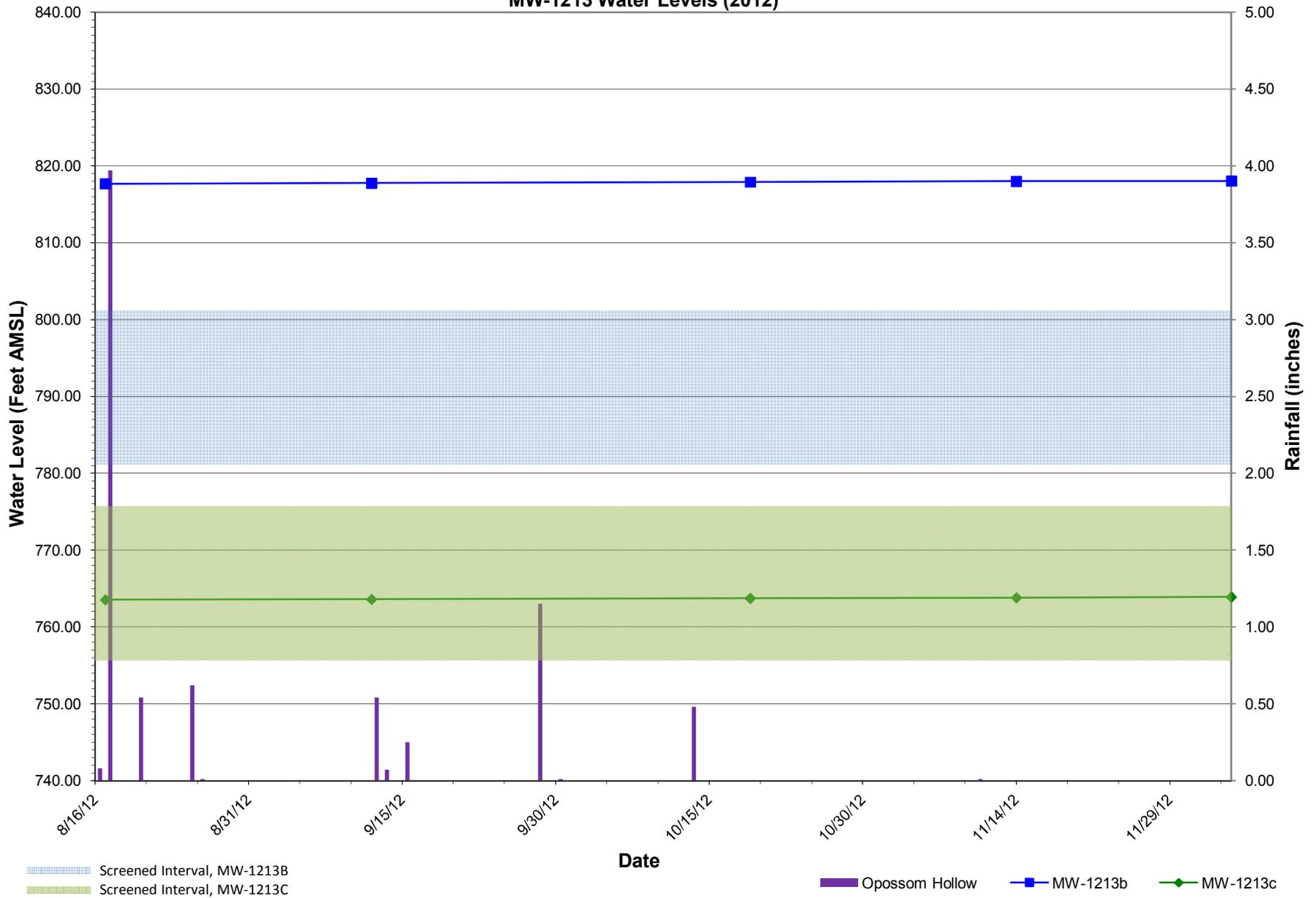
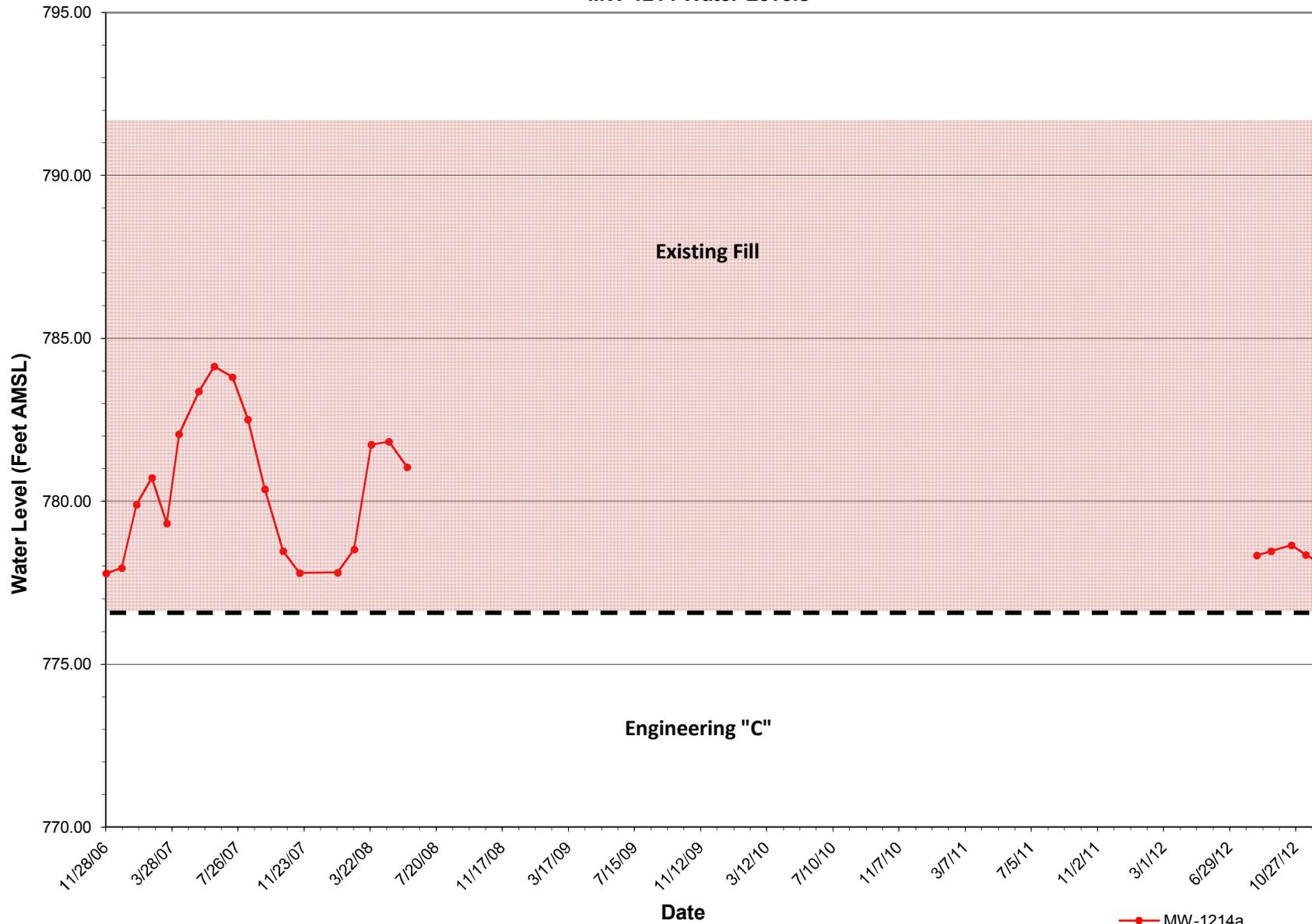




Figure 15c  
MW-1213 Water Levels (2012)



**Figure 16a**  
**MW-1214 Water Levels**



Screened Interval, MW-1214A

MW-1214a

Stratigraphic elevations are approximate.

**Figure 16b**  
**MW-1214 Water Levels (2006 to 2008)**

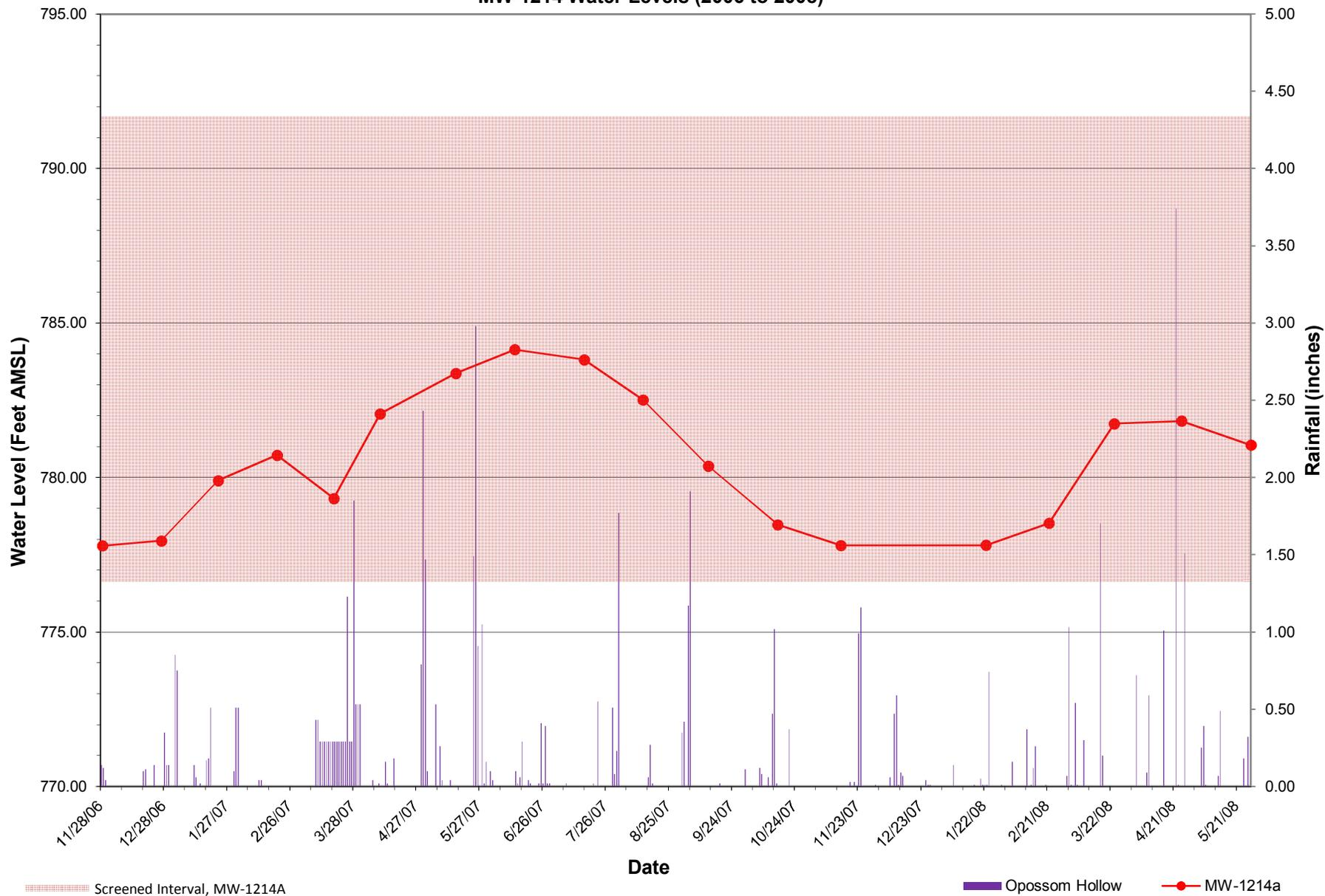
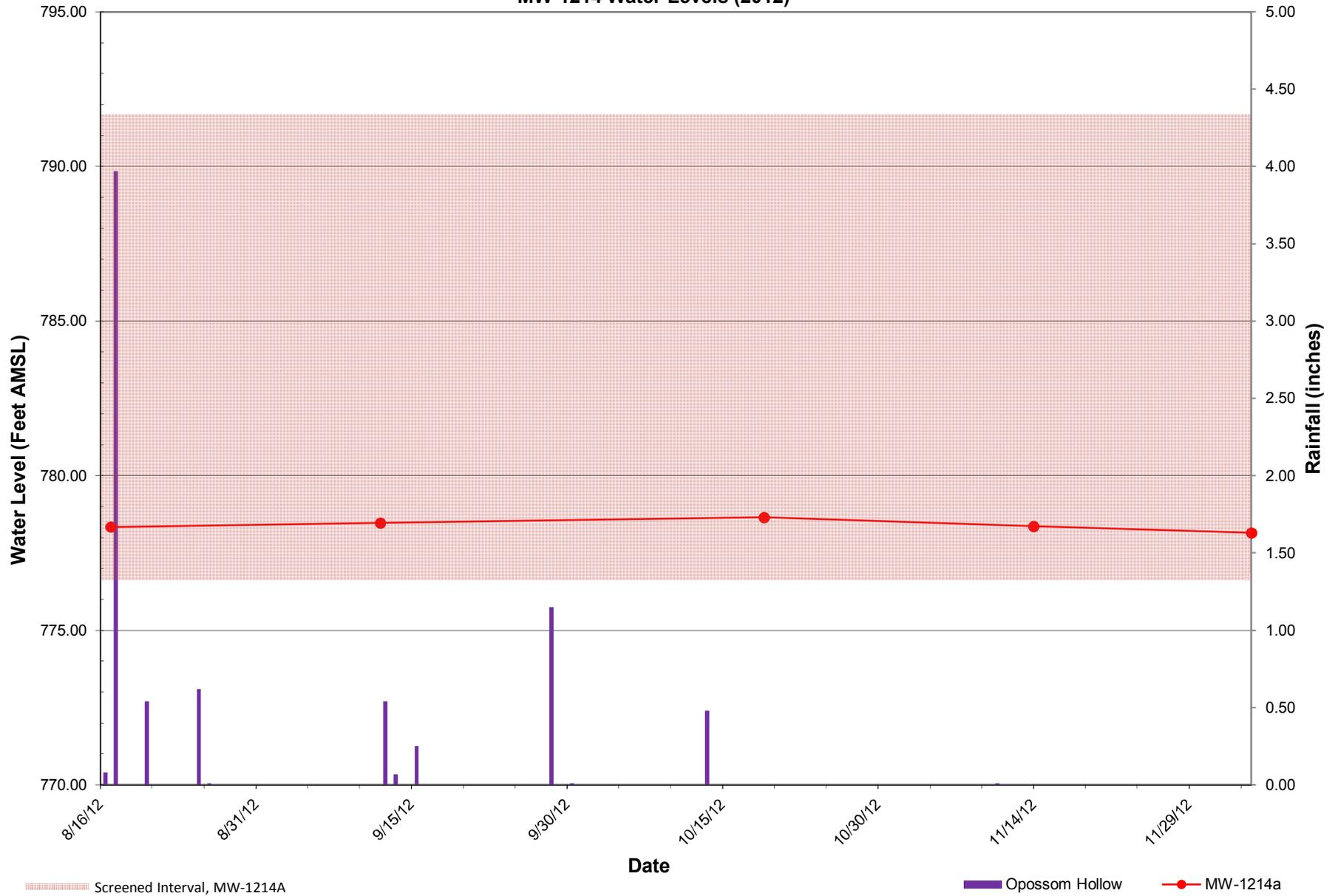
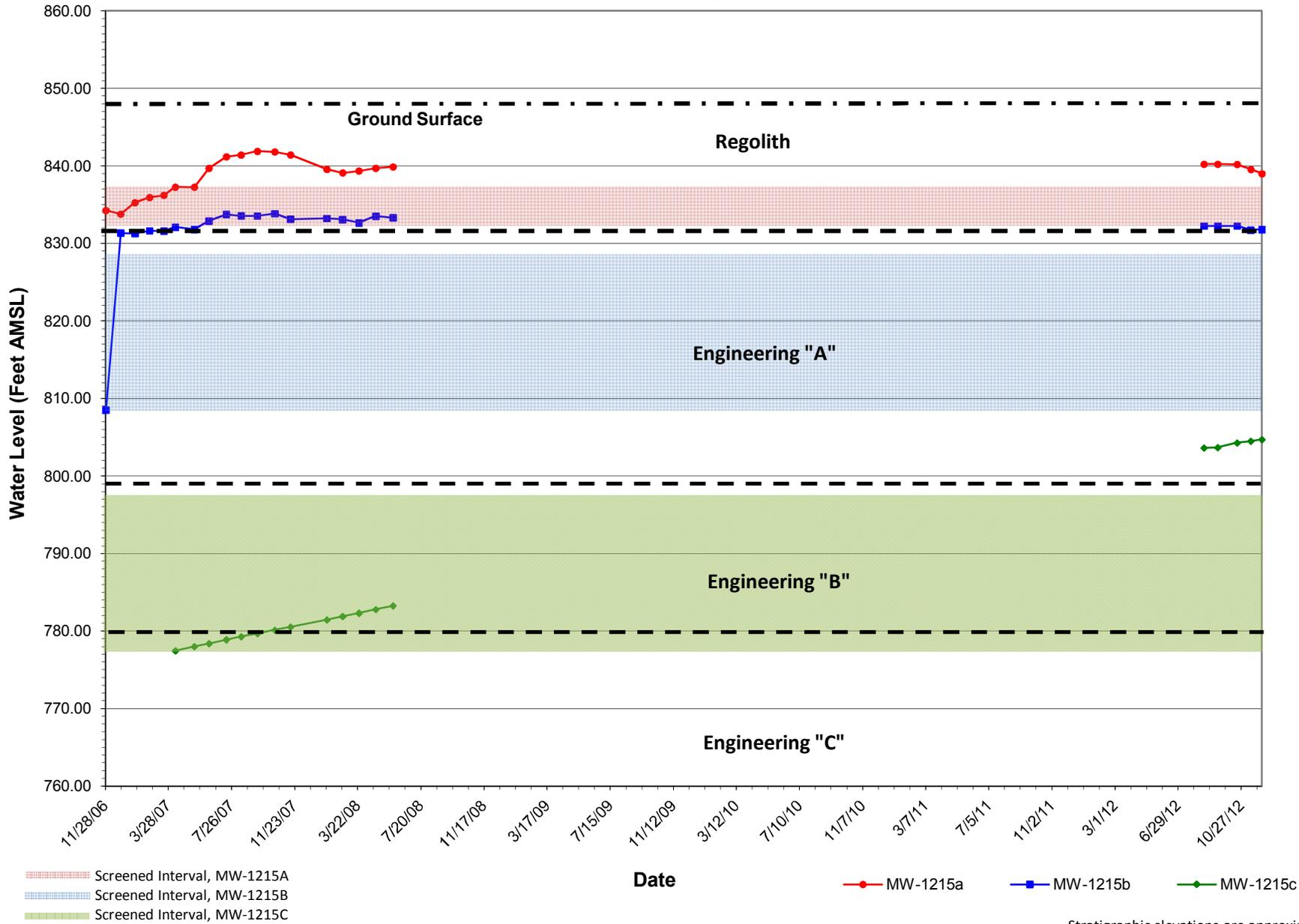


Figure 16c  
MW-1214 Water Levels (2012)

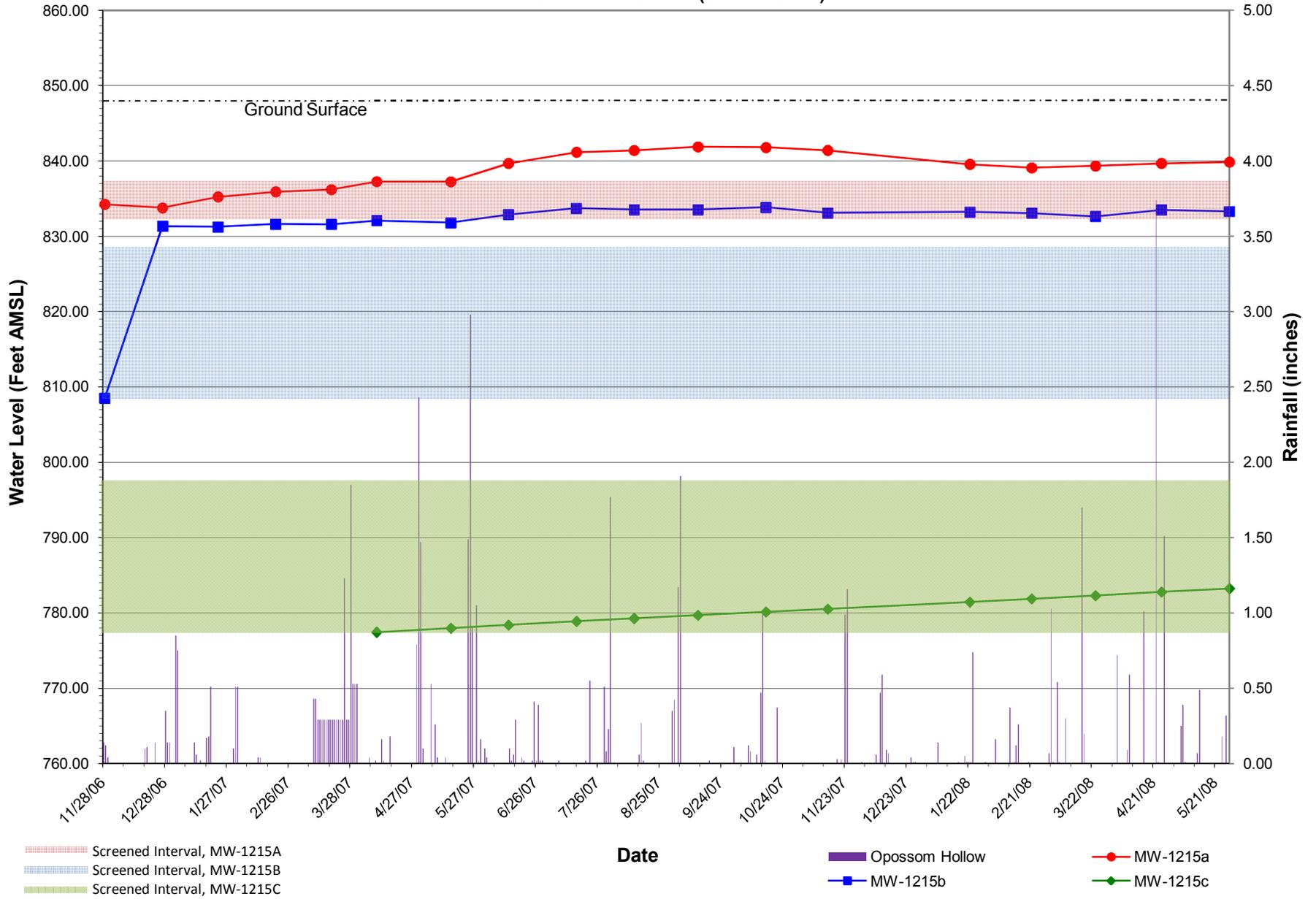


**Figure 17a**  
**MW-1215 Water Levels**

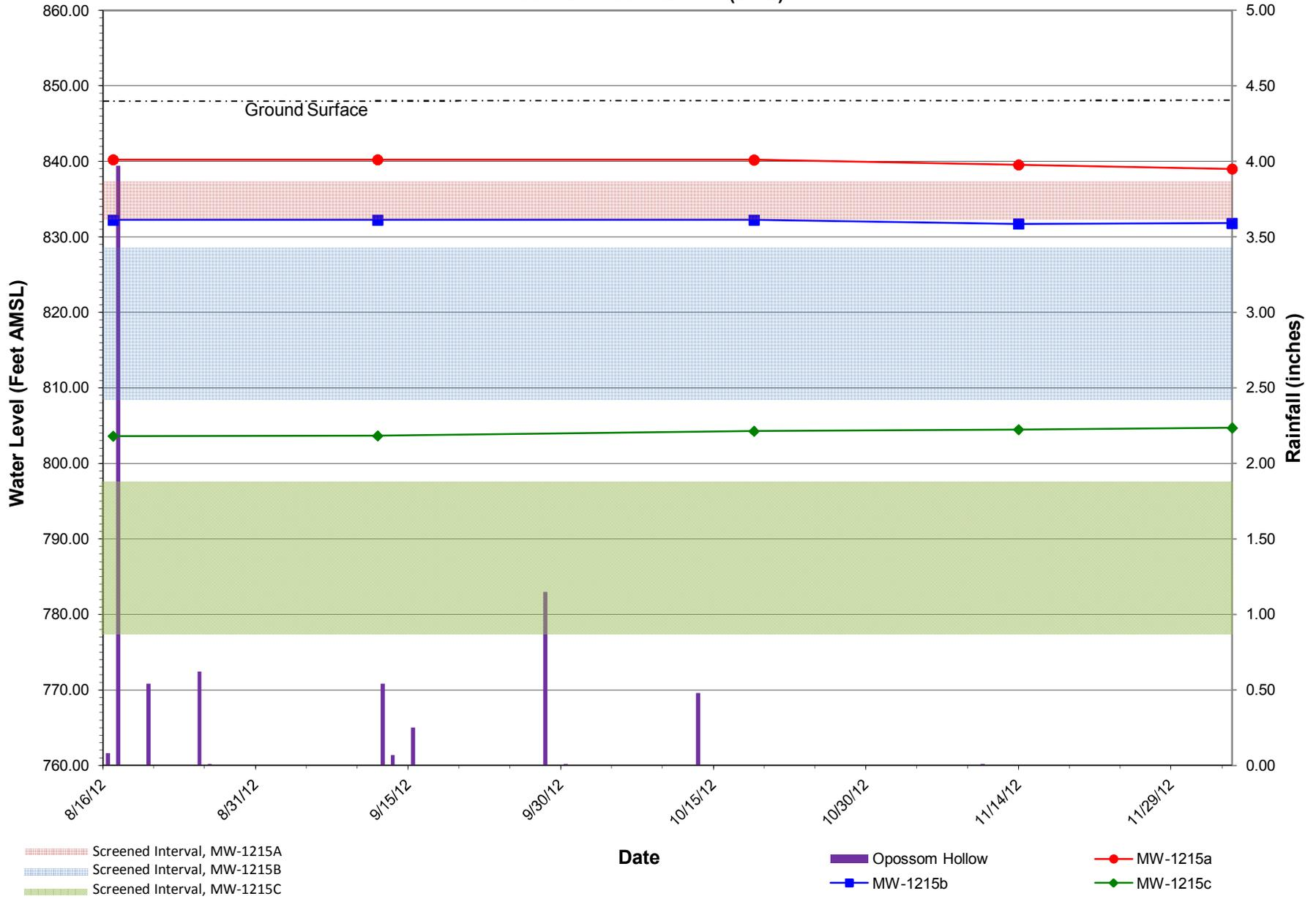


Stratigraphic elevations are approximate.

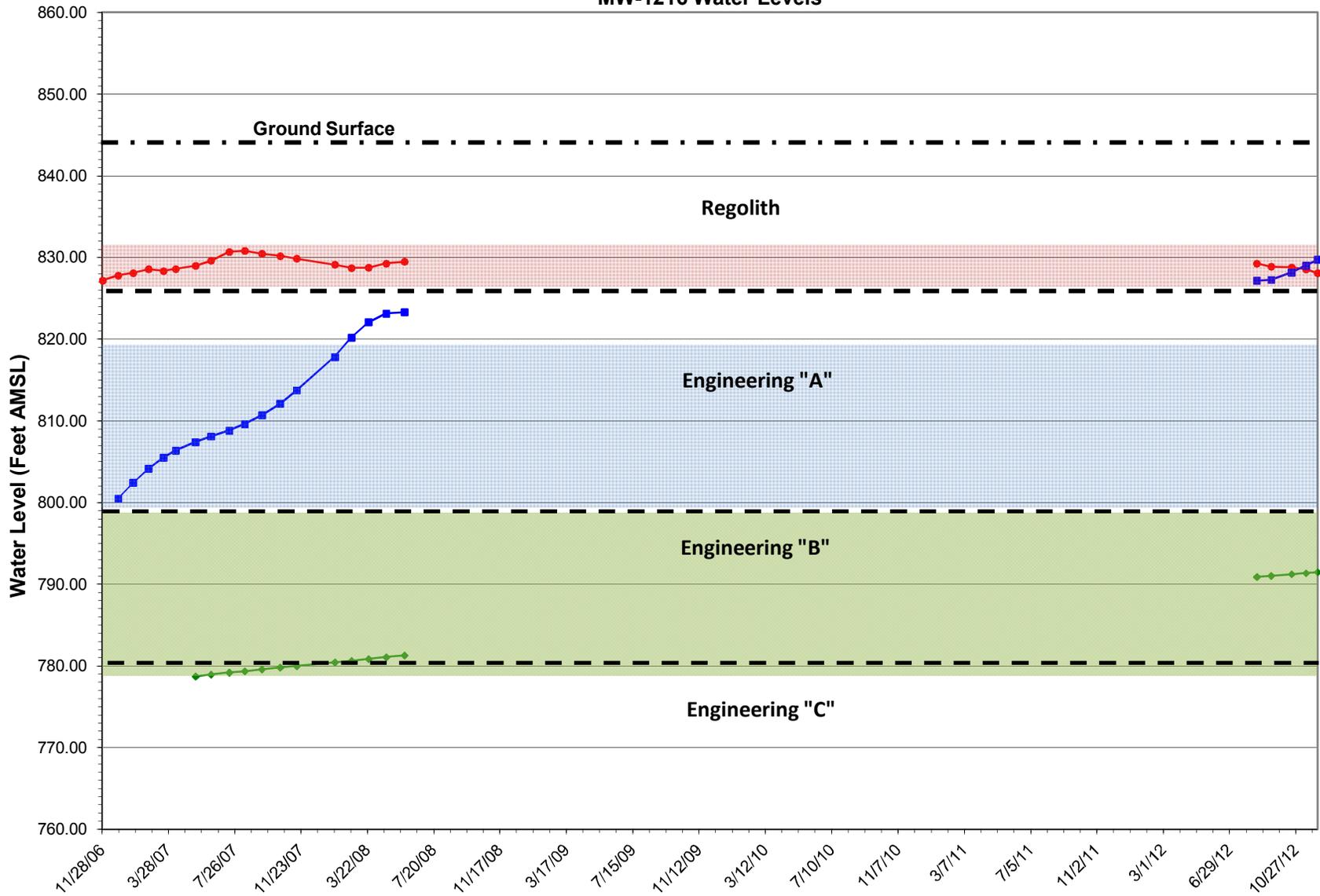
Figure 17b  
MW-1215 Water Levels (2006 to 2008)



**Figure 17c**  
**MW-1215 Water Levels (2012)**



**Figure 18a**  
**MW-1216 Water Levels**



Screened Interval, MW-1216A  
 Screened Interval, MW-1216B  
 Screened Interval, MW-1216C

Date

MW-1216a

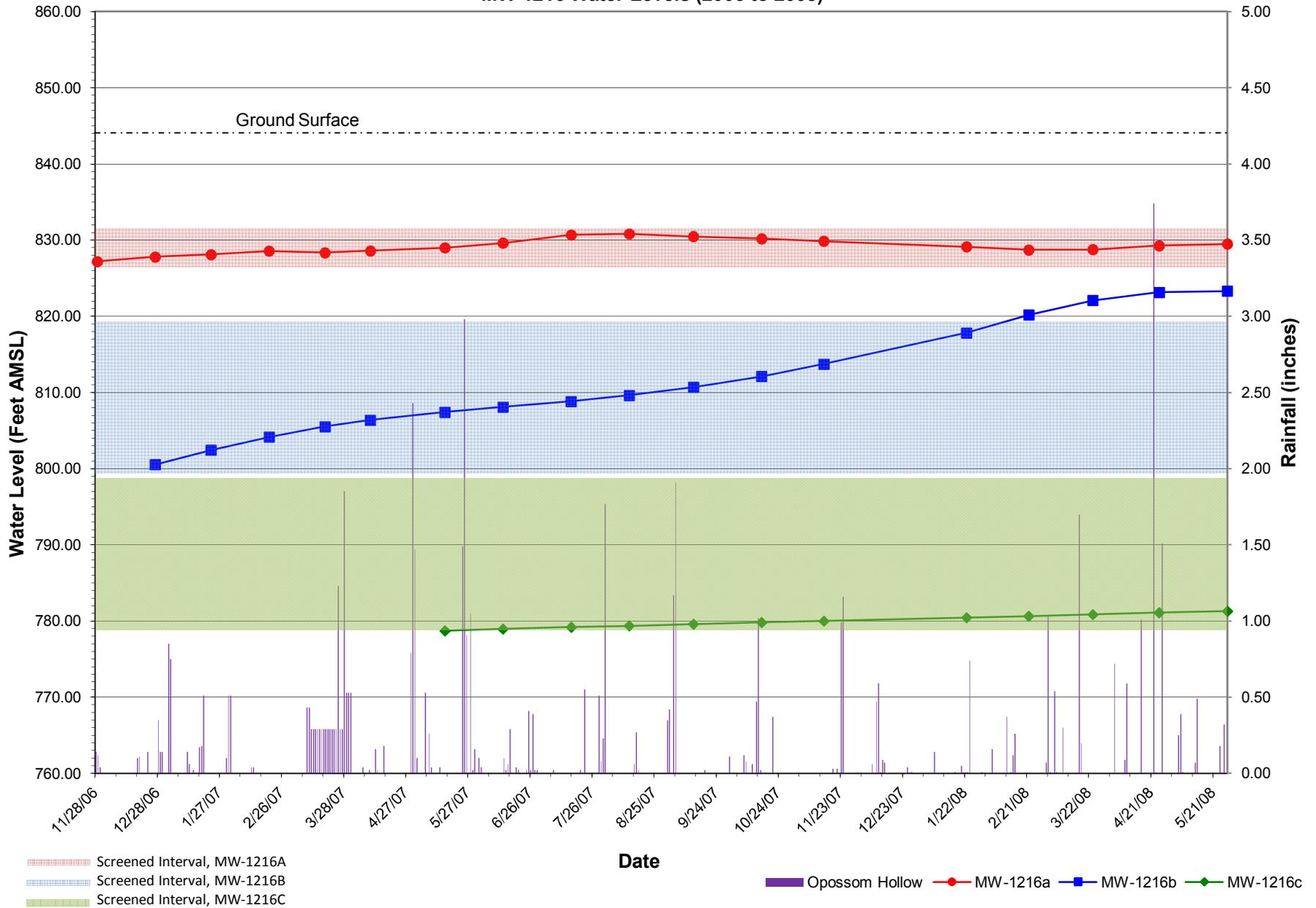
MW-1216b

MW-1216c

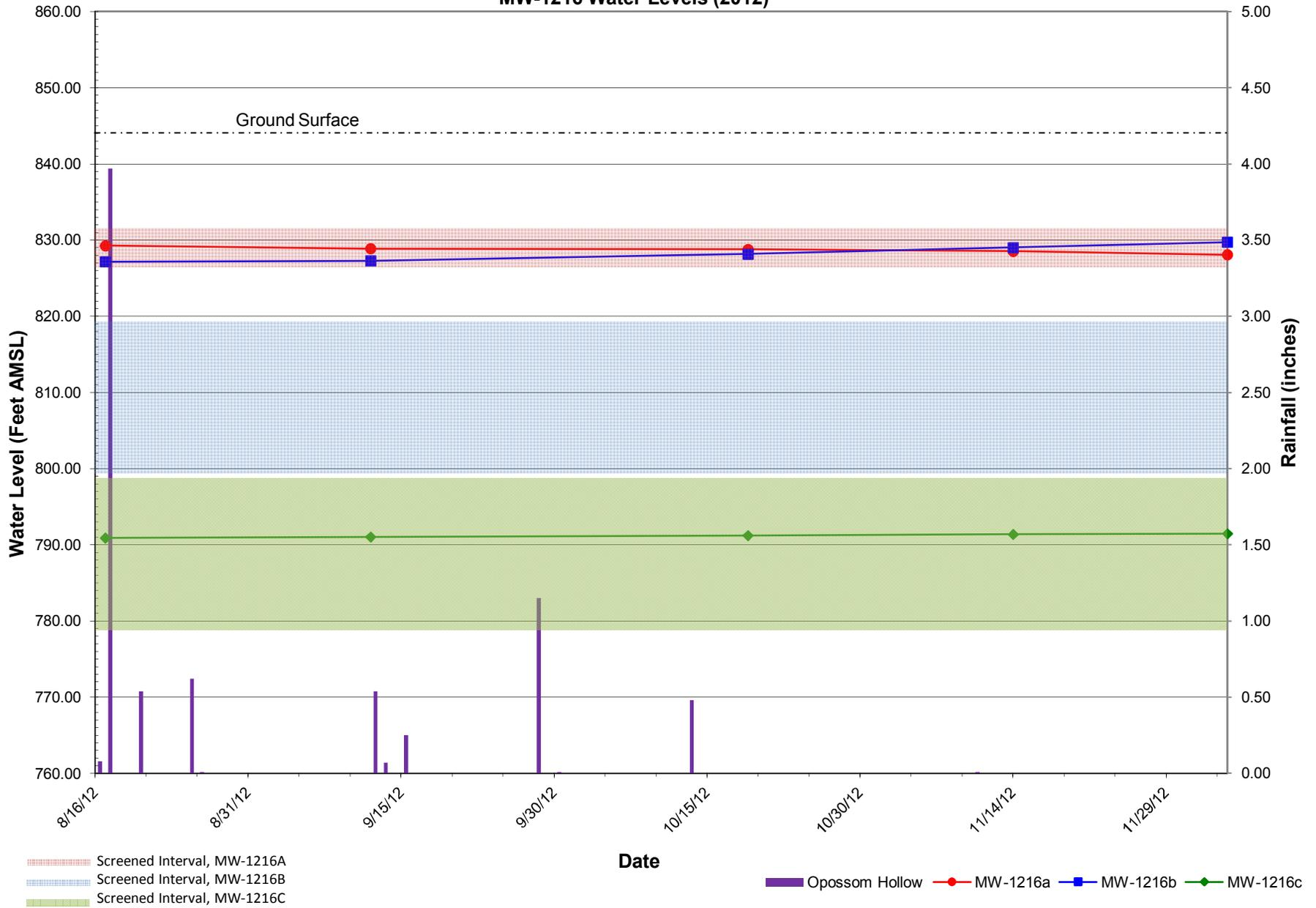
Stratigraphic elevations are approximate.



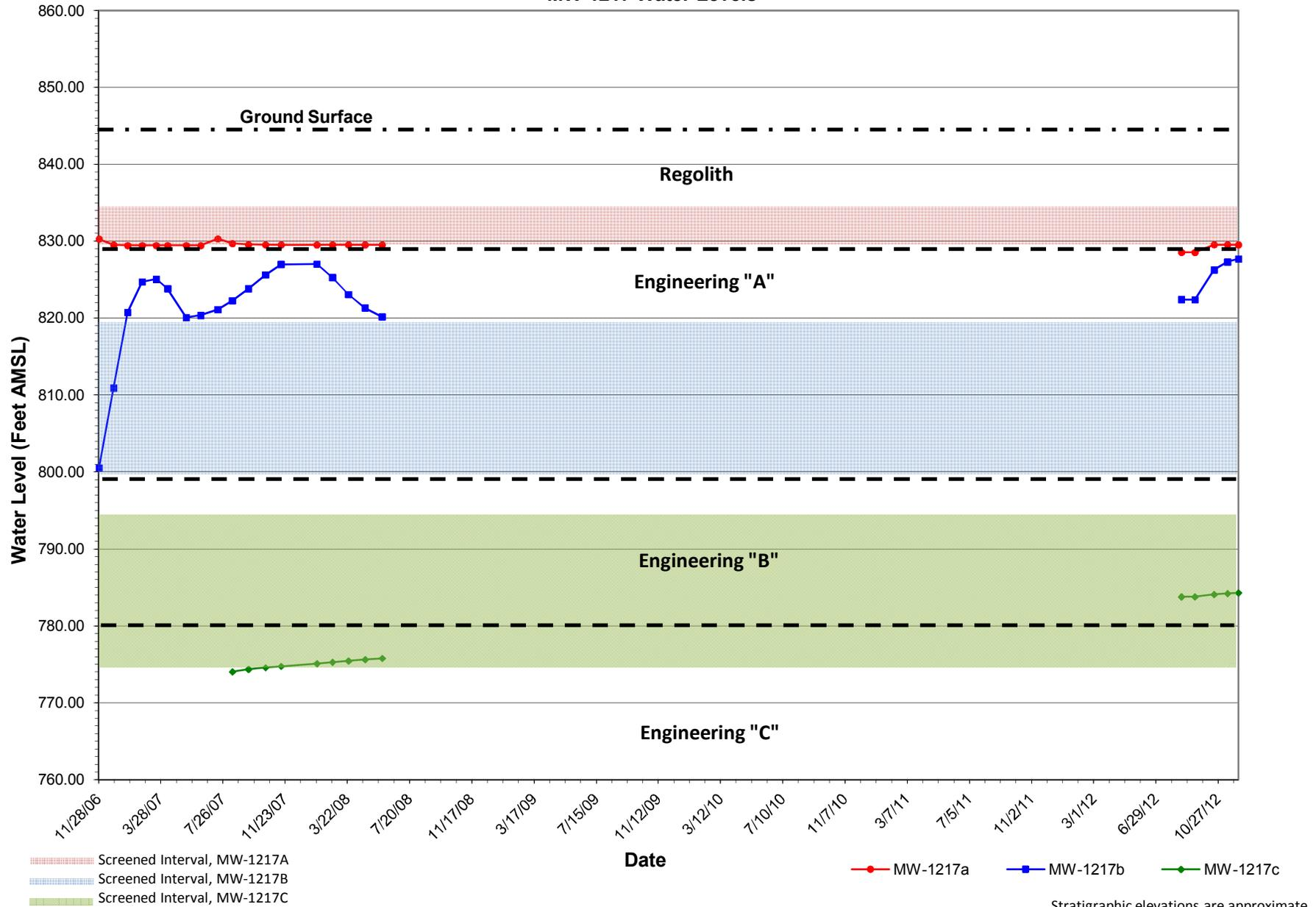
**Figure 18b**  
**MW-1216 Water Levels (2006 to 2008)**



**Figure 18c**  
**MW-1216 Water Levels (2012)**

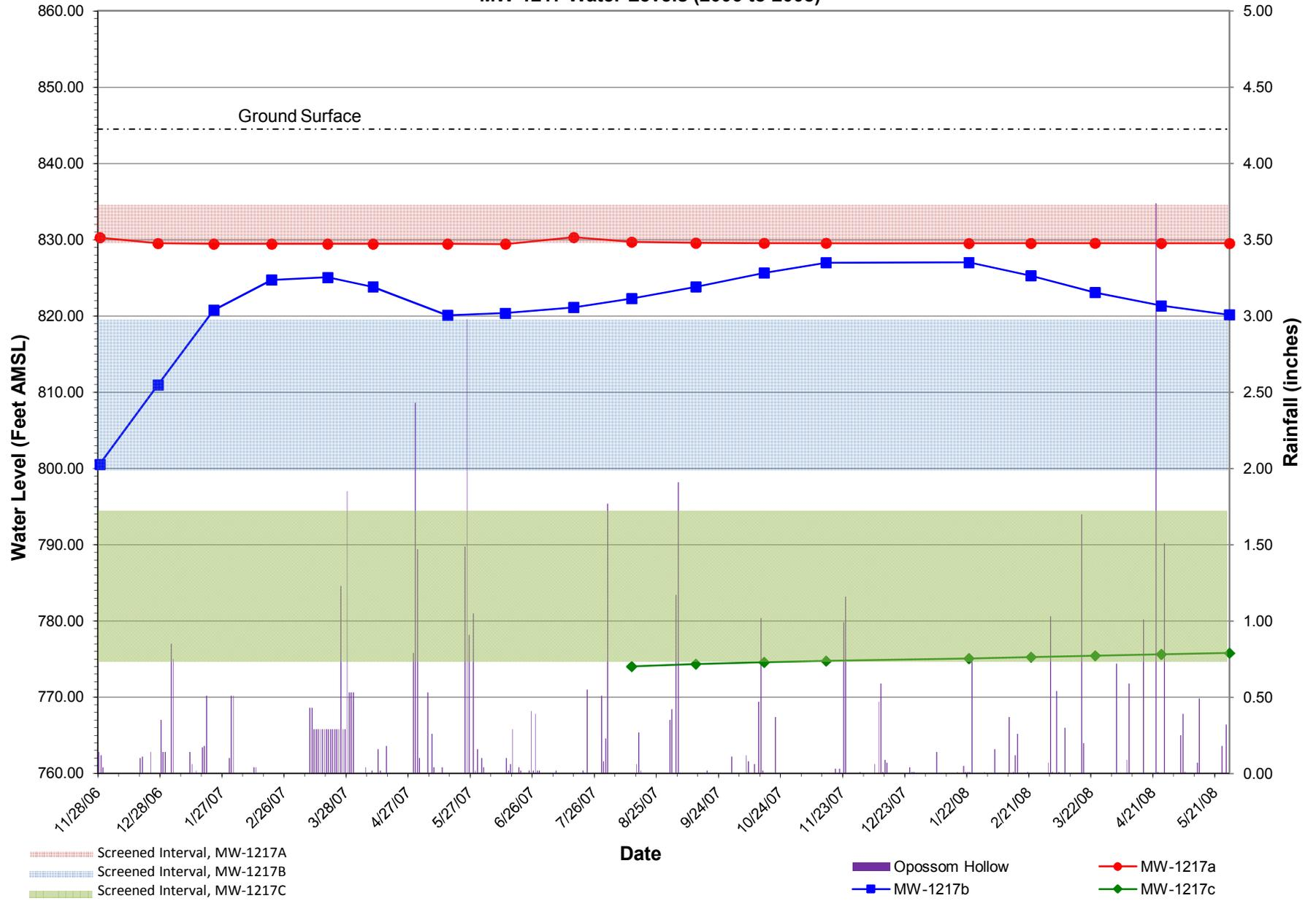


**Figure 19a**  
**MW-1217 Water Levels**

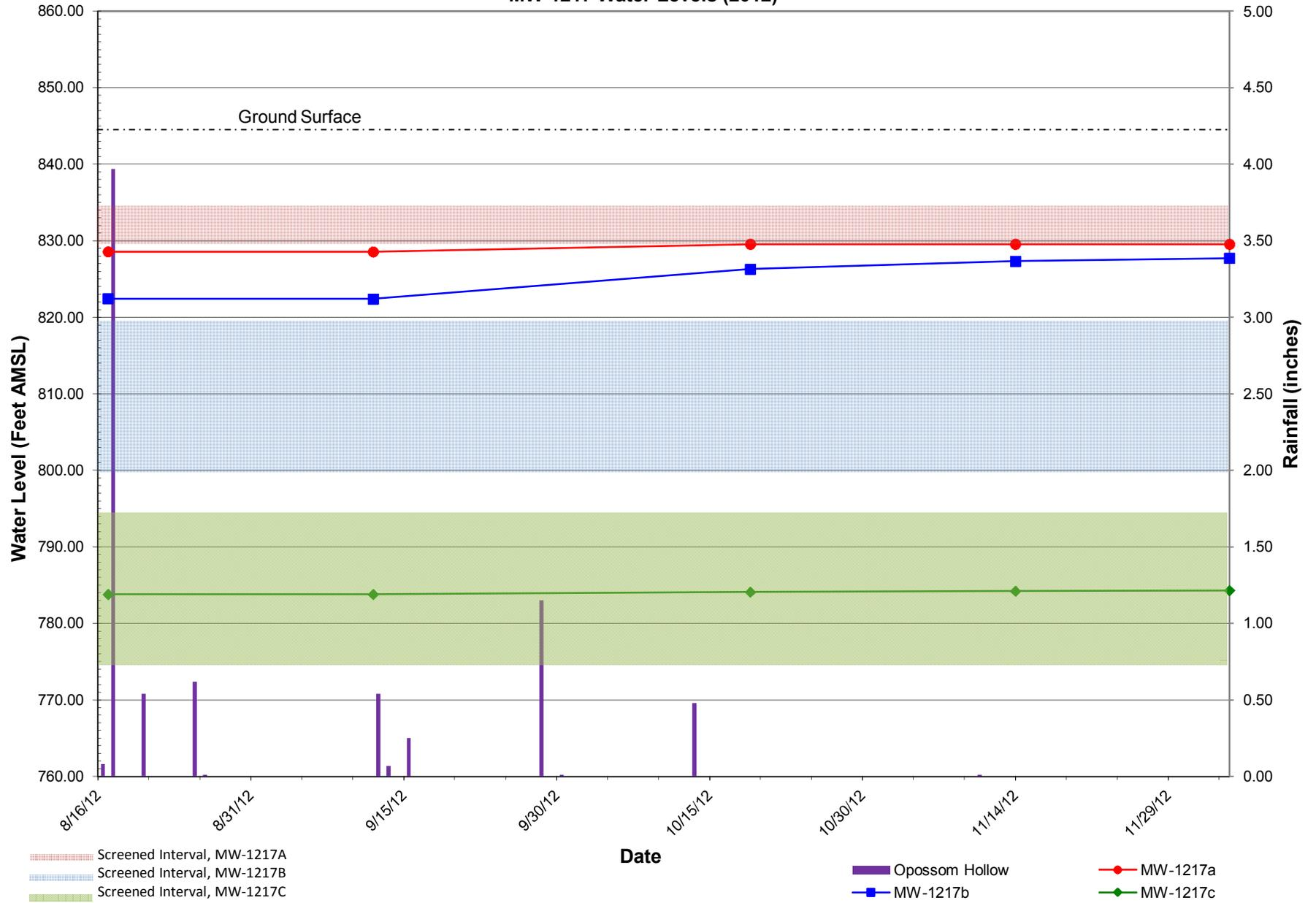


Stratigraphic elevations are approximate.

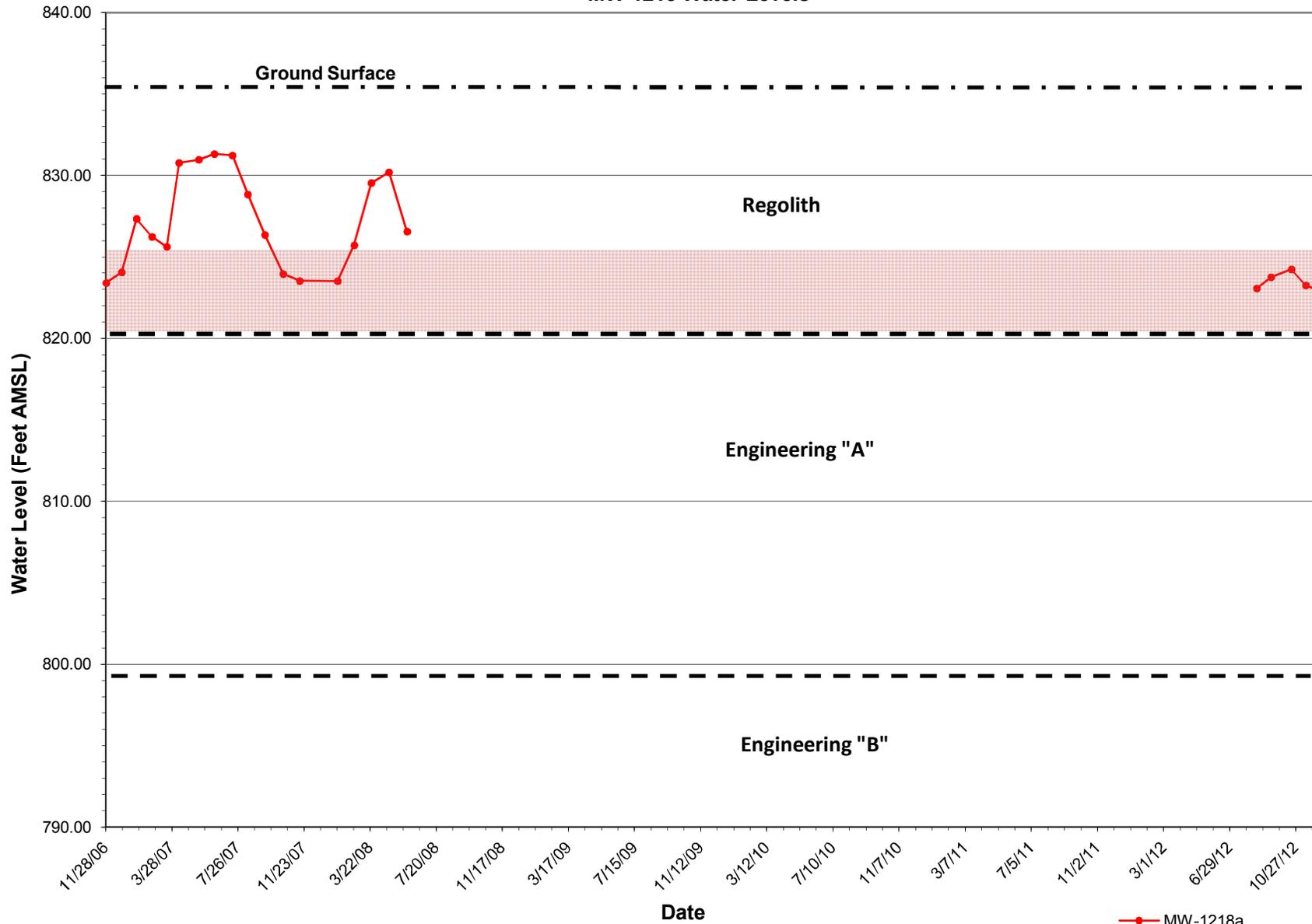
**Figure 19b**  
**MW-1217 Water Levels (2006 to 2008)**



**Figure 19c**  
**MW-1217 Water Levels (2012)**



**Figure 20a**  
**MW-1218 Water Levels**

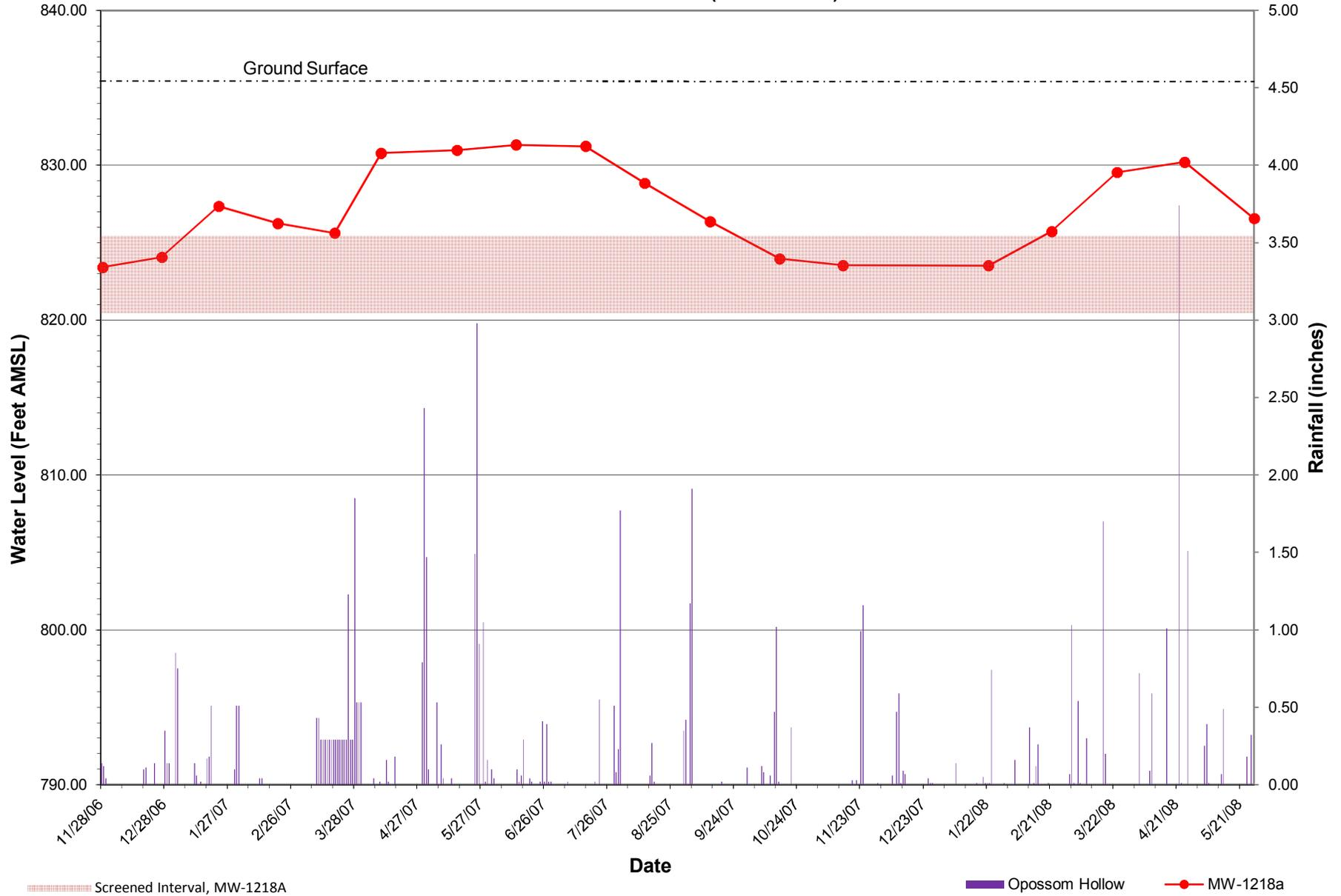


Screened Interval, MW-1218A

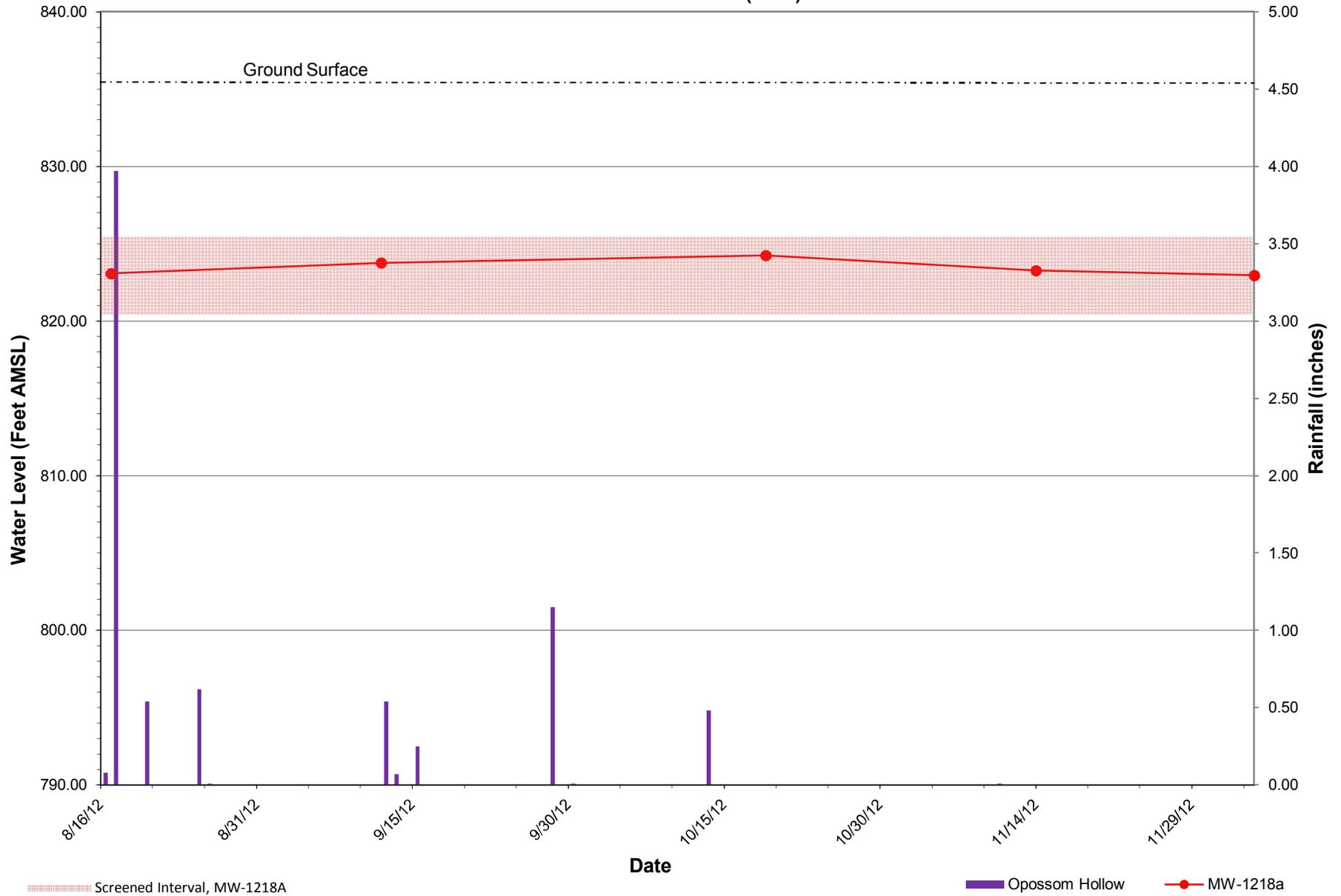
MW-1218a

Stratigraphic elevations are approximate.

**Figure 20b**  
**MW-1218 Water Levels (2006 to 2008)**

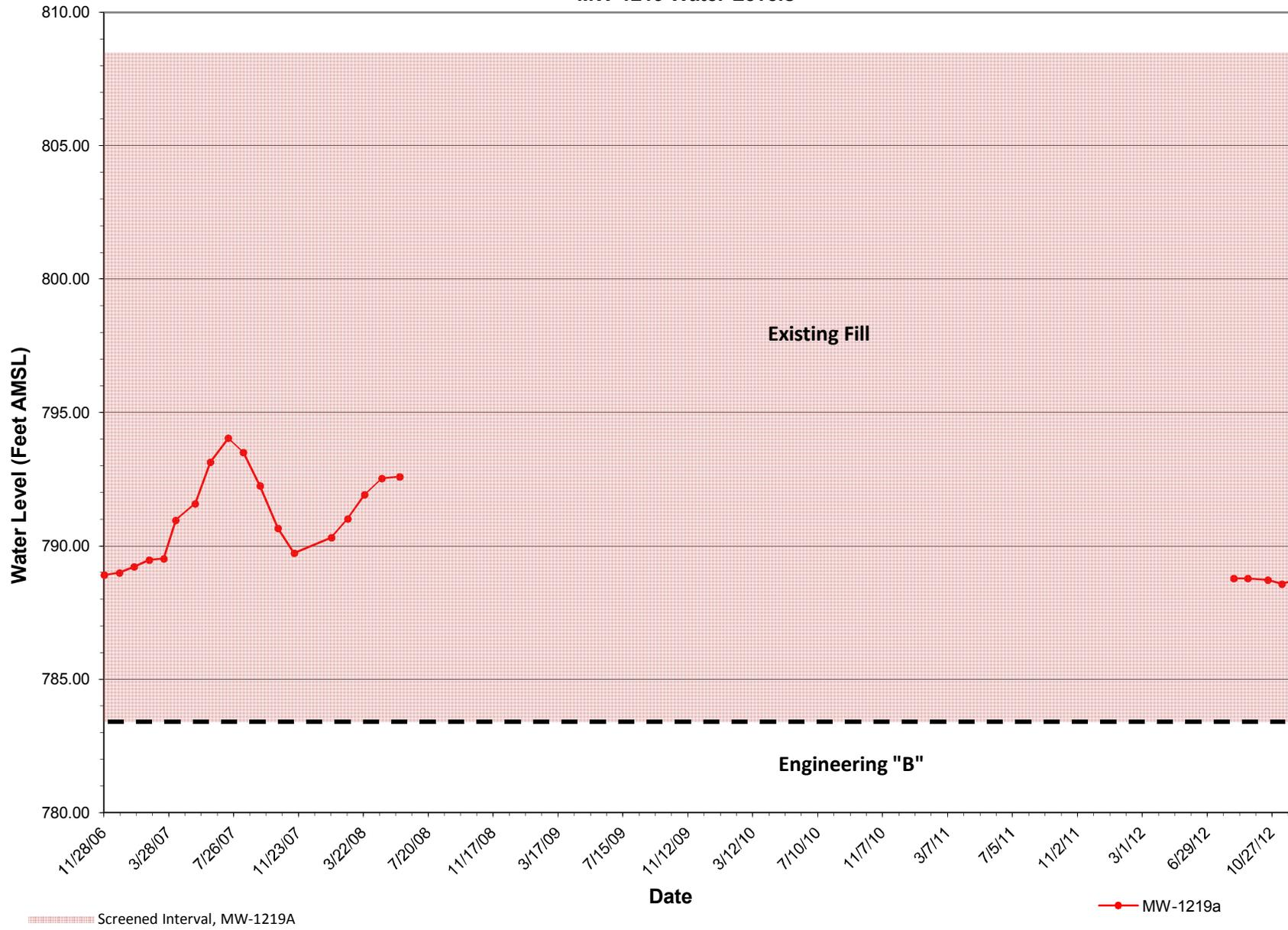


**Figure 20c**  
**MW-1218 Water Levels (2012)**





**Figure 21a**  
**MW-1219 Water Levels**



Stratigraphic elevations are approximate.

**Figure 21b**  
**MW-1219 Water Levels (2006 to 2008)**

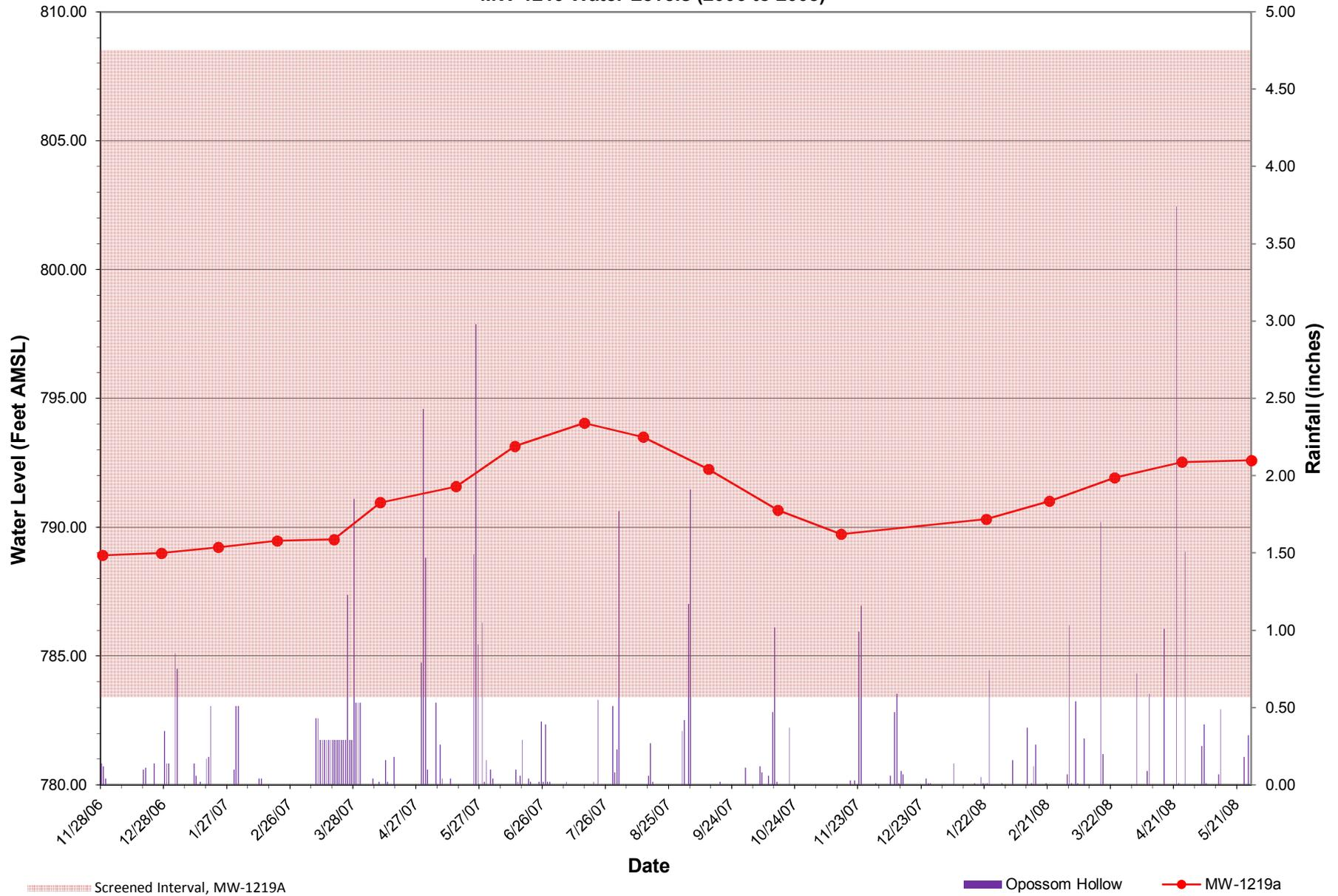


Figure 21c  
MW-1219 Water Levels (2012)

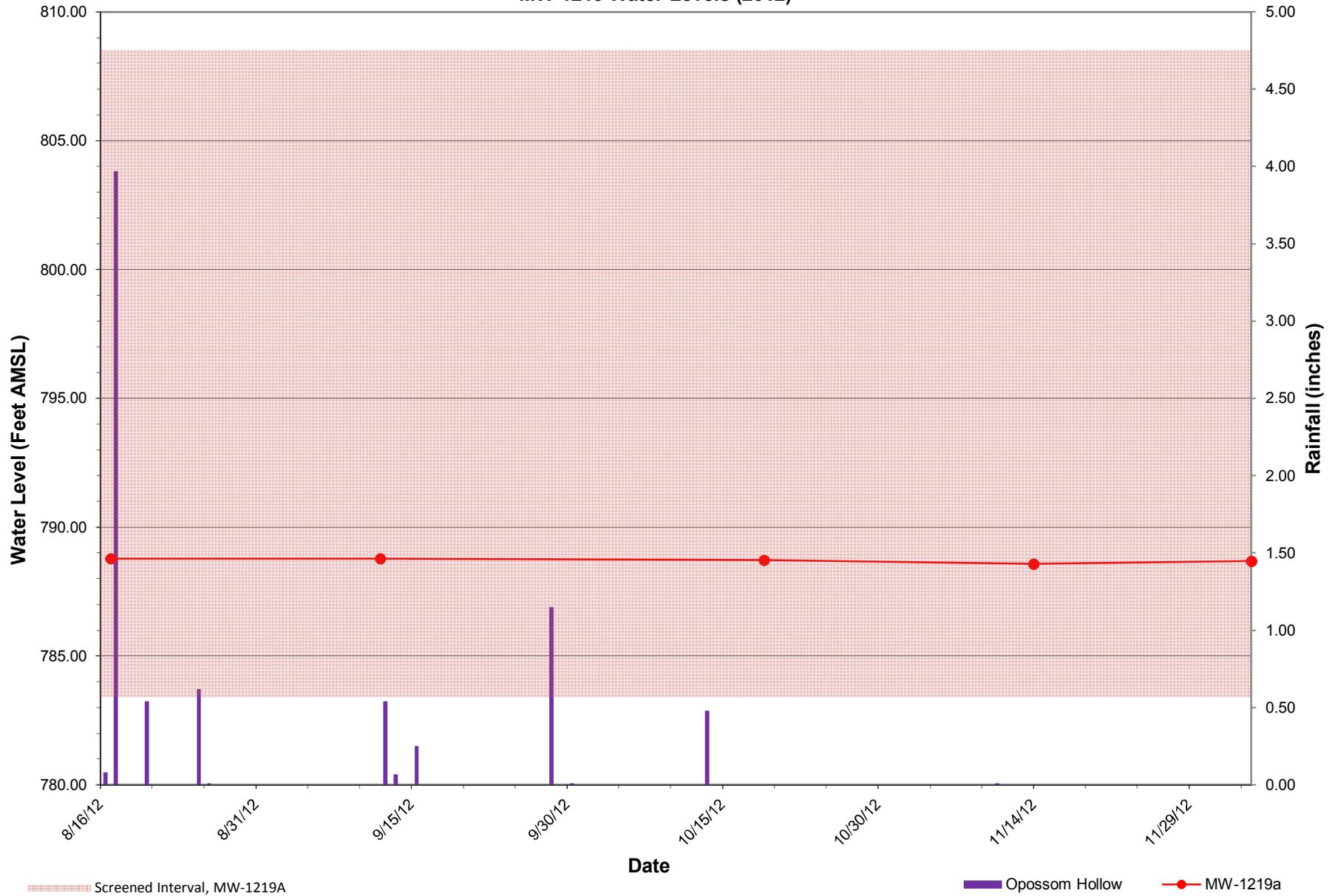
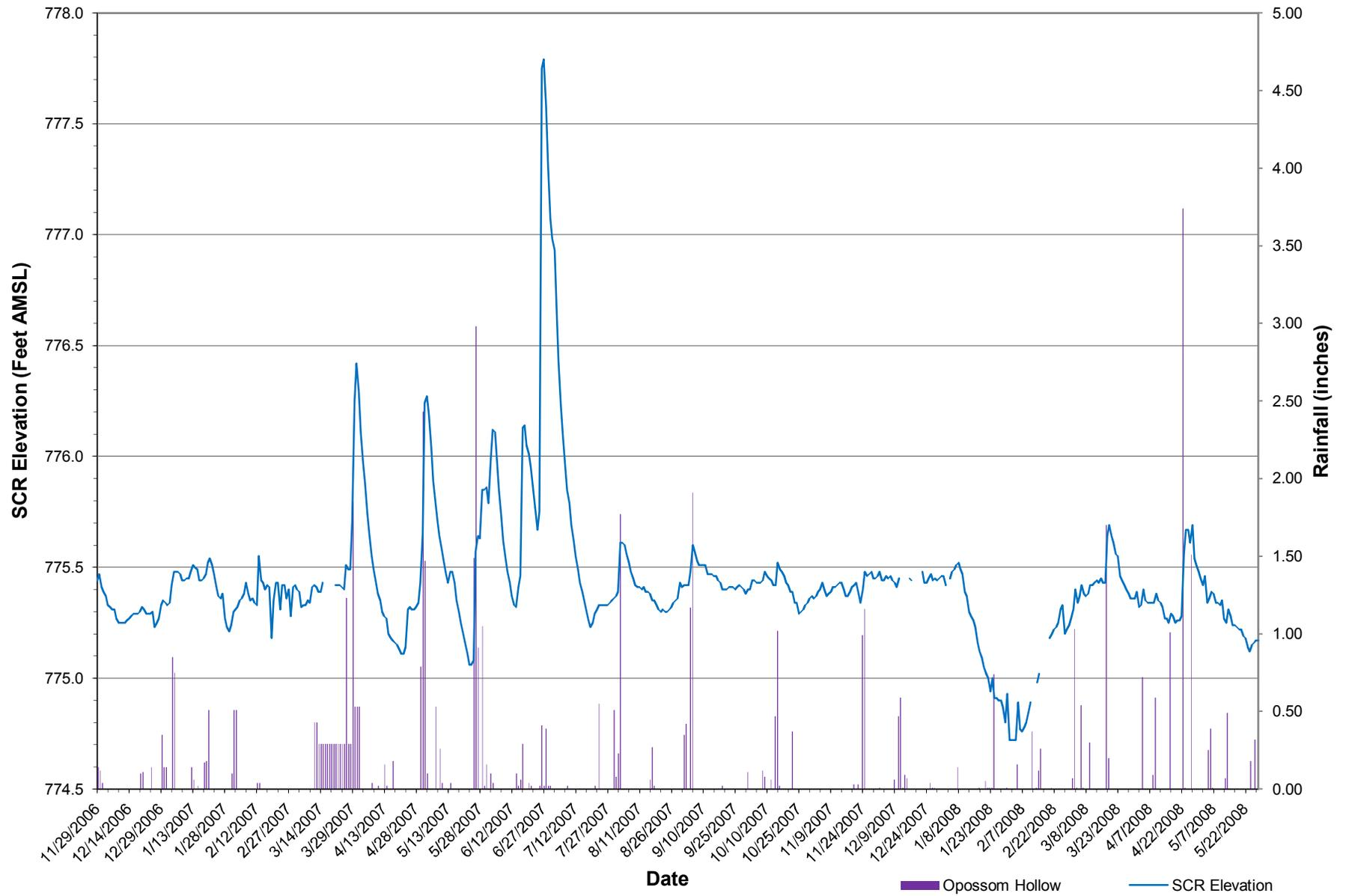


Figure 22a  
Squaw Creek Reservoir Elevation



**Figure 22b**  
**Squaw Creek Reservoir Elevation**

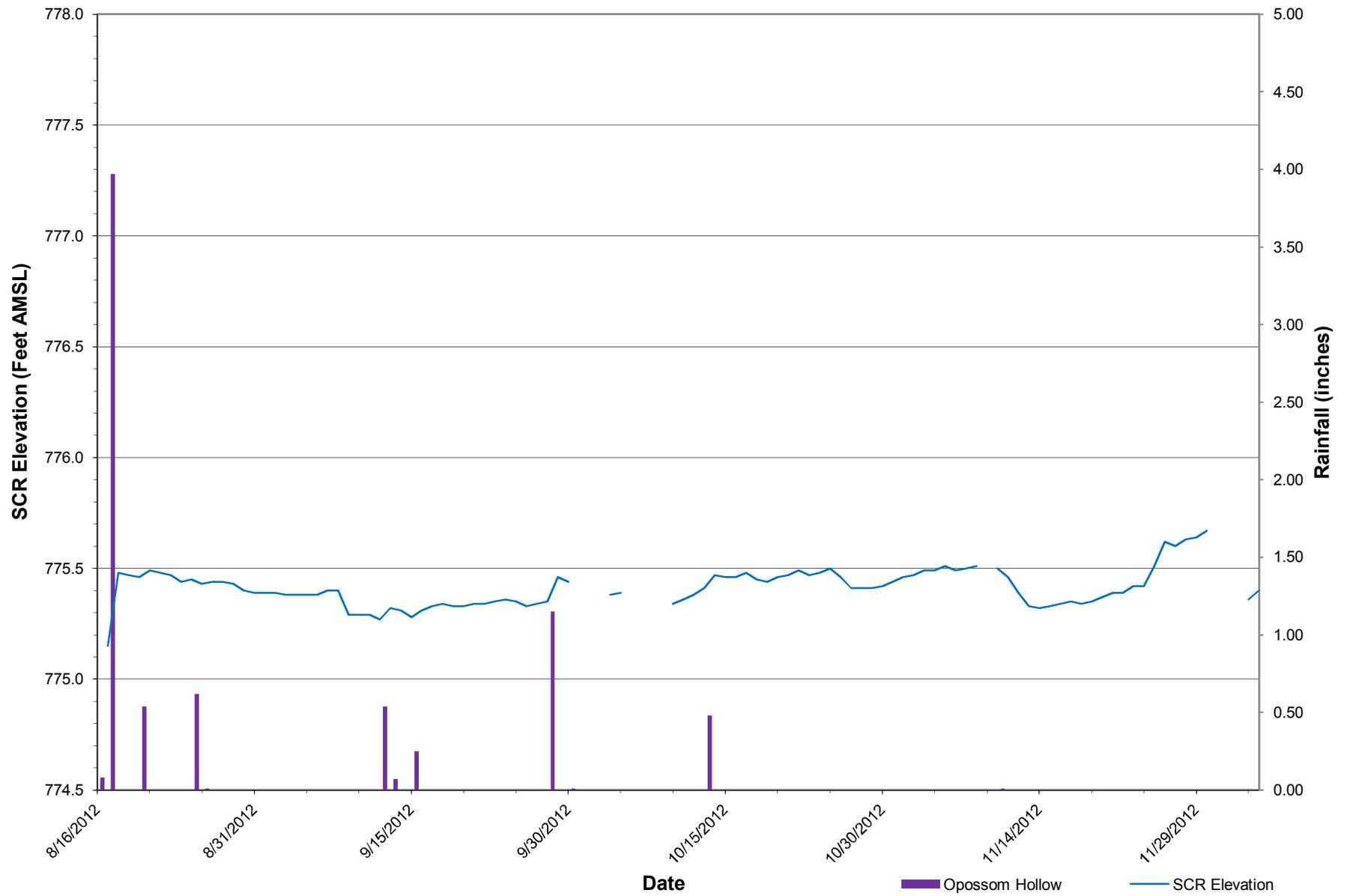
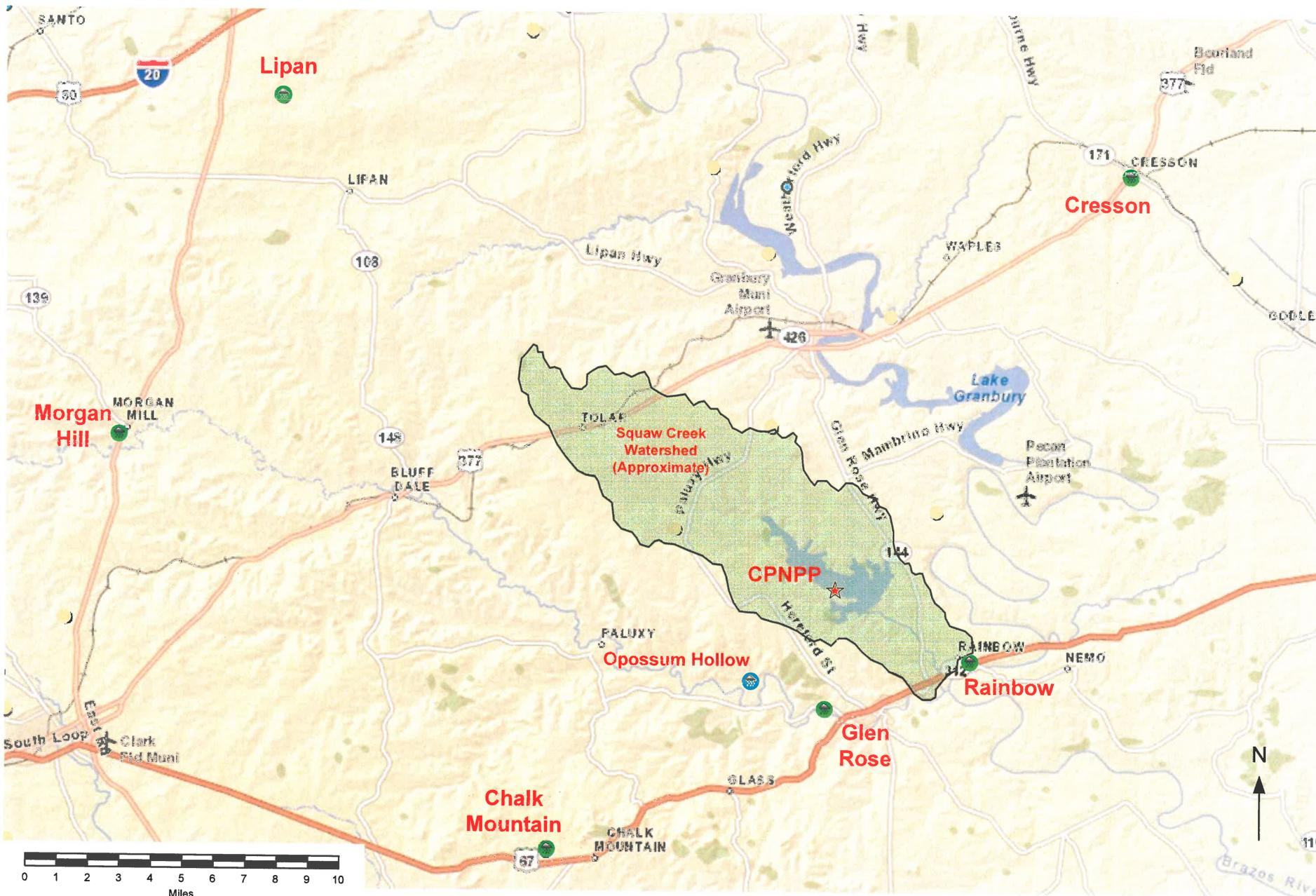


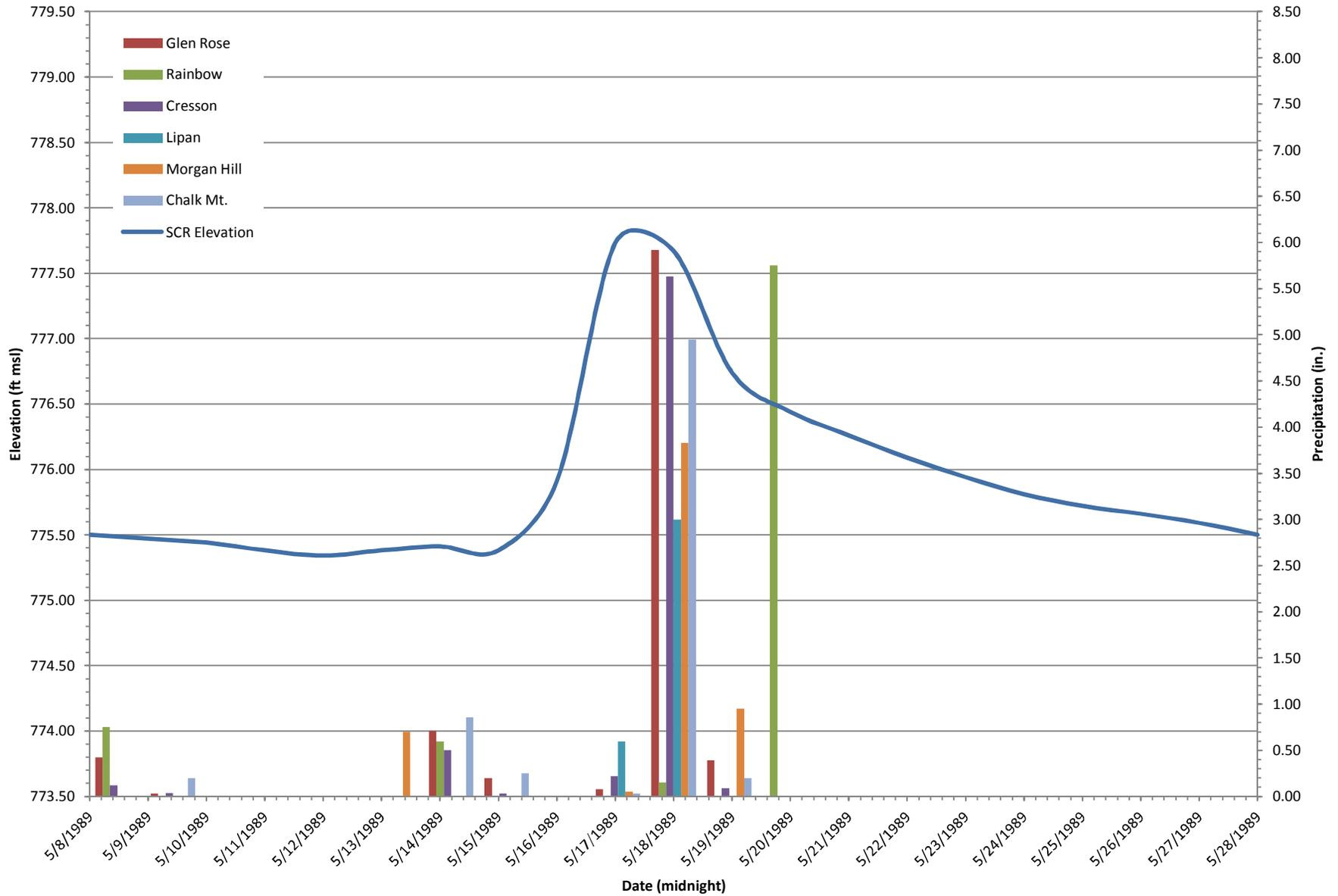
Figure 23  
NOAA Precipitation Gauge Locations



● NOAA Precipitation Gauge

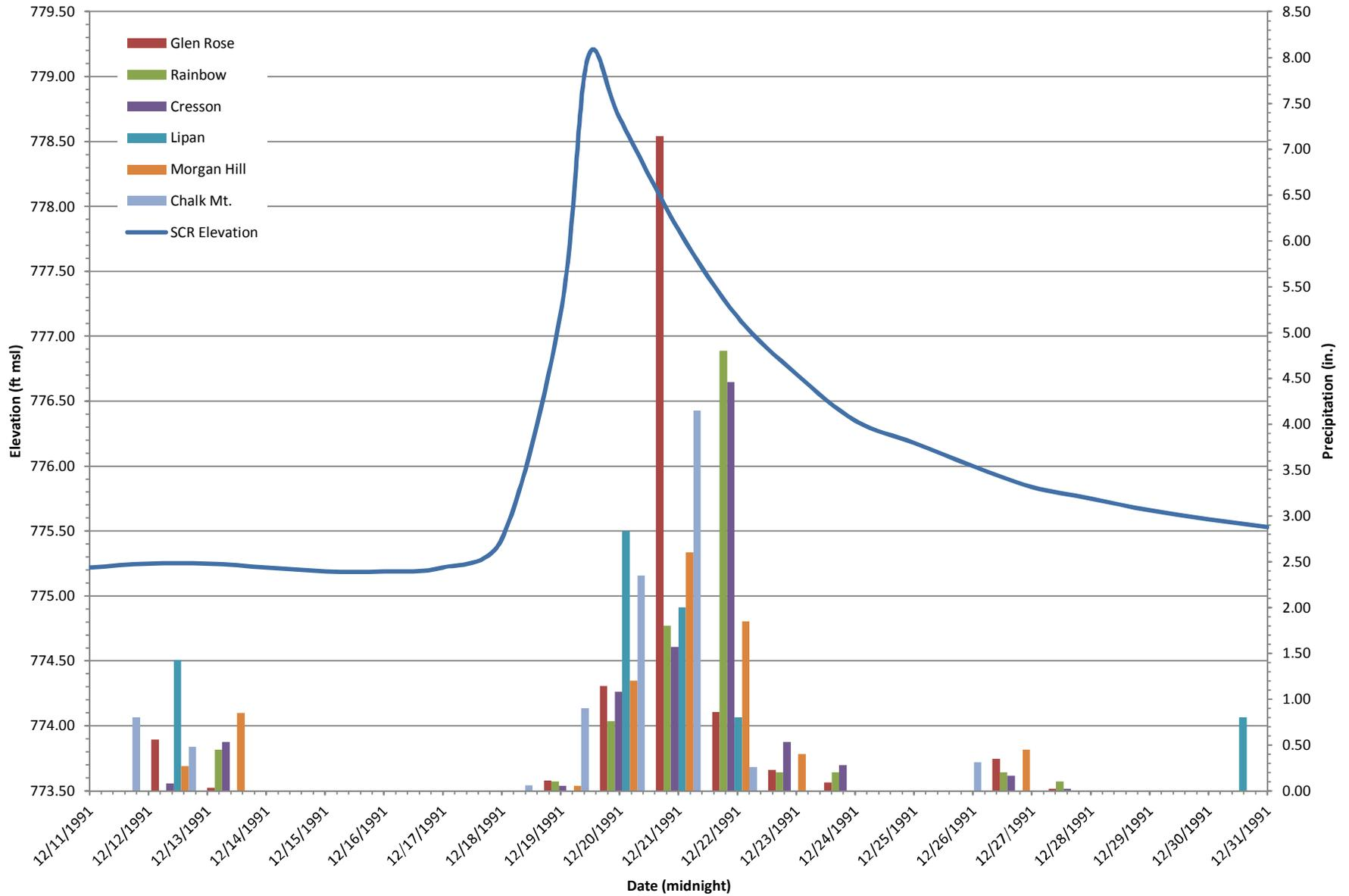


**Figure 25**  
**SCR Elevation during the May 1989 Extreme Rainfall Event**





**Figure 26**  
**SCR Elevation during the December 1991 Extreme Rainfall Event**







## Tables

**Table 1**  
**Groundwater Monitoring Wells Installation Details**

Monitoring Well	TOC Elevation	Reference	Well Depth	Screen Length	Top of Screen	Btm of Screen*	Boring Depth
	(ft amsl)	(ft amsl)	(ft btoc)	(ft)	(ft amsl)	(ft amsl)	(ft bgs)
MW-1200b	851.44	848.91	57.92	20.00	813.97	793.97	55.39
MW-1200c	851.32	848.97	97.39	20.00	774.38	754.38	95.04
MW-1201a	866.02	863.19	21.78	10.00	854.69	844.69	18.95
MW-1201b	865.91	863.15	57.97	20.00	828.39	808.39	55.21
MW-1201c	865.76	863.08	87.89	20.00	798.32	778.32	85.21
MW-1202b	855.62	853.57	67.41	20.00	808.66	788.66	65.36
MW-1202c	856.17	853.86	102.64	20.00	773.98	753.98	100.33
MW-1203a	862.18	862.44	16.69	5.00	850.94	845.94	16.95
MW-1203b	861.87	862.08	50.51	20.00	831.81	811.81	50.72
MW-1203c	862.16	862.42	75.67	20.00	806.94	786.94	75.93
MW-1204a	844.31	841.87	27.77	10.00	826.99	816.99	25.33
MW-1204b	845.35	841.87	57.18	25.00	813.62	788.62	53.70
MW-1204c	844.68	842.18	93.06	20.00	772.07	752.07	90.56
MW-1205a	860.07	857.61	15.71	5.00	849.81	844.81	13.25
MW-1205b	860.25	857.97	62.71	20.00	817.99	797.99	60.43
MW-1205c	859.73	857.45	93.03	20.00	787.15	767.15	90.75
MW-1206a	835.37	833.12	27.65	10.00	818.17	808.17	25.40
MW-1206b	835.40	833.20	52.70	20.00	803.15	783.15	50.50
MW-1206c	836.05	833.08	88.95	20.00	767.55	747.55	85.98
MW-1207a	851.30	848.95	17.69	5.00	839.06	834.06	15.34
MW-1207b	851.00	848.40	48.44	20.00	823.01	803.01	45.84
MW-1207c	851.16	848.57	73.25	20.00	798.36	778.36	70.66
MW-1208a	820.08	817.43	47.60	20.00	792.93	772.93	44.95
MW-1209a	811.88	809.21	42.93	20.00	789.40	769.40	40.26
MW-1209b	811.69	808.66	68.59	20.00	763.55	743.55	65.56
MW-1209c	811.41	808.45	103.32	20.00	728.54	708.54	100.36
MW-1210b	830.64	827.97	48.18	20.00	802.91	782.91	45.51
MW-1210c	830.58	827.92	82.73	20.00	768.30	748.30	80.07
MW-1211a	813.03	810.38	52.93	20.00	780.55	760.55	50.28
MW-1211b	813.24	810.57	77.23	25.00	761.46	736.46	74.56
MW-1212a	822.59	820.04	38.24	15.00	799.80	784.80	35.69
MW-1212b	822.96	820.27	58.23	15.00	780.18	765.18	55.54
MW-1212c	822.57	819.93	88.25	20.00	754.77	734.77	85.61
MW-1213b	848.63	845.92	67.97	20.00	801.11	781.11	65.26
MW-1213c	848.31	845.55	92.92	20.00	775.84	755.84	90.16
MW-1214a	824.16	821.36	47.78	15.00	791.83	776.83	44.98
MW-1215a	850.63	847.97	18.69	5.00	837.39	832.39	16.03
MW-1215b	851.05	848.47	42.89	20.00	828.61	808.61	40.31
MW-1215c	850.34	847.77	73.33	20.00	797.46	777.46	70.76
MW-1216a	846.39	843.74	20.63	5.00	831.21	826.21	17.98
MW-1216b	846.92	844.36	48.20	20.00	819.17	799.17	45.64
MW-1216c	846.65	844.04	68.39	20.00	798.71	778.71	65.78
MW-1217a	846.98	844.35	17.75	5.00	834.68	829.68	15.12
MW-1217b	847.38	844.83	48.21	20.00	819.62	799.62	45.66
MW-1217c	846.89	844.30	72.99	20.00	794.35	774.35	70.40
MW-1218a	838.06	835.48	18.05	5.00	825.46	820.46	15.47
MW-1219a	838.72	836.35	55.74	25.00	808.43	783.43	53.37
RW-1	818.69	816.19	64.23	30.00	784.91	754.91	61.73
OW-1	819.07	816.57	60.10	25.00	784.42	759.42	57.60
OW-2	818.88	816.33	54.21	20.00	785.12	765.12	51.66
OW-3	818.30	815.80	66.50	30.00	782.25	752.25	64.00

(Luminant 2012a, Table 2.4.12-208)

\*Bottom of screen includes 0.45 foot (5.4 inches) for bottom cap and threads.  
Bottom of Screen Elevation = Reference Elevation - Well Depth + 0.45 ft

TOC - Top of casing  
btoc - below top of casing  
bgs - below ground surface  
amsl - above mean sea level  
ft - feet

Table 2  
CPNPP Groundwater Elevation Table  
November 2006 to June 2007

Monitoring Well	11/29/2006		12/27/2006		1/23/2007		2/20/2007		3/19/2007		4/10/2007	
	(ft bre)	(ft amsl)	(ft bre)	(ft amsl)	(ft bre)	(ft amsl)	(ft bre)	(ft amsl)	(ft bre)	(ft amsl)	(ft bre)	(ft amsl)
MW-1200b	Dry	Dry	Dry	Dry	Dry	Dry	Dry	Dry	57.10	794.34	56.64	794.80
MW-1200c	Dry	Dry	Dry	Dry	Dry	Dry	Dry	Dry	Dry	Dry	Dry	Dry
MW-1201a	20.68	845.34	16.42	849.60	15.44	850.58	16.13	849.89	11.80	854.22	10.36	855.66
MW-1201b	52.60	813.31	35.50	830.41	35.28	830.63	35.14	830.77	34.98	830.93	34.79	831.12
MW-1201c	87.63	778.13	87.62	778.14	87.62	778.14	87.18	778.58	86.65	779.11	86.22	779.54
MW-1202b	66.93	788.69	66.88	788.74	66.46	789.16	65.88	789.74	65.26	790.36	64.78	790.84
MW-1202c	Dry	Dry	Dry	Dry	Dry	Dry	Dry	Dry	Dry	Dry	Dry	Dry
MW-1203a	15.82	846.36	14.10	848.08	13.15	849.03	12.55	849.63	10.75	851.43	7.34	854.84
MW-1203b	Dry	Dry	48.64	813.23	45.78	816.09	42.58	819.29	39.40	822.47	36.71	825.16
MW-1203c	Dry	Dry	Dry	Dry	Dry	Dry	Dry	Dry	73.81	788.35	73.20	788.96
MW-1204a	24.35	819.96	21.45	822.86	20.96	823.35	20.73	823.58	20.90	823.41	20.16	824.15
MW-1204b	55.67	789.68	55.61	789.74	55.28	790.07	54.72	790.63	54.19	791.16	53.70	791.65
MW-1204c	Dry	Dry	92.35	752.33	92.24	752.44	92.05	752.63	91.93	752.75	91.84	752.84
MW-1205a	15.04	845.03	14.84	845.23	14.85	845.22	14.92	845.15	14.98	845.09	15.00	845.07
MW-1205b	Dry	Dry	Dry	Dry	Dry	Dry	62.01	798.24	61.67	798.58	61.41	798.84
MW-1205c	Dry	Dry	Dry	Dry	Dry	Dry	Dry	Dry	Dry	Dry	Dry	Dry
MW-1206a	26.97	808.40	26.88	808.49	26.81	808.56	26.80	808.57	26.79	808.58	26.79	808.58
MW-1206b	Dry	Dry	Dry	Dry	Dry	Dry	Dry	Dry	Dry	Dry	Dry	Dry
MW-1206c	Dry	Dry	88.89	747.16	88.90	747.15	Dry	Dry	Dry	Dry	Dry	Dry
MW-1207a	16.30	835.00	14.06	837.24	10.10	841.20	11.22	840.08	10.96	840.34	10.31	840.99
MW-1207b	41.85	809.15	22.32	828.68	20.84	830.16	21.83	829.17	21.65	829.35	19.45	831.55
MW-1207c	Dry	Dry	71.89	779.27	70.63	780.53	69.25	781.91	67.93	783.23	66.82	784.34
MW-1208a	38.26	781.82	39.23	780.85	38.19	781.89	38.15	781.93	38.16	781.92	38.11	781.97
MW-1209a	Dry	Dry	Dry	Dry	42.49	769.39	41.41	770.47	40.26	771.62	39.37	772.51
MW-1209b	61.08	750.61	38.51	773.18	37.01	774.68	36.53	775.16	36.33	775.36	36.32	775.37
MW-1209c	Dry	Dry	101.56	709.85	99.50	711.91	97.36	714.05	95.25	716.16	93.52	717.89
MW-1210b	Dry	Dry	Dry	Dry	Dry	Dry	47.26	783.38	46.59	784.05	46.14	784.50
MW-1210c	Dry	Dry	82.27	748.31	82.27	748.31	82.25	748.33	82.25	748.33	82.25	748.33
MW-1211a	37.70	775.33	37.94	775.09	37.67	775.36	37.78	775.25	37.75	775.28	37.76	775.27
MW-1211b	37.93	775.31	39.18	774.06	37.89	775.35	38.01	775.23	37.99	775.25	38.00	775.24
MW-1212a	36.80	785.79	35.48	787.11	35.25	787.34	35.04	787.55	35.11	787.48	34.84	787.75
MW-1212b	37.74	785.22	37.92	785.04	37.69	785.27	38.11	784.85	38.42	784.54	38.02	784.94
MW-1212c	87.50	735.07	86.92	735.65	86.49	736.08	86.02	736.55	85.58	736.99	85.23	737.34
MW-1213b	Dry	Dry	Dry	Dry	Dry	Dry	67.23	781.40	66.36	782.27	65.61	783.02
MW-1213c	91.71	756.60	91.95	756.36	91.94	756.37	91.90	756.41	91.90	756.41	91.86	756.45
MW-1214a	46.37	777.79	46.21	777.95	44.26	779.90	43.44	780.72	44.84	779.32	42.10	782.06
MW-1215a	16.37	834.26	16.84	833.79	15.38	835.25	14.70	835.93	14.42	836.21	13.36	837.27
MW-1215b	42.53	808.52	19.70	831.35	19.78	831.27	19.41	831.64	19.45	831.60	18.95	832.10
MW-1215c	Dry	Dry	Dry	Dry	Dry	Dry	Dry	Dry	Dry	Dry	72.88	777.46
MW-1216a	19.20	827.19	18.60	827.79	18.29	828.10	17.82	828.57	18.04	828.35	17.80	828.59
MW-1216b	Dry	Dry	46.40	800.52	44.49	802.43	42.76	804.16	41.41	805.51	40.55	806.37
MW-1216c	Dry	Dry	Dry	Dry	Dry	Dry	Dry	Dry	Dry	Dry	Dry	Dry
MW-1217a	16.70	830.28	17.46	829.52	17.53	829.45	17.53	829.45	17.53	829.45	17.53	829.45
MW-1217b	46.83	800.55	36.44	810.94	26.62	820.76	22.66	824.72	22.32	825.06	23.56	823.82
MW-1217c	Dry	Dry	Dry	Dry	Dry	Dry	Dry	Dry	Dry	Dry	Dry	Dry
MW-1218a	14.65	823.41	14.00	824.06	10.71	827.35	11.82	826.24	12.44	825.62	7.28	830.78
MW-1219a	49.81	788.91	49.73	788.99	49.50	789.22	49.25	789.47	49.20	789.52	47.76	790.96

(Luminant 2012a, Table 2.4.12-209)

Reference elevation for groundwater monitoring wells is the Top of Casing (TOC) elevation.  
amsl - above mean sea level  
bre - below reference elevation

Table 3  
CPNPP Groundwater Elevation Table  
May 2007 to November 2007

Monitoring Well	5/16/2007		6/13/2007		7/16/2007		8/13/2007		9/13/2007		10/16/2007		11/15/2007	
	(ft bre)	(ft amsl)	(ft bre)	(ft amsl)	(ft bre)	(ft amsl)	(ft bre)	(ft amsl)	(ft bre)	(ft amsl)	(ft bre)	(ft amsl)	(ft bre)	(ft amsl)
MW-1200b	55.88	795.56	55.36	796.08	54.89	796.55	54.57	796.87	54.22	797.22	53.97	797.47	53.78	797.66
MW-1200c	Dry	Dry	97.32	754.00	97.25	754.07	97.26	754.06	97.26	754.06	97.26	754.06	97.28	754.04
MW-1201a	9.79	856.23	8.52	857.50	7.38	858.64	8.45	857.57	9.16	856.86	10.01	856.01	10.60	855.42
MW-1201b	35.21	830.70	34.96	830.95	34.96	830.95	35.59	830.32	35.16	830.75	35.01	830.90	35.56	830.35
MW-1201c	85.53	780.23	85.01	780.75	84.39	781.37	83.91	781.85	83.38	782.38	82.80	782.96	82.31	783.45
MW-1202b	64.00	791.62	63.35	792.27	62.65	792.97	62.06	793.56	60.41	795.21	60.78	794.84	60.10	795.52
MW-1202c	Dry	Dry	Dry	Dry	Dry	Dry	Dry	Dry	Dry	Dry	Dry	Dry	Dry	Dry
MW-1203a	7.17	855.01	7.00	855.18	5.00	857.18	5.92	856.26	7.54	854.64	9.06	853.12	9.23	852.95
MW-1203b	33.64	828.23	31.77	830.10	29.67	832.20	28.23	833.64	27.44	834.43	26.76	835.11	26.30	835.57
MW-1203c	72.22	789.94	71.45	790.71	70.51	791.65	69.71	792.45	68.84	793.32	67.97	794.19	67.20	794.96
MW-1204a	20.14	824.17	19.30	825.01	19.27	825.04	19.35	824.96	19.62	824.69	19.93	824.38	20.14	824.17
MW-1204b	52.81	792.54	52.10	793.25	51.15	794.20	50.42	794.93	49.70	795.65	48.78	796.57	48.12	797.23
MW-1204c	91.60	753.08	91.38	753.30	91.00	753.68	90.61	754.07	90.35	754.33	90.14	754.54	89.94	754.74
MW-1205a	14.55	845.52	12.54	847.53	9.94	850.13	9.98	850.09	9.91	850.16	10.53	849.54	11.67	848.40
MW-1205b	60.99	799.26	60.68	799.57	60.27	799.98	59.97	800.28	59.65	800.60	59.30	800.95	59.00	801.25
MW-1205c	Dry	Dry	Dry	Dry	Dry	Dry	Dry	Dry	Dry	Dry	Dry	Dry	Dry	Dry
MW-1206a	26.81	808.56	26.78	808.59	20.30	815.07	20.57	814.80	20.76	814.61	20.91	814.46	21.03	814.34
MW-1206b	Dry	Dry	Dry	Dry	Dry	Dry	52.24	783.16	52.08	783.32	51.93	783.47	51.82	783.58
MW-1206c	88.08	747.97	87.82	748.23	87.52	748.53	87.25	748.80	86.95	749.10	86.64	749.41	86.35	749.70
MW-1207a	10.97	840.33	10.96	840.34	10.76	840.54	11.41	839.89	11.35	839.95	11.55	839.75	11.69	839.61
MW-1207b	22.71	828.29	21.55	829.45	20.52	830.48	22.99	828.01	23.34	827.66	24.05	826.95	24.51	826.49
MW-1207c	65.08	786.08	63.72	787.44	62.27	788.89	61.11	790.05	59.82	791.34	58.54	792.62	57.42	793.74
MW-1208a	38.14	781.94	36.60	783.48	34.73	785.35	34.52	785.56	35.13	784.95	35.74	784.34	36.20	783.88
MW-1209a	37.76	774.12	28.60	783.28	26.43	785.45	26.30	785.58	26.95	784.93	27.58	784.30	28.09	783.79
MW-1209b	36.50	775.19	36.55	775.14	36.60	775.09	36.72	774.97	36.56	775.13	36.52	775.17	36.58	775.11
MW-1209c	90.77	720.64	88.71	722.70	86.36	725.05	84.49	726.92	82.17	729.24	79.45	731.96	77.17	734.24
MW-1210b	45.56	785.08	45.20	785.44	44.90	785.74	44.69	785.95	44.55	786.09	44.45	786.19	44.39	786.25
MW-1210c	82.24	748.34	82.24	748.34	82.22	748.36	82.20	748.38	82.20	748.38	82.21	748.37	82.21	748.37
MW-1211a	37.86	775.17	37.96	775.07	37.97	775.06	38.00	775.03	37.91	775.12	37.82	775.21	37.87	775.16
MW-1211b	38.10	775.14	38.19	775.05	38.21	775.03	38.22	775.02	38.14	775.10	38.05	775.19	38.11	775.13
MW-1212a	35.30	787.29	34.70	787.89	34.10	788.49	35.26	787.33	35.32	787.27	35.38	787.21	35.73	786.86
MW-1212b	37.87	785.09	38.46	784.50	38.41	784.55	38.88	784.08	38.21	784.75	37.63	785.33	39.23	783.73
MW-1212c	84.69	737.88	84.28	738.29	83.79	738.78	83.39	739.18	82.93	739.64	82.41	740.16	81.98	740.59
MW-1213b	64.42	784.21	63.41	785.22	62.21	786.42	61.19	787.44	60.11	788.52	59.02	789.61	58.05	790.58
MW-1213c	91.83	756.48	91.80	756.51	91.77	756.54	91.75	756.56	91.72	756.59	91.68	756.63	91.65	756.66
MW-1214a	40.79	783.37	40.02	784.14	40.35	783.81	41.65	782.51	43.79	780.37	45.69	778.47	46.36	777.80
MW-1215a	13.37	837.26	10.93	839.70	9.45	841.18	9.22	841.41	8.74	841.89	8.82	841.81	9.21	841.42
MW-1215b	19.25	831.80	18.14	832.91	17.31	833.74	17.50	833.55	17.51	833.54	17.21	833.84	17.93	833.12
MW-1215c	72.35	777.99	71.94	778.40	71.45	778.89	71.06	779.28	70.65	779.69	70.20	780.14	69.82	780.52
MW-1216a	17.40	828.99	16.77	829.62	15.70	830.69	15.57	830.82	15.92	830.47	16.21	830.18	16.52	829.87
MW-1216b	39.50	807.42	38.82	808.10	38.09	808.83	37.30	809.62	36.21	810.71	34.81	812.11	33.19	813.73
MW-1216c	67.92	778.73	67.69	778.96	67.45	779.20	67.28	779.37	67.05	779.60	66.83	779.82	66.65	780.00
MW-1217a	17.53	829.45	17.54	829.44	16.67	830.31	17.28	829.70	17.41	829.57	17.44	829.54	17.44	829.54
MW-1217b	27.30	820.08	27.00	820.38	26.25	821.13	25.10	822.28	23.55	823.83	21.74	825.64	20.38	827.00
MW-1217c	Dry	Dry	Dry	Dry	Dry	Dry	72.85	774.04	72.53	774.36	72.31	774.58	72.14	774.75
MW-1218a	7.09	830.97	6.74	831.32	6.83	831.23	9.22	828.84	11.70	826.36	14.10	823.96	14.53	823.53
MW-1219a	47.14	791.58	45.58	793.14	44.68	794.04	45.22	793.50	46.47	792.25	48.06	790.66	48.99	789.73

(Luminant 2012a, Table 2.4.12-209)

Reference elevation for groundwater monitoring wells is the Top of Casing (TOC) elevation.  
amsl - above mean sea level  
bre - below reference elevation

**Table 4**  
**CPNPP Groundwater Elevation Table**  
**January 2008 to May 2008**

Monitoring Well	1/23/2008		2/22/2008		3/24/2008		4/25/2008		5/28/2008	
	(ft bre)	(ft amsl)	(ft bre)	(ft amsl)	(ft bre)	(ft amsl)	(ft bre)	(ft amsl)	(ft bre)	(ft amsl)
MW-1200b	53.35	<b>798.09</b>	52.99	<b>798.45</b>	52.46	<b>798.98</b>	51.90	<b>799.54</b>	51.40	<b>800.04</b>
MW-1200c	97.28	<b>754.04</b>	97.25	<b>754.07</b>	97.25	<b>754.07</b>	97.25	<b>754.07</b>	97.25	<b>754.07</b>
MW-1201a	10.69	<b>855.33</b>	10.54	<b>855.48</b>	9.55	<b>856.47</b>	9.10	<b>856.92</b>	10.14	<b>855.88</b>
MW-1201b	34.72	<b>831.19</b>	34.31	<b>831.60</b>	34.49	<b>831.42</b>	34.16	<b>831.75</b>	34.45	<b>831.46</b>
MW-1201c	81.12	<b>784.64</b>	80.56	<b>785.20</b>	80.02	<b>785.74</b>	79.39	<b>786.37</b>	78.82	<b>786.94</b>
MW-1202b	58.52	<b>797.10</b>	57.91	<b>797.71</b>	57.27	<b>798.35</b>	56.66	<b>798.96</b>	56.10	<b>799.52</b>
MW-1202c	Dry	<b>Dry</b>	102.04	<b>754.13</b>	101.92	<b>754.25</b>	101.81	<b>754.36</b>	101.71	<b>754.46</b>
MW-1203a	8.19	<b>853.99</b>	8.05	<b>854.13</b>	6.14	<b>856.04</b>	5.75	<b>856.43</b>	6.30	<b>855.88</b>
MW-1203b	25.18	<b>836.69</b>	24.70	<b>837.17</b>	24.61	<b>837.26</b>	24.66	<b>837.21</b>	25.10	<b>836.77</b>
MW-1203c	65.49	<b>796.67</b>	64.79	<b>797.37</b>	64.04	<b>798.12</b>	63.31	<b>798.85</b>	62.59	<b>799.57</b>
MW-1204a	20.40	<b>823.91</b>	20.51	<b>823.80</b>	20.22	<b>824.09</b>	19.86	<b>824.45</b>	19.82	<b>824.49</b>
MW-1204b	46.57	<b>798.78</b>	45.97	<b>799.38</b>	45.31	<b>800.04</b>	44.62	<b>800.73</b>	43.99	<b>801.36</b>
MW-1204c	89.49	<b>755.19</b>	89.14	<b>755.54</b>	88.83	<b>755.85</b>	88.47	<b>756.21</b>	88.19	<b>756.49</b>
MW-1205a	14.01	<b>846.06</b>	14.31	<b>845.76</b>	14.47	<b>845.60</b>	14.42	<b>845.65</b>	13.77	<b>846.30</b>
MW-1205b	57.99	<b>802.26</b>	57.50	<b>802.75</b>	56.94	<b>803.31</b>	56.43	<b>803.82</b>	55.96	<b>804.29</b>
MW-1205c	Dry	<b>Dry</b>	Dry	<b>Dry</b>	Dry	<b>Dry</b>	Dry	<b>Dry</b>	Dry	<b>Dry</b>
MW-1206a	21.32	<b>814.05</b>	21.42	<b>813.95</b>	21.58	<b>813.79</b>	21.70	<b>813.67</b>	21.75	<b>813.62</b>
MW-1206b	51.57	<b>783.83</b>	51.43	<b>783.97</b>	51.25	<b>784.15</b>	50.74	<b>784.66</b>	50.36	<b>785.04</b>
MW-1206c	85.72	<b>750.33</b>	85.41	<b>750.64</b>	85.14	<b>750.91</b>	84.80	<b>751.25</b>	84.54	<b>751.51</b>
MW-1207a	11.77	<b>839.53</b>	11.21	<b>840.09</b>	9.78	<b>841.52</b>	9.62	<b>841.68</b>	11.49	<b>839.81</b>
MW-1207b	22.28	<b>828.72</b>	22.07	<b>828.93</b>	19.63	<b>831.37</b>	19.84	<b>831.16</b>	21.60	<b>829.40</b>
MW-1207c	54.73	<b>796.43</b>	53.50	<b>797.66</b>	52.06	<b>799.10</b>	50.34	<b>800.82</b>	48.88	<b>802.28</b>
MW-1208a	36.52	<b>783.56</b>	36.56	<b>783.52</b>	36.73	<b>783.35</b>	36.44	<b>783.64</b>	36.54	<b>783.54</b>
MW-1209a	28.33	<b>783.55</b>	28.43	<b>783.45</b>	28.62	<b>783.26</b>	28.30	<b>783.58</b>	28.42	<b>783.46</b>
MW-1209b	36.93	<b>774.76</b>	36.73	<b>774.96</b>	36.44	<b>775.25</b>	36.32	<b>775.37</b>	36.85	<b>774.84</b>
MW-1209c	72.13	<b>739.28</b>	70.09	<b>741.32</b>	68.18	<b>743.23</b>	66.15	<b>745.26</b>	64.30	<b>747.11</b>
MW-1210b	44.00	<b>786.64</b>	43.64	<b>787.00</b>	43.37	<b>787.27</b>	43.14	<b>787.50</b>	43.11	<b>787.53</b>
MW-1210c	82.24	<b>748.34</b>	82.24	<b>748.34</b>	82.21	<b>748.37</b>	82.21	<b>748.37</b>	82.14	<b>748.44</b>
MW-1211a	38.25	<b>774.78</b>	37.91	<b>775.12</b>	38.72	<b>774.31</b>	37.55	<b>775.48</b>	38.16	<b>774.87</b>
MW-1211b	38.48	<b>774.76</b>	38.19	<b>775.05</b>	38.95	<b>774.29</b>	37.79	<b>775.45</b>	38.39	<b>774.85</b>
MW-1212a	35.20	<b>787.39</b>	35.17	<b>787.42</b>	35.23	<b>787.36</b>	34.88	<b>787.71</b>	35.03	<b>787.56</b>
MW-1212b	38.72	<b>784.24</b>	38.31	<b>784.65</b>	38.02	<b>784.94</b>	37.65	<b>785.31</b>	38.59	<b>784.37</b>
MW-1212c	81.04	<b>741.53</b>	80.71	<b>741.86</b>	80.20	<b>742.37</b>	79.82	<b>742.75</b>	79.33	<b>743.24</b>
MW-1213b	55.89	<b>792.74</b>	54.92	<b>793.71</b>	54.04	<b>794.59</b>	53.05	<b>795.58</b>	52.18	<b>796.45</b>
MW-1213c	91.45	<b>756.86</b>	91.31	<b>757.00</b>	91.31	<b>757.00</b>	91.00	<b>757.31</b>	90.88	<b>757.43</b>
MW-1214a	46.35	<b>777.81</b>	45.64	<b>778.52</b>	42.42	<b>781.74</b>	42.33	<b>781.83</b>	43.11	<b>781.05</b>
MW-1215a	11.06	<b>839.57</b>	11.52	<b>839.11</b>	11.28	<b>839.35</b>	10.93	<b>839.70</b>	10.76	<b>839.87</b>
MW-1215b	17.81	<b>833.24</b>	17.96	<b>833.09</b>	18.40	<b>832.65</b>	17.54	<b>833.51</b>	17.74	<b>833.31</b>
MW-1215c	68.89	<b>781.45</b>	68.45	<b>781.89</b>	68.03	<b>782.31</b>	67.55	<b>782.79</b>	67.09	<b>783.25</b>
MW-1216a	17.26	<b>829.13</b>	17.68	<b>828.71</b>	17.63	<b>828.76</b>	17.13	<b>829.26</b>	16.90	<b>829.49</b>
MW-1216b	29.10	<b>817.82</b>	26.73	<b>820.19</b>	24.83	<b>822.09</b>	23.77	<b>823.15</b>	23.61	<b>823.31</b>
MW-1216c	66.20	<b>780.45</b>	66.01	<b>780.64</b>	65.80	<b>780.85</b>	65.56	<b>781.09</b>	65.35	<b>781.30</b>
MW-1217a	17.46	<b>829.52</b>	17.45	<b>829.53</b>	17.44	<b>829.54</b>	17.45	<b>829.53</b>	17.46	<b>829.52</b>
MW-1217b	20.36	<b>827.02</b>	22.10	<b>825.28</b>	24.30	<b>823.08</b>	26.05	<b>821.33</b>	27.21	<b>820.17</b>
MW-1217c	71.79	<b>775.10</b>	71.61	<b>775.28</b>	71.44	<b>775.45</b>	71.26	<b>775.63</b>	71.10	<b>775.79</b>
MW-1218a	14.54	<b>823.52</b>	12.34	<b>825.72</b>	8.52	<b>829.54</b>	7.86	<b>830.20</b>	11.50	<b>826.56</b>
MW-1219a	48.41	<b>790.31</b>	47.71	<b>791.01</b>	46.80	<b>791.92</b>	46.19	<b>792.53</b>	46.13	<b>792.59</b>

(Enercon 2009)

Reference elevation for groundwater monitoring wells is the Top of Casing (TOC) elevation.  
amsl - above mean sea level  
bre - below reference elevation



**Table 5**  
**CPNPP Groundwater Elevation Table**  
**August 2012 to December 2012**

Monitoring Well	8/17/2012		9/12/2012		10/19/2012		11/14/2012		12/5/2012	
	(ft bre)	(ft amsl)	(ft bre)	(ft amsl)	(ft bre)	(ft amsl)	(ft bre)	(ft amsl)	(ft bre)	(ft amsl)
MW-1200b	44.87	806.57	44.85	806.59	44.86	806.58	44.91	806.53	44.89	806.55
MW-1200c	94.55	756.77	94.50	756.82	94.45	756.87	94.42	756.90	94.38	756.94
MW-1201a	11.86	854.16	12.44	853.58	13.00	853.02	13.94	852.08	14.30	851.72
MW-1201b	35.48	830.43	35.61	830.30	35.53	830.38	35.62	830.29	35.40	830.51
MW-1201c	56.99	808.77	56.85	808.91	56.63	809.13	56.52	809.24	56.38	809.38
MW-1202b	24.80	830.82	25.81	829.81	27.08	828.54	27.88	827.74	28.42	827.20
MW-1202c	95.74	760.43	95.64	760.53	95.51	760.66	95.44	760.73	95.35	760.82
MW-1203a	10.01	852.17	9.82	852.36	10.70	851.48	11.63	850.55	12.12	850.06
MW-1203b	24.80	837.07	25.82	836.05	24.67	837.20	24.51	837.36	24.32	837.55
MW-1203c	42.51	819.65	42.30	819.86	42.02	820.14	41.90	820.26	41.78	820.38
MW-1204a	21.55	822.76	21.66	822.65	21.76	822.55	21.89	822.42	21.95	822.36
MW-1204b	27.67	817.68	27.60	817.75	27.42	817.93	27.31	818.04	27.19	818.16
MW-1204c	78.65	766.03	78.52	766.16	78.34	766.34	78.21	766.47	78.10	766.58
MW-1205a	9.92	850.15	10.28	849.79	11.30	848.77	12.42	847.65	13.18	846.89
MW-1205b	40.78	819.47	40.58	819.67	40.28	819.97	40.13	820.12	39.91	820.34
MW-1205c	Dry	Dry	Dry	Dry	Dry	Dry	Dry	Dry	Dry	Dry
MW-1206a	24.13	811.24	24.15	811.22	24.14	811.23	24.14	811.23	24.13	811.24
MW-1206b	43.66	791.74	43.65	791.75	43.62	791.78	43.62	791.78	43.60	791.80
MW-1206c	73.11	762.94	72.97	763.08	72.77	763.28	72.62	763.43	72.50	763.55
MW-1207a	11.56	839.74	11.50	839.80	11.60	839.70	11.79	839.51	12.08	839.22
MW-1207b	23.01	827.99	22.93	828.07	22.82	828.18	22.96	828.04	22.85	828.15
MW-1207c	36.41	814.75	36.49	814.67	36.59	814.57	36.63	814.53	36.60	814.56
MW-1208a	38.07	782.01	38.08	782.00	38.10	781.98	38.11	781.97	38.12	781.96
MW-1209a	31.70	780.18	30.19	781.69	30.20	781.68	30.21	781.67	30.21	781.67
MW-1209b	36.74	774.95	36.58	775.11	36.40	775.29	36.42	775.27	36.45	775.24
MW-1209c	36.24	775.17	36.37	775.04	36.53	774.88	36.67	774.74	36.77	774.64
MW-1210b	40.70	789.94	40.78	789.86	40.85	789.79	40.70	789.94	40.53	790.11
MW-1210c	77.91	752.67	77.85	752.73	77.75	752.83	77.70	752.88	77.65	752.93
MW-1211a	38.42	774.61	38.04	774.99	37.78	775.25	37.84	775.19	37.81	775.22
MW-1211b	38.18	775.06	38.27	774.97	38.00	775.24	38.09	775.15	38.06	775.18
MW-1212a	35.60	786.99	35.51	787.08	35.33	787.26	35.43	787.16	35.35	787.24
MW-1212b	40.25	782.71	39.60	783.36	39.23	783.73	39.76	783.20	40.32	782.64
MW-1212c	63.66	758.91	63.35	759.22	62.90	759.67	62.61	759.96	62.37	760.20
MW-1213b	30.95	817.68	30.86	817.77	30.73	817.90	30.62	818.01	30.59	818.04
MW-1213c	84.77	763.54	84.70	763.61	84.57	763.74	84.48	763.83	84.40	763.91
MW-1214a	45.82	778.34	45.69	778.47	45.51	778.65	45.80	778.36	46.01	778.15
MW-1215a	10.40	840.23	10.40	840.23	10.43	840.20	11.08	839.55	11.63	839.00
MW-1215b	18.81	832.24	18.80	832.25	18.80	832.25	19.32	831.73	19.25	831.80
MW-1215c	46.72	803.62	46.68	803.66	46.07	804.27	45.84	804.50	45.64	804.70
MW-1216a	17.13	829.26	17.50	828.89	17.60	828.79	17.85	828.54	18.30	828.09
MW-1216b	19.75	827.17	19.65	827.27	18.75	828.17	17.90	829.02	17.18	829.74
MW-1216c	55.74	790.91	55.61	791.04	55.41	791.24	55.28	791.37	55.17	791.48
MW-1217a	18.42	828.56	18.43	828.55	17.43	829.55	17.43	829.55	17.44	829.54
MW-1217b	24.95	822.43	24.98	822.40	21.10	826.28	20.06	827.32	19.67	827.71
MW-1217c	63.11	783.78	63.11	783.78	62.80	784.09	62.68	784.21	62.59	784.30
MW-1218a	14.99	823.07	14.30	823.76	13.82	824.24	14.80	823.26	15.11	822.95
MW-1219a	49.94	788.78	49.94	788.78	50.00	788.72	50.15	788.57	50.04	788.68

Reference elevation for groundwater monitoring wells is the Top of Casing (TOC) elevation.  
amsl - above mean sea level  
bre - below reference elevation

Table 6  
Change in CPNPP Groundwater Elevations  
4/25/2008 to 8/17/2012 and 2012 Monthly

Monitoring Well	4/25/2008	5/28/2008	Difference	8/17/2012	Difference	9/12/2012	Difference	10/19/2012	Difference	11/14/2012	Difference	12/5/2012	Difference
	(ft amsl)	(ft amsl)	ft	(ft amsl)	ft	(ft amsl)	ft	(ft amsl)	ft	(ft amsl)	ft	(ft amsl)	ft
<b>Regolith Wells</b>													
MW-1201a	856.92	855.88	↓ -1.04	854.16	↓ -1.72	853.58	↓ -0.58	853.02	↓ -0.56	852.08	↓ -0.94	851.72	↓ -0.36
MW-1203a	856.43	855.88	↓ -0.55	852.17	↓ -3.71	852.36	↑ 0.19	851.48	↓ -0.88	850.55	↓ -0.93	850.06	↓ -0.49
MW-1204a	824.45	824.49	↑ 0.04	822.76	↓ -1.73	822.65	↓ -0.11	822.55	↓ -0.10	822.42	↓ -0.13	822.36	↓ -0.06
MW-1205a	845.65	846.30	↑ 0.65	850.15	↑ 3.85	849.79	↓ -0.36	848.77	↓ -1.02	847.65	↓ -1.12	846.89	↓ -0.76
MW-1206a	813.67	813.62	↓ -0.05	811.24	↓ -2.38	811.22	↓ -0.02	811.23	↑ 0.01	811.23	0.00	811.24	↑ 0.01
MW-1207a	841.68	839.81	↓ -1.87	839.74	↓ -0.07	839.80	↑ 0.06	839.70	↓ -0.10	839.51	↓ -0.19	839.22	↓ -0.29
MW-1208a	783.64	783.54	↓ -0.10	782.01	↓ -1.53	782.00	↓ -0.01	781.98	↓ -0.02	781.97	↓ -0.01	781.96	↓ -0.01
MW-1209a	783.58	783.46	↓ -0.12	780.18	↓ -3.28	781.69	↑ 1.51	781.68	↓ -0.01	781.67	↓ -0.01	781.67	0.00
MW-1211a	775.48	774.87	↓ -0.61	774.61	↓ -0.26	774.99	↑ 0.38	775.25	↑ 0.26	775.19	↓ -0.06	775.22	↑ 0.03
MW-1211b	775.45	774.85	↓ -0.60	775.06	↑ 0.21	774.97	↓ -0.09	775.24	↑ 0.27	775.15	↓ -0.09	775.18	↑ 0.03
MW-1212a	787.71	787.56	↓ -0.15	786.99	↓ -0.57	787.08	↑ 0.09	787.26	↑ 0.18	787.16	↓ -0.10	787.24	↑ 0.08
MW-1214a	781.83	781.05	↓ -0.78	778.34	↓ -2.71	778.47	↑ 0.13	778.65	↑ 0.18	778.36	↓ -0.29	778.15	↓ -0.21
MW-1215a	839.70	839.87	↑ 0.17	840.23	↑ 0.36	840.23	0.00	840.20	↓ -0.03	839.55	↓ -0.65	839.00	↓ -0.55
MW-1216a	829.26	829.49	↑ 0.23	829.26	↓ -0.23	828.89	↓ -0.37	828.79	↓ -0.10	828.54	↓ -0.25	828.09	↓ -0.45
MW-1217a	829.53	829.52	↓ -0.01	828.56	↓ -0.96	828.55	↓ -0.01	829.55	↑ 1.00	829.55	0.00	829.54	↓ -0.01
MW-1218a	830.20	826.56	↓ -3.64	823.07	↓ -3.49	823.76	↑ 0.69	824.24	↑ 0.48	823.26	↓ -0.98	822.95	↓ -0.31
MW-1219a	792.53	792.59	↑ 0.06	788.78	↓ -3.81	788.78	0.00	788.72	↓ -0.06	788.57	↓ -0.15	788.68	↑ 0.11
<b>Shallow Bedrock Wells</b>													
MW-1200b	799.54	800.04	↑ 0.50	806.57	↑ 6.53	806.59	↑ 0.02	806.58	↓ -0.01	806.53	↓ -0.05	806.55	↑ 0.02
MW-1201b	831.75	831.46	↓ -0.29	830.43	↓ -1.03	830.30	↓ -0.13	830.38	↑ 0.08	830.29	↓ -0.09	830.51	↑ 0.22
MW-1202b	798.96	799.52	↑ 0.56	830.82	↑ 31.30	829.81	↓ -1.01	828.54	↓ -1.27	827.74	↓ -0.80	827.20	↓ -0.54
MW-1203b	837.21	836.77	↓ -0.44	837.07	↑ 0.30	836.05	↓ -1.02	837.20	↑ 1.15	837.36	↑ 0.16	837.55	↑ 0.19
MW-1204b	800.73	801.36	↑ 0.63	817.68	↑ 16.32	817.75	↑ 0.07	817.93	↑ 0.18	818.04	↑ 0.11	818.16	↑ 0.12
MW-1205b	803.82	804.29	↑ 0.47	819.47	↑ 15.18	819.67	↑ 0.20	819.97	↑ 0.30	820.12	↑ 0.15	820.34	↑ 0.22
MW-1206b	784.66	785.04	↑ 0.38	791.74	↑ 6.70	791.75	↑ 0.01	791.78	↑ 0.03	791.78	0.00	791.80	↑ 0.02
MW-1207b	831.16	829.40	↓ -1.76	827.99	↓ -1.41	828.07	↑ 0.08	828.18	↑ 0.11	828.04	↓ -0.14	828.15	↑ 0.11
MW-1209b	775.37	774.84	↓ -0.53	774.95	↑ 0.11	775.11	↑ 0.16	775.29	↑ 0.18	775.27	↓ -0.02	775.24	↓ -0.03
MW-1210b	787.50	787.53	↑ 0.03	789.94	↑ 2.41	789.86	↓ -0.08	789.79	↓ -0.07	789.94	↑ 0.15	790.11	↑ 0.17
MW-1212b	785.31	784.37	↓ -0.94	782.71	↓ -1.66	783.36	↑ 0.65	783.73	↑ 0.37	783.20	↓ -0.53	782.64	↓ -0.56
MW-1213b	795.58	796.45	↑ 0.87	817.68	↑ 21.23	817.77	↑ 0.09	817.90	↑ 0.13	818.01	↑ 0.11	818.04	↑ 0.03
MW-1215b	833.51	833.31	↓ -0.20	832.24	↓ -1.07	832.25	↑ 0.01	832.25	0.00	831.73	↓ -0.52	831.80	↑ 0.07
MW-1216b	823.15	823.31	↑ 0.16	827.17	↑ 3.86	827.27	↑ 0.10	828.17	↑ 0.90	829.02	↑ 0.85	829.74	↑ 0.72
MW-1217b	821.33	820.17	↓ -1.16	822.43	↑ 2.26	822.40	↓ -0.03	826.28	↑ 3.88	827.32	↑ 1.04	827.71	↑ 0.39
<b>Deep Bedrock Wells</b>													
MW-1200c	754.07	754.07	0.00	756.77	↑ 2.70	756.82	↑ 0.05	756.87	↑ 0.05	756.90	↑ 0.03	756.94	↑ 0.04
MW-1201c	786.37	786.94	↑ 0.57	808.77	↑ 21.83	808.91	↑ 0.14	809.13	↑ 0.22	809.24	↑ 0.11	809.38	↑ 0.14
MW-1202c	754.36	754.46	↑ 0.10	760.43	↑ 5.97	760.53	↑ 0.10	760.66	↑ 0.13	760.73	↑ 0.07	760.82	↑ 0.09
MW-1203c	798.85	799.57	↑ 0.72	819.65	↑ 20.08	819.86	↑ 0.21	820.14	↑ 0.28	820.26	↑ 0.12	820.38	↑ 0.12
MW-1204c	756.21	756.49	↑ 0.28	766.03	↑ 9.54	766.16	↑ 0.13	766.34	↑ 0.18	766.47	↑ 0.13	766.58	↑ 0.11
MW-1205c	Dry	Dry	Dry	Dry	Dry	Dry	Dry	Dry	Dry	Dry	Dry	Dry	Dry
MW-1206c	751.25	751.51	↑ 0.26	762.94	↑ 11.43	763.08	↑ 0.14	763.28	↑ 0.20	763.43	↑ 0.15	763.55	↑ 0.12
MW-1207c	800.82	802.28	↑ 1.46	814.75	↑ 12.47	814.67	↓ -0.08	814.57	↓ -0.10	814.53	↓ -0.04	814.56	↑ 0.03
MW-1209c	745.26	747.11	↑ 1.85	775.17	↑ 28.06	775.04	↓ -0.13	774.88	↓ -0.16	774.74	↓ -0.14	774.64	↓ -0.10
MW-1210c	748.37	748.44	↑ 0.07	752.67	↑ 4.23	752.73	↑ 0.06	752.83	↑ 0.10	752.88	↑ 0.05	752.93	↑ 0.05
MW-1212c	742.75	743.24	↑ 0.49	758.91	↑ 15.67	759.22	↑ 0.31	759.67	↑ 0.45	759.96	↑ 0.29	760.20	↑ 0.24
MW-1213c	757.31	757.43	↑ 0.12	763.54	↑ 6.11	763.61	↑ 0.07	763.74	↑ 0.13	763.83	↑ 0.09	763.91	↑ 0.08
MW-1215c	782.79	783.25	↑ 0.46	803.62	↑ 20.37	803.66	↑ 0.04	804.27	↑ 0.61	804.50	↑ 0.23	804.70	↑ 0.20
MW-1216c	781.09	781.30	↑ 0.21	790.91	↑ 9.61	791.04	↑ 0.13	791.24	↑ 0.20	791.37	↑ 0.13	791.48	↑ 0.11
MW-1217c	775.63	775.79	↑ 0.16	783.78	↑ 7.99	783.78	0.00	784.09	↑ 0.31	784.21	↑ 0.12	784.30	↑ 0.09

 Water Level Rise  
 Water Level No Change  
 Water Level Decline  
 Dry Wells

**Table 7**  
**Average Rate of Rise in Non-Equilibrium Groundwater Monitoring Wells**

Monitoring Well	Date of First Measurable Groundwater	Rate of Rise (avg ft/yr)		
		2006-2008 Note 1	2008-2012 Note 2	2012 Note 3
<b><i>Shallow Bedrock Wells</i></b>				
MW-1204b	11/29/2006	7.81	3.87	1.59
MW-1205b	2/20/2007	4.77	3.60	2.89
MW-1206b	8/13/2007	2.38	1.59	0.20
MW-1213b	2/20/2007	11.87	5.03	1.20
MW-1216b	12/27/2006	16.07	0.91	8.53
<b><i>Deep Bedrock Wells</i></b>				
MW-1200c	6/13/2007	0.07	0.64	0.56
MW-1201c	11/29/2006	5.89	5.17	2.03
MW-1202c	2/22/2008	1.26	1.41	1.29
MW-1203c	3/19/2007	9.40	4.76	2.42
MW-1204c	12/27/2006	2.93	2.26	1.83
MW-1206c	12/27/2006	3.07	2.71	2.03
MW-1210c	12/27/2006	0.09	1.00	0.86
MW-1212c	11/29/2006	5.47	3.71	4.28
MW-1213c	11/29/2006	0.56	1.45	1.23
MW-1215c	4/10/2007	5.11	4.82	3.59
MW-1216c	5/16/2007	2.48	2.28	1.89
MW-1217c	8/13/2007	2.21	1.89	1.73

Note 1: Averaged from date of first measurable groundwater in well to May 28, 2008.

Note 2: Averaged from May 28, 2008 to August 17, 2012.

Note 3: Averaged from August 17, 2012 to December 5, 2012.

**Table 8**  
**Squaw Creek Reservoir Elevation Assessment**  
**May 3, 1979 to December 5, 2012**

<b>Dam Construction Information</b>		(USGS 2012a)
Started filling dam	2/17/1977	
Dam construction completed	June, 1977	
Full pool reached (>775 ft msl)	5/3/1979	
End date for data used for this assessment	12/5/2012	
Total Days since full pool (5/3/1979 to 12/5/2012)	12270	
Total number of missing data days	79	
Percentage of missing data days	0.64%	

<b>Elevation Assessment</b>			(USGS 2012a, USGS 2012b)
<i>5/3/1979 to 12/5/2012</i>			
<i>Elevation (ft msl)</i>	<i>Total Days</i>	<i>Percentage of Total Days</i>	
Below 773.0	546	4.48%	
Below 774.0	3493	28.7%	
Below 775.0	7333	60.2%	
Below 775.5	11557	94.8%	
Above 775.5	634	5.20%	
Above 776.0	129	1.06%	
Above 777.0	20	0.16%	
Above 778.0	1	0.01%	
Above 779.0	<1		

<b>5/3/1979 to 12/5/2012</b>			(USGS 2012a, USGS 2012b)
<i>Maximum</i>			
<i>Elevation (ft msl)</i>	<i>Total Days</i>	<i>Max Duration</i>	
Above 775.5	634	28 (1/9/2012 - 2/5/2012)	
Above 776.0	129	12 (4/26/1990 - 5/7/1990)	
Above 777.0	20	5 (6/26/2006 - 6/30/2006)	
Above 778.0	1	0 (12/19/1991)	
Above 779.0	<1	<1 (12/19/1991)	

**Table 9**  
**SCR Elevation Interpolated from SCR Storage Volume**

Elevation (ft msl)	Storage (cu ft)	Elevation (ft msl)	Storage (cu ft)	Elevation (ft msl)	Storage (cu ft)	Elevation (ft msl)	Storage (cu ft)
773.00	144500	774.58	149600	776.15	154700	777.67	159800
773.03	144600	774.61	149700	776.18	154800	777.70	159900
773.06	144700	774.64	149800	776.21	154900	777.73	160000
773.09	144800	774.67	149900	776.24	155000	777.76	160100
773.13	144900	774.70	150000	776.26	155100	777.79	160200
773.16	145000	774.73	150100	776.29	155200	777.82	160300
773.19	145100	774.76	150200	776.32	155300	777.85	160400
773.22	145200	774.79	150300	776.35	155400	777.88	160500
773.25	145300	774.82	150400	776.38	155500	777.91	160600
773.28	145400	774.85	150500	776.41	155600	777.94	160700
773.31	145500	774.88	150600	776.44	155700	777.97	160800
773.34	145600	774.91	150700	776.47	155800	778.00	160900
773.38	145700	774.94	150800	776.50	155900	778.03	161000
773.41	145800	774.97	150900	776.53	156000	778.06	161100
773.44	145900	775.00	151000	776.56	156100	778.09	161200
773.47	146000	775.03	151100	776.59	156200	778.12	161300
773.50	146100	775.06	151200	776.62	156300	778.15	161400
773.53	146200	775.09	151300	776.65	156400	778.18	161500
773.56	146300	775.13	151400	776.68	156500	778.21	161600
773.59	146400	775.16	151500	776.71	156600	778.24	161700
773.63	146500	775.19	151600	776.74	156700	778.26	161800
773.66	146600	775.22	151700	776.76	156800	778.29	161900
773.69	146700	775.25	151800	776.79	156900	778.32	162000
773.72	146800	775.28	151900	776.82	157000	778.35	162100
773.75	146900	775.31	152000	776.85	157100	778.38	162200
773.78	147000	775.34	152100	776.88	157200	778.41	162300
773.81	147100	775.38	152200	776.91	157300	778.44	162400
773.84	147200	775.41	152300	776.94	157400	778.47	162500
773.88	147300	775.44	152400	776.97	157500	778.50	162600
773.91	147400	775.47	152500	777.00	157600	778.53	162700
773.94	147500	775.50	152600	777.03	157700	778.56	162800
773.97	147600	775.53	152700	777.06	157800	778.59	162900
774.00	147700	775.56	152800	777.09	157900	778.62	163000
774.03	147800	775.59	152900	777.12	158000	778.65	163100
774.06	147900	775.63	153000	777.15	158100	778.68	163200
774.09	148000	775.66	153100	777.18	158200	778.71	163300
774.12	148100	775.69	153200	777.21	158300	778.74	163400
774.15	148200	775.72	153300	777.24	158400	778.76	163500
774.18	148300	775.75	153400	777.27	158500	778.79	163600
774.21	148400	775.78	153500	777.30	158600	778.82	163700
774.24	148500	775.81	153600	777.33	158700	778.85	163800
774.27	148600	775.84	153700	777.36	158800	778.88	163900
774.30	148700	775.88	153800	777.39	158900	778.91	164000
774.33	148800	775.91	153900	777.42	159000	778.94	164100
774.36	148900	775.94	154000	777.45	159100	778.97	164200
774.39	149000	775.97	154100	777.48	159200	779.00	164300
774.42	149100	776.00	154200	777.52	159300	779.04	164400
774.45	149200	776.03	154300	777.55	159400	779.07	164500
774.48	149300	776.06	154400	777.58	159500	779.11	164600
774.52	149400	776.09	154500	777.61	159600	779.14	164700
774.55	149500	776.12	154600	777.64	159700	779.18	164800

Capacity Table	
Elevation (ft msl)	Storage (cu ft)
771.00	138200
773.00	144500
774.00	147700
775.00	151000
776.00	154200
777.00	157600
778.00	160900
779.00	164300
779.14	164700
780.00	167700

**Extrapolation Formula**

$$L = L_i + [(L_H - L_i) * (S - S_i) / (S_H - S_i)]$$

**S = Storage Volume to convert to SCR Elevation**

**L = SCR Elevation for Storage S**

**S<sub>H</sub> = Known upper bounding Storage Volume (from Capacity Table)**

**S<sub>i</sub> = Known upper bounding Storage Volume (from Capacity Table)**

**L<sub>H</sub> = Known upper bounding SCR Elevation (from Capacity Table)**

**L<sub>i</sub> = Known upper bounding SCR Elevation (from Capacity Table)**

Reference: (USGS 2012a)

**Table 10**  
**Elevation-Precipitation Comparison**  
**September 1986 Extreme Rainfall Event**  
**Daily Rainfall**

Day <sup>1</sup>	SCR Elevation (Midnight; 0000)	Glen Rose	Rainbow	Cresson	Lipan	Morgan Hill	Chalk Mt.
8/23/86 0:00	774.15	0.00	0.00	0.00	0.00	0.00	0.11
8/25/86 0:00	774.12	0.02	0.00	0.00	0.00	0.00	0.05
8/26/86 0:00	774.09	0.00	0.00	0.00	0.00	0.13	0.00
8/27/86 0:00	774.06	0.00	0.00	0.00	0.00	0.00	0.00
8/28/86 0:00	774.06	0.00	0.00	0.00	0.00	0.00	0.00
8/29/86 0:00	774.03	0.00	0.00	0.00	0.00	0.00	0.20
8/30/86 0:00	774.00	0.00	0.00	0.00	0.00	0.00	0.00
8/31/86 0:00	773.94	0.00	0.00	0.00	0.00	0.00	0.00
9/1/86 0:00	773.91	0.00	0.00	0.00	0.00	0.00	0.00
9/2/86 0:00	774.12	0.80	0.65	0.48	0.00	0.60	0.53
9/3/86 0:00	774.64	6.90	5.25	3.18	3.50	1.53	5.65
9/4/86 0:00	774.64	0.00	0.95	0.44	0.00	0.33	1.25
9/5/86 0:00	774.64	0.31	0.00	0.00	0.00	0.10	2.00
9/6/86 0:00	775.03	1.81	0.00	0.00	0.00	0.00	0.00
9/7/86 0:00	775.13	1.94	2.90	0.89	0.00	0.15	1.50
9/8/86 0:00	775.19	0.01	0.90	0.34	0.00	0.00	2.80
9/9/86 0:00	775.19	0.00	0.15	0.20	0.00	0.73	0.40
9/10/86 0:00	775.19	0.20	0.00	0.00	0.00	0.00	0.00
9/11/86 0:00	775.16	0.01	0.00	0.00	0.00	0.00	0.15
9/12/86 0:00	775.16	0.00	0.00	0.00	0.00	0.00	0.00
9/13/86 0:00	775.13	0.00	0.00	0.00	0.00	0.00	0.00
Maximum	775.19	6.90	5.25	3.18	3.50	1.53	5.65

Reference: (NOAA 2012, USGS 2012a)

1. Reference USGS 2012a reports SCR storage at 2400 for the date listed. Excel converts the reference date/time to 0000 on the following day.

**Table 11**  
**Elevation-Precipitation Comparison**  
**May 1989 Extreme Rainfall Event**

Day <sup>1</sup>	SCR Elevation (Midnight; 0000)	Daily Rainfall					
		Glen Rose	Rainbow	Cresson	Lipan	Morgan Hill	Chalk Mt.
5/8/89 0:00	775.50	0.42	0.75	0.12	0.00	0.00	0.00
5/9/89 0:00	775.47	0.03	0.00	0.04	0.00	0.00	0.20
5/10/89 0:00	775.44	0.00	0.00	0.00	0.00	0.00	0.00
5/11/89 0:00	775.38	0.00	0.00	0.00	0.00	0.00	0.00
5/12/89 0:00	775.34	0.00	0.00	0.00	0.00	0.00	0.00
5/13/89 0:00	775.38	0.00	0.00	0.00	0.00	0.70	0.00
5/14/89 0:00	775.41	0.71	0.60	0.50	0.00	0.00	0.86
5/15/89 0:00	775.38	0.20	0.00	0.03	0.00	0.00	0.25
5/16/89 0:00	775.91	0.00	0.00	0.00	0.00	0.00	0.00
5/17/89 0:00	777.73	0.08	0.00	0.22	0.60	0.05	0.03
5/18/89 0:00	777.67	5.92	0.15	5.63	3.00	3.83	4.95
5/19/89 0:00	776.74	0.39	0.00	0.09	0.00	0.95	0.20
5/20/89 0:00	776.44	0.00	5.75	0.00	0.00	0.00	0.00
5/21/89 0:00	776.26	0.00	0.00	0.00	0.00	0.00	0.00
5/22/89 0:00	776.09	0.00	0.00	0.00	0.00	0.00	0.00
5/23/89 0:00	775.94	0.00	0.00	0.00	0.00	0.00	0.00
5/24/89 0:00	775.81	0.00	0.00	0.00	0.00	0.00	0.00
5/25/89 0:00	775.72	0.00	0.00	0.00	0.00	0.00	0.00
5/26/89 0:00	775.66	0.00	0.00	0.00	0.00	0.00	0.00
5/27/89 0:00	775.59	0.00	0.00	0.00	0.00	0.00	0.00
5/28/89 0:00	775.50	0.00	0.00	0.00	0.00	0.00	0.00
Maximum	777.73	5.92	5.75	5.63	3.00	3.83	4.95

Reference: (NOAA 2012, USGS 2012a)

1. Reference USGS 2012a reports SCR storage at 2400 for the date listed. Excel converts the reference date/time to 0000 on the following day.

**Table 12**  
**Elevation-Precipitation Comparison**  
**December 1991 Extreme Rainfall Event**

Day <sup>1</sup>	SCR Elevation (Midnight; 0000)	Daily Rainfall					
		Glen Rose	Rainbow	Cresson	Lipan	Morgan Hill	Chalk Mt.
12/11/91 0:00	775.22	0.00	0.00	0.00	0.00	0.00	0.80
12/12/91 0:00	775.25	0.56	0.00	0.08	1.43	0.27	0.48
12/13/91 0:00	775.25	0.03	0.45	0.53	0.00	0.85	0.00
12/14/91 0:00	775.22	0.00	0.00	0.00	0.00	0.00	0.00
12/15/91 0:00	775.19	0.00	0.00	0.00	0.00	0.00	0.00
12/16/91 0:00	775.19	0.00	0.00	0.00	0.00	0.00	0.00
12/17/91 0:00	775.22	0.00	0.00	0.00	0.00	0.00	0.00
12/18/91 0:00	775.44	0.00	0.00	0.00	0.00	0.00	0.06
12/19/91 0:00	777.18	0.11	0.10	0.05	0.00	0.05	0.90
12/19/91 11:00	779.14						
12/20/91 0:00	778.68	1.14	0.76	1.08	2.83	1.20	2.35
12/21/91 0:00	777.82	7.14	1.80	1.57	2.00	2.60	4.15
12/22/91 0:00	777.15	0.86	4.80	4.46	0.80	1.85	0.26
12/23/91 0:00	776.71	0.23	0.20	0.53	0.00	0.40	0.00
12/24/91 0:00	776.35	0.09	0.20	0.28	0.00	0.00	0.00
12/25/91 0:00	776.18	0.00	0.00	0.00	0.00	0.00	0.00
12/26/91 0:00	776.00	0.00	0.00	0.00	0.00	0.00	0.31
12/27/91 0:00	775.84	0.35	0.20	0.16	0.00	0.45	0.00
12/28/91 0:00	775.75	0.02	0.10	0.02	0.00	0.00	0.00
12/29/91 0:00	775.66	0.00	0.00	0.00	0.00	0.00	0.00
12/30/91 0:00	775.59	0.00	0.00	0.00	0.00	0.00	0.00
12/31/91 0:00	775.53	0.00	0.00	0.00	0.80	0.00	0.00
Maximum	779.14	7.14	4.80	4.46	2.83	2.60	4.15

12/19/1991 At 1100, highest for the day and record high  
Reference: (NOAA 2012, USGS 2012a)

1. Reference USGS 2012a reports SCR storage at 2400 for the date listed.  
Excel converts the reference date/time to 0000 on the following day.



**Table 13**  
**Elevation-Precipitation Comparison**  
**July-August 1995 Extreme Rainfall Event**

Day	SCR Elevation (Midnight; 0000)	Daily Rainfall					
		Glen Rose	Rainbow	Cresson	Lipan	Morgan Hill	Chalk Mt.
7/21/95 0:00	775.21	0.00	0.00	0.00	0.00	0.00	0.00
7/22/95 0:00	775.19	0.00	0.00	0.00	0.00	0.00	0.00
7/23/95 0:00	775.21	0.07	0.30	0.00	0.00	0.30	0.00
7/24/95 0:00	775.17	0.00	0.00	0.59	0.40	0.00	0.00
7/25/95 0:00	775.16	0.00	0.13	0.02	0.00	0.00	0.00
7/26/95 0:00	775.14	0.00	0.00	0.00	0.00	0.00	0.00
7/27/95 0:00	775.13	0.00	0.00	0.00	0.00	0.00	0.00
7/28/95 0:00	775.13	0.00	0.00	0.00	0.00	0.00	0.00
7/29/95 0:00	775.11	0.00	0.00	0.00	0.00	0.00	0.00
7/30/95 0:00	775.09	0.00	0.00	0.00	0.00	0.00	0.00
7/31/95 0:00	776.81	8.48	0.32	0.54	7.55	0.75	6.30
8/1/95 0:00	776.59	0.45	5.30	3.04	1.50	6.90	0.47
8/2/95 0:00	776.93	0.19	0.35	3.50	1.40	0.45	1.63
8/3/95 0:00	776.73	0.84	1.35	0.68	0.00	0.65	0.00
8/4/95 0:00	776.41	0.00	0.16	0.02	0.00	1.10	0.00
8/5/95 0:00	776.16	0.00	0.00	0.00	0.00	0.00	0.00
8/6/95 0:00	775.97	0.00	0.02	0.00	0.00	0.00	0.00
8/7/95 0:00	775.81	0.00	0.00	0.00	0.00	0.00	0.00
8/8/95 0:00	775.67	0.00	0.00	0.00	0.00	0.00	0.00
8/9/95 0:00	775.56	0.00	0.00	0.00	0.00	0.00	0.00
8/10/95 0:00	775.48	0.00	0.00	0.00	0.00	0.00	0.00
Maximum	776.93	8.48	5.30	3.50	7.55	6.90	6.30

Reference: (NOAA 2012, USGS 2012b)

**Table 14**  
**Elevation-Precipitation Comparison**  
**October 2011 Extreme Rainfall Event**

Day	SCR Elevation (Midnight; 0000)	Daily Rainfall					
		Glen Rose	Rainbow	Cresson	Lipan	Morgan Hill	Chalk Mt.
9/29/11 0:00	775.30	0.05	0.00	0.00	0.00	0.00	0.74
9/30/11 0:00	775.30	0.00	0.12	0.00	0.00	0.00	0.00
10/1/11 0:00	775.24	0.00	0.00	0.00	0.00	0.00	0.00
10/2/11 0:00	775.25	0.00	0.00	0.00	0.00	0.00	0.00
10/3/11 0:00	775.23	0.00	0.00	0.00	0.00	0.00	0.00
10/4/11 0:00	775.22	0.00	0.00	0.00	0.00	0.00	0.00
10/5/11 0:00	775.21	0.00	0.00	0.00	0.00	0.00	0.00
10/6/11 0:00	775.20	0.00	0.00	0.00	0.00	0.00	0.00
10/7/11 0:00	775.19	0.00	0.00	0.00	0.00	0.00	0.00
10/8/11 0:00	775.45	3.31	0.00	0.00	0.00	0.00	
10/9/11 0:00	775.59	2.07	5.60	4.10	5.15	6.10	2.40
10/10/11 0:00	775.58	0.00	0.16	0.83	0.65	0.00	0.00
10/11/11 0:00	775.56	0.01	0.00		0.00	0.00	0.00
10/12/11 0:00	775.55	0.00	0.03	0.15	0.00	0.00	0.00
10/13/11 0:00	775.53	0.00	0.03	0.00	0.00	0.00	0.00
10/14/11 0:00	775.49	0.00	0.00	0.00	0.00	0.00	0.00
10/15/11 0:00	775.47	0.00	0.00	0.00	0.00	0.00	0.00
10/16/11 0:00	775.46	0.00	0.00	0.00	0.00	0.00	0.00
10/17/11 0:00	775.49	0.15	0.00	0.00	0.00	0.00	0.00
10/18/11 0:00	775.48	0.00	0.22	0.26	0.00	0.00	0.00
10/19/11 0:00	775.38	0.00	0.00	0.00	0.00	0.00	0.00
Maximum	775.59	3.31	5.60	4.10	5.15	6.10	2.40

Reference: (NOAA 2012, USGS 2012b, WU 2012)

## **Appendix A**

Groundwater Field Measurement Data Sheets – 2012

TXUT-001-PI-10, Revision 0  
 CPPM No. MITS012

Attachment C  
 Page 2 of 3

**Electric Tape Accuracy Verification Sheet**

Date: 3/15/12 Recorder: R. LANTZ

E-tape Model: GRETECH

E-tape #: 3349

Reference Tape: LOFFIN 43279D

Comments: FOR BOTTOM SOUNDING, ADD +0.02 FT  
PLEASE SOUND WHEN WATER IS AT  
THE TOP OF THE ELECTRODE MEASUREMENT  
FROM TOP OF ELECTRODE AS 0.00 FT  
200 FT MEASUREMENT MEASUREMENTS

R. LANTZ  
3/15/12

Cal. Tape (ft)	E-tape (ft)	Cal. Tape (ft)	E-tape (ft)	Cal. Tape (ft)	E-tape (ft)
0.00	0.00	45.00	45.00	141.00	141.00
1.00	1.00	46.00	46.00	142.00	142.00
2.00	2.00	47.00	47.00	143.00	143.00
3.00	3.00	48.00	48.00	144.00	144.00
4.00	4.00	49.00	49.00	145.00	145.00
5.00	5.00	50.00	50.00	146.00	146.00
6.00	6.00	51.00	51.00	147.00	147.00
7.00	7.00	52.00	52.00	148.00	148.00
8.00	8.00	53.00	53.00	149.00	149.00
9.00	9.00	54.00	54.00	150.00	150.00
10.00	10.00	55.00	55.00	151.00	151.00
11.00	11.00	56.00	56.00	152.00	152.00
12.00	12.00	57.00	57.00	153.00	153.00
13.00	13.00	58.00	58.00	154.00	154.00
14.00	14.00	59.00	59.00	155.00	155.00
15.00	15.00	60.00	60.00	156.00	156.00
16.00	16.00	61.00	61.00	157.00	157.00
17.00	17.00	62.00	62.00	158.00	158.00
18.00	18.00	63.00	63.00	159.00	159.00
19.00	19.00	64.00	64.00	160.00	160.00
20.00	20.00	65.00	65.00	161.00	161.00
21.00	21.00	66.00	66.00	162.00	162.00
22.00	22.00	67.00	67.00	163.00	163.00
23.00	23.00	68.00	68.00	164.00	164.00
24.00	24.00	69.00	69.00	165.00	165.00
25.00	25.00	70.00	70.00	166.00	166.00
26.00	26.00	71.00	71.00	167.00	167.00
27.00	27.00	72.00	72.00	168.00	168.00
28.00	28.00	73.00	73.00	169.00	169.00
29.00	29.00	74.00	74.00	170.00	170.00
30.00	30.00	75.00	75.00	171.00	171.00
31.00	31.00	76.00	76.00	172.00	172.00
32.00	32.00	77.00	77.00	173.00	173.00
33.00	33.00	78.00	78.00	174.00	174.00
34.00	34.00	79.00	79.00	175.00	175.00
35.00	35.00	80.00	80.00	176.00	176.00
36.00	36.00	81.00	81.00	177.00	177.00
37.00	37.00	82.00	82.00	178.00	178.00
38.00	38.00	83.00	83.00	179.00	179.00
39.00	39.00	84.00	84.00	180.00	180.00
40.00	40.00	85.00	85.00	181.00	181.00
41.00	41.00	86.00	86.00	182.00	182.00
42.00	42.00	87.00	87.00	183.00	183.00
43.00	43.00	88.00	88.00	184.00	184.00
44.00	44.00	89.00	89.00	185.00	185.00
				186.00	186.00
				187.00	187.00
				188.00	188.00
				189.00	189.00
				190.00	190.00
				191.00	191.00
				192.00	192.00
				193.00	193.00
				194.00	194.00
				195.00	195.00
				196.00	196.00
				197.00	197.00
				198.00	198.00
				199.00	199.00
				200.00	200.00
				201.00	201.00
				202.00	202.00
				203.00	203.00
				204.00	204.00
				205.00	205.00
				206.00	206.00

**MANUAL WATER LEVEL DATA SHEET**

**TASK**

Using a manual water level indicator, manually measure and record the depth to water in all installed monitoring wells.

**PRE-MEASUREMENT OPERATIONAL AND ACCURACY CHECKS**

1. Verify that the water level indicator electric tape accuracy has been checked by comparing to a steel reference tape, as described in Subsection 4.1.2 of this PI.
  - a. Electric tape accuracy verification sheet (Attachment C) completed?  
 Staff initials: RNL Date: 8/15/12
  - b. Required Correction Factor per verification sheet (Attachment C)  
 Depth to Water: 0.00
  
2. Verify that the audible alarm and indicator light of the water level indicator are functioning properly by dipping the electrode into water.  
 Staff initials: RNL Date: 8/17/12

**WATER LEVEL INDICATOR INFORMATION**

Water Level Indicator Manufacturer: <u>GWS TECH</u>	
Model#: <u>GWS TECH</u>	Serial#: <u>3389</u>
Record any equipment conditional defects: <u>NONE</u>	

**MANUAL WATER LEVEL MEASUREMENTS:**

Date	Time	Well Identification	Depth to Water (ft btoc)	Comments
8/17/12	1043	MW-1200B	44.87	
8/17/12	1042	MW-1200C	44.55	
8/17/12	1053	MW-1202B	24.80	
8/17/12	1052	MW-1202C	45.74	
8/17/12	1112	MW-1203A	19.01	FLUSH MOUNT COMPLETION 1/16" SOCKET
8/17/12	1115	MW-1203B	24.80	FLUSH MOUNT COMPLETION 1/16" SOCKET
8/17/12	1125	MW-1203C	42.51	FLUSH MOUNT COMPLETION 3/4" SOCKET
8/17/12	1145	MW-1209C	36.24	
8/17/12	1146	MW-1209B	36.74	CUT LOCK (B)

ft btoc – feet below top of casing

TXUT-001-PI-10, Revision 0  
 CPPM No. MITS012

Attachment A  
 Page 3 of 3

**MANUAL WATER LEVEL DATA SHEET (continued)**

Date	Time	Well Identification	Depth to Water (ft btoc)	Comments
8/17/12	1147	MW-1209A	31.70	<del>cut lock</del> 8/17/12
8/17/12	1154	MW-1206A	24.13	CUT LOCK (R)
8/17/12	1155	MW-1206B	43.66	CUT LOCK (R)
8/17/12	1156	MW-1206C	73.61	
8/17/12	1202	MW-1207C	36.41	CUT LOCK (R)
8/17/12	1203	MW-1207B	23.91	CUT LOCK (R)
8/17/12	1204	MW-1207A	11.56	
8/17/12	1208	MW-1219A	49.94	REPAIRS NEW COP, CUT LOCK
8/17/12	1213	MW-1215C	46.72	<del>cut lock</del>
8/17/12	1214	MW-1215B	18.81	CUT LOCK (R)
8/17/12	1215	MW-1215A	10.40	
8/17/12	1219	MW-1201C <sup>B</sup>	35.40	
8/17/12	1220	MW-1201C	56.99	
8/17/12	1221	MW-1201A	11.86	
8/17/12	1226	MW-1205C	93.05	ALL FOUND, BUT ONLY
8/17/12	1228	MW-1205A	9.92	ditto
8/17/12	1230	MW-1205B	40.78	

ft btoc - feet below top of casing

**COMMENTS**

Reviewed and Approved By

Signature: \_\_\_\_\_

Date: 8/21/12

Printed Name: ROBERT J. SINDEN

Title: SENIOR PROJECT MANAGER

Work Instruction

Completed By: \_\_\_\_\_

Date: 8/17/12

Completeness Review

Completed By: \_\_\_\_\_

Date: 8/21/12

TXUT-001-PI-10, Revision 0  
 CPPM No. MITS012

Attachment A  
 Page 2 of 3

**MANUAL WATER LEVEL DATA SHEET**

**TASK**

Using a manual water level indicator, manually measure and record the depth to water in all installed monitoring wells.

**PRE-MEASUREMENT OPERATIONAL AND ACCURACY CHECKS**

1. Verify that the water level indicator electric tape accuracy has been checked by comparing to a steel reference tape, as described in Subsection 4.1.2 of this PI.
  - a. Electric tape accuracy verification sheet (Attachment C) completed?  
**Staff initials:** RNL **Date:** 8/17/12
  - b. Required Correction Factor per verification sheet (Attachment C)  
**Depth to Water:** RNL 0.00  
8/17/12
2. Verify that the audible alarm and indicator light of the water level indicator are functioning properly by dipping the electrode into water  
**Staff initials:** RNL **Date:** 8/17/12

**WATER LEVEL INDICATOR INFORMATION**

Water Level Indicator Manufacturer: <u>GROTRON</u>	
Model#: <u>GROTRON</u>	Serial#: <u>3389</u>
Record any equipment conditional defects: <u>NONE</u>	

**MANUAL WATER LEVEL MEASUREMENTS:**

Date	Time	Well Identification	Depth to Water (ft btoc)	Comments
8/17/12	1338	MW-1218A	14.99	
8/17/12	1342	MW-1207A	21.55	
8/17/12	1343	MW-1204A	27.67	
8/17/12	1344	MW-1204C	75.65	
8/17/12	1349	MW-1210C	77.91	
8/17/12	1351	MW-1210B	40.70	CNT LOCK, NEED REPLACEMENT
8/17/12	1354	MW-1212B	40.28	
8/17/12	1355	MW-1212A	35.60	
8/17/12	1356	MW-1202C	63.66	

ft btoc – feet below top of casing

TXUT-001-PI-10, Revision 0  
 CPPM No. MITS012

Attachment A  
 Page 3 of 3

**MANUAL WATER LEVEL DATA SHEET (continued)**

Date	Time	Well Identification	Depth to Water (ft btoc)	Comments
8/17/12	1359	MW-1208A	38.42	
8/17/12	1400	MW-1208B	38.19	
8/17/12	1404	MW-1208A	38.07	
8/17/12	1407	MW-1217C	63.11	
8/17/12	1408	MW-1217A	24.95	CUT LOCK, NEAR SURFACE
8/17/12	1409	MW-1217A	19.42	TD 18.60
8/17/12	1412	MW-1213B	30.95	
8/17/12	1413	MW-1213C	84.77	
8/17/12	1417	MW-1216A	17.13	
8/17/12	1418	MW-1216B	19.75	
8/17/12	1419	MW-1216C	55.74	
8/17/12	1422	MW-1214A	45.82	

ft btoc - feet below top of casing

**COMMENTS**

L.A.G. - V.A. 775.14 on 8/17/12 per R. REIBER.

Reviewed and Approved By

Signature:




Date: 8/21/12

Printed Name:

ROBERT J. SCHENCK Title: SENIOR PROJECT MANAGER

Work Instruction


Completed By:



Date 8/17/12

Completeness Review

Completed By:



Date 8/21/12



TXUT-001-PI-10, Revision 0  
 CPPM No. MITS012

Attachment A  
 Page 2 of 3

**MANUAL WATER LEVEL DATA SHEET**

**TASK**

Using a manual water level indicator, manually measure and record the depth to water in all installed monitoring wells.

**PRE-MEASUREMENT OPERATIONAL AND ACCURACY CHECKS**

1. Verify that the water level indicator electric tape accuracy has been checked by comparing to a steel reference tape, as described in Subsection 4.1.2 of this PI.
  - a. Electric tape accuracy verification sheet (Attachment C) completed?  
 Staff initials: RNL Date: 9/12/12
  - b. Required Correction Factor per verification sheet (Attachment C)  
 Depth to Water: 0.00
  
2. Verify that the audible alarm and indicator light of the water level indicator are functioning properly by dipping the electrode into water.  
 Staff initials: RNL Date: 9/12/12

**WATER LEVEL INDICATOR INFORMATION**

Water Level Indicator Manufacturer: <u>GROTHEN</u>	
Model#: <u>GROTHEN</u>	Serial#: <u>3389</u>
Record any equipment conditional defects: <u>HANDLES LOOSE, CONNECTOR</u>	

**MANUAL WATER LEVEL MEASUREMENTS:**

Date	Time	Well Identification	Depth to Water (ft btoc)	Comments
9/12/12	0842	MW-1209A	30.19 ✓	
9/12/12	0843	MW1209B	36.58 ✓	
9/12/12	0844	MW1209C	36.37 ✓	
9/12/12	0853	MW-1206A	24.15 ✓	
9/12/12	0854	MW1206B	43.65 ✓	
9/12/12	0855	MW1206C	72.97 ✓	
9/12/12	0859	MW 1207A	11.50 ✓	
9/12/12	0900	MW 1207B	22.93 ✓	
9/12/12	0901	MW 1207C	36.49 ✓	

ft btoc – feet below top of casing

**MANUAL WATER LEVEL DATA SHEET (continued)**

Date	Time	Well Identification	Depth to Water (ft btoc)	Comments
9/12/12	0906	MW 1215A	49.94 ✓	
9/12/12	0912	MW 1215A	10.40 ✓	
9/12/12	0913	MW 1215B	18.80 ✓	
9/12/12	0914	MW 1215C	46.68 ✓	
9/12/12	0918	MW 1201A	12.44 ✓	
9/12/12	0919	MW 1201B	35.61 ✓	
9/12/12	0919	MW 1201C	56.85 ✓	
9/12/12	0922	MW 1205A	10.28 ✓	
9/12/12	0923	MW 1205B	40.59 ✓	
9/12/12	0924	MW 1205C	83.05 ✓	Passer Swales @ bottom of well (dry)
9/12/12	0926	MW 1213B	30.88 ✓	
9/12/12	0926	MW 1213C	84.70 ✓	
9/12/12	0929	MW 1216A	17.50 ✓	
9/12/12	0929	MW 1216B	19.65 ✓	
9/12/12	0930	MW 1216C	55.61 ✓	
9/12/12	0939	MW 1214A	45.65 ✓	
9/12/12	0942	MW 1210B	40.78 ✓	

ft btoc - feet below top of casing

**COMMENTS**

Reviewed and Approved By

Signature: [Signature] Date: 10/11/12

Printed Name: Robert J. SHERRENS Title: SENIOR PROJECT MANAGER

Work Instruction Completed By: [Signature] R. CAMP Date: 9/13/12

Completeness Review Completed By: [Signature] Date: 10/11/12

**MANUAL WATER LEVEL DATA SHEET**

**TASK**

Using a manual water level indicator, manually measure and record the depth to water in all installed monitoring wells.

**PRE-MEASUREMENT OPERATIONAL AND ACCURACY CHECKS**

1. Verify that the water level indicator electric tape accuracy has been checked by comparing to a steel reference tape, as described in Subsection 4.1.2 of this PI.
  - a. Electric tape accuracy verification sheet (Attachment C) completed?  
 Staff Initials: NAL Date: 9/12/12
  - b. Required Correction Factor per verification sheet (Attachment C)  
 Depth to Water: 0.00
  
2. Verify that the audible alarm and indicator light of the water level indicator are functioning properly by dipping the electrode into water.  
 Staff Initials: NAL Date: 9/12/12

**WATER LEVEL INDICATOR INFORMATION**

Water Level Indicator Manufacturer: <u>GRO TECH</u>	
Model#: <u>GROTECH</u>	Serial#: <u>3388</u>
Record any equipment conditional defects: <u>HAND WORN, CONTACTS</u>	

**MANUAL WATER LEVEL MEASUREMENTS:**

Date	Time	Well Identification	Depth to Water (ft btoc)	Comments
<del>9/12/12</del> 9/12/12	0942	MW1210C	77.85 ✓	
9/12/12	0948	MW1212A	35.51 ✓	
9/12/12	0949	MW1212B	39.60 ✓	
9/12/12	0950	MW1212C	63.35 ✓	
9/12/12	0956	MW1211A	38.64 ✓	
9/12/12	0956	MW1211B	38.27 ✓	
9/12/12	0959	MW1209A	26.08 ✓	
9/12/12	1002	MW1217A	18.43 ✓	
9/12/12	1003	MW1217B	24.98 ✓	

ft btoc – feet below top of casing

TXUT-001-PI-10, Revision 0  
 CPPM No. MITS012

Attachment A  
 Page 3 of 3

**MANUAL WATER LEVEL DATA SHEET (continued)**

Date	Time	Well Identification	Depth to Water (ft btoc)	Comments
9/14/12	1004	MW12017C	63.11 ✓	
9/12/12	1018	MW12018A	14.30 ✓	
9/12/12	1020	MW1204A	21.66 ✓	
9/12/12	1021	MW1204B	27.60 ✓	
9/12/12	1022	MW1204C	73.52 ✓	
9/22/12	1035	MW1202B	25.81 ✓	
9/14/12	1035	MW1202E	95.64 ✓	
9/12/12	1042	MW1200H	44.85 ✓	
9/12/12	1042	MW1200C	94.50 ✓	
9/12/12	1100	MW1203A	9.82 ✓	
9/12/12	1100	MW1203B	25.82 ✓	
9/12/12	1101	MW1203C	42.30 ✓	

ft btoc – feet below top of casing

**COMMENTS**

Reviewed and Approved By

Signature:  Date: 10/11/12

Printed Name: Robert J. Sweeney Title: SENIOR PROJECT MANAGER

Work Instruction Completed By:  R. L. Carr Date: 9/13/12

Completeness Review Completed By:  Date: 10/11/12

TXUT-001-PI-10, Revision 0  
 CPPM No. MITS012

Attachment A  
 Page 2 of 3

**MANUAL WATER LEVEL DATA SHEET**

**TASK**

Using a manual water level indicator, manually measure and record the depth to water in all installed monitoring wells.

**PRE-MEASUREMENT OPERATIONAL AND ACCURACY CHECKS**

1. Verify that the water level indicator electric tape accuracy has been checked by comparing to a steel reference tape, as described in Subsection 4.1.2 of this PI.
  - a. Electric tape accuracy verification sheet (Attachment C) completed?  
 Staff initials: RM Date: 10/19/12
  - b. Required Correction Factor per verification sheet (Attachment C)  
 Depth to Water: 0.09
  
2. Verify that the audible alarm and indicator light of the water level indicator are functioning properly by dipping the electrode into water.  
 Staff initials: RM Date: 10/19/12

**WATER LEVEL INDICATOR INFORMATION**

Water Level Indicator Manufacturer: <u>GRUOTECH</u>	
Model#: <u>GRUOTECH</u>	Serial#: <u>3305</u>
Record any equipment conditional defects: <u>NONE</u>	

**MANUAL WATER LEVEL MEASUREMENTS:**

Date	Time	Well Identification	Depth to Water (ft btoc)	Comments
<u>10/19/12</u>	<u>0900</u>	<u>MW1209A</u>	<u>30.20</u>	
<u>10/19/12</u>	<u>0500</u>	<u>MW1209B</u>	<del><u>36.40</u></del> <u>36.40</u>	
<u>10/19/12</u>	<u>0903</u>	<u>MW1209C</u>	<u>36.53</u>	
<u>10/19/12</u>	<u>0912</u>	<u>MW1206A</u>	<u>24.14</u>	
<u>10/19/12</u>	<u>0913</u>	<u>MW1206B</u>	<u>43.62</u>	
<u>10/19/12</u>	<u>0913</u>	<u>MW1206C</u>	<u>72.71</u>	
<u>10/19/12</u>	<u>0915</u>	<u>MW1207A</u>	<u>11.60</u>	
<u>10/19/12</u>	<u>0915</u>	<u>MW1207B</u>	<u>22.92</u>	
<u>10/19/12</u>	<u>0915</u>	<u>MW1207C</u>	<u>36.59</u>	

ft btoc – feet below top of casing

TXUT-001-PI-10, Revision 0  
 CPPM No. MITS012

Attachment A  
 Page 3 of 3

**MANUAL WATER LEVEL DATA SHEET (continued)**

Date	Time	Well Identification	Depth to Water (ft btoc)	Comments
10/19/12	0922	MW1217A	17.43	
10/19/12	0922	MW1217B	21.10	
10/19/12	0922	MW1217C	62.80	
10/19/12	0927	MW1219A	2250.00	
10/19/12	0936	MW1205A	11.30	
10/19/12	0936	MW1205B	40.28	
10/19/12	0936	MW1205C	93.05	dry, sounds at bottom of well
10/19/12	0943	MW1201A	35.53	
10/19/12	0943	MW1201B	43.00	
10/19/12	0943	MW1201C	56.63	
10/19/12	0950	MW1215A	10.43	
10/19/12	0950	MW1215B	18.80	
10/19/12	0950	MW1215C	46.07	
10/19/12	0957	MW1213B	30.73	
10/19/12	0957	MW1213C	84.57	
10/19/12	1002	MW1216A	17.60	
10/19/12	1002	MW1216B	18.75	

ft btoc - feet below top of casing

**COMMENTS**

Reviewed and Approved By

Signature: \_\_\_\_\_

Date: 12/19/12

Printed Name: \_\_\_\_\_

ROBERT J. SCHAELENS Title: SENIOR PROJECT MANAGER

Work Instruction

Completed By: \_\_\_\_\_

Date 10/19/12

Completeness Review

Completed By: \_\_\_\_\_

Date 12/19/12

**MANUAL WATER LEVEL DATA SHEET**

**TASK**

Using a manual water level indicator, manually measure and record the depth to water in all installed monitoring wells.

**PRE-MEASUREMENT OPERATIONAL AND ACCURACY CHECKS**

1. Verify that the water level indicator electric tape accuracy has been checked by comparing to a steel reference tape, as described in Subsection 4.1.2 of this PI.
  - a. Electric tape accuracy verification sheet (Attachment C) completed?  
 Staff initials: RNL Date: 10/19/12
  - b. Required Correction Factor per verification sheet (Attachment C)  
 Depth to Water: 0.00
  
2. Verify that the audible alarm and indicator light of the water level indicator are functioning properly by dipping the electrode into water.  
 Staff initials: RNL Date: 10/19/12

**WATER LEVEL INDICATOR INFORMATION**

Water Level Indicator Manufacturer: <u>GRIFON</u>	
Model#: <u>GRIFON</u>	Serial#: <u>3309</u>
Record any equipment conditional defects: <u>NONE</u>	

**MANUAL WATER LEVEL MEASUREMENTS:**

Date	Time	Well Identification	Depth to Water (ft btoc)	Comments
10/19/12	1002	MW1216C	55.41	
10/19/12	1008	MW1214A	45.55	
10/19/12	1010	MW1210B	40.85	
10/19/12	1010	MW1210C	77.75	
10/19/12	1021	MW1212A	35.33	
10/19/12	1021	MW1212B	39.23	
10/19/12	1021	MW1212C	62.90	
10/19/12	1025	MW1211A	37.78	
10/19/12	1025	MW1211B	38.00	

ft btoc – feet below top of casing





TXUT-001-PI-10, Revision 0  
 CPPM No. MITS012

Attachment A  
 Page 2 of 3

**MANUAL WATER LEVEL DATA SHEET**

**TASK**

Using a manual water level indicator, manually measure and record the depth to water in all installed monitoring wells.

**PRE-MEASUREMENT OPERATIONAL AND ACCURACY CHECKS**

1. Verify that the water level indicator electric tape accuracy has been checked by comparing to a steel reference tape, as described in Subsection 4.1.2 of this PI.
  - a. Electric tape accuracy verification sheet (Attachment C) completed?  
 Staff initials: NWC Date: 11/14/12
  - b. Required Correction Factor per verification sheet (Attachment C)  
 Depth to Water: 0.00
  
2. Verify that the audible alarm and indicator light of the water level indicator are functioning properly by dipping the electrode into water  
 Staff initials: NWC Date: 11/14/12

**WATER LEVEL INDICATOR INFORMATION**

Water Level Indicator Manufacturer: <u>GRACE</u>	
Model#: <u>GRACE</u>	Serial#: <u>3389</u>
Record any equipment conditional defects: <u>N/A</u>	

**MANUAL WATER LEVEL MEASUREMENTS:**

Date	Time	Well Identification	Depth to Water (ft btoc)	Comments
11/14/12	0847	MW-1200B	44.91	
11/14/12	0847	MW-1200C	94.42	
11/14/12	0902	MW-1202B	27.88	
11/14/12	0902	MW-1202C	45.44	
11/14/12	0914	MW-1203A	11.63	
11/14/12	0914	MW-1203B	34.51	
11/14/12	0914	MW-1203C	41.90	
11/14/12	0932	MW-1212A	35.43	
11/14/12	0932	MW-1212B	39.76	

ft btoc – feet below top of casing

TXUT-001-PI-10, Revision 0  
 CPPM No. MITS012

Attachment A  
 Page 3 of 3

**MANUAL WATER LEVEL DATA SHEET (continued)**

Date	Time	Well Identification	Depth to Water (ft btoc)	Comments
11/14/12	0932	MW-1212C	62.61	
11/14/12	0935	MW-1211A	37.84	
11/14/12	0935	MW-1211B	38.05	
11/14/12	0940	MW-1209A	30.21	
11/14/12	0940	MW-1209B	36.42	
11/14/12	0940	MW-1209C	36.67	
11/14/12	0944	MW-1208A	38.11	
11/14/12	0948	MW-1217A	17.43	AT CND CAP TOP
11/14/12	0948	MW-1217B	20.06	
11/14/12	0948	MW-1217C	62.68	
11/14/12	0953	MW-1207A	11.79	
11/14/12	0953	MW-1207B	22.96	
11/14/12	0953	MW-1207C	36.63	
11/14/12	0956	MW-1206A	24.14	
11/14/12	0956	MW-1206B	43.62	
11/14/12	0956	MW-1206C	72.62	
11/14/12	1007	MW-1219A	50.15	

ft btoc - feet below top of casing

**COMMENTS**

Reviewed and Approved By

Signature: \_\_\_\_\_

Date: 12/19/12

Printed Name: \_\_\_\_\_

Title: SENIOR PROJECT MANAGER

Work Instruction

Completed By: \_\_\_\_\_

R. LAYNE

Date 11/14/12

Completeness Review

Completed By: \_\_\_\_\_

Date 12/19/12

TXUT-001-PI-10, Revision 0  
 CPPM No. MITS012

Attachment A  
 Page 2 of 3

**MANUAL WATER LEVEL DATA SHEET**

**TASK**

Using a manual water level indicator, manually measure and record the depth to water in all installed monitoring wells.

**PRE-MEASUREMENT OPERATIONAL AND ACCURACY CHECKS**

1. Verify that the water level indicator electric tape accuracy has been checked by comparing to a steel reference tape, as described in Subsection 4.1.2 of this PI.
  - a. Electric tape accuracy verification sheet (Attachment C) completed?  
 Staff initials: MLC Date: 11/13/12
  - b. Required Correction Factor per verification sheet (Attachment C)  
 Depth to Water: 0.00
  
2. Verify that the audible alarm and indicator light of the water level indicator are functioning properly by dipping the electrode into water.  
 Staff initials: MLC Date: 11/14/12

**WATER LEVEL INDICATOR INFORMATION**

Water Level Indicator Manufacturer: <u>GEOTECH</u>	
Model#: <u>GEOTECH</u>	Serial#: <u>3309</u>
Record any equipment conditional defects: <u>NONE</u>	

**MANUAL WATER LEVEL MEASUREMENTS:**

Date	Time	Well Identification	Depth to Water (ft btoc)	Comments
11/14/12	1011	MW-1215A	11.08	
11/14/12	1011	MW-1215B	19.32	
11/14/12	1011	MW-1215C	45.84	
11/14/12	1017	MW-1201A	13.94	
11/14/12	1017	MW-1201B	35.62	
11/14/12	1017	MW-1201C	56.52	
11/14/12	1022	MW-1205A	12.42	
11/14/12	1022	MW-1205B	40.13	
11/14/12	1022	MW-1205C	73.05	DRY, WATER AT BOTTOM OF WELL

ft btoc – feet below top of casing



**MANUAL WATER LEVEL DATA SHEET**

**TASK**

Using a manual water level indicator, manually measure and record the depth to water in all installed monitoring wells.

**PRE-MEASUREMENT OPERATIONAL AND ACCURACY CHECKS**

1. Verify that the water level indicator electric tape accuracy has been checked by comparing to a steel reference tape, as described in Subsection 4.1.2 of this PI.
  - a. Electric tape accuracy verification sheet (Attachment C) completed?  
 Staff initials: MLC Date: 12/4/12
  - b. Required Correction Factor per verification sheet (Attachment C)  
 Depth to Water: 0.09
  
2. Verify that the audible alarm and indicator light of the water level indicator are functioning properly by dipping the electrode into water.  
 Staff initials: MLC Date: 12/5/12

**WATER LEVEL INDICATOR INFORMATION**

Water Level Indicator Manufacturer: <u>Geotech</u>	
Model#: <u>Geotech</u>	Serial#: <u>3389</u>
Record any equipment conditional defects: <u>None</u>	

**MANUAL WATER LEVEL MEASUREMENTS:**

Date	Time	Well Identification	Depth to Water (ft btoc)	Comments
12/5/12	0507	MW-1210B	40.53	
12/5/12	0507	MW-1210C	77.65	
12/5/12	0912	MW-1212A	35.35	
12/5/12	0912	MW-1212B	40.32	
12/5/12	0912	MW-1212C	62.37	
12/5/12	0915	MW-1211B	38.06	
12/5/12	0915	MW-1211A	37.81	
12/5/12	0918	MW-1206A	38.12	
12/5/12	0920	MW-1207A	12.08	

ft btoc – feet below top of casing


**MANUAL WATER LEVEL DATA SHEET (continued)**

Date	Time	Well Identification	Depth to Water (ft btoc)	Comments
12/5/12	0922	MW-1207B	22.85	
12/5/12	0922	MW-1207C	36.60	
12/5/12	0925	MW-1217A	17.44	
12/5/12	0925	MW-1217B	19.67	
12/5/12	0928	MW-1217C	62.59	
12/5/12	0933	MW-1219A	50.04	
12/5/12	0937	MW1215A	11.63	
12/5/12	0937	MW1215B	19.25	
12/5/12	0937	MW1215C	45.64	
12/5/12	0943	MW1207B	35.40	
12/5/12	0943	MW1207C	14.30	
12/5/12	0943	MW1207A	56.38	
12/5/12	0945	MW1205A	13.18	
12/5/12	0945	MW1205B	39.91	
12/5/12	0945	MW1205C	93.05	Bad, inside of casing or well
12/5/12	0956	MW1206A	24.13	
12/5/12	0956	MW1206B	43.60	

ft btoc - feet below top of casing

**COMMENTS**

Reviewed and Approved By

Signature:  Date: 12/19/12

Printed Name: Robert J. Schomberg Title: Senior Project Manager

Work Instruction Completed By:  Date: 12/5/12

Completeness Review Completed By:  Date: 12/19/12

TXUT-001-PI-10, Revision 0  
 CPPM No. MITS012

Attachment A  
 Page 2 of 3

**MANUAL WATER LEVEL DATA SHEET**

**TASK**

Using a manual water level indicator, manually measure and record the depth to water in all installed monitoring wells.

**PRE-MEASUREMENT OPERATIONAL AND ACCURACY CHECKS**

1. Verify that the water level indicator electric tape accuracy has been checked by comparing to a steel reference tape, as described in Subsection 4.1.2 of this PI.
  - a. Electric tape accuracy verification sheet (Attachment C) completed?  
 Staff initials: RAW Date: 12/4/12
  - b. Required Correction Factor per verification sheet (Attachment C)  
 Depth to Water: 0.00
  
2. Verify that the audible alarm and indicator light of the water level indicator are functioning properly by dipping the electrode into water.  
 Staff initials: RAW Date: 12/5/12

**WATER LEVEL INDICATOR INFORMATION**

Water Level Indicator Manufacturer: <u>GRUOTECH</u>	
Model#: <u>GRUOTECH</u>	Serial#: <u>3189</u>
Record any equipment conditional defects: <u>NONE</u>	

**MANUAL WATER LEVEL MEASUREMENTS:**

Date	Time	Well Identification	Depth to Water (ft btoc)	Comments
12/5/12	0956	MW1206C	78.50	
12/5/12	1002	MW1209A	30.21	
12/5/12	1002	MW1209B	36.45	
12/5/12	1002	MW1209C	36.77	
12/5/12	1011	MW1214A	46.01	
12/5/12	1017	MW1213B	30.59	
12/5/12	1017	MW1213C	84.40	
12/5/12	1021	MW1216A	18.30	
12/5/12	1021	MW1216B	17.18	

ft btoc – feet below top of casing





## **Appendix B**

Opossum Hollow (Glen Rose, Texas) Weather Station Precipitation Data

Date	Temperature	Temperature	Temperature	DewpointHig	DewpointAvg	DewpointLow	HumidityHigh	HumidityAvg	HumidityLow	PressureMaxI	PressureMinI	WindSpeedM	WindSpeedA	GustSpeedM	Precipitation
	HighF	AvgF	LowF	hF	F	F				n	n	axMPH	vaMPH	axMPH	SumIn
5/6/2006	69	67	64	61	61	59	84	81	77	29.92	29.85	5	1	7	0
5/7/2006	82	71	61	66	62	58	90	74	54	29.97	29.82	11	2	11	0
5/8/2006	88	74	62	71	64	57	89	73	55	29.9	29.68	14	5	23	0
5/9/2006	102	84	0	77	68	0	88	63	23	29.71	29.54	10	4	14	0
5/10/2006	82	73	0	71	60	0	89	65	48	30.1	29.56	16	7	26	0
5/11/2006	76	61	47	50	44	37	87	59	25	30.2	30.01	19	3	19	0
5/12/2006	92	70	46	56	49	41	84	53	24	30.05	29.79	20	2	20	0
5/13/2006	98	80	60	68	58	45	69	49	36	29.85	29.69	22	4	22	0
5/14/2006	89	77	67	67	61	49	84	60	38	30.08	29.76	73	3	73	0
5/15/2006	75	62	0	50	44	0	82	54	37	30.21	30.09	103	8	107	0
5/16/2006	75	54	0	54	44	0	82	70	37	30.13	29.95	6	0	6	0
5/17/2006	76	53	0	53	45	0	82	72	39	30.04	29.91	0	0	0	0
5/18/2006	82	58	52	55	48	46	80	72	38	29.96	29.83	0	0	0	0
5/19/2006	102	64	0	61	46	0	64	50	25	29.88	29.76	16	2	16	0
5/20/2006	100	84	0	66	59	0	59	44	31	29.87	29.77	24	7	25	0
5/21/2006	97	82	68	68	62	56	74	53	35	29.9	29.78	18	5	19	0
5/22/2006	96	80	62	68	62	55	81	57	38	29.97	29.86	19	4	20	0
5/23/2006	95	84	0	69	65	61	79	53	39	30.02	29.88	20	7	21	0
5/24/2006	97	85	0	72	66	0	76	55	42	29.99	29.86	20	7	21	0
5/25/2006	98	84	72	73	67	61	76	57	40	29.92	29.76	17	5	18	0
5/26/2006	98	84	71	72	66	61	74	57	40	29.84	29.68	23	7	24	0
5/27/2006	96	85	73	69	66	63	75	55	38	29.81	29.68	27	10	28	0
5/28/2006	92	82	0	71	66	0	74	59	41	29.9	29.75	30	10	31	0
5/29/2006	96	81	0	72	67	0	80	63	43	29.97	29.82	23	7	24	0
5/30/2006	94	82	70	72	66	0	81	61	44	29.99	29.87	16	6	17	0
5/31/2006	90	79	67	70	65	60	82	62	46	30.05	29.98	17	4	18	0
6/1/2006	90	75	67	71	65	60	81	70	45	30.09	29.97	24	1	25	0
6/2/2006	90	79	0	70	62	0	89	59	37	30.07	29.96	16	5	17	0
6/3/2006	92	74	57	66	56	50	81	56	29	30.04	29.87	11	1	11	0
6/4/2006	102	70	63	64	58	55	82	67	29	29.92	29.76	10	0	11	0
6/5/2006	105	92	79	70	65	61	62	43	30	29.87	29.78	24	8	25	0
6/6/2006	106	89	0	64	60	0	65	41	22	29.91	29.78	18	4	19	0
6/7/2006	98	88	68	70	63	57	74	46	26	29.96	29.88	14	2	15	0
6/8/2006	99	83	64	69	61	56	78	51	27	30.04	29.9	13	2	13	0
6/9/2006	104	85	41	69	62	11	76	50	29	29.99	29.8	14	2	14	0
6/10/2006	105	88	71	66	61	56	66	43	26	29.85	29.69	20	5	21	0
6/11/2006	105	89	75	71	64	56	61	44	29	29.83	29.73	18	6	18	0
6/12/2006	103	86	69	67	62	59	74	48	29	29.97	29.83	17	2	18	0
6/13/2006	102	85	68	70	63	58	71	50	33	30.03	29.89	13	2	13	0
6/14/2006	99	83	66	64	58	50	73	46	25	30.04	29.88	19	3	20	0
6/15/2006	101	83	62	69	60	49	78	49	32	29.94	29.78	26	7	27	0
6/16/2006	101	88	76	69	67	62	73	53	31	29.89	29.73	28	13	29	0
6/17/2006	98	83	67	71	68	61	85	63	41	29.94	29.76	21	6	22	0.94
6/18/2006	96	80	66	73	67	62	88	68	44	29.98	29.82	17	2	18	0.15
6/19/2006	95	81	66	74	67	62	87	65	43	30.01	29.93	20	1	21	0
6/20/2006	89	79	71	73	68	64	83	70	54	30.01	29.89	18	5	19	0
6/21/2006	96	82	0	74	69	0	84	65	42	30.01	29.88	23	6	24	0.02
6/22/2006	98	87	75	72	69	66	80	57	37	30.09	29.94	15	5	16	0
6/23/2006	92	81	74	72	69	67	81	67	48	30.12	29.96	11	1	11	0
6/24/2006	94	82	72	75	70	66	87	68	46	30.09	29.95	14	2	14	0.02
6/25/2006	94	83	70	72	63	52	86	55	28	30.09	29.97	73	4	76	0
6/26/2006	86	77	0	59	54	0	74	48	32	30.12	30	19	5	20	0
6/27/2006	94	76	55	60	53	48	80	49	27	30.14	30.03	19	1	20	0
6/28/2006	100	80	56	60	54	48	75	46	25	30.17	30.07	16	2	16	0
6/29/2006	98	80	60	65	56	50	73	48	30	30.17	30.03	13	2	13	0
6/30/2006	99	81	62	67	59	52	75	50	30	30.1	29.94	15	2	16	0
7/1/2006	97	81	66	71	63	53	76	57	37	30.08	29.97	25	4	26	0
7/2/2006	95	81	0	70	66	0	80	64	42	30.12	30.01	15	3	15	0.04
7/3/2006	94	79	70	72	70	66	88	74	47	30.1	29.97	12	2	12	1.12
7/4/2006	95	79	72	75	71	68	88	78	49	30.04	29.96	17	1	18	0
7/5/2006	92	79	70	75	70	66	91	75	51	30.01	29.9	14	1	15	0
7/6/2006	92	81	71	75	70	65	89	71	50	30.12	30	15	1	16	0
7/7/2006	93	79	64	68	61	56	85	58	31	30.17	30.05	13	2	14	0
7/8/2006	98	82	64	73	65	58	83	60	37	30.13	29.94	13	2	14	0
7/9/2006	100	86	71	75	70	65	84	61	40	30.01	29.85	26	4	27	0
7/10/2006	101	88	76	75	70	65	80	58	37	29.94	29.8	20	6	20	0
7/11/2006	101	90	77	74	70	66	76	53	36	29.96	29.85	23	8	24	0

Date	Temperature	Temperature	Temperature	DewpointHig	DewpointAvg	DewpointLow	HumidityHigh	HumidityAvg	HumidityLow	PressureMaxI	PressureMinI	WindSpeedM	WindSpeedA	GustSpeedM	Precipitation
	HighF	AvgF	LowF	hF	F	F				n	n	axMPH	vaMPH	axMPH	SumIn
7/12/2006	103	88	78	72	68	63	75	53	30	30.02	29.85	23	7	24	0
7/13/2006	106	92	78	74	68	64	72	49	29	29.99	29.85	22	7	23	0
7/14/2006	104	90	76	72	68	64	74	50	31	30.02	29.9	70	5	72	0
7/15/2006	105	90	75	73	68	64	76	52	34	30.1	29.98	26	3	27	0
7/16/2006	107	90	72	72	67	62	73	49	30	30.09	29.92	15	2	16	0
7/17/2006	109	92	0	73	68	0	70	47	28	30.01	29.86	16	2	16	0
7/18/2006	109	92	78	73	67	60	68	46	25	29.99	29.86	20	2	21	0
7/19/2006	108	91	75	72	67	61	73	48	28	30.01	29.89	19	3	19	0
7/20/2006	108	90	77	72	67	63	70	50	28	30.04	29.95	21	3	22	0
7/21/2006	107	89	73	71	66	61	74	50	29	30.02	29.89	16	2	16	0
7/22/2006	96	86	76	72	64	57	76	50	32	30	29.86	19	3	20	0
7/23/2006	96	83	66	66	58	51	70	45	23	29.98	29.83	72	5	23	0
7/24/2006	102	84	66	73	66	59	79	57	31	29.94	29.8	19	5	20	0
7/25/2006	101	88	75	73	68	65	76	54	36	29.93	29.81	70	7	72	0
7/26/2006	100	86	73	72	68	65	80	58	37	29.92	29.75	15	5	16	0
7/27/2006	106	89	73	72	69	66	81	55	32	29.93	29.78	24	7	25	0
7/28/2006	103	88	79	72	68	64	75	53	31	30.03	29.92	20	8	21	0
7/29/2006	105	90	77	72	67	63	74	50	31	30.07	29.88	21	7	26	0
7/30/2006	106	91	78	70	67	63	72	48	27	29.98	29.78	22	8	23	0
7/31/2006	104	90	78	72	68	62	72	52	32	29.89	29.77	25	9	26	0
8/1/2006	105	98	87	71	67	0	55	37	30	29.96	29.84	28	12	29	0
8/2/2006	106	91	77	71	68	64	71	49	29	30	29.83	22	9	23	0
8/3/2006	108	92	78	72	68	61	70	48	28	30.01	29.86	20	6	21	0
8/4/2006	109	93	77	71	66	61	71	44	28	30.03	29.86	16	4	16	0
8/5/2006	109	92	0	73	66	0	72	45	25	29.96	29.83	18	4	78	0
8/6/2006	108	90	0	72	66	0	66	47	27	30.01	29.86	16	4	16	0
8/7/2006	106	86	70	72	68	63	80	56	31	30.07	29.96	22	4	23	0
8/8/2006	108	90	74	72	67	0	80	50	28	30.11	29.96	16	5	17	0
8/9/2006	108	93	77	72	67	61	73	45	25	30.06	29.86	18	5	19	0
8/10/2006	108	88	0	71	64	0	65	47	24	29.97	29.78	19	6	20	0
8/11/2006	109	88	0	74	64	0	68	47	28	29.86	29.73	17	6	18	0
8/12/2006	106	93	0	74	67	0	62	45	30	29.88	29.76	17	6	17	0
8/13/2006	107	92	0	102	67	0	98	46	31	29.94	29.8	20	8	78	0
8/14/2006	109	87	0	74	65	0	70	48	28	29.99	29.85	14	4	15	0
8/15/2006	109	85	0	70	60	-28	68	46	22	29.99	29.85	17	3	17	2.56
8/16/2006	109	91	0	71	62	0	59	41	23	29.99	29.86	14	5	15	0
8/17/2006	109	89	0	67	63	0	65	45	23	29.99	29.85	39	5	41	0
8/18/2006	108	94	79	69	65	61	56	39	25	29.96	29.84	69	7	72	0
8/19/2006	109	92	75	71	66	62	65	44	28	29.99	29.85	17	3	17	0
8/20/2006	109	89	73	73	66	62	72	49	27	30	29.86	14	2	15	0
8/21/2006	110	91	74	72	65	59	69	45	25	30.03	29.91	17	2	17	0
8/22/2006	109	90	72	72	65	59	67	47	27	30.09	29.95	20	3	21	0
8/23/2006	109	91	74	72	67	64	73	49	28	30.06	29.83	17	3	18	0
8/24/2006	110	91	80	72	67	63	64	47	28	29.89	29.7	18	5	19	0
8/25/2006	109	92	81	72	67	64	63	46	28	29.83	29.71	18	6	18	0
8/26/2006	110	92	81	73	68	64	68	47	29	29.87	29.73	22	5	23	0
8/27/2006	99	85	74	75	71	67	86	63	45	29.94	29.81	16	4	16	4.02
8/28/2006	82	76	72	74	71	69	89	84	72	29.99	29.87	7	0	8	1.22
8/29/2006	90	79	70	75	67	59	91	71	39	30.05	29.94	0	0	0	0.2
8/30/2006	96	78	63	67	62	58	87	63	35	30.04	29.88	0	0	0	0
8/31/2006	104	83	64	68	63	59	86	57	26	29.99	29.86	0	0	0	0
9/1/2006	103	81	67	69	64	61	83	61	29	29.96	29.87	0	0	0	0
9/2/2006	90	79	74	72	68	64	81	69	54	30.05	29.92	0	0	0	0
9/3/2006	86	77	72	69	66	64	82	71	57	30.08	29.99	0	0	0	0
9/4/2006	73	71	68	69	67	65	90	87	81	30.12	30.03	0	0	0	0.43
9/5/2006	84	74	67	70	64	54	91	74	45	30.17	30.05	0	0	0	0.04
9/6/2006	86	71	56	60	55	51	87	60	33	30.14	29.99	0	0	0	0
9/7/2006	94	73	55	64	56	50	86	60	32	30.05	29.9	0	0	0	0
9/8/2006	93	75	59	65	59	54	85	61	36	30	29.9	0	0	0	0
9/9/2006	94	78	69	67	63	59	81	62	38	29.98	29.85	0	0	0	0
9/10/2006	99	80	65	74	65	60	86	64	38	29.94	29.81	0	0	0	0
9/11/2006	99	81	68	72	66	62	85	63	38	30	29.88	0	0	0	0
9/12/2006	88	78	70	70	65	57	85	65	46	30.06	29.95	0	0	0	0
9/13/2006	87	72	60	59	54	48	83	56	28	30.06	29.89	0	0	0	0
9/14/2006	99	74	51	63	54	45	83	55	26	29.96	29.82	0	0	0	0
9/15/2006	98	84	69	72	66	52	81	57	40	29.94	29.79	0	0	0	0
9/16/2006	99	87	79	74	71	68	77	60	43	29.89	29.73	0	0	0	0

Date	Temperature	Temperature	Temperature	DewpointHig	DewpointAvg	DewpointLow	HumidityHigh	HumidityAvg	HumidityLow	PressureMaxI	PressureMinI	WindSpeedM	WindSpeedA	GustSpeedM	Precipitation
	HighF	AvgF	LowF	hF	F	F				n	n	axMPH	vaMPH	axMPH	SumIn
9/17/2006	87	83	81	71	70	70	69	65	59	29.8	29.78	0	0	0	0
9/18/2006	82	71	57	51	49	48	73	49	31	30.03	29.91	12	2	12	0
9/19/2006	90	76	0	60	51	0	85	47	27	30.14	30.01	8	0	8	0
9/20/2006	95	86	73	55	50	47	40	30	24	29.94	29.82	23	7	24	0
9/21/2006	97	81	68	69	60	47	79	52	33	29.82	29.49	20	4	21	0.02
9/22/2006	104	89	77	74	70	63	79	56	34	29.63	29.54	72	7	27	0
9/23/2006	85	84	83	72	72	72	71	68	64	29.65	29.63	18	10	19	0
9/24/2006	69	63	59	48	46	44	60	53	46	30.17	30.12	0	0	0	0
9/25/2006	86	65	46	53	45	39	81	53	26	30.25	30.09	11	1	11	0
9/26/2006	55	54	53	42	41	40	63	63	61	30.13	30.12	0	0	0	0
9/28/2006	67	59	57	42	42	41	55	52	40	30.08	30.06	0	0	0	0
9/29/2006	97	71	47	60	49	39	75	50	28	30.07	29.84	26	2	27	0
9/30/2006	105	84	66	71	63	57	79	54	26	30	29.85	18	3	18	0
10/1/2006	100	85	70	70	63	57	76	51	28	30.06	29.93	23	6	24	0
10/2/2006	102	85	69	70	63	58	80	52	28	30.1	29.97	19	5	20	0
10/3/2006	100	83	67	68	63	56	82	53	30	30.12	30	25	4	26	0
10/4/2006	102	82	67	68	62	54	80	54	30	30.14	30.05	13	1	14	0
10/5/2006	100	78	60	67	59	53	79	55	31	30.2	30.06	14	1	15	0
10/6/2006	98	77	59	69	60	52	79	58	36	30.21	30.07	13	1	13	0
10/7/2006	94	73	57	61	52	42	74	51	31	30.17	30.03	13	1	13	0
10/8/2006	95	69	49	58	46	39	73	47	26	30.12	29.96	12	1	13	0
10/9/2006	97	71	48	59	48	38	71	47	26	30.07	29.95	13	1	13	0
10/10/2006	75	66	59	65	58	50	89	76	53	29.99	29.85	10	0	11	1.91
10/11/2006	88	68	51	65	57	47	88	70	44	29.91	29.75	0	0	0	0
10/12/2006	71	63	55	58	50	43	87	64	44	29.99	29.77	0	0	0	0
10/13/2006	83	62	43	53	46	37	84	61	34	30.06	29.91	0	0	0	0
10/14/2006	74	65	58	60	55	47	84	72	59	30.06	29.9	0	0	0	0.27
10/15/2006	73	69	65	68	64	57	91	84	74	29.9	29.56	0	0	0	0.16
10/16/2006	87	71	61	68	62	56	91	77	44	29.57	29.43	0	0	0	0.65
10/17/2006	93	70	54	61	55	50	88	64	31	29.7	29.56	0	0	0	0
10/18/2006	92	65	56	68	55	46	87	71	44	29.92	29.69	0	0	0	0
10/19/2006	66	55	45	47	40	35	76	57	40	30.07	29.9	4	0	4	0
10/20/2006	82	58	38	52	43	33	86	61	34	30.03	29.75	0	0	0	0
10/21/2006	80	62	47	55	47	38	81	60	40	30.15	29.76	0	0	0	0
10/22/2006	61	45	0	38	34	0	75	65	38	30.31	30.14	0	0	0	0
10/23/2006	81	53	33	44	36	28	83	57	24	30.31	30.12	0	0	0	0
10/24/2006	70	58	46	57	49	35	86	70	59	30.14	29.98	12	2	12	0.33
10/25/2006	77	67	0	69	62	0	88	84	75	29.98	29.77	26	2	27	0.04
10/26/2006	87	72	60	69	61	40	91	71	40	29.82	29.7	7	0	8	0
10/27/2006	68	57	0	45	37	0	66	47	34	30.15	29.8	20	3	21	0
10/28/2006	84	57	0	51	40	0	80	57	27	30.23	30.06	0	0	0	0
10/29/2006	89	64	43	53	43	37	81	52	23	30.06	29.86	20	2	20	0
10/30/2006	83	69	59	58	52	42	74	57	41	29.88	29.74	20	3	20	0
10/31/2006	70	58	0	56	42	0	73	57	43	30.07	29.8	15	3	16	0
11/1/2006	55	50	0	37	35	0	69	57	45	30.27	30.03	16	4	17	0
11/2/2006	64	48	34	40	32	25	71	55	34	30.42	30.26	11	2	11	0
11/3/2006	72	51	33	39	33	25	78	53	27	30.41	30.2	16	3	16	0
11/4/2006	67	57	40	53	44	30	73	62	53	30.22	30.06	17	4	18	0
11/5/2006	73	66	62	64	59	53	87	79	70	30.1	29.94	17	4	18	0.02
11/6/2006	68	60	50	63	55	46	90	83	67	30.04	29.93	13	2	13	0.78
11/7/2006	84	60	43	60	48	40	89	68	30	30.01	29.83	7	0	7	0
11/8/2006	92	70	50	61	54	43	79	59	32	29.83	29.61	13	1	14	0
11/9/2006	94	75	60	68	62	54	88	65	35	29.68	29.57	21	4	22	0
11/10/2006	71	66	52	64	52	37	87	62	45	30.2	29.66	26	4	27	0
11/11/2006	63	48	34	40	35	27	78	62	42	30.37	30.18	15	3	15	0
11/12/2006	70	51	31	47	39	26	86	66	42	30.19	29.92	21	4	22	0
11/13/2006	68	54	44	47	42	38	84	67	44	30.09	29.85	12	2	13	0
11/14/2006	87	66	44	53	47	38	85	55	29	29.85	29.38	15	1	16	0
11/15/2006	75	54	0	42	31	0	59	43	30	30.01	29.44	35	7	36	0
11/16/2006	64	47	34	29	25	22	68	45	24	30.09	29.93	73	3	76	0
11/17/2006	81	53	32	41	32	24	74	49	22	30.09	29.89	12	1	13	0
11/18/2006	78	50	32	44	34	25	77	58	30	30.22	30.08	69	1	72	0
11/19/2006	64	45	0	38	29	0	79	57	28	30.43	30.22	12	1	13	0
11/20/2006	70	44	29	39	28	22	77	57	30	30.51	30.38	11	1	11	0
11/21/2006	77	50	28	43	31	21	80	54	28	30.42	30.17	17	3	18	0
11/22/2006	83	57	33	48	38	25	76	53	29	30.19	30.04	15	2	16	0
11/23/2006	84	61	39	55	45	33	82	59	35	30.12	29.99	17	3	18	0

Date	Temperature	Temperature	Temperature	DewpointHig	DewpointAvg	DewpointLow	HumidityHigh	HumidityAvg	HumidityLow	PressureMaxI	PressureMinI	WindSpeedM	WindSpeedA	GustSpeedM	Precipitation
	HighF	AvgF	LowF	hF	F	F				n	n	axMPH	vaMPH	axMPH	SumIn
11/24/2006	85	63	44	57	50	39	85	64	35	30.08	29.96	15	3	15	0
11/25/2006	80	62	49	59	50	43	88	68	42	30.09	29.96	22	4	23	0
11/26/2006	79	64	50	60	53	44	87	69	51	30.12	30	20	4	21	0
11/27/2006	72	66	62	65	60	55	85	81	76	30.07	29.91	26	6	27	0.02
11/28/2006	85	72	65	65	61	59	84	71	48	29.93	29.78	20	7	20	0
11/29/2006	85	66	33	66	57	29	87	74	50	29.96	29.68	28	11	29	0.14
11/30/2006	33	30	27	29	25	20	87	82	74	30.27	29.91	22	6	23	0.12
12/1/2006	62	37	20	38	26	16	83	67	40	30.3	30.15	11	1	11	0.04
12/2/2006	64	42	28	38	29	22	82	63	36	30.43	30.2	10	1	11	0
12/3/2006	46	35	24	28	22	15	79	60	36	30.69	30.43	70	4	73	0
12/4/2006	60	35	17	30	20	10	77	59	30	30.69	30.4	12	1	12	0
12/5/2006	67	43	23	36	27	16	78	56	31	30.41	30.08	19	3	20	0
12/6/2006	67	51	36	47	38	30	80	62	42	30.3	30.05	12	2	13	0
12/7/2006	52	41	30	34	24	10	78	54	36	30.69	30.29	77	6	26	0
12/8/2006	55	34	21	24	15	9	64	47	27	30.69	30.47	10	1	11	0
12/9/2006	62	41	23	30	22	14	75	50	28	30.47	30.23	17	4	18	0
12/10/2006	57	50	46	46	38	25	81	63	43	30.24	30.06	26	7	27	0
12/12/2006	68	46	34	40	33	26	80	62	35	30.19	30.07	9	1	9	0
12/13/2006	81	49	27	45	31	21	79	56	21	30.18	30.01	69	1	72	0
12/14/2006	82	55	35	53	40	27	79	59	31	30.03	29.88	12	1	12	0
12/15/2006	83	60	39	55	47	34	86	67	32	29.94	29.79	14	2	15	0
12/16/2006	84	66	54	61	48	38	88	67	40	29.92	29.79	23	4	24	0
12/17/2006	85	67	53	61	56	46	87	68	44	30.05	29.91	19	4	19	0
12/18/2006	83	62	50	63	53	45	89	74	45	30.25	30.04	17	3	17	0
12/19/2006	62	51	48	60	47	44	92	88	83	30.25	29.94	26	2	27	0.1
12/20/2006	64	52	34	61	46	29	92	81	58	29.97	29.84	22	2	23	0.11
12/21/2006	62	44	32	40	32	27	88	68	38	30.05	29.94	13	1	14	0
12/22/2006	63	41	27	38	29	22	83	66	38	30.11	29.99	10	1	10	0
12/23/2006	58	42	27	39	31	22	83	66	45	30.26	30.09	13	2	14	0
12/24/2006	47	44	42	41	37	34	88	77	67	30.19	29.94	9	1	9	0.14
12/25/2006	50	42	31	38	27	16	87	58	29	30.17	29.94	71	6	74	0
12/26/2006	66	41	23	34	24	16	77	55	28	30.24	30.1	9	1	10	0
12/27/2006	70	49	30	43	33	23	78	57	31	30.1	29.83	23	6	24	0
12/28/2006	66	58	48	55	50	43	84	76	67	29.9	29.76	24	10	25	0
12/29/2006	66	60	52	63	56	48	90	86	77	29.96	29.73	21	4	22	0.35
12/30/2006	63	50	39	48	42	33	90	75	43	30.04	29.83	10	1	11	0.14
12/31/2006	54	45	32	38	32	24	78	61	45	30.23	30	14	2	15	0.14
1/1/2007	53	37	26	30	25	20	79	65	38	30.35	30.23	14	2	14	0
1/2/2007	61	38	22	37	26	16	81	65	38	30.39	30.23	11	1	12	0
1/3/2007	54	44	32	40	35	26	85	74	54	30.27	30.01	11	2	11	0.85
1/4/2007	68	51	44	53	45	40	89	80	55	30.06	29.67	12	2	13	0.75
1/5/2007	78	53	42	55	45	38	88	75	44	29.93	29.63	19	1	20	0
1/6/2007	50	46	42	41	38	36	82	76	67	30.17	29.93	15	3	16	0
1/7/2007	57	44	31	38	30	22	85	61	33	30.33	30.03	25	3	27	0
1/8/2007	71	43	24	36	27	18	80	59	26	30.36	30.15	4	0	4	0
1/9/2007	64	43	29	36	27	23	80	58	26	30.56	30.36	13	2	15	0
1/10/2007	69	49	28	46	34	22	82	60	32	30.38	30.02	33	6	34	0
1/11/2007	69	61	53	57	53	46	81	74	64	30.02	29.9	23	10	24	0
1/12/2007	68	58	35	63	52	31	87	81	67	30.17	29.94	21	6	22	0.14
1/13/2007	35	30	29	31	27	26	89	88	87	30.21	30.11	14	6	15	0.06
1/14/2007	32	31	30	29	28	26	90	88	86	30.21	30.04	14	5	15	0
1/15/2007	30	27	24	26	21	18	86	78	72	30.54	30.19	20	9	22	0.02
1/16/2007	31	28	26	22	19	18	76	69	61	30.65	30.5	14	6	14	0
1/17/2007	34	30	26	27	24	21	83	79	72	30.56	30.32	10	1	10	0
1/18/2007	39	35	30	34	31	26	89	85	83	30.43	30.26	9	1	10	0.17
1/19/2007	38	37	36	34	32	30	88	83	76	30.46	30.3	69	2	72	0.18
1/20/2007	38	36	32	35	33	29	89	88	88	30.3	29.91	11	1	11	0.51
1/21/2007	64	44	29	44	34	26	90	71	40	30.14	29.85	13	2	14	0
1/22/2007	46	38	32	31	28	25	80	68	52	30.29	30.12	20	5	21	0
1/23/2007	44	37	28	31	28	23	83	71	57	30.25	30.16	11	2	12	0
1/24/2007	50	40	31	36	31	26	81	71	58	30.33	30.16	12	2	12	0
1/25/2007	65	41	27	40	30	22	86	68	38	30.4	30.26	9	1	9	0
1/26/2007	71	47	25	45	33	20	82	60	35	30.27	29.97	69	4	72	0
1/27/2007	63	50	36	48	38	24	78	63	47	30.28	29.91	73	5	76	0
1/28/2007	49	35	26	25	21	18	72	58	39	30.43	30.26	69	3	72	0
1/29/2007	52	37	23	33	26	17	81	66	47	30.3	30.02	16	2	16	0
1/30/2007	50	41	34	34	27	20	82	59	36	30.3	30.12	23	4	78	0

Date	Temperature	Temperature	Temperature	DewpointHig	DewpointAvg	DewpointLow	HumidityHigh	HumidityAvg	HumidityLow	PressureMaxI	PressureMinI	WindSpeedM	WindSpeedA	GustSpeedM	Precipitation
	HighF	AvgF	LowF	hF	F	F				n	n	axMPH	vaMPH	axMPH	SumIn
1/31/2007	47	34	26	36	26	18	82	72	56	30.22	29.81	15	2	16	0.1
2/1/2007	40	37	34	36	34	29	88	87	82	29.91	29.73	10	2	11	0.51
2/2/2007	36	32	24	31	27	19	87	79	69	30.24	29.9	16	3	17	0.51
2/3/2007	63	38	18	40	27	13	86	68	42	30.28	30.12	21	3	22	0
2/4/2007	66	45	27	44	33	22	83	67	43	30.34	30.17	9	1	10	0
2/5/2007	76	48	27	52	36	22	84	67	39	30.4	30.27	9	1	14	0
2/6/2007	78	58	39	51	44	34	84	62	37	30.29	30.07	22	4	23	0
2/7/2007	84	61	40	56	47	19	85	63	36	30.08	29.91	15	2	15	0
2/8/2007	48	40	38	36	33	31	83	75	65	30.24	30.07	12	4	13	0
2/9/2007	41	38	36	32	31	30	81	75	68	30.3	30.17	21	5	22	0
2/10/2007	53	42	38	37	32	30	75	67	51	30.35	30.18	12	2	12	0
2/11/2007	51	46	41	42	38	33	84	74	69	30.22	29.97	14	6	15	0
2/12/2007	74	54	47	60	48	42	90	81	54	29.97	29.65	16	3	16	0.04
2/13/2007	56	42	0	43	31	0	73	65	52	30.18	29.7	23	10	24	0.04
2/14/2007	32	29	27	21	20	18	71	66	61	30.27	30.17	74	9	77	0
2/15/2007	36	28	24	19	17	13	74	62	47	30.43	30.27	73	7	76	0
2/16/2007	61	37	13	32	21	6	76	55	33	30.41	29.91	26	4	27	0
2/17/2007	59	45	32	32	26	19	71	49	28	30.44	29.98	69	6	72	0
2/18/2007	71	47	0	37	26	0	75	48	26	30.44	30.08	16	4	17	0
2/19/2007	79	61	44	49	40	25	62	46	32	30.08	29.74	23	8	24	0
2/20/2007	85	65	44	50	40	28	68	44	19	29.87	29.74	17	1	17	0
2/21/2007	85	58	38	42	33	27	66	43	17	30.04	29.85	12	1	12	0
2/22/2007	90	60	32	48	36	24	73	46	19	30.12	29.97	17	2	18	0
2/23/2007	69	62	51	60	53	41	82	73	57	30	29.57	26	8	27	0
2/24/2007	71	64	49	60	39	21	80	44	16	29.88	29.5	23	6	24	0
2/25/2007	73	50	33	31	25	21	63	41	18	30.03	29.73	69	2	72	0
2/26/2007	80	61	40	35	30	25	54	34	18	29.83	29.64	16	3	17	0
2/27/2007	91	62	32	59	42	22	71	50	24	29.84	29.67	26	7	27	0
2/28/2007	78	68	63	60	57	50	78	68	53	29.7	29.44	24	7	25	0
3/1/2007	66	56	34	58	32	22	82	43	23	29.83	29.44	23	4	24	0
3/2/2007	67	44	26	25	20	15	76	44	16	29.95	29.77	16	2	16	0
3/3/2007	56	38	26	21	18	13	66	46	25	30.36	29.92	20	4	21	0
3/4/2007	60	34	0	21	15	0	69	50	20	30.53	30.36	14	1	15	0
3/5/2007	82	49	21	32	22	13	71	42	14	30.42	30.26	13	1	13	0
3/6/2007	80	54	34	36	28	22	66	42	17	30.31	30.11	69	5	72	0
3/7/2007	86	61	41	52	42	28	78	53	26	30.15	30.03	21	2	22	0
3/8/2007	86	63	0	55	44	0	84	55	26	30.1	29.94	19	4	20	0
3/9/2007	89	70	52	59	52	40	77	54	35	30.04	29.91	14	2	15	0
3/10/2007	75	52	39	53	41	33	80	67	38	30.09	29.99	10	1	11	0
3/11/2007	80	67	53	58	54	46	84	63	46	30.14	29.96	19	5	21	0.43
3/12/2007	79	64	56	61	56	51	89	76	52	30.12	29.97	10	1	10	0.43
3/13/2007	79	63	54	65	56	50	90	80	57	30.1	29.93	17	2	18	0.29
3/14/2007	75	61	49	62	54	46	89	79	61	29.96	29.8	9	1	9	0.29
3/15/2007	82	66	56	63	56	52	91	73	42	30.07	29.85	17	2	20	0.29
3/16/2007	67	58	44	52	41	34	78	57	33	30.34	30.04	20	6	20	0.29
3/17/2007	78	56	35	53	42	30	84	61	38	30.26	29.99	21	4	22	0.29
3/18/2007	76	66	58	60	56	50	84	72	56	30.04	29.9	24	7	25	0.29
3/19/2007	74	68	64	63	60	58	80	74	67	30.06	29.89	27	10	28	0.29
3/20/2007	71	67	63	63	60	57	87	80	72	30.16	30.03	20	8	20	0.29
3/21/2007	84	71	64	67	62	58	86	74	54	30.07	29.97	24	10	25	0.29
3/22/2007	69	66	64	64	61	58	87	83	73	30.11	29.98	21	5	22	0.29
3/23/2007	73	68	64	66	62	59	85	81	76	30.06	29.94	20	7	21	0.29
3/24/2007	84	72	64	63	59	54	83	67	46	30.11	29.92	24	10	25	0.29
3/25/2007	75	68	62	63	60	54	86	78	64	30.15	30.02	16	5	17	0.29
3/26/2007	68	63	61	64	60	57	91	88	83	30.04	29.85	16	4	16	1.23
3/27/2007	86	70	58	66	60	54	90	73	46	29.95	29.81	20	4	21	0.29
3/28/2007	83	71	65	66	62	58	83	76	58	29.92	29.82	23	8	24	0.29
3/29/2007	72	68	63	67	63	60	91	84	77	30.01	29.81	25	7	27	1.85
3/30/2007	73	66	64	68	63	61	92	90	81	30.02	29.75	27	6	28	0.53
3/31/2007	78	62	0	54	48	0	89	65	38	29.95	29.84	69	2	72	0.53
4/1/2007	90	67	45	61	51	41	88	62	33	29.93	29.84	16	2	17	0.53
4/2/2007	86	72	58	71	62	51	86	73	59	29.97	29.84	20	4	20	0
4/3/2007	94	79	67	72	67	61	83	69	45	29.93	29.84	22	6	23	0
4/5/2007	74	59	45	64	40	34	79	50	33	30.28	29.94	14	2	14	0
4/6/2007	58	51	42	43	36	27	60	55	50	30.32	30.14	21	8	22	0
4/7/2007	43	35	32	30	27	21	84	73	51	30.4	30.25	21	6	22	0.04
4/8/2007	53	43	35	36	33	30	86	70	48	30.27	30.09	12	2	12	0

Date	Temperature	Temperature	Temperature	DewpointHig	DewpointAvg	DewpointLow	HumidityHigh	HumidityAvg	HumidityLow	PressureMaxI	PressureMinI	WindSpeedM	WindSpeedA	GustSpeedM	Precipitation
	HighF	AvgF	LowF	hF	F	F				n	n	axMPH	vaMPH	axMPH	SumIn
4/9/2007	58	50	43	46	41	35	80	72	61	30.11	29.83	18	4	19	0
4/10/2007	86	67	52	62	54	45	88	67	39	29.86	29.4	19	4	20	0.02
4/11/2007	79	64	48	56	43	36	77	51	23	29.85	29.47	17	4	18	0
4/12/2007	82	61	39	51	43	33	83	55	32	29.97	29.78	26	7	27	0
4/13/2007	83	65	55	70	55	44	86	71	45	29.83	29.48	31	7	32	0.16
4/14/2007	55	48	38	50	39	32	86	70	53	30.12	29.78	27	8	28	0.02
4/15/2007	77	55	35	47	38	30	86	58	29	30.18	30.05	13	1	13	0
4/16/2007	74	58	37	51	43	32	83	62	40	30.14	29.94	23	6	24	0
4/17/2007	66	58	52	60	52	48	88	81	66	29.97	29.71	16	4	20	0.18
4/18/2007	71	60	51	55	51	45	89	73	52	29.91	29.78	15	5	18	0
4/19/2007	86	64	43	64	53	39	87	70	48	29.89	29.81	20	4	21	0
4/20/2007	84	71	61	62	58	55	85	65	46	30.02	29.88	23	7	26	0
4/21/2007	81	68	53	63	56	46	85	66	53	30.01	29.85	24	9	25	0
4/22/2007	82	71	64	66	61	55	81	72	59	29.97	29.87	23	8	24	0
4/23/2007	80	73	66	68	64	60	84	76	64	30.02	29.88	22	8	23	0
4/24/2007	72	71	70	66	65	63	83	81	79	29.95	29.82	22	10	23	0
4/25/2007	53	53	53	46	46	46	77	76	76	29.92	29.91	0	0	0	0
4/26/2007	78	60	46	53	46	41	82	63	40	30.01	29.89	17	2	18	0
4/27/2007	87	68	50	61	54	45	85	64	38	30.07	29.93	21	4	22	0
4/28/2007	88	72	56	66	60	51	84	66	47	30.19	30.06	10	1	11	0
4/29/2007	89	72	56	68	60	50	86	68	48	30.18	30	15	3	16	0
4/30/2007	79	70	0	65	62	0	87	77	60	30.06	29.85	26	3	27	0.79
5/1/2007	77	69	63	68	63	59	88	82	73	29.89	29.77	10	3	15	2.43
5/2/2007	80	68	0	70	63	0	90	85	70	29.84	29.68	9	1	10	1.47
5/3/2007	85	72	57	69	63	54	90	74	50	29.81	29.68	14	3	15	0.1
5/4/2007	87	78	70	74	70	66	87	77	63	29.79	29.67	19	7	20	0
5/5/2007	84	76	73	75	70	30	86	80	20	29.73	29.62	25	10	27	0
5/6/2007	82	78	75	72	70	68	84	78	67	29.88	29.69	78	9	78	0
5/7/2007	89	79	0	72	68	0	88	71	53	30.04	29.84	69	6	72	0.53
5/8/2007	86	74	0	70	65	0	87	73	54	30.07	29.91	14	4	15	0
5/9/2007	87	74	0	72	63	0	87	69	51	30.04	29.86	14	2	15	0.26
5/10/2007	86	71	0	68	62	0	87	73	50	29.94	29.84	69	1	72	0.04
5/11/2007	82	70	0	67	58	0	89	70	46	30.04	29.92	69	2	72	0
5/12/2007	89	72	0	69	60	0	87	69	45	30.08	29.97	12	1	13	0
5/13/2007	86	70	0	71	63	0	87	78	55	30.11	30	7	1	7	0
5/14/2007	94	74	61	73	66	57	90	78	46	30.06	29.94	14	1	15	0.04
5/15/2007	94	74	62	69	64	44	90	71	34	30.13	29.97	24	3	25	0
5/16/2007	76	67	0	59	53	0	80	63	22	30.21	30.08	12	4	12	0
5/17/2007	84	69	0	60	54	0	85	62	39	30.2	30.11	9	1	9	0
5/18/2007	85	72	0	69	57	14	86	62	39	30.19	30.1	26	2	27	0
5/19/2007	82	65	0	63	53	0	81	66	48	30.17	30.09	9	0	10	0
5/20/2007	85	79	67	65	60	58	74	54	48	30.08	29.92	17	5	18	0
5/21/2007	82	66	0	66	56	0	80	69	33	29.94	29.86	19	3	20	0
5/22/2007	83	61	0	67	54	0	87	75	58	29.89	29.79	70	12	73	0
5/23/2007	78	70	0	68	62	0	80	75	69	29.94	29.88	15	8	16	0
5/24/2007	81	70	0	72	63	0	80	78	73	30.07	29.94	15	7	16	0
5/25/2007	75	66	0	68	62	0	90	87	78	30.14	30.03	8	0	8	1.49
5/26/2007	84	74	67	71	66	0	91	80	48	30.06	29.91	16	4	17	2.98
5/27/2007	82	74	68	72	67	65	90	81	63	29.99	29.89	16	3	16	0.91
5/28/2007	83	73	68	69	66	63	89	78	60	30	29.89	16	5	17	0
5/29/2007	74	69	64	68	64	60	88	84	76	29.97	29.84	11	2	11	1.05
5/30/2007	84	73	65	71	66	61	91	80	62	29.96	29.83	16	4	17	0.02
5/31/2007	94	79	67	78	69	63	89	75	56	29.99	29.84	15	2	16	0.16
6/1/2007	90	80	72	72	69	63	84	69	52	29.93	29.73	71	6	74	0
6/2/2007	92	79	65	74	69	60	89	71	52	29.93	29.8	9	1	10	0.1
6/3/2007	74	70	66	68	66	62	90	88	84	29.91	29.78	12	0	12	0.04
6/7/2007	95	88	79	75	73	70	75	62	52	29.76	29.64	24	7	25	0
6/8/2007	86	78	71	76	69	63	82	74	63	30.03	29.73	16	3	16	0
6/9/2007	98	83	70	78	71	66	87	69	48	30.05	29.89	15	2	16	0
6/10/2007	96	84	70	77	71	66	89	68	49	29.96	29.82	0	0	0	0
6/11/2007	98	85	73	71	69	66	85	61	38	29.93	29.84	0	0	0	0
6/12/2007	98	83	68	72	68	63	87	63	39	29.98	29.85	0	0	0	0
6/13/2007	100	86	74	75	69	66	81	61	37	29.91	29.76	0	0	0	0
6/14/2007	90	75	67	72	67	63	86	75	54	29.85	29.74	21	1	22	0.1
6/15/2007	86	74	66	73	67	63	90	78	55	29.91	29.78	10	1	11	0.02
6/16/2007	81	74	69	71	68	63	90	81	67	29.96	29.83	14	1	15	0.06
6/17/2007	79	74	70	73	69	66	90	86	80	29.96	29.79	17	4	18	0.29

Date	Temperature	Temperature	Temperature	DewpointHig	DewpointAvg	DewpointLow	HumidityHigh	HumidityAvg	HumidityLow	PressureMaxI	PressureMinI	WindSpeedM	WindSpeedA	GustSpeedM	Precipitation
	HighF	AvgF	LowF	hF	F	F				n	n	axMPH	vaMPH	axMPH	SumIn
6/18/2007	93	83	74	76	73	70	88	72	57	29.83	29.71	29	9	30	0
6/19/2007	98	86	77	79	74	70	83	70	55	30	29.8	18	5	19	0
6/20/2007	90	80	68	74	70	63	88	72	55	30.14	29.96	16	2	16	0.04
6/21/2007	89	78	73	76	71	67	86	79	61	30.07	29.97	17	2	18	0.02
6/22/2007	92	80	70	76	70	66	89	74	52	30.05	29.89	15	3	16	0
6/23/2007	93	81	71	73	69	66	86	67	50	29.94	29.8	19	4	19	0
6/24/2007	92	80	69	74	69	64	85	70	54	29.95	29.84	22	5	23	0
6/25/2007	90	77	73	76	71	67	87	80	64	30	29.91	15	4	16	0.02
6/26/2007	85	72	0	78	68	0	92	87	76	30.04	29.93	15	4	20	0.41
6/27/2007	84	74	68	75	70	0	93	87	69	29.99	29.86	39	2	41	0.02
6/28/2007	86	77	71	76	71	68	91	84	67	29.92	29.83	24	4	25	0.39
6/29/2007	90	77	72	76	70	68	89	81	60	29.95	29.88	16	3	17	0.02
6/30/2007	88	76	71	77	71	68	92	86	67	29.98	29.89	11	0	11	0.02
7/1/2007	97	78	70	79	71	66	92	81	53	29.98	29.89	21	0	22	0
7/2/2007	92	77	70	78	71	66	92	83	61	30.02	29.94	13	1	13	0
7/3/2007	83	76	71	77	71	68	91	85	77	30.01	29.93	11	1	15	0
7/4/2007	85	77	71	76	71	68	90	82	69	30.01	29.93	9	0	9	0
7/5/2007	79	74	71	73	70	68	91	87	78	30.01	29.92	0	0	0	0
7/6/2007	85	77	72	74	70	68	91	81	59	30.05	29.96	0	0	0	0
7/7/2007	96	82	69	77	71	66	90	71	50	30.01	29.87	0	0	0	0
7/8/2007	92	77	70	80	70	65	89	81	62	29.91	29.8	0	0	0	0.02
7/9/2007	93	82	69	79	74	65	91	78	62	29.89	29.76	0	0	0	0
7/10/2007	96	85	77	79	75	72	85	72	56	29.97	29.83	0	0	0	0
7/11/2007	98	85	74	79	73	69	86	69	46	30.06	29.95	0	0	0	0
7/12/2007	98	85	73	77	72	68	87	68	48	30.06	29.91	0	0	0	0
7/13/2007	86	80	75	75	72	69	85	77	62	30.01	29.92	0	0	0	0
7/14/2007	88	79	71	72	69	66	89	74	52	29.99	29.86	0	0	0	0
7/15/2007	94	80	66	74	67	62	88	69	41	29.96	29.85	0	0	0	0
7/16/2007	98	78	69	74	68	64	88	75	44	29.96	29.91	0	0	0	0
7/21/2007	98	83	72	77	72	68	85	71	43	30.06	29.93	0	0	0	0.02
7/22/2007	96	81	68	79	71	65	90	73	48	30.09	29.97	0	0	0	0
7/23/2007	95	80	71	79	72	67	89	75	55	30.04	29.91	68	1	71	0.55
7/24/2007	88	73	68	72	62	60	76	69	58	29.95	29.92	0	0	0	0
7/25/2007	94	73	65	75	65	60	87	77	50	30	29.91	8	0	9	0
7/26/2007	76	71	69	66	65	64	86	82	76	29.99	29.97	1	0	1	0
7/29/2007	92	91	89	76	75	74	62	58	29.86	29.79	6	1	6	0	
7/30/2007	93	86	79	78	75	73	85	70	58	29.92	29.84	13	2	13	0.51
7/31/2007	94	80	74	78	73	62	90	80	44	29.95	29.84	8	0	9	0.08
8/1/2007	100	83	75	78	74	71	89	74	45	29.92	29.82	16	1	16	0.23
8/2/2007	86	77	71	74	71	67	89	82	68	29.99	29.88	7	1	8	1.77
8/3/2007	98	83	71	79	73	67	91	73	47	30.04	29.94	10	2	11	0
8/4/2007	98	84	70	78	73	67	89	71	49	30.04	29.91	14	3	14	0
8/5/2007	99	86	73	77	73	68	87	67	46	29.98	29.85	15	3	16	0
8/6/2007	98	83	0	75	68	0	83	61	46	29.96	29.84	17	5	18	0
8/7/2007	100	87	76	77	72	68	82	64	46	29.95	29.84	16	4	16	0
8/8/2007	100	88	76	77	72	68	82	62	44	29.93	29.84	22	4	23	0
8/9/2007	103	86	73	79	70	65	85	62	35	30	29.89	13	2	14	0
8/10/2007	103	85	70	76	70	64	87	63	39	30.02	29.89	14	1	15	0
8/11/2007	106	88	73	77	73	68	85	64	38	30	29.92	12	1	12	0
8/12/2007	106	87	72	78	71	67	87	63	33	30.09	29.98	10	1	10	0
8/13/2007	102	87	72	77	70	66	84	61	38	30.05	29.91	9	1	10	0
8/14/2007	106	86	69	76	70	64	84	61	34	30	29.86	10	1	10	0
8/15/2007	106	87	71	77	71	65	85	62	36	29.92	29.83	12	1	13	0
8/16/2007	98	84	72	77	72	67	85	69	48	29.97	29.86	12	1	18	0.06
8/17/2007	96	83	77	78	74	72	86	75	54	29.99	29.88	19	2	19	0.27
8/18/2007	97	85	77	78	74	72	89	73	51	29.99	29.84	22	5	23	0.02
8/19/2007	99	86	76	76	72	70	82	66	47	29.92	29.81	20	5	21	0
8/20/2007	100	87	76	76	72	69	82	63	42	29.92	29.83	26	5	27	0
8/21/2007	98	85	74	74	70	67	83	62	41	30.01	29.89	19	4	20	0
8/22/2007	99	85	75	77	72	68	84	66	43	30.06	29.91	14	3	15	0
8/23/2007	101	88	77	76	72	69	84	62	41	29.98	29.85	21	5	22	0
8/24/2007	101	88	77	76	72	67	80	61	42	29.95	29.81	16	3	16	0
8/25/2007	102	86	74	76	71	67	82	61	40	29.98	29.84	11	1	11	0
8/26/2007	102	85	70	76	70	64	84	62	39	30	29.87	13	2	14	0
8/27/2007	104	86	71	76	70	65	83	60	38	30	29.88	10	1	10	0
8/28/2007	102	85	70	74	68	63	81	60	39	30	29.9	17	1	17	0
8/29/2007	102	86	72	75	70	66	83	61	39	30.07	29.96	15	1	16	0



Date	Temperature	Temperature	Temperature	DewpointHig	DewpointAvg	DewpointLow	HumidityHigh	HumidityAvg	HumidityLow	PressureMaxI	PressureMinI	WindSpeedM	WindSpeedA	GustSpeedM	Precipitation
	HighF	AvgF	LowF	hF	F	F				n	n	axMPH	vaMPH	axMPH	SumIn
8/30/2007	97	82	71	74	69	65	86	68	43	30.11	29.94	11	1	11	0
8/31/2007	95	81	70	74	69	65	87	69	45	30.06	29.92	14	1	15	0
9/1/2007	98	78	68	74	68	63	86	73	42	30.04	29.93	10	0	10	0.35
9/2/2007	89	74	62	73	66	57	89	79	56	30.07	30	9	0	15	0.42
9/3/2007	89	78	70	76	70	67	91	80	59	30.11	30	10	0	10	0
9/4/2007	87	78	71	71	70	67	89	77	56	30.03	29.91	8	0	9	1.17
9/5/2007	90	79	70	77	72	66	91	80	65	29.94	29.78	15	1	15	1.91
9/6/2007	96	84	74	75	72	70	87	70	48	29.93	29.83	20	4	21	0
9/7/2007	100	85	75	76	72	68	83	66	45	29.98	29.85	17	3	18	0
9/8/2007	100	84	71	78	72	67	88	69	44	29.96	29.85	26	1	27	0
9/9/2007	100	83	74	78	72	69	87	72	46	29.98	29.87	14	1	15	0
9/10/2007	86	76	73	76	71	69	90	85	71	30.03	29.94	10	0	11	0
9/11/2007	80	71	65	72	64	60	92	78	60	30.13	30	12	2	13	0
9/12/2007	88	72	58	69	62	54	89	73	51	30.07	29.92	8	0	9	0
9/13/2007	93	75	62	72	64	57	88	71	45	29.98	29.85	7	0	7	0
9/14/2007	94	78	63	74	65	59	88	68	42	30.1	29.93	9	0	9	0
9/15/2007	94	79	67	74	68	62	86	70	50	30.2	30.07	9	0	10	0
9/16/2007	98	81	68	74	67	63	86	66	41	30.13	29.99	16	2	17	0
9/17/2007	97	80	65	70	65	60	85	63	38	30.07	29.92	23	3	24	0
9/18/2007	95	81	70	75	68	61	82	68	50	30.04	29.91	22	3	23	0
9/19/2007	96	81	70	75	69	64	88	71	49	30.07	29.96	14	2	15	0.02
9/20/2007	98	82	68	74	68	64	89	67	41	30.06	29.9	13	1	13	0
9/21/2007	89	76	71	67	64	62	78	66	48	29.95	29.87	0	0	0	0
9/22/2007	98	79	64	71	63	56	84	61	35	29.99	29.9	9	0	10	0
9/23/2007	96	76	61	70	62	56	84	64	40	29.97	29.85	10	1	10	0
9/24/2007	98	78	61	70	63	57	87	63	39	29.99	29.88	15	2	16	0
9/25/2007	101	81	66	71	64	58	83	60	32	30.01	29.92	13	2	13	0
9/26/2007	97	81	68	74	67	61	83	65	43	30	29.88	9	1	10	0
9/27/2007	100	83	70	74	67	64	85	63	37	30.02	29.9	9	1	10	0
9/28/2007	97	80	64	71	65	59	85	63	41	30.13	29.99	14	2	15	0
9/29/2007	97	79	64	68	61	56	76	57	34	30.1	29.98	20	3	21	0
9/30/2007	99	83	72	73	68	59	81	62	41	30.11	30	25	4	26	0
10/1/2007	99	82	70	78	70	65	85	70	48	30.17	30.01	9	1	10	0.11
10/2/2007	99	83	70	72	68	62	86	63	39	30.04	29.85	22	3	23	0
10/3/2007	100	83	73	74	67	61	76	59	42	29.94	29.8	13	2	14	0
10/4/2007	101	80	61	67	61	54	82	55	30	29.9	29.79	16	2	17	0
10/5/2007	101	80	62	72	64	56	81	62	40	29.95	29.84	16	2	17	0
10/6/2007	94	81	72	75	70	65	84	71	53	29.91	29.8	12	2	12	0
10/7/2007	94	81	71	74	70	66	86	70	49	29.95	29.83	13	1	14	0
10/8/2007	93	79	68	76	69	64	88	73	51	30.06	29.89	9	0	9	0.12
10/9/2007	87	74	59	69	60	50	88	64	31	30.18	30.06	13	2	13	0.08
10/10/2007	90	68	52	63	52	46	84	61	31	30.11	29.93	8	0	8	0
10/11/2007	95	71	54	64	55	48	83	60	32	30	29.86	12	1	13	0
10/12/2007	96	72	53	66	56	47	83	59	34	29.98	29.82	16	2	16	0.06
10/13/2007	94	75	59	65	57	50	83	57	35	29.88	29.73	24	5	25	0
10/14/2007	86	75	66	68	63	55	83	66	51	29.83	29.71	24	6	25	0.47
10/15/2007	75	66	56	68	61	52	90	84	73	29.93	29.73	11	1	11	1.02
10/16/2007	70	62	53	66	59	49	91	88	86	29.93	29.75	0	0	0	0.02
10/17/2007	92	75	59	72	64	48	91	72	33	29.77	29.45	23	1	24	0
10/18/2007	88	69	51	50	44	37	80	48	19	29.84	29.53	11	1	11	0
10/19/2007	90	61	41	53	43	35	82	58	22	29.98	29.82	9	1	10	0
10/20/2007	96	72	48	61	52	40	78	54	30	29.93	29.75	30	5	31	0
10/21/2007	95	78	67	64	59	55	77	55	31	29.86	29.71	31	7	32	0
10/22/2007	72	56	50	56	45	41	84	66	50	30.18	29.82	27	9	28	0.37
10/23/2007	70	56	0	40	32	0	73	41	26	30.22	30.09	19	6	20	0
10/24/2007	76	66	0	48	39	0	65	38	26	30.16	30.05	79	9	79	0
10/25/2007	68	55	0	39	35	0	68	48	28	30.14	29.94	16	4	16	0
10/26/2007	0	0	0	0	0	0	79	63	0	30.17	29.99	0	0	0	0
10/27/2007	75	65	0	46	39	0	51	37	33	30.41	30.33	13	5	13	0
10/28/2007	75	55	48	52	44	6	74	66	43	30.44	30.38	2	0	2	0
10/29/2007	82	61	0	55	46	0	82	61	38	30.44	30.28	9	1	9	0
10/30/2007	87	62	0	55	45	0	83	59	33	30.3	30.07	10	2	11	0
10/31/2007	91	71	0	60	52	0	85	55	34	30.13	29.99	15	2	16	0
11/1/2007	70	56	0	50	43	0	77	61	47	30.22	30.07	6	0	6	0
11/2/2007	85	59	0	62	47	0	83	69	40	30.18	30.04	0	0	0	0
11/3/2007	82	62	22	59	51	10	84	70	44	30.32	30.16	0	0	0	0
11/4/2007	55	49	0	47	44	0	86	81	47	30.2	30.01	0	0	0	0

Date	Temperature	Temperature	Temperature	DewpointHig	DewpointAvg	DewpointLow	HumidityHigh	HumidityAvg	HumidityLow	PressureMaxI	PressureMinI	WindSpeedM	WindSpeedA	GustSpeedM	Precipitation
	HighF	AvgF	LowF	hF	F	F				n	n	axMPH	vaMPH	axMPH	SumIn
11/6/2007	57	38	0	26	17	0	30	30	30	30.4	30.38	9	9	9	0
11/13/2007	81	70	60	62	60	56	89	71	50	29.97	29.88	4	1	11	0
11/14/2007	83	67	56	60	49	18	82	55	23	30.34	29.82	13	4	21	0
11/15/2007	60	48	33	28	22	16	77	39	19	30.52	30.29	9	2	15	0
11/16/2007	71	51	30	35	29	24	84	49	21	30.29	29.9	10	3	15	0
11/17/2007	79	64	52	59	49	33	96	60	36	29.93	29.84	6	1	11	0
11/18/2007	72	63	51	62	58	50	96	87	67	30.09	29.91	5	1	10	0
11/19/2007	79	63	49	62	57	47	98	83	52	30.17	30	8	2	12	0
11/20/2007	83	72	64	65	62	58	91	75	46	30.01	29.81	11	4	19	0.03
11/21/2007	70	57	38	65	46	26	90	69	46	30.34	29.79	11	5	23	0
11/22/2007	41	36	32	34	27	22	99	72	48	30.54	30.34	9	3	16	0.03
11/23/2007	45	40	34	33	27	20	93	64	36	30.51	30.22	7	2	16	0
11/24/2007	43	39	37	37	36	31	95	88	63	30.26	30.1	8	4	15	0.99
11/25/2007	39	37	35	37	35	33	95	93	89	30.17	29.95	6	2	12	1.16
11/26/2007	56	43	30	40	36	29	96	78	44	30.4	30.04	5	1	11	0
11/27/2007	62	47	32	42	38	31	95	74	41	30.46	30.26	5	1	12	0
11/28/2007	69	53	43	50	42	29	92	69	46	30.32	30.04	11	3	22	0
11/29/2007	61	47	32	42	34	26	92	62	43	30.39	30.17	5	1	10	0
11/30/2007	67	56	42	58	50	40	94	83	66	30.24	30.11	5	1	9	0
12/1/2007	72	65	60	66	62	58	94	89	80	30.11	29.82	11	5	20	0
12/2/2007	78	65	43	67	49	25	95	61	22	30.5	29.85	13	4	25	0.01
12/3/2007	58	40	26	27	16	90	58	21	30.65	30.32	7	1	14	0	
12/4/2007	74	46	24	38	31	23	100	64	24	30.32	29.86	4	1	12	0
12/5/2007	73	53	33	44	38	31	94	62	27	30.07	29.81	10	3	17	0
12/6/2007	69	51	30	54	42	28	92	71	51	30.1	29.83	10	2	18	0
12/7/2007	82	68	52	63	60	49	96	76	42	29.91	29.8	10	2	18	0
12/8/2007	76	64	49	66	59	46	97	83	56	30.07	29.9	7	2	14	0
12/9/2007	49	38	32	46	36	31	95	93	88	30.3	30.06	7	4	17	0.06
12/10/2007	42	41	40	41	40	32	97	97	97	30.3	30.07	2	0	4	0
12/11/2007	64	49	42	63	48	39	98	96	90	30.24	29.95	8	0	13	0.47
12/12/2007	42	37	34	40	35	32	96	93	89	30.34	30.21	0	0	0	0.59
12/13/2007	57	40	26	43	35	25	97	84	55	30.29	30.17	4	0	7	0.01
12/14/2007	47	42	38	46	41	36	97	95	91	30.22	29.92	4	1	10	0.09
12/15/2007	46	39	27	45	33	24	96	80	59	30.33	29.88	13	5	33	0.07
12/16/2007	53	33	20	28	22	17	94	70	25	30.42	30.31	4	0	8	0
12/17/2007	55	38	24	30	25	20	92	63	29	30.37	30.15	9	2	17	0
12/18/2007	74	49	34	43	36	28	95	67	28	30.16	30.02	5	1	16	0
12/19/2007	70	47	29	56	41	27	97	81	46	30.13	29.88	7	1	13	0
12/20/2007	65	51	32	57	39	30	97	68	31	29.92	29.81	9	2	18	0
12/21/2007	72	50	28	47	35	26	95	62	27	29.91	29.65	7	1	15	0
12/22/2007	59	44	26	49	33	19	84	64	50	30.38	29.62	14	4	29	0
12/23/2007	55	35	17	24	19	12	92	58	23	30.39	30.18	8	2	15	0
12/24/2007	57	37	22	28	23	18	89	62	28	30.3	30.18	4	1	10	0
12/25/2007	60	41	20	40	30	18	93	69	40	30.2	29.88	10	2	22	0
12/26/2007	46	40	26	39	33	24	94	75	57	30.05	29.82	12	3	23	0.04
12/27/2007	44	33	19	38	29	16	94	85	67	30.06	29.82	11	2	17	0.01
12/28/2007	50	38	24	39	29	21	95	75	35	30.22	29.92	0	0	0	0.01
12/29/2007	57	36	17	31	25	14	100	69	33	30.22	30.01	8	1	14	0
12/30/2007	66	42	26	32	27	24	92	61	21	30.11	29.96	7	1	21	0
12/31/2007	57	43	27	28	22	13	88	50	21	30.52	29.94	12	4	26	0
1/1/2008	50	36	20	20	14	10	75	44	20	30.85	30.52	11	3	23	0
1/2/2008	44	28	12	20	14	8	88	59	27	30.99	30.82	6	1	13	0
1/3/2008	45	32	18	28	16	12	83	53	26	30.82	30.45	10	2	20	0
1/4/2008	64	48	31	50	40	27	92	76	53	30.46	30.13	13	5	27	0
1/5/2008	80	66	55	56	52	47	88	64	33	30.13	29.86	9	2	21	0
1/6/2008	76	66	59	60	56	52	82	69	48	29.94	29.81	0	0	0	0
1/7/2008	77	70	66	64	60	57	83	73	52	29.92	29.73	0	0	0	0
1/8/2008	70	54	32	64	41	29	92	64	39	30.21	29.76	9	1	20	0.14
1/9/2008	63	44	24	38	31	22	100	65	33	30.25	29.81	8	2	18	0
1/10/2008	60	48	29	36	30	24	82	52	28	30.02	29.8	13	3	25	0
1/11/2008	66	44	23	34	27	20	92	58	26	30.01	29.81	11	2	23	0
1/12/2008	61	44	29	33	28	22	86	56	27	30.18	29.81	14	3	31	0
1/13/2008	60	39	21	33	26	18	92	64	31	30.33	30.18	5	1	11	0
1/14/2008	64	40	22	33	26	20	92	64	25	30.44	30.3	5	0	10	0
1/15/2008	60	42	23	38	28	20	90	62	30	30.32	29.99	10	2	19	0
1/16/2008	58	47	36	44	38	24	85	72	43	30.13	29.82	10	4	21	0
1/17/2008	36	30	24	24	18	14	79	61	45	30.29	30.12	9	3	20	0

Date	Temperature	Temperature	Temperature	DewpointHig	DewpointAvg	DewpointLow	HumidityHigh	HumidityAvg	HumidityLow	PressureMaxI	PressureMinI	WindSpeedM	WindSpeedA	GustSpeedM	Precipitation
	HighF	AvgF	LowF	hF	F	F				n	n	axMPH	vaMPH	axMPH	SumIn
1/18/2008	40	34	24	31	26	21	92	74	57	30.3	30.17	4	0	9	0.01
1/19/2008	42	29	16	22	14	8	91	57	26	30.54	30.26	7	2	16	0
1/20/2008	50	32	10	31	18	7	89	60	33	30.51	30.32	11	3	23	0
1/21/2008	44	42	39	42	37	31	96	84	67	30.34	30.11	8	3	16	0.05
1/22/2008	45	35	28	44	32	22	97	90	77	30.4	30.14	0	0	0	0.01
1/23/2008	39	34	29	34	28	22	94	78	70	30.35	30.15	0	0	0	0.01
1/24/2008	41	36	30	34	20	7	94	56	25	30.48	30.28	0	0	0	0.01
1/25/2008	38	35	32	37	33	26	95	92	78	30.43	30.25	0	0	0	0.74
1/26/2008	60	41	29	48	38	28	97	88	61	30.33	30.18	4	0	7	0
1/27/2008	70	47	28	44	31	26	97	64	20	30.36	30.09	10	2	18	0
1/28/2008	71	61	48	60	52	36	84	73	56	30.1	29.68	11	4	26	0
1/29/2008	68	54	23	61	34	12	90	54	16	30.16	29.61	5	0	19	0
1/30/2008	55	41	21	41	20	8	84	47	20	30.15	29.78	16	4	27	0
1/31/2008	52	45	26	46	29	12	95	58	20	30.26	29.77	14	5	32	0.01
2/1/2008	62	41	15	25	19	12	90	49	20	30.28	29.99	12	3	23	0
2/2/2008	72	56	39	54	32	21	86	43	22	30.08	29.93	5	1	13	0
2/3/2008	79	66	59	61	54	38	93	70	24	29.96	29.71	4	0	10	0
2/4/2008	81	71	66	64	62	59	88	74	49	29.77	29.61	0	0	0	0
2/5/2008	74	59	36	65	50	26	95	72	45	30.04	29.58	13	3	31	0.16
2/6/2008	55	39	30	26	22	17	78	55	24	30.16	30	8	2	18	0
2/7/2008	58	43	28	28	24	18	80	50	23	30.08	29.91	12	3	25	0
2/8/2008	75	50	26	32	26	21	85	45	19	30.01	29.82	11	2	22	0
2/9/2008	72	47	26	34	27	22	89	54	20	30.28	29.99	7	1	13	0
2/10/2008	72	49	24	54	38	21	92	68	40	30.34	30.13	9	1	18	0
2/11/2008	73	62	49	58	55	43	89	78	59	30.13	29.78	4	0	11	0
2/12/2008	64	48	29	61	36	25	92	67	33	30.15	29.74	0	0	1	0.37
2/13/2008	64	44	24	34	29	22	99	61	28	30.2	29.91	8	2	15	0
2/14/2008	74	57	42	54	44	31	84	62	46	30	29.86	14	4	29	0.01
2/15/2008	58	44	34	55	39	32	94	84	70	30.22	29.98	9	3	16	0.12
2/16/2008	41	37	34	39	36	33	100	94	91	30.13	29.63	5	1	16	0.26
2/17/2008	60	48	37	43	38	33	95	72	47	30.07	29.57	11	3	20	0
2/18/2008	58	45	30	36	31	28	91	63	32	30.24	30.06	6	1	12	0
2/19/2008	66	46	26	39	33	25	94	66	35	30.31	30.05	9	2	18	0
2/20/2008	75	60	48	59	52	39	93	76	53	30.05	29.81	9	2	17	0
2/21/2008	63	43	36	61	39	32	95	84	74	29.94	29.84	8	3	17	0.01
2/22/2008	58	41	32	36	32	29	90	72	41	30.09	29.92	6	2	14	0
2/23/2008	75	52	32	51	39	29	99	65	33	30.06	29.77	13	4	24	0
2/24/2008	67	51	43	41	38	34	84	62	37	30.24	29.97	8	2	17	0
2/25/2008	95	66	43	56	43	30	86	50	13	30.03	29.56	16	5	35	0
2/26/2008	52	43	27	33	24	16	71	49	25	30.4	30.02	15	7	33	0
2/27/2008	69	45	19	28	22	15	88	48	19	30.4	30.09	7	2	18	0
2/28/2008	75	59	42	50	32	21	67	37	22	30.09	29.85	14	5	28	0
2/29/2008	75	63	49	55	51	45	88	67	45	30.26	29.96	7	2	14	0
3/1/2008	80	60	42	59	49	40	94	71	38	30.27	29.93	11	3	21	0
3/2/2008	74	67	60	64	59	54	85	75	63	29.93	29.56	15	8	32	0.07
3/3/2008	70	41	31	63	38	29	93	88	63	30.1	29.54	16	8	28	1.03
3/4/2008	66	46	28	34	30	26	91	59	24	30.12	29.82	7	1	17	0.01
3/5/2008	69	50	32	36	32	26	81	53	21	30	29.78	9	2	18	0
3/6/2008	45	37	32	36	32	29	92	81	66	30.14	29.99	10	5	21	0.54
3/7/2008	55	40	30	29	24	17	81	55	30	30.24	30.08	13	5	29	0.01
3/8/2008	33	27	21	22	16	12	80	62	43	30.25	30.22	4	1	10	0
3/9/2008	71	56	41	52	43	33	85	63	43	30.14	30.03	12	4	23	0
3/10/2008	63	53	40	52	47	38	94	81	55	30.31	30.13	11	3	17	0.3
3/11/2008	73	50	32	50	38	30	96	71	25	30.32	30.09	5	1	10	0
3/12/2008	79	63	42	43	40	35	78	46	23	30.1	29.81	11	4	19	0
3/13/2008	84	67	51	57	44	33	75	48	18	29.84	29.57	9	4	17	0
3/14/2008	91	62	37	47	37	30	92	50	13	29.72	29.38	7	2	18	0
3/15/2008	76	62	51	46	42	30	74	50	19	29.93	29.39	11	4	20	0
3/16/2008	71	58	42	62	48	38	92	70	45	30.01	29.79	11	5	20	0
3/17/2008	79	72	64	67	63	60	93	76	62	29.81	29.57	17	9	28	0
3/18/2008	74	58	47	66	54	45	94	89	69	29.83	29.55	17	8	30	1.7
3/19/2008	66	53	38	45	38	29	93	62	27	30.22	29.78	12	6	21	0.2
3/20/2008	75	55	32	43	34	29	95	55	19	30.25	30.07	11	4	19	0
3/21/2008	76	61	47	45	41	33	85	52	27	30.1	29.99	9	3	17	0
3/22/2008	73	56	36	48	41	32	95	62	33	30.19	30.04	12	3	18	0
3/23/2008	61	53	38	40	34	29	76	49	36	30.43	30.17	14	7	21	0
3/24/2008	66	47	27	36	31	24	92	59	30	30.47	30.17	9	3	22	0

Date	Temperature	Temperature	Temperature	DewpointHig	DewpointAvg	DewpointLow	HumidityHigh	HumidityAvg	HumidityLow	PressureMaxI	PressureMinI	WindSpeedM	WindSpeedA	GustSpeedM	Precipitation
	HighF	AvgF	LowF	hF	F	F				n	n	axMPH	vaMPH	axMPH	SumIn
3/25/2008	81	65	52	56	47	35	80	56	34	30.18	29.92	13	7	27	0
3/26/2008	86	72	64	62	59	55	79	66	40	30	29.78	13	8	26	0
3/27/2008	85	74	65	62	60	58	79	65	44	29.82	29.63	13	7	25	0
3/28/2008	72	58	52	62	51	45	88	77	66	30.04	29.68	10	4	16	0
3/29/2008	62	54	49	58	50	44	91	84	76	30.07	29.91	4	2	9	0
3/30/2008	88	71	59	68	63	56	95	79	43	29.94	29.76	10	4	20	0
3/31/2008	85	76	71	69	67	62	87	75	54	29.82	29.67	14	7	22	0
4/1/2008	72	63	53	67	50	39	92	67	37	30.18	29.77	14	5	25	0
4/2/2008	71	60	53	62	50	40	83	67	55	30.18	29.97	7	3	13	0
4/3/2008	82	71	66	68	64	61	91	78	53	29.99	29.65	12	6	26	0
4/4/2008	71	58	44	66	49	41	93	73	43	30.01	29.66	15	6	25	0.72
4/5/2008	62	45	34	45	39	32	97	82	46	30.04	29.8	4	0	10	0
4/6/2008	87	66	47	55	49	42	91	59	24	29.84	29.72	12	2	19	0
4/7/2008	84	67	56	64	60	51	96	79	44	29.89	29.67	13	3	22	0
4/8/2008	80	72	64	65	59	52	83	65	46	29.86	29.71	13	6	23	0
4/9/2008	72	62	52	69	59	49	97	90	67	29.9	29.44	11	4	26	0.09
4/10/2008	84	70	56	70	50	32	94	58	16	29.73	29.4	15	4	30	0.59
4/11/2008	70	59	42	44	38	34	87	50	29	30.05	29.72	10	4	17	0
4/12/2008	68	55	41	40	36	31	82	51	26	30.25	30.04	11	4	19	0
4/13/2008	64	51	36	39	33	26	91	55	25	30.37	30.18	12	4	24	0
4/14/2008	69	49	29	38	31	27	93	57	25	30.39	30.17	6	1	11	0
4/15/2008	77	60	39	47	39	32	79	50	31	30.24	29.96	12	4	26	0
4/16/2008	76	65	57	58	54	45	79	67	53	29.98	29.8	15	9	31	0
4/17/2008	80	68	52	62	57	46	93	70	50	29.95	29.65	18	8	31	1.01
4/18/2008	72	56	44	46	39	33	85	57	25	30.1	29.92	9	4	20	0
4/19/2008	84	62	47	46	42	38	78	52	20	30.02	29.85	9	2	20	0
4/20/2008	76	66	55	66	55	41	90	68	48	29.9	29.71	11	3	24	0
4/21/2008	88	77	68	68	66	64	88	71	50	29.83	29.73	9	4	19	0
4/22/2008	89	77	66	70	67	63	95	74	44	29.91	29.77	7	2	16	0
4/23/2008	84	72	65	70	66	63	97	83	60	29.97	29.61	13	3	24	3.74
4/24/2008	86	74	62	69	66	61	97	78	55	29.9	29.7	12	6	24	0.01
4/25/2008	84	74	63	70	62	50	87	68	45	30.01	29.74	11	6	22	0
4/26/2008	76	64	50	62	54	46	87	70	59	30.03	29.89	9	2	14	0
4/27/2008	65	56	42	60	49	38	95	78	42	30.25	29.9	17	5	30	1.51
4/28/2008	78	56	34	47	40	33	100	64	23	30.27	30.06	5	1	13	0
4/29/2008	82	67	50	46	41	35	77	42	21	30.09	29.86	12	4	22	0
4/30/2008	84	69	57	60	53	45	77	57	43	29.89	29.62	14	8	27	0
5/1/2008	89	77	69	68	65	60	82	67	46	29.64	29.46	12	8	24	0
5/2/2008	82	70	52	68	49	38	85	52	23	29.81	29.49	11	4	23	0
5/3/2008	70	58	47	48	39	30	88	52	35	30.17	29.79	12	5	26	0
5/4/2008	77	61	43	53	47	41	94	64	33	30.14	29.99	8	2	14	0
5/5/2008	70	64	59	67	60	51	95	85	62	30.07	29.97	7	2	15	0.25
5/6/2008	77	69	65	70	66	62	97	90	77	29.98	29.71	13	4	25	0.39
5/7/2008	89	74	61	69	57	34	91	65	15	29.74	29.47	11	4	28	0.01
5/8/2008	86	71	57	63	58	53	90	66	38	29.78	29.61	7	2	17	0
5/9/2008	86	76	65	64	60	54	84	61	41	29.78	29.61	8	2	17	0
5/10/2008	98	78	65	75	63	51	91	65	21	29.85	29.56	13	2	23	0
5/11/2008	77	63	49	51	40	34	82	44	27	30.13	29.78	14	5	28	0
5/12/2008	77	60	42	58	48	40	95	70	43	29.99	29.72	13	3	24	0
5/13/2008	85	77	68	74	70	57	93	79	68	29.86	29.69	9	4	19	0.07
5/14/2008	79	71	65	72	66	61	95	84	67	29.87	29.66	12	3	16	0.49
5/15/2008	72	64	58	62	56	53	95	77	53	30.04	29.76	10	5	16	0
5/16/2008	77	65	54	57	53	49	95	69	38	30.13	30.02	8	2	17	0
5/17/2008	81	68	53	59	54	48	94	66	32	30.05	29.84	5	1	12	0
5/18/2008	89	73	59	58	52	46	80	53	23	29.88	29.77	9	2	16	0
5/19/2008	98	76	52	61	53	49	92	53	21	29.82	29.6	8	2	17	0
5/20/2008	92	81	61	64	57	50	73	45	28	29.76	29.62	9	2	15	0
5/21/2008	89	78	65	71	64	53	80	63	49	29.71	29.44	11	4	20	0
5/22/2008	90	82	74	72	70	68	83	69	53	29.48	29.36	14	8	25	0
5/23/2008	94	84	77	75	72	70	83	69	51	29.63	29.46	11	6	19	0
5/24/2008	94	84	76	75	72	70	86	70	49	29.84	29.63	9	4	19	0
5/25/2008	93	82	66	74	70	64	93	70	46	29.93	29.71	10	4	22	0.18
5/26/2008	93	83	74	74	71	68	89	69	46	29.83	29.68	10	4	23	0
5/27/2008	89	76	67	73	69	63	93	80	57	29.99	29.75	17	4	27	0.32
5/28/2008	89	78	67	72	68	64	92	72	47	30.08	29.93	6	2	12	0
5/29/2008	91	79	68	72	68	65	96	72	44	30.04	29.89	9	2	16	0
5/30/2008	92	81	71	68	66	63	79	62	41	29.94	29.8	9	4	19	0

Date	Temperature	Temperature	Temperature	DewpointHig	DewpointAvg	DewpointLow	HumidityHigh	HumidityAvg	HumidityLow	PressureMaxI	PressureMinI	WindSpeedM	WindSpeedA	GustSpeedM	Precipitation
	HighF	AvgF	LowF	hF	F	F				n	n	axMPH	vaMPH	axMPH	SumIn
5/31/2008	93	82	71	71	67	63	82	63	44	29.93	29.8	10	4	21	0
6/1/2008	94	83	70	71	68	65	85	62	45	29.89	29.8	8	4	20	0
6/2/2008	97	84	72	71	67	62	85	59	35	29.89	29.72	10	5	20	0
6/3/2008	97	83	74	70	67	61	82	61	31	29.76	29.61	13	7	25	0
6/4/2008	95	82	74	70	67	64	77	61	40	29.63	29.45	16	9	31	0
6/5/2008	94	85	79	70	69	68	73	60	45	29.63	29.5	20	12	36	0
6/6/2008	94	86	78	74	71	69	78	62	47	29.82	29.59	14	7	24	0
6/7/2008	94	85	78	72	70	68	80	63	42	29.92	29.77	14	8	27	0
6/8/2008	95	86	77	71	69	65	80	59	39	29.87	29.71	13	8	23	0
6/9/2008	92	81	69	72	68	63	81	66	44	29.87	29.74	12	6	24	0.01
6/10/2008	93	79	66	74	68	62	91	66	46	29.93	29.79	8	3	18	0
6/11/2008	96	85	74	70	67	62	84	58	36	29.84	29.67	14	6	26	0
6/12/2008	95	86	76	69	67	63	75	55	37	29.83	29.72	13	8	25	0
6/13/2008	96	86	76	70	68	65	78	58	37	29.93	29.81	10	5	21	0
6/14/2008	96	86	75	72	69	66	80	59	40	29.96	29.82	10	3	18	0
6/15/2008	99	87	76	71	66	59	77	53	29	29.89	29.72	8	2	17	0
6/16/2008	98	88	74	70	66	60	79	51	30	29.92	29.76	11	4	19	0
6/17/2008	94	83	74	69	67	64	80	60	43	29.99	29.84	17	3	29	0
6/18/2008	99	83	70	73	69	64	91	67	37	29.95	29.74	9	3	16	0
6/19/2008	94	81	69	72	68	62	94	68	35	29.96	29.76	15	4	25	0.22
6/20/2008	92	80	68	69	66	61	93	66	37	29.98	29.85	11	2	22	0.26
6/21/2008	92	81	69	69	64	55	92	59	30	30.1	29.97	10	3	18	0
6/22/2008	95	80	60	66	60	55	93	55	28	30.06	29.9	7	1	13	0
6/23/2008	97	82	63	67	60	55	85	52	26	29.98	29.9	9	2	29	0
6/24/2008	95	83	68	70	64	60	85	55	34	30.06	29.95	8	3	20	0
6/25/2008	97	86	75	70	66	61	83	55	33	30.06	29.87	9	4	21	0
6/26/2008	97	83	70	71	67	62	92	62	33	30	29.78	11	5	21	0.2
6/27/2008	98	87	76	70	66	62	80	54	32	29.9	29.76	12	5	23	0
6/28/2008	99	84	71	70	67	62	90	58	31	30	29.78	17	5	34	0.06
6/29/2008	91	78	70	73	65	56	93	68	32	30.12	29.94	8	2	17	0.03
6/30/2008	92	81	69	66	59	50	84	52	26	30.14	30	8	2	15	0
7/1/2008	95	80	60	65	60	55	87	52	31	30.05	29.88	8	2	18	0
7/2/2008	95	82	62	65	60	56	82	51	29	29.98	29.81	7	2	15	0
7/3/2008	96	83	66	67	63	59	87	54	31	29.97	29.85	7	2	15	0
7/4/2008	96	84	68	68	64	61	86	53	33	30	29.87	9	2	16	0
7/5/2008	97	84	70	69	65	60	86	56	32	29.98	29.83	12	4	22	0
7/6/2008	95	84	68	67	64	60	89	54	34	29.95	29.82	12	4	24	0
7/7/2008	96	83	70	69	66	61	80	58	36	29.96	29.86	14	4	24	0
7/8/2008	96	81	69	71	68	62	92	67	33	29.99	29.85	14	3	30	0
7/9/2008	98	84	68	71	67	63	95	62	35	30.02	29.88	8	2	17	0
7/10/2008	97	86	73	71	67	63	85	55	36	30.01	29.88	11	3	19	0
7/11/2008	98	87	76	68	66	62	73	51	36	30.01	29.85	11	5	22	0
7/12/2008	101	88	76	70	63	56	79	46	25	29.99	29.81	10	5	22	0
7/13/2008	98	87	77	72	68	57	78	55	37	29.94	29.8	11	4	20	0
7/14/2008	91	81	73	75	71	68	93	74	54	29.95	29.83	8	2	15	0.14
7/15/2008	92	79	74	75	72	70	94	81	50	29.98	29.88	5	1	11	0
7/16/2008	94	88	79	73	69	66	72	54	42	30.04	29.92	6	2	13	0.08
7/17/2008	97	85	72	72	65	60	91	56	32	30	29.85	9	2	17	0
7/18/2008	98	84	68	69	61	50	85	49	20	29.94	29.81	8	2	17	0
7/19/2008	97	86	74	70	64	59	80	52	29	29.95	29.85	9	2	17	0
7/20/2008	99	87	73	70	65	60	79	50	29	30.04	29.9	10	2	18	0
7/21/2008	100	87	72	70	64	61	75	49	31	29.98	29.81	9	2	17	0
7/22/2008	98	86	70	67	64	61	77	49	32	29.91	29.79	10	2	19	0
7/23/2008	96	86	72	71	68	64	84	58	38	29.93	29.79	10	3	18	0
7/24/2008	94	81	70	76	70	66	88	69	41	29.95	29.86	11	2	21	0.02
7/25/2008	97	85	75	74	68	62	89	60	34	30.05	29.93	10	3	20	0
7/26/2008	101	87	75	72	64	55	83	50	26	30.05	29.82	8	3	17	0
7/27/2008	104	91	75	66	57	50	67	36	17	29.91	29.73	9	3	17	0
7/28/2008	105	91	75	70	63	53	72	42	24	29.81	29.67	9	3	18	0
7/29/2008	99	89	76	72	66	61	78	49	29	29.83	29.67	9	3	23	0
7/30/2008	102	86	74	74	69	63	91	59	30	29.79	29.61	10	3	19	0.29
7/31/2008	105	87	78	72	68	58	75	57	23	29.74	29.61	6	2	15	0
8/1/2008	101	89	79	75	69	65	75	55	34	29.85	29.71	9	2	19	0
8/2/2008	102	88	73	72	65	59	81	50	25	29.9	29.76	9	2	19	0
8/3/2008	105	90	72	70	64	60	73	45	24	29.91	29.75	14	3	31	0
8/4/2008	103	88	70	66	64	61	73	47	28	29.9	29.79	8	2	19	0
8/5/2008	100	85	69	70	65	58	78	54	26	29.92	29.82	13	4	22	0

Date	Temperature HighF	Temperature AvgF	Temperature LowF	DewpointHig hF	DewpointAvg F	DewpointLow F	HumidityHigh	HumidityAvg	HumidityLow	PressureMaxI n	PressureMinI n	WindSpeedM axMPH	WindSpeedA vgMPH	GustSpeedM axMPH	Precipitation SumIn
8/6/2008	86	77	71	72	70	67	95	79	55	29.99	29.84	13	4	25	0.16
8/7/2008	99	86	74	72	68	62	86	59	32	30	29.82	6	2	15	0
8/8/2008	98	86	70	70	67	64	81	56	36	29.93	29.79	8	2	13	0
8/9/2008	101	89	74	71	65	58	87	51	26	29.86	29.68	9	3	21	0
8/10/2008	103	91	80	71	66	60	67	46	29	29.76	29.6	9	4	19	0
8/11/2008	92	84	76	72	69	64	77	61	44	29.78	29.67	6	1	18	0.01
8/12/2008	94	83	73	72	69	66	86	65	41	29.79	29.67	9	4	20	0
8/13/2008	96	80	63	70	64	57	94	63	29	29.86	29.75	8	2	16	0
8/14/2008	99	84	73	72	67	61	91	62	30	29.85	29.77	13	2	23	0.41
8/15/2008	86	76	69	70	68	66	93	78	53	29.98	29.8	9	3	16	0.22
8/16/2008	84	76	69	70	67	65	94	77	56	30.04	29.94	9	3	16	0.01
8/17/2008	82	76	70	71	67	64	91	76	56	30	29.85	5	1	11	0.01
8/18/2008	74	72	69	71	69	67	96	93	87	29.9	29.82	7	2	12	3.78
8/19/2008	81	73	70	74	70	69	97	92	71	29.86	29.77	6	1	11	0.48
8/20/2008	86	75	70	72	69	67	95	83	55	29.85	29.75	9	2	15	0.02
8/21/2008	92	78	65	72	69	64	97	75	44	29.87	29.75	6	1	14	0
8/22/2008	96	83	72	75	71	66	94	69	40	29.92	29.81	8	2	17	0
8/23/2008	94	82	68	73	69	65	94	68	39	30.02	29.88	6	1	10	0
8/24/2008	92	80	68	71	68	64	94	68	43	29.95	29.82	7	2	14	0
8/25/2008	92	80	70	73	69	67	92	70	46	29.86	29.74	8	2	14	0
8/26/2008	93	80	67	73	68	65	94	70	43	29.83	29.73	5	1	13	0
8/27/2008	96	82	68	73	69	66	93	69	42	29.85	29.73	8	2	16	0
8/28/2008	96	84	73	72	69	64	86	63	37	29.84	29.73	6	2	14	0
8/29/2008	94	82	71	73	70	66	89	68	40	29.92	29.82	10	1	20	0
8/30/2008	92	78	70	75	71	66	94	80	47	29.98	29.86	14	1	26	0.28
8/31/2008	91	78	67	75	70	66	97	80	50	29.94	29.8	9	2	15	0.06
9/1/2008	92	79	65	73	68	64	96	72	47	29.85	29.68	8	2	15	0.01
9/2/2008	93	82	72	72	69	67	88	67	45	29.75	29.63	14	6	27	0
9/3/2008	79	74	69	70	64	61	77	70	58	29.79	29.71	13	8	27	0
9/4/2008	87	74	63	64	61	57	82	66	44	29.87	29.75	9	4	18	0
9/5/2008	90	75	59	67	62	57	94	68	41	29.92	29.81	6	1	11	0
9/6/2008	92	77	59	68	63	56	94	64	38	29.96	29.86	6	2	15	0
9/7/2008	93	79	63	67	60	56	86	57	31	30.02	29.88	9	2	15	0
9/8/2008	89	76	68	72	68	60	95	78	50	29.97	29.85	6	1	13	0.38
9/9/2008	76	73	69	72	70	68	96	93	82	29.98	29.9	5	1	11	0.54
9/10/2008	82	75	71	75	72	70	97	92	75	29.94	29.84	5	1	10	0.05
9/11/2008	91	80	73	74	72	68	96	78	48	29.91	29.75	9	2	16	0
9/12/2008	90	80	69	74	71	67	95	76	53	29.82	29.63	8	2	14	0
9/13/2008	80	77	74	75	73	69	94	86	81	29.69	29.45	12	5	26	0.66
9/14/2008	83	74	65	70	63	56	95	71	47	30.12	29.67	12	4	24	0
9/15/2008	76	66	56	55	50	43	82	58	33	30.26	30.11	10	3	19	0
9/16/2008	79	62	45	56	47	42	95	64	29	30.28	30.13	8	2	15	0
9/17/2008	81	63	44	56	51	42	95	70	41	30.22	30.08	6	1	12	0
9/18/2008	78	64	50	60	55	48	95	74	46	30.17	30.06	7	1	13	0
9/19/2008	82	65	50	61	55	48	95	73	43	30.11	29.98	6	1	11	0
9/20/2008	84	68	50	62	56	49	95	71	41	30.09	29.99	6	1	14	0
9/21/2008	86	71	54	66	59	52	95	70	43	30.12	30.01	6	1	12	0
9/22/2008	87	74	58	67	61	56	93	67	39	30.15	30.02	7	1	14	0
9/23/2008	88	75	61	68	63	58	94	70	38	30.14	30.02	6	2	13	0
9/24/2008	88	73	59	68	61	57	94	70	37	30.18	30.07	10	2	17	0
9/25/2008	86	70	55	64	57	53	95	69	37	30.21	30.07	5	1	12	0
9/26/2008	86	69	53	61	56	50	93	67	39	30.12	29.97	6	1	11	0
9/27/2008	87	70	53	60	56	51	93	66	35	30.06	29.96	5	1	15	0
9/28/2008	88	69	52	60	54	50	93	64	34	30.11	30	6	1	14	0
9/29/2008	88	68	48	59	51	46	93	61	28	30.12	30.01	7	1	16	0
9/30/2008	84	68	53	61	53	42	88	62	27	30.16	30.03	8	3	16	0
10/1/2008	86	64	45	51	44	41	89	55	24	30.12	29.97	5	1	10	0
10/2/2008	88	67	45	54	48	42	90	55	27	30.04	29.85	6	1	13	0
10/3/2008	94	75	57	64	56	49	82	55	30	29.94	29.8	9	2	18	0
10/4/2008	89	76	63	59	55	51	77	50	30	29.99	29.89	12	4	23	0
10/5/2008	86	74	59	63	58	54	85	59	41	29.99	29.79	13	5	26	0
10/6/2008	81	70	63	71	65	61	95	84	67	29.92	29.78	9	3	26	0.85
10/7/2008	78	67	50	63	52	38	96	65	25	30.12	29.89	14	4	28	0.01
10/8/2008	84	64	44	54	48	42	94	63	32	30.11	29.94	4	1	10	0
10/9/2008	83	66	47	56	51	45	94	63	35	30.02	29.87	6	2	16	0
10/10/2008	84	69	56	61	56	50	91	66	37	29.95	29.84	9	2	17	0
10/11/2008	83	72	61	66	62	58	92	73	50	30.02	29.91	8	3	16	0

Date	Temperature HighF	Temperature AvgF	Temperature LowF	DewpointHig hF	DewpointAvg F	DewpointLow F	HumidityHigh	HumidityAvg	HumidityLow	PressureMaxI n	PressureMinI n	WindSpeedM axMPH	WindSpeedA vgMPH	GustSpeedM axMPH	Precipitation SumIn
10/12/2008	83	72	62	66	63	59	92	75	53	30	29.89	11	3	22	0
10/13/2008	78	72	68	71	68	64	93	85	75	30.07	29.98	7	2	12	0
10/14/2008	79	71	66	72	68	63	95	89	70	30.09	29.95	8	2	14	0.31
10/15/2008	70	65	58	68	61	53	97	88	74	30.2	29.98	10	3	20	0.01
10/16/2008	70	59	50	55	52	48	94	78	55	30.27	30.15	8	4	17	0
10/17/2008	76	60	47	57	50	45	93	73	43	30.26	30.15	6	1	12	0
10/18/2008	78	59	42	54	46	40	95	67	30	30.3	30.16	7	2	14	0
10/19/2008	78	60	39	55	48	38	95	69	39	30.23	30.08	7	1	15	0
10/20/2008	83	66	49	60	54	47	95	68	36	30.19	30.07	6	1	13	0
10/21/2008	81	66	49	61	55	47	94	69	41	30.16	29.95	8	2	18	0
10/22/2008	75	62	49	62	52	37	87	69	46	30.23	29.9	14	5	26	0
10/23/2008	70	50	32	38	31	26	92	55	21	30.24	30.06	5	1	12	0
10/24/2008	79	56	33	43	35	27	79	50	25	30.11	29.92	6	1	13	0
10/25/2008	80	57	36	50	43	33	92	64	32	30.11	29.97	5	1	11	0
10/26/2008	87	70	53	63	53	34	85	56	34	30.45	29.98	16	4	28	0
10/27/2008	66	51	33	35	23	16	64	35	19	30.7	30.41	12	4	24	0
10/28/2008	67	46	26	32	26	21	84	51	24	30.59	30.39	6	1	13	0
10/29/2008	78	56	32	40	33	26	81	46	21	30.39	30.17	8	2	19	0
10/30/2008	80	63	45	57	48	36	90	60	35	30.31	30.19	11	3	20	0
10/31/2008	81	67	53	61	56	50	95	70	45	30.37	30.23	8	3	19	0
11/1/2008	85	66	48	58	53	46	95	67	35	30.29	30.13	5	1	17	0
11/2/2008	84	66	50	57	51	47	93	62	32	30.16	30.03	8	2	17	0
11/3/2008	77	65	53	59	53	49	92	66	42	30.12	29.99	10	3	21	0
11/4/2008	79	67	55	62	57	49	91	71	51	30.06	29.85	11	4	24	0
11/5/2008	83	74	65	63	60	58	83	65	46	29.87	29.66	14	7	26	0
11/6/2008	73	56	38	62	41	33	89	61	27	30.05	29.71	9	2	24	0.24
11/7/2008	71	49	34	38	32	28	93	59	21	30.21	30.03	5	1	11	0
11/8/2008	74	52	32	34	31	28	89	54	20	30.13	29.99	6	1	12	0
11/9/2008	74	54	30	44	37	27	92	58	28	30.09	29.89	9	2	21	0
11/10/2008	70	64	60	64	58	42	93	79	56	29.94	29.73	9	4	21	0.11
11/11/2008	76	64	53	64	55	44	96	78	37	29.9	29.8	9	1	19	0.4
11/12/2008	66	58	45	59	54	43	95	86	65	29.99	29.85	6	1	12	0
11/13/2008	74	56	40	60	49	38	97	81	48	29.99	29.72	7	1	17	0.01
11/14/2008	73	61	50	60	49	35	96	69	36	30.26	29.66	14	4	33	0.01
11/15/2008	54	44	27	35	26	22	84	50	30	30.45	30.25	13	5	31	0
11/16/2008	71	45	24	35	26	21	93	58	18	30.4	30.23	5	1	12	0
11/17/2008	78	52	31	39	32	27	87	53	18	30.37	30.24	5	1	11	0
11/18/2008	63	47	35	39	36	32	90	67	40	30.52	30.35	7	1	15	0
11/19/2008	80	56	34	45	38	32	94	59	24	30.38	30.07	6	1	17	0
11/20/2008	60	52	37	44	35	22	92	53	40	30.53	30.08	13	6	23	0
11/21/2008	49	39	29	23	22	20	75	51	34	30.63	30.44	9	3	21	0
11/22/2008	61	48	31	45	35	22	76	62	47	30.45	30.25	7	2	15	0
11/23/2008	71	60	51	59	53	44	89	77	65	30.28	29.99	11	3	21	0
11/24/2008	63	52	29	57	36	23	93	59	27	30.36	30.03	11	4	21	0
11/25/2008	73	48	24	35	28	21	90	54	22	30.36	30.1	6	1	14	0
11/26/2008	74	56	44	45	36	28	80	49	32	30.11	29.94	3	1	11	0
11/27/2008	66	53	37	47	40	34	90	65	39	30.07	29.95	4	0	8	0
11/28/2008	59	52	37	50	45	34	93	78	57	29.97	29.84	6	2	14	0
11/29/2008	57	44	35	42	38	33	96	80	51	29.92	29.77	11	2	23	0.01
11/30/2008	57	49	41	35	30	26	78	51	32	29.95	29.77	16	6	31	0
12/1/2008	51	41	25	26	21	16	76	45	30	30.23	29.94	14	4	26	0
12/2/2008	71	51	23	35	26	16	77	42	23	30.23	29.85	11	3	20	0
12/3/2008	75	56	38	55	39	21	81	54	28	30.27	29.77	14	7	27	0
12/4/2008	47	38	27	21	17	14	61	44	29	30.51	30.26	9	5	21	0
12/5/2008	48	34	24	22	18	15	72	54	32	30.54	30.21	7	1	14	0
12/6/2008	64	38	18	29	21	13	87	55	25	30.27	30.15	4	1	9	0
12/7/2008	69	47	25	42	27	20	83	51	25	30.28	29.98	12	3	20	0
12/8/2008	73	64	55	62	55	39	93	73	57	30	29.56	13	7	27	0.22
12/9/2008	63	46	33	60	39	24	94	76	58	30.19	29.59	15	7	33	0.02
12/10/2008	44	34	26	24	18	15	67	51	32	30.31	30.15	14	8	30	0
12/11/2008	61	40	25	30	23	16	84	55	26	30.26	30.1	9	3	19	0
12/12/2008	64	43	23	36	29	21	92	61	32	30.36	30.09	7	1	16	0
12/13/2008	70	58	45	53	44	25	83	61	40	30.1	29.7	15	7	34	0
12/14/2008	79	64	36	56	50	17	78	61	38	30.09	29.65	13	6	25	0
12/15/2008	39	28	24	20	10	6	86	48	39	30.45	30.05	12	8	26	0
12/16/2008	33	28	23	29	22	18	90	79	69	30.45	30.11	5	2	13	0
12/17/2008	44	38	32	43	37	29	95	93	90	30.22	30.12	5	2	8	0

Date	Temperature HighF	Temperature AvgF	Temperature LowF	DewpointHigh hF	DewpointAvg F	DewpointLow F	HumidityHigh	HumidityAvg	HumidityLow	PressureMaxI n	PressureMinI n	WindSpeedM axMPH	WindSpeedA vgMPH	GustSpeedM axMPH	Precipitation SumIn
12/18/2008	67	54	44	63	52	42	97	94	85	30.19	29.9	6	2	18	0.01
12/19/2008	74	62	44	62	46	36	93	63	28	30.11	29.95	5	1	12	0
12/20/2008	68	52	34	54	39	20	95	64	29	30.2	29.88	9	3	22	0
12/21/2008	38	30	22	20	10	2	60	44	28	30.6	30.18	11	6	20	0
12/22/2008	32	29	26	13	6	1	45	38	32	30.61	30.17	7	4	16	0
12/23/2008	48	39	31	45	34	12	93	81	45	30.21	29.8	8	3	16	0
12/24/2008	59	47	29	47	34	22	94	63	30	30.25	29.81	9	2	18	0
12/25/2008	67	48	25	59	40	21	92	76	56	30.25	29.94	8	2	16	0
12/26/2008	82	73	63	65	63	58	90	73	52	29.96	29.68	19	8	36	0
12/27/2008	72	58	29	65	34	8	80	47	14	30.2	29.62	14	7	32	0.06
12/28/2008	61	36	20	26	18	15	85	54	19	30.35	30.18	6	1	14	0
12/29/2008	71	43	19	31	22	15	86	51	17	30.39	30.24	3	0	11	0
12/30/2008	77	52	31	34	27	21	67	42	18	30.25	29.92	7	1	17	0
12/31/2008	54	49	44	33	26	19	59	40	30	30.39	30.08	10	6	20	0
1/1/2009	74	48	22	51	34	17	87	62	32	30.19	29.79	10	2	21	0
1/2/2009	83	63	46	58	45	32	90	60	17	29.85	29.68	8	2	18	0
1/3/2009	84	66	51	61	51	41	91	64	27	29.76	29.6	7	1	17	0
1/4/2009	59	38	31	46	25	18	83	59	45	30.31	29.74	12	7	23	0
1/5/2009	36	32	30	31	24	13	94	75	41	30.31	29.82	6	2	13	0.45
1/6/2009	63	45	32	42	31	19	95	63	29	29.89	29.57	12	2	25	0.09
1/7/2009	66	46	29	29	26	22	75	49	23	29.88	29.75	7	2	21	0
1/8/2009	73	52	35	36	32	26	77	51	25	29.99	29.83	4	1	9	0
1/9/2009	80	66	42	60	53	33	93	66	36	29.93	29.7	13	5	26	0
1/10/2009	65	40	32	36	23	16	64	51	37	30.4	29.88	13	7	28	0
1/11/2009	62	38	17	25	21	14	88	57	22	30.45	30.25	5	1	12	0
1/12/2009	66	50	28	30	24	18	76	39	20	30.36	30.03	12	3	25	0
1/13/2009	50	37	26	18	15	13	64	43	26	30.51	30.28	15	3	23	0
1/14/2009	64	42	24	26	20	15	73	46	22	30.35	30.18	7	1	14	0
1/15/2009	42	36	27	28	20	14	79	53	40	30.71	30.35	9	4	15	0
1/16/2009	47	36	28	26	21	16	66	54	41	30.71	30.39	6	2	11	0
1/17/2009	72	54	40	49	40	26	78	59	44	30.39	30.11	8	3	17	0
1/18/2009	68	47	28	34	26	21	92	52	21	30.27	30.03	11	3	21	0
1/19/2009	64	52	34	30	26	20	69	38	25	30.13	29.97	16	5	27	0
1/20/2009	57	43	25	29	23	15	77	47	24	30.36	30.08	12	4	19	0
1/21/2009	78	45	20	30	21	14	79	47	15	30.24	30	7	1	15	0
1/22/2009	84	57	23	33	26	16	78	39	13	30.02	29.86	10	3	20	0
1/23/2009	86	69	44	50	39	24	56	34	28	30.16	29.81	18	3	31	0
1/24/2009	44	33	28	24	18	16	63	54	45	30.45	30.16	12	6	23	0
1/25/2009	57	42	34	34	27	19	74	55	39	30.27	30.03	9	2	15	0
1/26/2009	49	45	37	48	43	33	96	91	72	30.1	29.99	8	4	14	0.02
1/27/2009	37	30	25	36	28	22	95	93	89	30.28	30.08	10	6	18	0.02
1/28/2009	42	28	16	33	24	13	92	84	68	30.35	30.13	8	2	13	0.08
1/29/2009	54	33	17	35	25	15	95	76	38	30.4	30.17	9	2	15	0.01
1/30/2009	66	40	18	34	24	16	93	60	22	30.46	30.32	6	1	14	0
1/31/2009	69	46	24	33	24	20	86	53	18	30.34	29.99	10	2	18	0
2/1/2009	75	57	44	47	37	19	80	49	29	30.11	29.78	12	4	25	0
2/2/2009	58	43	25	19	15	12	62	34	18	30.35	30.11	11	3	22	0
2/3/2009	68	42	21	28	20	13	74	48	19	30.43	30.2	10	1	16	0
2/4/2009	58	40	22	28	23	17	82	53	30	30.61	30.43	7	2	12	0
2/5/2009	73	56	39	49	40	27	86	56	35	30.45	30.21	11	4	28	0
2/6/2009	76	65	55	55	52	45	84	64	43	30.21	30	15	9	26	0
2/7/2009	78	68	60	56	55	51	74	62	46	30.14	30.04	16	7	25	0
2/8/2009	72	63	54	58	54	51	92	75	49	30.16	29.82	16	7	25	0
2/9/2009	74	60	51	59	47	37	94	69	27	29.93	29.79	13	2	27	0.46
2/10/2009	77	64	51	63	56	31	95	79	40	29.86	29.44	15	5	26	0.38
2/11/2009	67	54	36	40	34	27	89	49	33	30.13	29.71	9	4	19	0
2/12/2009	73	54	31	45	38	29	95	60	29	30.17	29.98	10	3	21	0
2/13/2009	76	61	45	60	42	29	83	53	22	30.03	29.88	9	3	16	0
2/14/2009	51	43	33	34	31	27	81	64	49	30.15	30.01	10	4	20	0
2/15/2009	58	46	35	39	34	31	88	63	39	30.33	30.09	10	4	16	0
2/16/2009	51	44	35	44	37	30	88	75	63	30.36	30.14	6	2	11	0.01
2/17/2009	71	59	47	61	53	42	88	82	70	30.15	29.72	10	4	19	0
2/18/2009	76	62	43	59	35	18	88	46	14	30.06	29.75	10	3	19	0
2/19/2009	58	45	28	34	26	21	77	48	29	30.36	30.06	9	3	17	0
2/20/2009	72	51	24	35	27	19	88	46	21	30.33	29.92	12	4	24	0
2/21/2009	56	47	26	47	25	11	86	45	21	30.46	29.91	16	7	32	0
2/22/2009	61	40	17	22	16	11	79	43	19	30.59	30.38	6	2	12	0



Date	Temperature	Temperature	Temperature	DewpointHig	DewpointAvg	DewpointLow	HumidityHigh	HumidityAvg	HumidityLow	PressureMaxI	PressureMinI	WindSpeedM	WindSpeedA	GustSpeedM	Precipitation
	HighF	AvgF	LowF	hF	F	F				n	n	axMPH	vaMPH	axMPH	SumIn
2/23/2009	67	51	31	38	26	17	62	40	21	30.43	30.11	12	4	23	0
2/24/2009	86	67	50	50	47	38	84	52	27	30.11	29.78	11	6	21	0
2/25/2009	83	67	51	60	53	46	93	64	37	29.91	29.81	7	2	15	0
2/26/2009	91	75	64	63	60	57	88	63	33	29.85	29.58	11	4	19	0
2/27/2009	70	61	45	62	49	32	92	66	44	29.96	29.64	10	3	19	0
2/28/2009	51	43	33	33	22	11	61	45	28	30.54	29.96	17	11	30	0
3/1/2009	54	39	26	20	16	11	61	40	26	30.64	30.41	9	5	20	0
3/2/2009	64	42	21	28	21	13	76	46	25	30.41	30.16	10	3	16	0
3/3/2009	72	55	37	46	36	23	64	48	35	30.23	30.02	15	5	26	0
3/4/2009	80	66	54	55	52	46	83	61	41	30.06	29.91	13	6	23	0
3/5/2009	89	74	60	57	54	50	80	54	29	30.02	29.86	12	6	26	0
3/6/2009	83	72	64	59	55	50	81	57	35	30.06	29.86	13	7	24	0
3/7/2009	78	71	65	60	58	55	79	63	48	29.94	29.78	13	7	25	0
3/8/2009	84	73	64	62	45	27	82	44	15	30	29.8	8	2	16	0
3/9/2009	81	72	63	64	59	44	87	65	47	29.95	29.8	14	6	26	0
3/10/2009	74	68	65	60	58	55	82	69	55	29.86	29.82	11	7	20	0
3/11/2009	39	39	39	37	36	36	92	91	91	30.34	30.31	8	5	16	2.41
3/12/2009	42	39	37	37	36	34	93	88	81	30.37	30.24	10	5	17	0.1
3/13/2009	40	39	37	38	36	35	94	92	85	30.26	30.06	11	4	19	0.68
3/14/2009	51	44	39	44	41	37	94	88	74	30.14	30	8	3	17	0.01
3/15/2009	63	51	46	48	45	44	92	83	59	30.04	29.96	6	2	12	0
3/16/2009	82	60	37	56	47	36	96	69	27	30.14	30.04	10	2	20	0
3/17/2009	86	67	48	53	48	39	91	58	20	30.13	29.99	10	3	20	0
3/18/2009	72	71	70	54	53	52	53	52	52	30.05	30.04	6	5	9	0
3/19/2009	82	66	49	57	50	44	87	59	38	30.11	29.98	11	2	21	0
3/20/2009	77	63	52	54	49	44	89	61	38	30.21	30.05	10	3	20	0
3/21/2009	79	67	54	53	50	46	77	55	37	30.17	30.04	11	4	22	0
3/22/2009	80	68	58	59	55	53	93	65	42	30.11	29.87	15	6	28	0
3/23/2009	78	70	65	60	58	54	78	66	50	29.9	29.64	17	11	29	0
3/24/2009	77	67	50	64	47	32	90	53	22	29.89	29.66	12	5	22	0
3/25/2009	60	49	39	51	42	33	94	78	55	29.91	29.69	10	2	19	0.44
3/26/2009	77	61	43	66	54	41	100	82	46	29.75	29.47	15	4	27	0.01
3/27/2009	71	52	33	59	45	24	95	76	55	29.78	29.46	12	5	24	0
3/28/2009	58	44	33	35	26	20	74	52	26	29.98	29.7	15	7	30	0
3/29/2009	72	51	26	34	28	22	89	50	21	30.03	29.75	12	4	19	0
3/30/2009	80	70	54	62	53	31	83	56	35	29.77	29.5	13	8	26	0.08
3/31/2009	67	57	49	45	29	22	57	37	19	29.98	29.65	11	6	19	0
4/1/2009	80	60	39	50	35	28	70	42	21	29.87	29.46	15	6	25	0
4/2/2009	66	59	42	56	39	26	80	50	29	29.84	29.4	17	7	29	0.06
4/3/2009	74	53	29	43	36	26	92	59	30	29.89	29.65	11	4	18	0
4/4/2009	90	70	53	59	51	41	86	54	22	29.71	29.54	11	5	21	0
4/5/2009	72	56	46	61	32	26	74	41	29	30.27	29.61	16	9	30	0
4/6/2009	59	47	34	26	21	17	54	38	20	30.45	30.26	14	7	26	0
4/7/2009	76	50	24	30	24	17	78	42	17	30.38	29.98	8	2	18	0
4/8/2009	88	70	46	49	36	23	48	30	20	30.02	29.62	10	4	26	0
4/9/2009	93	74	60	61	44	21	81	43	10	29.63	29.46	12	5	27	0
4/10/2009	70	60	51	41	36	23	61	42	19	30.08	29.61	11	5	20	0
4/11/2009	67	56	43	50	43	36	80	63	42	30.14	29.81	11	4	18	0.01
4/12/2009	77	61	52	57	51	42	94	71	30	29.85	29.65	9	2	15	1.06
4/13/2009	67	57	45	62	44	40	87	62	39	29.98	29.73	13	5	22	0
4/14/2009	77	58	36	48	44	34	94	64	31	30.03	29.9	9	2	14	0
4/15/2009	74	62	49	55	48	44	84	62	40	30	29.88	12	4	19	0
4/16/2009	73	65	54	58	54	49	91	69	51	30.01	29.86	13	6	21	0
4/17/2009	67	62	57	61	57	54	95	86	67	30.04	29.82	18	4	28	1.44
4/18/2009	73	64	61	65	61	59	96	91	71	29.96	29.78	7	2	15	0.25
4/19/2009	73	62	52	59	49	45	96	66	37	30.13	29.87	12	5	21	0.01
4/20/2009	83	63	44	49	43	38	93	55	23	30.17	29.97	6	1	13	0
4/21/2009	92	74	56	53	44	39	63	38	19	30.01	29.86	7	1	16	0
4/22/2009	97	77	48	55	50	46	92	47	18	29.91	29.73	12	4	22	0
4/23/2009	86	76	67	61	53	38	70	44	31	29.86	29.75	14	8	28	0
4/24/2009	85	74	67	66	62	57	83	68	50	29.94	29.8	16	7	27	0
4/25/2009	86	76	69	69	66	61	89	73	50	29.95	29.84	14	7	24	0
4/26/2009	77	75	72	68	66	62	84	74	60	29.87	29.76	12	8	26	0
4/27/2009	74	64	56	68	61	54	95	89	76	30.06	29.78	16	4	38	2.52
4/28/2009	72	62	52	67	60	51	97	91	78	30.19	30.04	9	2	14	0.01
4/29/2009	74	71	66	71	68	63	96	91	83	30.09	29.88	10	4	18	0.07
4/30/2009	84	74	66	70	67	64	96	80	62	29.95	29.82	10	5	19	0.01

Date	Temperature	Temperature	Temperature	DewpointHig	DewpointAvg	DewpointLow	HumidityHigh	HumidityAvg	HumidityLow	PressureMaxI	PressureMinI	WindSpeedM	WindSpeedA	GustSpeedM	Precipitation
	HighF	AvgF	LowF	hF	F	F				n	n	axMPH	vaMPH	axMPH	SumIn
5/1/2009	81	75	71	71	69	67	90	81	71	29.92	29.81	8	4	18	0
5/2/2009	76	68	60	70	64	58	94	89	80	29.87	29.67	11	2	19	0.04
5/3/2009	60	59	58	58	57	56	93	92	91	29.84	29.76	6	4	13	0
5/4/2009	74	64	50	61	55	48	95	75	55	30	29.83	8	3	17	0
5/5/2009	84	71	63	72	65	58	94	81	64	29.92	29.64	12	3	22	0.03
5/6/2009	86	77	72	74	71	69	95	84	64	29.82	29.6	9	3	16	0.01
5/7/2009	88	79	72	75	72	70	94	82	64	29.83	29.66	8	3	18	0
5/8/2009	94	82	72	75	72	68	88	71	53	29.68	29.51	14	7	25	0
5/9/2009	84	71	62	72	64	55	89	78	62	30	29.63	10	5	18	0
5/10/2009	72	63	60	66	60	58	95	91	79	30.02	29.96	5	1	9	0
5/11/2009	80	70	61	67	64	58	95	81	59	30.11	29.92	10	4	21	0.01
5/12/2009	91	77	65	70	66	62	94	71	45	29.98	29.68	12	6	22	0
5/13/2009	93	82	73	70	68	63	80	64	46	29.77	29.64	16	9	27	0
5/14/2009	86	78	72	70	67	62	85	69	54	29.98	29.71	11	5	22	0
5/15/2009	90	78	65	69	66	61	90	68	46	29.93	29.74	11	4	23	0
5/16/2009	79	67	62	68	62	56	94	85	65	30.18	29.8	19	6	36	1.38
5/17/2009	74	63	52	56	51	47	89	65	41	30.25	30.13	9	4	17	0
5/18/2009	77	61	44	52	47	43	95	66	33	30.26	30.11	6	2	14	0
5/19/2009	79	63	44	54	49	42	95	65	35	30.23	30.07	8	2	13	0
5/20/2009	81	66	48	58	53	46	94	66	40	30.14	29.96	6	2	12	0
5/21/2009	84	69	49	60	55	47	94	64	35	30.02	29.89	7	2	17	0
5/22/2009	82	71	57	66	61	54	94	73	52	29.99	29.87	8	2	17	0
5/23/2009	80	72	65	69	65	60	92	81	62	29.93	29.8	8	2	14	0.03
5/24/2009	79	70	64	69	65	61	95	85	61	29.89	29.75	9	2	17	0.13
5/25/2009	89	74	59	68	63	58	96	71	41	29.82	29.61	5	1	10	0.01
5/26/2009	95	81	64	69	64	62	91	61	35	29.81	29.56	9	2	17	0.54
5/27/2009	81	70	60	63	59	56	94	73	44	29.9	29.67	9	3	18	0.44
5/28/2009	87	72	56	66	60	55	95	69	38	29.94	29.84	7	1	23	0
5/29/2009	87	75	63	66	59	52	92	62	32	30.02	29.91	6	2	14	0
5/30/2009	90	73	53	61	57	51	95	63	32	30.01	29.88	5	1	13	0
5/31/2009	91	75	57	68	60	54	92	64	37	29.95	29.79	7	2	14	0
6/1/2009	88	77	67	67	64	60	90	67	48	29.9	29.75	8	3	21	0.08
6/2/2009	86	75	66	71	67	63	93	76	55	29.94	29.8	8	2	15	0.01
6/3/2009	81	73	66	68	64	62	93	76	58	29.99	29.81	9	4	20	0.3
6/4/2009	82	71	60	62	57	50	94	66	35	30.01	29.9	10	3	20	0
6/5/2009	88	73	54	61	57	52	95	62	33	30.01	29.84	6	1	20	0
6/6/2009	93	79	63	67	62	56	81	58	39	29.88	29.7	11	4	24	0
6/7/2009	93	82	73	66	64	59	70	55	38	29.79	29.64	12	4	22	0
6/8/2009	94	82	71	70	66	62	82	60	37	29.84	29.69	9	3	20	0
6/9/2009	91	82	72	73	68	65	81	63	50	29.86	29.74	11	4	23	0
6/10/2009	92	79	67	73	68	64	92	71	49	29.84	29.64	18	4	39	0.02
6/11/2009	84	76	67	73	70	64	96	83	66	29.84	29.7	11	4	20	0
6/12/2009	97	81	66	76	71	64	95	74	49	29.79	29.65	15	4	34	0.01
6/13/2009	98	84	70	77	72	68	93	68	43	29.86	29.73	8	2	18	0
6/14/2009	97	83	70	71	67	63	87	61	35	29.9	29.73	10	4	36	0
6/15/2009	97	86	76	71	68	63	80	57	35	29.87	29.7	11	5	22	0
6/16/2009	98	86	75	70	67	63	82	55	33	29.83	29.72	12	6	23	0
6/17/2009	97	86	75	70	68	62	81	56	36	29.9	29.76	10	6	24	0
6/18/2009	96	86	73	72	69	65	84	59	41	29.88	29.68	11	5	24	0
6/19/2009	93	84	77	72	70	67	79	62	45	29.84	29.71	10	5	23	0
6/20/2009	98	86	75	72	68	64	83	57	36	29.84	29.68	12	5	26	0
6/21/2009	98	87	76	71	68	64	80	55	34	29.83	29.68	9	4	19	0
6/22/2009	100	88	75	69	65	61	70	48	29	29.81	29.69	8	2	15	0
6/23/2009	100	87	70	70	65	61	80	50	30	29.83	29.71	8	1	15	0
6/24/2009	101	88	69	72	66	63	82	53	31	29.86	29.74	8	2	15	0
6/25/2009	101	87	70	73	65	53	88	54	22	29.86	29.76	9	3	16	0
6/26/2009	102	88	67	69	63	59	77	47	27	29.83	29.7	8	2	16	0
6/27/2009	104	89	70	70	65	62	80	49	27	29.81	29.69	6	1	14	0
6/28/2009	102	88	75	72	68	63	74	54	30	29.86	29.73	8	1	15	0
6/29/2009	95	85	74	74	70	67	87	61	42	29.82	29.7	12	3	22	0
6/30/2009	86	80	77	73	69	65	87	70	61	29.83	29.74	4	1	12	0
7/1/2009	99	91	76	71	65	61	85	43	32	29.83	29.74	5	1	12	0
7/2/2009	101	86	69	71	64	58	89	52	27	29.93	29.82	8	2	16	0
7/3/2009	102	88	72	71	64	60	76	49	29	29.99	29.86	10	3	19	0
7/4/2009	103	91	82	72	69	64	70	49	33	29.91	29.7	9	4	22	0
7/5/2009	91	85	79	73	71	65	80	63	43	29.88	29.76	9	5	17	0
7/6/2009	92	81	74	74	69	62	94	70	39	29.9	29.76	10	3	21	0.16

Date	Temperature	Temperature	Temperature	DewpointHig	DewpointAvg	DewpointLow	HumidityHigh	HumidityAvg	HumidityLow	PressureMaxI	PressureMinI	WindSpeedM	WindSpeedA	GustSpeedM	Precipitation
	HighF	AvgF	LowF	hF	F	F				n	n	axMPH	vaMPH	axMPH	SumIn
7/7/2009	96	82	64	69	66	61	92	61	40	29.86	29.7	6	2	15	0
7/8/2009	101	88	73	75	70	66	85	58	33	29.79	29.7	8	3	17	0
7/9/2009	103	91	75	72	68	62	83	51	28	29.88	29.75	9	3	17	0
7/10/2009	102	91	78	70	65	60	70	45	27	29.98	29.86	9	3	17	0
7/11/2009	90	83	78	68	65	63	71	55	43	30.01	29.96	6	2	13	0
7/12/2009	99	81	77	68	66	63	71	62	33	30.03	29.9	5	1	8	0
7/13/2009	104	92	78	68	65	63	61	44	29	29.95	29.79	7	3	13	0
7/14/2009	103	100	93	65	63	62	38	30	27	29.8	29.77	18	6	18	0
7/16/2009	87	85	83	63	62	62	51	47	43	29.87	29.85	0	0	0	0
7/17/2009	89	78	71	71	68	63	93	73	47	30.04	29.85	19	3	23	0.15
7/18/2009	88	78	74	69	65	58	81	66	44	30.07	29.99	10	1	10	0
7/19/2009	101	86	73	71	67	61	80	55	30	30.05	29.84	11	2	19	0
7/20/2009	91	81	73	74	70	67	94	70	49	29.95	29.75	8	2	16	0.19
7/21/2009	97	82	73	72	70	68	93	69	42	29.91	29.73	9	4	16	0.2
7/22/2009	91	82	70	68	64	55	85	57	30	29.97	29.86	9	3	19	0
7/23/2009	84	78	70	67	64	60	86	62	48	30.03	29.92	6	2	13	0.01
7/24/2009	99	81	72	70	63	49	81	61	21	29.98	29.83	9	1	20	0
7/25/2009	104	90	76	68	63	58	71	44	23	29.91	29.79	7	2	17	0
7/26/2009	102	85	75	65	67	60	91	57	32	29.92	29.81	15	2	25	0.42
7/27/2009	88	80	69	75	72	67	94	76	56	29.91	29.79	9	2	25	1.99
7/28/2009	95	81	71	76	72	69	96	78	46	29.84	29.69	7	1	11	0.03
7/29/2009	89	80	73	74	72	70	94	79	54	29.83	29.7	6	1	13	0.09
7/30/2009	87	77	69	72	70	67	96	79	56	29.95	29.71	28	1	29	0.99
7/31/2009	90	79	68	72	69	66	95	74	52	30.01	29.89	21	2	23	0.23
8/1/2009	93	77	70	79	73	69	97	88	58	29.99	29.83	20	1	24	0.42
8/2/2009	98	84	69	76	71	68	97	70	39	30	29.86	11	1	11	0.01
8/3/2009	99	86	74	71	65	57	85	54	29	29.95	29.83	14	2	14	0
8/4/2009	98	86	74	72	68	63	82	56	32	29.95	29.84	21	2	21	0
8/5/2009	100	87	72	74	69	63	84	57	30	29.97	29.85	13	2	15	0
8/6/2009	101	88	76	75	71	66	88	60	33	29.96	29.84	9	1	11	0
8/7/2009	100	88	74	72	68	63	87	54	33	29.93	29.82	16	2	19	0
8/8/2009	98	88	77	71	67	64	74	52	35	29.94	29.84	15	4	19	0
8/9/2009	98	87	77	72	69	66	78	57	37	29.98	29.85	16	5	22	0
8/10/2009	99	88	78	73	69	66	79	56	35	30.03	29.86	18	3	18	0
8/11/2009	94	87	77	73	70	66	69	58	46	30.03	29.93	16	3	19	0
8/12/2009	94	83	72	73	69	66	86	65	44	30.04	29.92	15	2	15	0
8/13/2009	92	81	68	73	67	63	86	64	42	30.01	29.87	12	1	15	0
8/14/2009	96	82	73	73	69	64	81	65	43	29.97	29.82	14	2	18	0
8/15/2009	99	87	74	72	67	63	85	55	33	29.89	29.75	18	3	19	0
8/16/2009	99	88	78	73	69	65	79	56	36	29.89	29.76	16	3	17	0
8/17/2009	99	87	74	73	68	64	83	54	33	29.93	29.8	14	2	17	0
8/18/2009	98	87	74	72	68	64	81	56	36	29.97	29.78	15	2	15	0
8/19/2009	100	88	74	72	68	61	86	54	31	29.86	29.66	22	4	22	0
8/20/2009	101	89	79	71	68	65	72	52	35	29.82	29.73	16	3	18	0
8/21/2009	87	79	68	74	69	63	91	72	58	30.01	29.82	14	3	19	0.35
8/22/2009	98	84	70	73	67	62	90	60	37	29.99	29.86	15	2	16	0.01
8/23/2009	100	84	67	72	67	62	89	60	36	29.93	29.81	17	2	17	0
8/24/2009	104	88	72	70	64	58	86	51	25	29.94	29.83	14	2	17	0
8/25/2009	102	88	74	68	65	62	75	48	30	29.93	29.81	20	2	27	0
8/26/2009	104	88	78	67	64	61	68	47	27	29.9	29.8	17	2	21	0
8/27/2009	93	80	72	73	68	63	92	69	39	29.97	29.83	16	2	21	0.06
8/28/2009	91	79	68	70	63	53	93	62	31	29.96	29.84	19	4	20	0
8/29/2009	91	75	56	62	58	51	87	58	37	29.97	29.83	18	2	19	0
8/30/2009	88	77	66	63	59	55	82	56	35	30.03	29.93	20	3	26	0
8/31/2009	87	75	61	66	61	54	88	64	40	30.13	29.99	14	2	19	0
9/1/2009	93	79	63	66	62	57	82	57	38	30.12	29.96	13	2	15	0
9/2/2009	98	83	68	67	62	60	79	52	30	30.04	29.86	19	2	19	0
9/3/2009	102	84	71	69	64	62	75	54	29	29.93	29.76	20	3	23	0
9/4/2009	88	76	66	69	66	63	95	73	44	29.96	29.84	15	2	17	1.41
9/5/2009	87	77	69	68	67	63	93	73	46	30.02	29.92	6	0	7	0
9/6/2009	92	80	65	69	66	63	93	65	39	30.04	29.91	13	1	13	0
9/7/2009	94	81	66	70	65	62	93	63	37	29.97	29.82	12	1	16	0
9/8/2009	93	82	67	71	65	63	88	60	38	29.9	29.76	17	2	25	0
9/9/2009	94	79	66	73	68	63	93	72	40	29.93	29.79	20	2	23	0.1
9/10/2009	90	78	67	73	69	65	96	76	46	29.97	29.86	20	1	21	0.04
9/11/2009	76	71	68	74	70	66	96	94	86	29.97	29.87	11	1	21	1.55
9/12/2009	72	70	68	70	68	67	96	95	92	29.9	29.74	14	4	15	2.33

Date	Temperature	Temperature	Temperature	DewpointHig	DewpointAvg	DewpointLow	HumidityHigh	HumidityAvg	HumidityLow	PressureMaxI	PressureMinI	WindSpeedM	WindSpeedA	GustSpeedM	Precipitation
	HighF	AvgF	LowF	hF	F	F				n	n	axMPH	vaMPH	axMPH	SumIn
9/13/2009	72	70	69	70	68	67	96	95	89	29.79	29.72	14	5	14	1.01
9/14/2009	71	68	66	68	66	65	96	94	89	29.86	29.77	15	5	16	0.17
9/15/2009	80	72	68	70	68	66	94	85	68	29.92	29.83	15	3	15	0
9/16/2009	79	73	67	69	67	64	94	82	69	29.89	29.83	18	5	23	0
9/17/2009	72	69	66	69	66	63	95	91	76	29.93	29.81	19	6	19	0.19
9/18/2009	78	73	70	69	67	66	92	84	71	30.02	29.91	13	3	14	0
9/19/2009	82	73	66	69	67	64	96	83	61	30.05	29.93	12	1	12	0
9/20/2009	90	76	62	71	66	60	96	74	43	29.97	29.81	13	1	13	0
9/21/2009	94	80	68	73	70	64	93	72	49	29.87	29.68	20	5	33	0.91
9/22/2009	68	64	56	67	59	54	96	85	69	30.12	29.86	20	3	20	0.07
9/23/2009	68	60	53	59	55	51	95	83	59	30.22	30.1	13	1	13	0
9/24/2009	70	58	50	58	53	48	96	84	54	30.18	30.1	10	1	17	0.01
9/25/2009	80	64	48	60	54	47	96	73	44	30.15	30.01	9	1	9	0
9/26/2009	91	72	56	70	62	54	95	75	40	30.08	29.87	12	1	12	0
9/27/2009	96	79	61	71	65	60	95	66	34	29.87	29.71	15	2	19	0
9/28/2009	80	74	58	68	54	42	84	52	26	30.08	29.75	21	5	22	0
9/29/2009	79	65	51	57	52	45	91	65	37	30.17	29.99	14	1	14	0
9/30/2009	86	71	58	71	63	54	94	78	56	30	29.8	16	3	20	0
10/1/2009	90	77	60	76	68	46	92	74	42	29.9	29.65	22	4	22	0.14
10/2/2009	76	62	46	50	42	35	90	53	25	30	29.86	14	2	14	0
10/3/2009	72	58	45	64	54	43	96	86	56	29.92	29.78	14	1	14	0.58
10/4/2009	68	64	59	67	63	58	97	96	94	29.88	29.7	10	2	11	0.2
10/5/2009	70	62	58	69	61	57	97	96	93	29.9	29.75	10	2	10	0.01
10/6/2009	85	73	63	77	68	52	97	87	64	29.97	29.69	23	4	23	0
10/7/2009	64	62	59	62	57	52	97	86	71	30.03	29.88	14	3	14	0
10/8/2009	90	78	63	76	72	62	98	81	57	29.89	29.63	26	4	30	0.02
10/9/2009	81	54	50	75	50	46	95	87	69	30.12	29.63	26	5	27	1.54
10/10/2009	56	52	50	49	47	46	87	83	76	30.18	30.09	8	2	10	0
10/11/2009	58	54	51	53	51	48	96	90	81	30.17	30.02	11	2	11	0.15
10/12/2009	62	58	53	61	57	52	97	95	91	30.06	29.94	6	1	10	0.02
10/13/2009	72	66	62	70	65	61	98	97	92	30.01	29.89	10	1	11	0.34
10/14/2009	88	76	68	78	72	68	98	87	64	29.92	29.71	13	1	13	0.01
10/15/2009	79	66	54	75	62	52	94	88	81	29.98	29.67	17	4	21	0
10/16/2009	69	57	50	53	50	48	95	80	51	30.26	29.97	16	3	16	0
10/17/2009	74	60	46	56	50	45	96	74	44	30.39	30.26	15	2	15	0.01
10/18/2009	73	58	44	56	51	42	95	77	54	30.36	30.14	18	2	18	0
10/19/2009	78	66	54	61	57	52	93	75	54	30.14	29.92	26	5	26	0.01
10/20/2009	79	69	56	62	58	53	91	71	49	29.98	29.83	27	5	27	0
10/21/2009	71	67	59	68	64	58	96	92	71	29.86	29.69	19	3	23	2.35
10/22/2009	60	55	45	58	49	42	96	81	58	29.9	29.72	22	4	23	0.89
10/23/2009	68	52	41	42	40	35	94	69	31	30.02	29.89	19	3	20	0.01
10/24/2009	76	57	38	53	44	36	96	68	34	29.99	29.78	18	3	23	0
10/25/2009	81	66	53	66	58	47	93	76	57	29.9	29.72	19	3	23	0.02
10/26/2009	60	54	51	58	49	45	92	85	73	30.1	29.89	18	4	18	0.11
10/27/2009	67	53	41	49	43	39	93	71	38	30.02	29.68	15	1	16	0
10/28/2009	75	60	48	71	56	44	92	86	76	29.7	29.52	17	3	20	0.02
10/29/2009	76	64	49	72	56	39	92	76	52	29.81	29.48	24	5	28	0.05
10/30/2009	64	51	39	49	42	35	95	74	35	30.02	29.76	18	1	18	0.08
10/31/2009	73	52	36	47	39	34	95	66	29	30.18	30.02	10	1	11	0.01
11/1/2009	75	54	37	51	43	36	95	70	33	30.19	30.07	16	1	17	0
11/2/2009	75	56	38	51	45	37	95	72	36	30.24	30.13	8	1	12	0
11/3/2009	76	56	40	54	47	39	96	76	41	30.31	30.17	6	0	8	0
11/4/2009	78	59	43	56	49	42	95	73	41	30.34	30.21	6	0	10	0.01
11/5/2009	77	59	42	57	50	40	95	75	42	30.37	30.21	11	1	11	0
11/6/2009	79	64	49	56	52	46	94	66	38	30.21	30.01	19	3	19	0
11/7/2009	74	64	55	60	56	52	91	78	59	30.09	29.96	16	2	18	0
11/8/2009	72	64	55	64	60	53	95	87	73	30.07	29.96	13	2	13	0
11/9/2009	74	65	53	64	60	51	95	85	60	30.17	30.03	13	1	13	0
11/10/2009	76	62	50	61	55	48	99	80	54	30.26	30.16	15	2	15	0
11/11/2009	73	59	47	58	52	45	99	82	55	30.27	30.13	11	1	12	0.01
11/12/2009	73	57	42	59	51	41	96	82	59	30.15	29.87	10	1	13	0
11/13/2009	76	62	51	60	55	49	95	79	55	29.87	29.7	18	2	19	0.01
11/14/2009	78	66	57	63	59	54	92	78	58	29.82	29.74	14	2	14	0
11/15/2009	80	66	58	66	61	55	95	84	54	29.97	29.77	13	2	16	0.04
11/16/2009	58	48	33	56	37	30	91	69	43	30.24	29.97	25	6	26	0
11/17/2009	61	44	32	34	31	27	92	65	33	30.21	30.07	21	3	21	0
11/18/2009	72	48	26	40	32	24	93	60	22	30.1	29.93	12	1	13	0

Date	Temperature	Temperature	Temperature	DewpointHig	DewpointAvg	DewpointLow	HumidityHigh	HumidityAvg	HumidityLow	PressureMaxI	PressureMinI	WindSpeedM	WindSpeedA	GustSpeedM	Precipitation
	HighF	AvgF	LowF	hF	F	F				n	n	axMPH	vaMPH	axMPH	SumIn
11/19/2009	72	58	41	59	49	34	90	75	58	30	29.89	17	2	20	0
11/20/2009	61	54	51	59	51	48	96	90	78	30.08	29.97	10	1	11	1.88
11/21/2009	55	54	53	53	52	51	96	95	93	30.04	29.94	5	0	6	0.06
11/22/2009	62	52	42	53	48	41	100	89	69	29.99	29.87	13	1	15	0
11/23/2009	73	55	37	59	50	36	100	83	56	30	29.84	17	2	18	0.02
11/24/2009	61	49	32	44	35	30	92	60	32	30.25	29.99	23	5	23	0
11/25/2009	65	44	27	40	30	25	94	67	23	30.28	30.15	14	1	14	0
11/26/2009	63	43	28	39	33	27	94	71	34	30.37	30.21	6	0	7	0
11/27/2009	71	52	34	43	38	32	92	62	27	30.22	29.98	17	1	17	0
11/28/2009	72	60	49	57	50	40	92	72	56	29.98	29.79	18	3	21	0
11/29/2009	66	56	45	62	52	39	94	87	77	30.12	29.8	22	4	22	0.02
11/30/2009	57	48	41	39	34	29	81	62	36	30.26	30.08	17	5	21	0
12/1/2009	46	40	34	40	37	32	94	87	58	30.09	29.66	15	2	19	0.14
12/2/2009	44	39	32	40	36	29	94	87	76	30.1	29.63	21	5	23	0.17
12/3/2009	43	36	29	30	23	18	84	60	39	30.34	30.1	21	5	25	0.02
12/4/2009	40	32	20	22	18	12	92	56	34	30.42	30.26	17	3	17	0.01
12/5/2009	49	34	17	30	24	15	92	69	46	30.27	30.01	19	4	20	0.07
12/6/2009	47	41	32	46	38	27	96	87	65	30.04	29.9	9	2	12	0.01
12/7/2009	47	40	36	46	38	35	100	94	91	30.18	29.97	14	4	14	0.01
12/8/2009	63	46	36	52	42	35	96	89	66	29.98	29.5	19	2	21	0
12/9/2009	49	29	22	41	17	12	86	61	42	30.16	29.75	20	5	21	0.02
12/10/2009	42	29	19	27	19	16	91	68	36	30.32	30.16	12	2	14	0.06
12/11/2009	46	41	33	36	29	25	79	64	55	30.28	30.16	11	2	11	0.02
12/12/2009	50	45	41	46	42	36	95	90	73	30.16	29.96	7	1	8	0.03
12/13/2009	78	54	32	54	44	31	96	75	29	30.06	29.86	14	1	14	0.01
12/14/2009	73	59	39	55	45	28	95	64	30	30.14	29.85	17	3	18	0
12/15/2009	43	35	28	27	23	19	72	62	49	30.51	30.14	19	5	19	0
12/16/2009	45	39	26	34	29	21	87	70	54	30.52	30.32	9	1	9	0
12/17/2009	59	44	33	39	35	30	92	74	44	30.32	30	10	1	10	0
12/18/2009	60	43	29	43	34	27	95	72	40	30.09	30	18	2	19	0
12/19/2009	55	41	26	36	31	23	90	71	41	30.27	30.08	18	2	20	0
12/20/2009	68	43	21	38	30	19	93	66	27	30.28	30.14	12	1	14	0
12/21/2009	66	54	38	48	41	32	83	64	44	30.16	29.93	16	2	18	0
12/22/2009	70	58	47	59	53	46	98	82	61	29.93	29.68	21	2	21	0
12/23/2009	74	63	50	61	56	45	91	77	51	29.7	29.49	17	2	18	0
12/24/2009	49	34	26	45	31	18	100	89	72	30.02	29.51	33	7	33	0.16
12/25/2009	42	28	14	24	18	11	91	67	35	30.1	30.02	10	1	14	0.1
12/26/2009	47	31	19	29	21	16	92	72	37	30.2	30.05	14	2	14	0.01
12/27/2009	49	35	20	29	24	18	91	68	43	30.41	30.19	14	2	15	0
12/28/2009	49	35	21	32	26	18	92	73	47	30.55	30.4	13	2	15	0.01
12/29/2009	36	30	24	33	28	22	95	92	85	30.44	30.22	5	0	5	0.11
12/30/2009	65	46	33	46	39	32	96	81	43	30.22	29.92	14	1	16	0.17
12/31/2009	48	40	32	44	37	28	95	90	82	30.47	29.95	16	3	20	0.01
1/1/2010	53	36	23	34	27	21	93	72	32	30.52	30.35	10	1	13	0.02
1/2/2010	54	37	21	33	27	19	93	70	39	30.39	30.18	13	2	14	0.01
1/3/2010	46	36	26	36	30	23	91	79	61	30.44	30.2	18	3	18	0
1/4/2010	38	30	22	27	23	19	90	76	62	30.56	30.44	17	4	18	0
1/5/2010	46	30	16	30	23	13	91	77	52	30.52	30.28	12	2	13	0
1/6/2010	52	40	27	46	36	24	93	84	73	30.29	29.94	18	2	19	0
1/7/2010	47	28	22	45	13	4	93	57	36	30.6	30.09	27	9	30	0.01
1/8/2010	29	20	8	7	4	2	82	51	35	30.7	30.56	24	5	24	0
1/9/2010	38	20	3	13	7	0	87	62	33	30.64	30.51	9	1	12	0
1/10/2010	47	26	7	18	13	3	88	62	30	30.71	30.51	15	1	15	0
1/11/2010	57	34	14	33	23	10	87	66	36	30.52	30.35	15	1	15	0
1/12/2010	59	37	20	33	26	17	92	69	33	30.52	30.37	9	1	9	0
1/13/2010	61	45	26	50	39	22	91	79	65	30.38	30.09	18	3	19	0
1/14/2010	53	51	48	50	48	45	96	91	84	30.1	29.99	11	3	12	0.02
1/15/2010	53	49	44	50	47	42	96	93	86	30.19	30.08	11	2	11	0.21
1/16/2010	56	48	38	48	44	36	95	87	59	30.1	29.96	16	3	18	0.24
1/17/2010	68	47	30	47	38	28	96	75	34	30.04	29.9	11	1	14	0.01
1/18/2010	74	56	41	55	48	39	94	77	43	29.98	29.81	16	3	16	0.01
1/19/2010	72	61	50	60	56	48	95	83	61	29.86	29.66	16	2	17	0
1/20/2010	71	60	49	63	55	37	97	84	46	29.69	29.46	13	1	16	0.01
1/21/2010	70	54	37	41	34	29	88	50	27	29.78	29.52	12	2	14	0
1/22/2010	76	58	35	56	44	32	93	66	31	29.78	29.51	26	4	29	0
1/23/2010	62	55	51	57	48	34	94	78	48	29.62	29.42	16	2	16	0.12
1/24/2010	56	48	33	41	34	30	90	60	41	29.9	29.49	20	3	22	0

Date	Temperature	Temperature	Temperature	DewpointHig	DewpointAvg	DewpointLow	HumidityHigh	HumidityAvg	HumidityLow	PressureMaxI	PressureMinI	WindSpeedM	WindSpeedA	GustSpeedM	Precipitation
	HighF	AvgF	LowF	hF	F	F				n	n	axMPH	vaMPH	axMPH	SumIn
1/25/2010	59	40	26	38	28	22	94	69	26	30.12	29.88	15	1	16	0
1/26/2010	61	43	24	34	28	21	92	61	31	30.29	30.12	13	2	13	0
1/27/2010	65	54	40	54	46	30	84	75	62	30.15	30.04	20	3	22	0
1/28/2010	57	54	42	55	52	41	95	92	84	30.14	29.83	18	5	22	1.49
1/29/2010	42	32	28	41	29	22	95	88	78	30.15	29.97	23	7	23	1.4
1/30/2010	32	28	24	26	23	19	88	80	75	30.3	30.15	21	6	25	0.01
1/31/2010	33	29	27	29	26	24	91	89	86	30.33	30.18	10	2	10	0
2/1/2010	47	38	30	41	35	28	93	88	78	30.2	30.01	11	2	12	0
2/2/2010	50	42	32	40	38	30	94	85	66	30.23	30.08	10	1	13	0
2/3/2010	44	40	31	42	38	29	100	93	91	30.19	29.96	16	3	18	0.34
2/4/2010	44	42	40	42	41	39	100	95	95	29.98	29.83	9	2	12	0.13
2/5/2010	59	46	36	47	42	34	97	87	59	30.02	29.87	13	2	14	0
2/6/2010	50	39	31	37	33	28	95	79	57	30.17	30.01	15	2	16	0.01
2/7/2010	42	37	29	40	35	27	95	90	82	30.13	29.89	11	2	12	0.04
2/8/2010	43	41	38	42	39	34	100	93	84	30.13	29.79	22	4	22	0.45
2/9/2010	42	33	25	34	22	14	88	66	41	30.39	30.13	21	5	21	0
2/10/2010	37	32	25	29	25	22	92	76	59	30.37	30.15	11	1	11	0
2/11/2010	35	32	32	32	31	29	100	93	78	30.16	29.97	7	1	10	0.31
2/12/2010	38	33	27	36	31	25	95	93	88	30.18	30.07	9	1	11	0.53
2/13/2010	61	41	25	48	37	24	96	86	57	30.11	29.89	14	2	17	0.21
2/14/2010	46	36	27	45	31	22	96	84	58	30.31	29.91	27	4	27	0.01
2/15/2010	47	34	24	23	19	13	87	59	28	30.35	30.22	24	4	24	0
2/16/2010	51	35	19	28	20	16	91	59	26	30.35	30.22	18	3	21	0
2/17/2010	57	36	18	28	23	15	90	63	29	30.34	30.18	10	1	11	0
2/18/2010	64	45	25	34	30	22	92	59	29	30.24	30.03	20	3	22	0
2/19/2010	56	51	44	52	44	32	88	78	58	30.06	29.94	18	4	22	0
2/20/2010	61	57	53	54	52	51	93	85	76	30	29.83	17	4	18	0
2/21/2010	72	56	40	58	48	34	94	77	35	29.93	29.69	24	5	24	0
2/22/2010	40	36	33	35	31	29	89	80	75	30.03	29.91	17	5	17	0.01
2/23/2010	38	33	30	32	30	28	94	89	76	30.2	30	18	4	19	0.19
2/24/2010	52	36	27	31	27	23	93	73	39	30.34	30.13	14	2	16	0.02
2/25/2010	58	45	29	42	33	26	90	64	41	30.13	29.83	24	4	28	0
2/26/2010	50	42	31	43	37	28	92	80	74	30.17	29.85	29	5	29	0
2/27/2010	64	44	26	40	30	24	95	65	25	30.2	30.03	19	2	19	0
2/28/2010	62	45	29	40	32	26	92	67	37	30.07	29.77	24	4	24	0
3/1/2010	53	44	38	45	41	34	97	91	64	30.17	29.67	23	6	23	0.5
3/2/2010	54	41	32	37	33	29	92	76	50	30.22	30.09	16	4	17	0.01
3/3/2010	62	44	27	41	35	26	95	73	43	30.17	30.05	12	1	12	0
3/4/2010	70	52	34	48	42	31	94	70	42	30.15	29.99	20	3	20	0
3/5/2010	68	58	45	51	46	42	94	68	46	30.14	30.01	22	5	24	0
3/6/2010	67	57	47	54	48	41	86	72	56	30.21	30.08	18	3	22	0
3/7/2010	58	53	51	52	51	49	96	91	73	30.13	30	12	3	13	0.55
3/8/2010	61	56	52	59	55	50	98	94	87	30	29.64	22	3	22	0.37
3/9/2010	76	59	45	53	43	40	95	60	28	29.72	29.57	18	2	20	0.23
3/10/2010	75	56	38	59	38	26	92	57	18	29.58	29.46	21	3	23	0.01
3/11/2010	65	50	32	41	37	30	92	63	35	29.83	29.57	17	3	23	0
3/12/2010	69	53	40	38	34	29	88	53	25	29.92	29.75	25	4	28	0
3/13/2010	71	52	34	41	36	30	87	58	29	29.92	29.74	17	2	18	0
3/14/2010	39	36	34	36	34	32	92	90	87	29.82	29.8	0	0	0	0
3/15/2010	61	54	47	46	45	43	86	71	55	30.25	29.97	10	5	18	0
3/16/2010	54	50	41	48	46	39	94	88	73	30.29	30.22	10	3	17	0.37
3/17/2010	67	51	33	48	40	32	96	70	38	30.25	30.08	7	2	14	0.01
3/18/2010	66	48	29	41	36	28	94	67	31	30.2	29.97	8	1	12	0
3/19/2010	74	57	40	53	46	35	90	69	46	29.98	29.76	22	4	24	0
3/20/2010	60	38	32	54	33	26	93	81	69	30.19	29.8	32	9	32	1.3
3/21/2010	55	43	32	29	25	21	85	51	30	30.16	30.01	22	6	30	0.06
3/22/2010	72	47	26	36	29	23	92	57	19	30.14	29.9	12	1	14	0
3/23/2010	74	54	43	41	36	34	72	52	29	29.92	29.83	14	3	21	0
3/24/2010	76	62	52	60	56	49	95	79	52	29.9	29.67	9	3	26	0.47
3/25/2010	64	51	40	48	41	36	88	70	42	30.06	29.88	18	5	22	0.09
3/26/2010	69	51	31	47	40	29	95	71	41	30.07	29.65	15	4	21	0
3/27/2010	75	63	50	53	44	37	85	55	27	29.99	29.65	21	5	27	0
3/28/2010	65	54	39	40	38	34	83	56	35	30.13	29.99	21	6	26	0
3/29/2010	76	54	31	44	37	29	94	59	25	30.13	29.88	17	2	17	0
3/30/2010	83	67	49	48	43	39	72	44	26	29.91	29.73	27	5	27	0
3/31/2010	88	71	55	56	50	43	70	50	30	29.83	29.71	19	6	22	0
4/1/2010	82	70	61	62	59	56	85	69	46	29.82	29.61	24	9	29	0

Date	Temperature	Temperature	Temperature	DewpointHig	DewpointAvg	DewpointLow	HumidityHigh	HumidityAvg	HumidityLow	PressureMaxI	PressureMinI	WindSpeedM	WindSpeedA	GustSpeedM	Precipitation
	HighF	AvgF	LowF	hF	F	F				n	n	axMPH	vaMPH	axMPH	SumIn
4/2/2010	81	71	57	64	49	24	89	52	22	29.85	29.56	19	4	21	0.04
4/3/2010	80	60	33	45	34	26	86	44	16	29.99	29.83	12	2	17	0
4/4/2010	83	72	65	67	63	45	89	74	46	29.92	29.8	16	5	21	0
4/5/2010	84	74	67	68	66	63	90	76	56	29.95	29.79	18	6	26	0
4/6/2010	85	73	64	66	62	58	82	69	45	29.82	29.57	23	8	25	0
4/7/2010	76	65	50	63	44	32	85	51	21	30.08	29.63	22	6	27	0
4/8/2010	68	52	36	38	33	28	84	53	26	30.18	30.01	11	3	17	0
4/9/2010	76	56	34	42	36	31	92	55	21	30.14	29.97	15	3	21	0
4/10/2010	77	61	46	58	52	39	90	72	51	30.12	30	22	4	22	0
4/11/2010	70	63	56	61	58	55	94	83	72	30.16	30.07	9	3	13	0
4/12/2010	79	66	53	62	54	48	96	70	38	30.13	30	17	3	19	0
4/13/2010	79	67	52	57	52	48	92	62	37	30.09	29.97	22	4	22	0
4/14/2010	78	68	56	60	58	53	91	72	51	30.18	30.05	18	3	18	0
4/15/2010	75	68	59	63	61	56	94	80	61	30.15	30.04	13	3	21	0.09
4/16/2010	72	66	62	64	62	60	95	87	69	30.12	29.96	13	3	17	0.39
4/17/2010	65	63	60	64	62	58	96	95	93	29.97	29.83	13	2	16	0.16
4/18/2010	63	58	52	59	56	50	96	94	86	30.06	29.86	11	2	15	0.37
4/19/2010	61	55	50	53	51	48	95	86	71	30.11	30.01	9	3	11	0.01
4/20/2010	71	61	54	56	54	52	95	78	55	30.06	29.88	7	1	10	0
4/21/2010	80	67	51	63	57	49	96	74	50	29.89	29.7	12	3	18	0
4/22/2010	70	65	58	66	62	56	95	89	81	29.73	29.51	14	3	19	0.02
4/23/2010	82	71	61	65	56	44	95	64	30	29.62	29.49	14	2	20	0.09
4/24/2010	80	66	52	56	50	46	93	62	33	29.7	29.48	16	3	21	0.38
4/25/2010	78	65	52	51	48	44	88	56	31	29.82	29.69	20	4	22	0
4/26/2010	76	61	46	55	49	42	95	46	45	29.96	29.76	18	4	25	0
4/27/2010	73	58	41	45	41	38	92	58	28	30.08	29.94	13	3	20	0
4/28/2010	81	65	40	55	48	38	95	60	36	29.99	29.72	18	5	24	0
4/29/2010	83	73	62	66	61	55	84	68	53	29.72	29.39	20	8	27	0
4/30/2010	79	76	69	69	61	51	77	62	39	29.52	29.38	16	6	20	0.01
5/1/2010	75	66	53	59	49	43	84	54	37	29.61	29.48	12	3	16	0.01
5/2/2010	84	68	54	54	46	35	89	54	18	29.68	29.6	20	2	20	0
5/3/2010	80	59	41	60	48	38	91	70	32	30	29.77	10	2	21	0.12
5/4/2010	91	68	43	60	49	42	96	60	22	30.01	29.72	9	2	20	0.01
5/5/2010	91	76	59	62	54	47	85	49	30	29.8	29.73	10	2	16	0
5/6/2010	89	75	54	65	59	52	95	64	35	29.79	29.64	18	4	22	0
5/7/2010	82	74	64	71	61	52	88	65	50	30.08	29.65	15	5	22	0
5/8/2010	74	65	53	51	41	34	64	42	27	30.3	30.08	14	5	22	0
5/9/2010	67	64	61	54	50	46	75	61	50	30.13	29.97	15	5	19	0
5/10/2010	89	77	61	71	66	53	91	72	53	29.97	29.62	22	6	34	0
5/11/2010	90	80	72	73	69	66	87	71	50	29.8	29.65	20	6	25	0
5/12/2010	84	79	74	70	68	64	83	69	53	29.73	29.67	19	6	24	0
5/13/2010	84	76	67	70	67	64	91	75	54	29.98	29.7	16	4	20	0.05
5/14/2010	76	68	62	70	64	60	96	88	73	30.13	29.95	19	4	30	1.29
5/15/2010	79	68	60	67	62	58	96	85	60	30.09	29.87	16	2	19	0.05
5/16/2010	85	70	59	69	64	58	96	82	57	30	29.85	11	1	22	0.42
5/17/2010	87	69	61	72	64	58	96	86	54	30.04	29.87	14	1	26	0.72
5/18/2010	82	69	57	69	63	56	97	83	61	29.98	29.78	11	2	17	0.01
5/19/2010	89	78	68	70	68	66	94	74	51	29.79	29.58	16	4	25	0
5/20/2010	89	80	70	74	70	64	91	74	51	29.82	29.64	11	3	17	0
5/21/2010	90	77	64	73	68	62	95	75	53	29.89	29.78	13	2	15	0
5/22/2010	90	79	72	72	70	68	92	74	55	29.85	29.69	18	5	24	0
5/23/2010	90	81	74	73	71	69	86	71	54	29.85	29.75	18	5	25	0
5/24/2010	88	79	71	71	68	65	88	70	49	29.88	29.75	16	5	21	0
5/25/2010	85	77	70	71	68	66	90	75	56	29.92	29.78	10	3	17	0
5/26/2010	90	77	64	69	64	59	95	68	36	29.98	29.87	7	1	15	0
5/27/2010	91	78	61	70	64	58	93	66	38	29.99	29.86	9	1	12	0
5/28/2010	92	79	64	70	66	62	95	67	39	29.92	29.76	9	1	15	0
5/29/2010	94	80	64	71	66	59	94	66	31	29.8	29.66	9	1	14	0
5/30/2010	94	80	66	70	67	62	89	67	43	29.81	29.7	7	1	9	0
5/31/2010	94	80	67	70	67	64	91	67	39	29.91	29.78	9	2	14	0
6/1/2010	95	84	71	70	65	58	81	54	30	29.89	29.7	12	3	16	0
6/2/2010	94	79	67	74	68	64	93	71	47	29.76	29.58	10	2	22	0.17
6/3/2010	84	76	66	71	68	64	95	78	59	29.75	29.6	9	2	13	0.01
6/4/2010	80	70	66	71	67	64	96	92	71	29.76	29.69	3	0	4	0.01
6/5/2010	99	85	67	72	68	63	92	60	33	29.74	29.63	11	2	17	0
6/6/2010	94	84	74	76	73	70	94	72	48	29.88	29.71	11	2	18	0
6/7/2010	92	84	75	78	74	71	90	73	52	29.93	29.79	10	2	16	0

Date	Temperature	Temperature	Temperature	DewpointHig	DewpointAvg	DewpointLow	HumidityHigh	HumidityAvg	HumidityLow	PressureMaxI	PressureMinI	WindSpeedM	WindSpeedA	GustSpeedM	Precipitation
	HighF	AvgF	LowF	hF	F	F				n	n	axMPH	vaMPH	axMPH	SumIn
6/8/2010	92	82	73	75	72	65	94	73	45	29.9	29.77	17	4	21	0
6/9/2010	85	79	74	75	72	70	91	82	67	29.89	29.77	9	2	13	0.01
6/10/2010	93	83	73	77	74	70	93	75	57	29.84	29.65	14	4	19	0
6/11/2010	94	84	76	75	73	70	85	71	51	29.83	29.72	17	6	23	0
6/12/2010	94	86	79	75	73	72	84	68	50	29.9	29.81	17	7	22	0
6/13/2010	96	87	80	75	73	70	83	65	45	29.91	29.78	19	6	23	0
6/14/2010	96	86	76	74	72	70	89	65	43	29.88	29.69	16	5	22	0
6/15/2010	96	84	71	72	68	65	86	62	40	29.97	29.83	13	3	21	0
6/16/2010	97	86	74	73	70	67	88	62	40	29.99	29.85	15	4	18	0
6/17/2010	97	86	76	73	71	66	85	62	40	29.94	29.83	18	6	21	0
6/18/2010	97	87	77	74	72	70	82	63	42	29.93	29.81	15	4	23	0
6/19/2010	98	87	76	73	71	69	80	61	39	29.98	29.86	15	3	20	0
6/20/2010	98	87	74	73	70	66	89	60	36	29.96	29.82	12	3	17	0
6/21/2010	99	86	71	71	68	63	87	60	36	29.95	29.82	13	3	18	0
6/22/2010	99	87	73	73	69	66	90	59	35	29.95	29.86	13	3	18	0
6/23/2010	99	87	73	74	69	65	88	58	34	29.98	29.87	14	2	19	0
6/24/2010	96	84	72	75	71	68	89	67	49	30	29.88	11	2	19	0
6/25/2010	92	81	76	76	72	69	87	75	54	29.98	29.83	12	2	14	0.05
6/26/2010	98	88	76	73	71	67	88	60	38	29.9	29.7	15	4	20	0
6/27/2010	99	88	76	72	70	66	82	57	36	29.77	29.63	15	4	18	0
6/28/2010	90	82	75	74	71	68	89	70	55	29.86	29.71	15	3	21	0.02
6/29/2010	88	78	73	74	72	69	95	84	58	29.95	29.84	18	4	19	0.12
6/30/2010	88	78	74	76	73	71	95	86	60	29.98	29.91	14	4	23	1.27
7/1/2010	76	75	75	72	72	72	92	91	90	29.99	29.99	2	0	4	0
7/2/2010	82	76	74	77	74	72	96	93	82	30	29.85	10	3	12	0.95
7/3/2010	90	80	75	78	75	72	96	84	60	29.91	29.8	15	4	19	0
7/4/2010	92	84	77	76	74	72	89	74	53	29.85	29.74	14	4	22	0
7/5/2010	93	83	74	74	72	70	91	71	50	29.83	29.72	9	3	18	0
7/6/2010	92	82	72	76	72	69	95	73	49	29.86	29.75	14	2	18	0.01
7/7/2010	93	82	72	76	73	69	94	74	51	29.91	29.79	10	2	17	0
7/8/2010	87	77	74	77	74	72	95	90	66	30	29.91	15	1	17	0.41
7/9/2010	88	77	73	77	74	72	96	91	64	30.02	29.94	18	1	18	0.53
7/10/2010	93	81	73	79	75	72	97	83	53	30.01	29.86	10	1	10	0
7/11/2010	95	86	77	76	73	68	91	67	43	29.88	29.69	17	3	17	0
7/12/2010	93	84	77	76	74	71	89	71	54	29.77	29.66	18	3	18	0
7/13/2010	93	85	79	77	75	74	87	72	55	29.82	29.7	17	3	17	0
7/14/2010	96	86	79	76	74	72	86	70	47	29.93	29.82	17	5	19	0
7/15/2010	97	86	75	77	73	69	92	67	42	29.99	29.84	14	3	14	0
7/16/2010	98	86	75	75	72	66	85	64	36	29.97	29.84	8	1	13	0
7/17/2010	101	88	74	75	71	67	83	59	35	29.96	29.83	9	1	10	0
7/18/2010	99	88	75	74	71	68	81	59	41	29.92	29.81	11	2	13	0
7/19/2010	96	86	74	76	73	70	90	67	47	29.91	29.8	14	2	19	0
7/20/2010	96	86	77	74	72	67	88	65	44	29.95	29.86	15	3	19	0
7/21/2010	96	86	75	75	71	67	91	64	39	30	29.89	13	3	17	0
7/22/2010	96	86	75	76	73	70	92	67	45	29.98	29.82	14	4	18	0
7/23/2010	93	83	78	78	75	72	90	78	56	29.96	29.87	15	2	19	0.05
7/24/2010	94	83	72	75	71	67	93	71	45	30	29.89	10	2	15	0
7/25/2010	98	85	71	73	68	62	88	60	32	30	29.89	14	2	25	0
7/26/2010	95	79	71	71	68	65	94	71	40	29.97	29.83	14	2	21	0.44
7/27/2010	90	78	70	75	72	68	96	84	57	30	29.87	13	2	18	0.06
7/28/2010	93	80	72	78	73	70	96	82	52	30.05	29.95	17	3	21	0.29
7/29/2010	94	82	70	74	70	64	95	70	37	30.12	29.95	12	2	17	0
7/30/2010	97	85	72	74	70	67	92	62	38	29.99	29.8	13	2	18	0
7/31/2010	103	89	77	72	67	54	73	53	21	29.86	29.73	9	2	14	0
8/1/2010	104	89	74	70	65	55	76	47	21	29.84	29.73	11	2	12	0
8/2/2010	103	89	73	69	65	61	70	47	28	29.92	29.81	12	2	15	0
8/3/2010	100	89	73	73	68	66	80	53	35	29.98	29.85	14	2	16	0
8/4/2010	100	90	79	76	72	68	80	57	38	29.94	29.78	11	2	15	0
8/5/2010	103	91	76	73	71	68	80	54	34	29.86	29.7	9	2	13	0
8/6/2010	105	90	75	78	70	67	90	55	30	29.86	29.71	12	2	22	0.79
8/7/2010	100	87	74	77	73	69	96	67	38	29.84	29.71	12	2	17	0
8/8/2010	99	89	79	75	72	68	80	57	41	29.83	29.72	11	3	16	0
8/9/2010	100	89	79	76	71	68	79	57	38	29.87	29.74	13	2	15	0
8/10/2010	100	89	77	74	70	67	80	55	36	29.9	29.78	12	2	16	0
8/11/2010	102	88	73	76	71	68	86	60	37	29.87	29.74	10	1	17	0
8/12/2010	102	89	73	74	70	68	85	58	35	29.81	29.64	11	1	12	0
8/13/2010	101	90	78	72	70	66	78	53	34	29.76	29.64	8	2	18	0



Date	Temperature	Temperature	Temperature	DewpointHig	DewpointAvg	DewpointLow	HumidityHigh	HumidityAvg	HumidityLow	PressureMaxI	PressureMinI	WindSpeedM	WindSpeedA	GustSpeedM	Precipitation
	HighF	AvgF	LowF	hF	F	F				n	n	axMPH	vaMPH	axMPH	SumIn
8/14/2010	102	91	79	75	72	68	81	55	36	29.82	29.71	8	3	22	0
8/15/2010	103	92	81	76	72	68	78	54	36	29.92	29.78	7	2	15	0
8/16/2010	102	87	75	78	72	68	84	63	36	29.92	29.78	12	2	16	0.07
8/17/2010	101	88	75	76	73	70	93	64	40	29.88	29.74	9	1	16	0
8/18/2010	97	84	75	77	73	70	93	71	47	29.9	29.79	10	2	15	0.55
8/19/2010	99	86	74	78	73	70	96	69	42	29.86	29.7	10	1	12	0
8/20/2010	100	90	79	75	71	66	83	57	34	29.79	29.65	16	5	25	0
8/21/2010	103	90	80	73	68	62	75	51	27	29.89	29.75	13	4	16	0
8/22/2010	88	84	80	72	70	68	78	64	52	29.9	29.84	13	1	13	0
8/23/2010	108	93	77	69	65	59	66	43	23	29.83	29.69	9	2	13	0
8/24/2010	97	85	72	76	69	66	81	62	38	29.94	29.74	20	4	21	0
8/25/2010	82	75	70	70	67	65	91	77	67	30.06	29.94	9	3	12	0.05
8/26/2010	91	80	71	68	63	57	82	57	40	30.08	29.93	9	2	12	0
8/27/2010	93	78	62	65	60	54	92	58	31	30	29.84	12	2	16	0
8/28/2010	95	77	55	63	56	50	87	53	26	29.91	29.75	13	2	15	0
8/29/2010	96	81	64	70	63	55	79	57	39	29.86	29.77	8	2	20	0
8/30/2010	98	87	77	75	72	68	88	62	39	29.96	29.82	17	4	23	0
8/31/2010	98	87	78	75	73	69	88	65	40	29.96	29.8	13	4	17	0
9/1/2010	98	85	76	75	73	70	92	70	42	29.88	29.69	20	4	25	0.13
9/2/2010	82	75	70	75	71	68	96	88	71	29.96	29.76	16	2	31	2.05
9/3/2010	83	74	61	74	60	50	94	64	35	30.13	29.92	23	6	23	0.01
9/4/2010	87	70	56	61	55	52	94	64	33	30.12	29.92	7	1	14	0
9/5/2010	91	76	60	71	63	57	93	67	40	29.94	29.75	11	2	17	0
9/6/2010	93	81	68	74	70	63	88	68	50	29.85	29.74	15	4	19	0
9/7/2010	78	74	72	73	72	70	96	93	82	29.98	29.83	20	4	26	2.66
9/8/2010	90	79	73	76	73	70	96	84	58	29.83	29.7	23	7	30	1.32
9/9/2010	92	84	78	77	75	72	89	76	56	29.81	29.67	15	4	18	0
9/10/2010	92	84	76	77	74	72	90	74	57	29.79	29.68	12	4	20	0
9/11/2010	95	84	76	78	74	71	85	73	54	29.89	29.74	10	2	14	0
9/12/2010	94	84	74	78	73	71	94	73	48	30.02	29.89	10	1	13	0
9/13/2010	90	83	75	77	74	72	93	77	57	30.02	29.89	9	2	12	0
9/14/2010	93	83	73	77	73	69	94	74	51	29.96	29.84	9	2	13	0
9/15/2010	92	82	70	75	69	67	93	68	46	29.94	29.8	11	2	15	0
9/16/2010	92	82	73	75	71	68	91	71	46	29.93	29.82	9	1	14	0
9/17/2010	91	80	68	72	69	65	92	71	48	29.97	29.86	8	1	12	0
9/18/2010	90	79	67	73	68	65	94	72	48	30.01	29.91	11	2	15	0
9/19/2010	90	78	64	73	68	62	94	73	50	30.05	29.94	14	2	14	0
9/20/2010	87	77	63	70	67	61	95	73	50	29.99	29.84	14	2	17	0
9/21/2010	86	76	67	72	69	65	95	79	59	29.9	29.79	11	2	18	0
9/22/2010	88	77	70	74	70	68	95	82	58	29.94	29.82	17	3	24	0.06
9/23/2010	89	80	74	74	71	68	90	76	50	29.93	29.83	19	5	24	0.01
9/24/2010	90	80	73	74	72	69	91	77	54	30.06	29.92	9	2	14	0
9/25/2010	76	72	67	72	69	65	95	90	83	30.09	29.91	10	1	14	1.43
9/26/2010	75	67	56	68	60	50	97	80	43	30.01	29.92	16	3	19	0.01
9/27/2010	74	60	49	54	50	47	94	72	41	30.05	29.91	12	2	14	0
9/28/2010	84	65	45	60	54	44	96	72	39	29.95	29.77	13	1	13	0
9/29/2010	84	68	51	63	56	50	98	71	37	29.84	29.72	10	1	12	0
9/30/2010	84	66	50	63	56	48	96	75	44	29.97	29.82	10	2	17	0
10/1/2010	80	69	56	60	55	52	86	63	38	30.1	29.98	9	2	13	0
10/2/2010	81	66	51	57	52	49	94	67	37	30.12	30.03	15	2	18	0
10/3/2010	68	60	47	56	47	43	89	63	47	30.31	30.12	12	4	17	0
10/4/2010	72	58	46	52	45	41	94	66	34	30.33	30.19	13	1	13	0
10/5/2010	75	58	40	49	43	38	93	63	32	30.34	30.22	10	2	14	0
10/6/2010	81	59	38	50	44	36	94	63	27	30.33	30.16	7	1	8	0
10/7/2010	85	62	42	56	46	40	93	62	26	30.23	30.08	12	1	12	0
10/8/2010	85	64	42	54	45	39	92	57	23	30.15	30	10	1	16	0
10/9/2010	86	67	48	59	49	43	84	55	31	30.07	29.93	7	1	13	0
10/10/2010	84	70	52	64	56	46	88	62	45	29.96	29.77	13	2	18	0
10/11/2010	85	73	58	66	60	54	93	68	37	29.89	29.77	9	2	17	0
10/12/2010	80	66	52	56	53	49	92	66	40	30.1	29.88	16	3	20	0
10/13/2010	78	65	53	60	52	42	88	65	40	30.27	30.09	19	3	21	0
10/14/2010	74	58	37	46	40	35	92	56	26	30.34	30.16	15	2	15	0
10/15/2010	84	60	40	50	44	37	91	60	26	30.17	30.02	6	1	12	0
10/16/2010	84	62	39	52	42	36	91	55	22	30.12	30.01	13	1	13	0
10/17/2010	81	64	49	59	52	40	90	67	40	30.11	29.94	11	1	12	0
10/18/2010	85	70	56	65	58	52	93	69	40	29.96	29.81	12	2	18	0
10/19/2010	86	73	60	64	60	55	87	66	42	29.95	29.81	9	1	13	0

Date	Temperature HighF	Temperature AvgF	Temperature LowF	DewpointHig hF	DewpointAvg F	DewpointLow F	HumidityHigh	HumidityAvg	HumidityLow	PressureMaxI n	PressureMinI n	WindSpeedM axMPH	WindSpeedA vgMPH	GustSpeedM axMPH	Precipitation SumIn
10/20/2010	83	70	59	65	61	57	96	77	51	30.04	29.91	9	1	11	0.03
10/21/2010	84	69	54	67	60	52	95	75	50	30.01	29.83	17	2	17	0
10/22/2010	83	74	67	68	64	62	91	72	51	29.92	29.8	18	5	24	0
10/23/2010	76	66	58	69	62	56	95	88	72	29.94	29.75	17	2	19	1.02
10/24/2010	86	70	55	68	59	49	96	72	29	29.87	29.68	10	2	18	0.01
10/25/2010	92	77	55	66	60	48	85	59	32	29.69	29.3	24	5	28	0
10/26/2010	79	75	68	65	62	50	67	62	51	29.52	29.37	17	4	18	0
10/27/2010	84	64	47	66	49	36	92	63	37	30.21	29.74	8	3	19	0
10/28/2010	69	58	42	36	34	30	76	42	25	30.48	30.22	12	4	22	0
10/29/2010	70	49	32	42	34	29	92	62	27	30.44	30.17	4	1	9	0
10/30/2010	83	61	37	45	38	30	79	47	24	30.17	29.88	8	2	16	0
10/31/2010	90	69	45	52	45	37	76	44	26	29.89	29.77	6	2	13	0
11/1/2010	74	64	55	54	50	44	79	61	44	30.09	29.86	7	3	18	0
11/2/2010	58	54	53	52	48	42	93	81	62	30.09	29.98	18	6	23	0.62
11/3/2010	69	56	48	52	42	31	93	64	25	30.15	29.99	18	5	21	0.16
11/4/2010	64	55	41	40	33	27	63	44	27	30.28	30.14	20	6	25	0
11/5/2010	62	45	29	35	30	26	90	61	28	30.34	30.19	10	2	13	0
11/6/2010	68	48	30	39	34	28	94	63	31	30.38	30.27	11	2	14	0
11/7/2010	71	54	33	45	38	30	89	57	33	30.35	30.12	14	2	19	0
11/8/2010	76	62	47	54	50	44	93	67	42	30.12	29.88	16	3	19	0
11/9/2010	76	64	52	57	52	49	93	67	42	29.89	29.75	22	4	25	0
11/10/2010	78	64	53	61	56	51	95	76	49	29.99	29.83	10	1	13	0
11/11/2010	78	68	60	64	62	57	95	81	55	30.11	29.99	12	3	16	0
11/12/2010	80	64	47	68	57	40	94	79	47	30.25	29.96	19	5	24	0.2
11/13/2010	59	47	33	40	38	31	92	73	44	30.32	30.12	13	3	16	0
11/14/2010	60	43	28	44	36	26	94	78	47	30.14	29.88	12	1	15	0
11/15/2010	62	49	33	52	44	31	94	84	65	29.88	29.57	9	2	14	0
11/16/2010	67	52	41	44	40	36	90	66	36	29.96	29.78	16	3	21	0.01
11/17/2010	71	57	44	44	39	36	74	54	30	30.33	29.8	23	6	25	0
11/18/2010	59	44	31	37	34	28	91	70	40	30.44	30.26	13	2	16	0
11/19/2010	69	49	27	42	35	25	100	64	32	30.25	30.01	15	2	19	0
11/20/2010	75	60	44	59	52	37	93	74	54	30.08	29.92	15	3	20	0
11/21/2010	81	72	64	65	63	59	91	75	54	29.96	29.82	20	6	27	0
11/22/2010	84	74	66	65	62	59	86	69	45	29.89	29.77	13	3	18	0
11/23/2010	76	66	56	66	54	41	94	68	36	30	29.82	8	2	13	0
11/24/2010	84	76	69	66	64	61	87	68	48	29.82	29.59	25	6	27	0
11/25/2010	41	38	30	33	24	15	86	57	34	30.21	29.87	23	7	23	0
11/26/2010	53	37	24	22	18	14	80	51	22	30.34	30.2	14	2	14	0
11/27/2010	62	40	19	29	21	16	88	53	19	30.3	30.08	12	1	13	0
11/28/2010	67	53	36	55	40	20	80	61	45	30.08	29.67	30	5	30	0
11/29/2010	70	62	50	59	40	22	91	50	23	30.02	29.65	25	4	26	0
11/30/2010	52	45	35	29	20	13	56	38	22	30.34	30.01	22	8	24	0
12/1/2010	65	36	19	27	19	13	85	55	20	30.33	30.13	14	0	14	0
12/2/2010	71	51	36	38	31	22	83	50	27	30.19	30.07	14	1	16	0
12/3/2010	77	55	30	51	41	27	91	64	32	30.13	29.92	16	2	20	0
12/4/2010	66	55	41	48	37	28	89	54	34	30.32	29.87	27	5	27	0
12/5/2010	49	39	27	28	24	20	76	56	36	30.51	30.31	16	4	16	0
12/6/2010	50	34	22	24	20	17	89	61	31	30.57	30.29	9	1	9	0
12/7/2010	59	41	22	32	25	17	84	57	34	30.29	30	21	3	21	0.01
12/8/2010	54	42	31	35	32	26	86	67	46	30.38	30.2	17	2	17	0
12/9/2010	68	49	33	38	34	29	88	61	33	30.24	29.93	20	3	22	0
12/10/2010	70	50	30	46	37	26	92	65	32	30	29.76	13	1	15	0
12/11/2010	62	53	42	46	33	18	86	49	24	30.25	29.69	25	6	25	0
12/12/2010	47	37	24	19	16	14	65	44	27	30.42	30.24	19	5	19	0
12/13/2010	60	37	17	24	18	11	81	51	23	30.35	30.09	14	1	17	0
12/14/2010	74	51	31	41	30	19	63	48	26	30.09	29.75	20	2	20	0
12/15/2010	53	46	43	45	40	37	91	79	61	29.76	29.67	7	0	7	0
12/16/2010	65	47	36	46	32	26	74	58	40	30.03	29.55	15	6	25	0
12/17/2010	50	42	30	30	28	24	81	57	39	30.22	30.03	10	5	19	0
12/18/2010	52	37	21	33	25	19	92	64	36	30.24	30.01	9	1	14	0
12/19/2010	65	48	26	42	32	20	81	57	37	30.04	29.82	23	3	23	0
12/20/2010	83	61	48	53	48	39	89	64	29	29.84	29.69	13	2	21	0
12/21/2010	88	65	48	49	43	38	79	49	21	30.02	29.79	14	2	14	0
12/22/2010	57	49	40	40	37	34	86	64	50	30.29	30.02	17	4	17	0
12/23/2010	51	48	44	37	32	27	62	55	46	30.29	30.07	11	4	12	0
12/24/2010	50	45	36	41	38	33	93	78	54	30.27	30.02	16	5	19	0.17
12/25/2010	40	34	24	33	27	21	92	77	58	30.48	30.26	19	6	22	0.03

Date	Temperature	Temperature	Temperature	DewpointHig	DewpointAvg	DewpointLow	HumidityHigh	HumidityAvg	HumidityLow	PressureMaxI	PressureMinI	WindSpeedM	WindSpeedA	GustSpeedM	Precipitation
	HighF	AvgF	LowF	hF	F	F				n	n	axMPH	vaMPH	axMPH	SumIn
12/26/2010	44	30	20	27	23	18	90	78	49	30.48	30.29	13	2	13	0.14
12/27/2010	52	38	23	38	30	21	92	75	45	30.31	30.15	20	2	22	0.05
12/28/2010	49	44	39	48	43	36	96	94	88	30.2	29.93	9	2	11	0
12/29/2010	71	61	49	60	56	48	97	84	58	29.93	29.52	19	3	19	0
12/30/2010	69	59	51	60	55	49	95	86	65	29.6	29.45	16	2	21	0
12/31/2010	65	57	47	61	37	15	94	53	21	29.95	29.45	22	6	24	0
1/1/2011	42	33	19	26	18	12	84	57	29	30.37	29.96	15	3	18	0.38
1/2/2011	48	30	14	24	18	12	89	65	34	30.45	30.25	9	1	11	0
1/3/2011	61	45	31	44	32	21	82	60	37	30.25	30.01	20	2	28	0
1/4/2011	58	45	32	47	38	30	95	77	44	30.13	29.97	14	1	14	0
1/5/2011	62	45	29	37	31	25	93	64	31	30.07	29.94	18	2	18	0
1/6/2011	63	42	25	35	28	22	89	64	31	30.16	30	11	1	12	0
1/7/2011	67	45	27	36	30	24	89	62	27	29.97	29.77	6	1	11	0
1/8/2011	55	40	25	32	26	22	92	62	35	30.02	29.8	14	3	16	0
1/9/2011	46	37	30	37	34	26	94	91	46	29.96	29.75	18	4	19	1.44
1/10/2011	37	32	30	33	30	28	95	91	84	30.41	29.95	17	4	21	0.01
1/11/2011	35	26	17	28	15	11	88	64	42	30.71	30.41	18	5	22	0
1/12/2011	36	25	14	19	14	11	90	65	41	30.86	30.67	14	2	14	0
1/13/2011	39	31	26	20	18	16	75	60	41	30.69	30.4	10	2	11	0
1/14/2011	48	41	27	41	32	20	83	71	53	30.4	30.22	11	2	15	0
1/15/2011	46	43	40	44	40	37	96	91	81	30.29	30.11	4	0	5	0.09
1/16/2011	47	45	44	46	44	42	96	95	92	30.11	29.95	12	2	12	0.08
1/17/2011	60	48	44	50	45	42	96	90	69	29.96	29.59	15	2	15	0
1/18/2011	59	49	33	48	43	30	97	83	59	30.07	29.65	17	4	19	0.01
1/19/2011	61	44	28	46	37	26	100	80	55	30.08	29.78	17	2	20	0
1/20/2011	54	36	24	51	30	19	92	77	58	30.32	29.78	28	7	30	0.01
1/21/2011	45	29	14	26	20	11	92	72	42	30.29	29.99	13	2	13	0
1/22/2011	62	41	19	34	26	17	90	61	31	30.11	29.8	20	3	21	0
1/23/2011	49	41	27	35	31	22	85	67	51	30.13	29.83	20	3	20	0
1/24/2011	55	35	17	31	24	14	91	70	37	30.12	29.97	14	2	17	0
1/25/2011	51	38	25	36	28	22	90	69	41	30.23	30.08	14	3	15	0
1/26/2011	59	40	20	36	28	18	92	67	31	30.23	30.14	11	1	11	0
1/27/2011	67	39	26	34	26	22	89	65	23	30.23	30.06	11	1	18	0
1/28/2011	76	54	32	35	29	23	76	42	19	30.1	29.95	11	1	14	0
1/29/2011	78	57	32	58	42	26	91	60	30	29.98	29.82	17	3	17	0.05
1/30/2011	66	54	36	61	46	32	96	76	44	30.04	29.87	14	3	17	0.01
1/31/2011	58	42	31	50	38	29	92	85	66	30.02	29.81	19	2	23	0.05
2/1/2011	38	20	13	35	15	6	92	80	69	30.5	29.83	33	12	34	0.1
2/2/2011	18	14	11	9	6	4	75	69	63	30.68	30.41	20	8	21	0
2/3/2011	20	17	14	13	8	5	87	66	63	30.66	30.42	15	6	17	0
2/4/2011	34	23	15	20	16	11	92	77	53	30.43	30.05	17	2	18	0.19
2/5/2011	61	35	14	35	23	10	90	67	33	30.05	29.78	11	1	12	0.03
2/6/2011	57	43	28	42	32	24	92	68	39	30.17	29.73	20	5	22	0.14
2/7/2011	49	38	25	35	29	22	94	74	40	30.35	30.14	18	4	21	0.01
2/8/2011	59	44	26	41	31	23	90	62	40	30.15	29.9	24	6	28	0
2/9/2011	46	22	12	42	15	8	92	77	62	30.49	30	28	10	28	0.12
2/10/2011	39	23	10	17	12	6	85	64	40	30.47	30.26	11	2	14	0
2/11/2011	59	33	11	27	17	8	89	60	22	30.42	30.28	10	1	11	0
2/12/2011	67	41	17	32	23	14	90	56	21	30.48	30.29	13	1	14	0
2/13/2011	77	56	35	38	30	22	63	40	19	30.29	30	19	3	19	0
2/14/2011	71	56	37	53	45	33	90	67	44	30.17	30.03	14	2	18	0
2/15/2011	78	65	52	57	55	50	92	71	44	30.08	29.89	19	4	19	0
2/16/2011	72	66	61	59	57	55	87	74	58	29.99	29.84	23	6	23	0
2/17/2011	82	69	63	61	59	57	85	71	48	29.92	29.78	13	6	23	0
2/18/2011	82	69	57	63	61	54	94	76	51	30.06	29.91	17	3	18	0
2/19/2011	68	61	54	61	56	52	96	86	71	30.12	29.9	15	2	16	0
2/20/2011	77	68	62	61	58	55	88	72	54	29.91	29.63	22	7	25	0
2/21/2011	73	63	46	63	48	30	92	62	38	30	29.63	19	5	20	0
2/22/2011	65	51	30	48	37	26	86	60	39	30.12	29.95	14	2	14	0
2/23/2011	73	62	46	64	57	42	94	85	72	29.97	29.79	17	3	18	0
2/24/2011	82	68	49	67	49	28	93	60	15	29.94	29.61	25	5	26	0.03
2/25/2011	59	45	34	39	34	28	85	67	44	30.16	29.94	14	3	20	0
2/26/2011	82	58	31	65	50	29	94	79	50	29.95	29.68	21	4	21	0
2/27/2011	80	72	65	66	62	32	92	75	24	29.72	29.44	25	6	25	0
2/28/2011	70	56	43	39	32	22	67	42	23	30.28	29.69	26	8	31	0
3/1/2011	71	48	25	38	31	22	91	58	25	30.33	30.12	11	1	13	0
3/2/2011	75	54	30	43	37	27	92	57	29	30.19	30.01	19	2	19	0

Date	Temperature	Temperature	Temperature	DewpointHig	DewpointAvg	DewpointLow	HumidityHigh	HumidityAvg	HumidityLow	PressureMaxI	PressureMinI	WindSpeedM	WindSpeedA	GustSpeedM	Precipitation
	HighF	AvgF	LowF	hF	F	F				n	n	axMPH	vaMPH	axMPH	SumIn
3/3/2011	77	62	42	51	43	34	80	53	30	30.04	29.8	20	4	21	0
3/4/2011	71	63	56	58	54	46	85	75	61	29.98	29.75	23	5	23	0
3/5/2011	58	46	30	46	30	22	84	56	32	30.29	29.97	28	8	29	0.06
3/6/2011	63	44	19	31	24	16	89	51	21	30.28	29.92	14	2	14	0
3/7/2011	72	56	44	55	44	28	86	65	45	29.93	29.62	20	6	25	0
3/8/2011	86	68	54	64	51	32	98	62	17	29.9	29.57	22	4	22	0.01
3/9/2011	64	51	40	45	34	27	78	55	27	30.33	29.9	21	6	25	0
3/10/2011	68	49	28	31	27	22	81	47	22	30.48	30.24	14	2	15	0
3/11/2011	79	60	39	43	32	26	61	38	20	30.23	29.91	22	5	25	0
3/12/2011	82	68	54	56	52	43	83	58	40	29.96	29.83	19	6	22	0
3/13/2011	75	68	60	61	58	55	87	73	59	30	29.89	18	4	19	0
3/14/2011	63	53	40	58	40	32	84	62	40	30.25	30	22	7	23	0
3/15/2011	65	47	28	42	35	26	92	67	41	30.24	30.07	14	2	14	0
3/16/2011	74	61	44	62	52	37	89	74	63	30.14	29.97	22	4	22	0
3/17/2011	86	74	64	63	60	58	82	64	45	30.02	29.88	27	8	29	0
3/18/2011	88	75	65	62	60	58	84	62	39	30.07	29.95	18	5	18	0
3/19/2011	82	71	63	62	59	56	88	69	41	30.09	29.9	22	5	24	0
3/20/2011	79	70	61	61	59	56	89	68	52	30.08	29.97	21	7	23	0
3/21/2011	82	72	64	62	60	57	83	67	44	30.06	29.87	28	8	28	0
3/22/2011	84	73	64	60	58	55	77	62	43	29.91	29.64	26	9	28	0
3/23/2011	82	70	50	60	42	27	90	45	14	29.93	29.69	20	3	22	0
3/24/2011	80	60	36	51	37	28	77	46	22	30.05	29.75	4	4	22	0
3/25/2011	86	74	60	62	60	50	90	64	42	29.78	29.56	16	5	20	0
3/26/2011	88	73	52	66	53	37	87	55	17	29.79	29.56	20	6	30	0
3/27/2011	52	48	47	43	41	41	81	77	67	29.84	29.75	12	5	14	0
3/28/2011	66	56	46	52	47	41	83	70	57	30.02	29.81	14	5	18	0
3/29/2011	59	53	45	52	48	41	94	86	74	30.09	29.83	18	5	23	0.01
3/30/2011	58	48	39	41	39	34	92	73	50	30.1	29.88	15	4	18	0
3/31/2011	81	53	32	51	39	29	93	68	23	29.94	29.69	15	2	18	0
4/1/2011	95	70	44	62	50	35	92	53	23	29.83	29.6	22	4	26	0
4/2/2011	86	73	54	66	59	46	81	63	46	29.94	29.74	18	4	21	0
4/3/2011	89	67	67	65	61	61	83	67	45	29.79	29.5	25	8	27	0
4/4/2011	75	61	42	70	39	22	92	48	22	30.14	29.48	31	10	32	0.24
4/5/2011	77	56	29	34	28	24	87	43	17	30.18	29.88	20	4	22	0
4/6/2011	92	73	54	59	46	29	62	41	26	29.89	29.65	22	8	24	0
4/7/2011	86	74	65	65	62	58	83	68	47	29.78	29.59	20	6	22	0
4/8/2011	92	80	69	68	66	64	86	66	43	29.73	29.6	25	6	25	0
4/9/2011	91	80	70	68	64	61	77	59	40	29.79	29.64	25	7	27	0
4/10/2011	92	80	68	68	64	62	88	61	40	29.75	29.55	28	6	28	0.01
4/11/2011	76	65	48	66	48	38	96	60	26	30.08	29.63	26	6	26	0.17
4/12/2011	79	61	39	49	42	37	94	58	26	30.16	29.91	16	2	19	0.32
4/13/2011	81	67	51	53	48	43	79	53	29	29.96	29.78	17	3	18	0
4/14/2011	89	76	62	66	62	34	87	63	24	29.78	29.46	22	5	29	0
4/15/2011	74	66	51	39	30	19	47	28	15	30	29.57	32	8	34	0
4/16/2011	75	57	34	36	30	23	72	40	19	30.13	29.93	13	2	14	0
4/17/2011	85	68	44	61	43	33	68	43	22	29.96	29.61	27	7	34	0
4/18/2011	97	82	68	69	65	60	83	60	33	29.68	29.46	24	7	28	0
4/19/2011	97	82	70	71	68	56	83	65	33	29.68	29.48	20	5	27	0
4/20/2011	74	66	59	70	60	54	93	82	67	29.95	29.68	15	5	19	0.02
4/21/2011	87	71	59	72	62	56	96	78	50	30	29.7	21	4	23	0.02
4/22/2011	92	81	66	69	66	59	89	61	43	29.76	29.59	24	7	24	0
4/23/2011	92	81	71	69	66	62	83	63	45	29.8	29.58	29	7	29	0
4/24/2011	86	78	70	69	66	58	88	68	48	29.8	29.58	25	6	25	0
4/25/2011	92	78	63	72	62	42	86	64	19	29.66	29.38	26	5	26	0.07
4/26/2011	82	67	52	69	60	50	94	79	62	29.56	29.25	17	4	19	0
4/27/2011	64	61	57	60	58	54	93	89	85	29.47	29.3	9	1	19	0
4/28/2011	79	61	38	46	42	35	91	55	25	30.19	30.03	7	2	14	0
4/29/2011	88	71	53	56	48	42	69	46	25	30.04	29.61	17	8	32	0
4/30/2011	92	79	68	68	63	55	77	61	41	29.69	29.57	12	6	27	0
5/1/2011	76	56	46	64	52	42	92	87	62	30.06	29.67	23	6	23	0.74
5/2/2011	58	48	44	49	44	42	95	88	71	30.31	29.96	19	6	21	1.58
5/3/2011	70	54	34	46	41	33	95	67	35	30.43	30.27	11	2	13	0
5/4/2011	77	60	38	49	40	35	92	55	22	30.34	30.13	19	2	21	0
5/5/2011	82	68	55	47	40	40	74	48	32	30.16	29.98	17	3	18	0
5/6/2011	87	70	47	62	55	45	96	62	38	30.03	29.76	19	4	21	0
5/7/2011	94	80	66	67	61	52	74	54	35	29.8	29.64	19	6	19	0
5/8/2011	94	82	70	70	67	65	87	63	42	29.74	29.56	19	5	21	0

Date	Temperature	Temperature	Temperature	DewpointHig	DewpointAvg	DewpointLow	HumidityHigh	HumidityAvg	HumidityLow	PressureMaxI	PressureMinI	WindSpeedM	WindSpeedA	GustSpeedM	Precipitation
	HighF	AvgF	LowF	hF	F	F				n	n	axMPH	vaMPH	axMPH	SumIn
5/9/2011	93	82	73	71	67	61	87	62	42	29.7	29.54	21	6	24	0
5/10/2011	83	77	67	70	67	60	92	72	51	29.71	29.57	23	5	25	0.21
5/11/2011	79	70	63	71	66	60	94	87	70	29.79	29.64	22	4	22	1.04
5/12/2011	81	71	60	71	63	58	95	79	50	29.88	29.74	24	3	29	0.04
5/13/2011	77	67	54	60	52	49	95	63	40	29.97	29.82	20	5	20	0
5/14/2011	71	60	50	50	46	42	87	62	39	30.06	29.92	17	4	19	0
5/15/2011	71	59	44	50	46	42	93	65	42	30.1	29.95	16	3	17	0
5/16/2011	76	64	51	53	50	47	86	63	41	30.07	29.86	14	2	15	0
5/17/2011	84	67	47	59	53	45	92	63	38	29.89	29.61	9	2	20	0
5/18/2011	87	77	68	69	65	58	78	66	51	29.63	29.48	21	7	26	0
5/19/2011	83	77	73	72	69	67	84	77	67	29.69	29.56	19	6	24	0
5/20/2011	86	78	64	73	69	60	88	76	51	29.73	29.58	19	4	22	0
5/21/2011	91	74	58	77	67	56	96	79	48	29.79	29.64	23	3	23	0.29
5/22/2011	92	82	73	75	72	64	90	71	55	29.77	29.59	21	5	24	0
5/23/2011	90	82	74	71	69	65	87	66	49	29.72	29.58	21	7	25	0
5/24/2011	94	83	75	74	71	68	83	67	49	29.67	29.4	26	8	32	0.02
5/25/2011	94	83	73	71	58	44	88	49	21	29.83	29.56	20	4	21	0
5/26/2011	82	72	58	58	54	49	73	54	38	29.99	29.8	12	3	14	0
5/27/2011	100	83	64	68	62	55	80	53	31	29.81	29.49	23	6	28	0
5/28/2011	100	87	75	75	70	65	78	58	39	29.57	29.46	25	8	26	0
5/29/2011	96	84	73	71	67	64	83	59	37	29.71	29.55	27	9	30	0
5/30/2011	95	85	76	72	68	62	82	59	41	29.9	29.7	30	10	31	0
5/31/2011	94	84	73	73	70	64	88	65	40	30.07	29.9	18	5	20	0
6/1/2011	95	84	73	69	62	54	81	52	27	30.12	29.95	19	4	23	0
6/2/2011	96	84	66	66	60	53	77	48	32	30.02	29.81	22	4	25	0
6/3/2011	98	86	68	65	61	56	72	44	25	29.97	29.83	21	4	22	0
6/4/2011	96	83	63	68	61	56	85	51	28	30.07	29.94	20	3	21	0
6/5/2011	99	84	64	67	62	56	81	50	28	30.06	29.9	14	2	16	0
6/6/2011	100	84	69	74	65	58	74	55	26	29.95	29.77	18	1	22	0.11
6/7/2011	99	85	68	69	63	59	80	51	28	29.85	29.7	16	3	19	0
6/8/2011	84	79	73	69	67	62	83	67	48	29.79	29.77	15	3	15	0
6/9/2011	95	85	74	68	65	60	78	52	34	29.85	29.71	10	4	24	0
6/10/2011	96	84	75	69	65	61	77	55	34	29.86	29.69	19	5	21	0
6/11/2011	97	85	72	68	64	61	78	52	33	29.85	29.72	20	3	20	0
6/12/2011	100	87	75	68	64	61	74	48	31	29.85	29.73	16	5	21	0
6/13/2011	102	90	77	66	62	58	65	42	24	29.89	29.74	17	4	18	0
6/14/2011	102	90	77	68	64	59	68	43	26	29.83	29.59	22	6	22	0
6/15/2011	102	90	76	71	66	60	80	47	28	29.76	29.63	17	4	18	0
6/16/2011	101	90	76	71	67	61	80	51	32	29.75	29.55	22	6	23	0
6/17/2011	105	92	78	72	68	63	79	50	29	29.7	29.58	22	9	29	0
6/18/2011	106	90	78	72	68	60	77	52	25	29.77	29.59	31	9	37	0
6/19/2011	103	90	79	72	68	62	70	51	28	29.75	29.53	26	9	30	0
6/20/2011	98	88	77	70	68	66	73	54	37	29.63	29.46	24	10	30	0
6/21/2011	97	87	75	73	70	62	73	59	43	29.73	29.55	24	5	30	0.01
6/22/2011	96	82	68	69	65	53	92	62	24	29.88	29.66	13	3	16	0.01
6/23/2011	100	86	69	71	64	55	91	55	24	29.87	29.74	22	3	22	0
6/24/2011	98	86	71	72	67	62	84	57	34	29.8	29.65	18	4	21	0
6/25/2011	99	88	77	73	71	69	81	59	42	29.75	29.64	23	8	26	0
6/26/2011	101	89	77	72	70	69	82	57	37	29.79	29.67	22	7	25	0
6/27/2011	104	91	78	72	69	65	75	52	29	29.84	29.72	22	6	22	0
6/28/2011	103	91	77	72	69	64	80	52	29	29.95	29.8	16	4	19	0
6/29/2011	101	91	79	71	67	61	73	48	28	29.97	29.81	20	4	21	0
6/30/2011	100	90	76	70	66	62	70	47	30	29.92	29.8	18	3	22	0
7/1/2011	99	88	73	68	64	61	71	47	31	29.92	29.83	18	3	18	0
7/2/2011	102	90	77	72	65	59	72	46	27	30	29.85	15	2	16	0
7/3/2011	101	85	72	70	66	62	73	54	30	29.92	29.77	15	2	18	0
7/4/2011	102	89	73	70	65	61	77	48	29	29.87	29.74	14	2	18	0
7/5/2011	102	90	76	67	63	58	65	42	24	29.89	29.76	13	2	15	0
7/6/2011	103	90	72	66	63	60	67	42	26	29.91	29.77	16	2	20	0
7/7/2011	104	91	76	70	65	61	75	45	26	29.86	29.68	16	2	19	0
7/8/2011	106	94	81	68	65	63	57	40	26	29.77	29.62	14	3	16	0
7/9/2011	104	94	83	68	64	61	54	39	26	29.78	29.66	17	4	19	0
7/10/2011	100	90	79	70	67	63	68	48	31	29.88	29.76	22	4	22	0
7/11/2011	101	89	76	72	69	64	80	53	34	29.94	29.78	17	3	19	0
7/12/2011	102	91	79	72	69	65	74	51	34	29.9	29.76	20	4	20	0
7/13/2011	105	93	80	70	64	59	65	42	23	29.85	29.67	17	3	18	0
7/14/2011	104	93	81	71	67	62	66	44	28	29.79	29.62	16	3	18	0

Date	Temperature			DewpointHig	DewpointAvg	DewpointLow	HumidityHigh	HumidityAvg	HumidityLow	PressureMaxI	PressureMinI	WindSpeedM	WindSpeedA	GustSpeedM	Precipitation
	HighF	AvgF	LowF	hF	F	F				n	n	axMPH	vaMPH	axMPH	SumIn
7/15/2011	106	94	80	70	67	62	61	43	29	29.75	29.63	14	3	16	0
7/16/2011	102	91	78	73	69	64	75	51	36	29.84	29.72	17	3	21	0
7/17/2011	100	91	77	70	67	64	67	47	34	29.96	29.84	18	2	18	0
7/18/2011	102	90	74	70	66	63	72	48	33	29.96	29.8	15	2	17	0
7/19/2011	102	89	77	73	70	66	79	55	35	29.88	29.74	18	3	25	0
7/20/2011	100	88	75	72	69	66	81	55	38	29.86	29.7	20	3	20	0
7/21/2011	101	91	81	72	68	64	71	50	32	29.82	29.67	18	3	18	0
7/22/2011	101	91	80	73	69	64	75	51	34	29.84	29.69	22	5	22	0
7/23/2011	103	92	79	72	69	65	75	50	32	29.91	29.77	21	5	22	0
7/24/2011	106	93	77	71	65	58	71	43	23	29.99	29.81	18	3	18	0
7/25/2011	104	93	81	70	66	60	61	42	29	29.89	29.71	15	2	19	0
7/26/2011	105	93	83	71	67	63	59	43	30	29.77	29.63	18	3	22	0
7/27/2011	105	93	80	71	66	62	63	43	28	29.77	29.64	18	3	19	0
7/28/2011	102	91	79	71	67	66	65	47	32	29.84	29.73	15	3	17	0
7/29/2011	101	91	79	71	69	66	74	51	35	29.92	29.79	18	4	22	0
7/30/2011	99	88	76	73	69	66	81	56	35	30.01	29.86	20	4	22	0
7/31/2011	104	92	80	71	66	58	70	44	27	30.03	29.86	14	2	17	0
8/1/2011	106	93	76	69	64	58	58	40	27	29.96	29.77	16	2	16	0
8/2/2011	108	97	82	67	64	62	51	35	26	29.84	29.69	15	2	17	0
8/3/2011	109	97	81	70	66	62	57	38	24	29.81	29.65	18	3	18	0
8/4/2011	107	95	81	70	63	57	58	37	21	29.8	29.68	19	3	20	0
8/5/2011	108	94	82	70	65	59	57	39	24	29.83	29.68	15	3	17	0
8/6/2011	106	92	82	70	66	59	62	43	22	29.84	29.7	14	3	17	0
8/7/2011	105	94	83	70	67	63	63	44	29	29.83	29.66	15	3	17	0
8/8/2011	105	94	82	70	66	60	65	43	27	29.77	29.58	15	4	17	0
8/9/2011	106	94	81	72	68	61	70	44	27	29.75	29.6	14	4	15	0
8/10/2011	106	93	80	69	65	61	67	43	25	29.75	29.6	17	4	27	0
8/11/2011	102	89	80	75	71	63	74	56	38	29.79	29.68	20	4	26	0
8/12/2011	102	87	76	76	71	65	94	62	34	29.82	29.69	28	3	33	0.46
8/13/2011	84	77	73	76	73	70	95	88	67	29.95	29.75	25	2	27	1.19
8/14/2011	94	80	75	76	74	71	95	85	49	29.95	29.91	10	1	10	0
8/15/2011	102	87	73	74	69	66	92	59	32	29.85	29.72	9	1	17	0
8/16/2011	103	91	80	70	65	61	68	45	26	29.86	29.77	16	3	17	0
8/17/2011	104	90	77	71	64	56	74	46	21	29.98	29.83	15	2	15	0
8/18/2011	105	91	73	67	62	54	72	42	22	29.92	29.73	16	2	16	0
8/19/2011	106	93	78	67	63	61	62	39	24	29.81	29.66	19	3	22	0
8/20/2011	106	93	81	68	65	59	59	41	23	29.84	29.71	17	2	20	0
8/21/2011	102	92	79	69	65	59	66	43	25	29.92	29.81	16	3	19	0
8/22/2011	103	91	78	71	65	61	70	46	28	29.94	29.78	19	2	19	0
8/23/2011	104	92	80	70	66	61	64	43	29	29.87	29.72	13	2	17	0
8/24/2011	106	93	80	70	66	63	63	43	28	29.84	29.7	20	3	24	0
8/25/2011	104	90	75	74	70	67	89	55	31	29.89	29.72	15	2	16	0.08
8/26/2011	104	91	76	70	66	60	73	46	28	29.9	29.76	11	1	13	0
8/27/2011	107	93	78	68	63	59	58	39	23	29.86	29.72	13	2	20	0
8/28/2011	108	90	72	66	62	58	70	43	23	29.79	29.65	13	1	15	0
8/29/2011	105	92	78	68	62	56	48	38	26	29.8	29.66	22	2	22	0
8/30/2011	105	94	84	62	60	57	44	33	22	29.82	29.66	16	4	19	0
8/31/2011	103	92	82	66	61	55	52	37	22	29.87	29.76	20	4	25	0
9/1/2011	99	89	73	64	60	55	65	40	25	29.94	29.78	18	3	21	0
9/2/2011	100	87	74	71	63	58	66	47	31	29.85	29.7	16	2	22	0
9/3/2011	97	86	70	68	61	51	76	46	29	29.77	29.63	21	3	22	0
9/4/2011	94	83	68	65	60	51	65	47	33	29.86	29.7	29	7	29	0
9/5/2011	79	74	67	62	51	46	58	45	41	29.95	29.86	19	7	22	0
9/6/2011	88	71	45	48	41	34	71	37	20	30.07	29.93	10	2	14	0
9/7/2011	91	71	44	46	41	37	76	39	19	30.11	29.99	16	3	18	0
9/8/2011	88	75	60	46	42	39	51	32	19	30.13	29.94	18	4	19	0
9/9/2011	90	71	50	49	42	34	67	38	17	30.03	29.88	17	2	18	0
9/10/2011	92	71	48	49	42	34	64	38	22	30.03	29.91	15	2	16	0
9/11/2011	98	80	60	55	49	41	53	36	20	30.03	29.92	18	2	20	0
9/12/2011	105	82	56	56	50	44	68	37	19	30.03	29.85	17	1	17	0
9/13/2011	108	92	72	59	54	47	44	29	19	29.9	29.74	16	2	18	0
9/14/2011	100	89	82	61	54	48	48	31	20	29.88	29.75	20	4	20	0
9/15/2011	82	74	66	60	58	55	71	58	47	30.07	29.88	17	7	19	0
9/16/2011	90	74	65	71	64	56	94	72	47	30.04	29.9	18	4	22	0.75
9/17/2011	90	75	68	72	68	64	95	81	51	29.99	29.84	21	3	25	0.24
9/18/2011	94	81	70	73	69	65	92	70	48	29.96	29.79	16	2	16	0.01
9/19/2011	81	76	70	66	64	62	80	67	56	29.97	29.93	9	3	15	0

Date	Temperature	Temperature	Temperature	DewpointHig	DewpointAvg	DewpointLow	HumidityHigh	HumidityAvg	HumidityLow	PressureMaxI	PressureMinI	WindSpeedM	WindSpeedA	GustSpeedM	Precipitation
	HighF	AvgF	LowF	hF	F	F				n	n	axMPH	vaMPH	axMPH	SumIn
9/20/2011	92	74	51	58	51	48	92	50	25	29.98	29.81	10	1	10	0
9/21/2011	93	77	59	61	57	50	80	53	25	29.96	29.84	15	2	15	0
9/22/2011	77	70	63	61	58	50	83	66	47	30.11	29.9	20	4	21	0
9/23/2011	83	66	51	58	50	38	94	62	21	30.15	29.97	12	2	12	0
9/24/2011	98	74	48	56	49	42	85	48	22	29.99	29.67	15	2	16	0
9/25/2011	98	85	67	60	54	50	59	37	21	29.71	29.61	15	3	17	0
9/26/2011	95	77	61	65	58	51	72	53	35	29.82	29.67	12	2	15	0
9/27/2011	95	80	64	68	62	55	81	57	37	29.85	29.73	15	2	18	0
9/28/2011	96	80	63	65	61	57	84	56	33	29.9	29.73	13	1	15	0
9/29/2011	100	82	61	67	58	55	83	50	24	29.91	29.72	22	2	24	0.05
9/30/2011	82	71	53	66	45	33	91	45	18	30.15	29.95	12	5	25	0
10/1/2011	83	61	42	47	40	37	86	51	20	30.2	30.07	7	1	15	0
10/2/2011	85	57	42	46	40	37	85	59	22	30.2	30.06	8	1	13	0
10/3/2011	87	63	44	54	43	37	80	52	26	30.18	30.06	8	1	15	0
10/4/2011	85	68	49	54	45	41	77	46	23	30.18	30.03	19	2	19	0
10/5/2011	85	70	54	62	51	42	83	53	31	30.09	29.9	20	3	23	0
10/6/2011	87	77	68	68	63	52	84	63	43	29.97	29.81	22	6	22	0
10/7/2011	78	76	74	69	68	67	82	77	71	29.93	29.88	18	6	24	0
10/8/2011	83	73	62	69	66	60	94	78	57	30.03	29.82	15	6	25	3.31
10/9/2011	67	63	60	63	61	58	95	91	85	30.01	29.92	13	4	18	2.07
10/10/2011	74	64	58	61	59	56	95	84	61	30.06	29.91	8	2	11	0
10/11/2011	83	67	52	63	57	51	96	75	43	29.94	29.73	14	1	14	0.01
10/12/2011	83	69	62	67	62	58	92	78	58	29.85	29.71	13	2	13	0
10/13/2011	80	66	52	61	49	42	93	59	27	29.97	29.85	19	3	19	0
10/14/2011	87	66	46	54	48	44	94	60	27	29.97	29.84	15	2	15	0
10/15/2011	87	68	48	58	50	45	91	57	29	30.03	29.91	13	2	14	0
10/16/2011	89	73	60	63	56	50	78	57	32	30.02	29.85	15	2	16	0
10/17/2011	90	75	62	66	60	53	84	63	40	29.89	29.52	28	4	28	0.15
10/18/2011	66	59	52	53	38	33	73	48	33	30.08	29.8	29	9	30	0
10/19/2011	71	56	40	36	34	32	75	45	26	30.14	30	28	4	28	0
10/20/2011	74	54	34	42	36	31	91	58	27	30.1	29.93	18	2	21	0
10/21/2011	84	65	48	60	51	37	85	61	41	30.1	29.97	13	1	13	0
10/22/2011	83	72	59	65	61	54	88	71	53	30.02	29.84	15	3	18	0
10/23/2011	80	70	55	64	60	52	92	73	54	30.08	29.86	11	2	15	0
10/24/2011	76	56	49	67	54	48	96	92	57	30.17	30.08	9	0	9	0.01
10/25/2011	86	72	57	63	57	53	90	63	40	30.06	29.84	11	4	21	0
10/26/2011	86	72	61	62	58	53	82	63	41	29.88	29.74	18	3	20	0
10/27/2011	61	53	46	53	47	44	92	80	64	30.14	29.83	21	6	23	0.27
10/28/2011	60	51	40	45	41	34	91	72	43	30.29	30.12	18	4	18	0
10/29/2011	65	47	29	43	34	27	94	67	33	30.31	30.06	12	1	14	0
10/30/2011	73	54	38	45	39	32	85	62	36	30.17	30.05	15	1	15	0
10/31/2011	79	58	37	53	46	35	93	68	39	30.2	30.03	11	1	13	0
11/1/2011	79	66	55	56	51	46	77	60	43	30.07	29.91	22	4	22	0
11/2/2011	83	65	46	61	52	32	90	65	44	30.29	29.86	25	7	37	0
11/3/2011	56	45	31	33	28	22	73	52	28	30.42	30.27	18	6	23	0
11/4/2011	63	43	22	30	24	19	89	54	24	30.28	30.06	9	1	9	0
11/5/2011	72	56	37	59	39	26	72	53	38	30.06	29.78	20	4	24	0
11/6/2011	79	72	66	66	63	59	83	74	64	29.94	29.83	18	6	22	0
11/7/2011	77	72	68	67	65	64	91	81	68	29.95	29.8	24	5	25	0.01
11/8/2011	76	68	52	65	51	31	87	59	24	30.12	29.74	14	5	24	0.01
11/9/2011	61	50	41	40	34	30	79	57	32	30.42	30.12	21	6	22	0
11/10/2011	64	46	29	38	28	24	91	58	23	30.49	30.26	12	1	14	0
11/11/2011	70	52	27	35	29	22	92	47	23	30.27	29.98	19	4	20	0
11/12/2011	77	62	44	55	45	27	72	53	34	29.98	29.78	17	4	22	0
11/13/2011	84	71	61	61	57	54	83	65	36	29.83	29.69	12	2	19	0
11/14/2011	81	72	66	66	63	60	90	74	53	29.82	29.67	12	2	17	0.07
11/15/2011	84	70	60	69	63	59	95	81	45	29.74	29.59	9	1	13	0.04
11/16/2011	65	56	47	60	46	25	92	70	40	30.33	29.7	21	5	22	0
11/17/2011	57	43	32	34	29	23	86	58	36	30.46	30.23	12	2	14	0
11/18/2011	64	53	36	56	42	30	80	65	50	30.23	29.88	22	4	22	0
11/19/2011	80	71	63	65	62	56	88	73	59	29.88	29.75	22	5	23	0
11/20/2011	76	59	46	69	54	42	95	84	69	30.12	29.86	14	3	14	0
11/21/2011	53	49	45	51	46	41	95	90	82	30.14	29.85	19	3	19	0.25
11/22/2011	55	48	43	50	46	41	95	91	82	30.22	29.94	13	2	13	0.42
11/23/2011	68	50	34	54	44	33	96	83	49	30.31	30.2	5	1	7	0.01
11/24/2011	68	50	32	53	44	31	95	82	56	30.29	30.11	14	2	14	0.01
11/25/2011	71	61	52	59	55	49	93	81	62	30.12	29.8	20	3	22	0.01

Date	Temperature HighF	Temperature AvgF	Temperature LowF	DewpointHig hF	DewpointAvg F	DewpointLow F	HumidityHigh	HumidityAvg	HumidityLow	PressureMaxI n	PressureMinI n	WindSpeedM axMPH	WindSpeedA vgMPH	GustSpeedM axMPH	Precipitation SumIn
11/26/2011	67	55	49	59	46	27	93	71	42	30.25	29.76	33	8	33	0.01
11/27/2011	49	42	27	27	20	15	68	41	25	30.38	30.24	29	8	29	0
11/28/2011	60	38	21	28	22	16	84	58	24	30.24	30.02	6	0	8	0
11/29/2011	61	44	26	36	30	23	90	62	31	30.27	30.09	18	3	18	0
11/30/2011	61	43	26	35	30	23	92	66	34	30.27	30.05	9	1	12	0
12/1/2011	63	51	38	54	45	31	89	78	71	30.23	30.03	8	1	12	0.02
12/2/2011	56	45	41	53	43	38	96	93	88	30.34	30.08	9	2	16	0.18
12/3/2011	68	57	51	65	55	48	96	92	80	30.13	29.89	12	4	18	0.14
12/4/2011	51	41	39	48	39	37	94	93	90	30.19	30.02	22	5	22	0.08
12/5/2011	40	36	32	38	32	27	93	88	79	30.33	29.94	22	8	25	0.04
12/6/2011	33	30	24	26	24	21	86	77	70	30.39	30.31	10	5	20	0.9
12/7/2011	50	32	18	28	23	16	92	74	35	30.45	30.26	9	1	9	0
12/8/2011	55	39	24	35	29	21	92	71	42	30.3	30.08	13	2	17	0
12/9/2011	55	42	28	41	35	26	94	80	54	30.45	30.13	14	2	18	0
12/10/2011	50	40	35	39	34	30	91	79	63	30.57	30.43	11	2	11	0
12/11/2011	49	41	31	37	34	29	94	76	51	30.47	30.24	13	1	13	0
12/12/2011	46	46	45	37	36	35	72	70	67	30.27	30.17	8	1	8	0
12/13/2011	64	61	56	62	59	54	96	95	94	30.17	30	19	4	20	0
12/14/2011	68	64	56	67	63	54	97	95	91	30.01	29.85	14	2	16	0.29
12/15/2011	56	50	42	54	47	40	95	91	80	30.27	29.94	17	4	19	0.27
12/16/2011	53	44	34	40	34	29	94	73	40	30.44	30.24	16	3	16	0.01
12/17/2011	56	42	29	41	34	27	93	73	37	30.52	30.4	6	1	10	0
12/18/2011	60	52	45	44	42	39	89	70	51	30.41	30.05	14	2	14	0
12/19/2011	63	54	41	61	50	39	95	87	59	30.05	29.71	16	4	22	0.18
12/20/2011	50	41	30	41	34	27	96	77	57	30.02	29.83	24	4	24	0.01
12/21/2011	57	40	26	39	33	24	100	77	46	30.05	29.87	10	1	11	0
12/22/2011	58	45	33	42	37	31	93	77	48	30.32	29.86	23	4	23	0
12/23/2011	47	40	34	36	32	29	85	75	62	30.46	30.31	17	6	21	0
12/24/2011	41	40	38	38	36	34	92	86	75	30.47	30.34	13	2	13	0.16
12/25/2011	43	40	38	41	37	34	92	88	84	30.45	30.32	14	2	14	0.02
12/26/2011	46	40	28	41	36	26	95	86	67	30.32	30.05	10	1	12	0.01
12/27/2011	59	41	28	34	30	26	93	70	34	30.28	30.11	17	2	17	0.01
12/28/2011	62	43	27	40	33	25	92	70	40	30.18	29.95	18	1	20	0
12/29/2011	70	46	26	43	34	23	93	68	29	30.06	29.8	14	1	14	0
12/30/2011	66	52	32	40	35	29	87	55	28	30.05	29.8	16	2	16	0
12/31/2011	78	53	28	46	36	26	93	60	29	30.19	29.84	31	2	32	0
1/1/2012	57	48	34	32	30	25	70	51	32	30.62	30.19	18	5	21	0
1/2/2012	54	37	25	31	24	20	87	62	28	30.78	30.6	12	2	14	0
1/3/2012	62	42	20	32	26	17	90	57	30	30.61	30.19	17	3	25	0
1/4/2012	62	45	29	37	30	22	88	59	37	30.35	30.18	14	2	14	0
1/5/2012	68	45	26	41	32	23	92	67	29	30.35	30.06	12	1	14	0
1/6/2012	76	59	41	52	46	36	93	67	29	30.06	29.81	20	2	21	0
1/7/2012	60	49	39	50	37	32	86	65	46	30.05	29.87	17	2	17	0
1/8/2012	56	46	31	48	41	29	93	83	67	30.12	30.02	22	3	22	0.4
1/9/2012	48	42	39	45	40	38	94	93	91	30.19	30.02	25	6	28	1.9
1/10/2012	49	42	35	42	38	32	94	87	70	30.04	29.84	20	4	21	0.09
1/11/2012	70	47	29	46	36	27	94	70	39	30.04	29.6	28	4	30	0
1/12/2012	43	34	22	29	16	9	82	52	27	30.33	30.04	31	7	31	0
1/13/2012	58	38	21	31	24	17	88	63	27	30.33	30.21	15	1	15	0
1/14/2012	71	48	31	34	28	23	79	50	21	30.31	30.22	12	1	14	0
1/15/2012	69	51	32	53	40	25	80	65	45	30.27	30.07	23	4	26	0
1/16/2012	74	66	59	61	58	53	87	78	64	30.08	29.83	25	4	26	0
1/17/2012	62	48	33	58	37	24	94	68	44	30.36	29.88	24	4	25	0
1/18/2012	63	41	23	35	28	20	89	63	35	30.37	29.98	13	1	13	0
1/19/2012	76	54	32	43	38	28	91	60	27	29.98	29.79	14	1	14	0
1/20/2012	84	58	34	54	41	32	93	60	22	29.92	29.64	20	2	20	0
1/21/2012	52	41	32	35	30	24	81	65	46	30.1	29.83	15	4	17	0
1/22/2012	79	59	36	60	40	26	94	60	17	29.98	29.62	25	4	25	0
1/23/2012	62	47	31	38	34	27	88	62	36	30.14	29.97	13	3	7	0
1/24/2012	58	46	30	53	41	27	95	84	54	30.05	29.85	19	4	19	2.49
1/25/2012	52	48	47	50	46	45	95	93	90	29.95	29.8	29	6	31	1.78
1/26/2012	61	50	38	46	42	35	95	76	45	30.07	29.89	24	4	24	0.44
1/27/2012	71	51	30	48	39	28	100	68	40	30.21	29.85	25	4	25	0
1/28/2012	50	43	29	32	28	23	89	57	38	30.5	30.21	18	4	19	0
1/29/2012	61	42	24	36	30	22	93	67	32	30.49	30.27	16	1	16	0
1/30/2012	68	57	42	55	45	34	83	65	45	30.27	30.05	24	5	27	0
1/31/2012	77	64	57	58	56	51	89	75	48	30.09	29.93	18	3	22	0



Date	Temperature	Temperature	Temperature	DewpointHig	DewpointAvg	DewpointLow	HumidityHigh	HumidityAvg	HumidityLow	PressureMaxI	PressureMinI	WindSpeedM	WindSpeedA	GustSpeedM	Precipitation
	HighF	AvgF	LowF	hF	F	F				n	n	axMPH	vaMPH	axMPH	SumIn
2/1/2012	75	60	47	60	52	43	95	77	44	30.12	30	13	2	14	0
2/2/2012	65	55	41	62	53	38	96	92	86	30.12	29.92	17	3	17	0
2/3/2012	73	65	52	66	61	45	94	88	74	30.04	29.83	20	3	20	0.05
2/4/2012	53	48	42	45	38	33	76	67	55	30.34	30.04	25	8	25	0
2/5/2012	47	41	31	34	32	28	88	73	60	30.43	30.32	20	5	21	0
2/6/2012	50	41	29	40	34	26	93	78	58	30.39	30.19	14	1	14	0
2/7/2012	58	50	42	43	40	36	87	71	52	30.39	30.18	15	2	16	0
2/8/2012	44	41	38	37	35	34	85	80	71	30.51	30.35	12	4	17	0
2/9/2012	58	44	28	44	37	26	94	77	59	30.37	30.05	15	2	15	0.03
2/10/2012	59	48	37	46	39	28	93	73	46	30.41	30.05	22	6	22	0.05
2/11/2012	39	33	29	28	18	13	78	57	37	30.65	30.38	25	7	25	0
2/12/2012	40	31	25	30	20	14	92	65	40	30.64	30.22	15	3	17	0
2/13/2012	62	42	32	49	38	30	99	87	60	30.22	29.8	12	2	12	0.26
2/14/2012	69	50	35	57	46	33	96	86	60	29.96	29.78	17	3	22	0.01
2/15/2012	76	62	46	61	48	32	96	65	24	30.08	29.83	20	2	23	0
2/16/2012	54	48	41	44	40	36	86	76	61	30.28	30.07	14	4	14	0
2/17/2012	54	53	47	50	48	43	89	84	80	30.16	29.96	10	2	10	0.33
2/18/2012	51	48	46	48	46	43	94	93	88	30.07	29.86	23	6	23	2.16
2/19/2012	57	48	42	46	42	40	92	84	63	30.18	29.99	14	3	16	0
2/20/2012	73	54	40	53	42	24	93	68	27	30.11	29.86	22	4	22	0
2/21/2012	73	52	29	54	38	26	93	65	29	30.17	29.88	16	2	16	0
2/22/2012	82	66	55	54	47	37	87	55	23	29.88	29.53	22	3	22	0
2/23/2012	83	69	53	44	37	30	49	32	20	29.87	29.41	22	5	27	0
2/24/2012	58	48	30	31	25	19	82	44	25	30.38	29.87	22	5	26	0
2/25/2012	64	45	24	36	25	20	91	53	20	30.41	30.16	20	3	22	0
2/26/2012	67	53	35	49	39	26	80	62	45	30.17	29.97	21	4	21	0
2/27/2012	68	60	51	56	52	46	88	77	61	30.25	30.11	16	2	16	0
2/28/2012	78	67	60	64	60	54	94	79	61	30.11	29.8	26	5	27	0
2/29/2012	78	64	41	64	39	28	90	47	17	30.03	29.87	14	2	15	0
3/1/2012	84	61	35	66	49	31	91	69	30	29.91	29.57	18	3	19	0
3/2/2012	68	60	49	63	44	34	91	59	36	29.92	29.57	25	5	25	0
3/3/2012	60	48	32	35	29	25	82	52	27	30.18	29.91	18	3	19	0
3/4/2012	75	52	29	37	30	25	86	50	19	30.19	30.08	14	1	16	0
3/5/2012	77	57	32	42	35	28	88	50	22	30.3	30.14	26	4	26	0
3/6/2012	72	63	54	55	51	38	84	65	44	30.16	29.89	30	9	31	0
3/7/2012	72	68	64	64	60	58	82	77	71	29.94	29.81	30	8	30	0
3/8/2012	71	57	42	68	52	33	93	85	72	30.34	29.82	27	7	27	0.02
3/9/2012	47	42	38	42	36	32	92	81	68	30.48	30.31	27	5	28	0.58
3/10/2012	50	47	44	45	42	35	95	84	58	30.35	30.07	16	3	16	0.89
3/11/2012	68	53	46	52	48	45	96	84	52	30.07	29.89	15	1	15	0.19
3/12/2012	84	64	46	61	51	43	94	68	24	30.03	29.92	15	1	17	0.01
3/13/2012	74	69	62	66	63	59	93	83	68	30.08	29.96	17	3	19	0
3/14/2012	77	71	66	67	64	62	90	81	66	30.07	29.97	20	5	20	0
3/15/2012	79	71	66	66	64	62	90	79	63	30.09	29.99	26	5	26	0
3/16/2012	78	71	65	67	64	62	92	79	61	30.06	29.91	21	5	21	0
3/17/2012	78	71	65	65	63	61	89	78	57	29.99	29.83	22	6	25	0
3/18/2012	76	70	66	65	64	61	87	79	68	29.92	29.78	24	8	27	0
3/19/2012	79	69	56	66	62	51	94	79	58	29.8	29.54	40	10	42	1.25
3/20/2012	65	55	44	55	48	41	94	80	53	29.81	29.67	17	3	17	1.78
3/21/2012	65	51	36	46	42	35	95	73	40	29.83	29.73	16	2	16	0
3/22/2012	78	56	43	50	46	40	93	72	30	29.98	29.75	28	3	29	0.12
3/23/2012	76	57	38	51	44	36	95	69	37	30.05	29.93	10	1	10	0
3/24/2012	83	64	44	65	55	42	94	75	46	30.04	29.91	13	2	13	0
3/25/2012	82	67	50	65	58	48	95	76	50	30.05	29.94	9	1	12	0
3/26/2012	82	67	49	64	57	47	95	72	47	30.03	29.89	18	2	18	0
3/27/2012	81	70	59	63	58	50	84	66	40	30.01	29.89	19	3	19	0
3/28/2012	74	67	60	66	62	58	92	84	75	30.01	29.88	12	2	15	0
3/29/2012	79	68	57	66	62	55	96	83	55	29.92	29.75	12	1	13	0
3/30/2012	84	72	64	70	67	62	96	84	58	29.82	29.68	15	3	15	0
3/31/2012	86	72	57	70	65	56	96	81	47	29.82	29.69	12	2	12	0
4/1/2012	91	76	62	68	64	58	95	71	35	29.73	29.56	20	3	21	0.01
4/2/2012	84	74	66	68	66	62	91	75	50	29.63	29.48	21	5	22	0
4/3/2012	77	69	58	69	64	54	95	85	50	29.8	29.61	18	3	18	0
4/4/2012	80	65	56	58	54	48	96	72	33	29.9	29.71	14	2	16	0.01
4/5/2012	78	63	48	55	51	46	93	68	41	29.91	29.77	13	2	13	0
4/6/2012	79	64	48	60	54	46	94	74	48	30.01	29.89	15	2	15	0
4/7/2012	85	71	56	66	61	53	94	73	47	30.16	29.96	16	2	18	0

Date	Temperature	Temperature	Temperature	DewpointHig	DewpointAvg	DewpointLow	HumidityHigh	HumidityAvg	HumidityLow	PressureMaxI	PressureMinI	WindSpeedM	WindSpeedA	GustSpeedM	Precipitation
	HighF	AvgF	LowF	hF	F	F				n	n	axMPH	vaMPH	axMPH	SumIn
4/8/2012	73	68	61	65	62	58	92	83	74	30.21	30.12	12	2	17	0
4/9/2012	78	65	55	67	61	53	96	86	65	30.18	29.99	14	1	14	0
4/10/2012	83	70	58	64	60	56	94	73	43	30.08	29.97	14	2	14	0
4/11/2012	83	70	55	64	59	53	94	70	45	30.06	29.93	18	2	18	0
4/12/2012	80	72	64	66	63	60	93	76	60	29.99	29.82	17	5	23	0
4/13/2012	79	73	67	68	65	61	87	76	65	29.93	29.76	23	5	23	0
4/14/2012	83	76	71	69	67	65	82	74	60	29.8	29.62	34	9	37	0
4/15/2012	80	67	51	68	56	46	92	71	32	29.89	29.52	32	3	32	0.7
4/16/2012	72	58	43	52	47	40	93	71	46	30.17	29.88	18	3	18	0
4/17/2012	78	61	42	56	49	40	94	69	35	30.24	30.1	12	1	12	0
4/18/2012	81	65	47	61	53	45	94	68	37	30.16	29.93	17	2	18	0
4/19/2012	85	71	56	58	53	47	77	54	38	29.95	29.67	25	4	25	0
4/20/2012	71	64	54	61	56	46	93	75	49	30.04	29.65	23	5	25	0.13
4/21/2012	76	60	42	49	45	39	92	63	34	30.07	29.94	15	3	15	0
4/22/2012	84	66	46	57	48	42	92	58	30	30.14	29.98	19	3	20	0
4/23/2012	76	63	51	47	43	38	75	50	31	30.24	30.01	13	2	14	0
4/24/2012	88	69	47	57	51	42	87	57	32	30.04	29.78	19	3	20	0
4/25/2012	94	79	65	68	63	57	84	60	40	29.81	29.63	24	5	24	0
4/26/2012	94	81	71	70	67	63	82	64	37	29.74	29.65	15	4	17	0
4/27/2012	92	80	68	68	62	59	82	58	34	29.75	29.61	22	6	26	0
4/28/2012	88	78	68	67	64	59	87	64	44	29.79	29.67	22	7	23	0
4/29/2012	86	76	69	68	64	59	88	66	46	29.9	29.78	21	4	23	0
4/30/2012	85	77	71	70	67	63	88	73	55	29.94	29.78	22	6	22	0
5/1/2012	87	78	69	68	66	64	87	67	50	29.86	29.71	25	7	25	0
5/2/2012	86	76	70	69	66	64	83	72	57	29.86	29.73	20	5	20	0
5/3/2012	92	80	67	72	68	63	90	68	45	29.88	29.76	10	3	18	0
5/4/2012	95	81	67	72	68	58	84	66	44	29.87	29.72	33	4	37	1.31
5/5/2012	93	82	65	74	69	58	86	65	51	29.85	29.68	18	4	18	0
5/6/2012	94	80	68	71	65	60	88	63	38	29.87	29.67	21	3	21	0
5/7/2012	87	75	64	69	64	50	94	70	33	29.94	29.66	21	4	22	1.46
5/8/2012	69	65	60	64	61	58	94	87	75	30.01	29.89	12	3	14	0
5/9/2012	80	68	58	58	54	47	93	65	32	30.05	29.89	16	3	16	0
5/10/2012	76	66	51	64	57	49	94	75	50	29.94	29.77	19	3	21	0.15
5/11/2012	80	67	60	64	61	57	94	83	51	29.96	29.75	15	1	15	0.08
5/12/2012	72	66	60	62	60	58	94	82	68	30.14	29.96	16	4	17	0
5/13/2012	80	67	56	61	57	54	95	72	43	30.18	30.04	13	2	21	0
5/14/2012	80	65	54	64	58	52	94	80	47	30.09	29.96	28	1	28	0.16
5/15/2012	80	70	61	63	61	54	95	74	43	30.06	29.96	15	1	15	0
5/16/2012	88	73	57	63	57	53	93	61	32	30.04	29.91	11	1	11	0
5/17/2012	90	77	62	65	57	52	84	54	29	29.99	29.82	15	2	15	0
5/18/2012	87	77	64	63	59	55	81	55	36	29.89	29.74	23	5	23	0
5/19/2012	88	78	68	66	64	60	85	63	43	29.91	29.79	24	6	24	0
5/20/2012	86	76	67	66	63	59	85	65	41	30.07	29.85	25	3	25	0
5/21/2012	88	74	57	66	60	55	93	64	36	30.12	29.98	11	1	13	0
5/22/2012	92	77	59	66	62	56	91	63	38	30.01	29.73	11	2	14	0
5/23/2012	92	82	68	70	64	53	71	56	42	29.75	29.49	26	6	28	0
5/24/2012	95	83	74	72	69	67	80	65	44	29.64	29.5	21	7	29	0
5/25/2012	93	83	72	72	70	68	85	66	46	29.86	29.64	27	6	27	0
5/26/2012	92	82	72	70	67	63	86	63	40	29.95	29.81	22	5	22	0
5/27/2012	91	81	70	70	65	62	87	61	42	29.91	29.75	22	6	23	0
5/28/2012	96	84	69	70	67	62	88	57	43	29.92	29.67	17	4	24	0.29
5/29/2012	96	81	67	74	69	63	92	69	46	29.85	29.71	19	2	22	0.05
5/30/2012	90	81	72	70	67	61	77	63	49	29.88	29.61	26	6	29	0.05
5/31/2012	83	72	63	68	64	59	94	75	56	29.92	29.61	28	4	29	0.75
6/1/2012	86	73	54	62	55	51	92	57	32	29.99	29.8	15	2	15	0
6/2/2012	95	82	67	71	64	57	77	57	35	29.87	29.72	17	2	18	0
6/3/2012	94	83	73	74	69	66	83	63	42	29.83	29.72	20	4	20	0
6/4/2012	94	83	73	74	70	66	85	67	48	29.83	29.69	15	3	19	0
6/5/2012	96	81	69	70	67	63	88	64	39	29.81	29.64	17	2	19	0
6/6/2012	97	79	68	71	67	64	91	70	38	29.85	29.67	26	4	26	0
6/7/2012	73	69	66	69	67	64	95	92	86	29.94	29.79	9	1	15	0.69
6/8/2012	83	74	68	69	67	65	93	80	59	29.97	29.81	15	2	15	0
6/9/2012	91	78	63	71	67	61	94	72	49	29.85	29.64	17	2	20	0
6/10/2012	95	84	72	75	71	67	84	66	49	29.71	29.63	21	4	21	0
6/11/2012	98	86	75	76	73	66	87	65	44	29.89	29.68	19	3	19	0
6/12/2012	88	77	66	76	68	63	90	74	45	30.11	29.84	23	3	44	1.15
6/13/2012	89	77	66	74	69	63	94	76	53	30.04	29.78	11	2	18	0

Date	Temperature			DewpointHig	DewpointAvg	DewpointLow	HumidityHigh	HumidityAvg	HumidityLow	PressureMaxI	PressureMinI	WindSpeedM	WindSpeedA	GustSpeedM	Precipitation
	HighF	AvgF	LowF	hF	F	F				n	n	axMPH	vaMPH	axMPH	SumIn
6/14/2012	94	84	73	73	71	68	90	67	45	29.87	29.75	17	4	19	0
6/15/2012	93	82	71	72	70	67	89	69	45	29.96	29.79	26	4	26	0.07
6/16/2012	93	82	73	73	70	67	88	67	44	29.98	29.85	17	2	17	0
6/17/2012	91	76	69	71	68	66	93	77	48	29.97	29.74	28	2	28	1.46
6/18/2012	92	81	69	71	68	65	93	68	43	29.79	29.68	20	4	20	0
6/19/2012	92	81	72	72	70	67	89	70	46	29.83	29.73	26	6	28	0
6/20/2012	90	80	73	73	71	68	90	76	52	29.91	29.81	22	5	24	0
6/21/2012	91	80	71	73	70	68	93	73	49	30	29.84	11	1	12	0
6/22/2012	94	82	66	70	67	63	91	64	41	29.94	29.79	10	1	10	0
6/23/2012	95	82	68	73	67	62	91	64	35	29.87	29.79	14	2	16	0
6/24/2012	98	83	65	72	66	62	89	60	36	29.92	29.81	12	1	12	0
6/25/2012	101	84	65	73	66	62	90	59	29	29.9	29.74	12	1	12	0
6/26/2012	104	88	68	72	67	63	87	55	28	29.78	29.66	12	1	13	0
6/27/2012	102	90	77	76	71	64	85	57	31	29.86	29.73	14	2	14	0
6/28/2012	99	88	76	70	65	57	72	48	27	29.97	29.85	17	2	17	0
6/29/2012	97	87	75	70	68	64	78	55	35	29.94	29.77	16	2	16	0
6/30/2012	95	85	74	72	69	67	81	61	43	29.85	29.73	18	3	18	0
7/1/2012	92	81	70	74	69	66	91	69	45	29.93	29.83	22	4	22	0
7/2/2012	93	83	75	75	70	65	85	67	43	30.01	29.86	16	3	17	0
7/3/2012	96	86	75	71	67	63	79	56	35	30	29.81	19	4	19	0
7/4/2012	97	86	75	72	68	63	80	56	36	29.95	29.81	18	4	20	0
7/5/2012	97	87	77	73	68	62	80	55	35	29.95	29.84	19	3	19	0
7/6/2012	98	87	75	72	66	62	79	53	33	29.99	29.85	15	2	15	0
7/7/2012	99	84	75	72	67	61	85	60	36	29.98	29.85	35	2	35	0
7/8/2012	96	82	69	74	70	66	92	69	41	29.97	29.83	16	2	18	0
7/9/2012	95	81	73	75	71	66	90	72	47	29.93	29.79	27	2	27	0.02
7/10/2012	90	80	70	74	71	68	94	76	52	29.91	29.79	18	3	22	0
7/11/2012	94	81	72	73	69	63	91	70	37	29.93	29.81	19	3	20	0
7/12/2012	93	82	69	74	69	65	92	67	44	29.9	29.81	16	3	18	0
7/13/2012	95	84	70	75	69	65	90	65	38	29.94	29.83	17	3	18	0
7/14/2012	95	83	69	72	68	65	91	63	39	29.97	29.84	17	2	17	0
7/15/2012	90	77	69	73	68	64	89	76	54	29.96	29.86	19	2	19	0.03
7/16/2012	94	80	68	73	68	63	91	71	44	29.96	29.81	20	3	22	0
7/17/2012	95	83	72	72	69	66	87	64	39	29.93	29.81	18	3	19	0
7/18/2012	99	86	73	74	70	67	91	62	37	29.96	29.83	16	3	16	0
7/19/2012	99	87	73	72	68	64	84	57	34	30.04	29.89	15	2	16	0
7/20/2012	103	89	78	72	69	65	76	55	31	30.01	29.86	29	2	30	0
7/21/2012	106	92	76	70	67	63	75	47	26	29.93	29.75	13	1	14	0
7/22/2012	100	88	78	72	69	66	79	55	35	29.94	29.83	16	3	16	0
7/23/2012	97	86	75	73	69	66	83	60	37	30.01	29.9	18	3	18	0
7/24/2012	98	86	74	72	69	67	86	58	40	30.01	29.82	17	3	18	0
7/25/2012	101	89	78	72	70	66	76	56	33	29.89	29.72	21	5	21	0
7/26/2012	100	89	78	72	70	68	77	56	38	29.86	29.72	18	4	18	0
7/27/2012	97	88	77	74	70	63	76	57	33	29.97	29.84	15	2	15	0
7/28/2012	102	89	76	72	67	63	80	51	30	30.05	29.9	15	1	15	0
7/29/2012	104	88	68	71	63	58	74	46	23	30.02	29.84	9	2	22	0
7/30/2012	104	91	77	71	65	59	70	45	25	29.95	29.8	20	2	23	0
7/31/2012	106	92	79	71	67	64	69	47	27	29.91	29.77	12	2	13	0
8/1/2012	107	94	79	70	67	64	71	44	26	29.88	29.71	15	2	16	0
8/2/2012	108	94	80	68	64	61	59	40	23	29.8	29.66	20	4	20	0
8/3/2012	104	92	78	70	67	63	68	47	29	29.8	29.69	22	4	22	0
8/4/2012	101	90	77	70	68	65	75	50	32	29.91	29.77	13	4	18	0
8/5/2012	102	90	78	71	68	64	70	50	34	30.05	29.92	18	2	20	0
8/6/2012	103	91	76	70	68	65	75	50	31	30.03	29.84	15	2	15	0
8/7/2012	105	90	78	70	67	65	65	48	30	29.9	29.78	23	2	23	0
8/8/2012	99	87	79	72	68	66	67	54	37	29.94	29.81	20	2	20	0
8/9/2012	105	90	73	72	68	59	83	52	24	29.9	29.73	15	2	15	0
8/10/2012	98	89	76	67	63	54	71	44	29	29.87	29.76	19	4	19	0
8/11/2012	100	82	62	60	56	53	77	43	23	29.94	29.8	14	1	15	0
8/12/2012	105	89	71	70	64	54	65	44	30	29.9	29.73	18	3	18	0
8/13/2012	102	88	74	70	61	48	80	45	21	30.04	29.9	21	3	21	0
8/14/2012	104	88	68	71	62	49	66	44	28	30.01	29.81	19	3	20	0
8/15/2012	99	86	75	72	67	62	77	55	32	29.99	29.83	21	4	24	0
8/16/2012	100	88	79	69	66	58	69	51	26	30.07	29.92	18	4	18	0
8/17/2012	100	82	71	74	68	64	91	66	37	30.05	29.9	15	1	15	0.08
8/18/2012	88	74	67	74	69	65	94	86	61	30.03	29.88	32	3	32	3.97
8/19/2012	91	76	66	72	67	62	94	77	40	30.04	29.92	11	1	14	0

Date	Temperature HighF	Temperature AvgF	Temperature LowF	DewpointHig hF	DewpointAvg F	DewpointLow F	HumidityHigh	HumidityAvg	HumidityLow	PressureMaxI n	PressureMinI n	WindSpeedM axMPH	WindSpeedA vgMPH	GustSpeedM axMPH	Precipitation SumIn
8/20/2012	91	78	63	66	62	58	92	61	34	30.05	29.92	14	2	14	0
8/21/2012	75	68	66	67	64	60	94	88	59	30.14	29.98	16	1	16	0.54
8/22/2012	87	73	63	70	65	61	95	78	48	30.18	30.03	13	1	13	0
8/23/2012	90	78	66	71	65	59	92	66	38	30.09	29.95	15	2	16	0
8/24/2012	93	81	70	74	69	65	92	69	46	29.99	29.82	17	2	19	0
8/25/2012	96	85	75	71	69	67	88	61	42	29.92	29.82	23	5	23	0
8/26/2012	91	79	73	75	72	70	94	80	51	30.06	29.91	14	1	14	0.62
8/27/2012	92	80	72	77	73	69	95	81	48	30.12	29.97	11	1	12	0.01
8/28/2012	92	81	71	75	72	68	93	76	53	30.04	29.9	17	2	18	0
8/29/2012	92	81	66	72	62	55	86	55	30	29.97	29.81	21	4	21	0
8/30/2012	94	83	70	69	64	58	75	53	38	29.88	29.74	23	3	23	0
8/31/2012	98	84	68	72	68	64	88	62	35	29.97	29.83	12	0	13	0
9/1/2012	99	87	77	74	70	66	83	59	37	30.07	29.94	12	2	12	0
9/2/2012	100	88	75	72	69	66	80	56	35	30.05	29.9	18	2	18	0
9/3/2012	101	88	77	71	66	59	75	50	25	30.01	29.86	15	1	16	0
9/4/2012	102	88	77	74	68	61	78	53	30	29.97	29.82	17	2	18	0
9/5/2012	102	88	76	71	66	58	71	49	30	29.92	29.79	14	2	14	0
9/6/2012	101	86	69	68	64	59	80	50	31	29.97	29.83	14	1	14	0
9/7/2012	103	89	74	71	66	62	70	48	30	29.92	29.76	21	1	21	0
9/8/2012	85	75	62	65	54	47	77	52	30	30.18	29.91	31	8	31	0
9/9/2012	86	69	52	55	48	45	82	52	25	30.24	30.1	13	1	13	0
9/10/2012	91	71	48	54	49	44	85	51	25	30.19	30.04	18	1	20	0
9/11/2012	90	76	59	61	54	47	82	49	28	30.14	30	21	2	21	0
9/12/2012	93	80	68	70	64	53	87	61	38	30.11	29.96	15	2	17	0
9/13/2012	79	74	66	72	67	61	93	80	58	30.24	30.03	23	3	26	0.54
9/14/2012	66	64	62	63	60	59	93	90	85	30.3	30.22	18	3	18	0.07
9/15/2012	72	66	62	63	61	59	91	84	71	30.3	30.16	8	1	8	0
9/16/2012	69	66	63	65	63	61	95	92	84	30.19	30.02	6	0	6	0.25
9/17/2012	82	71	65	66	64	62	95	81	55	30.04	29.84	11	1	11	0
9/18/2012	80	67	54	65	58	49	94	75	35	30.17	29.96	16	3	16	0
9/19/2012	87	66	47	62	52	44	94	65	30	30.21	30.06	13	1	13	0
9/20/2012	93	76	58	65	58	51	79	55	30	30.11	29.96	14	2	14	0
9/21/2012	95	78	63	63	55	49	84	51	22	30.04	29.94	13	1	16	0
9/22/2012	95	77	58	61	56	52	83	52	28	30.15	30.02	9	1	9	0
9/23/2012	95	77	57	65	58	53	89	57	29	30.22	30.09	11	1	12	0
9/24/2012	95	81	66	68	61	51	86	54	25	30.17	29.97	20	3	20	0
9/25/2012	93	82	71	68	63	59	85	57	33	30.03	29.89	23	6	24	0
9/26/2012	92	81	70	70	64	58	89	59	38	30.06	29.93	18	3	21	0
9/27/2012	88	77	69	70	64	58	86	66	40	30.14	30.03	11	1	12	0
9/28/2012	85	73	66	71	66	62	89	81	54	30.12	30	16	1	18	0
9/29/2012	72	67	65	68	65	62	94	92	87	30.04	29.85	27	7	27	1.15
9/30/2012	73	66	57	65	62	55	94	89	74	29.97	29.9	22	5	22	0
10/1/2012	80	66	52	65	56	51	95	74	40	29.98	29.89	17	3	17	0.01
10/2/2012	78	66	56	57	54	52	91	67	41	30.07	29.96	13	2	19	0
10/3/2012	84	67	49	60	54	48	94	68	38	30.07	29.96	16	1	16	0
10/4/2012	86	74	64	71	64	55	82	72	58	30.14	30.05	18	2	18	0
10/5/2012	86	69	58	67	59	51	79	71	52	30.15	30.02	17	2	18	0
10/6/2012	58	52	46	52	46	41	88	80	73	30.34	30.14	16	6	16	0
10/7/2012	51	48	46	41	38	34	83	68	54	30.4	30.28	19	4	20	0
10/8/2012	67	50	32	47	39	30	93	70	43	30.38	30.14	12	1	13	0
10/9/2012	86	67	50	65	57	46	86	71	49	30.14	29.89	21	3	22	0
10/10/2012	77	68	58	67	63	55	93	83	70	30.18	30.01	11	2	11	0
10/11/2012	88	74	64	72	67	61	93	80	54	30.19	30.06	18	2	20	0
10/12/2012	87	76	69	70	68	66	92	76	53	30.22	30.08	18	2	18	0
10/13/2012	83	77	71	73	70	66	86	80	65	30.11	29.84	26	7	26	0
10/14/2012	82	70	55	72	57	49	93	66	34	30.17	29.87	23	3	24	0.48
10/15/2012	82	63	47	58	50	45	94	69	32	30.2	30.03	11	0	11	0
10/16/2012	78	67	55	65	57	50	87	71	54	30.05	29.74	17	3	21	0
10/17/2012	87	75	59	68	59	45	90	63	32	29.84	29.65	22	3	23	0
10/18/2012	75	61	44	47	38	31	81	47	22	30.09	29.83	14	1	16	0
10/19/2012	80	57	38	44	38	34	88	56	22	30.14	29.96	14	1	14	0
10/20/2012	89	70	45	68	56	38	75	62	48	29.98	29.76	19	3	21	0
10/21/2012	90	80	73	71	69	66	85	69	49	29.93	29.82	25	5	25	0
10/22/2012	84	76	71	70	67	61	88	73	53	30.03	29.91	18	4	20	0
10/23/2012	85	77	70	70	67	65	86	73	54	30	29.9	21	4	21	0
10/24/2012	86	75	68	68	65	62	88	71	49	30.01	29.86	22	4	22	0
10/25/2012	84	69	56	68	58	42	84	70	55	30.16	29.84	25	6	25	0

Date	Temperature HighF	Temperature AvgF	Temperature LowF	DewpointHigh hF	DewpointAvg F	DewpointLow F	HumidityHigh	HumidityAvg	HumidityLow	PressureMaxI n	PressureMinI n	WindSpeedM axMPH	WindSpeedA vgMPH	GustSpeedM axMPH	Precipitation SumIn
10/26/2012	56	50	43	42	37	30	68	60	48	30.41	30.15	26	6	26	0
10/27/2012	58	44	31	33	29	25	83	58	30	30.45	30.26	14	2	15	0
10/28/2012	62	42	24	34	29	21	90	62	33	30.42	30.27	16	1	16	0
10/29/2012	70	47	26	36	30	24	90	58	26	30.41	30.2	10	0	10	0
10/30/2012	79	54	33	48	38	28	84	59	31	30.22	30.02	12	1	13	0
10/31/2012	84	63	46	54	47	41	91	61	28	30.12	30.03	10	1	10	0
11/1/2012	89	64	41	58	46	37	88	57	23	30.12	29.98	14	1	15	0
11/2/2012	88	72	54	61	54	48	87	55	30	30.06	29.93	18	2	19	0
11/3/2012	84	71	61	66	60	52	91	69	42	30.14	30	11	1	12	0
11/4/2012	76	61	46	53	46	40	87	61	35	30.23	30.11	12	1	16	0
11/5/2012	78	60	43	52	42	35	87	56	29	30.19	30.08	18	2	18	0
11/6/2012	79	55	35	45	39	31	83	57	29	30.25	30.11	14	0	14	0
11/7/2012	79	58	37	46	39	33	89	55	26	30.29	30.12	11	1	11	0
11/8/2012	84	67	49	58	49	39	75	55	37	30.15	30	24	4	26	0
11/9/2012	84	73	66	62	59	55	82	63	39	30.06	29.94	27	8	27	0
11/10/2012	81	73	67	62	60	57	81	66	46	30.03	29.85	28	9	29	0
11/11/2012	74	65	43	63	51	32	84	62	29	30.35	29.8	22	5	26	0.01
11/12/2012	55	41	27	34	25	19	86	58	29	30.61	30.35	14	2	14	0
11/13/2012	58	41	21	29	24	17	85	55	29	30.62	30.43	18	1	21	0
11/14/2012	63	44	25	32	26	20	82	53	25	30.53	30.35	8	0	9	0
11/15/2012	66	47	26	42	32	21	83	58	39	30.41	30.28	15	1	15	0
11/16/2012	64	46	31	36	30	23	83	58	30	30.43	30.31	14	1	15	0
11/17/2012	66	45	25	35	29	21	85	57	27	30.43	30.27	13	1	14	0
11/18/2012	70	56	39	45	38	30	72	54	33	30.29	30.15	18	2	18	0
11/19/2012	75	64	53	58	53	43	79	69	54	30.22	30.07	16	-9	18	0
11/20/2012	80	63	47	58	52	41	93	69	37	30.18	30.09	13	1	14	0
11/21/2012	79	59	39	60	47	36	92	67	42	30.25	30.09	15	1	15	0
11/22/2012	77	64	52	58	53	45	80	67	48	30.1	29.98	23	2	26	0
11/23/2012	66	57	36	56	36	22	91	51	25	30.44	30.06	26	5	30	0
11/24/2012	64	46	26	27	19	78	45	23	30.45	30.09	9	1	11	0	
11/25/2012	80	62	43	55	41	22	73	46	36	30.09	29.81	17	3	20	0
11/26/2012	77	62	50	58	48	34	91	63	31	30.26	29.83	25	4	26	0
11/27/2012	51	41	28	40	31	25	90	67	53	30.47	30.25	17	3	18	0
11/28/2012	66	46	24	44	34	22	99	69	39	30.45	30.26	15	1	15	0
11/29/2012	71	56	35	51	44	31	88	66	45	30.27	30.06	16	2	16	0
11/30/2012	79	64	50	59	55	47	93	74	48	30.12	29.96	16	2	16	0
12/1/2012	83	70	56	64	60	53	93	73	51	30.04	29.9	22	4	23	0
12/2/2012	82	72	60	65	61	56	90	72	47	30.08	29.94	18	3	18	0
12/3/2012	78	70	64	62	61	60	86	73	57	29.99	29.86	23	5	23	0
12/4/2012	71	60	46	61	42	26	92	56	31	30.27	29.96	19	3	19	0
12/5/2012	68	51	32	42	33	23	83	53	30	30.29	30.03	9	0	9	0

## **Appendix C**

USGS Historic Squaw Creek Reservoir Website Data – 1994 to 2012

# ----- WARNING -----

# The data you have obtained from this automated U.S. Geological Survey database  
# have not received Director's approval and as such are provisional and subject to  
# revision. The data are released on the condition that neither the USGS nor the  
# United States Government may be held liable for any damages resulting from its use.  
# Additional info: <http://waterdata.usgs.gov/tx/nwis/help/?provisional>  
#  
# File-format description: [http://waterdata.usgs.gov/nwis/?tab\\_delimited\\_format\\_info](http://waterdata.usgs.gov/nwis/?tab_delimited_format_info)  
# Automated-retrieval info: [http://waterdata.usgs.gov/nwis/?automated\\_retrieval\\_info](http://waterdata.usgs.gov/nwis/?automated_retrieval_info)  
#  
# Contact: [gs-w\\_support\\_nwisweb@usgs.gov](mailto:gs-w_support_nwisweb@usgs.gov)  
# retrieved: 2012-12-06 10:12:46 EST (caww02)  
#  
# Data for the following 1 site(s) are contained in this file  
# USGS 08091730 Squaw Ck Res nr Glen Rose, TX  
# -----

# Data provided for site 08091730  
# DD parameter statistic Description  
# 03 00062 32400 Elevation of reservoir water surface above datum, feet (Observation at midnight)  
# 03 00062 00001 Elevation of reservoir water surface above datum, feet (Maximum)  
# 03 00062 00002 Elevation of reservoir water surface above datum, feet (Minimum)  
# 03 00062 00003 Elevation of reservoir water surface above datum, feet (Mean)  
# 04 00054 32400 Reservoir storage, acre feet (Observation at midnight)  
# 04 00054 00001 Reservoir storage, acre feet (Maximum)  
# 04 00054 00002 Reservoir storage, acre feet (Minimum)  
# 04 00054 00003 Reservoir storage, acre feet (Mean)  
#

# Data-value qualification codes included in this output:  
# A Approved for publication -- Processing and review completed.  
# P Provisional data subject to revision.  
# e Value has been estimated.  
#

datetime	03_00062_00001	03_00062_00001_cd	03_00062_00002	03_00062_00002_cd	03_00062_00003	03_00062_00003_cd	03_00062_32400	03_00062_32400_cd	04_00054_00001	04_00054_00001_cd	04_00054_00002	04_00054_00002_cd	04_00054_00003	04_00054_00003_cd	04_00054_32400	04_00054_32400_cd
20d	14n	10s	14n	10s	14n	10s	14n	10s	14n	10s	14n	10s	14n	10s	14n	10s
10/1/1994							773.41	A							145800	A
10/2/1994							773.37	A							145700	A
10/3/1994							773.39	A							145700	A
10/4/1994							773.36	A							145600	A
10/5/1994							773.32	A							145500	A
10/6/1994							773.26	A							145300	A
10/7/1994							773.22	A							145200	A
10/8/1994							773.16	A							145000	A
10/9/1994							773.09	A							144800	A
10/10/1994							773.05	A							144600	A
10/11/1994							773	A							144500	A
10/12/1994							772.98	A							144400	A
10/13/1994							772.96	A							144400	A
10/14/1994							772.93	A							144300	A
10/15/1994							772.92	A							144200	A
10/16/1994							772.92	A							144200	A
10/17/1994							772.97	A							144400	A
10/18/1994							773.03	A							144600	A
10/19/1994							773.04	A							144600	A
10/20/1994							773.23	A							145200	A
10/21/1994							773.34	A							145600	A
10/22/1994							773.33	A							145500	A
10/23/1994							773.31	A							145500	A
10/24/1994							773.3	A							145400	A
10/25/1994							773.28	A							145400	A
10/26/1994							773.26	A							145300	A
10/27/1994							773.22	A							145200	A
10/28/1994							773.19	A							145100	A
10/29/1994							773.17	A							145000	A
10/30/1994							773.15	A							145000	A
10/31/1994							773.12	A							144900	A
11/1/1994							773.05	A							144600	A
11/2/1994							773.07	A							144700	A
11/3/1994							773.07	A							144700	A
11/4/1994							773.14	A							144900	A
11/5/1994							773.16	A							145000	A
11/6/1994							773.15	A							145000	A
11/7/1994							773.08	A							144700	A
11/8/1994							773.09	A							144800	A
11/9/1994							773.09	A							144800	A
11/10/1994							773.09	A							144800	A
11/11/1994							773.09	A							144800	A
11/12/1994							773.09	A							144800	A
11/13/1994							773.09	A							144800	A
11/14/1994							773.22	A							145200	A
11/15/1994							773.35	A							145600	A
11/16/1994							773.39	A							145700	A
11/17/1994							773.42	A							145800	A
11/18/1994							773.46	A							146000	A
11/19/1994							773.52	A							146200	A
11/20/1994							773.85	A							147200	A
11/21/1994							773.91	A							147400	A

datetime	03_00062_00001	03_00062_00001_cd	03_00062_00002	03_00062_00002_cd	03_00062_00003	03_00062_00003_cd	03_00062_32400	03_00062_32400_cd	04_00054_00001	04_00054_00001_cd	04_00054_00002	04_00054_00002_cd	04_00054_00003	04_00054_00003_cd	04_00054_32400	04_00054_32400_cd
20d	14n	10s	14n	10s	14n	10s	14n	10s	14n	10s	14n	10s	14n	10s	14n	10s
11/22/1994							773.97	A							147600	A
11/23/1994							773.99	A							147700	A
11/24/1994							774.02	A							147800	A
11/25/1994							774.07	A							147900	A
11/26/1994							774.11	A							148100	A
11/27/1994							774.12	A							148100	A
11/28/1994							774.14	A							148200	A
11/29/1994							774.15	A							148200	A
11/30/1994							774.17	A							148300	A
12/1/1994							774.2	A							148300	A
12/2/1994							774.22	A							148400	A
12/3/1994							774.24	A							148500	A
12/4/1994							774.26	A							148500	A
12/5/1994							774.28	A							148600	A
12/6/1994							774.24	A							148500	A
12/7/1994							774.22	A							148400	A
12/8/1994							774.25	A							148500	A
12/9/1994							774.27	A							148600	A
12/10/1994							774.24	A							148500	A
12/11/1994							774.21	A							148400	A
12/12/1994							774.17	A							148300	A
12/13/1994							774.15	A							148200	A
12/14/1994							774.14	A							148200	A
12/15/1994							774.11	A							148100	A
12/16/1994							774.07	A							147900	A
12/17/1994							774.07	A							147900	A
12/18/1994							774.05	A							147900	A
12/19/1994							774.02	A							147800	A
12/20/1994							774	A							147700	A
12/21/1994							773.98	A							147600	A
12/22/1994							773.95	A							147500	A
12/23/1994							773.93	A							147500	A
12/24/1994							773.91	A							147400	A
12/25/1994							773.89	A							147300	A
12/26/1994							773.87	A							147300	A
12/27/1994							773.89	A							147300	A
12/28/1994							773.93	A							147500	A
12/29/1994							773.93	A							147500	A
12/30/1994							773.92	A							147400	A
12/31/1994							773.91	A							147400	A
1/1/1995							773.88	A							147300	A
1/2/1995							773.86	A							147200	A
1/3/1995							773.85	A							147200	A
1/4/1995							773.81	A							147100	A
1/5/1995							773.78	A							147000	A
1/6/1995							773.74	A							146900	A
1/7/1995							773.72	A							146800	A
1/8/1995							773.71	A							146800	A
1/9/1995							773.71	A							146800	A
1/10/1995							773.69	A							146700	A
1/11/1995							773.68	A							146700	A
1/12/1995							773.67	A							146600	A
1/13/1995							773.61	A							146400	A
1/14/1995							773.58	A							146300	A
1/15/1995							773.57	A							146300	A
1/16/1995							773.54	A							146200	A
1/17/1995							773.57	A							146300	A
1/18/1995							773.58	A							146300	A
1/19/1995							773.57	A							146300	A
1/20/1995							773.56	A							146300	A
1/21/1995							773.55	A							146300	A
1/22/1995							773.51	A							146100	A
1/23/1995							773.49	A							146100	A
1/24/1995							773.46	A							146000	A
1/25/1995							773.45	A							145900	A
1/26/1995							773.49	A							146100	A
1/27/1995							773.46	A							146000	A
1/28/1995							773.43	A							145900	A
1/29/1995							773.39	A							145700	A
1/30/1995							773.35	A							145600	A
1/31/1995							773.33	A							145500	A
2/1/1995							773.33	A							145500	A
2/2/1995							773.31	A							145500	A
2/3/1995							773.25	A							145300	A
2/4/1995							773.23	A							145200	A
2/5/1995							773.2	A							145100	A
2/6/1995							773.18	A							145100	A
2/7/1995							773.14	A							144900	A
2/8/1995							773.11	A							144800	A
2/9/1995							773.07	A							144700	A
2/10/1995							773.04	A							144600	A
2/11/1995							773.02	A							144500	A
2/12/1995							772.97	A							144400	A
2/13/1995							772.95	A							144300	A
2/14/1995							772.92	A							144200	A



datetime	03_00062_00001	03_00062_00001_cd	03_00062_00002	03_00062_00002_cd	03_00062_00003	03_00062_00003_cd	03_00062_32400	03_00062_32400_cd	04_00054_00001	04_00054_00001_cd	04_00054_00002	04_00054_00002_cd	04_00054_00003	04_00054_00003_cd	04_00054_32400	04_00054_32400_cd
20d	14n	10s	14n	10s	14n	10s	14n	10s	14n	10s	14n	10s	14n	10s	14n	10s
2/15/1995							772.91	A							144200	A
2/16/1995							772.89	A							144100	A
2/17/1995							772.86	A							144000	A
2/18/1995							772.84	A							144000	A
2/19/1995							772.81	A							143900	A
2/20/1995							772.8	A							143800	A
2/21/1995							772.78	A							143800	A
2/22/1995							772.76	A							143700	A
2/23/1995							772.76	A							143700	A
2/24/1995							772.71	A							143600	A
2/25/1995							772.68	A							143500	A
2/26/1995							772.68	A							143500	A
2/27/1995							772.67	A							143400	A
2/28/1995							772.61	A							143200	A
3/1/1995							772.58	A							143100	A
3/2/1995							772.54	A							143000	A
3/3/1995							772.5	A							142900	A
3/4/1995							772.48	A							142800	A
3/5/1995							772.47	A							142800	A
3/6/1995							772.5	A							142900	A
3/7/1995							772.39	A							142500	A
3/8/1995							772.41	A							142600	A
3/9/1995							772.39	A							142500	A
3/10/1995							772.36	A							142500	A
3/11/1995							772.31	A							142300	A
3/12/1995							772.4	A							142600	A
3/13/1995							772.63	A							143300	A
3/14/1995							772.79	A							143800	A
3/15/1995							772.87	A							144100	A
3/16/1995							772.9	A							144200	A
3/17/1995							772.92	A							144200	A
3/18/1995							772.92	A							144200	A
3/19/1995							772.91	A							144200	A
3/20/1995							772.9	A							144200	A
3/21/1995							772.9	A							144200	A
3/22/1995							772.9	A							144200	A
3/23/1995							772.89	A							144100	A
3/24/1995							772.88	A							144100	A
3/25/1995							772.91	A							144200	A
3/26/1995							772.95	A							144300	A
3/27/1995							772.93	A							144300	A
3/28/1995							772.93	A							144300	A
3/29/1995							772.94	A							144300	A
3/30/1995							772.93	A							144300	A
3/31/1995							772.9	A							144200	A
4/1/1995							772.89	A							144100	A
4/2/1995							772.87	A							144100	A
4/3/1995							772.87	A							144100	A
4/4/1995							772.89	A							144100	A
4/5/1995							773.05	A							144600	A
4/6/1995							773.08	A							144700	A
4/7/1995							773.08	A							144700	A
4/8/1995							773.07	A							144700	A
4/9/1995							773.07	A							144700	A
4/10/1995							773.05	A							144600	A
4/11/1995							773.01	A							144500	A
4/12/1995							772.99	A							144400	A
4/13/1995							772.98	A							144400	A
4/14/1995							772.96	A							144400	A
4/15/1995							772.94	A							144300	A
4/16/1995							772.93	A							144300	A
4/17/1995							772.98	A							144400	A
4/18/1995							773.01	A							144500	A
4/19/1995							773.1	A							144800	A
4/20/1995							773.1	A							144800	A
4/21/1995							773.09	A							144800	A
4/22/1995							773.05	A							144600	A
4/23/1995							772.99	A							144400	A
4/24/1995							772.97	A							144400	A
4/25/1995							772.95	A							144300	A
4/26/1995							772.92	A							144200	A
4/27/1995							772.89	A							144100	A
4/28/1995							772.86	A							144000	A
4/29/1995							772.86	A							144000	A
4/30/1995							772.84	A							144000	A
5/1/1995							772.79	A							143800	A
5/2/1995							772.76	A							143700	A
5/3/1995							772.78	A							143800	A
5/4/1995							772.76	A							143700	A
5/5/1995							773.13	A							144900	A
5/6/1995							773.31	A							145500	A
5/7/1995							773.39	A							145700	A
5/8/1995							773.97	A							147600	A
5/9/1995							773.97	A							147600	A
5/10/1995							773.98	A							147600	A

datetime	03_00062_00001	03_00062_00001_cd	03_00062_00002	03_00062_00002_cd	03_00062_00003	03_00062_00003_cd	03_00062_32400	03_00062_32400_cd	04_00054_00001	04_00054_00001_cd	04_00054_00002	04_00054_00002_cd	04_00054_00003	04_00054_00003_cd	04_00054_32400	04_00054_32400_cd
20d	14n	10s	14n	10s	14n	10s	14n	10s	14n	10s	14n	10s	14n	10s	14n	10s
5/11/1995							773.97	A							147600	A
5/12/1995							773.97	A							147600	A
5/13/1995							773.97	A							147600	A
5/14/1995							773.97	A							147600	A
5/15/1995							773.97	A							147600	A
5/16/1995							773.94	A							147500	A
5/17/1995							773.91	A							147400	A
5/18/1995							773.85	A							147200	A
5/19/1995							773.84	A							147200	A
5/20/1995							773.81	A							147100	A
5/21/1995							773.77	A							147000	A
5/22/1995							773.74	A							146900	A
5/23/1995							773.69	A							146700	A
5/24/1995							773.69	A							146700	A
5/25/1995							773.67	A							146600	A
5/26/1995							773.64	A							146500	A
5/27/1995							773.64	A							146500	A
5/28/1995							773.6	A							146400	A
5/29/1995							773.6	A							146400	A
5/30/1995							773.57	A							146300	A
5/31/1995							773.67	A							146600	A
6/1/1995							773.68	A							146700	A
6/2/1995							773.65	A							146600	A
6/3/1995							773.6	A							146400	A
6/4/1995							773.57	A							146300	A
6/5/1995							773.53	A							146200	A
6/6/1995							773.56	A							146300	A
6/7/1995							773.54	A							146200	A
6/8/1995							773.51	A							146100	A
6/9/1995							773.49	A							146100	A
6/10/1995							774.22	A							148400	A
6/11/1995							775.4	A							152300	A
6/12/1995							775.4	A							152300	A
6/13/1995							775.38	A							152200	A
6/14/1995							775.36	A							152100	A
6/15/1995							775.35	A							152100	A
6/16/1995							775.33	A							152000	A
6/17/1995							775.33	A							152000	A
6/18/1995							775.32	A							152000	A
6/19/1995							775.32	A							152000	A
6/20/1995							775.33	A							152000	A
6/21/1995							775.34	A							152100	A
6/22/1995							775.33	A							152000	A
6/23/1995							775.33	A							152000	A
6/24/1995							775.33	A							152000	A
6/25/1995							775.3	A							151900	A
6/26/1995							775.29	A							151900	A
6/27/1995							775.34	A							152100	A
6/28/1995							775.32	A							152000	A
6/29/1995							775.32	A							152000	A
6/30/1995							775.3	A							151900	A
7/1/1995							775.29	A							151900	A
7/2/1995							775.27	A							151800	A
7/3/1995							775.25	A							151800	A
7/4/1995							775.22	A							151700	A
7/5/1995							775.29	A							151900	A
7/6/1995							775.3	A							151900	A
7/7/1995							775.29	A							151900	A
7/8/1995							775.29	A							151900	A
7/9/1995							775.28	A							151900	A
7/10/1995							775.28	A							151900	A
7/11/1995							775.29	A							151900	A
7/12/1995							775.28	A							151900	A
7/13/1995							775.27	A							151800	A
7/14/1995							775.25	A							151800	A
7/15/1995							775.24	A							151700	A
7/16/1995							775.24	A							151700	A
7/17/1995							775.25	A							151800	A
7/18/1995							775.24	A							151700	A
7/19/1995							775.25	A							151800	A
7/20/1995							775.23	A							151700	A
7/21/1995							775.21	A							151600	A
7/22/1995							775.19	A							151600	A
7/23/1995							775.21	A							151600	A
7/24/1995							775.17	A							151500	A
7/25/1995							775.16	A							151500	A
7/26/1995							775.14	A							151400	A
7/27/1995							775.13	A							151400	A
7/28/1995							775.13	A							151400	A
7/29/1995							775.11	A							151300	A
7/30/1995							775.09	A							151200	A
7/31/1995							776.81	A							156900	A
8/1/1995							776.59	A							156200	A
8/2/1995							776.93	A							157300	A
8/3/1995							776.73	A							156700	A

datetime	03_00062_00001	03_00062_00001_cd	03_00062_00002	03_00062_00002_cd	03_00062_00003	03_00062_00003_cd	03_00062_32400	03_00062_32400_cd	04_00054_00001	04_00054_00001_cd	04_00054_00002	04_00054_00002_cd	04_00054_00003	04_00054_00003_cd	04_00054_32400	04_00054_32400_cd
20d	14n	10s	14n	10s	14n	10s	14n	10s	14n	10s	14n	10s	14n	10s	14n	10s
8/4/1995							776.41	A							155600	A
8/5/1995							776.16	A							154800	A
8/6/1995							775.97	A							154100	A
8/7/1995							775.81	A							153600	A
8/8/1995							775.67	A							153200	A
8/9/1995							775.56	A							152800	A
8/10/1995							775.48	A							152500	A
8/11/1995							775.41	A							152300	A
8/12/1995							775.35	A							152100	A
8/13/1995							775.29	A							151900	A
8/14/1995							775.22	A							151700	A
8/15/1995							775.16	A							151500	A
8/16/1995							775.11	A							151300	A
8/17/1995							775.06	A							151100	A
8/18/1995							775.02	A							151000	A
8/19/1995							774.99	A							150900	A
8/20/1995							774.96	A							150800	A
8/21/1995							774.93	A							150700	A
8/22/1995							774.88	A							150600	A
8/23/1995							774.83	A							150400	A
8/24/1995							774.79	A							150300	A
8/25/1995							774.75	A							150100	A
8/26/1995							774.71	A							150000	A
8/27/1995							774.68	A							149900	A
8/28/1995							774.65	A							149800	A
8/29/1995							774.62	A							149700	A
8/30/1995							774.57	A							149600	A
8/31/1995							774.53	A							149400	A
9/1/1995							774.49	A							149300	A
9/2/1995							774.45	A							149200	A
9/3/1995							774.4	A							149000	A
9/4/1995							774.34	A							148800	A
9/5/1995							774.27	A							148600	A
9/6/1995							774.22	A							148400	A
9/7/1995							774.2	A							148300	A
9/8/1995							774.18	A							148300	A
9/9/1995							774.17	A							148300	A
9/10/1995							774.16	A							148200	A
9/11/1995							774.17	A							148300	A
9/12/1995							774.17	A							148300	A
9/13/1995							774.28	A							148600	A
9/14/1995							774.31	A							148700	A
9/15/1995							774.32	A							148700	A
9/16/1995							774.34	A							148800	A
9/17/1995							774.44	A							149100	A
9/18/1995							774.58	A							149600	A
9/19/1995							774.62	A							149700	A
9/20/1995							774.61	A							149700	A
9/21/1995							774.67	A							149900	A
9/22/1995							774.61	A							149700	A
9/23/1995							774.61	A							149700	A
9/24/1995							774.62	A							149700	A
9/25/1995							774.62	A							149700	A
9/26/1995							774.64	A							149800	A
9/27/1995							774.66	A							149800	A
9/28/1995							774.68	A							149900	A
9/29/1995							774.68	A							149900	A
9/30/1995							774.7	A							150000	A
10/1/1995							774.72	A							150000	A
10/2/1995							774.76	A							150200	A
10/3/1995							774.75	A							150100	A
10/4/1995							774.77	A							150200	A
10/5/1995							774.74	A							150100	A
10/6/1995							774.72	A							150000	A
10/7/1995							774.74	A							150100	A
10/8/1995							774.74	A							150100	A
10/9/1995							774.76	A							150200	A
10/10/1995							774.78	A							150200	A
10/11/1995							774.8	A							150300	A
10/12/1995							774.82	A							150400	A
10/13/1995							774.83	A							150400	A
10/14/1995							774.8	A							150300	A
10/15/1995							774.8	A							150300	A
10/16/1995							774.8	A							150300	A
10/17/1995							774.79	A							150300	A
10/18/1995							774.79	A							150300	A
10/19/1995							774.78	A							150200	A
10/20/1995							774.74	A							150100	A
10/21/1995							774.74	A							150100	A
10/22/1995							774.71	A							150000	A
10/23/1995							774.67	A							149900	A
10/24/1995							774.67	A							149900	A
10/25/1995							774.67	A							149900	A
10/26/1995							774.67	A							149900	A
10/27/1995							774.67	A							149900	A

datetime	03_00062_00001	03_00062_00001_cd	03_00062_00002	03_00062_00002_cd	03_00062_00003	03_00062_00003_cd	03_00062_32400	03_00062_32400_cd	04_00054_00001	04_00054_00001_cd	04_00054_00002	04_00054_00002_cd	04_00054_00003	04_00054_00003_cd	04_00054_32400	04_00054_32400_cd
20d	14n	10s	14n	10s	14n	10s	14n	10s	14n	10s	14n	10s	14n	10s	14n	10s
10/28/1995							774.66	A							149800	A
10/29/1995							774.65	A							149800	A
10/30/1995							774.66	A							149800	A
10/31/1995							774.7	A							150000	A
11/1/1995							774.81	A							150300	A
11/2/1995							774.78	A							150200	A
11/3/1995							774.76	A							150200	A
11/4/1995							774.76	A							150200	A
11/5/1995							774.77	A							150200	A
11/6/1995							774.79	A							150300	A
11/7/1995							774.78	A							150200	A
11/8/1995							774.79	A							150300	A
11/9/1995							774.77	A							150200	A
11/10/1995							774.78	A							150200	A
11/11/1995							774.76	A							150200	A
11/12/1995							774.76	A							150200	A
11/13/1995							774.78	A							150200	A
11/14/1995							774.78	A							150200	A
11/15/1995							774.8	A							150300	A
11/16/1995							774.81	A							150300	A
11/17/1995							774.85	A							150500	A
11/18/1995							774.87	A							150500	A
11/19/1995							774.9	A							150600	A
11/20/1995							774.92	A							150700	A
11/21/1995							774.91	A							150700	A
11/22/1995							774.89	A							150600	A
11/23/1995							774.87	A							150500	A
11/24/1995							774.86	A							150500	A
11/25/1995							774.87	A							150500	A
11/26/1995							774.84	A							150400	A
11/27/1995							774.82	A							150400	A
11/28/1995							774.76	A							150200	A
11/29/1995							774.72	A							150000	A
11/30/1995							774.69	A							149900	A
12/1/1995							774.66	A							149800	A
12/2/1995							774.64	A							149800	A
12/3/1995							774.62	A							149700	A
12/4/1995							774.59	A							149600	A
12/5/1995							774.56	A							149500	A
12/6/1995							774.52	A							149400	A
12/7/1995							774.48	A							149300	A
12/8/1995							774.46	A							149200	A
12/9/1995							774.37	A							148900	A
12/10/1995							774.33	A							148800	A
12/11/1995							774.29	A							148600	A
12/12/1995							774.28	A							148600	A
12/13/1995							774.25	A							148500	A
12/14/1995							774.24	A							148500	A
12/15/1995							774.22	A							148400	A
12/16/1995							774.2	A							148300	A
12/17/1995							774.25	A							148500	A
12/18/1995							774.2	A							148300	A
12/19/1995							774.16	A							148200	A
12/20/1995							774.12	A							148100	A
12/21/1995							774.09	A							148000	A
12/22/1995							774.05	A							147900	A
12/23/1995							774.01	A							147700	A
12/24/1995							773.97	A							147600	A
12/25/1995							773.95	A							147500	A
12/26/1995							773.93	A							147500	A
12/27/1995							773.9	A							147400	A
12/28/1995							773.87	A							147300	A
12/29/1995							773.83	A							147200	A
12/30/1995							773.82	A							147100	A
12/31/1995							773.79	A							147000	A
1/1/1996							773.78	A							147000	A
1/2/1996							773.7	A							146700	A
1/3/1996							773.66	A							146600	A
1/4/1996							773.64	A							146500	A
1/5/1996							773.61	A							146400	A
1/6/1996							773.55	A							146300	A
1/7/1996							773.49	A							146100	A
1/8/1996							773.47	A							146000	A
1/9/1996							773.45	A							145900	A
1/10/1996							773.44	A							145900	A
1/11/1996							773.39	A							145700	A
1/12/1996							773.41	A							145800	A
1/13/1996							773.42	A							145800	A
1/14/1996							773.42	A							145800	A
1/15/1996							773.41	A							145800	A
1/16/1996							773.43	A							145900	A
1/17/1996							773.43	A							145900	A
1/18/1996							773.38	A							145700	A
1/19/1996							773.37	A							145700	A
1/20/1996							773.36	A							145600	A

datetime	03_00062_00001	03_00062_00001_cd	03_00062_00002	03_00062_00002_cd	03_00062_00003	03_00062_00003_cd	03_00062_32400	03_00062_32400_cd	04_00054_00001	04_00054_00001_cd	04_00054_00002	04_00054_00002_cd	04_00054_00003	04_00054_00003_cd	04_00054_32400	04_00054_32400_cd
20d	14n	10s	14n	10s	14n	10s	14n	10s	14n	10s	14n	10s	14n	10s	14n	10s
1/21/1996							773.38	A							145700	A
1/22/1996							773.39	A							145700	A
1/23/1996							773.38	A							145700	A
1/24/1996							773.38	A							145700	A
1/25/1996							773.39	A							145700	A
1/26/1996							773.37	A							145700	A
1/27/1996							773.37	A							145700	A
1/28/1996							773.37	A							145700	A
1/29/1996							773.39	A							145700	A
1/30/1996							773.39	A							145700	A
1/31/1996							773.38	A							145700	A
2/1/1996							773.39	A							145700	A
2/2/1996							773.39	A							145700	A
2/3/1996							773.39	A							145700	A
2/4/1996							773.36	A							145600	A
2/5/1996							773.35	A							145600	A
2/6/1996							773.33	A							145500	A
2/7/1996							773.31	A							145500	A
2/8/1996							773.31	A							145500	A
2/9/1996							773.31	A							145500	A
2/10/1996							773.34	A							145600	A
2/11/1996							773.24	A							145300	A
2/12/1996							773.23	A							145200	A
2/13/1996							773.2	A							145100	A
2/14/1996							773.21	A							145200	A
2/15/1996							773.18	A							145100	A
2/16/1996							773.09	A							144800	A
2/17/1996							773.07	A							144700	A
2/18/1996							773.06	A							144700	A
2/19/1996							773.03	A							144600	A
2/20/1996							773.01	A							144500	A
2/21/1996							773.01	A							144500	A
2/22/1996							772.98	A							144400	A
2/23/1996							772.94	A							144300	A
2/24/1996							772.92	A							144200	A
2/25/1996							772.9	A							144200	A
2/26/1996							772.88	A							144100	A
2/27/1996							772.85	A							144000	A
2/28/1996							772.8	A							143800	A
2/29/1996							772.75	A							143700	A
3/1/1996							772.74	A							143700	A
3/2/1996							772.74	A							143700	A
3/3/1996							772.75	A							143700	A
3/4/1996							772.76	A							143700	A
3/5/1996							772.76	A							143700	A
3/6/1996							772.74	A							143700	A
3/7/1996							772.73	A							143600	A
3/8/1996							772.73	A							143600	A
3/9/1996							772.75	A							143700	A
3/10/1996							772.77	A							143800	A
3/11/1996							772.8	A							143800	A
3/12/1996							772.83	A							143900	A
3/13/1996							772.84	A							144000	A
3/14/1996							772.89	A							144100	A
3/15/1996							772.92	A							144200	A
3/16/1996							772.96	A							144400	A
3/17/1996							772.99	A							144400	A
3/18/1996							773	A							144500	A
3/19/1996							773	A							144500	A
3/20/1996							773.02	A							144500	A
3/21/1996							773.06	A							144700	A
3/22/1996							773.08	A							144700	A
3/23/1996							773.12	A							144900	A
3/24/1996							773.16	A							145000	A
3/25/1996							773.14	A							144900	A
3/26/1996							773.15	A							145000	A
3/27/1996							773.27	A							145300	A
3/28/1996							773.3	A							145400	A
3/29/1996							773.34	A							145600	A
3/30/1996							773.36	A							145600	A
3/31/1996							773.39	A							145700	A
4/1/1996							773.42	A							145800	A
4/2/1996							773.44	A							145900	A
4/3/1996							773.48	A							146000	A
4/4/1996							773.53	A							146200	A
4/5/1996							773.72	A							146800	A
4/6/1996							773.76	A							146900	A
4/7/1996							773.81	A							147100	A
4/8/1996							773.86	A							147200	A
4/9/1996							773.91	A							147400	A
4/10/1996							773.95	A							147500	A
4/11/1996							773.98	A							147600	A
4/12/1996							774.04	A							147800	A
4/13/1996							774.09	A							148000	A
4/14/1996							774.12	A							148100	A

datetime	03_00062_00001	03_00062_00001_cd	03_00062_00002	03_00062_00002_cd	03_00062_00003	03_00062_00003_cd	03_00062_32400	03_00062_32400_cd	04_00054_00001	04_00054_00001_cd	04_00054_00002	04_00054_00002_cd	04_00054_00003	04_00054_00003_cd	04_00054_32400	04_00054_32400_cd
20d	14n	10s	14n	10s	14n	10s	14n	10s	14n	10s	14n	10s	14n	10s	14n	10s
4/15/1996							774.13	A							148100	A
4/16/1996							774.18	A							148300	A
4/17/1996							774.23	A							148400	A
4/18/1996							774.27	A							148600	A
4/19/1996							774.31	A							148700	A
4/20/1996							774.36	A							148900	A
4/21/1996							774.4	A							149000	A
4/22/1996							774.53	A							149400	A
4/23/1996							774.58	A							149600	A
4/24/1996							774.6	A							149600	A
4/25/1996							774.64	A							149800	A
4/26/1996							774.68	A							149900	A
4/27/1996							774.69	A							149900	A
4/28/1996							774.77	A							150200	A
4/29/1996							774.74	A							150100	A
4/30/1996							774.79	A							150300	A
5/1/1996							774.83	A							150400	A
5/2/1996							774.84	A							150400	A
5/3/1996							774.84	A							150400	A
5/4/1996							774.87	A							150500	A
5/5/1996							774.87	A							150500	A
5/6/1996							774.9	A							150600	A
5/7/1996							774.9	A							150600	A
5/8/1996							774.91	A							150700	A
5/9/1996							774.91	A							150700	A
5/10/1996							774.92	A							150700	A
5/11/1996							774.91	A							150700	A
5/12/1996							774.92	A							150700	A
5/13/1996							774.92	A							150700	A
5/14/1996							774.91	A							150700	A
5/15/1996							774.89	A							150600	A
5/16/1996							774.86	A							150500	A
5/17/1996							774.84	A							150400	A
5/18/1996							774.82	A							150400	A
5/19/1996							774.83	A							150400	A
5/20/1996							774.83	A							150400	A
5/21/1996							774.85	A							150500	A
5/22/1996							774.86	A							150500	A
5/23/1996							774.85	A							150500	A
5/24/1996							774.83	A							150400	A
5/25/1996							774.83	A							150400	A
5/26/1996							774.83	A							150400	A
5/27/1996							774.83	A							150400	A
5/28/1996							774.86	A							150500	A
5/29/1996							774.86	A							150500	A
5/30/1996							774.88	A							150600	A
5/31/1996							774.93	A							150700	A
6/1/1996							774.95	A							150800	A
6/2/1996							774.96	A							150800	A
6/3/1996							774.98	A							150900	A
6/4/1996							775.04	A							151100	A
6/5/1996							775.01	A							151000	A
6/6/1996							774.97	A							150900	A
6/7/1996							774.94	A							150800	A
6/8/1996							774.87	A							150500	A
6/9/1996							774.84	A							150400	A
6/10/1996							774.8	A							150300	A
6/11/1996							774.77	A							150200	A
6/12/1996							774.78	A							150200	A
6/13/1996							774.82	A							150400	A
6/14/1996							774.83	A							150400	A
6/15/1996							774.84	A							150400	A
6/16/1996							774.85	A							150500	A
6/17/1996							774.86	A							150500	A
6/18/1996							774.87	A							150500	A
6/19/1996							774.87	A							150500	A
6/20/1996							774.84	A							150400	A
6/21/1996							774.83	A							150400	A
6/22/1996							774.82	A							150400	A
6/23/1996							774.8	A							150300	A
6/24/1996							774.79	A							150300	A
6/25/1996							774.79	A							150300	A
6/26/1996							774.78	A							150200	A
6/27/1996							774.77	A							150200	A
6/28/1996							774.76	A							150200	A
6/29/1996							774.76	A							150200	A
6/30/1996							774.76	A							150200	A
7/1/1996							774.76	A							150200	A
7/2/1996							774.76	A							150200	A
7/3/1996							774.77	A							150200	A
7/4/1996							774.77	A							150200	A
7/5/1996							774.75	A							150100	A
7/6/1996							774.72	A							150000	A
7/7/1996							774.7	A							150000	A
7/8/1996							774.7	A							150000	A

datetime	03_00062_00001	03_00062_00001_cd	03_00062_00002	03_00062_00002_cd	03_00062_00003	03_00062_00003_cd	03_00062_32400	03_00062_32400_cd	04_00054_00001	04_00054_00001_cd	04_00054_00002	04_00054_00002_cd	04_00054_00003	04_00054_00003_cd	04_00054_32400	04_00054_32400_cd
20d	14n	10s	14n	10s	14n	10s	14n	10s	14n	10s	14n	10s	14n	10s	14n	10s
7/9/1996							774.69	A							149900	A
7/10/1996							774.7	A							150000	A
7/11/1996							774.81	A							150300	A
7/12/1996							774.84	A							150400	A
7/13/1996							774.87	A							150500	A
7/14/1996							774.89	A							150600	A
7/15/1996							774.99	A							150900	A
7/16/1996							774.98	A							150900	A
7/17/1996							774.98	A							150900	A
7/18/1996							774.98	A							150900	A
7/19/1996							774.98	A							150900	A
7/20/1996							774.97	A							150900	A
7/21/1996							774.97	A							150900	A
7/22/1996							774.98	A							150900	A
7/23/1996							775.03	A							151000	A
7/24/1996							775.03	A							151000	A
7/25/1996							775.01	A							151000	A
7/26/1996							774.97	A							150900	A
7/27/1996							774.97	A							150900	A
7/28/1996							774.96	A							150800	A
7/29/1996							774.93	A							150700	A
7/30/1996							774.88	A							150600	A
7/31/1996							774.85	A							150500	A
8/1/1996							774.83	A							150400	A
8/2/1996							774.81	A							150300	A
8/3/1996							774.78	A							150200	A
8/4/1996							774.72	A							150000	A
8/5/1996							774.67	A							149900	A
8/6/1996							774.65	A							149800	A
8/7/1996							774.63	A							149700	A
8/8/1996							774.64	A							149800	A
8/9/1996							774.79	A							150300	A
8/10/1996							774.8	A							150300	A
8/11/1996							774.81	A							150300	A
8/12/1996							774.81	A							150300	A
8/13/1996							774.82	A							150400	A
8/14/1996							774.81	A							150300	A
8/15/1996							774.81	A							150300	A
8/16/1996							774.81	A							150300	A
8/17/1996							774.82	A							150400	A
8/18/1996							774.83	A							150400	A
8/19/1996							774.83	A							150400	A
8/20/1996							774.83	A							150400	A
8/21/1996							774.82	A							150400	A
8/22/1996							774.82	A							150400	A
8/23/1996							774.91	A							150700	A
8/24/1996							774.92	A							150700	A
8/25/1996							774.95	A							150800	A
8/26/1996							774.96	A							150800	A
8/27/1996							774.98	A							150900	A
8/28/1996							775.13	A							151400	A
8/29/1996							775.21	A							151600	A
8/30/1996							775.75	A							153400	A
8/31/1996							775.96	A							154100	A
9/1/1996							775.82	A							153600	A
9/2/1996							775.69	A							153200	A
9/3/1996							775.64	A							153100	A
9/4/1996							775.56	A							152800	A
9/5/1996							775.48	A							152500	A
9/6/1996							775.42	A							152300	A
9/7/1996							775.37	A							152200	A
9/8/1996							775.33	A							152000	A
9/9/1996							775.28	A							151900	A
9/10/1996							775.24	A							151700	A
9/11/1996							775.2	A							151600	A
9/12/1996							775.16	A							151500	A
9/13/1996							775.12	A							151300	A
9/14/1996							775.06	A							151100	A
9/15/1996							775.07	A							151200	A
9/16/1996							775.02	A							151000	A
9/17/1996							774.97	A							150900	A
9/18/1996							774.94	A							150800	A
9/19/1996							775.01	A							151000	A
9/20/1996							774.99	A							150900	A
9/21/1996							774.95	A							150800	A
9/22/1996							774.9	A							150600	A
9/23/1996							774.86	A							150500	A
9/24/1996							774.82	A							150400	A
9/25/1996							774.78	A							150200	A
9/26/1996							774.73	A							150100	A
9/27/1996							774.64	A							149800	A
9/28/1996							774.6	A							149600	A
9/29/1996							774.57	A							149600	A
9/30/1996							774.53	A							149400	A
10/1/1996							774.49	A							149300	A

datetime	03_00062_00001	03_00062_00001_cd	03_00062_00002	03_00062_00002_cd	03_00062_00003	03_00062_00003_cd	03_00062_32400	03_00062_32400_cd	04_00054_00001	04_00054_00001_cd	04_00054_00002	04_00054_00002_cd	04_00054_00003	04_00054_00003_cd	04_00054_32400	04_00054_32400_cd
20d	14n	10s	14n	10s	14n	10s	14n	10s	14n	10s	14n	10s	14n	10s	14n	10s
10/2/1996							774.46	A							149200	A
10/3/1996							774.4	A							149000	A
10/4/1996							774.37	A							148900	A
10/5/1996							774.33	A							148800	A
10/6/1996							774.3	A							148700	A
10/7/1996							774.27	A							148600	A
10/8/1996							774.21	A							148400	A
10/9/1996							774.19	A							148300	A
10/10/1996							774.15	A							148200	A
10/11/1996							774.11	A							148100	A
10/12/1996							774.06	A							147900	A
10/13/1996							774.02	A							147800	A
10/14/1996							773.99	A							147700	A
10/15/1996							773.96	A							147600	A
10/16/1996							773.93	A							147500	A
10/17/1996							773.88	A							147300	A
10/18/1996							773.83	A							147200	A
10/19/1996							773.78	A							147000	A
10/20/1996							773.75	A							146900	A
10/21/1996							773.77	A							147000	A
10/22/1996							773.73	A							146800	A
10/23/1996							773.69	A							146700	A
10/24/1996							773.67	A							146600	A
10/25/1996							773.64	A							146500	A
10/26/1996							773.63	A							146500	A
10/27/1996							773.95	A							147500	A
10/28/1996							774.11	A							148100	A
10/29/1996							774.11	A							148100	A
10/30/1996							774.1	A							148000	A
10/31/1996							774.09	A							148000	A
11/1/1996							774.03	A							147800	A
11/2/1996							774	A							147700	A
11/3/1996							773.97	A							147600	A
11/4/1996							773.95	A							147500	A
11/5/1996							773.93	A							147500	A
11/6/1996							774.01	A							147700	A
11/7/1996							774.11	A							148100	A
11/8/1996							774.08	A							148000	A
11/9/1996							774.07	A							147900	A
11/10/1996							774.06	A							147900	A
11/11/1996							774.05	A							147900	A
11/12/1996							774.03	A							147800	A
11/13/1996							774.02	A							147800	A
11/14/1996							774	A							147700	A
11/15/1996							773.97	A							147600	A
11/16/1996							773.96	A							147600	A
11/17/1996							774.01	A							147700	A
11/18/1996							774	A							147700	A
11/19/1996							774	A							147700	A
11/20/1996							773.98	A							147600	A
11/21/1996							773.96	A							147600	A
11/22/1996							773.94	A							147500	A
11/23/1996							774	A							147700	A
11/24/1996							774.32	A							148700	A
11/25/1996							774.34	A							148800	A
11/26/1996							774.34	A							148800	A
11/27/1996							774.34	A							148800	A
11/28/1996							774.34	A							148800	A
11/29/1996							774.55	A							149500	A
11/30/1996							774.55	A							149500	A
12/1/1996							774.54	A							149500	A
12/2/1996							774.53	A							149400	A
12/3/1996							774.52	A							149400	A
12/4/1996							774.51	A							149400	A
12/5/1996							774.49	A							149300	A
12/6/1996							774.47	A							149200	A
12/7/1996							774.45	A							149200	A
12/8/1996							774.43	A							149100	A
12/9/1996							774.42	A							149100	A
12/10/1996							774.39	A							149000	A
12/11/1996							774.38	A							148900	A
12/12/1996							774.36	A							148900	A
12/13/1996							774.35	A							148800	A
12/14/1996							774.34	A							148800	A
12/15/1996							774.28	A							148600	A
12/16/1996							774.25	A							148500	A
12/17/1996							774.2	A							148400	A
12/18/1996							774.14	A							148200	A
12/19/1996							774.11	A							148100	A
12/20/1996							774.07	A							147900	A
12/21/1996							774.04	A							147800	A
12/22/1996							774.03	A							147800	A
12/23/1996							774	A							147700	A
12/24/1996							773.97	A							147600	A
12/25/1996							773.93	A							147500	A



datetime	03_00062_00001	03_00062_00001_cd	03_00062_00002	03_00062_00002_cd	03_00062_00003	03_00062_00003_cd	03_00062_32400	03_00062_32400_cd	04_00054_00001	04_00054_00001_cd	04_00054_00002	04_00054_00002_cd	04_00054_00003	04_00054_00003_cd	04_00054_32400	04_00054_32400_cd
20d	14n	10s	14n	10s	14n	10s	14n	10s	14n	10s	14n	10s	14n	10s	14n	10s
12/26/1996							773.91	A							147400	A
12/27/1996							773.89	A							147300	A
12/28/1996							773.88	A							147300	A
12/29/1996							773.87	A							147300	A
12/30/1996							773.85	A							147200	A
12/31/1996							773.84	A							147200	A
1/1/1997							773.83	A							147200	A
1/2/1997							773.81	A							147100	A
1/3/1997							773.8	A							147100	A
1/4/1997							773.77	A							147000	A
1/5/1997							773.73	A							146800	A
1/6/1997							773.72	A							146800	A
1/7/1997							773.69	A							146700	A
1/8/1997							773.68	A							146700	A
1/9/1997							773.65	A							146600	A
1/10/1997							773.63	A							146500	A
1/11/1997							773.58	A							146300	A
1/12/1997							773.54	A							146200	A
1/13/1997							773.49	A							146100	A
1/14/1997							773.46	A							146000	A
1/15/1997							773.44	A							145900	A
1/16/1997							773.41	A							145800	A
1/17/1997							773.39	A							145700	A
1/18/1997							773.37	A							145700	A
1/19/1997							773.36	A							145600	A
1/20/1997							773.35	A							145600	A
1/21/1997							773.33	A							145500	A
1/22/1997							773.32	A							145500	A
1/23/1997							773.3	A							145400	A
1/24/1997							773.28	A							145400	A
1/25/1997							773.25	A							145300	A
1/26/1997							773.23	A							145200	A
1/27/1997							773.19	A							145100	A
1/28/1997							773.12	A							144900	A
1/29/1997							773.1	A							144800	A
1/30/1997							773.08	A							144700	A
1/31/1997							773.05	A							144600	A
2/1/1997							773.03	A							144600	A
2/2/1997							773.02	A							144500	A
2/3/1997							773.01	A							144500	A
2/4/1997							772.97	A							144400	A
2/5/1997							772.95	A							144300	A
2/6/1997							773.01	A							144500	A
2/7/1997							773.01	A							144500	A
2/8/1997							772.98	A							144400	A
2/9/1997							772.96	A							144400	A
2/10/1997							772.96	A							144400	A
2/11/1997							772.99	A							144400	A
2/12/1997							773.58	A							146300	A
2/13/1997							773.88	A							147300	A
2/14/1997							773.94	A							147500	A
2/15/1997							773.99	A							147700	A
2/16/1997							774.04	A							147800	A
2/17/1997							774.08	A							148000	A
2/18/1997							774.11	A							148100	A
2/19/1997							775.88	A							153800	A
2/20/1997							776.82	A							157000	A
2/21/1997							776.53	A							156000	A
2/22/1997							776.28	A							155200	A
2/23/1997							776.08	A							154500	A
2/24/1997							776.01	A							154300	A
2/25/1997							775.96	A							154100	A
2/26/1997							776.03	A							154300	A
2/27/1997							775.93	A							154000	A
2/28/1997							775.83	A							153700	A
3/1/1997							775.74	A							153400	A
3/2/1997							776.18	A							154800	A
3/3/1997							776.1	A							154600	A
3/4/1997							775.97	A							154100	A
3/5/1997							775.82	A							153600	A
3/6/1997							775.72	A							153300	A
3/7/1997							775.64	A							153100	A
3/8/1997							775.58	A							152900	A
3/9/1997							775.54	A							152700	A
3/10/1997							775.48	A							152500	A
3/11/1997							775.45	A							152400	A
3/12/1997							775.63	A							153000	A
3/13/1997							775.62	A							153000	A
3/14/1997							775.51	A							152600	A
3/15/1997							775.45	A							152400	A
3/16/1997							775.4	A							152300	A
3/17/1997							775.37	A							152200	A
3/18/1997							775.33	A							152000	A
3/19/1997							775.28	A							151900	A
3/20/1997							775.27	A							151800	A

datetime	03_00062_00001	03_00062_00001_cd	03_00062_00002	03_00062_00002_cd	03_00062_00003	03_00062_00003_cd	03_00062_32400	03_00062_32400_cd	04_00054_00001	04_00054_00001_cd	04_00054_00002	04_00054_00002_cd	04_00054_00003	04_00054_00003_cd	04_00054_32400	04_00054_32400_cd
20d	14n	10s	14n	10s	14n	10s	14n	10s	14n	10s	14n	10s	14n	10s	14n	10s
3/21/1997							775.26	A							151800	A
3/22/1997							775.22	A							151700	A
3/23/1997							775.2	A							151600	A
3/24/1997							775.17	A							151500	A
3/25/1997							775.22	A							151700	A
3/26/1997							775.2	A							151600	A
3/27/1997							775.17	A							151500	A
3/28/1997							775.15	A							151400	A
3/29/1997							775.11	A							151300	A
3/30/1997							775.08	A							151200	A
3/31/1997							775.05	A							151100	A
4/1/1997							775.02	A							151000	A
4/2/1997							775	A							151000	A
4/3/1997							775	A							151000	A
4/4/1997							775.75	A							153400	A
4/5/1997							775.84	A							153700	A
4/6/1997							775.74	A							153400	A
4/7/1997							775.65	A							153100	A
4/8/1997							775.58	A							152900	A
4/9/1997							775.51	A							152600	A
4/10/1997							775.44	A							152400	A
4/11/1997							775.4	A							152300	A
4/12/1997							775.31	A							152000	A
4/13/1997							775.27	A							151800	A
4/14/1997							775.24	A							151700	A
4/15/1997							775.22	A							151700	A
4/16/1997							775.2	A							151600	A
4/17/1997							775.18	A							151500	A
4/18/1997							775.16	A							151500	A
4/19/1997							775.14	A							151400	A
4/20/1997							775.13	A							151400	A
4/21/1997							775.12	A							151300	A
4/22/1997							775.06	A							151100	A
4/23/1997							775.03	A							151000	A
4/24/1997							774.97	A							150900	A
4/25/1997							775.25	A							151800	A
4/26/1997							775.39	A							152200	A
4/27/1997							775.37	A							152200	A
4/28/1997							775.34	A							152100	A
4/29/1997							775.31	A							152000	A
4/30/1997							775.27	A							151800	A
5/1/1997							775.23	A							151700	A
5/2/1997							775.19	A							151600	A
5/3/1997							775.15	A							151400	A
5/4/1997							775.12	A							151300	A
5/5/1997							775.08	A							151200	A
5/6/1997							775.05	A							151100	A
5/7/1997							775.03	A							151000	A
5/8/1997							775	A							151000	A
5/9/1997							776.55	A							156100	A
5/10/1997							776.31	A							155300	A
5/11/1997							776.1	A							154600	A
5/12/1997							775.92	A							154000	A
5/13/1997							775.78	A							153500	A
5/14/1997							775.69	A							153200	A
5/15/1997							775.61	A							153000	A
5/16/1997							775.53	A							152700	A
5/17/1997							775.47	A							152500	A
5/18/1997							775.41	A							152300	A
5/19/1997							775.37	A							152200	A
5/20/1997							775.31	A							152000	A
5/21/1997							775.27	A							151800	A
5/22/1997							775.24	A							151700	A
5/23/1997							775.22	A							151700	A
5/24/1997							775.21	A							151600	A
5/25/1997							775.18	A							151500	A
5/26/1997							775.16	A							151500	A
5/27/1997							775.13	A							151400	A
5/28/1997							775.08	A							151200	A
5/29/1997							775.05	A							151100	A
5/30/1997							775.04	A							151100	A
5/31/1997							774.99	A							150900	A
6/1/1997							774.96	A							150800	A
6/2/1997							774.94	A							150800	A
6/3/1997							774.9	A							150600	A
6/4/1997							774.88	A							150600	A
6/5/1997							774.83	A							150400	A
6/6/1997							774.81	A							150300	A
6/7/1997							774.77	A							150200	A
6/8/1997							774.74	A							150100	A
6/9/1997							774.72	A							150000	A
6/10/1997							774.77	A							150200	A
6/11/1997							774.74	A							150100	A
6/12/1997							774.7	A							150000	A
6/13/1997							774.66	A							149800	A

datetime	03_00062_00001	03_00062_00001_cd	03_00062_00002	03_00062_00002_cd	03_00062_00003	03_00062_00003_cd	03_00062_32400	03_00062_32400_cd	04_00054_00001	04_00054_00001_cd	04_00054_00002	04_00054_00002_cd	04_00054_00003	04_00054_00003_cd	04_00054_32400	04_00054_32400_cd
20d	14n	10s	14n	10s	14n	10s	14n	10s	14n	10s	14n	10s	14n	10s	14n	10s
6/14/1997							774.63	A							149700	A
6/15/1997							774.61	A							149700	A
6/16/1997							774.59	A							149600	A
6/17/1997							774.53	A							149400	A
6/18/1997							774.5	A							149300	A
6/19/1997							774.46	A							149200	A
6/20/1997							774.39	A							149000	A
6/21/1997							774.31	A							148700	A
6/22/1997							774.34	A							148800	A
6/23/1997							774.38	A							148900	A
6/24/1997							774.34	A							148800	A
6/25/1997							774.31	A							148700	A
6/26/1997							774.28	A							148600	A
6/27/1997							774.24	A							148500	A
6/28/1997							774.2	A							148300	A
6/29/1997							774.15	A							148200	A
6/30/1997							774.11	A							148100	A
7/1/1997							774.11	A							148100	A
7/2/1997							774.12	A							148100	A
7/3/1997							774.13	A							148100	A
7/4/1997							774.15	A							148200	A
7/5/1997							774.15	A							148200	A
7/6/1997							774.27	A							148600	A
7/7/1997							774.31	A							148700	A
7/8/1997							774.32	A							148700	A
7/9/1997							774.34	A							148800	A
7/10/1997							774.34	A							148800	A
7/11/1997							774.34	A							148800	A
7/12/1997							774.34	A							148800	A
7/13/1997							774.36	A							148900	A
7/14/1997							774.38	A							148900	A
7/15/1997							774.41	A							149000	A
7/16/1997							774.44	A							149100	A
7/17/1997							774.45	A							149200	A
7/18/1997							774.46	A							149200	A
7/19/1997							774.47	A							149200	A
7/20/1997							774.48	A							149300	A
7/21/1997							774.49	A							149300	A
7/22/1997							774.5	A							149300	A
7/23/1997							774.51	A							149400	A
7/24/1997							774.52	A							149400	A
7/25/1997							774.52	A							149400	A
7/26/1997							774.53	A							149400	A
7/27/1997							774.54	A							149500	A
7/28/1997							774.56	A							149500	A
7/29/1997							774.61	A							149700	A
7/30/1997							774.6	A							149600	A
7/31/1997							774.61	A							149700	A
8/1/1997							774.62	A							149700	A
8/2/1997							774.63	A							149700	A
8/3/1997							774.64	A							149800	A
8/4/1997							774.66	A							149800	A
8/5/1997							774.66	A							149800	A
8/6/1997							774.66	A							149800	A
8/7/1997							774.86	A							150500	A
8/8/1997							774.87	A							150500	A
8/9/1997							774.89	A							150600	A
8/10/1997							774.9	A							150600	A
8/11/1997							774.9	A							150600	A
8/12/1997							774.91	A							150700	A
8/13/1997							774.93	A							150700	A
8/14/1997							774.93	A							150700	A
8/15/1997							774.89	A							150600	A
8/16/1997							774.87	A							150500	A
8/17/1997							774.87	A							150500	A
8/18/1997							774.87	A							150500	A
8/19/1997							774.87	A							150500	A
8/20/1997							774.91	A							150700	A
8/21/1997							774.93	A							150700	A
8/22/1997							774.94	A							150800	A
8/23/1997							774.94	A							150800	A
8/24/1997							774.95	A							150800	A
8/25/1997							774.96	A							150800	A
8/26/1997							774.97	A							150900	A
8/27/1997							774.97	A							150900	A
8/28/1997							774.97	A							150900	A
8/29/1997							774.98	A							150900	A
8/30/1997							774.98	A							150900	A
8/31/1997							774.99	A							150900	A
9/1/1997							775	A							151000	A
9/2/1997							775.02	A							151000	A
9/3/1997							775.03	A							151000	A
9/4/1997							775.03	A							151000	A
9/5/1997							775.02	A							151000	A
9/6/1997							775.01	A							151000	A

datetime	03_00062_00001	03_00062_00001_cd	03_00062_00002	03_00062_00002_cd	03_00062_00003	03_00062_00003_cd	03_00062_32400	03_00062_32400_cd	04_00054_00001	04_00054_00001_cd	04_00054_00002	04_00054_00002_cd	04_00054_00003	04_00054_00003_cd	04_00054_32400	04_00054_32400_cd
20d	14n	10s	14n	10s	14n	10s	14n	10s	14n	10s	14n	10s	14n	10s	14n	10s
9/7/1997							775.01	A							151000	A
9/8/1997							775.02	A							151000	A
9/9/1997							774.99	A							150900	A
9/10/1997							774.96	A							150800	A
9/11/1997							774.95	A							150800	A
9/12/1997							774.92	A							150700	A
9/13/1997							774.91	A							150700	A
9/14/1997							774.91	A							150700	A
9/15/1997							774.91	A							150700	A
9/16/1997							774.89	A							150600	A
9/17/1997							774.88	A							150600	A
9/18/1997							774.88	A							150600	A
9/19/1997							774.86	A							150500	A
9/20/1997							774.86	A							150500	A
9/21/1997							774.84	A							150400	A
9/22/1997							774.84	A							150400	A
9/23/1997							774.81	A							150300	A
9/24/1997							774.78	A							150200	A
9/25/1997							774.76	A							150200	A
9/26/1997							774.76	A							150200	A
9/27/1997							774.72	A							150000	A
9/28/1997							774.68	A							149900	A
9/29/1997							774.63	A							149700	A
9/30/1997							774.59	A							149600	A
10/1/1997							774.55	A							149500	A
10/2/1997							774.52	A							149400	A
10/3/1997							774.5	A							149300	A
10/4/1997							774.5	A							149300	A
10/5/1997							774.48	A							149300	A
10/6/1997							774.49	A							149300	A
10/7/1997							774.53	A							149400	A
10/8/1997							774.54	A							149500	A
10/9/1997							774.57	A							149600	A
10/10/1997							774.57	A							149600	A
10/11/1997							774.66	A							149800	A
10/12/1997							774.72	A							150000	A
10/13/1997							774.69	A							149900	A
10/14/1997							774.68	A							149900	A
10/15/1997							774.69	A							149900	A
10/16/1997							774.7	A							150000	A
10/17/1997							774.7	A							150000	A
10/18/1997							774.7	A							150000	A
10/19/1997							774.7	A							150000	A
10/20/1997							774.71	A							150000	A
10/21/1997							774.72	A							150000	A
10/22/1997							774.71	A							150000	A
10/23/1997							774.84	A							150400	A
10/24/1997							774.85	A							150500	A
10/25/1997							774.81	A							150300	A
10/26/1997							774.77	A							150200	A
10/27/1997							774.77	A							150200	A
10/28/1997							774.76	A							150200	A
10/29/1997							774.78	A							150200	A
10/30/1997							774.8	A							150300	A
10/31/1997							774.83	A							150400	A
11/1/1997							774.82	A							150400	A
11/2/1997							774.81	A							150300	A
11/3/1997							774.81	A							150300	A
11/4/1997							774.83	A							150400	A
11/5/1997							774.85	A							150500	A
11/6/1997							774.85	A							150500	A
11/7/1997							774.87	A							150500	A
11/8/1997							774.88	A							150600	A
11/9/1997							774.9	A							150600	A
11/10/1997							774.89	A							150600	A
11/11/1997							774.92	A							150700	A
11/12/1997							774.98	A							150900	A
11/13/1997							775.02	A							151000	A
11/14/1997							775.04	A							151100	A
11/15/1997							774.99	A							150900	A
11/16/1997							774.97	A							150900	A
11/17/1997							774.94	A							150800	A
11/18/1997							774.92	A							150700	A
11/19/1997							774.9	A							150600	A
11/20/1997							774.89	A							150600	A
11/21/1997							774.86	A							150500	A
11/22/1997							774.85	A							150500	A
11/23/1997							774.84	A							150400	A
11/24/1997							774.82	A							150400	A
11/25/1997							774.8	A							150300	A
11/26/1997							774.8	A							150300	A
11/27/1997							774.79	A							150300	A
11/28/1997							774.81	A							150300	A
11/29/1997							774.77	A							150200	A
11/30/1997							774.74	A							150100	A

datetime	03_00062_00001	03_00062_00001_cd	03_00062_00002	03_00062_00002_cd	03_00062_00003	03_00062_00003_cd	03_00062_32400	03_00062_32400_cd	04_00054_00001	04_00054_00001_cd	04_00054_00002	04_00054_00002_cd	04_00054_00003	04_00054_00003_cd	04_00054_32400	04_00054_32400_cd
20d	14n	10s	14n	10s	14n	10s	14n	10s	14n	10s	14n	10s	14n	10s	14n	10s
12/1/1997							774.72	A							150000	A
12/2/1997							774.77	A							150200	A
12/3/1997							774.74	A							150100	A
12/4/1997							774.72	A							150000	A
12/5/1997							774.69	A							149900	A
12/6/1997							774.66	A							149800	A
12/7/1997							774.72	A							150000	A
12/8/1997							774.72	A							150000	A
12/9/1997							774.68	A							149900	A
12/10/1997							774.66	A							149800	A
12/11/1997							774.62	A							149700	A
12/12/1997							774.58	A							149600	A
12/13/1997							774.56	A							149500	A
12/14/1997							774.54	A							149500	A
12/15/1997							774.52	A							149400	A
12/16/1997							774.5	A							149300	A
12/17/1997							774.49	A							149300	A
12/18/1997							774.48	A							149300	A
12/19/1997							774.46	A							149200	A
12/20/1997							774.66	A							149800	A
12/21/1997							774.67	A							149900	A
12/22/1997							774.67	A							149900	A
12/23/1997							774.68	A							149900	A
12/24/1997							774.65	A							149800	A
12/25/1997							774.64	A							149800	A
12/26/1997							774.62	A							149700	A
12/27/1997							774.6	A							149600	A
12/28/1997							774.54	A							149500	A
12/29/1997							774.51	A							149400	A
12/30/1997							774.5	A							149300	A
12/31/1997							774.47	A							149200	A
1/1/1998							774.45	A							149200	A
1/2/1998							774.44	A							149100	A
1/3/1998							774.44	A							149100	A
1/4/1998							774.44	A							149100	A
1/5/1998							774.45	A							149200	A
1/6/1998							774.5	A							149300	A
1/7/1998							774.46	A							149200	A
1/8/1998							774.45	A							149200	A
1/9/1998							774.43	A							149100	A
1/10/1998							774.4	A							149000	A
1/11/1998							774.42	A							149100	A
1/12/1998							774.41	A							149000	A
1/13/1998							774.37	A							148900	A
1/14/1998							774.36	A							148900	A
1/15/1998							774.32	A							148700	A
1/16/1998							774.29	A							148600	A
1/17/1998							774.26	A							148500	A
1/18/1998							774.23	A							148400	A
1/19/1998							774.2	A							148400	A
1/20/1998							774.17	A							148300	A
1/21/1998							774.16	A							148200	A
1/22/1998							774.12	A							148100	A
1/23/1998							774.09	A							148000	A
1/24/1998							774.07	A							147900	A
1/25/1998							774.05	A							147900	A
1/26/1998							774	A							147700	A
1/27/1998							773.98	A							147600	A
1/28/1998							773.97	A							147600	A
1/29/1998							773.94	A							147500	A
1/30/1998							773.92	A							147400	A
1/31/1998							773.94	A							147500	A
2/1/1998							773.92	A							147400	A
2/2/1998							773.89	A							147300	A
2/3/1998							773.87	A							147300	A
2/4/1998							773.83	A							147200	A
2/5/1998							773.81	A							147100	A
2/6/1998							773.75	A							146900	A
2/7/1998							773.73	A							146800	A
2/8/1998							773.71	A							146800	A
2/9/1998							773.69	A							146700	A
2/10/1998							773.65	A							146600	A
2/11/1998							773.62	A							146500	A
2/12/1998							773.62	A							146500	A
2/13/1998							773.6	A							146400	A
2/14/1998							773.58	A							146300	A
2/15/1998							773.56	A							146300	A
2/16/1998							773.53	A							146200	A
2/17/1998							773.52	A							146200	A
2/18/1998							773.57	A							146300	A
2/19/1998							773.59	A							146400	A
2/20/1998							773.62	A							146500	A
2/21/1998							773.83	A							147200	A
2/22/1998							773.96	A							147600	A
2/23/1998							773.96	A							147600	A

datetime	03_00062_00001	03_00062_00001_cd	03_00062_00002	03_00062_00002_cd	03_00062_00003	03_00062_00003_cd	03_00062_32400	03_00062_32400_cd	04_00054_00001	04_00054_00001_cd	04_00054_00002	04_00054_00002_cd	04_00054_00003	04_00054_00003_cd	04_00054_32400	04_00054_32400_cd
20d	14n	10s	14n	10s	14n	10s	14n	10s	14n	10s	14n	10s	14n	10s	14n	10s
2/24/1998							773.94	A							147500	A
2/25/1998							774.19	A							148300	A
2/26/1998							774.29	A							148600	A
2/27/1998							774.28	A							148600	A
2/28/1998							774.24	A							148500	A
3/1/1998							774.21	A							148400	A
3/2/1998							774.18	A							148300	A
3/3/1998							774.15	A							148200	A
3/4/1998							774.13	A							148100	A
3/5/1998							774.1	A							148000	A
3/6/1998							774.11	A							148100	A
3/7/1998							774.13	A							148100	A
3/8/1998							774.1	A							148000	A
3/9/1998							774.08	A							148000	A
3/10/1998							774.08	A							148000	A
3/11/1998							774.06	A							147900	A
3/12/1998							774.05	A							147900	A
3/13/1998							774.08	A							148000	A
3/14/1998							774.15	A							148200	A
3/15/1998							774.24	A							148500	A
3/16/1998							776.46	A							155800	A
3/17/1998							776.25	A							155100	A
3/18/1998							776.07	A							154500	A
3/19/1998							775.86	A							153800	A
3/20/1998							775.73	A							153400	A
3/21/1998							775.64	A							153100	A
3/22/1998							775.58	A							152900	A
3/23/1998							775.52	A							152700	A
3/24/1998							775.47	A							152500	A
3/25/1998							775.42	A							152300	A
3/26/1998							775.38	A							152200	A
3/27/1998							775.33	A							152000	A
3/28/1998							775.3	A							151900	A
3/29/1998							775.28	A							151900	A
3/30/1998							775.29	A							151900	A
3/31/1998							775.24	A							151700	A
4/1/1998							775.22	A							151700	A
4/2/1998							775.19	A							151600	A
4/3/1998							775.14	A							151400	A
4/4/1998							775.12	A							151300	A
4/5/1998							775.1	A							151300	A
4/6/1998							775.08	A							151200	A
4/7/1998							775.05	A							151100	A
4/8/1998							775.02	A							151000	A
4/9/1998							775.01	A							151000	A
4/10/1998							774.99	A							150900	A
4/11/1998							774.95	A							150800	A
4/12/1998							774.91	A							150700	A
4/13/1998							774.89	A							150600	A
4/14/1998							774.88	A							150600	A
4/15/1998							774.86	A							150500	A
4/16/1998							774.83	A							150400	A
4/17/1998							774.81	A							150300	A
4/18/1998							774.81	A							150300	A
4/19/1998							774.81	A							150300	A
4/20/1998							774.83	A							150400	A
4/21/1998							774.81	A							150300	A
4/22/1998							774.82	A							150400	A
4/23/1998							774.82	A							150400	A
4/24/1998							774.81	A							150300	A
4/25/1998							774.79	A							150300	A
4/26/1998							774.79	A							150300	A
4/27/1998							774.79	A							150300	A
4/28/1998							774.78	A							150200	A
4/29/1998							774.77	A							150200	A
4/30/1998							774.79	A							150300	A
5/1/1998							774.79	A							150300	A
5/2/1998							774.8	A							150300	A
5/3/1998							774.79	A							150300	A
5/4/1998							774.79	A							150300	A
5/5/1998							774.79	A							150300	A
5/6/1998							774.78	A							150200	A
5/7/1998							774.78	A							150200	A
5/8/1998							774.76	A							150200	A
5/9/1998							774.72	A							150000	A
5/10/1998							774.72	A							150000	A
5/11/1998							774.69	A							149900	A
5/12/1998							774.68	A							149900	A
5/13/1998							774.66	A							149800	A
5/14/1998							774.65	A							149800	A
5/15/1998							774.61	A							149700	A
5/16/1998							774.59	A							149600	A
5/17/1998							774.55	A							149500	A
5/18/1998							774.52	A							149400	A
5/19/1998							774.49	A							149300	A

datetime	03_00062_00001	03_00062_00001_cd	03_00062_00002	03_00062_00002_cd	03_00062_00003	03_00062_00003_cd	03_00062_32400	03_00062_32400_cd	04_00054_00001	04_00054_00001_cd	04_00054_00002	04_00054_00002_cd	04_00054_00003	04_00054_00003_cd	04_00054_32400	04_00054_32400_cd
20d	14n	10s	14n	10s	14n	10s	14n	10s	14n	10s	14n	10s	14n	10s	14n	10s
5/20/1998							774.48	A							149300	A
5/21/1998							774.49	A							149300	A
5/22/1998							774.49	A							149300	A
5/23/1998							774.48	A							149300	A
5/24/1998							774.49	A							149300	A
5/25/1998							774.5	A							149300	A
5/26/1998							774.53	A							149400	A
5/27/1998							774.68	A							149900	A
5/28/1998							774.7	A							150000	A
5/29/1998							774.71	A							150000	A
5/30/1998							774.71	A							150000	A
5/31/1998							774.71	A							150000	A
6/1/1998							774.71	A							150000	A
6/2/1998							774.69	A							149900	A
6/3/1998							774.67	A							149900	A
6/4/1998							774.75	A							150100	A
6/5/1998							774.73	A							150100	A
6/6/1998							774.71	A							150000	A
6/7/1998							774.7	A							150000	A
6/8/1998							774.67	A							149900	A
6/9/1998							774.67	A							149900	A
6/10/1998							774.68	A							149900	A
6/11/1998							774.67	A							149900	A
6/12/1998							774.64	A							149800	A
6/13/1998							774.6	A							149600	A
6/14/1998							774.55	A							149500	A
6/15/1998							774.49	A							149300	A
6/16/1998							774.43	A							149100	A
6/17/1998							774.37	A							148900	A
6/18/1998							774.35	A							148800	A
6/19/1998							774.34	A							148800	A
6/20/1998							774.33	A							148800	A
6/21/1998							774.3	A							148700	A
6/22/1998							774.3	A							148700	A
6/23/1998							774.28	A							148600	A
6/24/1998							774.28	A							148600	A
6/25/1998							774.28	A							148600	A
6/26/1998							774.29	A							148600	A
6/27/1998							774.3	A							148700	A
6/28/1998							774.31	A							148700	A
6/29/1998							774.32	A							148700	A
6/30/1998							774.33	A							148800	A
7/1/1998							774.34	A							148800	A
7/2/1998							774.35	A							148800	A
7/3/1998							774.35	A							148800	A
7/4/1998							774.37	A							148900	A
7/5/1998							774.4	A							149000	A
7/6/1998							774.42	A							149100	A
7/7/1998							774.43	A							149100	A
7/8/1998							774.44	A							149100	A
7/9/1998							774.44	A							149100	A
7/10/1998							774.45	A							149200	A
7/11/1998							774.45	A							149200	A
7/12/1998							774.45	A							149200	A
7/13/1998							774.47	A							149200	A
7/14/1998							774.49	A							149300	A
7/15/1998							774.51	A							149400	A
7/16/1998							774.52	A							149400	A
7/17/1998							774.54	A							149500	A
7/18/1998							774.55	A							149500	A
7/19/1998							774.56	A							149500	A
7/20/1998							774.55	A							149500	A
7/21/1998							774.55	A							149500	A
7/22/1998							774.55	A							149500	A
7/23/1998							774.54	A							149500	A
7/24/1998							774.54	A							149500	A
7/25/1998							774.53	A							149400	A
7/26/1998							774.52	A							149400	A
7/27/1998							774.52	A							149400	A
7/28/1998							774.51	A							149400	A
7/29/1998							774.5	A							149300	A
7/30/1998							774.47	A							149200	A
7/31/1998							774.46	A							149200	A
8/1/1998							774.46	A							149200	A
8/2/1998							774.47	A							149200	A
8/3/1998							774.47	A							149200	A
8/4/1998							774.48	A							149300	A
8/5/1998							774.49	A							149300	A
8/6/1998							774.52	A							149400	A
8/7/1998							774.54	A							149500	A
8/8/1998							774.55	A							149500	A
8/9/1998							774.55	A							149500	A
8/10/1998							774.55	A							149500	A
8/11/1998							774.58	A							149600	A
8/12/1998							774.59	A							149600	A

datetime	03_00062_00001	03_00062_00001_cd	03_00062_00002	03_00062_00002_cd	03_00062_00003	03_00062_00003_cd	03_00062_32400	03_00062_32400_cd	04_00054_00001	04_00054_00001_cd	04_00054_00002	04_00054_00002_cd	04_00054_00003	04_00054_00003_cd	04_00054_32400	04_00054_32400_cd
20d	14n	10s	14n	10s	14n	10s	14n	10s	14n	10s	14n	10s	14n	10s	14n	10s
8/13/1998							774.56	A							149500	A
8/14/1998							774.53	A							149400	A
8/15/1998							774.5	A							149300	A
8/16/1998							774.46	A							149200	A
8/17/1998							774.47	A							149200	A
8/18/1998							774.48	A							149300	A
8/19/1998							774.5	A							149300	A
8/20/1998							774.51	A							149400	A
8/21/1998							774.52	A							149400	A
8/22/1998							774.52	A							149400	A
8/23/1998							774.53	A							149400	A
8/24/1998							774.54	A							149500	A
8/25/1998							774.55	A							149500	A
8/26/1998							774.56	A							149500	A
8/27/1998							774.57	A							149600	A
8/28/1998							774.59	A							149600	A
8/29/1998							774.6	A							149600	A
8/30/1998							774.61	A							149700	A
8/31/1998							774.63	A							149700	A
9/1/1998							774.64	A							149800	A
9/2/1998							774.66	A							149800	A
9/3/1998							774.67	A							149900	A
9/4/1998							774.68	A							149900	A
9/5/1998							774.67	A							149900	A
9/6/1998							774.68	A							149900	A
9/7/1998							774.69	A							149900	A
9/8/1998							774.7	A							150000	A
9/9/1998							774.7	A							150000	A
9/10/1998							774.67	A							149900	A
9/11/1998							774.67	A							149900	A
9/12/1998							774.65	A							149800	A
9/13/1998							774.66	A							149800	A
9/14/1998							774.69	A							149900	A
9/15/1998							774.7	A							150000	A
9/16/1998							774.76	A							150200	A
9/17/1998							774.78	A							150200	A
9/18/1998							774.82	A							150400	A
9/19/1998							774.84	A							150400	A
9/20/1998							774.87	A							150500	A
9/21/1998							774.88	A							150600	A
9/22/1998							774.89	A							150600	A
9/23/1998							774.9	A							150600	A
9/24/1998							774.92	A							150700	A
9/25/1998							774.93	A							150700	A
9/26/1998							774.93	A							150700	A
9/27/1998							774.96	A							150800	A
9/28/1998							774.99	A							150900	A
9/29/1998							775.01	A							151000	A
9/30/1998							775.02	A							151000	A
10/1/1998							775.02	A							151000	A
10/2/1998							775.01	A							151000	A
10/3/1998							775.03	A							151000	A
10/4/1998							775	A							151000	A
10/5/1998							775.08	A							151200	A
10/6/1998							775.09	A							151200	A
10/7/1998							775.07	A							151200	A
10/8/1998							775.07	A							151200	A
10/9/1998							775.07	A							151200	A
10/10/1998							775.06	A							151100	A
10/11/1998							775.06	A							151100	A
10/12/1998							775.07	A							151200	A
10/13/1998							775.07	A							151200	A
10/14/1998							775.07	A							151200	A
10/15/1998							775.05	A							151100	A
10/16/1998							775.02	A							151000	A
10/17/1998							775.04	A							151100	A
10/18/1998							775.02	A							151000	A
10/19/1998							774.98	A							150900	A
10/20/1998							775.01	A							151000	A
10/21/1998							774.99	A							150900	A
10/22/1998							774.96	A							150800	A
10/23/1998							774.94	A							150800	A
10/24/1998							774.92	A							150700	A
10/25/1998							774.91	A							150700	A
10/26/1998							774.89	A							150600	A
10/27/1998							774.88	A							150600	A
10/28/1998							774.87	A							150500	A
10/29/1998							774.86	A							150500	A
10/30/1998							774.85	A							150500	A
10/31/1998							774.83	A							150400	A
11/1/1998							774.92	A							150700	A
11/2/1998							774.87	A							150500	A
11/3/1998							774.84	A							150400	A
11/4/1998							774.76	A							150200	A
11/5/1998							774.69	A							149900	A



datetime	03_00062_00001	03_00062_00001_cd	03_00062_00002	03_00062_00002_cd	03_00062_00003	03_00062_00003_cd	03_00062_32400	03_00062_32400_cd	04_00054_00001	04_00054_00001_cd	04_00054_00002	04_00054_00002_cd	04_00054_00003	04_00054_00003_cd	04_00054_32400	04_00054_32400_cd
20d	14n	10s	14n	10s	14n	10s	14n	10s	14n	10s	14n	10s	14n	10s	14n	10s
11/6/1998							774.65	A							149800	A
11/7/1998							774.6	A							149600	A
11/8/1998							774.57	A							149600	A
11/9/1998							774.54	A							149500	A
11/10/1998							774.49	A							149300	A
11/11/1998							774.45	A							149200	A
11/12/1998							774.62	A							149700	A
11/13/1998							774.9	A							150600	A
11/14/1998							774.87	A							150500	A
11/15/1998							774.84	A							150400	A
11/16/1998							774.83	A							150400	A
11/17/1998							774.8	A							150300	A
11/18/1998							774.77	A							150200	A
11/19/1998							774.74	A							150100	A
11/20/1998							774.68	A							149900	A
11/21/1998							774.65	A							149800	A
11/22/1998							774.61	A							149700	A
11/23/1998							774.59	A							149600	A
11/24/1998							774.57	A							149600	A
11/25/1998							774.54	A							149500	A
11/26/1998							774.51	A							149400	A
11/27/1998							774.49	A							149300	A
11/28/1998							774.45	A							149200	A
11/29/1998							774.44	A							149100	A
11/30/1998							774.4	A							149000	A
12/1/1998							774.37	A							148900	A
12/2/1998							774.35	A							148800	A
12/3/1998							774.34	A							148800	A
12/4/1998							774.32	A							148700	A
12/5/1998							774.28	A							148600	A
12/6/1998							774.24	A							148500	A
12/7/1998							774.19	A							148300	A
12/8/1998							774.14	A							148200	A
12/9/1998							774.1	A							148000	A
12/10/1998							774.13	A							148100	A
12/11/1998							774.1	A							148000	A
12/12/1998							774.05	A							147900	A
12/13/1998							774.02	A							147800	A
12/14/1998							774	A							147700	A
12/15/1998							773.97	A							147600	A
12/16/1998							773.94	A							147500	A
12/17/1998							773.91	A							147400	A
12/18/1998							773.92	A							147400	A
12/19/1998							773.89	A							147300	A
12/20/1998							773.85	A							147200	A
12/21/1998							773.8	A							147100	A
12/22/1998							773.73	A							146800	A
12/23/1998							773.69	A							146700	A
12/24/1998							773.64	A							146500	A
12/25/1998							773.61	A							146400	A
12/26/1998							773.58	A							146300	A
12/27/1998							773.55	A							146300	A
12/28/1998							773.52	A							146200	A
12/29/1998							773.5	A							146100	A
12/30/1998							773.46	A							146000	A
12/31/1998							773.44	A							145900	A
1/1/1999							773.41	A							145800	A
1/2/1999							773.35	A							145600	A
1/3/1999							773.28	A							145400	A
1/4/1999							773.25	A							145300	A
1/5/1999							773.22	A							145200	A
1/6/1999							773.2	A							145100	A
1/7/1999							773.19	A							145100	A
1/8/1999							773.15	A							145000	A
1/9/1999							773.11	A							144800	A
1/10/1999							773.13	A							144900	A
1/11/1999							773.15	A							145000	A
1/12/1999							773.19	A							145100	A
1/13/1999							773.19	A							145100	A
1/14/1999							773.21	A							145200	A
1/15/1999							773.23	A							145200	A
1/16/1999							773.25	A							145300	A
1/17/1999							773.27	A							145300	A
1/18/1999							773.29	A							145400	A
1/19/1999							773.32	A							145500	A
1/20/1999							773.36	A							145600	A
1/21/1999							773.38	A							145700	A
1/22/1999							773.37	A							145700	A
1/23/1999							773.38	A							145700	A
1/24/1999							773.41	A							145800	A
1/25/1999							773.44	A							145900	A
1/26/1999							773.46	A							146000	A
1/27/1999							773.5	A							146100	A
1/28/1999							773.6	A							146400	A
1/29/1999							773.65	A							146600	A

datetime	03_00062_00001	03_00062_00001_cd	03_00062_00002	03_00062_00002_cd	03_00062_00003	03_00062_00003_cd	03_00062_32400	03_00062_32400_cd	04_00054_00001	04_00054_00001_cd	04_00054_00002	04_00054_00002_cd	04_00054_00003	04_00054_00003_cd	04_00054_32400	04_00054_32400_cd
20d	14n	10s	14n	10s	14n	10s	14n	10s	14n	10s	14n	10s	14n	10s	14n	10s
1/30/1999							773.65	A							146600	A
1/31/1999							773.68	A							146700	A
2/1/1999							773.72	A							146800	A
2/2/1999							773.75	A							146900	A
2/3/1999							773.78	A							147000	A
2/4/1999							773.82	A							147100	A
2/5/1999							773.86	A							147200	A
2/6/1999							773.9	A							147400	A
2/7/1999							773.94	A							147500	A
2/8/1999							773.99	A							147700	A
2/9/1999							774.02	A							147800	A
2/10/1999							774.07	A							147900	A
2/11/1999							774.05	A							147900	A
2/12/1999							774.06	A							147900	A
2/13/1999							774.1	A							148000	A
2/14/1999							774.1	A							148000	A
2/15/1999							774.05	A							147900	A
2/16/1999							774.01	A							147700	A
2/17/1999							773.98	A							147600	A
2/18/1999							773.94	A							147500	A
2/19/1999							773.9	A							147400	A
2/20/1999							773.88	A							147300	A
2/21/1999							773.82	A							147100	A
2/22/1999							773.78	A							147000	A
2/23/1999							773.75	A							146900	A
2/24/1999							773.72	A							146800	A
2/25/1999							773.7	A							146700	A
2/26/1999							773.69	A							146700	A
2/27/1999							773.64	A							146500	A
2/28/1999							773.61	A							146400	A
3/1/1999							773.61	A							146400	A
3/2/1999							773.61	A							146400	A
3/3/1999							773.61	A							146400	A
3/4/1999							773.62	A							146500	A
3/5/1999							773.63	A							146500	A
3/6/1999							773.65	A							146600	A
3/7/1999							773.65	A							146600	A
3/8/1999							773.75	A							146900	A
3/9/1999							773.76	A							146900	A
3/10/1999							773.8	A							147100	A
3/11/1999							773.82	A							147100	A
3/12/1999							773.83	A							147200	A
3/13/1999							773.79	A							147000	A
3/14/1999							773.78	A							147000	A
3/15/1999							773.8	A							147100	A
3/16/1999							773.82	A							147100	A
3/17/1999							773.84	A							147200	A
3/18/1999							773.94	A							147500	A
3/19/1999							773.98	A							147600	A
3/20/1999							774.01	A							147700	A
3/21/1999							774.05	A							147900	A
3/22/1999							774.09	A							148000	A
3/23/1999							774.11	A							148100	A
3/24/1999							774.16	A							148200	A
3/25/1999							774.18	A							148300	A
3/26/1999							774.22	A							148400	A
3/27/1999							774.26	A							148500	A
3/28/1999							774.3	A							148700	A
3/29/1999							774.34	A							148800	A
3/30/1999							774.38	A							148900	A
3/31/1999							774.42	A							149100	A
4/1/1999							774.47	A							149200	A
4/2/1999							774.53	A							149400	A
4/3/1999							774.64	A							149800	A
4/4/1999							774.69	A							149900	A
4/5/1999							774.71	A							150000	A
4/6/1999							774.75	A							150100	A
4/7/1999							774.79	A							150300	A
4/8/1999							774.84	A							150400	A
4/9/1999							774.89	A							150600	A
4/10/1999							774.92	A							150700	A
4/11/1999							774.96	A							150800	A
4/12/1999							775	A							151000	A
4/13/1999							775.03	A							151000	A
4/14/1999							775.05	A							151100	A
4/15/1999							775.03	A							151000	A
4/16/1999							775.04	A							151100	A
4/17/1999							775.05	A							151100	A
4/18/1999							775.07	A							151200	A
4/19/1999							775.1	A							151300	A
4/20/1999							775.12	A							151300	A
4/21/1999							775.13	A							151400	A
4/22/1999							775.16	A							151500	A
4/23/1999							775.19	A							151600	A
4/24/1999							775.2	A							151600	A

datetime	03_00062_00001	03_00062_00001_cd	03_00062_00002	03_00062_00002_cd	03_00062_00003	03_00062_00003_cd	03_00062_32400	03_00062_32400_cd	04_00054_00001	04_00054_00001_cd	04_00054_00002	04_00054_00002_cd	04_00054_00003	04_00054_00003_cd	04_00054_32400	04_00054_32400_cd
20d	14n	10s	14n	10s	14n	10s	14n	10s	14n	10s	14n	10s	14n	10s	14n	10s
4/25/1999							775.23	A							151700	A
4/26/1999							775.31	A							152000	A
4/27/1999							775.33	A							152000	A
4/28/1999							775.34	A							152100	A
4/29/1999							775.33	A							152000	A
4/30/1999							775.32	A							152000	A
5/1/1999							775.31	A							152000	A
5/2/1999							775.34	A							152100	A
5/3/1999							775.36	A							152100	A
5/4/1999							775.35	A							152100	A
5/5/1999							775.32	A							152000	A
5/6/1999							775.31	A							152000	A
5/7/1999							775.31	A							152000	A
5/8/1999							775.3	A							151900	A
5/9/1999							775.31	A							152000	A
5/10/1999							775.37	A							152200	A
5/11/1999							775.37	A							152200	A
5/12/1999							775.36	A							152100	A
5/13/1999							775.35	A							152100	A
5/14/1999							775.34	A							152100	A
5/15/1999							775.33	A							152000	A
5/16/1999							775.32	A							152000	A
5/17/1999							775.33	A							152000	A
5/18/1999							775.32	A							152000	A
5/19/1999							775.31	A							152000	A
5/20/1999							775.3	A							151900	A
5/21/1999							775.3	A							151900	A
5/22/1999							775.3	A							151900	A
5/23/1999							775.3	A							151900	A
5/24/1999							775.28	A							151900	A
5/25/1999							775.25	A							151800	A
5/26/1999							775.31	A							152000	A
5/27/1999							775.29	A							151900	A
5/28/1999							775.28	A							151900	A
5/29/1999							775.25	A							151800	A
5/30/1999							775.25	A							151800	A
5/31/1999							775.23	A							151700	A
6/1/1999							775.25	A							151800	A
6/2/1999							775.23	A							151700	A
6/3/1999							775.19	A							151600	A
6/4/1999							775.16	A							151500	A
6/5/1999							775.12	A							151300	A
6/6/1999							775.1	A							151300	A
6/7/1999							775.09	A							151200	A
6/8/1999							775.1	A							151300	A
6/9/1999							775.1	A							151300	A
6/10/1999							775.09	A							151200	A
6/11/1999							775.12	A							151300	A
6/12/1999							775.2	A							151600	A
6/13/1999							775.21	A							151600	A
6/14/1999							775.21	A							151600	A
6/15/1999							775.22	A							151700	A
6/16/1999							775.24	A							151700	A
6/17/1999							775.2	A							151600	A
6/18/1999							775.2	A							151600	A
6/19/1999							775.2	A							151600	A
6/20/1999							775.27	A							151800	A
6/21/1999							775.3	A							151900	A
6/22/1999							775.32	A							152000	A
6/23/1999							775.3	A							151900	A
6/24/1999							775.31	A							152000	A
6/25/1999							775.36	A							152100	A
6/26/1999							775.35	A							152100	A
6/27/1999							775.34	A							152100	A
6/28/1999							775.32	A							152000	A
6/29/1999							775.32	A							152000	A
6/30/1999							775.29	A							151900	A
7/1/1999							775.25	A							151800	A
7/2/1999							775.23	A							151700	A
7/3/1999							775.21	A							151600	A
7/4/1999							775.21	A							151600	A
7/5/1999							775.22	A							151700	A
7/6/1999							775.24	A							151700	A
7/7/1999							775.24	A							151700	A
7/8/1999							775.25	A							151800	A
7/9/1999							775.25	A							151800	A
7/10/1999							775.25	A							151800	A
7/11/1999							775.24	A							151700	A
7/12/1999							775.23	A							151700	A
7/13/1999							775.25	A							151800	A
7/14/1999							775.24	A							151700	A
7/15/1999							775.2	A							151600	A
7/16/1999							775.19	A							151600	A
7/17/1999							775.18	A							151500	A
7/18/1999							775.18	A							151500	A

datetime	03_00062_00001	03_00062_00001_cd	03_00062_00002	03_00062_00002_cd	03_00062_00003	03_00062_00003_cd	03_00062_32400	03_00062_32400_cd	04_00054_00001	04_00054_00001_cd	04_00054_00002	04_00054_00002_cd	04_00054_00003	04_00054_00003_cd	04_00054_32400	04_00054_32400_cd
20d	14n	10s	14n	10s	14n	10s	14n	10s	14n	10s	14n	10s	14n	10s	14n	10s
7/19/1999							775.18	A							151500	A
7/20/1999							775.2	A							151600	A
7/21/1999							775.18	A							151500	A
7/22/1999							775.17	A							151500	A
7/23/1999							775.17	A							151500	A
7/24/1999							775.17	A							151500	A
7/25/1999							775.17	A							151500	A
7/26/1999							775.18	A							151500	A
7/27/1999							775.18	A							151500	A
7/28/1999							775.19	A							151600	A
7/29/1999							775.18	A							151500	A
7/30/1999							775.18	A							151500	A
7/31/1999							775.16	A							151500	A
8/1/1999							775.16	A							151500	A
8/2/1999							775.19	A							151600	A
8/3/1999							775.22	A							151700	A
8/4/1999							775.23	A							151700	A
8/5/1999							775.25	A							151800	A
8/6/1999							775.25	A							151800	A
8/7/1999							775.25	A							151800	A
8/8/1999							775.25	A							151800	A
8/9/1999							775.26	A							151800	A
8/10/1999							775.26	A							151800	A
8/11/1999							775.24	A							151700	A
8/12/1999							775.22	A							151700	A
8/13/1999							775.23	A							151700	A
8/14/1999							775.25	A							151800	A
8/15/1999							775.24	A							151700	A
8/16/1999							775.24	A							151700	A
8/17/1999							775.24	A							151700	A
8/18/1999							775.25	A							151800	A
8/19/1999							775.25	A							151800	A
8/20/1999							775.24	A							151700	A
8/21/1999							775.24	A							151700	A
8/22/1999							775.23	A							151700	A
8/23/1999							775.23	A							151700	A
8/24/1999							775.25	A							151800	A
8/25/1999							775.25	A							151800	A
8/26/1999							775.25	A							151800	A
8/27/1999							775.23	A							151700	A
8/28/1999							775.24	A							151700	A
8/29/1999							775.24	A							151700	A
8/30/1999							775.24	A							151700	A
8/31/1999							775.24	A							151700	A
9/1/1999							775.22	A							151700	A
9/2/1999							775.21	A							151600	A
9/3/1999							775.22	A							151700	A
9/4/1999							775.23	A							151700	A
9/5/1999							775.25	A							151800	A
9/6/1999							775.27	A							151800	A
9/7/1999							775.27	A							151800	A
9/8/1999							775.26	A							151800	A
9/9/1999							775.26	A							151800	A
9/10/1999							775.25	A							151800	A
9/11/1999							775.23	A							151700	A
9/12/1999							775.23	A							151700	A
9/13/1999							775.24	A							151700	A
9/14/1999							775.2	A							151600	A
9/15/1999							775.17	A							151500	A
9/16/1999							775.14	A							151400	A
9/17/1999							775.1	A							151300	A
9/18/1999							775.08	A							151200	A
9/19/1999							775.05	A							151100	A
9/20/1999							775.01	A							151000	A
9/21/1999							774.93	A							150700	A
9/22/1999							774.88	A							150600	A
9/23/1999							774.85	A							150500	A
9/24/1999							774.81	A							150300	A
9/25/1999							774.77	A							150200	A
9/26/1999							774.74	A							150100	A
9/27/1999							774.72	A							150000	A
9/28/1999							774.69	A							149900	A
9/29/1999							774.62	A							149700	A
9/30/1999							774.61	A							149700	A
10/1/1999							774.58	A							149600	A
10/2/1999							774.56	A							149500	A
10/3/1999							774.56	A							149500	A
10/4/1999							774.53	A							149400	A
10/5/1999							774.52	A							149400	A
10/6/1999							774.5	A							149300	A
10/7/1999							774.48	A							149300	A
10/8/1999							774.48	A							149300	A
10/9/1999							774.47	A							149200	A
10/10/1999							774.47	A							149200	A
10/11/1999							774.47	A							149200	A

datetime	03_00062_00001	03_00062_00001_cd	03_00062_00002	03_00062_00002_cd	03_00062_00003	03_00062_00003_cd	03_00062_32400	03_00062_32400_cd	04_00054_00001	04_00054_00001_cd	04_00054_00002	04_00054_00002_cd	04_00054_00003	04_00054_00003_cd	04_00054_32400	04_00054_32400_cd
20d	14n	10s	14n	10s	14n	10s	14n	10s	14n	10s	14n	10s	14n	10s	14n	10s
10/12/1999							774.47	A							149200	A
10/13/1999							774.47	A							149200	A
10/14/1999							774.47	A							149200	A
10/15/1999							774.45	A							149200	A
10/16/1999							774.45	A							149200	A
10/17/1999							774.39	A							149000	A
10/18/1999							774.4	A							149000	A
10/19/1999							774.37	A							148900	A
10/20/1999							774.37	A							148900	A
10/21/1999							774.37	A							148900	A
10/22/1999							774.36	A							148900	A
10/23/1999							774.34	A							148800	A
10/24/1999							774.33	A							148800	A
10/25/1999							774.32	A							148700	A
10/26/1999							774.31	A							148700	A
10/27/1999							774.3	A							148700	A
10/28/1999							774.3	A							148700	A
10/29/1999							774.29	A							148600	A
10/30/1999							774.35	A							148800	A
10/31/1999							774.38	A							148900	A
11/1/1999							774.38	A							148900	A
11/2/1999							774.33	A							148800	A
11/3/1999							774.32	A							148700	A
11/4/1999							774.31	A							148700	A
11/5/1999							774.31	A							148700	A
11/6/1999							774.32	A							148700	A
11/7/1999							774.32	A							148700	A
11/8/1999							774.32	A							148700	A
11/9/1999							774.32	A							148700	A
11/10/1999							774.32	A							148700	A
11/11/1999							774.33	A							148800	A
11/12/1999							774.34	A							148800	A
11/13/1999							774.34	A							148800	A
11/14/1999							774.35	A							148800	A
11/15/1999							774.35	A							148800	A
11/16/1999							774.35	A							148800	A
11/17/1999							774.33	A							148800	A
11/18/1999							774.31	A							148700	A
11/19/1999							774.27	A							148600	A
11/20/1999							774.29	A							148600	A
11/21/1999							774.29	A							148600	A
11/22/1999							774.31	A							148700	A
11/23/1999							774.29	A							148600	A
11/24/1999							774.28	A							148600	A
11/25/1999							774.28	A							148600	A
11/26/1999							774.29	A							148600	A
11/27/1999							774.29	A							148600	A
11/28/1999							774.3	A							148700	A
11/29/1999							774.3	A							148700	A
11/30/1999							774.3	A							148700	A
12/1/1999							774.3	A							148700	A
12/2/1999							774.31	A							148700	A
12/3/1999							774.32	A							148700	A
12/4/1999							774.31	A							148700	A
12/5/1999							774.28	A							148600	A
12/6/1999							774.29	A							148600	A
12/7/1999							774.29	A							148600	A
12/8/1999							774.31	A							148700	A
12/9/1999							774.31	A							148700	A
12/10/1999							774.33	A							148800	A
12/11/1999							774.43	A							149100	A
12/12/1999							774.49	A							149300	A
12/13/1999							774.51	A							149400	A
12/14/1999							774.49	A							149300	A
12/15/1999							774.5	A							149300	A
12/16/1999							774.51	A							149400	A
12/17/1999							774.53	A							149400	A
12/18/1999							774.53	A							149400	A
12/19/1999							774.55	A							149500	A
12/20/1999							774.55	A							149500	A
12/21/1999							774.54	A							149500	A
12/22/1999							774.56	A							149500	A
12/23/1999							774.58	A							149600	A
12/24/1999							774.59	A							149600	A
12/25/1999							774.61	A							149700	A
12/26/1999							774.63	A							149700	A
12/27/1999							774.65	A							149800	A
12/28/1999							774.65	A							149800	A
12/29/1999							774.68	A							149900	A
12/30/1999							774.69	A							149900	A
12/31/1999							774.71	A							150000	A
1/1/2000							774.73	A							150100	A
1/2/2000							774.75	A							150100	A
1/3/2000							774.69	A							149900	A
1/4/2000							774.72	A							150000	A

datetime	03_00062_00001	03_00062_00001_cd	03_00062_00002	03_00062_00002_cd	03_00062_00003	03_00062_00003_cd	03_00062_32400	03_00062_32400_cd	04_00054_00001	04_00054_00001_cd	04_00054_00002	04_00054_00002_cd	04_00054_00003	04_00054_00003_cd	04_00054_32400	04_00054_32400_cd
20d	14n	10s	14n	10s	14n	10s	14n	10s	14n	10s	14n	10s	14n	10s	14n	10s
1/5/2000							774.72	A							150000	A
1/6/2000							774.74	A							150100	A
1/7/2000							774.85	A							150500	A
1/8/2000							774.88	A							150600	A
1/9/2000							774.89	A							150600	A
1/10/2000							774.9	A							150600	A
1/11/2000							774.93	A							150700	A
1/12/2000							774.95	A							150800	A
1/13/2000							774.95	A							150800	A
1/14/2000							774.95	A							150800	A
1/15/2000							774.97	A							150900	A
1/16/2000							775	A							151000	A
1/17/2000							775.03	A							151000	A
1/18/2000							775.05	A							151100	A
1/19/2000							775.07	A							151200	A
1/20/2000							775.05	A							151100	A
1/21/2000							775.05	A							151100	A
1/22/2000							775.07	A							151200	A
1/23/2000							775.09	A							151200	A
1/24/2000							775.09	A							151200	A
1/25/2000							775.1	A							151300	A
1/26/2000							775.09	A							151200	A
1/27/2000							775.14	A							151400	A
1/28/2000							775.14	A							151400	A
1/29/2000							775.14	A							151400	A
1/30/2000							775.15	A							151400	A
1/31/2000							775.16	A							151500	A
2/1/2000							775.18	A							151500	A
2/2/2000							775.17	A							151500	A
2/3/2000							775.18	A							151500	A
2/4/2000							775.15	A							151400	A
2/5/2000							775.14	A							151400	A
2/6/2000							775.13	A							151400	A
2/7/2000							775.11	A							151300	A
2/8/2000							775.09	A							151200	A
2/9/2000							775.08	A							151200	A
2/10/2000							775.07	A							151200	A
2/11/2000							775.06	A							151100	A
2/12/2000							775.02	A							151000	A
2/13/2000							774.98	A							150900	A
2/14/2000							774.95	A							150800	A
2/15/2000							774.94	A							150800	A
2/16/2000							774.92	A							150700	A
2/17/2000							774.9	A							150600	A
2/18/2000							774.86	A							150500	A
2/19/2000							774.81	A							150300	A
2/20/2000							774.78	A							150200	A
2/21/2000							774.75	A							150100	A
2/22/2000							774.82	A							150400	A
2/23/2000							774.78	A							150200	A
2/24/2000							774.74	A							150100	A
2/25/2000							774.73	A							150100	A
2/26/2000							774.68	A							149900	A
2/27/2000							774.65	A							149800	A
2/28/2000							774.6	A							149600	A
2/29/2000							774.57	A							149600	A
3/1/2000							774.54	A							149500	A
3/2/2000							774.51	A							149400	A
3/3/2000							774.45	A							149200	A
3/4/2000							774.42	A							149100	A
3/5/2000							774.38	A							148900	A
3/6/2000							774.35	A							148800	A
3/7/2000							774.33	A							148800	A
3/8/2000							774.29	A							148600	A
3/9/2000							774.27	A							148600	A
3/10/2000							774.29	A							148600	A
3/11/2000							774.24	A							148500	A
3/12/2000							774.23	A							148400	A
3/13/2000							774.22	A							148400	A
3/14/2000							774.26	A							148500	A
3/15/2000							774.26	A							148500	A
3/16/2000							774.23	A							148400	A
3/17/2000							774.21	A							148400	A
3/18/2000							774.19	A							148300	A
3/19/2000							774.16	A							148200	A
3/20/2000							774.14	A							148200	A
3/21/2000							774.14	A							148200	A
3/22/2000							774.13	A							148100	A
3/23/2000							774.15	A							148200	A
3/24/2000							774.16	A							148200	A
3/25/2000							774.33	A							148800	A
3/26/2000							774.39	A							149000	A
3/27/2000							774.39	A							149000	A
3/28/2000							774.4	A							149000	A
3/29/2000							774.38	A							148900	A

datetime	03_00062_00001	03_00062_00001_cd	03_00062_00002	03_00062_00002_cd	03_00062_00003	03_00062_00003_cd	03_00062_32400	03_00062_32400_cd	04_00054_00001	04_00054_00001_cd	04_00054_00002	04_00054_00002_cd	04_00054_00003	04_00054_00003_cd	04_00054_32400	04_00054_32400_cd
20d	14n	10s	14n	10s	14n	10s	14n	10s	14n	10s	14n	10s	14n	10s	14n	10s
3/30/2000							774.35	A							148800	A
3/31/2000							774.34	A							148800	A
4/1/2000							774.36	A							148900	A
4/2/2000							774.34	A							148800	A
4/3/2000							774.31	A							148700	A
4/4/2000							774.3	A							148700	A
4/5/2000							774.29	A							148600	A
4/6/2000							774.29	A							148600	A
4/7/2000							774.3	A							148700	A
4/8/2000							774.27	A							148600	A
4/9/2000							774.26	A							148500	A
4/10/2000							774.26	A							148500	A
4/11/2000							774.38	A							148900	A
4/12/2000							774.42	A							149100	A
4/13/2000							774.45	A							149200	A
4/14/2000							774.46	A							149200	A
4/15/2000							774.48	A							149300	A
4/16/2000							774.49	A							149300	A
4/17/2000							774.52	A							149400	A
4/18/2000							774.55	A							149500	A
4/19/2000							774.54	A							149500	A
4/20/2000							774.54	A							149500	A
4/21/2000							774.55	A							149500	A
4/22/2000							774.55	A							149500	A
4/23/2000							774.53	A							149400	A
4/24/2000							774.54	A							149500	A
4/25/2000							774.56	A							149500	A
4/26/2000							774.58	A							149600	A
4/27/2000							774.58	A							149600	A
4/28/2000							774.59	A							149600	A
4/29/2000							774.59	A							149600	A
4/30/2000							774.64	A							149800	A
5/1/2000							774.66	A							149800	A
5/2/2000							774.68	A							149900	A
5/3/2000							774.73	A							150100	A
5/4/2000							774.76	A							150200	A
5/5/2000							774.77	A							150200	A
5/6/2000							774.77	A							150200	A
5/7/2000							774.77	A							150200	A
5/8/2000							774.77	A							150200	A
5/9/2000							774.77	A							150200	A
5/10/2000							774.78	A							150200	A
5/11/2000							774.79	A							150300	A
5/12/2000							774.78	A							150200	A
5/13/2000							774.75	A							150100	A
5/14/2000							774.74	A							150100	A
5/15/2000							774.74	A							150100	A
5/16/2000							774.73	A							150100	A
5/17/2000							774.71	A							150000	A
5/18/2000							774.75	A							150100	A
5/19/2000							774.94	A							150800	A
5/20/2000							774.97	A							150900	A
5/21/2000							775.01	A							151000	A
5/22/2000							775.02	A							151000	A
5/23/2000							775.04	A							151100	A
5/24/2000							775.05	A							151100	A
5/25/2000							775.05	A							151100	A
5/26/2000							775.07	A							151200	A
5/27/2000							775.11	A							151300	A
5/28/2000							775.14	A							151400	A
5/29/2000							775.17	A							151500	A
5/30/2000							775.18	A							151500	A
5/31/2000							775.18	A							151500	A
6/1/2000							775.18	A							151500	A
6/2/2000							775.23	A							151700	A
6/3/2000							775.5	A							152600	A
6/4/2000							776.88	A							157200	A
6/5/2000							776.48	A							155800	A
6/6/2000							776.18	A							154800	A
6/7/2000							775.97	A							154100	A
6/8/2000							775.81	A							153600	A
6/9/2000							775.67	A							153200	A
6/10/2000							775.6	A							152900	A
6/11/2000							776.11	A							154600	A
6/12/2000							776.03	A							154300	A
6/13/2000							775.86	A							153800	A
6/14/2000							775.89	A							153900	A
6/15/2000							775.9	A							153900	A
6/16/2000							775.76	A							153500	A
6/17/2000							775.66	A							153100	A
6/18/2000							775.59	A							152900	A
6/19/2000							775.51	A							152600	A
6/20/2000							775.43	A							152400	A
6/21/2000							775.35	A							152100	A
6/22/2000							775.31	A							152000	A

datetime	03_00062_00001	03_00062_00001_cd	03_00062_00002	03_00062_00002_cd	03_00062_00003	03_00062_00003_cd	03_00062_32400	03_00062_32400_cd	04_00054_00001	04_00054_00001_cd	04_00054_00002	04_00054_00002_cd	04_00054_00003	04_00054_00003_cd	04_00054_32400	04_00054_32400_cd
20d	14n	10s	14n	10s	14n	10s	14n	10s	14n	10s	14n	10s	14n	10s	14n	10s
6/23/2000							775.25	A							151800	A
6/24/2000							775.18	A							151500	A
6/25/2000							775.13	A							151400	A
6/26/2000							775.12	A							151300	A
6/27/2000							775.14	A							151400	A
6/28/2000							775.15	A							151400	A
6/29/2000							775.16	A							151500	A
6/30/2000							775.17	A							151500	A
7/1/2000							775.17	A							151500	A
7/2/2000							775.15	A							151400	A
7/3/2000							775.14	A							151400	A
7/4/2000							775.12	A							151300	A
7/5/2000							775.12	A							151300	A
7/6/2000							775.12	A							151300	A
7/7/2000							775.12	A							151300	A
7/8/2000							775.12	A							151300	A
7/9/2000							775.12	A							151300	A
7/10/2000							775.09	A							151200	A
7/11/2000							775.09	A							151200	A
7/12/2000							775.11	A							151300	A
7/13/2000							775.12	A							151300	A
7/14/2000							775.14	A							151400	A
7/15/2000							775.14	A							151400	A
7/16/2000							775.12	A							151300	A
7/17/2000							775.09	A							151200	A
7/18/2000							775.09	A							151200	A
7/19/2000							775.1	A							151300	A
7/20/2000							775.11	A							151300	A
7/21/2000							775.11	A							151300	A
7/22/2000							775.12	A							151300	A
7/23/2000							775.12	A							151300	A
7/24/2000							775.11	A							151300	A
7/25/2000							775.1	A							151300	A
7/26/2000							775.1	A							151300	A
7/27/2000							775.1	A							151300	A
7/28/2000							775.1	A							151300	A
7/29/2000							775.12	A							151300	A
7/30/2000							775.13	A							151400	A
7/31/2000							775.14	A							151400	A
8/1/2000							775.16	A							151500	A
8/2/2000							775.18	A							151500	A
8/3/2000							775.19	A							151600	A
8/4/2000							775.19	A							151600	A
8/5/2000							775.19	A							151600	A
8/6/2000							775.19	A							151600	A
8/7/2000							775.19	A							151600	A
8/8/2000							775.18	A							151500	A
8/9/2000							775.19	A							151600	A
8/10/2000							775.19	A							151600	A
8/11/2000							775.21	A							151600	A
8/12/2000							775.23	A							151700	A
8/13/2000							775.23	A							151700	A
8/14/2000							775.23	A							151700	A
8/15/2000							775.23	A							151700	A
8/16/2000							775.24	A							151700	A
8/17/2000							775.25	A							151800	A
8/18/2000							775.26	A							151800	A
8/19/2000							775.25	A							151800	A
8/20/2000							775.24	A							151700	A
8/21/2000							775.24	A							151700	A
8/22/2000							775.23	A							151700	A
8/23/2000							775.24	A							151700	A
8/24/2000							775.26	A							151800	A
8/25/2000							775.26	A							151800	A
8/26/2000							775.27	A							151800	A
8/27/2000							775.27	A							151800	A
8/28/2000							775.27	A							151800	A
8/29/2000							775.26	A							151800	A
8/30/2000							775.25	A							151800	A
8/31/2000							775.25	A							151800	A
9/1/2000							775.25	A							151800	A
9/2/2000							775.25	A							151800	A
9/3/2000							775.26	A							151800	A
9/4/2000							775.27	A							151800	A
9/5/2000							775.25	A							151800	A
9/6/2000							775.22	A							151700	A
9/7/2000							775.22	A							151700	A
9/8/2000							775.21	A							151600	A
9/9/2000							775.21	A							151600	A
9/10/2000							775.2	A							151600	A
9/11/2000							775.2	A							151600	A
9/12/2000							775.19	A							151600	A
9/13/2000							775.19	A							151600	A
9/14/2000							775.21	A							151600	A
9/15/2000							775.2	A							151600	A



datetime	03_00062_00001	03_00062_00001_cd	03_00062_00002	03_00062_00002_cd	03_00062_00003	03_00062_00003_cd	03_00062_32400	03_00062_32400_cd	04_00054_00001	04_00054_00001_cd	04_00054_00002	04_00054_00002_cd	04_00054_00003	04_00054_00003_cd	04_00054_32400	04_00054_32400_cd
20d	14n	10s	14n	10s	14n	10s	14n	10s	14n	10s	14n	10s	14n	10s	14n	10s
9/16/2000							775.19	A							151600	A
9/17/2000							775.19	A							151600	A
9/18/2000							775.18	A							151500	A
9/19/2000							775.16	A							151500	A
9/20/2000							775.16	A							151500	A
9/21/2000							775.13	A							151400	A
9/22/2000							775.13	A							151400	A
9/23/2000							775.13	A							151400	A
9/24/2000							775.09	A							151200	A
9/25/2000							775.04	A							151100	A
9/26/2000							775.05	A							151100	A
9/27/2000							775.06	A							151100	A
9/28/2000							775.08	A							151200	A
9/29/2000							775.09	A							151200	A
9/30/2000							775.1	A							151300	A
10/1/2000	775.09	A	775.07	A	775.08	A	775.09	A	151200	A	151200	A	151200	A	151200	A
10/2/2000	775.08	A	775.06	A	775.07	A	775.08	A	151200	A	151100	A	151200	A	151200	A
10/3/2000	775.08	A	775.06	A	775.07	A	775.09	A	151200	A	151100	A	151200	A	151200	A
10/4/2000	775.09	A	775.07	A	775.08	A	775.11	A	151200	A	151200	A	151200	A	151300	A
10/5/2000	775.12	A	775.09	A	775.12	A	775.12	A	151300	A	151200	A	151300	A	151300	A
10/6/2000	775.12	A	775.07	A	775.09	A	775.1	A	151300	A	151200	A	151300	A	151300	A
10/7/2000	775.09	A	775.06	A	775.06	A	775.06	A	151200	A	151000	A	151100	A	151100	A
10/8/2000	775.05	A	775.01	A	775.03	A	775.03	A	151100	A	151000	A	151000	A	151000	A
10/9/2000	775.02	A	775.01	A	775.02	A	775.04	A	151000	A	151000	A	151000	A	151100	A
10/10/2000	775.04	A	775.02	A	775.03	A	775.05	A	151100	A	151000	A	151000	A	151100	A
10/11/2000	775.05	A	775.03	A	775.04	A	775.06	A	151100	A	151000	A	151100	A	151100	A
10/12/2000	775.07	A	775.04	A	775.05	A	775.09	A	151200	A	151100	A	151100	A	151200	A
10/13/2000	775.1	A	775.07	A	775.08	A	775.11	A	151300	A	151200	A	151200	A	151300	A
10/14/2000	775.12	A	775.09	A	775.11	A	775.14	A	151300	A	151200	A	151300	A	151400	A
10/15/2000	775.18	A	775.12	A	775.14	A	775.18	A	151500	A	151300	A	151400	A	151500	A
10/16/2000	775.24	A	775.16	A	775.2	A	775.22	A	151700	A	151500	A	151600	A	151700	A
10/17/2000	775.2	A	775.19	A	775.2	A	775.22	A	151600	A	151600	A	151600	A	151700	A
10/18/2000	775.22	A	775.2	A	775.21	A	775.24	A	151700	A	151600	A	151600	A	151700	A
10/19/2000	775.25	A	775.22	A	775.24	A	775.26	A	151800	A	151700	A	151800	A	151800	A
10/20/2000	775.28	A	775.24	A	775.26	A	775.3	A	151900	A	151700	A	151900	A	151900	A
10/21/2000	775.33	A	775.28	A	775.29	A	775.33	A	152000	A	151900	A	151900	A	152000	A
10/22/2000	775.36	A	775.31	A	775.35	A	775.38	A	152100	A	152000	A	152100	A	152200	A
10/23/2000	775.46	A	775.34	A	775.37	A	775.47	A	152500	A	152100	A	152200	A	152500	A
10/24/2000	775.45	A	775.44	A	775.44	A	775.44	A	152400	A	152300	A	152400	A	152400	A
10/25/2000	775.43	A	775.37	A	775.4	A	775.4	A	152400	A	152200	A	152300	A	152300	A
10/26/2000	775.38	A	775.33	A	775.36	A	775.35	A	152200	A	152000	A	152100	A	152100	A
10/27/2000	775.33	A	775.3	A	775.32	A	775.32	A	152000	A	151900	A	152000	A	152000	A
10/28/2000	775.3	A	775.27	A	775.29	A	775.32	A	151900	A	151800	A	151900	A	152000	A
10/29/2000	775.56	A	775.3	A	775.52	A	775.55	A	152800	A	151900	A	152700	A	152800	A
10/30/2000	775.53	A	775.47	A	775.5	A	775.49	A	152700	A	152500	A	152600	A	152600	A
10/31/2000	775.48	A	775.4	A	775.45	A	775.42	A	152500	A	152300	A	152400	A	152300	A
11/1/2000	775.43	A	775.36	A	775.4	A	775.4	A	152400	A	152100	A	152300	A	152300	A
11/2/2000	775.38	A	775.35	A	775.37	A	775.38	A	152200	A	152100	A	152200	A	152200	A
11/3/2000	775.44	A	775.36	A	775.4	A	775.46	A	152400	A	152100	A	152300	A	152500	A
11/4/2000	775.44	A	775.39	A	775.41	A	775.41	A	152400	A	152200	A	152300	A	152300	A
11/5/2000	775.8	A	775.36	A	775.46	A	775.82	A	153600	A	152100	A	152500	A	153600	A
11/6/2000	775.83	A	775.74	A	775.79	A	775.76	A	153700	A	153400	A	153500	A	153500	A
11/7/2000	775.74	A	775.63	A	775.68	A	775.66	A	153400	A	153000	A	153200	A	153100	A
11/8/2000	775.71	A	775.54	A	775.61	A	775.56	A	153300	A	152700	A	152900	A	152800	A
11/9/2000	775.55	A	775.48	A	775.51	A	775.5	A	152800	A	152500	A	152600	A	152600	A
11/10/2000	775.48	A	775.41	A	775.45	A	775.43	A	152500	A	152300	A	152400	A	152400	A
11/11/2000	775.41	A	775.36	A	775.38	A	775.38	A	152300	A	152100	A	152200	A	152200	A
11/12/2000	775.4	A	775.34	A	775.37	A	775.37	A	152300	A	152100	A	152200	A	152200	A
11/13/2000	775.36	A	775.29	A	775.32	A	775.31	A	152100	A	151900	A	152000	A	152000	A
11/14/2000	775.29	A	775.26	A	775.28	A	775.28	A	151900	A	151800	A	151900	A	151900	A
11/15/2000	775.28	A	775.23	A	775.25	A	775.24	A	151900	A	151700	A	151800	A	151700	A
11/16/2000	775.29	A	775.23	A	775.25	A	775.26	A	151900	A	151700	A	151800	A	151800	A
11/17/2000	775.25	A	775.21	A	775.22	A	775.22	A	151800	A	151600	A	151700	A	151700	A
11/18/2000	775.22	A	775.21	A	775.21	A	775.22	A	151700	A	151600	A	151600	A	151700	A
11/19/2000	775.21	A	775.2	A	775.2	A	775.21	A	151600	A	151600	A	151600	A	151600	A
11/20/2000	775.21	A	775.19	A	775.2	A	775.2	A	151600	A	151600	A	151600	A	151600	A
11/21/2000	775.2	A	775.18	A	775.19	A	775.19	A	151600	A	151500	A	151600	A	151600	A
11/22/2000	775.2	A	775.18	A	775.18	A	775.2	A	151600	A	151500	A	151600	A	151600	A
11/23/2000	775.24	A	775.18	A	775.2	A	775.25	A	151700	A	151500	A	151600	A	151800	A
11/24/2000	775.25	A	775.19	A	775.22	A	775.22	A	151800	A	151600	A	151700	A	151700	A
11/25/2000	775.22	A	775.2	A	775.2	A	775.21	A	151700	A	151600	A	151600	A	151600	A
11/26/2000	775.21	A	775.19	A	775.2	A	775.21	A	151600	A	151600	A	151600	A	151600	A
11/27/2000	775.21	A	775.19	A	775.2	A	775.21	A	151600	A	151600	A	151600	A	151600	A
11/28/2000	775.22	A	775.2	A	775.21	A	775.22	A	151700	A	151600	A	151600	A	151700	A
11/29/2000	775.23	A	775.18	A	775.2	A	775.2	A	151700	A	151500	A	151600	A	151600	A
11/30/2000	775.19	A	775.17	A	775.18	A	775.19	A	151600	A	151500	A	151600	A	151600	A
12/1/2000	775.21	A	775.15	A	775.18	A	775.17	A	151600	A	151400	A	151500	A	151500	A
12/2/2000	775.16	A	775.13	A	775.14	A	775.14	A	151500	A	151400	A	151400	A	151400	A
12/3/2000	775.14	A	775.12	A	775.13	A	775.13	A	151400	A	151300	A	151400	A	151400	A
12/4/2000	775.13	A	775.12	A	775.12	A	775.13	A	151400	A	151300	A	151400	A	151400	A
12/5/2000	775.13	A	775.11	A	775.12	A	775.14	A	151400	A	151300	A	151400	A	151400	A
12/6/2000	775.14	A	775.09	A	775.12	A	775.11	A	151400	A	151200	A	151300	A	151300	A
12/7/2000	775.11	A	775.1	A	775.1	A	775.11	A	151300	A	151300	A	151300	A	151300	A
12/8/2000	775.12	A	775.09	A	775.1	A	775.11	A	151300	A	151200	A	151300	A	151300	A
12/9/2000	775.11	A	775.08	A	775.1	A	775.12	A	151300	A	151200	A	151300	A	151300</	

datetime	03_00062_00001	03_00062_00001_cd	03_00062_00002	03_00062_00002_cd	03_00062_00003	03_00062_00003_cd	03_00062_32400	03_00062_32400_cd	04_00054_00001	04_00054_00001_cd	04_00054_00002	04_00054_00002_cd	04_00054_00003	04_00054_00003_cd	04_00054_32400	04_00054_32400_cd
20d	14n	10s	14n	10s	14n	10s	14n	10s	14n	10s	14n	10s	14n	10s	14n	10s
12/10/2000	775.12	A	775.1	A	775.11	A	775.13	A	151300	A	151300	A	151300	A	151400	A
12/11/2000	775.13	A	775.07	A	775.11	A	775.1	A	151400	A	151200	A	151300	A	151300	A
12/12/2000	775.11	A	775.04	A	775.06	A	775.07	A	151300	A	151100	A	151200	A	151200	A
12/13/2000	775.08	A	775.03	A	775.06	A	775.07	A	151200	A	151000	A	151100	A	151200	A
12/14/2000	775.07	A	775.05	A	775.06	A	775.07	A	151200	A	151100	A	151100	A	151200	A
12/15/2000	775.08	A	775.04	A	775.06	A	775.08	A	151200	A	151100	A	151200	A	151200	A
12/16/2000	775.11	A	775.02	A	775.05	A	775.05	A	151300	A	151000	A	151100	A	151100	A
12/17/2000	775.04	A	775.01	A	775.03	A	775.04	A	151100	A	151000	A	151100	A	151100	A
12/18/2000	775.05	A	774.99	A	775.02	A	775.01	A	151100	A	150900	A	151000	A	151000	A
12/19/2000	775.02	A	774.99	A	775	A	775.03	A	151000	A	151000	A	150900	A	151000	A
12/20/2000	775.05	A	774.99	A	775.02	A	775.03	A	151100	A	150900	A	151000	A	151000	A
12/21/2000	775.05	A	775.02	A	775.03	A	775.05	A	151100	A	151000	A	151100	A	151100	A
12/22/2000	775.07	A	775.04	A	775.05	A	775.07	A	151200	A	151100	A	151100	A	151200	A
12/23/2000	775.09	A	775.05	A	775.07	A	775.1	A	151200	A	151100	A	151200	A	151300	A
12/24/2000	775.12	A	775.08	A	775.11	A	775.13	A	151300	A	151200	A	151300	A	151400	A
12/25/2000	775.23	A	775.11	A	775.15	A	775.23	A	151700	A	151300	A	151400	A	151700	A
12/26/2000	775.32	A	775.22	A	775.28	A	775.31	A	152000	A	151700	A	151900	A	152000	A
12/27/2000	775.32	A	775.28	A	775.32	A	775.32	A	152000	A	151900	A	151900	A	152000	A
12/28/2000	775.35	A	775.3	A	775.33	A	775.34	A	152100	A	151900	A	152000	A	152100	A
12/29/2000	775.37	A	775.32	A	775.36	A	775.35	A	152200	A	152000	A	152100	A	152100	A
12/30/2000	775.37	A	775.34	A	775.36	A	775.38	A	152200	A	152100	A	152100	A	152200	A
12/31/2000	775.39	A	775.35	A	775.37	A	775.39	A	152200	A	152100	A	152200	A	152200	A
1/1/2001	775.4	A	775.37	A	775.38	A	775.39	A	152300	A	152200	A	152200	A	152200	A
1/2/2001	775.4	A	775.38	A	775.39	A	775.4	A	152300	A	152200	A	152200	A	152300	A
1/3/2001	775.41	A	775.38	A	775.4	A	775.42	A	152300	A	152200	A	152300	A	152300	A
1/4/2001	775.43	A	775.39	A	775.42	A	775.43	A	152400	A	152200	A	152300	A	152400	A
1/5/2001	775.45	A	775.41	A	775.43	A	775.45	A	152400	A	152300	A	152400	A	152400	A
1/6/2001	775.46	A	775.44	A	775.46	A	775.46	A	152500	A	152400	A	152400	A	152500	A
1/7/2001	775.48	A	775.42	A	775.45	A	775.45	A	152500	A	152300	A	152400	A	152400	A
1/8/2001	775.46	A	775.43	A	775.44	A	775.45	A	152500	A	152400	A	152400	A	152400	A
1/9/2001	775.46	A	775.44	A	775.45	A	775.46	A	152500	A	152400	A	152400	A	152500	A
1/10/2001	775.49	A	775.45	A	775.47	A	775.49	A	152600	A	152400	A	152500	A	152600	A
1/11/2001	775.48	A	775.45	A	775.46	A	775.46	A	152500	A	152400	A	152500	A	152500	A
1/12/2001	775.45	A	775.42	A	775.44	A	775.44	A	152400	A	152400	A	152400	A	152400	A
1/13/2001	775.44	A	775.4	A	775.42	A	775.42	A	152400	A	152300	A	152300	A	152300	A
1/14/2001	775.41	A	775.38	A	775.4	A	775.4	A	152300	A	152200	A	152300	A	152300	A
1/15/2001	775.4	A	775.37	A	775.38	A	775.39	A	152300	A	152200	A	152200	A	152200	A
1/16/2001	775.39	A	775.36	A	775.38	A	775.38	A	152200	A	152100	A	152200	A	152200	A
1/17/2001	775.42	A	775.37	A	775.39	A	775.39	A	152300	A	152200	A	152200	A	152200	A
1/18/2001	775.42	A	775.35	A	775.39	A	775.38	A	152300	A	152100	A	152200	A	152200	A
1/19/2001	775.4	A	775.34	A	775.36	A	775.36	A	152300	A	152100	A	152100	A	152100	A
1/20/2001	775.36	A	775.32	A	775.34	A	775.34	A	152100	A	152000	A	152100	A	152100	A
1/21/2001	775.34	A	775.31	A	775.32	A	775.32	A	152100	A	152000	A	152000	A	152000	A
1/22/2001	775.33	A	775.31	A	775.31	A	775.32	A	152000	A	152000	A	152000	A	152000	A
1/23/2001	775.32	A	775.31	A	775.31	A	775.32	A	152000	A	152000	A	152000	A	152000	A
1/24/2001	775.33	A	775.3	A	775.31	A	775.32	A	152000	A	151900	A	152000	A	152000	A
1/25/2001	775.32	A	775.3	A	775.31	A	775.31	A	152000	A	151900	A	152000	A	152000	A
1/26/2001	775.32	A	775.29	A	775.3	A	775.31	A	152000	A	151900	A	151900	A	152000	A
1/27/2001	775.32	A	775.29	A	775.31	A	775.32	A	152000	A	151900	A	152000	A	152000	A
1/28/2001	775.4	A	775.3	A	775.33	A	775.41	A	152300	A	151900	A	152000	A	152300	A
1/29/2001	775.7	A	775.4	A	775.63	A	775.67	A	153300	A	152300	A	153000	A	153200	A
1/30/2001	775.67	A	775.59	A	775.63	A	775.6	A	153200	A	152900	A	153000	A	152900	A
1/31/2001	775.59	A	775.52	A	775.56	A	775.53	A	152900	A	152700	A	152800	A	152700	A
2/1/2001	775.52	A	775.48	A	775.5	A	775.49	A	152700	A	152500	A	152600	A	152600	A
2/2/2001	775.48	A	775.43	A	775.45	A	775.44	A	152500	A	152400	A	152400	A	152400	A
2/3/2001	775.43	A	775.38	A	775.41	A	775.4	A	152400	A	152200	A	152300	A	152300	A
2/4/2001	775.39	A	775.34	A	775.37	A	775.35	A	152200	A	152100	A	152200	A	152100	A
2/5/2001	775.34	A	775.31	A	775.33	A	775.33	A	152100	A	152000	A	152000	A	152000	A
2/6/2001	775.32	A	775.28	A	775.32	A	775.29	A	152000	A	151900	A	151900	A	151900	A
2/7/2001	775.29	A	775.25	A	775.25	A	775.28	A	151900	A	151800	A	151800	A	151900	A
2/8/2001	775.28	A	775.22	A	775.25	A	775.27	A	151900	A	151700	A	151800	A	151800	A
2/9/2001	775.28	A	775.2	A	775.24	A	775.21	A	151900	A	151600	A	151700	A	151600	A
2/10/2001	775.21	A	775.16	A	775.18	A	775.18	A	151600	A	151500	A	151600	A	151500	A
2/11/2001	775.17	A	775.13	A	775.15	A	775.14	A	151500	A	151400	A	151500	A	151400	A
2/12/2001	775.15	A	775.11	A	775.13	A	775.14	A	151400	A	151300	A	151400	A	151400	A
2/13/2001	775.14	A	775.12	A	775.13	A	775.14	A	151400	A	151300	A	151400	A	151400	A
2/14/2001	775.14	A	775.12	A	775.13	A	775.14	A	151400	A	151300	A	151400	A	151400	A
2/15/2001	775.21	A	775.12	A	775.17	A	775.21	A	151600	A	151300	A	151500	A	151600	A
2/16/2001	775.76	A	775.2	A	775.62	A	775.75	A	153500	A	151600	A	153000	A	153400	A
2/17/2001	775.74	A	775.66	A	775.69	A	775.66	A	153400	A	153100	A	153200	A	153100	A
2/18/2001	775.66	A	775.58	A	775.62	A	775.58	A	153100	A	152900	A	153000	A	152900	A
2/19/2001	775.58	A	775.53	A	775.56	A	775.53	A	152900	A	152700	A	152800	A	152700	A
2/20/2001	775.53	A	775.49	A	775.51	A	775.49	A	152700	A	152600	A	152600	A	152600	A
2/21/2001	775.49	A	775.43	A	775.47	A	775.43	A	152600	A	152400	A	152500	A	152400	A
2/22/2001	775.44	A	775.37	A	775.41	A	775.38	A	152400	A	152200	A	152300	A	152200	A
2/23/2001	775.42	A	775.34	A	775.38	A	775.39	A	152300	A	152100	A	152200	A	152200	A
2/24/2001	775.42	A	775.34	A	775.38	A	775.35	A	152300	A	152100	A	152200	A	152100	A
2/25/2001	775.36	A	775.32	A	775.34	A	775.32	A	152100	A	152000	A	152100	A	152000	A
2/26/2001	775.32	A	775.29	A	775.31	A	775.29	A	152000	A	151900	A	152000	A	151900	A
2/27/2001	775.56	A	775.29	A	775.37	A	775.56	A	152800	A	151900	A	152200	A	152800	A
2/28/2001	775.58	A	775													

datetime	03_00062_00001	03_00062_00001_cd	03_00062_00002	03_00062_00002_cd	03_00062_00003	03_00062_00003_cd	03_00062_32400	03_00062_32400_cd	04_00054_00001	04_00054_00001_cd	04_00054_00002	04_00054_00002_cd	04_00054_00003	04_00054_00003_cd	04_00054_32400	04_00054_32400_cd
20d	14n	10s	14n	10s	14n	10s	14n	10s	14n	10s	14n	10s	14n	10s	14n	10s
3/5/2001	775.52	A	775.48	A	775.5	A	775.48	A	152700	A	152500	A	152600	A	152500	A
3/6/2001	775.48	A	775.43	A	775.46	A	775.44	A	152500	A	152400	A	152500	A	152400	A
3/7/2001	775.44	A	775.39	A	775.4	A	775.42	A	152400	A	152200	A	152300	A	152300	A
3/8/2001	775.81	A	775.37	A	775.49	A	775.81	A	153600	A	152200	A	152600	A	153600	A
3/9/2001	775.83	A	775.77	A	775.77	A	775.77	A	153700	A	153500	A	153600	A	153500	A
3/10/2001	775.77	A	775.68	A	775.73	A	775.69	A	153500	A	153200	A	153400	A	153200	A
3/11/2001	775.69	A	775.65	A	775.67	A	775.65	A	153200	A	153100	A	153200	A	153100	A
3/12/2001	775.69	A	775.64	A	775.67	A	775.65	A	153200	A	153100	A	153200	A	153100	A
3/13/2001	775.66	A	775.58	A	775.62	A	775.58	A	153100	A	152900	A	153000	A	152900	A
3/14/2001	775.59	A	775.53	A	775.56	A	775.54	A	152900	A	152700	A	152800	A	152700	A
3/15/2001	775.54	A	775.4	A	775.47	A	775.42	A	152700	A	152300	A	152500	A	152300	A
3/16/2001	775.42	A	775.36	A	775.39	A	775.36	A	152300	A	152100	A	152200	A	152100	A
3/17/2001	775.37	A	775.31	A	775.34	A	775.31	A	152200	A	152000	A	152100	A	152000	A
3/18/2001	775.32	A	775.28	A	775.3	A	775.28	A	152000	A	151900	A	151900	A	151900	A
3/19/2001	775.29	A	775.24	A	775.27	A	775.24	A	151900	A	151700	A	151800	A	151700	A
3/20/2001	775.24	A	775.22	A	775.22	A	775.22	A	151700	A	151700	A	151700	A	151700	A
3/21/2001	775.23	A	775.2	A	775.22	A	775.2	A	151700	A	151600	A	151700	A	151600	A
3/22/2001	775.21	A	775.18	A	775.19	A	775.18	A	151600	A	151500	A	151600	A	151500	A
3/23/2001	775.18	A	775.16	A	775.17	A	775.16	A	151500	A	151500	A	151500	A	151500	A
3/24/2001	775.28	A	775.16	A	775.21	A	775.21	A	151900	A	151500	A	151700	A	151600	A
3/25/2001	775.23	A	775.18	A	775.2	A	775.18	A	151700	A	151500	A	151600	A	151500	A
3/26/2001	775.18	A	775.14	A	775.16	A	775.14	A	151500	A	151400	A	151500	A	151400	A
3/27/2001	775.16	A	775.12	A	775.14	A	775.16	A	151500	A	151300	A	151400	A	151500	A
3/28/2001	775.17	A	775.15	A	775.16	A	775.17	A	151500	A	151400	A	151500	A	151500	A
3/29/2001	775.18	A	775.16	A	775.17	A	775.17	A	151500	A	151500	A	151500	A	151500	A
3/30/2001	775.2	A	775.16	A	775.18	A	775.19	A	151600	A	151500	A	151600	A	151600	A
3/31/2001	775.21	A	775.19	A	775.2	A	775.19	A	151600	A	151600	A	151600	A	151600	A
4/1/2001	775.2	A	775.17	A	775.19	A	775.18	A	151600	A	151500	A	151600	A	151500	A
4/2/2001	775.18	A	775.16	A	775.18	A	775.17	A	151500	A	151500	A	151500	A	151500	A
4/3/2001	775.19	A	775.16	A	775.17	A	775.17	A	151600	A	151500	A	151500	A	151500	A
4/4/2001	775.18	A	775.16	A	775.17	A	775.17	A	151500	A	151500	A	151500	A	151500	A
4/5/2001	775.18	A	775.17	A	775.17	A	775.16	A	151500	A	151500	A	151500	A	151500	A
4/6/2001	775.2	A	775.15	A	775.18	A	775.15	A	151600	A	151400	A	151500	A	151400	A
4/7/2001	775.18	A	775.16	A	775.17	A	775.14	A	151500	A	151500	A	151500	A	151400	A
4/8/2001	775.18	A	775.14	A	775.16	A	775.13	A	151500	A	151400	A	151500	A	151400	A
4/9/2001	775.16	A	775.14	A	775.15	A	775.12	A	151500	A	151400	A	151400	A	151300	A
4/10/2001	775.16	A	775.12	A	775.13	A	775.12	A	151500	A	151300	A	151400	A	151300	A
4/11/2001	775.23	A	775.1	A	775.2	A	775.2	A	151700	A	151300	A	151600	A	151600	A
4/12/2001	775.22	A	775.2	A	775.21	A	775.18	A	151700	A	151600	A	151600	A	151500	A
4/13/2001	775.21	A	775.18	A	775.2	A	775.17	A	151600	A	151500	A	151600	A	151500	A
4/14/2001	775.2	A	775.18	A	775.19	A	775.17	A	151600	A	151500	A	151600	A	151500	A
4/15/2001	775.2	A	775.17	A	775.18	A	775.15	A	151600	A	151500	A	151600	A	151400	A
4/16/2001	775.17	A	775.15	A	775.16	A	775.15	A	151500	A	151400	A	151500	A	151400	A
4/17/2001	775.17	A	775.07	A	775.11	A	775.06	A	151500	A	151200	A	151300	A	151100	A
4/18/2001	775.08	A	775.04	A	775.07	A	775.02	A	151200	A	151100	A	151200	A	151000	A
4/19/2001	775.05	A	775.01	A	775.03	A	774.99	A	151100	A	151000	A	151100	A	150900	A
4/20/2001	775.03	A	774.99	A	775.01	A	774.98	A	151000	A	150900	A	151000	A	150900	A
4/21/2001	775.01	A	774.97	A	774.99	A	774.95	A	151000	A	150900	A	150900	A	150800	A
4/22/2001	774.99	A	774.94	A	774.96	A	774.92	A	150900	A	150800	A	150800	A	150700	A
4/23/2001	774.98	A	774.91	A	774.94	A	774.9	A	150900	A	150700	A	150800	A	150600	A
4/24/2001	774.92	A	774.89	A	774.9	A	774.87	A	150700	A	150600	A	150600	A	150500	A
4/25/2001	774.89	A	774.87	A	774.88	A	774.85	A	150600	A	150500	A	150600	A	150500	A
4/26/2001	774.87	A	774.85	A	774.86	A	774.83	A	150500	A	150500	A	150500	A	150400	A
4/27/2001	774.85	A	774.82	A	774.84	A	774.8	A	150500	A	150400	A	150400	A	150300	A
4/28/2001	774.82	A	774.8	A	774.81	A	774.78	A	150400	A	150300	A	150300	A	150200	A
4/29/2001	774.8	A	774.77	A	774.79	A	774.75	A	150300	A	150200	A	150300	A	150100	A
4/30/2001	774.77	A	774.74	A	774.75	A	774.72	A	150200	A	150100	A	150200	A	150000	A
5/1/2001	774.74	A	774.71	A	774.72	A	774.69	A	150100	A	150000	A	150100	A	149900	A
5/2/2001	774.71	A	774.66	A	774.69	A	774.64	A	150000	A	149800	A	149900	A	149800	A
5/3/2001	774.66	A	774.63	A	774.65	A	774.63	A	149800	A	149700	A	149800	A	149700	A
5/4/2001	774.74	A	774.64	A	774.66	A	774.72	A	150100	A	149800	A	149800	A	150000	A
5/5/2001	774.74	A	774.69	A	774.71	A	774.67	A	150100	A	149900	A	150000	A	149900	A
5/6/2001	774.71	A	774.68	A	774.7	A	774.67	A	150000	A	149900	A	150000	A	149900	A
5/7/2001	774.7	A	774.66	A	774.69	A	774.66	A	150000	A	149800	A	149900	A	149800	A
5/8/2001	774.72	A	774.68	A	774.7	A	774.69	A	150000	A	149900	A	150000	A	149900	A
5/9/2001	774.74	A	774.71	A	774.73	A	774.72	A	150100	A	150000	A	150100	A	150000	A
5/10/2001	774.76	A	774.73	A	774.74	A	774.73	A	150200	A	150100	A	150100	A	150100	A
5/11/2001	774.78	A	774.75	A	774.77	A	774.76	A	150200	A	150100	A	150200	A	150200	A
5/12/2001	774.82	A	774.76	A	774.8	A	774.79	A	150400	A	150200	A	150300	A	150300	A
5/13/2001	774.85	A	774.81	A	774.83	A	774.83	A	150500	A	150300	A	150400	A	150400	A
5/14/2001	774.88	A	774.85	A	774.87	A	774.85	A	150600	A	150500	A	150500	A	150500	A
5/15/2001	774.89	A	774.88	A	774.88	A	774.86	A	150600	A	150500	A	150600	A	150500	A
5/16/2001	774.91	A	774.88	A	774.89	A	774.88	A	150700	A	150600	A	150600	A	150600	A
5/17/2001	774.92	A	774.89	A	774.91	A	774.9	A	150700	A	150600	A	150600	A	150600	A
5/18/2001	774.93	A	774.9	A	774.92	A	774.9	A	150700	A	150600	A	150700	A	150600	A
5/19/2001	774.92	A	774.91	A	774.92	A	774.9	A	150700	A	150700	A	150700	A	150600	A
5/20/2001	774.96	A	774.92	A	774.94	A	774.9	A	150800	A	150700	A	150800	A	150600	A
5/21/2001	774.97	A	774.9	A	774.93	A	774.89	A	150900	A	150600	A	150700	A	150600	A
5/22/2001	774.94	A	774.9	A	774.92	A	774.91	A	150800	A	150600	A	150700	A	150700	A
5/23/2001	774.94	A	774.92	A	774.93	A	774.92	A	150800	A	150700	A	150700	A	150700	A
5/24/2001	774.96	A	774.92	A	774.94	A										

datetime	03_00062_00001	03_00062_00001_cd	03_00062_00002	03_00062_00002_cd	03_00062_00003	03_00062_00003_cd	03_00062_32400	03_00062_32400_cd	04_00054_00001	04_00054_00001_cd	04_00054_00002	04_00054_00002_cd	04_00054_00003	04_00054_00003_cd	04_00054_32400	04_00054_32400_cd
20d	14n	10s	14n	10s	14n	10s	14n	10s	14n	10s	14n	10s	14n	10s	14n	10s
5/29/2001	775	A	774.95	A	774.98	A	774.94	A	151000	A	150800	A	150900	A	150800	A
5/30/2001	774.98	A	774.91	A	774.94	A	774.87	A	150900	A	150700	A	150700	A	150500	A
5/31/2001	775.05	A	774.91	A	775.03	A	775.03	A	151100	A	150700	A	151000	A	151000	A
6/1/2001	775.08	A	775.05	A	775.06	A	775.05	A	151200	A	151100	A	151200	A	151100	A
6/2/2001	775.11	A	775.07	A	775.09	A	775.08	A	151300	A	151200	A	151300	A	151200	A
6/3/2001	775.13	A	775.09	A	775.11	A	775.08	A	151400	A	151200	A	151300	A	151200	A
6/4/2001	775.11	A	775.08	A	775.11	A	775.11	A	151300	A	151200	A	151300	A	151100	A
6/5/2001	775.11	A	775.08	A	775.09	A	775.07	A	151300	A	151200	A	151300	A	151200	A
6/6/2001	775.12	A	775.09	A	775.11	A	775.11	A	151300	A	151300	A	151300	A	151300	A
6/7/2001	775.14	A	775.11	A	775.12	A	775.12	A	151400	A	151300	A	151300	A	151300	A
6/8/2001	775.15	A	775.12	A	775.13	A	775.11	A	151400	A	151300	A	151400	A	151300	A
6/9/2001	775.16	A	775.12	A	775.14	A	775.12	A	151500	A	151300	A	151400	A	151300	A
6/10/2001	775.18	A	775.14	A	775.16	A	775.15	A	151500	A	151400	A	151500	A	151400	A
6/11/2001	775.2	A	775.17	A	775.18	A	775.16	A	151600	A	151500	A	151600	A	151500	A
6/12/2001	775.21	A	775.18	A	775.19	A	775.17	A	151600	A	151500	A	151600	A	151500	A
6/13/2001	775.2	A	775.15	A	775.18	A	775.15	A	151600	A	151400	A	151600	A	151400	A
6/14/2001	775.26	A	775.13	A	775.18	A	775.19	A	151800	A	151400	A	151500	A	151600	A
6/15/2001	775.25	A	775.21	A	775.23	A	775.22	A	151800	A	151600	A	151700	A	151700	A
6/16/2001	775.27	A	775.23	A	775.25	A	775.23	A	151800	A	151700	A	151800	A	151700	A
6/17/2001	775.28	A	775.25	A	775.26	A	775.24	A	151900	A	151800	A	151800	A	151700	A
6/18/2001	775.28	A	775.26	A	775.26	A	775.24	A	151900	A	151800	A	151800	A	151700	A
6/19/2001	775.27	A	775.25	A	775.26	A	775.23	A	151800	A	151800	A	151800	A	151700	A
6/20/2001	775.27	A	775.25	A	775.26	A	775.23	A	151800	A	151800	A	151800	A	151700	A
6/21/2001	775.31	A	775.25	A	775.27	A	775.27	A	152000	A	151800	A	151800	A	151800	A
6/22/2001	775.31	A	775.29	A	775.3	A	775.27	A	152000	A	151900	A	151900	A	151800	A
6/23/2001	775.3	A	775.28	A	775.29	A	775.27	A	151900	A	151900	A	151900	A	151800	A
6/24/2001	775.3	A	775.28	A	775.29	A	775.26	A	151900	A	151900	A	151900	A	151800	A
6/25/2001	775.29	A	775.27	A	775.28	A	775.26	A	151900	A	151800	A	151900	A	151800	A
6/26/2001	775.29	A	775.27	A	775.28	A	775.26	A	151900	A	151800	A	151900	A	151800	A
6/27/2001	775.3	A	775.28	A	775.28	A	775.26	A	151900	A	151900	A	151900	A	151800	A
6/28/2001	775.3	A	775.28	A	775.28	A	775.26	A	151900	A	151900	A	151900	A	151800	A
6/29/2001	775.29	A	775.27	A	775.28	A	775.25	A	151900	A	151800	A	151900	A	151800	A
6/30/2001	775.29	A	775.26	A	775.28	A	775.26	A	151900	A	151800	A	151900	A	151800	A
7/1/2001	775.38	A	775.38	A	775.38	A	775.35	A	152200	A	152000	A	152000	A	152100	A
7/2/2001	775.38	A	775.36	A	775.37	A	775.34	A	152200	A	152100	A	152200	A	152100	A
7/3/2001	775.38	A	775.36	A	775.37	A	775.35	A	152200	A	152100	A	152200	A	152100	A
7/4/2001	775.38	A	775.36	A	775.37	A	775.35	A	152200	A	152100	A	152200	A	152100	A
7/5/2001	775.38	A	775.36	A	775.37	A	775.35	A	152200	A	152100	A	152200	A	152100	A
7/6/2001	775.38	A	775.36	A	775.37	A	775.34	A	152200	A	152100	A	152200	A	152100	A
7/7/2001	775.36	A	775.34	A	775.36	A	775.32	A	152100	A	152100	A	152100	A	152000	A
7/8/2001	775.35	A	775.33	A	775.34	A	775.31	A	152100	A	152000	A	152100	A	152000	A
7/9/2001	775.35	A	775.33	A	775.33	A	775.33	A	152100	A	152000	A	152000	A	152000	A
7/10/2001	775.34	A	775.32	A	775.33	A	775.33	A	152100	A	152000	A	152000	A	152000	A
7/11/2001	775.34	A	775.31	A	775.33	A	775.33	A	152100	A	152000	A	152000	A	152000	A
7/12/2001	775.33	A	775.3	A	775.32	A	775.32	A	152000	A	151900	A	152000	A	152000	A
7/13/2001	775.32	A	775.3	A	775.31	A	775.31	A	152000	A	151900	A	152000	A	152000	A
7/14/2001	775.31	A	775.3	A	775.3	A	775.3	A	152000	A	151900	A	151900	A	152000	A
7/15/2001													151900	Ae		
7/16/2001													151900	Ae		
7/17/2001													151800	Ae		
7/18/2001													151800	Ae		
7/19/2001													151700	Ae		
7/20/2001													151700	Ae		
7/21/2001	775.23	A	775.21	A	775.22	A			151700	A	151600	A	151700	A		
7/22/2001	775.23	A	775.21	A	775.22	A			151700	A	151600	A	151700	A		
7/23/2001	775.23	A	775.21	A	775.22	A			151700	A	151600	A	151700	A		
7/24/2001	775.22	A	775.21	A	775.21	A			151700	A	151600	A	151700	A		
7/25/2001	775.23	A	775.21	A	775.22	A			151700	A	151600	A	151700	A		
7/26/2001	775.23	A	775.21	A	775.21	A			151700	A	151600	A	151700	A		
7/27/2001	775.23	A	775.2	A	775.21	A			151700	A	151600	A	151700	A		
7/28/2001	775.22	A	775.2	A	775.21	A			151700	A	151600	A	151600	A		
7/29/2001	775.22	A	775.2	A	775.2	A			151700	A	151600	A	151600	A		
7/30/2001	775.21	A	775.19	A	775.2	A			151600	A	151600	A	151600	A		
7/31/2001	775.19	A	775.17	A	775.18	A			151600	A	151500	A	151500	A		
8/1/2001	775.18	A	775.17	A	775.17	A			151500	A	151500	A	151500	A		
8/2/2001	775.19	A	775.17	A	775.18	A			151600	A	151500	A	151500	A		
8/3/2001	775.19	A	775.17	A	775.18	A			151600	A	151500	A	151500	A		
8/4/2001	775.2	A	775.18	A	775.19	A			151600	A	151500	A	151600	A		
8/5/2001	775.22	A	775.2	A	775.21	A			151700	A	151600	A	151600	A		
8/6/2001	775.22	A	775.2	A	775.21	A			151700	A	151600	A	151600	A		
8/7/2001	775.22	A	775.2	A	775.21	A			151700	A	151600	A	151600	A		
8/8/2001	775.22	A	775.2	A	775.21	A			151700	A	151600	A	151600	A		
8/9/2001	775.2	A	775.19	A	775.2	A			151600	A	151600	A	151600	A		
8/10/2001	775.2	A	775.18	A	775.19	A			151600	A	151500	A	151600	A		
8/11/2001	775.2	A	775.19	A	775.19	A			151600	A	151600	A	151600	A		
8/12/2001	775.21	A	775.19	A	775.2	A			151600	A	151600	A	151600	A		
8/13/2001	775.22	A	775.2	A	775.21	A			151700	A	151600	A	151600	A		
8/14/2001	775.21	A	775.2	A	775.2	A			151600	A	151600	A	151600	A		
8/15/2001	775.21	A	775.2	A	775.2	A			151600	A	151600	A	151600	A		
8/16/2001	775.24	A	775.2	A	775.23	A			151700	A	151600	A	151700	A		
8/17/2001	775.33	A	775.24	A	775.3	A			152000	A	151700	A	151900	A		
8/18/2001	775.33	A	775.32	A	775.32	A			152000	A	152000	A	152000	A		
8/19/2001	775.34	A	775.32	A	775.33	A			152100	A	152000	A	152000	A		
8/20/2001	775.33	A	775.32	A	775.33	A			152000	A	152000	A	152000	A		
8/21/2001	775.32	A	775.3	A	775.31	A			152000	A	151900	A	152000	A		

datetime	03_00062_00001	03_00062_00001_cd	03_00062_00002	03_00062_00002_cd	03_00062_00003	03_00062_00003_cd	03_00062_32400	03_00062_32400_cd	04_00054_00001	04_00054_00001_cd	04_00054_00002	04_00054_00002_cd	04_00054_00003	04_00054_00003_cd	04_00054_32400	04_00054_32400_cd
20d	14n	10s	14n	10s	14n	10s	14n	10s	14n	10s	14n	10s	14n	10s	14n	10s
8/22/2001	775.3	A	775.27	A	775.29	A	151900	A	151800	A	151800	A	151900	A	151900	A
8/23/2001	775.28	A	775.26	A	775.27	A	151900	A	151800	A	151800	A	151800	A	151800	A
8/24/2001	775.26	A	775.25	A	775.26	A	151800	A	151800	A	151800	A	151800	A	151800	A
8/25/2001	775.26	A	775.25	A	775.25	A	151800	A	151800	A	151800	A	151800	A	151800	A
8/26/2001	775.29	A	775.25	A	775.27	A	151900	A	151800	A	151800	A	151800	A	151800	A
8/27/2001	775.31	A	775.29	A	775.3	A	152000	A	151900	A	151900	A	151900	A	151900	A
8/28/2001	775.36	A	775.3	A	775.33	A	152100	A	151900	A	151900	A	152000	A	152000	A
8/29/2001	775.35	A	775.35	A	775.35	A	152100	A	152100	A	152100	A	152100	A	152100	A
8/30/2001	775.37	A	775.35	A	775.36	A	152200	A	152200	A	152200	A	152200	A	152200	A
8/31/2001	775.42	A	775.37	A	775.39	A	152300	A	152300	A	152300	A	152300	A	152300	A
9/1/2001	775.43	A	775.42	A	775.42	A	152400	A	152300	A	152300	A	152300	A	152300	A
9/2/2001	775.44	A	775.42	A	775.43	A	152400	A	152300	A	152300	A	152400	A	152400	A
9/3/2001	775.44	A	775.43	A	775.43	A	152400	A	152400	A	152400	A	152400	A	152400	A
9/4/2001	775.45	A	775.42	A	775.44	A	152400	A	152300	A	152300	A	152400	A	152400	A
9/5/2001	775.44	A	775.44	A	775.44	A	152400	A	152400	A	152400	A	152400	A	152400	A
9/6/2001	775.44	A	775.42	A	775.43	A	152400	A	152300	A	152300	A	152400	A	152400	A
9/7/2001	775.42	A	775.38	A	775.4	A	152300	A	152200	A	152200	A	152300	A	152300	A
9/8/2001	775.39	A	775.37	A	775.38	A	152200	A	152200	A	152200	A	152200	A	152200	A
9/9/2001	775.4	A	775.37	A	775.38	A	152300	A	152200	A	152200	A	152200	A	152200	A
9/10/2001	775.38	A	775.36	A	775.37	A	152200	A	152100	A	152100	A	152200	A	152200	A
9/11/2001	775.38	A	775.37	A	775.37	A	152200	A	152200	A	152200	A	152200	A	152200	A
9/12/2001	775.38	A	775.36	A	775.37	A	152200	A	152100	A	152100	A	152200	A	152200	A
9/13/2001	775.38	A	775.37	A	775.38	A	152200	A	152200	A	152200	A	152200	A	152200	A
9/14/2001	775.39	A	775.38	A	775.38	A	152200	A	152200	A	152200	A	152200	A	152200	A
9/15/2001	775.39	A	775.38	A	775.38	A	152200	A	152200	A	152200	A	152200	A	152200	A
9/16/2001	775.38	A	775.37	A	775.38	A	152200	A	152200	A	152200	A	152200	A	152200	A
9/17/2001	775.37	A	775.36	A	775.37	A	152200	A	152100	A	152100	A	152200	A	152200	A
9/18/2001	775.36	A	775.34	A	775.35	A	152100	A	152100	A	152100	A	152100	A	152100	A
9/19/2001	775.36	A	775.34	A	775.35	A	152100	A	152100	A	152100	A	152100	A	152100	A
9/20/2001	775.37	A	775.34	A	775.35	A	152200	A	152100	A	152100	A	152100	A	152100	A
9/21/2001	775.38	A	775.36	A	775.37	A	152200	A	152100	A	152100	A	152200	A	152200	A
9/22/2001	775.38	A	775.37	A	775.37	A	152200	A	152200	A	152200	A	152200	A	152200	A
9/23/2001	775.39	A	775.37	A	775.38	A	152200	A	152200	A	152200	A	152200	A	152200	A
9/24/2001	775.38	A	775.32	A	775.35	A	152200	A	152200	A	152200	A	152100	A	152100	A
9/25/2001	775.32	A	775.31	A	775.32	A	152000	A	152000	A	152000	A	152000	A	152000	A
9/26/2001	775.32	A	775.31	A	775.31	A	152000	A	152000	A	152000	A	152000	A	152000	A
9/27/2001	775.32	A	775.31	A	775.31	A	152000	A	152000	A	152000	A	152000	A	152000	A
9/28/2001	775.32	A	775.31	A	775.31	A	152000	A	152000	A	152000	A	152000	A	152000	A
9/29/2001	775.33	A	775.31	A	775.32	A	152000	A	152000	A	152000	A	152000	A	152000	A
9/30/2001	775.32	A	775.31	A	775.32	A	152000	A	152000	A	152000	A	152000	A	152000	A
10/1/2001	775.33	A	775.31	A	775.32	A	152000	A	152000	A	152000	A	152000	A	152000	A
10/2/2001	775.34	A	775.32	A	775.33	A	152100	A	152000	A	152000	A	152000	A	152000	A
10/3/2001	775.32	A	775.32	A	775.32	A	152000	A	152000	A	152000	A	152000	A	152000	A
10/4/2001	775.32	A	775.31	A	775.32	A	152000	A	152000	A	152000	A	152000	A	152000	A
10/5/2001	775.32	A	775.29	A	775.31	A	152000	A	151900	A	151900	A	152000	A	152000	A
10/6/2001	775.29	A	775.26	A	775.28	A	151900	A	151800	A	151800	A	151800	A	151800	A
10/7/2001	775.27	A	775.26	A	775.26	A	151800	A	151800	A	151800	A	151800	A	151800	A
10/8/2001	775.26	A	775.25	A	775.26	A	151800	A	151800	A	151800	A	151800	A	151800	A
10/9/2001	775.26	A	775.25	A	775.25	A	151800	A	151800	A	151800	A	151800	A	151800	A
10/10/2001	775.26	A	775.25	A	775.26	A	151800	A	151800	A	151800	A	151800	A	151800	A
10/11/2001	775.3	A	775.26	A	775.29	A	151900	A	151800	A	151800	A	151900	A	151900	A
10/12/2001	775.39	A	775.3	A	775.32	A	152200	A	151900	A	151900	A	152000	A	152000	A
10/13/2001	775.38	A	775.35	A	775.36	A	152200	A	152100	A	152100	A	152100	A	152100	A
10/14/2001	775.36	A	775.35	A	775.35	A	152100	A	152100	A	152100	A	152100	A	152100	A
10/15/2001	775.36	A	775.34	A	775.35	A	152100	A	152100	A	152100	A	152100	A	152100	A
10/16/2001	775.34	A	775.31	A	775.32	A	152100	A	152000	A	152000	A	152000	A	152000	A
10/17/2001	775.32	A	775.3	A	775.31	A	152000	A	151900	A	151900	A	152000	A	152000	A
10/18/2001	775.3	A	775.29	A	775.3	A	151900	A	151900	A	151900	A	151900	A	151900	A
10/19/2001	775.31	A	775.29	A	775.3	A	152000	A	151900	A	151900	A	151900	A	151900	A
10/20/2001	775.32	A	775.31	A	775.32	A	152000	A	152000	A	152000	A	152000	A	152000	A
10/21/2001	775.33	A	775.32	A	775.33	A	152000	A	152000	A	152000	A	152000	A	152000	A
10/22/2001	775.34	A	775.33	A	775.34	A	152100	A	152000	A	152000	A	152100	A	152100	A
10/23/2001	775.35	A	775.34	A	775.34	A	152100	A	152100	A	152100	A	152100	A	152100	A
10/24/2001	775.34	A	775.32	A	775.34	A	152100	A	152000	A	152000	A	152100	A	152100	A
10/25/2001													152000		152000	Ae
10/26/2001													152000		152000	Ae
10/27/2001													151900		151900	Ae
10/28/2001													151900		151900	Ae
10/29/2001													151900		151900	Ae
10/30/2001													151800		151800	Ae
10/31/2001	775.28	A	775.26	A	775.27	A	151900	A	151800	A	151800	A	151800	A	151800	A
11/1/2001	775.26	A	775.26	A	775.26	A	151800	A	151800	A	151800	A	151800	A	151800	A
11/2/2001	775.26	A	775.26	A	775.26	A	151800	A	151800	A	151800	A	151800	A	151800	A
11/3/2001	775.28	A	775.26	A	775.27	A	151900	A	151800	A	151800	A	151900	A	151900	A
11/4/2001	775.3	A	775.28	A	775.29	A	151900	A	151900	A	151900	A	151900	A	151900	A
11/5/2001	775.3	A	775.29	A	775.3	A	151900	A	151900	A	151900	A	151900	A	151900	A
11/6/2001	775.31	A	775.3	A	775.3	A	152000	A	151900	A	151900	A	151900	A	151900	A
11/7/2001	775.3	A	775.29	A	775.3	A	151900	A	151900	A	151900	A	151900	A	151900	A
11/8/2001	775.3	A	775.29	A	775.29	A	151900	A	151900	A	151900	A	151900	A	151900	A
11/9/2001	775.29	A	775.27	A	775.28	A	151900	A	151800	A	151800	A	151900	A	151900	A
11/10/2001	775.29	A	775.28	A	775.28	A	151900	A	151900	A	151900	A	151900	A	151900	A
11/11/2001	775.47	A	775.28	A	775.37	A	152500	A	151900	A	151900	A	152200	A	152200	A
1																

datetime	03_00062_00001	03_00062_00001_cd	03_00062_00002	03_00062_00002_cd	03_00062_00003	03_00062_00003_cd	03_00062_32400	03_00062_32400_cd	04_00054_00001	04_00054_00001_cd	04_00054_00002	04_00054_00002_cd	04_00054_00003	04_00054_00003_cd	04_00054_32400	04_00054_32400_cd
20d	14n	10s	14n	10s	14n	10s	14n	10s	14n	10s	14n	10s	14n	10s	14n	10s
11/15/2001	775.54	A	775.4	A	775.46	A	152700	A	152700	A	152300	A	152300	A	152500	A
11/16/2001	775.54	A	775.52	A	775.53	A	152700	A	152700	A	152700	A	152700	A	152700	A
11/17/2001	775.55	A	775.52	A	775.54	A	152800	A	152800	A	152700	A	152700	A	152700	A
11/18/2001	775.52	A	775.5	A	775.51	A	152700	A	152700	A	152600	A	152600	A	152600	A
11/19/2001	775.5	A	775.42	A	775.47	A	152600	A	152600	A	152300	A	152300	A	152500	A
11/20/2001	775.42	A	775.4	A	775.41	A	152300	A	152300	A	152300	A	152300	A	152300	A
11/21/2001	775.4	A	775.37	A	775.39	A	152300	A	152300	A	152200	A	152200	A	152200	A
11/22/2001	775.37	A	775.35	A	775.36	A	152200	A	152200	A	152100	A	152100	A	152100	A
11/23/2001	775.35	A	775.33	A	775.34	A	152100	A	152100	A	152000	A	152000	A	152100	A
11/24/2001	775.33	A	775.29	A	775.3	A	152000	A	152000	A	151900	A	151900	A	151900	A
11/25/2001	775.3	A	775.28	A	775.29	A	151900	A	151900	A	151900	A	151900	A	151900	A
11/26/2001	775.28	A	775.28	A	775.28	A	151900	A	151900	A	151900	A	151900	A	151900	A
11/27/2001	775.28	A	775.24	A	775.26	A	151900	A	151900	A	151700	A	151800	A	151800	A
11/28/2001	775.27	A	775.2	A	775.25	A	151800	A	151800	A	151600	A	151800	A	151800	A
11/29/2001	775.2	A	775.19	A	775.19	A	151600	A	151600	A	151600	A	151600	A	151600	A
11/30/2001	775.2	A	775.19	A	775.19	A	151600	A	151600	A	151600	A	151600	A	151600	A
12/1/2001	775.22	A	775.2	A	775.21	A	151700	A	151700	A	151600	A	151600	A	151600	A
12/2/2001	775.23	A	775.21	A	775.23	A	151700	A	151700	A	151600	A	151700	A	151700	A
12/3/2001	775.24	A	775.23	A	775.23	A	151700	A	151700	A	151700	A	151700	A	151700	A
12/4/2001	775.25	A	775.24	A	775.24	A	151800	A	151800	A	151700	A	151700	A	151700	A
12/5/2001	775.26	A	775.25	A	775.26	A	151800	A	151800	A	151800	A	151800	A	151800	A
12/6/2001	775.3	A	775.26	A	775.29	A	151900	A	151900	A	151800	A	151900	A	151900	A
12/7/2001	775.32	A	775.3	A	775.31	A	152000	A	152000	A	151900	A	152000	A	152000	A
12/8/2001	775.32	A	775.26	A	775.28	A	152000	A	152000	A	151800	A	151900	A	151900	A
12/9/2001	775.26	A	775.25	A	775.25	A	151800	A	151800	A	151800	A	151800	A	151800	A
12/10/2001	775.26	A	775.25	A	775.25	A	151800	A	151800	A	151800	A	151800	A	151800	A
12/11/2001	775.26	A	775.25	A	775.25	A	151800	A	151800	A	151800	A	151800	A	151800	A
12/12/2001	775.27	A	775.26	A	775.27	A	151800	A	151800	A	151800	A	151800	A	151800	A
12/13/2001	775.28	A	775.26	A	775.27	A	151900	A	151900	A	151800	A	151800	A	151800	A
12/14/2001	775.28	A	775.27	A	775.27	A	151900	A	151900	A	151800	A	151800	A	151800	A
12/15/2001	775.29	A	775.27	A	775.28	A	151900	A	151900	A	151800	A	151900	A	151900	A
12/16/2001	775.42	A	775.29	A	775.4	A	152300	A	152300	A	151900	A	152200	A	152200	A
12/17/2001	775.42	A	775.4	A	775.4	A	152300	A	152300	A	152300	A	152300	A	152300	A
12/18/2001	775.4	A	775.39	A	775.4	A	152300	A	152300	A	152300	A	152300	A	152300	A
12/19/2001	775.39	A	775.36	A	775.37	A	152200	A	152200	A	152100	A	152100	A	152100	A
12/20/2001	775.36	A	775.35	A	775.36	A	152100	A	152100	A	152100	A	152100	A	152100	A
12/21/2001	775.36	A	775.34	A	775.35	A	152100	A	152100	A	152100	A	152100	A	152100	A
12/22/2001	775.34	A	775.33	A	775.34	A	152100	A	152100	A	152000	A	152100	A	152100	A
12/23/2001	775.34	A	775.32	A	775.33	A	152100	A	152100	A	152000	A	152000	A	152000	A
12/24/2001	775.33	A	775.31	A	775.32	A	152000	A	152000	A	152000	A	152000	A	152000	A
12/25/2001	775.31	A	775.3	A	775.31	A	152000	A	152000	A	151900	A	152000	A	152000	A
12/26/2001	775.3	A	775.29	A	775.29	A	151900	A	151900	A	151900	A	151900	A	151900	A
12/27/2001	775.3	A	775.29	A	775.3	A	151900	A	151900	A	151900	A	151900	A	151900	A
12/28/2001	775.3	A	775.3	A	775.3	A	151900	A	151900	A	151900	A	151900	A	151900	A
12/29/2001	775.32	A	775.28	A	775.3	A	152000	A	152000	A	151900	A	151900	A	151900	A
12/30/2001	775.28	A	775.28	A	775.28	A	151900	A	151900	A	151900	A	151900	A	151900	A
12/31/2001	775.28	A	775.27	A	775.27	A	151900	A	151900	A	151800	A	151800	A	151800	A
1/1/2002	775.27	A	775.26	A	775.26	A	151800	A	151800	A	151800	A	151800	A	151800	A
1/2/2002	775.26	A	775.25	A	775.26	A	151800	A	151800	A	151800	A	151800	A	151800	A
1/3/2002	775.26	A	775.25	A	775.25	A	151800	A	151800	A	151800	A	151800	A	151800	A
1/4/2002	775.26	A	775.25	A	775.25	A	151800	A	151800	A	151800	A	151800	A	151800	A
1/5/2002	775.28	A	775.26	A	775.26	A	151900	A	151900	A	151800	A	151800	A	151800	A
1/6/2002	775.28	A	775.26	A	775.26	A	151900	A	151900	A	151800	A	151800	A	151800	A
1/7/2002	775.28	A	775.26	A	775.27	A	151900	A	151900	A	151800	A	151800	A	151800	A
1/8/2002	775.29	A	775.27	A	775.28	A	151900	A	151900	A	151800	A	151900	A	151900	A
1/9/2002	775.3	A	775.29	A	775.3	A	151900	A	151900	A	151900	A	151900	A	151900	A
1/10/2002	775.32	A	775.3	A	775.31	A	152000	A	152000	A	151900	A	151900	A	151900	A
1/11/2002	775.3	A	775.3	A	775.3	A	151900	A	151900	A	151900	A	151900	A	151900	A
1/12/2002	775.3	A	775.29	A	775.3	A	151900	A	151900	A	151900	A	151900	A	151900	A
1/13/2002	775.3	A	775.29	A	775.3	A	151900	A	151900	A	151900	A	151900	A	151900	A
1/14/2002	775.31	A	775.3	A	775.3	A	152000	A	152000	A	151900	A	151900	A	151900	A
1/15/2002	775.31	A	775.3	A	775.31	A	152000	A	152000	A	151900	A	152000	A	152000	A
1/16/2002	775.32	A	775.3	A	775.31	A	152000	A	152000	A	151900	A	152000	A	152000	A
1/17/2002	775.31	A	775.3	A	775.3	A	152000	A	152000	A	151900	A	151900	A	151900	A
1/18/2002	775.31	A	775.3	A	775.3	A	152000	A	152000	A	151900	A	151900	A	151900	A
1/19/2002	775.32	A	775.3	A	775.31	A	152000	A	152000	A	151900	A	151900	A	151900	A
1/20/2002	775.3	A	775.3	A	775.3	A	151900	A	151900	A	151900	A	151900	A	151900	A
1/21/2002	775.31	A	775.3	A	775.3	A	152000	A	152000	A	151900	A	151900	A	151900	A
1/22/2002	775.33	A	775.3	A	775.32	A	152000	A	152000	A	151900	A	152000	A	152000	A
1/23/2002	775.36	A	775.33	A	775.34	A	152100	A	152100	A	152000	A	152100	A	152100	A
1/24/2002	775.39	A	775.35	A	775.37	A	152200	A	152200	A	152100	A	152200	A	152200	A
1/25/2002	775.38	A	775.37	A	775.37	A	152200	A	152200	A	152200	A	152200	A	152200	A
1/26/2002	775.38	A	775.37	A	775.37	A	152200	A	152200	A	152200	A	152200	A	152200	A
1/27/2002	775.38	A	775.35	A	775.37	A	152200	A	152200	A	152100	A	152200	A	152200	A
1/28/2002	775.35	A	775.32	A	775.33	A	152100	A	152100	A	152000	A	152000	A	152000	A
1/29/2002	775.32	A	775.29	A	775.31	A	152000	A	152000	A	151900	A	152000	A	152000	A
1/30/2002	775.29	A	775.24	A	775.27	A	151900	A	151900	A	151700	A	151800	A	151800	A
1/31/2002	775.39	A	775.28	A	775.36	A	152200	A	152200	A	151900	A	152100	A	152100	A
2/1/2002	775.34	A	775.28	A	775.31	A	152100	A	152100	A	151900	A	152000	A	152000	A
2/2/2002	775.28	A	775.25	A	775.27	A	151900	A	151900	A	151800	A	151800	A	151800	A
2/3/2002	775.25	A														

datetime	03_00062_00001	03_00062_00001_cd	03_00062_00002	03_00062_00002_cd	03_00062_00003	03_00062_00003_cd	03_00062_32400	03_00062_32400_cd	04_00054_00001	04_00054_00001_cd	04_00054_00002	04_00054_00002_cd	04_00054_00003	04_00054_00003_cd	04_00054_32400	04_00054_32400_cd
20d	14n	10s	14n	10s	14n	10s	14n	10s	14n	10s	14n	10s	14n	10s	14n	10s
2/8/2002	775.24	A	775.2	A	775.22	A	151700	A	151600	A	151600	A	151700	A	151700	A
2/9/2002	775.2	A	775.16	A	775.19	A	151600	A	151500	A	151500	A	151600	A	151600	A
2/10/2002	775.16	A	775.08	A	775.11	A	151500	A	151200	A	151200	A	151300	A	151300	A
2/11/2002	775.09	A	775.06	A	775.07	A	151200	A	151100	A	151100	A	151200	A	151200	A
2/12/2002	775.06	A	775.04	A	775.05	A	151100	A	151100	A	151100	A	151100	A	151100	A
2/13/2002	775.04	A	775	A	775.03	A	151100	A	151000	A	151000	A	151000	A	151000	A
2/14/2002	775	A	774.97	A	774.99	A	151000	A	150900	A	150900	A	150900	A	150900	A
2/15/2002	774.97	A	774.93	A	774.96	A	150900	A	150700	A	150700	A	150800	A	150800	A
2/16/2002	774.93	A	774.91	A	774.92	A	150700	A	150700	A	150700	A	150700	A	150700	A
2/17/2002	774.91	A	774.89	A	774.9	A	150700	A	150600	A	150600	A	150700	A	150700	A
2/18/2002	774.89	A	774.86	A	774.88	A	150600	A	150500	A	150500	A	150600	A	150600	A
2/19/2002	774.86	A	774.82	A	774.84	A	150500	A	150400	A	150400	A	150400	A	150400	A
2/20/2002	774.82	A	774.8	A	774.81	A	150400	A	150300	A	150300	A	150300	A	150300	A
2/21/2002	774.8	A	774.76	A	774.79	A	150300	A	150200	A	150200	A	150300	A	150300	A
2/22/2002	774.76	A	774.73	A	774.75	A	150200	A	150100	A	150100	A	150100	A	150100	A
2/23/2002	774.73	A	774.7	A	774.72	A	150100	A	150000	A	150000	A	150000	A	150000	A
2/24/2002	774.7	A	774.66	A	774.68	A	150000	A	149800	A	149800	A	149900	A	149900	A
2/25/2002	774.66	A	774.6	A	774.64	A	149800	A	149600	A	149600	A	149800	A	149800	A
2/26/2002	774.6	A	774.51	A	774.55	A	149600	A	149400	A	149400	A	149500	A	149500	A
2/27/2002	774.51	A	774.48	A	774.5	A	149400	A	149300	A	149300	A	149400	A	149400	A
2/28/2002	774.48	A	774.44	A	774.46	A	149300	A	149100	A	149100	A	149200	A	149200	A
3/1/2002	774.44	A	774.42	A	774.43	A	149100	A	149100	A	149100	A	149100	A	149100	A
3/2/2002	774.42	A	774.35	A	774.38	A	149100	A	148800	A	148800	A	148900	A	148900	A
3/3/2002	774.35	A	774.29	A	774.32	A	148800	A	148600	A	148600	A	148700	A	148700	A
3/4/2002	774.29	A	774.26	A	774.28	A	148600	A	148500	A	148500	A	148600	A	148600	A
3/5/2002	774.26	A	774.23	A	774.24	A	148500	A	148400	A	148400	A	148500	A	148500	A
3/6/2002	774.23	A	774.21	A	774.22	A	148400	A	148400	A	148400	A	148400	A	148400	A
3/7/2002	774.22	A	774.21	A	774.22	A	148400	A	148400	A	148400	A	148400	A	148400	A
3/8/2002	774.23	A	774.22	A	774.22	A	148400	A	148400	A	148400	A	148400	A	148400	A
3/9/2002	774.27	A	774.21	A	774.23	A	148600	A	148400	A	148400	A	148400	A	148400	A
3/10/2002	774.21	A	774.2	A	774.2	A	148400	A	148400	A	148400	A	148400	A	148400	A
3/11/2002	774.2	A	774.19	A	774.19	A	148400	A	148300	A	148300	A	148300	A	148300	A
3/12/2002	774.2	A	774.18	A	774.2	A	148400	A	148300	A	148300	A	148400	A	148400	A
3/13/2002	774.2	A	774.2	A	774.2	A	148400	A	148400	A	148400	A	148400	A	148400	A
3/14/2002	774.2	A	774.19	A	774.2	A	148400	A	148300	A	148300	A	148400	A	148400	A
3/15/2002													148400	A	148400	A
3/16/2002													148600	A	148600	A
3/17/2002													148800	A	148800	A
3/18/2002													149300	A	149300	A
3/19/2002													150800	A	150800	A
3/20/2002													152100	A	152100	A
3/21/2002	775.78	A	775.49	A	775.67	A	153500	A	152600	A	152600	A	153200	A	153200	A
3/22/2002	775.73	A	775.55	A	775.61	A	153400	A	152800	A	152800	A	153000	A	153000	A
3/23/2002	775.55	A	775.5	A	775.52	A	152800	A	152600	A	152600	A	152700	A	152700	A
3/24/2002	775.5	A	775.42	A	775.47	A	152600	A	152300	A	152300	A	152500	A	152500	A
3/25/2002	775.66	A	775.26	A	775.46	A	153100	A	151800	A	151800	A	152500	A	152500	A
3/26/2002													152300	A	152300	A
3/27/2002													152000	A	152000	A
3/28/2002													151600	A	151600	A
3/29/2002													150800	A	150800	A
3/30/2002													151400	A	151400	A
3/31/2002													152900	A	152900	A
4/1/2002													151700	A	151700	A
4/2/2002													151000	A	151000	A
4/3/2002													150600	A	150600	A
4/4/2002													150200	A	150200	A
4/5/2002													149800	A	149800	A
4/6/2002													150000	A	150000	A
4/7/2002													152500	A	152500	A
4/8/2002													153600	A	153600	A
4/9/2002													153000	A	153000	A
4/10/2002													152800	A	152800	A
4/11/2002													152600	A	152600	A
4/12/2002													152400	A	152400	A
4/13/2002													152400	A	152400	A
4/14/2002													152300	A	152300	A
4/15/2002													152300	A	152300	A
4/16/2002													152200	A	152200	A
4/17/2002	775.38	A	775.36	A	775.37	A	152200	A	152100	A	152100	A	152200	A	152200	A
4/18/2002	775.36	A	775.33	A	775.34	A	152100	A	152000	A	152000	A	152100	A	152100	A
4/19/2002	775.33	A	775.31	A	775.32	A	152000	A	152000	A	152000	A	152000	A	152000	A
4/20/2002	775.31	A	775.27	A	775.29	A	152000	A	151800	A	151800	A	151900	A	151900	A
4/21/2002	775.28	A	775.24	A	775.26	A	151900	A	151700	A	151700	A	151800	A	151800	A
4/22/2002	775.26	A	775.22	A	775.24	A	151800	A	151700	A	151700	A	151800	A	151800	A
4/23/2002	775.23	A	775.21	A	775.22	A	151700	A	151600	A	151600	A	151700	A	151700	A
4/24/2002	775.22	A	775.18	A	775.21	A	151700	A	151500	A	151500	A	151600	A	151600	A
4/25/2002	775.3	A	775.13	A	775.18	A	151900	A	151400	A	151400	A	151600	A	151600	A
4/26/2002	775.18	A	775.12	A	775.15	A	151500	A	151300	A	151300	A	151400	A	151400	A
4/27/2002	775.15	A	775.14	A	775.15	A	151400	A	151400	A	151400	A	151400	A	151400	A
4/28/2002	775.17	A	775.15	A	775.16	A	151500	A	151400	A	151400	A	151500	A	151500	A
4/29/2002	775.19	A	775.17	A	775.18	A	151600	A	151500	A	151500	A	151500	A	151500	A
4/30/2002	775.19	A	775.19	A	775.19	A	151600	A	151600	A	151600	A	151600	A	151600	A
5/1/2002	775.2	A	775.19	A	775.19	A	151600	A	151600	A	151600	A	151600	A	151600	A
5/2/2002	775.25	A	775.15	A	775.2	A	151800	A	151400	A	151400	A	151600	A	151600	A
5/3/2002	775.4	A	775.13	A	775.32	A	152300	A	151400	A	151400	A	152000	A	152000	A

datetime	03_00062_00001	03_00062_00001_cd	03_00062_00002	03_00062_00002_cd	03_00062_00003	03_00062_00003_cd	03_00062_32400	03_00062_32400_cd	04_00054_00001	04_00054_00001_cd	04_00054_00002	04_00054_00002_cd	04_00054_00003	04_00054_00003_cd	04_00054_32400	04_00054_32400_cd
20d	14n	10s	14n	10s	14n	10s	14n	10s	14n	10s	14n	10s	14n	10s	14n	10s
5/4/2002	775.42	A	775.39	A	775.4	A	152300	A	152200	A	152200	A	152300	A	152300	A
5/5/2002	775.41	A	775.37	A	775.4	A	152300	A	152200	A	152200	A	152300	A	152300	A
5/6/2002	775.41	A	775.39	A	775.4	A	152300	A	152200	A	152200	A	152300	A	152300	A
5/7/2002	775.39	A	775.36	A	775.38	A	152200	A	152100	A	152100	A	152200	A	152200	A
5/8/2002	775.39	A	775.35	A	775.36	A	152200	A	152100	A	152100	A	152100	A	152100	A
5/9/2002	775.51	A	775.19	A	775.37	A	152600	A	151600	A	151600	A	152200	A	152200	A
5/10/2002	775.45	A	775.37	A	775.41	A	152400	A	152200	A	152200	A	152300	A	152300	A
5/11/2002	775.45	A	775.37	A	775.41	A	152400	A	152200	A	152200	A	152300	A	152300	A
5/12/2002	775.66	A	775.43	A	775.38	A	153100	A	151200	A	151200	A	151200	A	151200	A
5/13/2002	775.47	A	775.07	A	775.28	A	152500	A	151200	A	151200	A	151600	A	151600	A
5/14/2002	775.29	A	775.23	A	775.27	A	151900	A	151700	A	151700	A	151800	A	151800	A
5/15/2002	775.28	A	775.2	A	775.25	A	151900	A	151600	A	151600	A	151800	A	151800	A
5/16/2002	775.25	A	775.2	A	775.22	A	151800	A	151600	A	151600	A	151700	A	151700	A
5/17/2002	775.5	A	775.04	A	775.24	A	152600	A	151100	A	151100	A	151700	A	151700	A
5/18/2002	775.33	A	775.04	A	775.18	A	152000	A	151100	A	151100	A	151500	A	151500	A
5/19/2002	775.19	A	775.1	A	775.15	A	151600	A	151300	A	151300	A	151400	A	151400	A
5/20/2002	775.18	A	775.07	A	775.13	A	151500	A	151200	A	151200	A	151400	A	151400	A
5/21/2002	775.22	A	775.07	A	775.11	A	151700	A	151200	A	151200	A	151300	A	151300	A
5/22/2002	775.11	A	775.02	A	775.08	A	151300	A	151000	A	151000	A	151200	A	151200	A
5/23/2002	775.06	A	775.01	A	775.04	A	151100	A	151000	A	151000	A	151100	A	151100	A
5/24/2002	775.05	A	774.72	A	775.02	A	151100	A	150000	A	150000	A	151000	A	151000	A
5/25/2002	775.1	A	774.98	A	775.02	A	151300	A	150900	A	150900	A	151000	A	151000	A
5/26/2002	775.17	A	775.06	A	775.11	A	151500	A	151100	A	151100	A	151300	A	151300	A
5/27/2002	775.74	A	775.05	A	775.25	A	153400	A	151100	A	151100	A	151800	A	151800	A
5/28/2002	775.79	A	775.73	A	775.76	A	153500	A	153400	A	153400	A	153500	A	153500	A
5/29/2002	775.78	A	775.71	A	775.74	A	153500	A	153300	A	153300	A	153400	A	153400	A
5/30/2002	775.71	A	775.61	A	775.67	A	153300	A	153000	A	153000	A	153200	A	153200	A
5/31/2002	775.63	A	775.54	A	775.59	A	153000	A	152700	A	152700	A	152900	A	152900	A
6/1/2002	775.54	A	775.47	A	775.51	A	152700	A	152500	A	152500	A	152600	A	152600	A
6/2/2002	775.47	A	775.34	A	775.43	A	152500	A	152100	A	152100	A	152400	A	152400	A
6/3/2002	775.39	A	775.32	A	775.36	A	152200	A	152000	A	152000	A	152100	A	152100	A
6/4/2002	775.34	A	775.27	A	775.3	A	152100	A	151800	A	151800	A	151900	A	151900	A
6/5/2002	775.35	A	775.2	A	775.26	A	152100	A	151600	A	151600	A	151800	A	151800	A
6/6/2002	775.3	A	775.19	A	775.22	A	151900	A	151600	A	151600	A	151700	A	151700	A
6/7/2002	775.2	A	775.17	A	775.19	A	151600	A	151600	A	151600	A	151600	A	151600	A
6/8/2002	775.18	A	775.11	A	775.16	A	151500	A	151300	A	151300	A	151500	A	151500	A
6/9/2002	775.17	A	775.11	A	775.13	A	151500	A	151300	A	151300	A	151400	A	151400	A
6/10/2002	775.14	A	775.08	A	775.11	A	151400	A	151200	A	151200	A	151300	A	151300	A
6/11/2002	775.11	A	775.06	A	775.09	A	151300	A	151100	A	151100	A	151200	A	151200	A
6/12/2002	775.1	A	775.05	A	775.08	A	151300	A	151100	A	151100	A	151200	A	151200	A
6/13/2002	775.34	A	775.01	A	775.14	A	152100	A	151000	A	151000	A	151400	A	151400	A
6/14/2002	775.47	A	775.15	A	775.24	A	152500	A	151400	A	151400	A	151700	A	151700	A
6/15/2002	775.25	A	775.18	A	775.24	A	151800	A	151500	A	151500	A	151700	A	151700	A
6/16/2002													151700	A		Ae
6/17/2002													151600	A		Ae
6/18/2002													151600	A		Ae
6/19/2002	775.3	A	775.17	A	775.21	A	151900	A	151500	A	151500	A	151600	A	151600	A
6/20/2002	775.26	A	775.17	A	775.21	A	151800	A	151500	A	151500	A	151600	A	151600	A
6/21/2002	775.24	A	775.19	A	775.22	A	151700	A	151600	A	151600	A	151700	A	151700	A
6/22/2002	775.27	A	775.21	A	775.24	A	151800	A	151600	A	151600	A	151700	A	151700	A
6/23/2002	775.27	A	775.23	A	775.26	A	151800	A	151700	A	151700	A	151800	A	151800	A
6/24/2002	775.31	A	775.26	A	775.29	A	152000	A	151800	A	151800	A	151900	A	151900	A
6/25/2002	775.4	A	775.26	A	775.3	A	152300	A	151800	A	151800	A	151900	A	151900	A
6/26/2002	775.39	A	775.26	A	775.31	A	152200	A	151800	A	151800	A	152000	A	152000	A
6/27/2002	775.34	A	775.3	A	775.32	A	152100	A	151900	A	151900	A	152000	A	152000	A
6/28/2002	775.36	A	775.28	A	775.31	A	152100	A	151900	A	151900	A	152000	A	152000	A
6/29/2002	775.34	A	775.26	A	775.31	A	152100	A	151800	A	151800	A	152000	A	152000	A
6/30/2002	775.45	A	775.24	A	775.33	A	152400	A	151700	A	151700	A	152000	A	152000	A
7/1/2002	775.43	A	775.37	A	775.4	A	152400	A	152200	A	152200	A	152300	A	152300	A
7/2/2002	775.51	A	775.37	A	775.43	A	152600	A	152200	A	152200	A	152400	A	152400	A
7/3/2002	775.53	A	775.45	A	775.49	A	152700	A	152400	A	152400	A	152600	A	152600	A
7/4/2002	775.55	A	775.43	A	775.51	A	152800	A	152400	A	152400	A	152600	A	152600	A
7/5/2002	775.55	A	775.49	A	775.51	A	152800	A	152600	A	152600	A	152600	A	152600	A
7/6/2002	775.55	A	775.49	A	775.52	A	152800	A	152600	A	152600	A	152700	A	152700	A
7/7/2002	775.5	A	775.44	A	775.48	A	152600	A	152400	A	152400	A	152500	A	152500	A
7/8/2002	775.46	A	775.43	A	775.45	A	152500	A	152400	A	152400	A	152400	A	152400	A
7/9/2002	775.45	A	775.42	A	775.43	A	152400	A	152300	A	152300	A	152400	A	152400	A
7/10/2002	775.43	A	775.4	A	775.42	A	152400	A	152300	A	152300	A	152300	A	152300	A
7/11/2002	775.48	A	775.37	A	775.42	A	152500	A	152200	A	152200	A	152300	A	152300	A
7/12/2002	775.64	A	775.39	A	775.45	A	153100	A	152200	A	152200	A	152400	A	152400	A
7/13/2002	775.54	A	775.49	A	775.52	A	152700	A	152600	A	152600	A	152700	A	152700	A
7/14/2002	775.52	A	775.49	A	775.5	A	152700	A	152600	A	152600	A	152600	A	152600	A
7/15/2002	775.51	A	775.47	A	775.5	A	152600	A	152500	A	152500	A	152600	A	152600	A
7/16/2002	775.54	A	775.41	A	775.49	A	152700	A	152300	A	152300	A	152600	A	152600	A
7/17/2002	775.52	A	775.47	A	775.49	A	152700	A	152500	A	152500	A	152600	A	152600	A
7/18/2002	775.51	A	774.88	A	775.45	A	152600	A	150600	A	150600	A	152400	A	152400	A
7/19/2002	775.45	A	775.41	A	775.43	A	152400	A	152300	A	152300	A	152400	A	152400	A
7/20/2002	775.42	A	775.38	A	775.41	A	152300	A	152200	A	152200	A	152300	A	152300	A
7/21/2002	775.41	A	775.36	A	775.38	A	152300	A	152100	A	152100	A	152200	A	152200	A
7/22/2002	775.38	A	775.33	A	775.36	A	152200	A	152000	A	152000	A	152100	A	152100	A
7/23/2002	775.38	A	775.33	A	775.35	A	152200	A	152000	A	152000	A	152100	A	152100	A
7/24/2002	775.56	A	775.26	A	775.4	A	1528									







































































































## **Appendix D**

USGS Historic Squaw Creek Reservoir Data – 1977 to 1994

## Randall Lantz

---

**From:** Roger K Trader [rtrader@usgs.gov]  
**Sent:** Wednesday, November 14, 2012 7:38 AM  
**To:** Randall Lantz  
**Cc:** archive\_ask@usgs.gov; GS-W-TXPUBLIC-INFO; gs-w-tx\_NWISWeb\_Data\_Inquiries@usgs.gov; Keith R Snider  
**Subject:** RE: 08091730  
**Attachments:** 08091730.pdf

Mr. Lantz,

Attached please find daily mean contents and yearly elevation extremes by water year for Squaw Creek Reservoir for the years 1977 to 1993. Let me know if you have any questions or need additional information.

Roger K. Trader  
Data Chief, Hydrologic Data Collection and Analysis  
United States Geological Survey  
North Texas Program Office

2775 Altamesa Blvd.  
Fort Worth, Texas 76133

(817) 263-9545 x 209 (Office)  
(817) 253-1412 (Cell)  
email: rtrader@usgs.gov

<http://tx.usgs.gov/>

---

From: Randall Lantz <rlantz@enercon.com>  
To: Roger K Trader <rtrader@usgs.gov>  
Cc: "archive\_ask@usgs.gov" <archive\_ask@usgs.gov>, GS-W-TXPUBLIC-INFO <gs-w-txpublic-info@usgs.gov>, "gs-w-tx\_NWISWeb\_Data\_Inquiries@usgs.gov" <gs-w-tx\_NWISWeb\_Data\_Inquiries@usgs.gov>, Keith R Snider <krsnider@usgs.gov>  
Date: 11/06/2012 08:17 AM  
Subject: RE: 08091730

Roger,

Much appreciate the help. Yes, I would like copies of the mean daily for anything available. Even just reports such as the 2011 report with the tabular data will be sufficient if that is all that is available.

I didn't think you had precipitation at this station, nor do I believe you have anything upstream along Squaw Creek. That's okay, I can make some general assumptions using the Glen Rose gage for the major events. Currently, the main two events I have in mind are the December 1991 floods and the October 1981 Hurricane Norma flooding.

Have a good trip and I look forward to hearing from you when you get back.

Randall

**Randall N. Lantz, P.G.**

972/484-3854  
972/484-8835 (fax)  
940/453-1569 (cell)



Please consider the environment before printing this e-mail.

**From:** Roger K Trader [<mailto:rtrader@usgs.gov>]  
**Sent:** Monday, November 05, 2012 9:33 PM  
**To:** Randall Lantz  
**Cc:** [archive\\_ask@usgs.gov](mailto:archive_ask@usgs.gov); GS-W-TXPUBLIC-INFO; [gs-w-tx\\_NWISWeb\\_Data\\_Inquiries@usgs.gov](mailto:gs-w-tx_NWISWeb_Data_Inquiries@usgs.gov); Keith R Snider  
**Subject:** RE: 08091730

According to the 2011 water year manuscript for Squaw Creek Reservoir, we published daily mean contents from Feb. 1977 to Sept. 2002. For the period prior to Oct. 1, 1994, we would most likely only have daily mean contents and yearly maximum and minimum elevations. I'm in San Antonio this week, but will check our hard copy manuscripts when I get back to Fort Worth for this period before data was being stored digitally to be sure. Let me know if you would like copies of this data. Our station history documentation indicates there never was a raingage at this station.

<http://wdr.water.usgs.gov/wy2011/pdfs/08091730.2011.pdf>

Roger K. Trader  
Data Chief, Hydrologic Data Collection and Analysis  
United States Geological Survey  
North Texas Program Office

2775 Altamesa Blvd.  
Fort Worth, Texas 76133

(817) 263-9545 x 209 (Office)  
(817) 253-1412 (Cell)  
email: [rtrader@usgs.gov](mailto:rtrader@usgs.gov)

<http://tx.usgs.gov/>

From: Randall Lantz <[rlantz@enercon.com](mailto:rlantz@enercon.com)>  
To: GS-W-TXPUBLIC-INFO <[gs-w-txpublic-info@usgs.gov](mailto:gs-w-txpublic-info@usgs.gov)>  
Cc: "[archive\\_ask@usgs.gov](mailto:archive_ask@usgs.gov)" <[archive\\_ask@usgs.gov](mailto:archive_ask@usgs.gov)>, "[gs-w-tx\\_NWISWeb\\_Data\\_Inquiries@usgs.gov](mailto:gs-w-tx_NWISWeb_Data_Inquiries@usgs.gov)" <[gs-w-tx\\_NWISWeb\\_Data\\_Inquiries@usgs.gov](mailto:gs-w-tx_NWISWeb_Data_Inquiries@usgs.gov)>, Roger K Trader <[rtrader@usgs.gov](mailto:rtrader@usgs.gov)>, Keith R Snider <[krsnider@usgs.gov](mailto:krsnider@usgs.gov)>  
Date: 11/05/2012 08:10 AM  
Subject: RE: 08091730

---

I am conducting some research on groundwater in the area and need to know duration of the higher water levels in the reservoir and how it may affect groundwater elevations. The only other thing that may help would be precipitation at this station, as the nearest gauges are Granbury and Glen Rose, either of which may or may not tell the whole story at areas surrounding Squaw Creek Reservoir or the drainage basin, in addition to the timing of the rise in reservoir level to the major storm event.



Thank you for the reply. I look forward to the information.

Randall Lantz

**Randall N. Lantz, P.G.**

972/484-3854

972/484-8835 (fax)

940/453-1569 (cell)



Please consider the environment before printing this e-mail.

**From:** Lynne S Fahlgst [<mailto:lfahlgst@usgs.gov>] **On Behalf Of** GS-W-TXPUBLIC-INFO  
**Sent:** Monday, November 05, 2012 8:02 AM  
**To:** Randall Lantz  
**Cc:** [archive\\_ask@usgs.gov](mailto:archive_ask@usgs.gov); [gs-w-tx\\_NWISWeb\\_Data\\_Inquiries@usgs.gov](mailto:gs-w-tx_NWISWeb_Data_Inquiries@usgs.gov); Roger K Trader; Keith R Snider  
**Subject:** Re: 08091730

Randall Lantz:

By copy of this reply, Mr. Roger Trader or Mr. Keith Snider of the USGS North Texas Program Offices will investigate availability of (maximum daily and (or) hourly) reservoir elevation data from 1977 to 1994 (and particularly December 1991) (and that are not available online) at USGS station 08091730 (Squaw Creek near Glen Rose, TX).

Can you provide more background information about why you are interested in obtaining these data? It would likely help us discuss the need for more inclusive monitoring when we review our monitoring programs with Federal, state and local partners. Thank you for any insight you can provide.

Thank you for your inquiry and interest in USGS data.

-----  
USGS  
Texas Water Science Center  
<http://tx.usgs.gov/>

**08091730**

**rlantz** to: [gs-w-tx\\_NWISWeb\\_Data\\_Inquiries](mailto:gs-w-tx_NWISWeb_Data_Inquiries)

11/01/2012 04:38 PM

Cc: archive\_ask

---

Transaction=GSFY7WCC [01NOV2012 21:38:07UTC]  
Customer email: [rlantz@enercon.com](mailto:rlantz@enercon.com)  
Customer: Randall N. Lantz  
Customer phone: 972/484-3854  
Customer address:  
15770 North Dallas Parkway, Suite 400  
Dallas, TX 75248  
Subject: 08091730  
Originating page: <http://waterdata.usgs.gov/tx/nwis/feedback/?to=Texas> Water Science  
Center Water-Data Inquiries&site\_state\_abbrev=tx&site\_district\_abbrev=tx  
Handling note: Source node: caww01  
Primary response: [gs-w-tx NWISWeb Data Inquiries@usgs.gov](mailto:gs-w-tx_NWISWeb_Data_Inquiries@usgs.gov)  
Copies to: [gs-w NWISWeb Feedback@usgs.gov](mailto:gs-w_NWISWeb_Feedback@usgs.gov)  
org\_name: Enercon Services, Inc.  
referer\_url:  
[http://waterdata.usgs.gov/tx/nwis/nwisman/?site\\_no=08091730&agency\\_cd=USGS](http://waterdata.usgs.gov/tx/nwis/nwisman/?site_no=08091730&agency_cd=USGS)

USGS PERSONNEL: This email was generated through the Contact USGS system. When replying to the customer PLEASE BE SURE TO CC [archive\\_ask@usgs.gov](mailto:archive_ask@usgs.gov). (Customers, please do not send email to archive\_ask, as it will not be answered.) If you answer by phone, simply forward this email to [archive\\_ask@usgs.gov](mailto:archive_ask@usgs.gov). You can see more information about replying to customers at <<http://answers.usgs.gov/usgs/responding.htm>> (USGS only). [gs-w-tx NWISWeb Data Inquiries@usgs.gov](mailto:gs-w-tx_NWISWeb_Data_Inquiries@usgs.gov) has primary responsibility for replying to [rlantz@enercon.com](mailto:rlantz@enercon.com). Others who wish to reply should coordinate their responses with [gs-w-tx NWISWeb Data Inquiries@usgs.gov](mailto:gs-w-tx_NWISWeb_Data_Inquiries@usgs.gov).

=====

USGS 08091730 Squaw Ck Res nr Glen Rose, TX  
We are able to retrieve online information regarding reservoir elevation back to 1994.  
We are interested in obtaining elevation data (minimum daily, preferred hourly) back to the dam closure in 1977, in particular the two months surrounding the maximum extreme recorded in December 1991.

Please let me know the availability of this information.

Thank you,  
Randall Lantz

## Randall Lantz

---

**From:** Trader, Roger [rtrader@usgs.gov]  
**Sent:** Thursday, December 13, 2012 9:02 AM  
**To:** Randall Lantz  
**Subject:** Re: 08091730  
**Attachments:** 08091730\_1994WY.pdf

Sorry about that, here it is.

On Thu, Dec 13, 2012 at 8:52 AM, Randall Lantz <[rlantz@enercon.com](mailto:rlantz@enercon.com)> wrote:

Roger,

Do you have the file for water year 1994? The data you provided stops in October, 1993, and the online data starts in October, 1994, so I have approximately 1 year of data missing from the analysis.

Again, thank you for the information.

Randall

### **Randall N. Lantz, P.G.**

972/484-3854

972/484-8835 (fax)

940/453-1569 (cell)

---

**From:** Roger K Trader [mailto:[rtrader@usgs.gov](mailto:rtrader@usgs.gov)]  
**Sent:** Wednesday, November 14, 2012 7:38 AM  
**To:** Randall Lantz

**Cc:** [archive\\_ask@usgs.gov](mailto:archive_ask@usgs.gov); GS-W-TXPUBLIC-INFO; [gs-w-tx\\_NWISWeb\\_Data\\_Inquiries@usgs.gov](mailto:gs-w-tx_NWISWeb_Data_Inquiries@usgs.gov); Keith

R Snider

**Subject:** RE: 08091730

Mr. Lantz,

Attached please find daily mean contents and yearly elevation extremes by water year for Squaw Creek Reservoir for the years 1977 to 1993. Let me know if you have any questions or need additional information.

Roger K. Trader  
Data Chief, Hydrologic Data Collection and Analysis  
United States Geological Survey  
North Texas Program Office

2775 Altamesa Blvd.  
Fort Worth, Texas 76133

(817) 263-9545 x 209 (Office)  
(817) 253-1412 (Cell)  
email: [rtrader@usgs.gov](mailto:rtrader@usgs.gov)

<http://tx.usgs.gov/>

From: Randall Lantz <[rlantz@enercon.com](mailto:rlantz@enercon.com)>  
To: Roger K Trader <[rtrader@usgs.gov](mailto:rtrader@usgs.gov)>  
Cc: "[archive\\_ask@usgs.gov](mailto:archive_ask@usgs.gov)" <[archive\\_ask@usgs.gov](mailto:archive_ask@usgs.gov)>, GS-W-TXPUBLIC-INFO <[gs-w-txpublic-info@usgs.gov](mailto:gs-w-txpublic-info@usgs.gov)>, "[gs-w-tx\\_NWISWeb\\_Data\\_Inquiries@usgs.gov](mailto:gs-w-tx_NWISWeb_Data_Inquiries@usgs.gov)" <[gs-w-tx\\_NWISWeb\\_Data\\_Inquiries@usgs.gov](mailto:gs-w-tx_NWISWeb_Data_Inquiries@usgs.gov)>, Keith R Snider <[krsnider@usgs.gov](mailto:krsnider@usgs.gov)>  
Date: 11/06/2012 08:17 AM  
Subject: RE: 08091730

---

Roger,

Much appreciate the help. Yes, I would like copies of the mean daily for anything available. Even just reports such as the 2011 report with the tabular data will be sufficient if that is all that is available.

I didn't think you had precipitation at this station, nor do I believe you have anything upstream along Squaw Creek. That's okay, I can make some general assumptions using the Glen Rose gage for the major events. Currently, the main two events I have in mind are the December 1991 floods and the October 1981 Hurricane Norma flooding.

Have a good trip and I look forward to hearing from you when you get back.

Randall

**Randall N. Lantz, P.G.**

972/484-3854

972/484-8835 (fax)

940/453-1569 (cell)

**From:** Roger K Trader [<mailto:rtrader@usgs.gov>]  
**Sent:** Monday, November 05, 2012 9:33 PM  
**To:** Randall Lantz  
**Cc:** [archive\\_ask@usgs.gov](mailto:archive_ask@usgs.gov); GS-W-TXPUBLIC-INFO; [gs-w-tx\\_NWISWeb\\_Data\\_Inquiries@usgs.gov](mailto:gs-w-tx_NWISWeb_Data_Inquiries@usgs.gov); Keith R Snider  
**Subject:** RE: 08091730

According to the 2011 water year manuscript for Squaw Creek Reservoir, we published daily mean contents from Feb. 1977 to Sept. 2002. For the period prior to Oct. 1, 1994, we would most likely only have daily mean contents and yearly maximum and minimum elevations. I'm in San Antonio this week, but will check our hard copy manuscripts when I get back to Fort Worth for this period before data was being stored digitally to be sure. Let me know if you would like copies of this data. Our station history documentation indicates there never was a raingage at this station.

<http://wdr.water.usgs.gov/wy2011/pdfs/08091730.2011.pdf>

Roger K. Trader  
Data Chief, Hydrologic Data Collection and Analysis  
United States Geological Survey  
North Texas Program Office

2775 Altamesa Blvd.  
Fort Worth, Texas 76133

(817) 263-9545 x 209 (Office)  
(817) 253-1412 (Cell)  
email: [rtrader@usgs.gov](mailto:rtrader@usgs.gov)

<http://tx.usgs.gov/>

From: Randall Lantz <[rlantz@enercon.com](mailto:rlantz@enercon.com)>  
To: GS-W-TXPUBLIC-INFO <[gs-w-txpublic-info@usgs.gov](mailto:gs-w-txpublic-info@usgs.gov)>  
Cc: "[archive\\_ask@usgs.gov](mailto:archive_ask@usgs.gov)" <[archive\\_ask@usgs.gov](mailto:archive_ask@usgs.gov)>, "[gs-w-tx\\_NWISWeb\\_Data\\_Inquiries@usgs.gov](mailto:gs-w-tx_NWISWeb_Data_Inquiries@usgs.gov)" <[gs-w-tx\\_NWISWeb\\_Data\\_Inquiries@usgs.gov](mailto:gs-w-tx_NWISWeb_Data_Inquiries@usgs.gov)>, Roger K Trader <[rtrader@usgs.gov](mailto:rtrader@usgs.gov)>, Keith R Snider <[krsnider@usgs.gov](mailto:krsnider@usgs.gov)>  
Date: 11/05/2012 08:10 AM  
Subject: RE: 08091730

---

I am conducting some research on groundwater in the area and need to know duration of the higher water levels in the reservoir and how it may affect groundwater elevations. The only other thing that may help would be precipitation at this station, as the nearest gauges are Granbury and Glen Rose, either of which may or may not tell the whole story at areas surrounding Squaw Creek Reservoir or the drainage basin, in addition to the timing of the rise in reservoir level to the major storm event.

Thank you for the reply. I look forward to the information.

Randall Lantz

**Randall N. Lantz, P.G.**

972/484-3854

972/484-8835 (fax)

940/453-1569 (cell)

**From:** Lynne S Fahlgquist [<mailto:lfahlgst@usgs.gov>] **On Behalf Of** GS-W-TXPUBLIC-INFO

**Sent:** Monday, November 05, 2012 8:02 AM

**To:** Randall Lantz

**Cc:** [archive\\_ask@usgs.gov](mailto:archive_ask@usgs.gov); [gs-w-tx\\_NWISWeb\\_Data\\_Inquiries@usgs.gov](mailto:gs-w-tx_NWISWeb_Data_Inquiries@usgs.gov); Roger K Trader; Keith R Snider

**Subject:** Re: 08091730

Randall Lantz:

By copy of this reply, Mr. Roger Trader or Mr. Keith Snider of the USGS North Texas Program Offices will investigate availability of (maximum daily and (or) hourly) reservoir elevation data from 1977 to 1994 (and particularly December 1991) (and that are not available online) at USGS station 08091730 (Squaw Creek near Glen Rose, TX).

Can you you provide more background information about why you are interested in obtaining these data? It would likely help us discuss the need for more inclusive monitoring when we review our monitoring programs with Federal, state and local partners. Thank you for any insight you can provide.

Thank you for your inquiry and interest in USGS data.

-----  
USGS  
Texas Water Science Center  
<http://tx.usgs.gov/>

**08091730**

**rlantz** to: [gs-w-tx\\_NWISWeb\\_Data\\_Inquiries](mailto:gs-w-tx_NWISWeb_Data_Inquiries)

11/01/2012 04:38 PM

Cc: archive\_ask

---

Transaction=GSFY7WCC [01NOV2012 21:38:07UTC]  
Customer email: [rlantz@enercon.com](mailto:rlantz@enercon.com)  
Customer: Randall N. Lantz  
Customer phone: 972/484-3854  
Customer address:  
15770 North Dallas Parkway, Suite 400  
Dallas, TX 75248  
Subject: 08091730  
Originating page: <http://waterdata.usgs.gov/tx/nwis/feedback/?to=Texas> Water Science  
Center Water-Data Inquiries&site\_state\_abbrev=tx&site\_district\_abbrev=tx  
Handling note: Source node: caww01  
Primary response: [gs-w-tx NWISWeb Data Inquiries@usgs.gov](mailto:gs-w-tx_NWISWeb_Data_Inquiries@usgs.gov)  
Copies to: [gs-w NWISWeb Feedback@usgs.gov](mailto:gs-w_NWISWeb_Feedback@usgs.gov)  
org\_name: Enercon Services, Inc.  
referer\_url:  
[http://waterdata.usgs.gov/tx/nwis/nwisman/?site\\_no=08091730&agency\\_cd=USGS](http://waterdata.usgs.gov/tx/nwis/nwisman/?site_no=08091730&agency_cd=USGS)

USGS PERSONNEL: This email was generated through the Contact USGS system. When replying to the customer PLEASE BE SURE TO CC [archive\\_ask@usgs.gov](mailto:archive_ask@usgs.gov). (Customers, please do not send email to archive\_ask, as it will not be answered.) If you answer by phone, simply forward this email to [archive\\_ask@usgs.gov](mailto:archive_ask@usgs.gov). You can see more information about replying to customers at <<http://answers.usgs.gov/usgs/responding.htm>> (USGS only). [gs-w-tx NWISWeb Data Inquiries@usgs.gov](mailto:gs-w-tx_NWISWeb_Data_Inquiries@usgs.gov) has primary responsibility for replying to [rlantz@enercon.com](mailto:rlantz@enercon.com). Others who wish to reply should coordinate their responses with [gs-w-tx NWISWeb Data Inquiries@usgs.gov](mailto:gs-w-tx_NWISWeb_Data_Inquiries@usgs.gov).

=====

USGS 08091730 Squaw Ck Res nr Glen Rose, TX  
We are able to retrieve online information regarding reservoir elevation back to 1994. We are interested in obtaining elevation data (minimum daily, preferred hourly) back to the dam closure in 1977, in particular the two months surrounding the maximum extreme recorded in December 1991.

Please let me know the availability of this information.

Thank you,  
Randall Lantz

--

Roger K. Trader  
Data Chief, Hydrologic Data Collection and Analysis  
United States Geological Survey  
North Texas Program Office

2775 Altamesa Blvd.  
Fort Worth, Texas 76133

(817) 263-9545 x 209 (Office)  
(817) 253-1412 (Cell)  
email: [rtrader@usgs.gov](mailto:rtrader@usgs.gov)

<http://tx.usgs.gov>



Attached File

08091730.pdf

264

BRAZOS RIVER BASIN

08091730 SQUAW CREEK RESERVOIR NEAR GLEN ROSE, TX

LOCATION.--Lat 32°17'28", long 97°45'49", Somervell County, Hydrologic Unit 12060202, on downstream side of outlet tower at dam, 3.9 mi (6.3 km) north of Glen Rose, and 4.3 mi (6.9 km) upstream from mouth.

DRAINAGE AREA.--64.0 mi<sup>2</sup> (166 km<sup>2</sup>).

PERIOD OF RECORD.--February to September 1977.

GAGE.--Water-stage recorder. Datum of gage is at mean sea level.

REMARKS.--The reservoir is formed by a rolled earthfilled dam 4,360 ft (1,330 m) long. Deliberate impoundment began in February 1977, and the dam was completed in June 1977. The flood-control outlet works consist of an ungated 100-foot-long (30 m) concrete ogee spillway located at right end of dam. The low-flow outlet works consist of a concrete outlet tower with three slide gates, each 4 by 6 ft (1 by 2 m), and a 6- by 6-foot (2 by 2 m) slide gate, which feed into a 6-foot (2 m) inside diameter concrete conduit that extends through the dam. Figures given herein represent total contents. Data regarding the dam and reservoir are given in the following table:

	Elevation (feet)	Capacity (acre-feet)
Top of dam.....	796.0	228,100
Crest of spillway.....	783.0	178,100
Crest of spillway.....	775.0	151,100
Invert of slide gate (No. 1).....	764.0	117,300
Invert of slide gate (No. 2).....	715.0	24,670
Invert of slide gate (No. 3).....	666.5	380
Invert of lowest gated outlet.....	653.0	0

COOPERATION.--The capacity table, furnished by Texas Utilities Services Inc., was prepared by Freese and Nichols Inc., Consulting Engineers. Records of monthly pumpage into the reservoir and intermittent gage readings during the period Feb. 17 to June 23 were furnished by Texas Utilities Generating Co.

EXTREMES FOR PERIOD OF RECORD.--Maximum contents, 47,600 acre-ft (58.7 km<sup>3</sup>) Sept. 30, 1977, elevation, 732.54 ft (223.278 m); minimum contents observed, 434 acre-ft (535,000 m<sup>3</sup>) Feb. 17, 1977, elevation, 667.2 ft (203.362 m).

EXTREMES FOR CURRENT YEAR.--Maximum contents during period February to September 1977, 47,600 acre-ft (58.7 km<sup>3</sup>) Sept. 30, elevation, 732.54 ft (223.278 m); minimum contents observed, 434 acre-ft (535,000 m<sup>3</sup>) Feb. 17, elevation, 667.2 ft (203.362 m).

Capacity table (elevation, in feet, and total contents, in acre-feet)

667.0	417	710.0	19,970
673.0	1,130	715.0	24,670
680.0	2,600	720.0	30,160
690.0	6,550	725.0	36,470
700.0	12,420	730.0	43,620
705.0	15,930	733.0	48,340

CONTENTS, IN ACRE-FEET, WATER YEAR FEBRUARY TO SEPTEMBER 1977  
INSTANTANEOUS OBSERVATIONS AT 2400

DAY	OCT	NOV	DEC	JAN	FEB	MAR	APR	MAY	JUN	JUL	AUG	SEP
1					---	1740	12880	21160	29540	35210	40310	44360
2					---	1890	13100	21390	29770	35340	40480	44420
3					---	2050	13340	21620	30010	35500	40680	44460
4					---	2220	13550	21850	30250	35670	40860	44430
5					---	2390	13760	22180	30500	35820	41010	44400
6					---	2590	13980	22530	30730	35960	41180	44370
7					---	2750	14210	22890	30940	36140	41360	44360
8					---	2910	14430	23240	31160	36290	41520	44330
9					---	3030	14650	23600	31340	36430	41700	44340
10					---	3180	14890	23960	31520	36540	41870	44310
11					---	3340	15200	24350	31690	36670	42060	44650
12					---	3510	15580	24620	31880	36820	42210	44820
13					---	3670	15970	24870	32050	36930	42390	44970
14					---	3850	16360	25110	32230	37110	42520	45080
15					---	4030	16760	25360	32420	37300	42700	45220
16					---	4210	17160	25590	32590	37470	42820	45360
17					502	4420	17570	25820	32780	37650	43000	45520
18					624	4610	17900	26070	32970	37810	43170	45690
19					766	4820	18160	26320	33150	38000	43330	45830
20					925	5010	18450	26560	33340	38160	43540	45990
21					1040	5260	18730	26780	33520	38340	43730	46140
22					1100	5510	19030	27040	33710	38510	44020	46320
23					1180	5790	19310	27300	33870	38690	44200	46460
24					1250	6070	19610	27530	34090	38850	44360	46620
25					1330	6890	19840	27770	34290	38990	44490	46810
26					1410	8050	20060	28020	34490	39130	44570	46970
27					1490	9240	20270	28300	34640	39350	44510	47150
28					1610	10490	20500	28550	34790	39600	44480	47310
29					---	11810	20720	28780	34920	39770	44450	47470
30					---	12430	20940	29040	35050	39940	44430	47600
31					---	12660	---	29290	---	40130	44390	---
(†)	-	-	-	-	-	700.37	711.10	719.25	723.93	727.63	730.50	732.54
(+)	-	-	-	-	-	+11050	+8280	+8350	+5760	+5080	+4260	+3210
MAX	-	-	-	-	-	12660	20940	29290	35050	40130	44570	47600
MIN	-	-	-	-	-	1740	12880	21160	29540	35210	40310	44330

WTR YR 1977..... \* - MAX - MIN -

† Elevation, in feet, at end of month.  
+ Change in contents, in acre-feet.

BRAZOS RIVER BASIN

08091730 SQUAW CREEK RESERVOIR NEAR GLEN ROSE, TX

LOCATION.--Lat 32°17'28", long 97°45'49", Somervell County, Hydrologic Unit 12060202, on downstream side of outlet tower at dam, 3.9 mi (6.3 km) north of Glen Rose, and 4.3 mi (6.9 km) upstream from mouth.

DRAINAGE AREA.--64.0 mi<sup>2</sup> (166 km<sup>2</sup>).

PERIOD OF RECORD.--February 1977 to current year.

GAGE.--Water-stage recorder. Datum of gage is National Geodetic Vertical Datum of 1929.

REMARKS.--The reservoir is formed by a rolled earthfill dam 4,360 ft (1,330 m) long. Deliberate impoundment began in February 1977, and the dam was completed in June 1977. The flood-control outlet works consist of an ungated 100-foot-long (30 m) concrete ogee spillway located at right end of dam. The low-flow outlet works consist of a concrete outlet tower with three 4 by 6 ft (1 by 2 m) slide gates and a 6 by 6 ft (2 by 2 m) slide gate, which feed into a 6 ft (2 m) inside diameter concrete conduit that extends through the dam. Figures given herein represent total contents. Data regarding the dam and reservoir are given in the following table:

	Elevation (feet)	Capacity (acre-feet)
Top of dam.....	796.0	228,100
Crest of spillway.....	783.0	178,100
Crest of spillway (normal operating level).....	775.0	151,100
Invert of slide gate (No. 1).....	764.0	117,300
Invert of slide gate (No. 2).....	715.0	24,670
Invert of slide gate (No. 3).....	666.5	380
Lowest gated outlet (invert).....	653.0	0

COOPERATION.--The capacity table, furnished by Texas Utilities Services Inc., was prepared by Freese and Nichols Inc., Consulting Engineers.

EXTREMES FOR PERIOD OF RECORD.--Maximum contents, 98,770 acre-ft (122 hm<sup>3</sup>) Sept. 30, 1978, elevation, 757.16 ft (230.782 m); minimum contents observed, 434 acre-ft (535,000 m<sup>3</sup>) Feb. 17, 1977, elevation, 667.2 ft (203.362 m).

EXTREMES FOR CURRENT YEAR.--Maximum contents, 98,770 acre-ft (122 hm<sup>3</sup>) Sept. 30, elevation, 757.16 ft (230.782 m); minimum, 47,600 acre-ft (58.7 hm<sup>3</sup>) Oct. 1, elevation 732.54 ft (223.278 m).

Capacity table (elevation, in feet, and total contents, in acre-feet)

732.0	46,730	748.0	77,020
736.0	53,400	752.0	86,100
740.0	60,670	756.0	95,820
744.0	68,550	758.0	100,900

CONTENTS, IN ACRE-FEET, WATER YEAR OCTOBER 1977 TO SEPTEMBER 1978  
INSTANTANEOUS OBSERVATIONS AT 2400

DAY	OCT	NOV	DEC	JAN	FEB	MAR	APR	MAY	JUN	JUL	AUG	SEP
1	47770	53210	58430	62590	66090	71120	76560	81980	87350	88300	89290	94050
2	47890	53290	58560	62700	66270	71330	76800	82300	87420	88370	89330	94230
3	48020	53450	58690	62760	66450	71490	77000	82440	87470	88420	89410	94400
4	48160	53640	58810	62760	66670	71560	77180	82600	87490	88470	89450	94720
5	48310	53820	58950	62780	66850	71520	77350	82720	87570	88510	89570	94870
6	48490	54010	59020	62780	67090	71750	77550	82950	87710	88540	89620	95000
7	48670	54220	59150	62760	67340	71980	77730	83150	87760	88560	89700	95150
8	48830	54660	59270	62680	67540	72120	77930	83330	87780	88610	89790	95350
9	49000	54810	59420	62630	67760	72290	78170	83490	87800	88630	89960	95520
10	49210	54980	59570	62660	67920	72520	78460	83700	87800	88710	90150	95670
11	49330	55180	59750	62880	68130	72690	78570	84510	87830	88710	90370	95850
12	49460	55360	59960	63050	68330	72880	78720	84700	87870	88730	90560	96020
13	49640	55540	60130	63250	68670	73100	78920	84860	87920	88780	90710	96180
14	49790	55730	60350	63370	68860	73250	79080	85050	87940	88800	90880	96330
15	49940	55900	60500	63560	69070	73440	79250	85190	87970	88950	91020	96480
16	50090	56090	60630	63760	69270	73590	79410	85380	87990	89000	91190	96660
17	50250	56260	60770	63780	69560	73800	79610	85560	88020	88970	91340	96790
18	50470	56420	60960	63990	69580	73970	79770	85720	88060	89000	91490	96890
19	50640	56620	61070	64050	69560	74140	79910	85910	88090	88970	91660	97010
20	50810	56830	61250	64030	69560	74360	80040	86100	88110	89020	91830	97170
21	51000	57010	61400	64050	69620	74530	80200	86220	88110	89020	92030	97320
22	51280	57200	61590	64050	69830	74720	80380	86480	88110	89040	92200	97420
23	51470	57380	61800	64090	69990	75040	80540	86570	88130	89070	92370	97570
24	51640	57580	61990	64320	70200	75200	80830	86620	88160	89090	92520	97750
25	51840	57770	62090	64620	70370	75370	80960	86670	88130	89140	92670	97900
26	52030	57910	62070	64780	70530	75520	81100	86710	88160	89160	92810	98080
27	52220	58080	62130	64970	70760	75720	81260	86760	88180	89210	92960	98260
28	52410	58260	62300	65170	70930	75870	81390	87070	88230	89240	93180	98410
29	52600	58430	62510	65390	---	76090	81620	87160	88250	89260	93350	98570
30	52790	58430	62590	65610	---	76260	81780	87260	88250	89290	93500	98770
31	53000	---	62610	65870	---	76430	---	87310	---	89260	93650	---
MAX	53000	58430	62610	65870	70930	76430	81780	87310	88250	89290	93650	98770
MIN	47770	53210	58430	62590	66090	71120	76560	81980	87350	88300	89290	94050
(†)	735.77	738.80	741.01	742.67	745.15	747.73	750.13	752.51	752.91	753.33	755.13	757.16
(‡)	+5400	+5430	+4180	+3260	+5060	+5500	+5350	+5530	+940	+1010	+4390	+5120
CAL YR 1977	MAX	---	MIN	---	†	---	---	---	---	---	---	---
WTR YR 1978	MAX	98770	MIN	47770	†	+51170	---	---	---	---	---	---

† Elevation, in feet, at end of month.  
‡ Change in contents, in acre-feet.

BRAZOS RIVER BASIN

08091730 SQUAW CREEK RESERVOIR NEAR GLEN ROSE, TX

LOCATION.--Lat 32°17'28", long 97°45'49", Somervell County, Hydrologic Unit 12060202, on downstream side of outlet tower at dam, 3.9 mi (6.3 km) north of Glen Rose, and 4.3 mi (6.9 km) upstream from mouth.

DRAINAGE AREA.--64.0 mi<sup>2</sup> (166 km<sup>2</sup>).

PERIOD OF RECORD.--February 1977 to current year.

GAGE.--Water-stage recorder. Datum of gage is National Geodetic Vertical Datum of 1929.

REMARKS.--The reservoir is formed by a rolled earthfill dam 4,360 ft (1,330 m) long. Deliberate impoundment began in February 1977, and the dam was completed in June 1977. The flood-control outlet works consist of an ungated 100-foot-long (30 m) concrete ogee spillway located at right end of dam. The low-flow outlet works consist of a concrete outlet tower with three 4 by 6 ft (1 by 2 m) slide gates and a 6 by 6 ft (2 by 2 m) slide gate, which feed into a 6-foot (2 m) inside diameter concrete conduit that extends through the dam. Figures given herein represent total contents. Data regarding the dam and reservoir are given in the following table:

	Elevation (feet)	Capacity (acre-feet)
Top of dam.....	796.0	228,100
Crest of spillway.....	783.0	176,100
Crest of spillway (normal operating level).....	775.0	151,100
Invert of slide gate (No. 1).....	764.0	117,300
Invert of slide gate (No. 2).....	713.0	24,670
Invert of slide gate (No. 3).....	666.5	380
Lowest gated outlet (invert).....	653.0	0

COOPERATION.--The capacity table, furnished by Texas Utilities Services Inc., was prepared by Fraese and Nichols Inc., Consulting Engineers.

EXTREMES FOR PERIOD OF RECORD.--Maximum contents, 153,100 acre-ft (189 hm<sup>3</sup>) June 5, 1979, elevation, 775.64 ft (236.415 m); minimum since initial filling of reservoir on May 3, 1979, 147,000 acre-ft (181 hm<sup>3</sup>) Sept. 16, 1979, elevation, 773.78 ft (235.848 m).

EXTREMES FOR CURRENT YEAR.--Maximum contents, 153,100 acre-ft (188 hm<sup>3</sup>) June 5, elevation, 775.64 ft (236.415 m); minimum, 98,770 acre-ft (122 hm<sup>3</sup>) Oct. 1, elevation 757.16 ft (230.782 m).

Capacity table (elevation, in feet, and total contents, in acre-feet)

757.0	98,360	771.0	138,200
760.0	106,200	774.0	147,700
764.0	117,300	776.0	154,200
768.0	129,000		

CONTENTS, IN ACRE-FEET, WATER YEAR OCTOBER 1978 TO SEPTEMBER 1979 INSTANTANEOUS OBSERVATIONS AT 2400

DAY	OCT	NOV	DEC	JAN	FEB	MAR	APR	MAY	JUN	JUL	AUG	SEP
1	98900	103200	108000	110300	113200	118900	127700	138200	151900	151000	149200	147500
2	99030	103400	108100	110300	113300	119300	127900	138600	151900	150900	149200	147500
3	99160	103600	108100	110200	113500	119500	128100	139000	151900	150800	149100	147400
4	99310	103800	108100	110200	113800	119600	128300	139100	151900	150800	149000	147300
5	99520	104300	108100	110200	114000	119800	128400	139200	152000	150700	149000	147300
6	99650	104500	108100	110200	114400	120000	128600	139300	152000	150700	148900	147300
7	99780	104600	108100	110200	114500	120100	128800	139400	152000	150600	148800	147400
8	99900	104800	108100	110100	114700	120300	129000	139500	151900	150500	148800	147400
9	100000	104900	108000	110100	114800	120500	129200	139600	151900	150500	148700	147300
10	100200	105100	107900	110200	115000	120700	129500	139700	152000	150400	148700	147300
11	100400	105000	107900	110200	115200	120900	129900	140000	152100	150300	148800	147200
12	100500	105000	108000	110200	115400	121000	130100	140100	152000	150200	148700	147200
13	100600	105100	108100	110100	115600	121200	130200	140200	152000	150100	148700	147100
14	100800	105300	108100	110100	115800	121400	130400	140300	151800	150000	148600	147100
15	100900	105700	108200	110100	116000	121900	130600	140400	151700	149900	148500	147000
16	101100	106000	108300	110100	116200	122200	130700	140500	151600	149900	148500	147000
17	101100	106100	108400	110100	116500	122400	130700	140600	151500	149800	148400	147000
18	101100	106300	108500	110400	116600	122800	130800	140700	151400	149700	148400	147000
19	101100	106500	108700	110800	116800	124100	133500	141800	151300	149600	148300	147000
20	101100	106700	108800	111100	117000	124500	133900	142100	151300	149500	148200	147000
21	101370	106800	109000	111300	117100	124600	134200	142200	151300	149500	148200	147000
22	101500	107000	109200	111500	117400	125300	134400	142300	151200	149400	148100	147000
23	101600	107200	109400	111600	117600	125400	134600	142400	151200	149300	148000	147000
24	101800	107300	109600	111700	118000	125600	134800	142500	151100	149200	148000	147000
25	102100	107500	109800	112000	118100	125800	135100	142600	151000	149100	148000	147000
26	102200	107700	110000	112200	118300	126000	135200	142700	151000	149000	148000	147000
27	102400	107700	110100	112400	118600	126200	135400	142800	151000	149000	148000	147000
28	102500	107800	110300	112500	118700	126400	135500	142900	151000	149000	148000	147000
29	102700	107900	110300	112700	---	126700	136000	143000	151000	149000	148000	147000
30	102800	107900	110300	112900	---	127200	136200	143100	151000	149000	148000	147000
31	103000	---	110400	113000	---	127500	---	143200	151000	149000	148000	147000
MAX	103000	107900	110400	113000	118700	127500	136200	152400	153000	151000	149200	147800
MIN	98900	103200	107900	110100	113200	118900	127700	138200	151000	150000	149200	147000
(†)	758.80	760.63	761.54	762.46	764.51	767.52	770.36	775.28	775.04	774.47	773.97	774.04
(‡)	+4230	+4900	+2500	+2600	+5700	+8800	+8700	+15700	-800	-1900	-1600	+200
CAL YR 1978	MAX	110400	MIN	62590	†	+47790						
WTR YR 1979	MAX	153000	MIN	98900	‡	+49030						

† Elevation, in feet, at end of month.  
‡ Change in contents, in acre-feet.

290

BRAZOS RIVER BASIN

08091730 SQUAW CREEK RESERVOIR NEAR GLEN ROSE, TX

LOCATION (revised).--Lat 32°18'00", long 97°47'12", Somervell County, Hydrologic Unit 12060202, on upstream side of intake structure near power house, 1.8 mi (2.9 km) upstream from dam, 3.9 mi (6.3 km) north of Glen Rose, and 6.1 mi (9.8 km) upstream from mouth.

DRAINAGE AREA.--64.0 mi<sup>2</sup> (166 km<sup>2</sup>).

PERIOD OF RECORD.--February 1977 to current year.

GAGE.--Water-stage recorder. Datum of gage is National Geodetic Vertical Datum of 1929.

REMARKS.--The reservoir is formed by a rolled earthfill dam 4,360 ft (1,330 m) long. Deliberate impoundment began in February 1977, and the dam was completed in June 1977. The flood-control outlet works consist of an ungated 100-foot-long (30 m) concrete ogee spillway located at right end of dam. The low-flow outlet works consist of a concrete outlet tower with three 4- by 6-foot (1 by 2 m) slide gates and a 6- by 6-foot (2 by 2 m) slide gate, which feed into a 6-foot (2 m) inside diameter concrete conduit that extends through the dam. Records furnished by the Texas Utilities Generating Co. show 10,770 acre-ft (13.3 hm<sup>3</sup>) was diverted by pipeline from Lake Granbury into the reservoir. Figures given herein represent total contents. Data regarding the dam and reservoir are given in the following tables:

	Elevation (feet)	Capacity (acre-feet)
Top of dam.....	796.0	228,100
Crest of spillway.....	783.0	178,100
Crest of spillway (normal operating level).....	775.0	151,100
Invert of slide gate (No. 1).....	764.0	117,300
Invert of slide gate (No. 2).....	715.0	24,670
Invert of slide gate (No. 3).....	666.5	380
Lowest gated outlet (invert).....	653.0	0

COOPERATION.--The capacity table, furnished by Texas Utilities Services Inc., was prepared by Freese and Nichols Inc., Consulting Engineers. Record of water diverted from Lake Granbury was furnished by the Texas Utilities Generating Co.

EXTREMES FOR PERIOD OF RECORD.--Maximum contents, 153,100 acre-ft (189 hm<sup>3</sup>) June 5, 1979, elevation, 775.64 ft (236.415 m); minimum since initial filling of reservoir on May 3, 1979, 145,800 acre-ft (180 hm<sup>3</sup>) Dec. 11, 1979, elevation, 773.41 ft (235.735 m).

EXTREMES FOR CURRENT YEAR.--Maximum contents, 149,100 acre-ft (184 hm<sup>3</sup>) Sept 30 at 0400 hours, elevation, 774.42 ft (236.043 m); minimum, 145,800 acre-ft (180 hm<sup>3</sup>) Dec. 11, elevation 773.41 ft (235.735 m).

Capacity table (elevation, in feet, and total contents, in acre-feet)

773.0	144,500
774.0	147,700
775.0	151,000

CONTENTS, IN ACRE-FEET, WATER YEAR OCTOBER 1979 TO SEPTEMBER 1980 INSTANTANEOUS OBSERVATIONS AT 2400

DAY	OCT	NOV	DEC	JAN	FEB	MAR	APR	MAY	JUN	JUL	AUG	SEP
1	148000	147500	146100	146600	146900	146500	146400	146600	147500	147400	147100	147400
2	148000	147400	146100	146600	146800	146400	146500	146800	147400	147300	147100	147400
3	148000	147400	146100	146500	146800	146400	146500	146800	147400	147300	147000	147400
4	148000	147300	146100	146500	146800	146400	146400	146800	147400	147300	147000	147400
5	147900	147300	146100	146400	146800	146400	146400	146700	147300	147300	147000	147500
6	148000	147200	146000	146500	146800	146400	146400	147000	147300	147300	147000	147500
7	148000	147200	145900	146400	146800	146400	146400	147100	147200	147300	147000	147500
8	148000	147100	145900	146300	147000	146400	146300	147200	147200	147300	147000	147900
9	147900	147100	145900	146300	147000	146300	146300	147200	147100	147300	147000	148000
10	147800	147000	145900	146300	147000	146400	146300	147200	147100	147300	147000	148100
11	147800	147000	145900	146300	147000	146400	146300	147200	147100	147300	147100	148100
12	147700	146900	146200	146300	146900	146300	146300	147200	147100	147300	147100	148000
13	147700	146900	146100	146300	146900	146300	146500	147200	147100	147300	147100	148000
14	147600	146800	146100	146300	147000	146300	146500	147500	147100	147300	147100	148100
15	147900	146800	146100	146300	147000	146300	146500	147700	147100	147200	147100	148100
16	148000	146800	146100	146300	146900	146300	146400	147800	147100	147200	147100	148100
17	147900	146800	146100	146300	146900	146300	146400	147800	147100	147200	147100	148100
18	147900	146700	145900	146200	146800	146200	146300	147800	147200	147200	147100	148100
19	147800	146800	145900	146300	146900	146300	146300	147800	147200	147200	147100	148100
20	147800	146800	145900	146300	146900	146200	146300	147900	147300	147200	147100	148100
21	147800	146700	146100	146500	146800	146200	146300	147900	147400	147200	147100	148100
22	147700	146600	146100	147100	146800	146200	146300	147900	147400	147200	147100	148100
23	147600	146600	146400	147100	146800	146100	146200	147900	147400	147200	147100	148100
24	147600	146500	146400	147100	146800	146100	146700	147900	147400	147200	147200	148200
25	147500	146500	146400	147100	146700	146200	146800	147900	147400	147200	147200	148300
26	147400	146500	146400	147100	146700	146200	146600	147900	147400	147200	147300	148400
27	147400	146400	146400	147000	146700	146500	146600	147800	147400	147200	147100	148600
28	147400	146300	146700	147000	146700	146500	146600	147800	147400	147200	147400	148600
29	147300	146200	146600	147000	146700	146500	146600	147700	147400	147200	147400	149000
30	147600	146200	146600	146900	---	146400	146600	147700	147400	147200	147400	149000
31	147500	---	146600	146900	---	146400	---	147600	---	147200	147400	---
MAX	148000	147500	146700	147100	147000	146500	146800	147900	147500	147400	147400	149000
MIN	147300	146200	145900	146200	146700	146100	146200	146600	147100	147200	147000	147400
(†)	773.95	773.53	773.65	773.75	773.69	773.61	773.65	773.97	773.90	773.83	773.91	773.41
(‡)	-300	-1300	+400	+300	-200	-300	+200	+1000	-200	-200	+200	+1600
GAL YR 1979	MAX	153000	MIN	110100	‡	+36200						
WTR YR 1980	MAX	149000	MIN	145900	‡	+1200						

† Elevation, in feet, at end of month.  
‡ Change in contents, in acre-feet.

BRAZOS RIVER BASIN

08091730 SQUAW CREEK RESERVOIR NEAR GLEN ROSE, TX

LOCATION.--Lat 32°18'00", long 97°47'12", Somervell County, Hydrologic Unit 12060202, on upstream side of intake structure near power house, 1.8 mi (2.9 km) upstream from dam, 3.9 mi (6.3 km) north of Glen Rose, and 6.1 mi (9.8 km) upstream from mouth.

DRAINAGE AREA.--64.0 mi<sup>2</sup> (166 km<sup>2</sup>).

PERIOD OF RECORD.--February 1977 to current year.

GAGE.--Water-stage recorder. Datum of gage is National Geodetic Vertical Datum of 1929.

REMARKS.--The reservoir is formed by a rolled earthfill dam 4,360 ft (1,330 m) long. Deliberate impoundment began in February 1977, and the dam was completed in June 1977. The flood-control outlet works consist of an ungated 100-foot-long (30 m) concrete ogee spillway located at right end of dam. The low-flow outlet works consist of a concrete outlet tower with three 4- by 6-foot (1 by 2 m) slide gates and a 6- by 6-foot (2 by 2 m) slide gate, which feed into a 6-foot (2 m) inside diameter concrete conduit that extends through the dam. Records furnished by the Texas Utilities Generating Co. show 9,320 acre-ft (11.5 hm<sup>3</sup>) was diverted by pipeline from Lake Granbury into the reservoir. Figures given herein represent total contents. Data regarding the dam and reservoir are given in the following tables:

	Elevation (feet)	Capacity (acre-feet)
Top of dam.....	796.0	228,700
Crest of spillway.....	783.0	178,100
Crest of spillway (normal operating level).....	775.0	151,100
Invert of slide gate (No. 1).....	764.0	117,300
Invert of slide gate (No. 2).....	715.0	24,670
Invert of slide gate (No. 3).....	666.5	380
Lowest gated outlet (invert).....	653.0	0

COOPERATION.--The capacity table, furnished by Texas Utilities Services Inc., was prepared by Freese and Nichols Inc., Consulting Engineers. Record of water diverted from Lake Granbury was furnished by the Texas Utilities Generating Co.

EXTREMES FOR PERIOD OF RECORD.--Maximum contents, 153,100 acre-ft (189 hm<sup>3</sup>) June 5, 1979, elevation, 775.64 ft (236.415 m); minimum since initial filling of reservoir on May 3, 1979, 143,700 acre-ft (177 hm<sup>3</sup>) June 1, 1981, elevation, 772.76 ft (235.537 m).

EXTREMES FOR CURRENT YEAR.--Maximum contents, 149,600 acre-ft (184 hm<sup>3</sup>) Sept. 15 at 1330 hours, elevation, 774.57 ft (236.089 m); minimum, 143,700 acre-ft (177 hm<sup>3</sup>) June 1, elevation, 772.76 ft (235.537 m).

Capacity table (elevation, in feet, and total contents, in acre-feet)

772.0	141,300	774.0	147,700
773.0	144,500	775.0	151,000

CONTENTS, IN ACRE-FEET, WATER YEAR OCTOBER 1980 TO SEPTEMBER 1981  
 INSTANTANEOUS OBSERVATIONS AT 2400

DAY	OCT	NOV	DEC	JAN	FEB	MAR	APR	MAY	JUN	JUL	AUG	SEP
1	149000	147100	146200	145900	145200	144900	144900	144900	143800	146800	148000	148900
2	148900	147000	146100	145900	145100	144900	144900	144800	144200	147200	147900	149000
3	148800	147000	146100	145900	145000	145300	145000	144800	144700	147300	147900	149100
4	148800	147000	146100	145900	145000	145200	144900	144800	144900	147900	147900	149100
5	148700	146900	146100	145800	145000	145200	144900	144700	145100	148100	147900	149200
6	148600	146900	146100	145800	145000	145200	144800	144700	145200	148200	147900	149300
7	148500	146900	146100	145800	145000	145400	144800	144600	145300	148200	147900	149400
8	148400	146800	146800	145800	145000	145400	144800	144600	145300	148200	147900	149400
9	148400	146800	146700	145800	145100	145400	144800	144400	145300	148200	147900	149400
10	148400	146800	146700	145800	144900	145400	144800	144300	145400	148300	147900	149400
11	148300	146800	146600	145700	144800	145400	144800	144200	145400	148300	147900	149400
12	148200	146800	146600	145700	144800	145400	144800	144200	145400	148200	147900	149400
13	148200	146700	146600	145700	144800	145400	144700	144200	145500	148200	147900	149400
14	148100	146600	146600	145600	144800	145300	144700	144100	145600	148200	148000	149500
15	148100	146500	146500	145600	144700	145300	144800	144100	145900	148200	148000	149500
16	148000	146700	146500	145600	144700	145300	144700	144200	146200	148200	148300	149300
17	148000	146600	146500	145500	144700	145300	144700	144200	146300	148200	148600	149200
18	148000	146600	146400	145500	144700	145100	144800	144200	146300	148200	148600	149100
19	147900	146500	146400	145500	144700	145100	144800	144000	146400	148200	148600	149000
20	147800	146500	146300	145500	144700	145000	144800	144000	146400	148200	148600	148900
21	147800	146500	146300	145500	144700	144900	144800	143900	146400	148200	148700	148800
22	147700	146500	146200	145400	144600	144900	144900	143900	146500	148200	148700	148800
23	147800	146500	146200	145400	144600	144900	145000	143900	146500	148200	148700	148700
24	147700	146500	146200	145400	144600	144900	145000	143900	146500	148100	148700	148600
25	147600	146400	146100	145400	144600	144800	145000	143900	146600	148100	148700	148600
26	147500	146300	146100	145400	144600	144800	144900	143900	146600	148100	148700	148500
27	147500	146200	146100	145400	144600	144800	144900	143900	146700	148100	148700	148500
28	147300	146200	146000	145400	144700	144900	144800	143800	146700	148100	148700	148400
29	147200	146200	146000	145300	---	144900	144900	143800	146700	148100	148700	148400
30	147100	146200	146000	145300	---	144900	144800	143800	146700	148100	148700	148300
31	147100	---	146000	145300	---	144900	---	143800	---	148100	148800	---
MAX	149000	147100	146800	145900	145200	145400	145000	144900	146700	148300	148800	149500
MIN	147100	146200	146000	145300	144600	144800	144700	143800	146300	148000	147900	148300
(+)	773.81	773.53	773.46	773.24	773.08	773.12	773.11	772.77	773.70	774.12	774.33	774.19
(#)	-1900	-900	-200	-700	-600	+200	-100	-1000	+2900	+1400	+700	-500
CAL YR 1980	MAX	149000	MIN	146000	+	-600						
WTR YR 1981	MAX	149500	MIN	143800	+	-700						

† Elevation, in feet, at end of month.  
 # Change in contents, in acre-feet.

272

BRAZOS RIVER BASIN

08091730 SQUAW CREEK RESERVOIR NEAR GLEN ROSE, TX

LOCATION.--Lat 32°18'00", long 97°47'12", Somervell County, Hydrologic Unit 12060202, on upstream side of intake structure near power house, 1.8 mi (2.9 km) upstream from dam, 3.9 mi (6.3 km) north of Glen Rose, and 6.1 mi (9.8 km) upstream from mouth.

DRAINAGE AREA.--64.0 mi<sup>2</sup> (166 km<sup>2</sup>).

PERIOD OF RECORD.--February 1977 to current year.

GAGE.--Water-stage recorder. Datum of gage is National Geodetic Vertical Datum of 1929.

REMARKS.--The reservoir is formed by a rolled earthfill dam 4,360 ft (1,330 m) long. Deliberate impoundment began in February 1977, and the dam was completed in June 1977. The flood-control outlet works consist of an ungated 100-foot-long (30 m) concrete ogee spillway located at right end of dam. The low-flow outlet works consist of a concrete outlet tower with three 4- by 6-foot (1 by 2 m) slide gates and a 6- by 6-foot (2 by 2 m) slide gate, which feed into a 6-foot (2 m) inside diameter concrete conduit that extends through the dam. Records furnished by the Texas Utilities Generating Co. show 949 acre-ft (1.17 hm<sup>3</sup>) was diverted by pipeline from Lake Granbury into the reservoir. Figures given herein represent total contents. Data regarding the dam and reservoir are given in the following tables:

	Elevation (feet)	Capacity (acre-feet)
Top of dam.....	796.0	228,100
Crest of spillway.....	783.0	178,100
Crest of spillway (normal operating level).....	775.0	151,100
Invert of slide gate (No. 1).....	764.0	117,300
Invert of slide gate (No. 2).....	715.0	24,670
Invert of slide gate (No. 3).....	666.5	380
Lowest gated outlet (invert).....	653.0	0

COOPERATION.--The capacity table, furnished by Texas Utilities Services Inc., was prepared by Freese and Nichols Inc., Consulting Engineers. Record of water diverted from Lake Granbury was furnished by the Texas Utilities Generating Co.

EXTREMES FOR PERIOD OF RECORD.--Maximum contents, 154,800 acre-ft (191 hm<sup>3</sup>) May 26, 1982, elevation, 776.16 ft (236.574 m); minimum since initial filling of reservoir on May 3, 1979, 143,700 acre-ft (177 hm<sup>3</sup>) June 1, 1981, elevation, 772.76 ft (235.537 m).

EXTREMES FOR CURRENT YEAR.--Maximum contents, 154,800 acre-ft (191 hm<sup>3</sup>) May 26 at 1600 hours, elevation, 776.16 ft (236.574 m); minimum, 146,500 acre-ft (181 hm<sup>3</sup>) Sept. 30, elevation, 773.64 ft (235.805 m).

Capacity table (elevation, in feet, and total contents, in acre-feet)

773.0	144,500	776.0	154,200
774.0	147,700	777.0	157,600
775.0	151,000		

CONTENTS, IN ACRE-FEET, WATER YEAR OCTOBER 1981 TO SEPTEMBER 1982  
INSTANTANEOUS OBSERVATIONS AT 2400

DAY	OCT	NOV	DEC	JAN	FEB	MAR	APR	MAY	JUN	JUL	AUG	SEP
1	148300	150500	149700	148500	148000	148000	148800	149200	152800	152800	150900	148700
2	148200	150400	149700	148600	148000	148000	148800	149200	152600	152600	150800	148700
3	148100	150400	149600	148500	148000	148000	148800	149200	152400	152400	150700	148600
4	148100	150400	149600	148500	147900	148000	148800	149200	152300	152300	150600	148500
5	148000	150300	149500	148400	147900	148000	148700	149600	152200	152100	150600	148400
6	148300	150300	149500	148400	147800	148000	148700	150800	152000	152000	150600	148400
7	148600	150300	149500	148300	147700	148000	148700	150900	152000	152000	150500	148300
8	148600	150500	149500	148300	147800	148000	148600	150900	151900	151900	150400	148200
9	148500	150400	149500	148200	147700	148000	148600	150800	151800	151800	150400	148100
10	148500	150400	149400	148100	147700	148000	148700	150800	151800	151700	150300	148100
11	148500	150300	149400	148000	147700	148000	148700	150800	151800	151700	150300	148000
12	148500	150300	149400	148000	147600	148000	148600	151000	151800	151800	150200	147900
13	150000	150300	149400	148000	147600	148000	148600	151400	151800	151900	150100	147900
14	150100	150300	149400	148000	147600	148400	148600	151500	151600	151800	150000	147800
15	150100	150200	149400	147900	147600	148500	148700	151400	151600	151700	150000	147800
16	150600	150200	149300	147900	147600	148500	148700	151400	151500	151600	150000	147700
17	151000	150200	149200	147800	147600	148600	148600	151500	151500	151500	149900	147700
18	150900	150200	149100	147800	147600	148600	148600	153200	151900	151400	149800	147600
19	150900	150000	149100	147800	147600	148600	148600	153100	151900	151300	149700	147500
20	150800	150000	149000	147800	147600	148600	148500	152900	151900	151200	149700	147400
21	150900	149900	149100	147900	147600	148700	148400	152900	152300	151200	149600	147300
22	151100	149900	149000	147900	147600	148700	148600	154100	152200	151100	149600	147200
23	151000	149900	148900	147800	147500	148700	148600	154100	152100	151100	149500	147100
24	150900	149800	148900	147800	147500	148700	148600	154100	153600	151000	149300	147000
25	150800	149900	148900	147700	148000	148600	148600	153800	153800	151000	149300	147000
26	150700	149800	148800	147700	148000	148700	148600	154600	153500	151000	149200	146800
27	150600	149700	148800	147700	148000	148800	148600	154200	153200	151000	149100	146700
28	150600	149700	148700	147700	148000	148800	148700	154100	152900	151000	149000	146600
29	150600	149800	148600	147700	---	148800	148700	153800	152700	151000	149000	146600
30	150500	149800	148600	148000	---	148800	149000	153400	152700	150900	148900	146500
31	150600	---	148600	148000	---	148800	---	153100	---	150800	148800	---
MAX	151100	150500	149700	148600	148000	148800	149000	154600	153800	152800	150900	148700
MIN	148000	149700	148600	147700	147500	148000	148400	149200	151500	150800	148800	146500
(†)	774.88	774.65	774.28	774.10	774.10	774.34	774.39	774.65	774.54	774.96	774.35	773.64
(‡)	+2300	-800	-1200	-600	0	+800	+200	+4100	-400	-1900	-2000	-2300
CAL YR 1981	MAX	151100	MIN	143800	‡	+2600						
WTR YR 1982	MAX	154600	MIN	146500	‡	-1800						

† Elevation, in feet, at end of month.  
‡ Change in contents, in acre-feet.

BRAZOS RIVER BASIN

08091730 SQUAW CREEK RESERVOIR NEAR GLEN ROSE, TX

LOCATION.--Lat 32°18'00", long 97°47'12", Somervell County, Hydrologic Unit 12060202, on upstream side of intake structure near power house, 1.8 mi upstream from dam, 3.9 mi north of Glen Rose, and 6.1 mi upstream from mouth.

DRAINAGE AREA.--64.0 mi<sup>2</sup>.

WATER-DISCHARGE RECORDS

PERIOD OF RECORD.--February 1977 to current year.

GAGE.--Water-stage recorder. Datum of gage is National Geodetic Vertical Datum of 1929.

REMARKS.--The reservoir is formed by a rolled earthfill dam 4,360 ft long. Deliberate impoundment began in February 1977, and the dam was completed in June 1977. The flood-control outlet works consist of an ungated 100-foot-long concrete ogee spillway located at right end of dam. The low-flow outlet works consist of a concrete outlet tower with three 4- by 6-foot slide gates and a 6- by 6-foot slide gate, which feed into a 6-foot inside diameter concrete conduit that extends through the dam. During year, water was diverted by pipeline from Lake Granbury into this reservoir. Figures given herein represent total contents. Data regarding the dam and reservoir are given in the following tables:

	Elevation (feet)	Capacity (acre-feet)
Top of dam.....	796.0	228,100
Crest of spillway.....	783.0	178,100
Crest of spillway (normal operating level).....	775.0	151,100
Invert of slide gate (No. 1).....	764.0	117,300
Invert of slide gate (No. 2).....	715.0	24,670
Invert of slide gate (No. 3).....	666.5	380
Lowest gated outlet (invert).....	653.0	0

COOPERATION.--The capacity table, furnished by Texas Utilities Services Inc., was prepared by Freese and Nichols Inc., Consulting Engineers.

EXTREMES FOR PERIOD OF RECORD.--Maximum contents, 154,800 acre-ft May 26, 1982 (elevation, 776.16 ft); minimum since initial filling of reservoir on May 3, 1979, 142,700 acre-ft May 20, 1983 (elevation, 772.44 ft).

EXTREMES FOR CURRENT YEAR.--Maximum contents, 146,500 acre-ft Oct. 1 at 0100 hours (elevation, 773.64 ft); minimum, 142,700 acre-ft May 20 (elevation, 772.44 ft).

Capacity table (elevation, in feet, and total contents, in acre-feet)

772.0	141,300
773.0	144,500
774.0	147,700

CONTENTS, IN ACRE-FEET, WATER YEAR OCTOBER 1982 TO SEPTEMBER 1983  
INSTANTANEOUS OBSERVATIONS AT 2400

DAY	OCT	NOV	DEC	JAN	FEB	MAR	APR	MAY	JUN	JUL	AUG	SEP
1	146500	145300	144800	144500	144000	143700	143500	142800	144200	143800	144300	145600
2	146400	145400	144800	144500	144000	143700	143400	143000	144200	143700	144300	145600
3	146400	145200	144800	144500	144000	143700	143400	142900	144200	143600	144300	145600
4	146400	145200	144800	144400	144000	143900	143400	142900	144200	143500	144400	145600
5	146300	145100	144700	144400	144000	143800	143400	142800	144200	143500	144400	145600
6	146300	145100	144700	144400	144000	143800	143300	142800	144800	143400	144500	145600
7	146300	145000	144700	144400	143900	143800	143300	142800	144800	143400	144500	145500
8	146300	145000	144600	144300	143900	143800	143200	142700	144700	143500	144500	145500
9	146400	145000	144600	144300	143900	143700	143200	142700	144600	143500	144500	145500
10	146300	145100	144800	144300	143900	143700	143200	142700	144600	143500	144500	145500
11	146200	145100	144800	144300	143900	143700	143200	142700	144600	143600	144500	145500
12	146300	145000	144700	144300	143800	143600	143200	142700	144500	143600	144600	145600
13	146300	144900	144700	144300	143800	143600	143100	142700	144500	143700	144600	145600
14	146200	144800	144600	144300	143800	143600	143000	142900	144600	143800	144600	145700
15	146100	144600	144600	144200	143800	143700	143000	142800	144500	143900	144600	145600
16	146100	144600	144600	144200	143800	143700	143000	142700	144500	143900	144600	145700
17	146000	144600	144600	144200	143800	143700	143000	142800	144400	144000	144600	145700
18	145900	144600	144600	144200	143800	143700	143000	142700	144400	144000	144800	146300
19	145900	144600	144500	144200	143800	143700	143000	142700	144300	144000	145300	146300
20	145700	144500	144500	144200	143800	143600	142900	142700	144300	144100	145300	146200
21	145800	144500	144500	144200	143800	143500	142900	142900	144300	144100	145300	146100
22	145700	144500	144500	144200	143800	143500	142900	143600	144200	144100	145300	146100
23	145600	144500	144500	144200	143800	143500	142900	144200	144200	144200	145400	146100
24	145600	144400	144500	144100	143800	143400	142900	144200	144200	144200	145400	146100
25	145500	144300	144500	144100	143800	143700	142800	144100	144100	144200	145400	146100
26	145500	144900	144500	144000	143800	143700	142800	144200	144100	144200	145500	146100
27	145400	144900	144600	144000	143700	143700	142700	144100	144000	144200	145500	146100
28	145400	144800	144500	144000	143700	143600	142700	144100	144000	144200	145600	146200
29	145400	144800	144500	144000	---	143600	142800	144100	143800	144200	145600	146200
30	145300	144800	144500	144000	---	143600	142800	144200	143800	144200	145600	146200
31	145300	---	144500	144100	---	143600	---	144300	---	144300	145700	---
MAX	146500	145400	144800	144500	144000	143900	143500	144300	144800	144300	145700	146300
MIN	145300	144300	144500	144000	143700	143400	142700	142700	143800	144300	144300	145500
(†)	773.26	773.11	773.00	772.88	772.76	772.72	772.46	772.93	772.79	772.93	773.37	773.53
(*)	-1200	-500	-300	-400	-400	-100	-800	+1500	+500	+1400	+500	

CAL YR 1982 MAX 154600 MIN 144300 \* -4100  
WTR YR 1983 MAX 146500 MIN 142700 \* -300

† Elevation, in feet, at end of month.  
\* Change in contents, in acre-feet.



BRAZOS RIVER BASIN

08091730 SQUAW CREEK RESERVOIR NEAR GLEN ROSE, TX

LOCATION.--Lat 32°18'00", long 97°47'12", Somervell County, Hydrologic Unit 12060202, on upstream side of intake structure near power house, 1.8 mi upstream from dam, 3.9 mi north of Glen Rose, and 6.1 mi upstream from mouth.

DRAINAGE AREA.--64.0 mi<sup>2</sup>.

WATER-DISCHARGE RECORDS

PERIOD OF RECORD.--February 1977 to current year.

GAGE.--Water-stage recorder. Datum of gage is National Geodetic Vertical Datum of 1929.

REMARKS.--The reservoir is formed by a rolled earthfill dam 4,360 ft long. Deliberate impoundment began in February 1977, and the dam was completed in June 1977. The flood-control outlet works consist of an ungated 100-foot-long concrete ogee spillway located at right end of dam. The low-flow outlet works consist of a concrete outlet tower with three 4- by 6-foot slide gates and a 6- by 6-foot slide gate, which feed into a 6-foot inside diameter concrete conduit that extends through the dam. During year, water was diverted by pipeline from Lake Granbury into this reservoir. Figures given herein represent total contents. Data regarding the dam and reservoir are given in the following tables:

	Elevation (feet)	Capacity (acre-feet)
Top of dam.....	796.0	228,100
Crest of spillway.....	783.0	178,100
Crest of spillway (normal operating level).....	775.0	151,100
Invert of slide gate (No. 1).....	764.0	117,300
Invert of slide gate (No. 2).....	715.0	24,670
Invert of slide gate (No. 3).....	666.5	380
Lowest gated outlet (invert).....	653.0	0

COOPERATION.--The capacity table, furnished by Texas Utilities Services Inc., was prepared by Freese and Nichols Inc., Consulting Engineers.

EXTREMES FOR PERIOD OF RECORD.--Maximum contents, 154,800 acre-ft May 26, 1982 (elevation, 776.16 ft); minimum since initial filling of reservoir on May 3, 1979, 142,700 acre-ft May 20, 1983 (elevation, 772.44 ft).

EXTREMES FOR CURRENT YEAR.--Maximum contents, 148,100 acre-ft Dec. 9 at 1800 hours (elevation, 774.11 ft); minimum, 144,300 acre-ft July 14 (elevation, 772.95 ft).

Capacity table (elevation, in feet, and total contents, in acre-feet)

772.0	141,300	774.0	147,700
773.0	144,500	775.0	151,000

CONTENTS, IN ACRE-FEET, WATER YEAR OCTOBER 1983 TO SEPTEMBER 1984  
INSTANTANEOUS OBSERVATIONS AT 2400

DAY	OCT	NOV	DEC	JAN	FEB	MAR	APR	MAY	JUN	JUL	AUG	SEP
1	146200	147400	147700	146900	146500	146400	147600	146900	145500	144500	145000	145300
2	146300	147500	147800	146900	146500	146400	147700	146900	145400	144500	145000	145600
3	146300	147600	147900	146800	146400	146400	147700	146900	145400	144500	145000	145600
4	146300	147700	147900	146800	146400	146400	147600	146900	145300	144500	144900	145500
5	146300	147700	148000	146800	146400	146300	147600	146900	145300	144500	144900	145500
6	146500	147700	148000	146800	146400	146300	147500	146900	145600	144500	144900	145400
7	146600	147700	148000	146700	146500	146300	147700	146900	145600	144400	144900	145400
8	146700	147600	148000	146700	146400	146200	147700	146700	145600	144400	144900	145400
9	146700	147500	148000	147100	146400	146200	147700	146600	145500	144400	145000	145400
10	146800	147400	148000	147100	146400	146200	147600	146500	145400	144300	145000	145400
11	146900	147300	147900	147100	146500	146700	147600	146400	145400	144400	145000	145400
12	146700	147200	147900	147000	146500	146800	147600	146400	145400	144500	145100	145400
13	146800	147200	147800	147000	146500	146800	147600	146400	145300	144500	145100	145400
14	146700	147200	147700	146900	146400	146800	147500	146300	145200	144300	145100	145400
15	146700	147100	147700	146900	146400	146800	147400	146300	145200	144300	145000	145400
16	146800	147200	147800	146900	146400	146800	147300	146200	145100	144300	145100	145400
17	146900	147200	147700	146800	146400	146800	147300	146200	145000	144700	145100	145400
18	146900	147200	147600	146800	146500	147000	147300	146200	145000	144800	145100	145400
19	147000	147300	147600	146700	146400	146900	147300	146300	144900	144800	145100	145400
20	147100	147300	147500	146700	146400	146900	147300	146300	144800	144800	145100	145400
21	147100	147300	147400	146700	146400	146900	147300	146200	144700	144800	145100	145500
22	147100	147400	147300	146600	146400	146900	147200	146200	144700	144800	145100	145500
23	147100	147500	147300	146600	146400	147900	147100	146200	144600	144900	145200	145500
24	147200	147500	147100	146600	146300	147900	147100	146100	144500	144900	145200	145600
25	147200	147500	147100	146600	146300	147900	147100	146100	144500	144900	145200	145700
26	147200	147600	147000	146500	146600	147900	147000	146000	144400	145000	145200	145700
27	147200	147700	147000	146500	146500	147800	147000	145900	144400	145000	145200	145700
28	147300	147600	147000	146500	146400	147700	147000	145900	144400	145000	145200	145900
29	147300	147700	147000	146500	146400	147600	146900	145800	144500	145000	145200	145900
30	147300	147700	146900	146500	---	147600	146900	145700	144500	145000	145200	145900
31	147400	---	146900	146500	---	147600	---	145600	---	145000	145300	---
MAX	147400	147700	148000	147100	146600	147900	147700	146900	145600	144500	145300	145900
MIN	146200	147100	146900	146500	146300	146200	146900	145600	144400	144300	144900	145300
(†)	773.90	773.99	773.75	773.62	773.60	773.98	773.74	773.35	773.00	773.15	773.24	773.45
(‡)	+1200	+300	-800	-400	-100	+1200	-700	-1300	-1100	+500	+300	+600

CAL YR 1983 MAX 148000 MIN 142700 † +2400  
WTR YR 1984 MAX 148000 MIN 144300 ‡ -300

† Elevation, in feet, at end of month.  
‡ Change in contents, in acre-feet.

252

BRAZOS RIVER BASIN

08091730 SQUAW CREEK RESERVOIR NEAR GLEN ROSE, TX

LOCATION.--Lat 32°18'00", long 97°47'12", Somervell County, Hydrologic Unit 12060202, on upstream side of intake structure near power house, 1.8 mi upstream from dam, 3.9 mi north of Glen Rose, and 6.1 mi upstream from mouth.

DRAINAGE AREA.--64.0 mi<sup>2</sup>.

PERIOD OF RECORD.--February 1977 to current year.

GAGE.--Water-stage recorder. Datum of gage is National Geodetic Vertical Datum of 1929.

REMARKS.--The reservoir is formed by a rolled earthfill dam 4,360 long. Deliberate impoundment began in February 1977, and the dam was completed in June 1977. The flood-control outlet works consist of an ungated 100-foot-long concrete ogee spillway located at right end of dam. The low-flow outlet works consist of a concrete outlet tower with three 4- by 6-foot slide gates and a 6- by 6-foot slide gate, which feed into a 6-foot inside diameter concrete conduit that extends through the dam. During the year, water was diverted by pipeline from Lake Granbury into this reservoir. Figures given herein represent total contents. Data regarding the dam and reservoir are given in the following table:

	Elevation (feet)	Capacity (acre-feet)
Top of dam.....	796.0	228,100
Crest of spillway.....	783.0	178,100
Crest of spillway (normal operating level).....	775.0	151,100
Invert of slide gate (No. 1).....	764.0	117,300
Invert of slide gate (No. 2).....	715.0	24,670
Invert of slide gate (No. 3).....	666.5	380
Lowest gated outlet (invert).....	653.0	0

COOPERATION.--The capacity table, provided by Texas Utilities Services, Inc., was prepared by Freese and Nichols Inc., Consulting Engineers.

EXTREMES FOR PERIOD OF RECORD.--Maximum contents, 154,800 acre-ft May 26, 1982 (elevation, 776.16 ft); minimum since initial filling of reservoir on May 3, 1979, 142,700 acre-ft May 20, 1983 (elevation, 772.44 ft).

EXTREMES FOR CURRENT YEAR.--Maximum contents, 150,900 acre-ft May 22 at 1500 hours (elevation, 774.99 ft); minimum, 145,500 acre-ft Sept. 5, 6 (elevation, 773.32 ft).

Capacity table (elevation, in feet, and total contents, in acre-feet)

772.0	141,300	774.0	147,700
773.0	144,500	775.0	151,000

RESERVOIR STORAGE (AC-FT), WATER YEAR OCTOBER 1984 TO SEPTEMBER 1985  
INSTANTANEOUS OBSERVATIONS AT 2400

DAY	OCT	NOV	DEC	JAN	FEB	MAR	APR	MAY	JUN	JUL	AUG	SEP
1	146000	149200	148100	149600	149000	149300	149800	150600	150500	149200	148400	145900
2	146000	149100	148200	149600	148900	149300	149800	150500	150400	149100	148300	145800
3	146100	149100	148000	149600	148900	149400	149700	150500	150300	149400	148300	145700
4	146200	149000	148000	149500	148900	149400	149700	150500	150200	149400	148200	145600
5	146400	149000	148100	149500	148900	149400	149700	150500	150300	149400	148100	145500
6	146500	148900	148000	149500	148900	149300	149700	150400	150500	149300	148000	145600
7	146700	148900	148000	149500	148900	149400	149600	150400	150500	149200	147900	145600
8	146900	148900	147900	149500	148900	149400	149500	150700	150500	149200	147800	145600
9	147000	148900	147900	149500	148900	149400	149500	150700	150400	149100	147700	145600
10	147100	148700	147900	149400	148800	149400	149500	150700	150300	149100	147600	145600
11	147700	148700	147900	149400	148800	149400	149500	150700	150500	149000	147500	145700
12	147700	148600	147900	149300	148800	149400	149500	150700	150400	149000	147400	145700
13	148100	148600	147900	149300	148800	149700	149600	150700	150300	148800	147300	145800
14	148200	148500	147900	149300	148700	149700	149600	150600	150200	148800	147200	145900
15	148100	148500	148200	149300	148600	149700	149600	150500	150200	148800	147200	145900
16	148000	148400	148300	149400	148600	149600	149500	150500	150100	149100	147100	146000
17	148000	148500	148400	149400	148600	149600	149500	150500	150100	149000	147000	146000
18	148000	148500	148300	149400	148600	149600	149400	150400	150000	149000	146900	146000
19	147900	148400	148400	149300	148600	149700	149300	150400	150000	148900	146900	146000
20	148600	148400	148400	149200	148600	149900	149300	150300	149900	148900	146800	146100
21	148600	148300	148400	149200	148700	149900	149300	150900	149800	148800	146700	146100
22	148600	148300	148400	149200	148800	149900	149500	150900	149800	149200	146700	146100
23	148600	148300	148400	149200	149300	149900	149500	150900	149700	148800	146600	146100
24	148800	148400	148300	149200	149300	149900	149400	150900	149700	148800	146500	146000
25	148900	148300	148300	149100	149300	149900	149400	150800	149600	148700	146400	146000
26	149000	148300	148300	149100	149200	149900	149300	150800	149500	148700	146300	146000
27	149100	148200	148300	149100	149200	149900	149800	150600	149500	148700	146300	146000
28	149100	148200	148300	149100	149300	149900	150300	150500	149400	148600	146200	146000
29	149100	148100	148600	149100	---	149900	150600	150700	149400	148500	146100	146100
30	149100	148100	148700	149100	---	149800	150600	150600	149300	148500	146000	146000
31	149100	---	149500	149000	---	149800	---	150500	---	148400	146000	---
MAX	149100	149200	149500	149600	149300	149900	150600	150900	150500	149400	148400	146100
MIN	146000	148100	147900	149000	148600	149300	149300	150300	149300	148400	146000	145500
(†)	774.44	774.12	774.55	774.41	774.49	774.65	774.90	774.87	774.49	774.22	773.46	773.47
(‡)	+3200	-1000	+1400	-500	+300	+500	+800	-100	-1200	-900	-2400	0
VAL YR 1984	MAX	149500	MIN	144300	(†)	+2600						
WTR YR 1985	MAX	150900	MIN	145500	(†)	+100						

(†) Elevation, in feet, at end of month.  
(‡) Change in contents, in acre-feet.

BRAZOS RIVER BASIN

08091730 SQUAW CREEK RESERVOIR NEAR GLEN ROSE, TX

LOCATION.--Lat 32°18'00", long 97°47'12", Somervell County, Hydrologic Unit 12060202, on upstream side of intake structure near power house, 1.8 mi upstream from dam, 3.9 mi north of Glen Rose, and 6.1 mi upstream from mouth.

DRAINAGE AREA.--64.0 mi<sup>2</sup>.

PERIOD OF RECORD.--February 1977 to current year.

GAGE.--Water-stage recorder. Datum of gage is National Geodetic Vertical Datum of 1929.

REMARKS.--The reservoir is formed by a rolled earthfill dam 4,360 long. Deliberate impoundment began in February 1977, and the dam was completed in June 1977. The flood-control outlet works consist of an ungated 100-foot-long concrete ogee spillway located at right end of dam. The low-flow outlet works consist of a concrete outlet tower with three 4- by 6-foot slide gates and a 6- by 6-foot slide gate, which feed into a 6-foot inside diameter concrete conduit that extends through the dam. During the year, water was diverted by pipeline from Lake Granbury into this reservoir. Figures given herein represent total contents. Data regarding the dam and reservoir are given in the following table:

	Elevation (feet)	Capacity (acre-feet)
Top of dam.....	796.0	228,100
Crest of spillway.....	783.0	178,100
Crest of spillway (normal operating level).....	775.0	151,100
Invert of slide gate (No. 1).....	764.0	117,300
Invert of slide gate (No. 2).....	715.0	24,670
Invert of slide gate (No. 3).....	666.5	380
Lowest gated outlet (invert).....	653.0	0

COOPERATION.--The capacity table, provided by Texas Utilities Services, Inc., was prepared by Freese and Nichols Inc., Consulting Engineers.

EXTREMES FOR PERIOD OF RECORD.--Maximum contents, 154,800 acre-ft May 26, 1982 (elevation, 776.16 ft); minimum since initial filling of reservoir on May 3, 1979, 142,700 acre-ft May 20, 1983 (elevation, 772.44 ft).

EXTREMES FOR CURRENT YEAR.--Maximum contents, 153,100 acre-ft June 9 at 1200 hours (elevation, 775.64 ft); minimum, 145,000 acre-ft May 4, 5 (elevation, 773.15 ft).

Capacity table (elevation, in feet, and total contents, in acre-feet)

773.0	144,500	774.0	147,700
775.0	151,000	776.0	154,200

RESERVOIR STORAGE (AC-FT), WATER YEAR OCTOBER 1985 TO SEPTEMBER 1986  
INSTANTANEOUS OBSERVATIONS AT 2400

DAY	OCT	NOV	DEC	JAN	FEB	MAR	APR	MAY	JUN	JUL	AUG	SEP
1	146000	148900	148100	147200	146500	146300	145700	145100	147900	151400	149200	148100
2	146000	148800	148000	147200	146500	146300	145600	145100	147900	151300	149100	149800
3	146100	148800	147900	147200	146800	146300	145700	145000	148800	151200	149100	149800
4	146000	148700	147900	147100	146800	146300	145700	145000	148900	151200	149100	149800
5	146000	148700	147800	147100	146900	146300	145700	145000	150400	151000	149000	151100
6	146000	148700	147800	147100	146900	146200	145700	145000	151800	150900	148900	151400
7	146000	148600	147800	147000	146900	146200	145700	145000	152000	150800	148900	151600
8	146100	148500	147800	147000	146800	146200	145700	145300	153000	150800	148800	151600
9	146100	148500	147800	146900	146900	146200	145600	146500	153000	150700	148800	151600
10	146300	148500	147900	146900	146800	146200	145700	147000	152800	150600	148900	151500
11	146400	148400	147800	146900	146700	146200	145700	147000	153000	150500	148900	151500
12	146500	148400	147700	146800	146700	146200	145700	147000	152800	150300	148900	151400
13	146500	148400	147600	146800	146600	146200	145700	146900	152600	150200	148800	151400
14	146700	148400	147500	146800	146600	146200	145600	146900	152500	150200	148700	151300
15	146700	148500	147500	146800	146600	146200	145600	146800	152400	150100	148600	151300
16	146800	148500	147500	146800	146600	146200	145500	146800	152300	150000	148700	151300
17	146200	148500	147500	146800	146600	146100	145400	147800	152600	149900	148500	151200
18	148500	148500	147400	146800	146600	146100	145500	147800	152500	149800	148400	151200
19	149400	148400	147400	146700	146600	146100	145500	147700	152500	149800	148400	151100
20	149400	148400	147400	146700	146600	146100	145400	147700	152400	149700	148300	151100
21	149400	148300	147400	146700	146500	146000	145400	147600	152300	150000	148200	151000
22	149300	148300	147400	146600	146500	146000	145300	147600	152200	150000	148200	151000
23	149300	148300	147400	146600	146400	145900	145300	147500	152100	149900	148200	151000
24	149300	148200	147400	146600	146400	145900	145200	147500	151900	149900	148100	150900
25	149300	148200	147300	146500	146400	145900	145200	147600	151900	149800	148000	150800
26	149300	148300	147300	146500	146400	145800	145100	147600	151800	149700	147900	150700
27	149200	148200	147300	146500	146300	145800	145100	147500	151800	149700	147900	150700
28	149100	148200	147300	146500	146300	145800	145000	147500	151700	149700	147800	150700
29	149000	148200	147300	146500	---	145700	145000	147500	151600	149500	147700	150600
30	148900	148200	147200	146500	---	145700	145000	147500	151500	149400	147500	150600
31	148900	---	147200	146500	---	145700	---	147600	---	149300	147400	---
MAX	149400	148900	148100	147200	146900	146300	145700	147800	153000	151400	149200	151600
MIN	146000	148200	147200	146500	146300	145700	145000	145000	147900	149300	147400	148100
(†)	774.36	774.15	773.85	773.62	773.57	773.37	773.16	773.96	775.16	774.50	773.92	774.88
(Φ)	+2900	-700	-1100	-700	-200	-600	-700	+2600	+3900	-2200	-1900	+3200
CAL YR 1985	MAX 150900	MIN 145500	(Φ) -2300									
WTR YR 1986	MAX 153000	MIN 145000	(Φ) +4600									

(†) Elevation, in feet, at end of month.  
(Φ) Change in contents, in acre-feet.

BRAZOS RIVER BASIN

269

08091730 SQUAW CREEK RESERVOIR NEAR GLEN ROSE, TX

LOCATION.--Lat 32°18'00", long 97°47'12", Somervell County, Hydrologic Unit 12060202, on upstream side of intake structure near power house, 1.8 mi upstream from dam, 3.9 mi north of Glen Rose, and 6.1 mi upstream from mouth.

DRAINAGE AREA.--64.0 mi<sup>2</sup>.

PERIOD OF RECORD.--February 1977 to current year.

GAGE.--Water-stage recorder. Datum of gage is National Geodetic Vertical Datum of 1929.

REMARKS.--The reservoir is formed by a rolled earthfill dam 4,360 ft long. Deliberate impoundment began in February 1977, and the dam was completed in June 1977. The flood-control outlet works consist of an ungated 100-foot-long concrete ogee spillway located at right end of dam. The low-flow outlet works consist of a concrete outlet tower with three 4- by 6-foot slide gates and a 6- by 6-foot slide gate, which feed into a 6-foot inside diameter concrete conduit that extends through the dam. During the year, water was diverted by pipeline from Lake Granbury into this reservoir. Figures given herein represent total contents. Data regarding the dam and reservoir are given in the following table:

	Elevation (feet)	Capacity (acre-feet)
Top of dam.....	796.0	228,100
Crest of spillway.....	783.0	178,100
Crest of spillway (normal operating level).....	775.0	151,100
Invert of slide gate (No. 1).....	764.0	117,300
Invert of slide gate (No. 2).....	715.0	24,670
Invert of slide gate (No. 3).....	666.5	380
Lowest gated outlet (invert).....	653.0	0

COOPERATION.--The capacity table, provided by Texas Utilities Services, Inc., was prepared by Freese and Nichols, Inc., Consulting Engineers.

EXTREMES FOR PERIOD OF RECORD.--Maximum contents, 156,900 acre-ft June 12, 1987 (elevation, 776.80 ft); minimum since initial filling of reservoir on May 3, 1979, 142,700 acre-ft May 20, 1983 (elevation, 772.44 ft).

EXTREMES FOR CURRENT YEAR.--Maximum contents, 156,900 acre-ft June 12 at 2400 hours (elevation, 776.80 ft); minimum, 146,300 acre-ft Sept. 30 (elevation, 773.68 ft).

Capacity table (elevation, in feet, and total contents, in acre-feet)

773.0	144,500	775.0	151,000	777.0	157,600
774.0	147,700	776.0	154,200	778.0	160,900

RESERVOIR STORAGE (AC-FT), WATER YEAR OCTOBER 1986 TO SEPTEMBER 1987  
INSTANTANEOUS OBSERVATIONS AT 2400

DAY	OCT	NOV	DEC	JAN	FEB	MAR	APR	MAY	JUN	JUL	AUG	SEP
1	150500	149700	148800	149500	149900	153300	151400	150700	153700	151900	149800	147500
2	150400	149700	148800	149500	149900	153100	151300	150700	153400	151800	149700	147500
3	150400	149700	148800	149400	149900	153000	151300	150700	153200	151800	149700	147400
4	150400	149700	148800	149400	149900	152800	151200	151300	153000	151700	149600	147300
5	150500	149700	148700	149500	150000	152700	151300	151300	152800	151600	149500	147300
6	150700	149600	148800	149500	150000	152600	151300	151200	152700	151500	149400	147200
7	150700	149600	148800	149500	150000	152500	151200	151200	152500	151400	149400	147200
8	150700	149600	148800	149600	150000	152400	151300	151200	152400	151300	149200	147200
9	150700	149500	148800	149800	150000	152300	151300	151200	152500	151200	149200	147100
10	150700	149700	148700	149700	150000	152200	151200	151100	153300	151200	149100	147000
11	150700	149500	148900	149700	150000	152100	151200	151100	153600	151100	149000	147000
12	150500	149400	148900	149700	150000	152100	151300	151100	156900	151000	149000	147100
13	150400	149300	148900	149700	150000	152000	151100	151100	156300	151000	148900	147200
14	150400	149200	148900	149700	150100	151900	151000	151000	155500	150900	148800	147100
15	150300	149200	149000	149700	150200	151900	151000	153800	156400	150800	148700	147100
16	150300	149200	149000	149700	150200	152100	151000	153600	154200	150800	148600	147100
17	150200	149200	149100	149900	150100	152100	151000	153300	153800	150800	148500	147100
18	150100	149000	149300	149900	150100	152100	151000	153100	153500	150700	148400	147200
19	150100	149000	149300	150000	150300	152000	151000	153300	153200	150700	148300	147200
20	150000	149000	149300	149900	150800	152000	151000	153200	153000	150600	148200	147100
21	150000	149000	149400	149900	150900	152000	150900	152900	152800	150600	148200	147000
22	150100	149000	149600	149900	151000	151900	150900	152700	152600	150500	148100	146900
23	150100	149000	149600	149900	151000	151800	150900	152700	152600	150500	148100	146900
24	150000	148900	149600	149800	151200	151700	150900	152500	152400	150500	148000	146900
25	150000	149200	149600	149800	151300	151700	150900	152900	152300	150400	148000	146800
26	149900	149100	149600	149800	152100	151700	150900	152600	152100	150200	147700	146700
27	149900	149100	149600	149800	152400	151700	150900	152400	152000	150100	147900	146600
28	149800	149000	149600	149900	153400	151600	150800	153800	151800	150100	147800	146600
29	149800	149000	149600	149800	---	151500	150800	154900	152000	150000	147700	146500
30	149800	149000	149600	149800	---	151400	150700	154500	152000	149900	147700	146300
31	149800	---	149500	149800	---	151400	---	154000	---	149900	147600	---
MAX	150700	149700	149600	150000	153400	153300	151400	154900	156900	151900	149800	147500
MIN	149800	148900	148700	149400	149900	151400	150700	150700	151800	149900	147600	146300
(↑)	774.64	774.39	774.56	774.66	775.75	775.14	774.92	775.94	775.32	774.67	773.97	773.58
(Φ)	-800	-800	+500	+300	+3600	-2000	-700	+3300	-2000	-2100	-2300	-1300
CAL YR 1986	MAX 153000	MIN 145000	(Φ) +2300									
WTR YR 1987	MAX 156900	MIN 146300	(d) -4300									

(↑) Elevation, in feet, at end of month.  
(Φ) Change in contents, in acre-feet.

BRAZOS RIVER BASIN

08091730 SQUAW CREEK RESERVOIR NEAR GLEN ROSE, TX

LOCATION.--Lat 32°18'00", long 97°47'12", Somervell County, Hydrologic Unit 1206202, on upstream side of intake structure near power house, 1.8 mi upstream from dam, 3.9 mi north of Glen Rose, and 6.1 mi upstream from mouth.

DRAINAGE AREA.--64.0 mi<sup>2</sup>.

PERIOD OF RECORD.--February 1977 to current year.

GAGE.--Water-stage recorder. Datum of gage is National Geodetic Vertical Datum of 1929.

REMARKS.--The reservoir is formed by a rolled earthfill dam 4,360 ft long. Deliberate impoundment began in February 1977, and the dam was completed in June 1977. The flood-control outlet works consist of an ungated 100-foot-long concrete ogee spillway located at right end of dam. The low-flow outlet works consist of a concrete outlet tower with three 4- by 6-foot slide gates and a 6- by 6-foot slide gate, which feed into a 6-foot inside diameter concrete conduit that extends through the dam. During the year, water was diverted by pipeline from Lake Granbury into this reservoir. Figures given herein represent total contents. Data regarding the dam and reservoir are given in the following table:

	Elevation (feet)	Capacity (acre-feet)
Top of dam.....	796.0	228,100
Crest of spillway.....	783.0	178,100
Crest of spillway (normal operating level).....	775.0	151,100
Invert of slide gate (No. 1).....	764.0	117,300
Invert of slide gate (No. 2).....	715.0	24,670
Invert of slide gate (No. 3).....	666.5	380
Lowest gated outlet (invert).....	653.0	0

COOPERATION.--The capacity table, provided by Texas Utilities Services, Inc., was prepared by Freese and Nichols, Inc., Consulting Engineers.

EXTREMES FOR PERIOD OF RECORD.--Maximum contents, 156,900 acre-ft June 12, 1987 (elevation, 776.80 ft); minimum since initial filling of reservoir on May 3, 1979, 142,700 acre-ft May 20, 1983 (elevation, 772.44 ft).

EXTREMES FOR CURRENT YEAR.--Maximum contents, 148,500 acre-ft June 3 at 1500 hours (elevation, 774.25 ft); minimum, 144,000 acre-ft Nov. 13-14 (elevation, 772.84 ft).

Capacity table (elevation, in feet, and total contents, in acre-feet

772.00	141,300	774.00	147,700
773.00	144,500	775.00	151,000

RESERVOIR STORAGE (ACRE-FEET), WATER YEAR OCTOBER 1987 TO SEPTEMBER 1988  
OBSERVATION AT 24:00 VALUES

DAY	OCT	NOV	DEC	JAN	FEB	MAR	APR	MAY	JUN	JUL	AUG	SEP
1	146300	144600	144200	146200	147700	147200	146400	145700	147700	147300	146800	147800
2	146200	144500	144200	146200	147600	147100	146400	145700	148400	147300	147000	147800
3	144500	144500	144300	146300	147600	147100	146300	145500	148500	147300	147100	147900
4	146000	144500	144300	146300	147600	147100	146300	145500	148400	147200	147100	147900
5	145900	144500	144400	146300	147600	147000	146300	145500	148400	147100	147200	147900
6	145800	144400	144500	146500	147500	147000	146300	145400	148400	147000	147200	147900
7	145700	144300	144500	146500	147500	147000	146300	145400	148400	147000	147300	147900
8	145600	144300	144500	146600	147500	147000	146200	145400	148300	146900	147400	148000
9	145600	144200	144600	146600	147500	147000	146200	145400	148300	146800	147500	148000
10	145500	144100	144600	146600	147500	146800	146000	145400	148200	146900	147600	148000
11	145400	144100	144700	146700	147400	146800	145900	145400	148100	147000	147800	148000
12	145400	144000	144700	146700	147400	146800	145900	145400	148000	146900	147900	148000
13	145300	144000	144800	146700	147300	146700	145800	145300	147900	146800	148000	147900
14	145200	144000	144800	146800	147300	146600	145800	145300	147900	146800	148000	147900
15	145200	144200	144800	146900	147300	146600	145800	145200	147800	146800	147900	147800
16	145100	144300	144800	147000	147300	146600	145700	145200	147800	146800	147800	147800
17	145100	144300	144800	147000	147300	146600	145900	145300	147700	146700	147800	147800
18	145200	144400	145000	147100	147300	146500	145800	145400	147600	146700	147800	147900
19	145200	144300	145300	147200	147300	146500	145700	145500	147600	146700	147800	147900
20	145100	144300	145300	147200	147300	146400	145700	145600	147300	146600	147800	147800
21	145000	144200	145400	147300	147300	146400	145700	145800	147200	146600	147800	147800
22	144900	144200	145400	147300	147300	146400	145700	145700	147200	146500	147800	147700
23	144900	144200	145500	147300	147200	146400	145700	145700	147100	146400	147800	147600
24	144900	144400	145600	147400	147200	146400	145600	145700	147100	146400	147900	147500
25	144900	144300	145900	147400	147200	146400	145600	145700	147000	146500	147900	147500
26	144800	144300	145900	147500	147200	146400	145500	145800	147000	146500	147900	147400
27	144800	144300	146000	147600	147200	146400	145400	145900	147100	146600	147900	147300
28	144700	144200	146000	147700	147200	146400	145400	146000	147500	146600	147900	147200
29	144700	144200	146000	147700	147200	146400	145800	146000	147400	146600	147800	147700
30	144600	144100	146100	147700	---	146400	145800	146100	147400	146600	147800	147900
31	144600	---	146100	147700	---	146400	---	146200	---	146700	147800	---
MAX	146300	144600	146100	147700	147700	147200	146400	146200	148500	147300	148000	148000
MIN	144500	144000	144200	146200	147200	146400	145400	145200	147000	146400	146800	147200
(†)	773.04	772.89	773.51	774.01	773.83	773.60	773.41	773.54	773.90	773.69	774.03	774.07
(Φ)	-1700	-500	+2000	+1600	-500	-800	-600	+400	+1200	-700	+1100	+100
CAL YR 1987	MAX 156900	MIN 144000	(Φ)	-3400								
WTR YR 1988	MAX 148500	MIN 144000	(Φ)	+1600								

(†) Elevation, in feet, at end of month.  
(Φ) Change in contents, in acre-feet.

BRAZOS RIVER BASIN

263

08091730 SQUAW CREEK RESERVOIR NEAR GLEN ROSE, TX

LOCATION.--Lat 32°18'00", long 97°47'12", Somervell County, Hydrologic Unit 12060202, on upstream side of intake structure near power house on Squaw Creek, 1.8 mi upstream from dam, 3.9 mi north of Glen Rose, and 6.1 mi upstream from mouth.

DRAINAGE AREA.--64.0 mi<sup>2</sup>.

PERIOD OF RECORD.--February 1977 to current year.

GAGE.--Water-stage recorder. Datum of gage is National Geodetic Vertical Datum of 1929.

REMARKS.--The reservoir is formed by a rolled earthfill dam 4,360 ft long. Deliberate impoundment began in February 1977, and the dam was completed in June 1977. The flood-control outlet works consist of an ungated 100-foot-long concrete ogee spillway located at right end of dam. The low-flow outlet works consist of a concrete outlet tower with three 4- by 6-foot slide gates and a 6- by 6-foot slide gate, which feed into a 6-foot inside diameter concrete conduit that extends through the dam. During the year, water was diverted by pipeline from Lake Granbury into this reservoir. Figures given herein represent total contents. Data regarding the dam and reservoir are given in the following table:

	Elevation (feet)	Capacity (acre-feet)
Top of dam.....	796.0	228,100
Crest of spillway.....	783.0	178,100
Crest of spillway (normal operating level).....	775.0	151,100
Invert of slide gate (No. 1).....	764.0	117,300
Invert of slide gate (No. 2).....	715.0	24,670
Invert of slide gate (No. 3).....	666.5	360
Lowest gated outlet (invert).....	653.0	0

COOPERATION.--The capacity table, provided by Texas Utilities Services, Inc., was prepared by Freese and Nichols, Inc., Consulting Engineers.

EXTREMES FOR PERIOD OF RECORD.--Maximum contents, 160,300 acre-ft May 16, 1989 (elevation, 777.81 ft); minimum since initial filling of reservoir on May 3, 1979, 142,700 acre-ft May 20, 1983 (elevation, 772.44 ft).

EXTREMES FOR CURRENT YEAR.--Maximum contents, 160,300 acre-ft May 16 at 1900 hours (elevation, 777.81 ft); minimum, 144,400 acre-ft Dec. 12-13 (elevation, 772.96 ft).

Capacity table (elevation, in feet, and total contents, in acre-feet)

772.00	141,300	776.00	154,200
774.00	147,700	778.00	160,900

RESERVOIR STORAGE (ACRE-FEET), WATER YEAR OCTOBER 1988 TO SEPTEMBER 1989  
OBSERVATION AT 24:00 VALUES

DAY	OCT	NOV	DEC	JAN	FEB	MAR	APR	MAY	JUN	JUL	AUG	SEP
1	148100	146200	144700	145500	147700	149500	154100	151800	152100	151900	149800	148000
2	147800	146100	144600	145600	148000	149500	153800	151700	152100	151600	149800	148000
3	147800	146100	144600	145600	147900	149500	153400	151900	152400	151700	149800	147900
4	147700	146000	144600	145700	147900	149500	153100	152600	152400	151700	149800	147700
5	147600	145900	144600	145700	147900	149500	152900	152400	152300	151600	149700	147700
6	147500	145700	144500	145900	147900	149400	152700	152600	153200	151500	149600	147600
7	147400	145700	144500	145900	147900	149400	152500	152600	153200	151500	149700	147500
8	147400	145700	144500	145800	147900	149400	152400	152500	153000	151300	149700	147400
9	147300	145700	144400	145900	148000	149400	152300	152400	152900	151300	149600	147400
10	147200	145700	144500	146000	148100	149400	152100	152200	154100	151400	149500	147300
11	147200	145500	144500	146100	148100	149300	152000	152100	154300	151400	149400	147500
12	147100	145500	144400	146200	148200	149300	152000	152200	154300	151300	149300	147900
13	147000	145500	144500	146300	148300	149400	152000	152300	160200	151200	149300	148300
14	146900	145400	144500	146300	148400	149300	152600	152200	158700	151200	149200	148200
15	146800	145200	144600	146300	148500	149300	152700	153900	157200	151200	149100	148200
16	146800	145300	144500	146300	148800	149200	152600	160000	156000	151100	149200	148100
17	146700	145300	144500	146400	149700	149200	152700	158000	155100	151100	149200	148100
18	146700	145300	144500	146400	149700	149200	152700	156700	154500	150900	149200	148000
19	146600	145200	144600	146600	149700	149200	152700	155700	154000	150800	149100	147900
20	146500	145200	144700	146500	149700	149200	152600	155100	153600	150700	149000	147800
21	146400	145100	144800	146600	149700	149200	152500	154500	153300	150600	149000	147700
22	146400	145100	145000	146700	149700	149200	152400	154000	153000	150500	148900	147600
23	146300	145000	145000	146700	149700	149200	152300	153600	152800	150500	148800	147400
24	146300	145000	145100	146800	149600	149200	152200	153300	152600	150400	148700	147300
25	146200	144900	145100	147000	149600	149100	152100	153100	152500	150300	148600	147200
26	146200	144900	145200	147000	149600	149100	152100	152900	152400	150200	148400	147100
27	146200	144900	145300	147200	149600	149300	152000	152600	152300	150100	148400	147100
28	146200	144800	145300	147500	149600	156900	151900	152400	152100	150100	148400	147000
29	146200	144700	145400	147600	---	156400	151900	152300	152000	150100	148300	146900
30	146200	144700	145500	147600	---	155400	151800	152200	151900	150000	148200	146900
31	146200	---	145500	147700	---	154700	---	152100	---	149900	148100	---
MAX	148100	146200	145500	147700	149700	156900	154100	160000	160200	151900	149800	148300
MIN	146200	144700	144400	145500	147700	149100	151800	151700	151900	149900	148100	146900
(†)	773.54	773.07	773.32	774.00	774.58	776.14	775.26	775.36	775.28	774.67	774.12	773.74
(Φ)	-1700	-1500	+800	+2200	+1900	+5100	-2900	+300	-200	-2000	-1800	-1200
CAL YR 1988	MAX 148500	MIN 144400	(Φ) -600									
WTR YR 1989	MAX 160200	MIN 144400	(Φ) -1000									

(†) Elevation, in feet, at end of month.  
(Φ) Change in contents, in acre-feet.

BRAZOS RIVER BASIN

239

DB091730 SQUAW CREEK RESERVOIR NEAR GLEN ROSE, TX

LOCATION.--Lat 32°18'00", Long 97°47'12", Somervell County, Hydrologic Unit 12060202, on upstream side of intake structure near power house on Squaw Creek, 1.8 mi upstream from dam, 3.9 mi north of Glen Rose, and 6.1 mi upstream from mouth.

DRAINAGE AREA.--64.0 mi<sup>2</sup>.

PERIOD OF RECORD.--February 1977 to current year.

GAGE.--Water-stage recorder. Datum of gage is National Geodetic Vertical Datum of 1929.

REMARKS.--The reservoir is formed by a rolled earthfill dam 4,360 ft long. Deliberate impoundment began in February 1977, and the dam was completed in June 1977. The flood-control outlet works consist of an ungated 100-foot-long concrete ogee spillway located at right end of dam. The low-flow outlet works consist of a concrete outlet tower with three 4- by 6-foot slide gates and a 6- by 6-foot slide gate, which feed into a 6-foot inside diameter concrete conduit that extends through the dam. During the year, water was diverted by pipeline from Lake Granbury into this reservoir. Figures given herein represent total contents. Data regarding the dam and reservoir are given in the following table:

	Elevation (feet)	Capacity (acre-feet)
Top of dam.....	796.0	228,100
Crest of spillway.....	783.0	178,100
Crest of spillway (normal operating level).....	775.0	151,100
Invert of slide gate (No. 1).....	764.0	117,300
Invert of slide gate (No. 2).....	715.0	24,670
Invert of slide gate (No. 3).....	666.5	380
Lowest gated outlet (invert).....	653.0	0

COOPERATION.--The capacity table, provided by Texas Utilities Services, Inc., was prepared by Freese and Nichols, Inc., Consulting Engineers.

EXTREMES FOR PERIOD OF RECORD.--Maximum contents, 160,600 acre-ft May 3, 1990 (elevation, 777.91 ft); minimum since initial filling of reservoir on May 3, 1979, 142,700 acre-ft May 20, 1983 (elevation, 772.44 ft).

EXTREMES FOR CURRENT YEAR.--Maximum contents, 160,600 acre-ft May 3 at 0630 hours (elevation, 777.91 ft); minimum, 143,100 acre-ft Nov. 26 (elevation, 772.57 ft).

Capacity table (elevation, in feet, and total contents, in acre-feet)

772.00	141,300	776.00	154,200
774.00	147,700	778.00	160,900

RESERVOIR STORAGE (ACRE-FEET), WATER YEAR OCTOBER 1989 TO SEPTEMBER 1990  
 OBSERVATION AT 24:00 VALUES

DAY	OCT	NOV	DEC	JAN	FEB	MAR	APR	MAY	JUN	JUL	AUG	SEP
1	146800	144600	143500	146100	150300	150300	152400	154200	152500	150700	147900	148100
2	146800	144600	143700	146300	150300	150300	152400	159600	152400	150600	147900	148100
3	146700	144500	143700	146400	150300	150200	152500	159100	152600	150600	147900	148100
4	146600	144400	143700	146500	150200	150200	152500	157300	152600	150500	148900	148000
5	146500	144400	143900	146600	150200	150200	152500	156100	152500	150400	149300	148100
6	145200	144300	144000	146700	150200	150200	152600	155200	152300	150300	149300	148000
7	146300	144300	144100	146900	150100	150300	152600	154500	152100	150100	149200	148000
8	146300	144200	144200	147100	150100	150300	152600	154800	152000	150000	149100	148500
9	146200	144200	144200	147200	150300	150300	152600	153600	151900	149900	149000	148400
10	146200	144100	144400	147300	150300	150300	152500	153300	151800	149800	148900	148400
11	146000	144000	144400	147400	150200	152100	152500	153200	151800	149700	148900	148400
12	146000	144000	144400	147500	150200	153900	152500	153000	151700	149600	148800	148400
13	145900	143900	144500	147600	150200	153900	152400	152800	151600	149400	148800	148400
14	145800	143900	144500	147700	150100	153700	152400	152700	151500	149300	148700	148400
15	145800	143800	144700	147900	150100	153500	152500	152600	151400	149100	148600	148500
16	145600	143600	144700	148100	150000	153300	152500	152500	151300	149100	148500	148500
17	145500	143400	144700	148400	150000	153100	152400	152400	151300	148900	148500	148500
18	145400	143400	144800	149000	150000	152900	152300	152300	151200	148900	148400	148500
19	145300	143400	144900	149300	149900	152800	152300	152200	151100	148800	148300	148500
20	145200	143400	145000	149400	149900	152700	153800	152200	151100	148700	148300	148600
21	145100	143400	145300	149600	150300	152600	153800	152200	150900	148600	148200	148600
22	145000	143400	145300	149700	150200	152600	153600	152100	150900	148500	148200	148600
23	145000	143400	145300	149800	150200	152500	153300	152000	150800	148600	148200	148600
24	144900	143300	145300	149900	150200	152300	153000	151900	151200	148600	148200	148600
25	144900	143200	145300	149900	150100	152300	152900	151800	151200	148500	148100	148500
26	144800	143100	145300	150000	150100	152200	157100	151800	151200	148400	148100	148500
27	144700	143200	145400	149900	150100	152200	156100	151900	151100	148300	148100	148600
28	144700	143300	145400	149900	150200	152300	155300	151900	151000	148200	148200	148600
29	144600	143300	145500	149900	---	152300	---	152100	150900	148200	148200	148600
30	144900	143300	145600	149800	---	152300	---	152300	150800	148100	148200	148700
31	144800	---	145700	149900	---	152300	---	152500	---	147900	148200	---
MAX	146800	144600	145700	150000	150300	153900	157100	159600	152600	150700	149300	148800
MIN	144600	143100	143500	146100	149900	150200	152300	151800	150800	147900	147900	148000
(↑)	773.10	772.63	773.38	774.67	774.78	775.42	775.93	775.47	774.95	774.07	774.14	774.30
(Φ)	-2100	-1500	+2400	+4200	+300	+2100	+3000	-2800	-1700	-2900	+300	+500
CAL YR 1989	MAX	160200	MIN	143100	(Φ)	+200						
WTR YR 1990	MAX	159600	MIN	143100	(Φ)	+1800						

(↑) Elevation, in feet, at end of month.  
 (Φ) Change in contents, in acre-feet.

212

BRAZOS RIVER BASIN

08091730 SQUAW CREEK RESERVOIR NEAR GLEN ROSE, TX

LOCATION.--Lat 32°18'00", long 97°47'12", Somervell County, Hydrologic Unit 12060202, on upstream side of intake structure near power house on Squaw Creek, 1.8 mi upstream from dam, 3.9 mi north of Glen Rose, and 6.1 mi upstream from mouth.

DRAINAGE AREA.--64.0 mi<sup>2</sup>.

PERIOD OF RECORD.--February 1977 to current year.

Water-quality records.--Chemical analyses: October 1982 to September 1984.

GAGE.--Water-stage recorder. Datum of gage is National Geodetic Vertical Datum of 1929.

REMARKS.--The reservoir is formed by a rolled earthfill dam 4,360 ft long. Deliberate impoundment began in February 1977, and the dam was completed in June 1977. The flood-control outlet works consist of an ungated 100-foot-long concrete ogee spillway located at right end of dam. The low-flow outlet works consist of a concrete outlet tower with three 4- by 6-foot slide gates and a 6- by 6-foot slide gate, which feed into a 6-foot inside diameter concrete conduit that extends through the dam. During the year, water was diverted by pipeline from Lake Granbury into this reservoir. Figures given herein represent total contents. Data regarding the dam and reservoir are given in the following table:

	Elevation (feet)	Capacity (acre-feet)
Top of dam.....	796.0	228,100
Crest of spillway.....	783.0	178,100
Crest of spillway (normal operating level).....	775.0	151,100
Invert of slide gate (No. 1).....	764.0	117,300
Invert of slide gate (No. 2).....	715.0	24,670
Invert of slide gate (No. 3).....	666.5	380
Lowest gated outlet (invert).....	653.0	0

COOPERATION.--The capacity table, provided by Texas Utilities Services, Inc., was prepared by Freese and Nichols, Inc., Consulting Engineers.

EXTREMES FOR PERIOD OF RECORD.--Maximum contents, 160,600 acre-ft May 3, 1990 (elevation, 777.91 ft); minimum since initial filling of reservoir on May 3, 1979, 142,700 acre-ft May 20, 1983 (elevation, 772.44 ft).

EXTREMES FOR CURRENT YEAR.--Maximum contents, 152,500 acre-ft June 3 at 1700 hours (elevation, 775.47 ft); minimum, 145,700 acre-ft Mar. 13 (elevation, 773.37 ft).

Capacity table (elevation, in feet, and total contents, in acre-feet)

773.00	144,500	775.00	151,000
774.00	147,700	776.00	154,200

RESERVOIR STORAGE (ACRE-FEET), WATER YEAR OCTOBER 1990 TO SEPTEMBER 1991  
 DAILY OBSERVATION AT 24:00 VALUES

DAY	OCT	NOV	DEC	JAN	FEB	MAR	APR	MAY	JUN	JUL	AUG	SEP
1	148600	148600	149800	147600	147400	146400	146700	148900	150900	150100	147600	149500
2	148600	148700	149900	147600	147400	146500	146700	149100	152300	150100	147600	149500
3	148700	148800	149700	147600	147400	146300	146800	149000	152400	150200	147600	149500
4	148800	148800	149600	147600	147400	146300	146900	149500	152400	150000	147500	149500
5	148700	148800	149600	147500	147400	146200	147000	149400	151200	150000	147600	149500
6	148700	148800	149500	147600	147400	146200	147100	149400	152200	149900	147600	149500
7	148700	148900	149300	147500	147400	146000	147100	149300	152200	149700	147600	149700
8	148800	149500	149300	147500	147400	146000	147200	150200	152100	149600	147600	149600
9	148800	149400	149300	147600	147300	145900	147200	150300	152000	149500	147700	149600
10	148700	149600	149200	147700	147300	145800	147200	150300	151900	149300	147700	149600
11	148700	149500	149200	147600	147200	145800	147500	150300	151800	149100	148200	149600
12	148700	149600	149100	147600	147200	145700	148100	150300	151800	149000	148500	149600
13	148700	149600	149000	147600	147200	145700	148700	150300	151700	148800	149000	149600
14	148700	149700	148900	147600	147200	145700	148700	151100	151600	148700	149600	149500
15	148700	149700	148900	147500	147000	145700	148700	151100	151600	148600	149600	149500
16	148700	149800	148800	147500	146900	145800	148800	151100	151500	148600	149600	149800
17	148700	149800	148800	147500	147000	145800	149100	151100	151500	148400	149600	149900
18	148500	149900	148800	147900	147000	145900	149100	151100	151400	148300	149700	150500
19	148500	150000	148700	148000	146800	145900	149100	151100	151400	148200	149700	151000
20	148500	150000	148700	147900	146800	146000	149000	151100	151300	148000	149600	150900
21	148400	150100	148500	147800	146800	146100	149000	151100	151200	147800	149700	150800
22	148400	150200	148300	147700	146800	146100	148900	151100	151200	147700	149600	150700
23	148400	150200	148100	147700	146700	146100	148900	151100	151100	147600	149600	150600
24	148500	150300	148000	147700	146700	146100	149100	151200	150900	147500	149600	150500
25	148500	150200	148000	147700	146600	146200	149100	151300	150800	147400	149600	150400
26	148500	150200	148000	147600	146500	146400	149100	151300	150700	147500	149600	150300
27	148500	150200	147900	147600	146400	146500	149100	151200	150600	147400	149500	150200
28	148600	150000	147900	147600	146400	146500	149100	151200	150500	147500	149500	150100
29	148600	150000	148000	147500	---	146600	149000	151100	150400	147600	149500	150000
30	148600	149900	147800	147500	---	146500	148900	151100	150200	147600	149500	149900
31	148600	---	147700	147500	---	146600	---	151000	---	147600	149500	---
MAX	148800	150300	149900	148000	147400	146600	149100	151300	152400	150200	149700	151000
MIN	148400	148600	147700	147500	146400	145700	146700	148900	150200	147400	147500	149500
(↑)	774.29	774.67	773.99	773.93	773.61	773.66	774.38	775.01	774.78	773.97	774.54	774.69
(Φ)	-100	+1300	-2200	-200	-1100	+200	+2300	+2100	-800	-2600	+1900	+400
CAL YR 1990	MAX	159600	MIN	146100	(Φ)	+2000						
WTR YR 1991	MAX	152400	MIN	145700	(Φ)	+1200						

(↑) Elevation, in feet, at end of month.  
 (Φ) Change in contents, in acre-feet.



BRAZOS RIVER BASIN

237

08091730 SQUAW CREEK RESERVOIR NEAR GLEN ROSE, TX

LOCATION.--Lat 32°18'00", long 97°47'12", Somervell County, Hydrologic Unit 12060202, on upstream side of intake structure near power house on Squaw Creek, 1.8 mi upstream from dam, 3.9 mi north of Glen Rose, and 6.1 mi upstream from mouth.

DRAINAGE AREA.--64.0 mi<sup>2</sup>.

PERIOD OF RECORD.--February 1977 to current year.  
Water-quality records.--Chemical analyses: October 1982 to September 1984.

GAGE.--Water-stage recorder. Datum of gage is National Geodetic Vertical Datum of 1929.

REMARKS.--The reservoir is formed by a rolled earthfill dam 4,360 ft long. Deliberate impoundment began in February 1977, and the dam was completed in June 1977. The flood-control outlet works consist of an ungated 100-foot-long concrete ogee spillway located at right end of dam. The low-flow outlet works consist of a concrete outlet tower with three 4- by 6-foot slide gates and a 6- by 6-foot slide gate, which feed into a 6-foot inside diameter concrete conduit that extends through the dam. Water can be diverted by pipeline from Lake Granbury into this reservoir. Figures given herein represent total contents. Data regarding the dam and reservoir are given in the following table:

	Elevation (feet)	Capacity (acre-feet)
Top of dam.....	796.0	228,100
Crest of spillway.....	783.0	178,100
Crest of spillway (normal operating level).....	775.0	151,100
Invert of slide gate (No. 1).....	764.0	117,300
Invert of slide gate (No. 2).....	715.0	24,670
Invert of slide gate (No. 3).....	666.5	380
Lowest gated outlet (invert).....	653.0	0

OPERATION.--The capacity table, provided by Texas Utilities Services, Inc., was prepared by Freese and Nichols, Inc., Consulting Engineers.

EXTREMES FOR PERIOD OF RECORD.--Maximum contents, 164,700 acre-ft Dec. 19, 1991 (elevation, 779.14 ft); minimum since initial filling of reservoir on May 3, 1979, 141,200 acre-ft Sep. 16, 1992 (elevation, 771.98 ft).

EXTREMES FOR CURRENT YEAR.--Maximum contents, 164,700 acre-ft Dec. 19 at 1100 hours (elevation, 779.14 ft); minimum, 141,200 acre-ft Sep. 16 (elevation, 771.98 ft).

Capacity table (elevation, in feet, and total contents, in acre-feet)

771.0	138,200	775.0	151,000	779.0	164,300
773.0	144,500	777.0	157,600	780.0	167,700

RESERVOIR STORAGE (ACRE-FEET), WATER YEAR OCTOBER 1991 TO SEPTEMBER 1992  
DAILY OBSERVATION AT 24:00 VALUES

DAY	OCT	NOV	DEC	JAN	FEB	MAR	APR	MAY	JUN	JUL	AUG	SEP
1	149900	154900	151600	152400	152700	153100	147100	144800	145800	143700	141900	141900
2	149800	154200	151500	152200	152700	152900	146900	144700	145900	143600	142000	141900
3	149700	153700	151400	152700	153800	152800	146700	144700	145700	143500	142200	141900
4	149500	153400	151400	152600	155600	153000	146500	144600	145500	143400	142200	141900
5	149400	153100	151400	152500	154800	152800	146200	144600	145300	143200	142200	141800
6	149300	152900	151400	152400	154200	152500	146200	144500	145100	143100	142200	141800
7	149200	152700	151300	152300	153800	152200	146000	144400	144900	142900	142100	141800
8	149100	152500	151300	152200	153500	151900	145800	144300	144400	142800	142100	141800
9	149000	152300	151300	152100	153300	152100	145800	144200	144500	142600	142100	141800
10	148900	152200	151700	152000	153100	151800	145800	144000	144400	142500	142100	141900
11	148900	152200	151800	152000	152900	151500	145800	143900	144500	142300	142100	141900
12	148800	152100	151800	152000	152800	151300	145700	143900	144400	142100	142100	141900
13	148800	152000	151700	151800	152700	151200	145700	143900	144300	142000	142100	141900
14	148600	152000	151600	151800	152600	150900	145600	143900	144300	141800	142000	141800
15	148500	152000	151600	151700	152400	150800	145600	143800	144200	141900	141900	141800
16	148400	152100	151700	151600	152300	150500	145600	144000	144100	141900	141900	141900
17	148400	152100	152400	152100	152100	150400	145700	144000	144000	141800	141800	142000
18	148300	152000	152200	152200	152000	150300	145700	144000	143900	141800	141800	142100
19	148200	152000	163200	152100	151900	150000	145800	145200	143900	141800	142000	142100
20	148200	152000	160300	152100	151800	149800	145700	145400	143800	141800	142000	142100
21	148100	152000	158100	152100	151800	149600	145500	146200	143900	141800	142000	142100
22	148100	151900	156600	152100	151800	149300	145500	146500	143800	141700	142000	142200
23	148000	151700	155400	152000	151800	149100	145400	146300	143800	141600	141900	142100
24	148000	151600	154800	152000	151900	148800	145400	146100	143800	141600	141900	142100
25	147900	151600	154200	152200	155100	148600	145200	146500	143600	141600	141900	142100
26	149300	151600	153700	153300	154500	148400	145200	146500	144000	141600	141800	142200
27	151800	151600	153400	153200	154000	148200	145100	146300	144000	141700	141800	142200
28	153100	151600	153100	153000	153700	148000	145000	146400	143900	141800	141800	142200
29	155500	151600	152900	152900	153400	147800	144900	146300	143800	142000	141700	142200
30	154900	151500	152700	152700	---	147600	144900	146100	143800	141900	141600	142300
31	155600	---	152500	152600	---	147400	---	145900	---	141900	141600	---
MAX	155600	154900	163200	153300	155600	153100	147100	146500	145900	143700	142200	142300
MIN	147900	151500	151400	151600	151800	147400	144900	143800	143600	141600	141600	141800
(+)	776.40	775.18	775.47	775.51	775.73	773.90	773.12	773.45	772.77	772.19	772.10	772.30
(Φ)	+5700	-4100	+1000	+100	+800	-6000	-2500	+1000	-2100	-1900	-300	+700
CAI YR 1991	MAX	163200	MIN	145700	(Φ)	+4800						
WIR YR 1992	MAX	163200	MIN	141600	(Φ)	-7600						

(+) Elevation, in feet, at end of month.  
(Φ) Change in contents, in acre-feet.

BRAZOS RIVER BASIN

229

08091730 SQUAW CREEK RESERVOIR NEAR GLEN ROSE, TX

LOCATION.--Lat 32°18'00", long 97°47'12", Somervell County, Hydrologic Unit 12060202, on upstream side of intake structure near power house on Squaw Creek, 1.8 mi upstream from dam, 3.9 mi north of Glen Rose, and 6.1 mi upstream from mouth.

DRAINAGE AREA.--64.0 mi<sup>2</sup>.

PERIOD OF RECORD.--February 1977 to current year.  
 Water-quality records.--Chemical analyses: October 1982 to September 1984.

GAGE.--Water-stage recorder. Datum of gage is National Geodetic Vertical Datum of 1929.

REMARKS.--The reservoir is formed by a rolled earthfill dam 4,360 ft long. Deliberate impoundment began in February 1977, and the dam was completed in June 1977. The flood-control outlet works consist of an ungated 100-foot-long concrete ogee spillway located at right end of dam. The low-flow outlet works consist of a concrete outlet tower with three 4- X 6-foot slide gates and a 6- X 6-foot slide gate, which feed into a 6-foot inside diameter concrete conduit that extends through the dam. Water can be diverted by pipeline from Lake Granbury into this reservoir. Figures given herein represent total contents. Data regarding the dam and reservoir are given in the following table:

	Elevation (feet)	Capacity (acre-feet)
lop of dam.....	796.0	228,100
Crest of spillway.....	783.0	178,100
Crest of spillway (normal operating level).....	775.0	151,100
Invert of slide gate (No. 1).....	764.0	117,300
Invert of slide gate (No. 2).....	715.0	24,670
Invert of slide gate (No. 3).....	666.5	380
lowest gated outlet (invert).....	653.0	0

COOPERATION.--The capacity table, provided by Texas Utilities Services, Inc., was prepared by Freese and Nichols, Inc., Consulting Engineers.

EXTREMES FOR PERIOD OF RECORD.--Maximum contents, 164,700 acre-ft Dec. 19, 1991 (elevation, 779.14 ft); minimum since initial filling of reservoir on May 3, 1979, 141,200 acre-ft Sep. 16, 1992 (elevation, 771.98 ft).

EXTREMES FOR CURRENT YEAR.--Maximum contents, 151,400 acre-ft Mar. 30 at 0500 hours (elevation, 775.13 ft); minimum, 142,300 acre-ft Oct. 1 (elevation, 772.32 ft).

Capacity table (elevation, in feet, and total contents, in acre-feet

772.0	141,300	774.0	147,700	776.0	154,200
773.0	144,500	775.0	151,000		

RESERVOIR STORAGE (ACRE-FEET), WATER YEAR OCTOBER 1992 TO SEPTEMBER 1993  
 DAILY OBSERVATION AT 24:00 VALUES

DAY	OCT	NOV	DEC	JAN	FEB	MAR	APR	MAY	JUN	JUL	AUG	SEP
1	142400	144600	147400	148300	148200	150200	151100	150300	148600	147000	144500	144900
2	142400	144700	147300	148300	148300	150200	151000	150600	148500	146800	144500	144900
3	142500	144700	147200	148300	148700	150200	151000	150500	148400	146600	144500	144900
4	142500	144700	147200	148300	148800	150100	151000	150500	148300	146400	144600	144900
5	142600	144600	147200	148300	148800	150100	151000	150500	148200	146300	144600	145000
6	142600	144700	147100	148300	148700	150100	150900	150500	148000	146100	144600	145000
7	142600	144900	147000	148300	148700	150100	151000	150400	147900	146000	144600	145100
8	142500	145000	147000	148300	148700	150000	150900	150400	147700	145800	144700	145100
9	142500	145300	147000	148400	148800	150000	150900	150400	147700	145700	144700	145200
10	142600	145400	147100	148300	148900	149900	150800	150300	147800	145600	144700	145200
11	142600	145600	147000	148200	148800	150000	150800	150200	148000	145400	144700	145200
12	142700	145800	147000	148200	148800	150000	150800	150000	147900	145300	144700	145200
13	142700	146000	147400	148200	148800	149900	150700	150000	147900	145200	144700	145300
14	142800	146500	148100	148200	148800	149800	151100	149900	147800	145100	144700	145600
15	142900	146500	148400	148100	148900	149800	151000	149800	147700	145000	144700	145600
16	142900	146500	148400	148100	148900	149800	151000	149800	147700	144900	144700	145600
17	142900	146500	148400	148100	148800	149700	150900	149700	147600	144900	144700	145700
18	143000	146500	148400	148100	148700	149700	150900	149600	147500	144800	144700	145700
19	143100	146500	148400	148300	148700	150000	150900	149500	147400	144800	144700	145800
20	143100	146500	148400	148400	148700	150200	150700	149400	147300	144700	144700	145900
21	143200	146500	148400	148400	148600	150200	150600	149300	147300	144700	144700	146000
22	143300	146500	148400	148400	148600	150700	150500	149100	147300	144600	144700	146100
23	143400	146500	148400	148400	148600	150800	150400	149200	147200	144600	144600	146200
24	143500	146500	148300	148300	148700	150800	150400	149100	147200	144500	144600	146300
25	143700	146800	148300	148300	150000	150900	150300	149000	147600	144500	144700	146600
26	143700	147000	148200	148300	150000	150800	150200	148900	147600	144400	144700	146800
27	143800	147200	148200	148200	150000	150800	150100	148800	147500	144400	144800	146800
28	143800	147300	148200	148300	150100	151200	150100	148900	147400	144400	144800	146900
29	144000	147400	148300	148300	---	151300	150400	148900	147200	144400	144800	147000
30	144100	147400	148300	148300	---	151200	150400	148800	147200	144500	144900	147000
31	144400	---	148300	148300	---	151100	---	148700	---	144500	144800	---
MAX	144400	147400	148400	148400	150100	151300	151100	150600	148600	147000	144900	147000
MIN	142400	144600	147000	148100	148200	149700	150100	148700	147200	144400	144500	144900
(↑)	772.97	773.92	774.19	774.18	774.73	775.05	774.82	774.31	773.83	772.99	773.11	773.79
(Φ)	+2100	+3000	+900	0	+1800	+1000	-700	-1700	-1500	-2700	+300	+2200
CAI YR 1992	MAX	155600	MIN	141600	(Φ)	-4200						
WTR YR 1993	MAX	151300	MIN	142400	(Φ)	+4700						

(↑) Elevation, in feet, at end of month.  
 (Φ) Change in contents, in acre-feet.

08091730 SQUAW CREEK RESERVOIR NEAR GLEN ROSE, TX

LOCATION.--Lat 32°18'00", long 97°47'12", Somervell County, Hydrologic Unit 12060202, on upstream side of intake structure near power house on Squaw Creek, 1.8 mi upstream from dam, 3.9 mi north of Glen Rose, and 6.1 mi upstream from mouth.

DRAINAGE AREA.--64.0 mi<sup>2</sup>.

PERIOD OF RECORD.--February 1977 to current year.  
Water-quality records.--Chemical analyses: October 1982 to September 1984.

GAGE.--Water-stage recorder. Datum of gage is National Geodetic Vertical Datum of 1929.

REMARKS.--The reservoir is formed by a rolled earthfill dam 4,360 ft long. Deliberate impoundment began in February 1977, and the dam was completed in June 1977. The flood-control outlet works consist of an ungated 100-foot-long concrete ogee spillway located at right end of dam. The low-flow outlet works consist of a concrete outlet tower with three 4- X 6-foot slide gates and a 6- X 6-foot slide gate, which feed into a 6-foot inside diameter concrete conduit that extends through the dam. Water can be diverted by pipeline from Lake Granbury into this reservoir. Figures given herein represent total contents. Data regarding the dam and reservoir are given in the following table:

	Elevation (feet)	Capacity (acre-feet)
Top of dam.....	796.0	228,100
Crest of spillway.....	783.0	178,100
Crest of spillway (normal operating level).....	775.0	151,100
Invert of slide gate (No. 1).....	764.0	117,300
Invert of slide gate (No. 2).....	715.0	24,670
Invert of slide gate (No. 3).....	666.5	380
Lowest gated outlet (invert).....	653.0	0

COOPERATION.--The capacity table, provided by Texas Utilities Services, Inc., was prepared by Freese and Nichols, Inc., Consulting Engineers.

EXTREMES FOR PERIOD OF RECORD.--Maximum contents, 164,700 acre-ft Dec. 19, 1991 (elevation, 779.14 ft); minimum since normal operating level was reached in 1979, 141,200 acre-ft Sep. 16, 1992 (elevation, 771.98 ft).

EXTREMES FOR CURRENT YEAR.--Maximum contents, 150,000 acre-ft Dec. 3 at 0800 hours (elevation, 774.71 ft); minimum, 144,500 acre-ft Feb. 28 (elevation, 773.02 ft).

Capacity table (elevation, in feet, and total contents, in acre-feet)

771.0	138,200	774.0	147,700	777.0	157,600
772.0	141,300	775.0	151,000	778.0	160,900
773.0	144,500	776.0	154,200	780.0	167,700

RESERVOIR STORAGE (ACRE-FEET), WATER YEAR OCTOBER 1993 TO SEPTEMBER 1994  
DAILY OBSERVATION AT 2400 HOURS

DAY	OCT	NOV	DEC	JAN	FEB	MAR	APR	MAY	JUN	JUL	AUG	SEP
1	147000	149300	149700	148300	146200	144700	147400	145400	147400	146400	146400	147200
2	147100	149300	149900	148200	146100	144700	147400	145300	147400	146400	146500	147200
3	147300	149300	150000	148100	146000	144800	147400	145200	147400	146300	146500	147200
4	147400	149300	149800	148000	146000	145000	147400	145200	147400	146300	146500	147200
5	147500	149200	149800	147900	145900	145100	147500	145200	147400	146300	146400	147200
6	147700	149100	149700	147800	145800	145200	147400	145200	147300	146600	146400	147300
7	147800	149000	149700	147600	145900	145400	147400	145300	147200	146600	146300	147400
8	147900	149000	149700	147500	145800	145500	147300	145400	147100	146600	146300	147600
9	147800	149100	149700	147500	145600	145400	147200	146300	147000	146600	146300	148100
10	147900	149100	149600	147500	145500	145500	147200	147500	146900	146600	146300	148100
11	148000	149200	149600	147400	145500	145600	147100	147700	146800	146600	146300	147900
12	148100	149200	149500	147400	145400	145700	147100	147700	146600	146700	146300	147800
13	148500	149300	149500	147300	145300	145800	146900	147700	146500	146700	146300	147700
14	148600	149400	149500	147200	145200	146000	146800	147900	146400	146900	146300	147600
15	148700	149400	149400	147100	145200	146100	146700	147900	147000	147000	146200	147600
16	148800	149600	149300	147100	145200	146200	146600	147900	147300	147000	146200	148200
17	149200	149600	149300	147000	145100	146300	146400	147900	147300	147000	146300	148000
18	149600	149700	149200	146800	145100	146400	146300	147800	147200	147000	146300	147900
19	149900	149600	149200	146700	145000	146500	146300	147700	147100	147000	146300	147800
20	149900	149600	148900	146700	145000	146600	146200	147500	147100	146900	146300	147600
21	149800	149600	149100	146700	145000	146600	146200	147400	147200	146900	146300	147400
22	149800	149600	149100	146800	145200	146700	146100	147300	147200	146900	146300	147200
23	149800	149700	149000	146900	145000	147100	146000	147400	147200	146900	146300	147000
24	149800	149700	148900	146900	144900	147300	145800	147300	147200	146900	146300	146700
25	149800	149600	148800	146900	144800	147300	145700	147400	147100	146800	146300	146600
26	149800	149600	148700	146800	144700	147400	145700	147400	147000	146800	146300	146400
27	149700	149600	148700	146700	144600	147400	145600	147400	146800	146600	146400	146300
28	149700	149600	148600	146500	144600	147300	145600	147400	146500	146600	146400	146200
29	149600	149700	148500	146500	---	147300	145600	147400	146400	146500	146400	146000
30	149400	149700	148400	146500	---	147300	145400	147400	146400	146500	146400	145900
31	149400	---	148300	146300	---	147300	---	147400	---	146400	147000	---
MAX	149900	149700	150000	148300	146200	147400	147500	147900	147400	147000	147000	148200
MIN	147000	149000	148300	146300	144600	144700	145400	145200	146400	146300	146200	145900
(+)	774.53	774.61	774.19	773.58	773.05	773.89	773.30	773.91	773.60	773.61	773.78	773.43
(@)	+2400	+300	-1400	-2000	-1700	+2700	-1900	+2000	-1000	0	+600	-1100
CAL YR 1993	MAX 151300	MIN 144400	(@) 0									
WTR YR 1994	MAX 150000	MIN 144600	(@) -1100									

(+) Elevation, in feet, at end of month.  
(@) Change in contents, in acre-feet.

## **Appendix E**

### NOAA Weather Station Precipitation Data

- Glen Rose, Texas
- Rainbow, Texas
- Cresson, Texas
- Lippan, Texas
- Morgan Hill, Texas
- Chalk Mountain, Texas

**Randall Lantz**

---

**From:** NCDC CDO [noreply@noaa.gov]  
**Sent:** Tuesday, November 20, 2012 8:26 AM  
**To:** Randall Lantz  
**Subject:** Climate Data Online request 107188 complete

You are receiving this email because a request was made using this email address at the NCDC Climate Data Online website. This email is automatically created and distributed; please do not reply to this email.  
To ensure you receive emails from NCDC, please add [noreply@noaa.gov](mailto:noreply@noaa.gov) to your address book.

Having issues reading this email?  
[Click here to view in your browser.](#)



**Your data request is complete and ready to download**  
<http://www1.ncdc.noaa.gov/pub/orders/107188.csv>

**Order Summary**

**Order Number:** 107188

**Order Status:** Complete

**Requested Format:** Custom GHCN-Daily CSV

**Email Address:** [rlantz@enercon.com](mailto:rlantz@enercon.com)

**Date Submitted:** 2012-11-20 9:21 EST

**Date Completed:** 2012-11-20 9:25 EST

**Period of Request**

**Start Date:** 9/1/1977

**End Date:** 9/30/2000

**Documentation**

**Link:** [View Documentation for ordered data](#)

**Requested Data**

**Custom Options:** Station name, Geographic location

**Stations:** **GHCND:USC00413591 - GLEN ROSE 2 W, TX US**

**Data Types:** **SNWD** - Snow depth (mm)  
**SNOW** - Snowfall (mm)  
**PRCP** - Precipitation (tenths of mm)

**CERTIFICATION**

Certain data sets can be certified for court cases or insurance claims. Certification fees vary based on the amount of data requested. [Learn more about certification.](#)

**HELPFUL LINKS**

[Track your request online](#)

[View the documentation for the data you ordered](#)

[Climate Data Online website](#)

[Report a problem](#)

**DID YOU KNOW?**

The easiest way to download the files from this email is via right-click (Windows/Linux) or Command-Click (Mac)

Orders only reside on the server for up to 40 days

Data downloads are offered in multiple formats including Adobe PDF, fixed-width ASCII Text (.dat), and comma-separated value (.csv) files.

[NCDC](#) | [Climate Data Online](#) | [Check request status](#) | [CDO Help](#) | [FAQs](#) | [Data samples & documentation](#) | [Contact Us](#)

**Mailing Address:** National Climatic Data Center, Federal Building, 151 Patton Avenue, Asheville NC 28801-5001  
**Phone:** 828-271-4800 **Fax:** 828-271-4876

STATION	STATION_NAME	ELEVATION	LATITUDE	LONGITUDE	DATE	PRCP	SNOW	SNWD	
GHCND:USC00413591	GLEN ROSE 2 W TX US	200.9	32.23333	-97.8	19770901		0	0	0
GHCND:USC00413591	GLEN ROSE 2 W TX US	200.9	32.23333	-97.8	19770902		0	0	0
GHCND:USC00413591	GLEN ROSE 2 W TX US	200.9	32.23333	-97.8	19770903		0	0	0
GHCND:USC00413591	GLEN ROSE 2 W TX US	200.9	32.23333	-97.8	19770904		0	0	0
GHCND:USC00413591	GLEN ROSE 2 W TX US	200.9	32.23333	-97.8	19770905		0	0	0
GHCND:USC00413591	GLEN ROSE 2 W TX US	200.9	32.23333	-97.8	19770906		0	0	0
GHCND:USC00413591	GLEN ROSE 2 W TX US	200.9	32.23333	-97.8	19770907		84	0	0
GHCND:USC00413591	GLEN ROSE 2 W TX US	200.9	32.23333	-97.8	19770908		0	0	0
GHCND:USC00413591	GLEN ROSE 2 W TX US	200.9	32.23333	-97.8	19770909		15	0	0
GHCND:USC00413591	GLEN ROSE 2 W TX US	200.9	32.23333	-97.8	19770910		0	0	0
GHCND:USC00413591	GLEN ROSE 2 W TX US	200.9	32.23333	-97.8	19770911		0	0	0
GHCND:USC00413591	GLEN ROSE 2 W TX US	200.9	32.23333	-97.8	19770912		36	0	0
GHCND:USC00413591	GLEN ROSE 2 W TX US	200.9	32.23333	-97.8	19770913		0	0	0
GHCND:USC00413591	GLEN ROSE 2 W TX US	200.9	32.23333	-97.8	19770914		0	0	0
GHCND:USC00413591	GLEN ROSE 2 W TX US	200.9	32.23333	-97.8	19770915		0	0	0
GHCND:USC00413591	GLEN ROSE 2 W TX US	200.9	32.23333	-97.8	19770916		0	0	0
GHCND:USC00413591	GLEN ROSE 2 W TX US	200.9	32.23333	-97.8	19770917		0	0	0
GHCND:USC00413591	GLEN ROSE 2 W TX US	200.9	32.23333	-97.8	19770918		0	0	0
GHCND:USC00413591	GLEN ROSE 2 W TX US	200.9	32.23333	-97.8	19770919		0	0	0
GHCND:USC00413591	GLEN ROSE 2 W TX US	200.9	32.23333	-97.8	19770920		0	0	0
GHCND:USC00413591	GLEN ROSE 2 W TX US	200.9	32.23333	-97.8	19770921		0	0	0
GHCND:USC00413591	GLEN ROSE 2 W TX US	200.9	32.23333	-97.8	19770922		0	0	0
GHCND:USC00413591	GLEN ROSE 2 W TX US	200.9	32.23333	-97.8	19770923		0	0	0
GHCND:USC00413591	GLEN ROSE 2 W TX US	200.9	32.23333	-97.8	19770924		0	0	0
GHCND:USC00413591	GLEN ROSE 2 W TX US	200.9	32.23333	-97.8	19770925		0	0	0
GHCND:USC00413591	GLEN ROSE 2 W TX US	200.9	32.23333	-97.8	19770926		0	0	0
GHCND:USC00413591	GLEN ROSE 2 W TX US	200.9	32.23333	-97.8	19770927		0	0	0
GHCND:USC00413591	GLEN ROSE 2 W TX US	200.9	32.23333	-97.8	19770928		0	0	0
GHCND:USC00413591	GLEN ROSE 2 W TX US	200.9	32.23333	-97.8	19770929		0	0	0
GHCND:USC00413591	GLEN ROSE 2 W TX US	200.9	32.23333	-97.8	19770930		0	0	0
GHCND:USC00413591	GLEN ROSE 2 W TX US	200.9	32.23333	-97.8	19771001		0	0	0
GHCND:USC00413591	GLEN ROSE 2 W TX US	200.9	32.23333	-97.8	19771002		0	0	0
GHCND:USC00413591	GLEN ROSE 2 W TX US	200.9	32.23333	-97.8	19771003		0	0	0
GHCND:USC00413591	GLEN ROSE 2 W TX US	200.9	32.23333	-97.8	19771004		0	0	0
GHCND:USC00413591	GLEN ROSE 2 W TX US	200.9	32.23333	-97.8	19771005		10	0	0
GHCND:USC00413591	GLEN ROSE 2 W TX US	200.9	32.23333	-97.8	19771006		5	0	0
GHCND:USC00413591	GLEN ROSE 2 W TX US	200.9	32.23333	-97.8	19771007		64	0	0

STATION	STATION_NAME	ELEVATION	LATITUDE	LONGITUDE	DATE	PRCP	SNOW	SNWD
GHCND:USC00413591	GLEN ROSE 2 W TX US	200.9	32.23333	-97.8	19771008		0	0
GHCND:USC00413591	GLEN ROSE 2 W TX US	200.9	32.23333	-97.8	19771009		0	0
GHCND:USC00413591	GLEN ROSE 2 W TX US	200.9	32.23333	-97.8	19771010		13	0
GHCND:USC00413591	GLEN ROSE 2 W TX US	200.9	32.23333	-97.8	19771011		8	0
GHCND:USC00413591	GLEN ROSE 2 W TX US	200.9	32.23333	-97.8	19771012		0	0
GHCND:USC00413591	GLEN ROSE 2 W TX US	200.9	32.23333	-97.8	19771013		0	0
GHCND:USC00413591	GLEN ROSE 2 W TX US	200.9	32.23333	-97.8	19771014		0	0
GHCND:USC00413591	GLEN ROSE 2 W TX US	200.9	32.23333	-97.8	19771015		0	0
GHCND:USC00413591	GLEN ROSE 2 W TX US	200.9	32.23333	-97.8	19771016		0	0
GHCND:USC00413591	GLEN ROSE 2 W TX US	200.9	32.23333	-97.8	19771017		0	0
GHCND:USC00413591	GLEN ROSE 2 W TX US	200.9	32.23333	-97.8	19771018		0	0
GHCND:USC00413591	GLEN ROSE 2 W TX US	200.9	32.23333	-97.8	19771019		0	0
GHCND:USC00413591	GLEN ROSE 2 W TX US	200.9	32.23333	-97.8	19771020		0	0
GHCND:USC00413591	GLEN ROSE 2 W TX US	200.9	32.23333	-97.8	19771021		0	0
GHCND:USC00413591	GLEN ROSE 2 W TX US	200.9	32.23333	-97.8	19771022		274	0
GHCND:USC00413591	GLEN ROSE 2 W TX US	200.9	32.23333	-97.8	19771023		10	0
GHCND:USC00413591	GLEN ROSE 2 W TX US	200.9	32.23333	-97.8	19771024		0	0
GHCND:USC00413591	GLEN ROSE 2 W TX US	200.9	32.23333	-97.8	19771025		0	0
GHCND:USC00413591	GLEN ROSE 2 W TX US	200.9	32.23333	-97.8	19771026		0	0
GHCND:USC00413591	GLEN ROSE 2 W TX US	200.9	32.23333	-97.8	19771027		0	0
GHCND:USC00413591	GLEN ROSE 2 W TX US	200.9	32.23333	-97.8	19771028		8	0
GHCND:USC00413591	GLEN ROSE 2 W TX US	200.9	32.23333	-97.8	19771029		0	0
GHCND:USC00413591	GLEN ROSE 2 W TX US	200.9	32.23333	-97.8	19771030		8	0
GHCND:USC00413591	GLEN ROSE 2 W TX US	200.9	32.23333	-97.8	19771031		0	0
GHCND:USC00413591	GLEN ROSE 2 W TX US	200.9	32.23333	-97.8	19771101		10	0
GHCND:USC00413591	GLEN ROSE 2 W TX US	200.9	32.23333	-97.8	19771102		3	0
GHCND:USC00413591	GLEN ROSE 2 W TX US	200.9	32.23333	-97.8	19771103		0	0
GHCND:USC00413591	GLEN ROSE 2 W TX US	200.9	32.23333	-97.8	19771104		0	0
GHCND:USC00413591	GLEN ROSE 2 W TX US	200.9	32.23333	-97.8	19771105		0	0
GHCND:USC00413591	GLEN ROSE 2 W TX US	200.9	32.23333	-97.8	19771106		0	0
GHCND:USC00413591	GLEN ROSE 2 W TX US	200.9	32.23333	-97.8	19771107		0	0
GHCND:USC00413591	GLEN ROSE 2 W TX US	200.9	32.23333	-97.8	19771108		348	0
GHCND:USC00413591	GLEN ROSE 2 W TX US	200.9	32.23333	-97.8	19771109		0	0
GHCND:USC00413591	GLEN ROSE 2 W TX US	200.9	32.23333	-97.8	19771110		0	0
GHCND:USC00413591	GLEN ROSE 2 W TX US	200.9	32.23333	-97.8	19771111		0	0
GHCND:USC00413591	GLEN ROSE 2 W TX US	200.9	32.23333	-97.8	19771112		0	0
GHCND:USC00413591	GLEN ROSE 2 W TX US	200.9	32.23333	-97.8	19771113		0	0

STATION	STATION_NAME	ELEVATION	LATITUDE	LONGITUDE	DATE	PRCP	SNOW	SNWD
GHCND:USC00413591	GLEN ROSE 2 W TX US	200.9	32.23333	-97.8	19771114	0	0	0
GHCND:USC00413591	GLEN ROSE 2 W TX US	200.9	32.23333	-97.8	19771115	0	0	0
GHCND:USC00413591	GLEN ROSE 2 W TX US	200.9	32.23333	-97.8	19771116	0	0	0
GHCND:USC00413591	GLEN ROSE 2 W TX US	200.9	32.23333	-97.8	19771117	0	0	0
GHCND:USC00413591	GLEN ROSE 2 W TX US	200.9	32.23333	-97.8	19771118	0	0	0
GHCND:USC00413591	GLEN ROSE 2 W TX US	200.9	32.23333	-97.8	19771119	0	0	0
GHCND:USC00413591	GLEN ROSE 2 W TX US	200.9	32.23333	-97.8	19771120	0	0	0
GHCND:USC00413591	GLEN ROSE 2 W TX US	200.9	32.23333	-97.8	19771121	0	0	0
GHCND:USC00413591	GLEN ROSE 2 W TX US	200.9	32.23333	-97.8	19771122	0	0	0
GHCND:USC00413591	GLEN ROSE 2 W TX US	200.9	32.23333	-97.8	19771123	0	0	0
GHCND:USC00413591	GLEN ROSE 2 W TX US	200.9	32.23333	-97.8	19771124	10	0	0
GHCND:USC00413591	GLEN ROSE 2 W TX US	200.9	32.23333	-97.8	19771125	0	0	0
GHCND:USC00413591	GLEN ROSE 2 W TX US	200.9	32.23333	-97.8	19771126	0	0	0
GHCND:USC00413591	GLEN ROSE 2 W TX US	200.9	32.23333	-97.8	19771127	0	0	0
GHCND:USC00413591	GLEN ROSE 2 W TX US	200.9	32.23333	-97.8	19771128	0	0	0
GHCND:USC00413591	GLEN ROSE 2 W TX US	200.9	32.23333	-97.8	19771129	122	0	0
GHCND:USC00413591	GLEN ROSE 2 W TX US	200.9	32.23333	-97.8	19771130	0	0	0
GHCND:USC00413591	GLEN ROSE 2 W TX US	200.9	32.23333	-97.8	19771201	0	0	0
GHCND:USC00413591	GLEN ROSE 2 W TX US	200.9	32.23333	-97.8	19771202	0	0	0
GHCND:USC00413591	GLEN ROSE 2 W TX US	200.9	32.23333	-97.8	19771203	0	0	0
GHCND:USC00413591	GLEN ROSE 2 W TX US	200.9	32.23333	-97.8	19771204	0	0	0
GHCND:USC00413591	GLEN ROSE 2 W TX US	200.9	32.23333	-97.8	19771205	0	0	0
GHCND:USC00413591	GLEN ROSE 2 W TX US	200.9	32.23333	-97.8	19771206	0	0	0
GHCND:USC00413591	GLEN ROSE 2 W TX US	200.9	32.23333	-97.8	19771207	0	0	0
GHCND:USC00413591	GLEN ROSE 2 W TX US	200.9	32.23333	-97.8	19771208	0	0	0
GHCND:USC00413591	GLEN ROSE 2 W TX US	200.9	32.23333	-97.8	19771209	0	0	0
GHCND:USC00413591	GLEN ROSE 2 W TX US	200.9	32.23333	-97.8	19771210	0	0	0
GHCND:USC00413591	GLEN ROSE 2 W TX US	200.9	32.23333	-97.8	19771211	0	0	0
GHCND:USC00413591	GLEN ROSE 2 W TX US	200.9	32.23333	-97.8	19771212	5	0	0
GHCND:USC00413591	GLEN ROSE 2 W TX US	200.9	32.23333	-97.8	19771213	0	0	0
GHCND:USC00413591	GLEN ROSE 2 W TX US	200.9	32.23333	-97.8	19771214	0	0	0
GHCND:USC00413591	GLEN ROSE 2 W TX US	200.9	32.23333	-97.8	19771215	0	0	0
GHCND:USC00413591	GLEN ROSE 2 W TX US	200.9	32.23333	-97.8	19771216	0	0	0
GHCND:USC00413591	GLEN ROSE 2 W TX US	200.9	32.23333	-97.8	19771217	0	0	0
GHCND:USC00413591	GLEN ROSE 2 W TX US	200.9	32.23333	-97.8	19771218	0	0	0
GHCND:USC00413591	GLEN ROSE 2 W TX US	200.9	32.23333	-97.8	19771219	0	0	0
GHCND:USC00413591	GLEN ROSE 2 W TX US	200.9	32.23333	-97.8	19771220	0	0	0



STATION	STATION_NAME	ELEVATION	LATITUDE	LONGITUDE	DATE	PRCP	SNOW	SNWD
GHCND:USC00413591	GLEN ROSE 2 W TX US	200.9	32.23333	-97.8	19771221	0	0	0
GHCND:USC00413591	GLEN ROSE 2 W TX US	200.9	32.23333	-97.8	19771222	0	0	0
GHCND:USC00413591	GLEN ROSE 2 W TX US	200.9	32.23333	-97.8	19771223	0	0	0
GHCND:USC00413591	GLEN ROSE 2 W TX US	200.9	32.23333	-97.8	19771224	0	0	0
GHCND:USC00413591	GLEN ROSE 2 W TX US	200.9	32.23333	-97.8	19771225	0	0	0
GHCND:USC00413591	GLEN ROSE 2 W TX US	200.9	32.23333	-97.8	19771226	0	0	0
GHCND:USC00413591	GLEN ROSE 2 W TX US	200.9	32.23333	-97.8	19771227	0	0	0
GHCND:USC00413591	GLEN ROSE 2 W TX US	200.9	32.23333	-97.8	19771228	8	0	0
GHCND:USC00413591	GLEN ROSE 2 W TX US	200.9	32.23333	-97.8	19771229	51	0	0
GHCND:USC00413591	GLEN ROSE 2 W TX US	200.9	32.23333	-97.8	19771230	13	0	0
GHCND:USC00413591	GLEN ROSE 2 W TX US	200.9	32.23333	-97.8	19771231	3	0	0
GHCND:USC00413591	GLEN ROSE 2 W TX US	200.9	32.23333	-97.8	19780101	0	0	0
GHCND:USC00413591	GLEN ROSE 2 W TX US	200.9	32.23333	-97.8	19780102	10	13	25
GHCND:USC00413591	GLEN ROSE 2 W TX US	200.9	32.23333	-97.8	19780103	0	0	0
GHCND:USC00413591	GLEN ROSE 2 W TX US	200.9	32.23333	-97.8	19780104	0	0	0
GHCND:USC00413591	GLEN ROSE 2 W TX US	200.9	32.23333	-97.8	19780105	0	0	0
GHCND:USC00413591	GLEN ROSE 2 W TX US	200.9	32.23333	-97.8	19780106	0	0	0
GHCND:USC00413591	GLEN ROSE 2 W TX US	200.9	32.23333	-97.8	19780107	0	0	0
GHCND:USC00413591	GLEN ROSE 2 W TX US	200.9	32.23333	-97.8	19780108	0	0	0
GHCND:USC00413591	GLEN ROSE 2 W TX US	200.9	32.23333	-97.8	19780109	0	0	0
GHCND:USC00413591	GLEN ROSE 2 W TX US	200.9	32.23333	-97.8	19780110	0	0	0
GHCND:USC00413591	GLEN ROSE 2 W TX US	200.9	32.23333	-97.8	19780111	119	13	25
GHCND:USC00413591	GLEN ROSE 2 W TX US	200.9	32.23333	-97.8	19780112	0	0	0
GHCND:USC00413591	GLEN ROSE 2 W TX US	200.9	32.23333	-97.8	19780113	0	0	0
GHCND:USC00413591	GLEN ROSE 2 W TX US	200.9	32.23333	-97.8	19780114	0	0	0
GHCND:USC00413591	GLEN ROSE 2 W TX US	200.9	32.23333	-97.8	19780115	0	0	0
GHCND:USC00413591	GLEN ROSE 2 W TX US	200.9	32.23333	-97.8	19780116	20	0	0
GHCND:USC00413591	GLEN ROSE 2 W TX US	200.9	32.23333	-97.8	19780117	0	0	0
GHCND:USC00413591	GLEN ROSE 2 W TX US	200.9	32.23333	-97.8	19780118	46	58	51
GHCND:USC00413591	GLEN ROSE 2 W TX US	200.9	32.23333	-97.8	19780119	10	0	25
GHCND:USC00413591	GLEN ROSE 2 W TX US	200.9	32.23333	-97.8	19780120	0	0	0
GHCND:USC00413591	GLEN ROSE 2 W TX US	200.9	32.23333	-97.8	19780121	56	76	102
GHCND:USC00413591	GLEN ROSE 2 W TX US	200.9	32.23333	-97.8	19780122	0	0	25
GHCND:USC00413591	GLEN ROSE 2 W TX US	200.9	32.23333	-97.8	19780123	0	0	0
GHCND:USC00413591	GLEN ROSE 2 W TX US	200.9	32.23333	-97.8	19780124	3	0	0
GHCND:USC00413591	GLEN ROSE 2 W TX US	200.9	32.23333	-97.8	19780125	10	0	0
GHCND:USC00413591	GLEN ROSE 2 W TX US	200.9	32.23333	-97.8	19780126	0	0	0

STATION	STATION_NAME	ELEVATION	LATITUDE	LONGITUDE	DATE	PRCP	SNOW	SNWD
GHCND:USC00413591	GLEN ROSE 2 W TX US	200.9	32.23333	-97.8	19780127	0	0	0
GHCND:USC00413591	GLEN ROSE 2 W TX US	200.9	32.23333	-97.8	19780128	0	0	0
GHCND:USC00413591	GLEN ROSE 2 W TX US	200.9	32.23333	-97.8	19780129	0	0	0
GHCND:USC00413591	GLEN ROSE 2 W TX US	200.9	32.23333	-97.8	19780130	3	0	0
GHCND:USC00413591	GLEN ROSE 2 W TX US	200.9	32.23333	-97.8	19780131	114	0	0
GHCND:USC00413591	GLEN ROSE 2 W TX US	200.9	32.23333	-97.8	19780201	8	0	0
GHCND:USC00413591	GLEN ROSE 2 W TX US	200.9	32.23333	-97.8	19780202	5	0	0
GHCND:USC00413591	GLEN ROSE 2 W TX US	200.9	32.23333	-97.8	19780203	0	0	0
GHCND:USC00413591	GLEN ROSE 2 W TX US	200.9	32.23333	-97.8	19780204	0	0	0
GHCND:USC00413591	GLEN ROSE 2 W TX US	200.9	32.23333	-97.8	19780205	0	0	0
GHCND:USC00413591	GLEN ROSE 2 W TX US	200.9	32.23333	-97.8	19780206	0	0	0
GHCND:USC00413591	GLEN ROSE 2 W TX US	200.9	32.23333	-97.8	19780207	140	0	0
GHCND:USC00413591	GLEN ROSE 2 W TX US	200.9	32.23333	-97.8	19780208	13	0	0
GHCND:USC00413591	GLEN ROSE 2 W TX US	200.9	32.23333	-97.8	19780209	36	13	0
GHCND:USC00413591	GLEN ROSE 2 W TX US	200.9	32.23333	-97.8	19780210	3	0	0
GHCND:USC00413591	GLEN ROSE 2 W TX US	200.9	32.23333	-97.8	19780211	13	0	0
GHCND:USC00413591	GLEN ROSE 2 W TX US	200.9	32.23333	-97.8	19780212	277	0	0
GHCND:USC00413591	GLEN ROSE 2 W TX US	200.9	32.23333	-97.8	19780213	8	0	0
GHCND:USC00413591	GLEN ROSE 2 W TX US	200.9	32.23333	-97.8	19780214	0	0	0
GHCND:USC00413591	GLEN ROSE 2 W TX US	200.9	32.23333	-97.8	19780215	43	25	0
GHCND:USC00413591	GLEN ROSE 2 W TX US	200.9	32.23333	-97.8	19780216	0	0	0
GHCND:USC00413591	GLEN ROSE 2 W TX US	200.9	32.23333	-97.8	19780217	188	89	51
GHCND:USC00413591	GLEN ROSE 2 W TX US	200.9	32.23333	-97.8	19780218	0	0	51
GHCND:USC00413591	GLEN ROSE 2 W TX US	200.9	32.23333	-97.8	19780219	0	0	0
GHCND:USC00413591	GLEN ROSE 2 W TX US	200.9	32.23333	-97.8	19780220	0	0	0
GHCND:USC00413591	GLEN ROSE 2 W TX US	200.9	32.23333	-97.8	19780221	0	0	0
GHCND:USC00413591	GLEN ROSE 2 W TX US	200.9	32.23333	-97.8	19780222	0	0	0
GHCND:USC00413591	GLEN ROSE 2 W TX US	200.9	32.23333	-97.8	19780223	0	0	0
GHCND:USC00413591	GLEN ROSE 2 W TX US	200.9	32.23333	-97.8	19780224	0	0	0
GHCND:USC00413591	GLEN ROSE 2 W TX US	200.9	32.23333	-97.8	19780225	0	0	0
GHCND:USC00413591	GLEN ROSE 2 W TX US	200.9	32.23333	-97.8	19780226	0	0	0
GHCND:USC00413591	GLEN ROSE 2 W TX US	200.9	32.23333	-97.8	19780227	5	0	0
GHCND:USC00413591	GLEN ROSE 2 W TX US	200.9	32.23333	-97.8	19780228	0	0	0
GHCND:USC00413591	GLEN ROSE 2 W TX US	200.9	32.23333	-97.8	19780301	0	0	0
GHCND:USC00413591	GLEN ROSE 2 W TX US	200.9	32.23333	-97.8	19780302	0	0	0
GHCND:USC00413591	GLEN ROSE 2 W TX US	200.9	32.23333	-97.8	19780303	61	76	25
GHCND:USC00413591	GLEN ROSE 2 W TX US	200.9	32.23333	-97.8	19780304	0	0	0

STATION	STATION_NAME	ELEVATION	LATITUDE	LONGITUDE	DATE	PRCP	SNOW	SNWD
GHCND:USC00413591	GLEN ROSE 2 W TX US	200.9	32.23333	-97.8	19780305		0	0
GHCND:USC00413591	GLEN ROSE 2 W TX US	200.9	32.23333	-97.8	19780306		0	0
GHCND:USC00413591	GLEN ROSE 2 W TX US	200.9	32.23333	-97.8	19780307		119	0
GHCND:USC00413591	GLEN ROSE 2 W TX US	200.9	32.23333	-97.8	19780308		0	0
GHCND:USC00413591	GLEN ROSE 2 W TX US	200.9	32.23333	-97.8	19780309		0	0
GHCND:USC00413591	GLEN ROSE 2 W TX US	200.9	32.23333	-97.8	19780310		0	0
GHCND:USC00413591	GLEN ROSE 2 W TX US	200.9	32.23333	-97.8	19780311		0	0
GHCND:USC00413591	GLEN ROSE 2 W TX US	200.9	32.23333	-97.8	19780312		0	0
GHCND:USC00413591	GLEN ROSE 2 W TX US	200.9	32.23333	-97.8	19780313		0	0
GHCND:USC00413591	GLEN ROSE 2 W TX US	200.9	32.23333	-97.8	19780314		0	0
GHCND:USC00413591	GLEN ROSE 2 W TX US	200.9	32.23333	-97.8	19780315		0	0
GHCND:USC00413591	GLEN ROSE 2 W TX US	200.9	32.23333	-97.8	19780316		0	0
GHCND:USC00413591	GLEN ROSE 2 W TX US	200.9	32.23333	-97.8	19780317		0	0
GHCND:USC00413591	GLEN ROSE 2 W TX US	200.9	32.23333	-97.8	19780318		0	0
GHCND:USC00413591	GLEN ROSE 2 W TX US	200.9	32.23333	-97.8	19780319		0	0
GHCND:USC00413591	GLEN ROSE 2 W TX US	200.9	32.23333	-97.8	19780320		0	0
GHCND:USC00413591	GLEN ROSE 2 W TX US	200.9	32.23333	-97.8	19780321		0	0
GHCND:USC00413591	GLEN ROSE 2 W TX US	200.9	32.23333	-97.8	19780322		0	0
GHCND:USC00413591	GLEN ROSE 2 W TX US	200.9	32.23333	-97.8	19780323		10	0
GHCND:USC00413591	GLEN ROSE 2 W TX US	200.9	32.23333	-97.8	19780324		150	0
GHCND:USC00413591	GLEN ROSE 2 W TX US	200.9	32.23333	-97.8	19780325		0	0
GHCND:USC00413591	GLEN ROSE 2 W TX US	200.9	32.23333	-97.8	19780326		0	0
GHCND:USC00413591	GLEN ROSE 2 W TX US	200.9	32.23333	-97.8	19780327		0	0
GHCND:USC00413591	GLEN ROSE 2 W TX US	200.9	32.23333	-97.8	19780328		0	0
GHCND:USC00413591	GLEN ROSE 2 W TX US	200.9	32.23333	-97.8	19780329		0	0
GHCND:USC00413591	GLEN ROSE 2 W TX US	200.9	32.23333	-97.8	19780330		0	0
GHCND:USC00413591	GLEN ROSE 2 W TX US	200.9	32.23333	-97.8	19780331		0	0
GHCND:USC00413591	GLEN ROSE 2 W TX US	200.9	32.23333	-97.8	19780401		0	0
GHCND:USC00413591	GLEN ROSE 2 W TX US	200.9	32.23333	-97.8	19780402		0	0
GHCND:USC00413591	GLEN ROSE 2 W TX US	200.9	32.23333	-97.8	19780403		0	0
GHCND:USC00413591	GLEN ROSE 2 W TX US	200.9	32.23333	-97.8	19780404		0	0
GHCND:USC00413591	GLEN ROSE 2 W TX US	200.9	32.23333	-97.8	19780405		0	0
GHCND:USC00413591	GLEN ROSE 2 W TX US	200.9	32.23333	-97.8	19780406		0	0
GHCND:USC00413591	GLEN ROSE 2 W TX US	200.9	32.23333	-97.8	19780407		0	0
GHCND:USC00413591	GLEN ROSE 2 W TX US	200.9	32.23333	-97.8	19780408		0	0
GHCND:USC00413591	GLEN ROSE 2 W TX US	200.9	32.23333	-97.8	19780409		0	0
GHCND:USC00413591	GLEN ROSE 2 W TX US	200.9	32.23333	-97.8	19780410		231	0

STATION	STATION_NAME	ELEVATION	LATITUDE	LONGITUDE	DATE	PRCP	SNOW	SNWD
GHCND:USC00413591	GLEN ROSE 2 W TX US	200.9	32.23333	-97.8	19780411		0	0
GHCND:USC00413591	GLEN ROSE 2 W TX US	200.9	32.23333	-97.8	19780412		0	0
GHCND:USC00413591	GLEN ROSE 2 W TX US	200.9	32.23333	-97.8	19780413		0	0
GHCND:USC00413591	GLEN ROSE 2 W TX US	200.9	32.23333	-97.8	19780414		0	0
GHCND:USC00413591	GLEN ROSE 2 W TX US	200.9	32.23333	-97.8	19780415		0	0
GHCND:USC00413591	GLEN ROSE 2 W TX US	200.9	32.23333	-97.8	19780416		0	0
GHCND:USC00413591	GLEN ROSE 2 W TX US	200.9	32.23333	-97.8	19780417		0	0
GHCND:USC00413591	GLEN ROSE 2 W TX US	200.9	32.23333	-97.8	19780418		0	0
GHCND:USC00413591	GLEN ROSE 2 W TX US	200.9	32.23333	-97.8	19780419		0	0
GHCND:USC00413591	GLEN ROSE 2 W TX US	200.9	32.23333	-97.8	19780420		0	0
GHCND:USC00413591	GLEN ROSE 2 W TX US	200.9	32.23333	-97.8	19780421		0	0
GHCND:USC00413591	GLEN ROSE 2 W TX US	200.9	32.23333	-97.8	19780422		0	0
GHCND:USC00413591	GLEN ROSE 2 W TX US	200.9	32.23333	-97.8	19780423		5	0
GHCND:USC00413591	GLEN ROSE 2 W TX US	200.9	32.23333	-97.8	19780424		218	0
GHCND:USC00413591	GLEN ROSE 2 W TX US	200.9	32.23333	-97.8	19780425		0	0
GHCND:USC00413591	GLEN ROSE 2 W TX US	200.9	32.23333	-97.8	19780426		0	0
GHCND:USC00413591	GLEN ROSE 2 W TX US	200.9	32.23333	-97.8	19780427		0	0
GHCND:USC00413591	GLEN ROSE 2 W TX US	200.9	32.23333	-97.8	19780428		0	0
GHCND:USC00413591	GLEN ROSE 2 W TX US	200.9	32.23333	-97.8	19780429		0	0
GHCND:USC00413591	GLEN ROSE 2 W TX US	200.9	32.23333	-97.8	19780430		0	0
GHCND:USC00413591	GLEN ROSE 2 W TX US	200.9	32.23333	-97.8	19780501		5	0
GHCND:USC00413591	GLEN ROSE 2 W TX US	200.9	32.23333	-97.8	19780502		5	0
GHCND:USC00413591	GLEN ROSE 2 W TX US	200.9	32.23333	-97.8	19780503		262	0
GHCND:USC00413591	GLEN ROSE 2 W TX US	200.9	32.23333	-97.8	19780504		0	0
GHCND:USC00413591	GLEN ROSE 2 W TX US	200.9	32.23333	-97.8	19780505		0	0
GHCND:USC00413591	GLEN ROSE 2 W TX US	200.9	32.23333	-97.8	19780506		18	0
GHCND:USC00413591	GLEN ROSE 2 W TX US	200.9	32.23333	-97.8	19780507		28	0
GHCND:USC00413591	GLEN ROSE 2 W TX US	200.9	32.23333	-97.8	19780508		0	0
GHCND:USC00413591	GLEN ROSE 2 W TX US	200.9	32.23333	-97.8	19780509		0	0
GHCND:USC00413591	GLEN ROSE 2 W TX US	200.9	32.23333	-97.8	19780510		10	0
GHCND:USC00413591	GLEN ROSE 2 W TX US	200.9	32.23333	-97.8	19780511		508	0
GHCND:USC00413591	GLEN ROSE 2 W TX US	200.9	32.23333	-97.8	19780512		94	0
GHCND:USC00413591	GLEN ROSE 2 W TX US	200.9	32.23333	-97.8	19780513		0	0
GHCND:USC00413591	GLEN ROSE 2 W TX US	200.9	32.23333	-97.8	19780514		0	0
GHCND:USC00413591	GLEN ROSE 2 W TX US	200.9	32.23333	-97.8	19780515		0	0
GHCND:USC00413591	GLEN ROSE 2 W TX US	200.9	32.23333	-97.8	19780516		0	0
GHCND:USC00413591	GLEN ROSE 2 W TX US	200.9	32.23333	-97.8	19780517		0	0

STATION	STATION_NAME	ELEVATION	LATITUDE	LONGITUDE	DATE	PRCP	SNOW	SNWD
GHCND:USC00413591	GLEN ROSE 2 W TX US	200.9	32.23333	-97.8	19780518		0	0
GHCND:USC00413591	GLEN ROSE 2 W TX US	200.9	32.23333	-97.8	19780519		0	0
GHCND:USC00413591	GLEN ROSE 2 W TX US	200.9	32.23333	-97.8	19780520		25	0
GHCND:USC00413591	GLEN ROSE 2 W TX US	200.9	32.23333	-97.8	19780521		135	0
GHCND:USC00413591	GLEN ROSE 2 W TX US	200.9	32.23333	-97.8	19780522		5	0
GHCND:USC00413591	GLEN ROSE 2 W TX US	200.9	32.23333	-97.8	19780523		0	0
GHCND:USC00413591	GLEN ROSE 2 W TX US	200.9	32.23333	-97.8	19780524		0	0
GHCND:USC00413591	GLEN ROSE 2 W TX US	200.9	32.23333	-97.8	19780525		0	0
GHCND:USC00413591	GLEN ROSE 2 W TX US	200.9	32.23333	-97.8	19780526		0	0
GHCND:USC00413591	GLEN ROSE 2 W TX US	200.9	32.23333	-97.8	19780527		0	0
GHCND:USC00413591	GLEN ROSE 2 W TX US	200.9	32.23333	-97.8	19780528		221	0
GHCND:USC00413591	GLEN ROSE 2 W TX US	200.9	32.23333	-97.8	19780529		236	0
GHCND:USC00413591	GLEN ROSE 2 W TX US	200.9	32.23333	-97.8	19780530		0	0
GHCND:USC00413591	GLEN ROSE 2 W TX US	200.9	32.23333	-97.8	19780531		0	0
GHCND:USC00413591	GLEN ROSE 2 W TX US	200.9	32.23333	-97.8	19780601		13	0
GHCND:USC00413591	GLEN ROSE 2 W TX US	200.9	32.23333	-97.8	19780602		0	0
GHCND:USC00413591	GLEN ROSE 2 W TX US	200.9	32.23333	-97.8	19780603		0	0
GHCND:USC00413591	GLEN ROSE 2 W TX US	200.9	32.23333	-97.8	19780604		13	0
GHCND:USC00413591	GLEN ROSE 2 W TX US	200.9	32.23333	-97.8	19780605		0	0
GHCND:USC00413591	GLEN ROSE 2 W TX US	200.9	32.23333	-97.8	19780606		81	0
GHCND:USC00413591	GLEN ROSE 2 W TX US	200.9	32.23333	-97.8	19780607		0	0
GHCND:USC00413591	GLEN ROSE 2 W TX US	200.9	32.23333	-97.8	19780608		0	0
GHCND:USC00413591	GLEN ROSE 2 W TX US	200.9	32.23333	-97.8	19780609		0	0
GHCND:USC00413591	GLEN ROSE 2 W TX US	200.9	32.23333	-97.8	19780610		0	0
GHCND:USC00413591	GLEN ROSE 2 W TX US	200.9	32.23333	-97.8	19780611		0	0
GHCND:USC00413591	GLEN ROSE 2 W TX US	200.9	32.23333	-97.8	19780612		0	0
GHCND:USC00413591	GLEN ROSE 2 W TX US	200.9	32.23333	-97.8	19780613		0	0
GHCND:USC00413591	GLEN ROSE 2 W TX US	200.9	32.23333	-97.8	19780614		0	0
GHCND:USC00413591	GLEN ROSE 2 W TX US	200.9	32.23333	-97.8	19780615		0	0
GHCND:USC00413591	GLEN ROSE 2 W TX US	200.9	32.23333	-97.8	19780616		0	0
GHCND:USC00413591	GLEN ROSE 2 W TX US	200.9	32.23333	-97.8	19780617		0	0
GHCND:USC00413591	GLEN ROSE 2 W TX US	200.9	32.23333	-97.8	19780618		0	0
GHCND:USC00413591	GLEN ROSE 2 W TX US	200.9	32.23333	-97.8	19780619		0	0
GHCND:USC00413591	GLEN ROSE 2 W TX US	200.9	32.23333	-97.8	19780620		0	0
GHCND:USC00413591	GLEN ROSE 2 W TX US	200.9	32.23333	-97.8	19780621		0	0
GHCND:USC00413591	GLEN ROSE 2 W TX US	200.9	32.23333	-97.8	19780622		0	0
GHCND:USC00413591	GLEN ROSE 2 W TX US	200.9	32.23333	-97.8	19780623		0	0

STATION	STATION_NAME	ELEVATION	LATITUDE	LONGITUDE	DATE	PRCP	SNOW	SNWD
GHCND:USC00413591	GLEN ROSE 2 W TX US	200.9	32.23333	-97.8	19780624	0	0	0
GHCND:USC00413591	GLEN ROSE 2 W TX US	200.9	32.23333	-97.8	19780625	0	0	0
GHCND:USC00413591	GLEN ROSE 2 W TX US	200.9	32.23333	-97.8	19780626	0	0	0
GHCND:USC00413591	GLEN ROSE 2 W TX US	200.9	32.23333	-97.8	19780627	0	0	0
GHCND:USC00413591	GLEN ROSE 2 W TX US	200.9	32.23333	-97.8	19780628	0	0	0
GHCND:USC00413591	GLEN ROSE 2 W TX US	200.9	32.23333	-97.8	19780629	0	0	0
GHCND:USC00413591	GLEN ROSE 2 W TX US	200.9	32.23333	-97.8	19780630	0	0	0
GHCND:USC00413591	GLEN ROSE 2 W TX US	200.9	32.23333	-97.8	19780701	0	0	0
GHCND:USC00413591	GLEN ROSE 2 W TX US	200.9	32.23333	-97.8	19780702	0	0	0
GHCND:USC00413591	GLEN ROSE 2 W TX US	200.9	32.23333	-97.8	19780703	0	0	0
GHCND:USC00413591	GLEN ROSE 2 W TX US	200.9	32.23333	-97.8	19780704	0	0	0
GHCND:USC00413591	GLEN ROSE 2 W TX US	200.9	32.23333	-97.8	19780705	0	0	0
GHCND:USC00413591	GLEN ROSE 2 W TX US	200.9	32.23333	-97.8	19780706	0	0	0
GHCND:USC00413591	GLEN ROSE 2 W TX US	200.9	32.23333	-97.8	19780707	0	0	0
GHCND:USC00413591	GLEN ROSE 2 W TX US	200.9	32.23333	-97.8	19780708	0	0	0
GHCND:USC00413591	GLEN ROSE 2 W TX US	200.9	32.23333	-97.8	19780709	0	0	0
GHCND:USC00413591	GLEN ROSE 2 W TX US	200.9	32.23333	-97.8	19780710	0	0	0
GHCND:USC00413591	GLEN ROSE 2 W TX US	200.9	32.23333	-97.8	19780711	0	0	0
GHCND:USC00413591	GLEN ROSE 2 W TX US	200.9	32.23333	-97.8	19780712	0	0	0
GHCND:USC00413591	GLEN ROSE 2 W TX US	200.9	32.23333	-97.8	19780713	0	0	0
GHCND:USC00413591	GLEN ROSE 2 W TX US	200.9	32.23333	-97.8	19780714	0	0	0
GHCND:USC00413591	GLEN ROSE 2 W TX US	200.9	32.23333	-97.8	19780715	0	0	0
GHCND:USC00413591	GLEN ROSE 2 W TX US	200.9	32.23333	-97.8	19780716	0	13	0
GHCND:USC00413591	GLEN ROSE 2 W TX US	200.9	32.23333	-97.8	19780717	0	0	0
GHCND:USC00413591	GLEN ROSE 2 W TX US	200.9	32.23333	-97.8	19780718	0	0	0
GHCND:USC00413591	GLEN ROSE 2 W TX US	200.9	32.23333	-97.8	19780719	0	0	0
GHCND:USC00413591	GLEN ROSE 2 W TX US	200.9	32.23333	-97.8	19780720	0	0	0
GHCND:USC00413591	GLEN ROSE 2 W TX US	200.9	32.23333	-97.8	19780721	0	0	0
GHCND:USC00413591	GLEN ROSE 2 W TX US	200.9	32.23333	-97.8	19780722	0	0	0
GHCND:USC00413591	GLEN ROSE 2 W TX US	200.9	32.23333	-97.8	19780723	114	0	0
GHCND:USC00413591	GLEN ROSE 2 W TX US	200.9	32.23333	-97.8	19780724	0	0	0
GHCND:USC00413591	GLEN ROSE 2 W TX US	200.9	32.23333	-97.8	19780725	0	0	0
GHCND:USC00413591	GLEN ROSE 2 W TX US	200.9	32.23333	-97.8	19780726	0	0	0
GHCND:USC00413591	GLEN ROSE 2 W TX US	200.9	32.23333	-97.8	19780727	0	0	0
GHCND:USC00413591	GLEN ROSE 2 W TX US	200.9	32.23333	-97.8	19780728	0	0	0
GHCND:USC00413591	GLEN ROSE 2 W TX US	200.9	32.23333	-97.8	19780729	0	0	0
GHCND:USC00413591	GLEN ROSE 2 W TX US	200.9	32.23333	-97.8	19780730	0	0	0

STATION	STATION_NAME	ELEVATION	LATITUDE	LONGITUDE	DATE	PRCP	SNOW	SNWD	
GHCND:USC00413591	GLEN ROSE 2 W TX US	200.9	32.23333	-97.8	19780731		0	0	0
GHCND:USC00413591	GLEN ROSE 2 W TX US	200.9	32.23333	-97.8	19780801		0	0	0
GHCND:USC00413591	GLEN ROSE 2 W TX US	200.9	32.23333	-97.8	19780802		15	0	0
GHCND:USC00413591	GLEN ROSE 2 W TX US	200.9	32.23333	-97.8	19780803		51	0	0
GHCND:USC00413591	GLEN ROSE 2 W TX US	200.9	32.23333	-97.8	19780804		0	0	0
GHCND:USC00413591	GLEN ROSE 2 W TX US	200.9	32.23333	-97.8	19780805		36	0	0
GHCND:USC00413591	GLEN ROSE 2 W TX US	200.9	32.23333	-97.8	19780806		0	0	0
GHCND:USC00413591	GLEN ROSE 2 W TX US	200.9	32.23333	-97.8	19780807		0	0	0
GHCND:USC00413591	GLEN ROSE 2 W TX US	200.9	32.23333	-97.8	19780808		0	0	0
GHCND:USC00413591	GLEN ROSE 2 W TX US	200.9	32.23333	-97.8	19780809		0	0	0
GHCND:USC00413591	GLEN ROSE 2 W TX US	200.9	32.23333	-97.8	19780810		0	0	0
GHCND:USC00413591	GLEN ROSE 2 W TX US	200.9	32.23333	-97.8	19780811		0	0	0
GHCND:USC00413591	GLEN ROSE 2 W TX US	200.9	32.23333	-97.8	19780812		0	0	0
GHCND:USC00413591	GLEN ROSE 2 W TX US	200.9	32.23333	-97.8	19780813		0	0	0
GHCND:USC00413591	GLEN ROSE 2 W TX US	200.9	32.23333	-97.8	19780814		0	0	0
GHCND:USC00413591	GLEN ROSE 2 W TX US	200.9	32.23333	-97.8	19780815		0	0	0
GHCND:USC00413591	GLEN ROSE 2 W TX US	200.9	32.23333	-97.8	19780816		0	0	0
GHCND:USC00413591	GLEN ROSE 2 W TX US	200.9	32.23333	-97.8	19780817		0	0	0
GHCND:USC00413591	GLEN ROSE 2 W TX US	200.9	32.23333	-97.8	19780818		0	0	0
GHCND:USC00413591	GLEN ROSE 2 W TX US	200.9	32.23333	-97.8	19780819		0	0	0
GHCND:USC00413591	GLEN ROSE 2 W TX US	200.9	32.23333	-97.8	19780820		0	0	0
GHCND:USC00413591	GLEN ROSE 2 W TX US	200.9	32.23333	-97.8	19780821		10	0	0
GHCND:USC00413591	GLEN ROSE 2 W TX US	200.9	32.23333	-97.8	19780822		15	0	0
GHCND:USC00413591	GLEN ROSE 2 W TX US	200.9	32.23333	-97.8	19780823		0	0	0
GHCND:USC00413591	GLEN ROSE 2 W TX US	200.9	32.23333	-97.8	19780824		0	0	0
GHCND:USC00413591	GLEN ROSE 2 W TX US	200.9	32.23333	-97.8	19780825		0	0	0
GHCND:USC00413591	GLEN ROSE 2 W TX US	200.9	32.23333	-97.8	19780826		0	0	0
GHCND:USC00413591	GLEN ROSE 2 W TX US	200.9	32.23333	-97.8	19780827		0	0	0
GHCND:USC00413591	GLEN ROSE 2 W TX US	200.9	32.23333	-97.8	19780828		25	0	0
GHCND:USC00413591	GLEN ROSE 2 W TX US	200.9	32.23333	-97.8	19780829		152	0	0
GHCND:USC00413591	GLEN ROSE 2 W TX US	200.9	32.23333	-97.8	19780830		3	0	0
GHCND:USC00413591	GLEN ROSE 2 W TX US	200.9	32.23333	-97.8	19780831		0	0	0
GHCND:USC00413591	GLEN ROSE 2 W TX US	200.9	32.23333	-97.8	19780901		399	0	0
GHCND:USC00413591	GLEN ROSE 2 W TX US	200.9	32.23333	-97.8	19780902		79	0	0
GHCND:USC00413591	GLEN ROSE 2 W TX US	200.9	32.23333	-97.8	19780903		0	0	0
GHCND:USC00413591	GLEN ROSE 2 W TX US	200.9	32.23333	-97.8	19780904		0	0	0
GHCND:USC00413591	GLEN ROSE 2 W TX US	200.9	32.23333	-97.8	19780905		150	0	0

STATION	STATION_NAME	ELEVATION	LATITUDE	LONGITUDE	DATE	PRCP	SNOW	SNWD
GHCND:USC00413591	GLEN ROSE 2 W TX US	200.9	32.23333	-97.8	19780906		0	0
GHCND:USC00413591	GLEN ROSE 2 W TX US	200.9	32.23333	-97.8	19780907		20	0
GHCND:USC00413591	GLEN ROSE 2 W TX US	200.9	32.23333	-97.8	19780908		74	0
GHCND:USC00413591	GLEN ROSE 2 W TX US	200.9	32.23333	-97.8	19780909		0	0
GHCND:USC00413591	GLEN ROSE 2 W TX US	200.9	32.23333	-97.8	19780910		0	0
GHCND:USC00413591	GLEN ROSE 2 W TX US	200.9	32.23333	-97.8	19780911		10	0
GHCND:USC00413591	GLEN ROSE 2 W TX US	200.9	32.23333	-97.8	19780912		0	0
GHCND:USC00413591	GLEN ROSE 2 W TX US	200.9	32.23333	-97.8	19780913		0	0
GHCND:USC00413591	GLEN ROSE 2 W TX US	200.9	32.23333	-97.8	19780914		0	0
GHCND:USC00413591	GLEN ROSE 2 W TX US	200.9	32.23333	-97.8	19780915		0	0
GHCND:USC00413591	GLEN ROSE 2 W TX US	200.9	32.23333	-97.8	19780916		0	0
GHCND:USC00413591	GLEN ROSE 2 W TX US	200.9	32.23333	-97.8	19780917		0	0
GHCND:USC00413591	GLEN ROSE 2 W TX US	200.9	32.23333	-97.8	19780918		0	0
GHCND:USC00413591	GLEN ROSE 2 W TX US	200.9	32.23333	-97.8	19780919		0	0
GHCND:USC00413591	GLEN ROSE 2 W TX US	200.9	32.23333	-97.8	19780920		0	0
GHCND:USC00413591	GLEN ROSE 2 W TX US	200.9	32.23333	-97.8	19780921		18	0
GHCND:USC00413591	GLEN ROSE 2 W TX US	200.9	32.23333	-97.8	19780922		0	0
GHCND:USC00413591	GLEN ROSE 2 W TX US	200.9	32.23333	-97.8	19780923		0	0
GHCND:USC00413591	GLEN ROSE 2 W TX US	200.9	32.23333	-97.8	19780924		0	0
GHCND:USC00413591	GLEN ROSE 2 W TX US	200.9	32.23333	-97.8	19780925		0	0
GHCND:USC00413591	GLEN ROSE 2 W TX US	200.9	32.23333	-97.8	19780926		13	0
GHCND:USC00413591	GLEN ROSE 2 W TX US	200.9	32.23333	-97.8	19780927		48	0
GHCND:USC00413591	GLEN ROSE 2 W TX US	200.9	32.23333	-97.8	19780928		8	0
GHCND:USC00413591	GLEN ROSE 2 W TX US	200.9	32.23333	-97.8	19780929		0	0
GHCND:USC00413591	GLEN ROSE 2 W TX US	200.9	32.23333	-97.8	19780930		0	0
GHCND:USC00413591	GLEN ROSE 2 W TX US	200.9	32.23333	-97.8	19781001		0	0
GHCND:USC00413591	GLEN ROSE 2 W TX US	200.9	32.23333	-97.8	19781002		0	0
GHCND:USC00413591	GLEN ROSE 2 W TX US	200.9	32.23333	-97.8	19781003		0	0
GHCND:USC00413591	GLEN ROSE 2 W TX US	200.9	32.23333	-97.8	19781004		0	0
GHCND:USC00413591	GLEN ROSE 2 W TX US	200.9	32.23333	-97.8	19781005		46	0
GHCND:USC00413591	GLEN ROSE 2 W TX US	200.9	32.23333	-97.8	19781006		56	0
GHCND:USC00413591	GLEN ROSE 2 W TX US	200.9	32.23333	-97.8	19781007		0	0
GHCND:USC00413591	GLEN ROSE 2 W TX US	200.9	32.23333	-97.8	19781008		0	0
GHCND:USC00413591	GLEN ROSE 2 W TX US	200.9	32.23333	-97.8	19781009		0	0
GHCND:USC00413591	GLEN ROSE 2 W TX US	200.9	32.23333	-97.8	19781010		0	0
GHCND:USC00413591	GLEN ROSE 2 W TX US	200.9	32.23333	-97.8	19781011		0	0
GHCND:USC00413591	GLEN ROSE 2 W TX US	200.9	32.23333	-97.8	19781012		0	0



STATION	STATION_NAME	ELEVATION	LATITUDE	LONGITUDE	DATE	PRCP	SNOW	SNWD
GHCND:USC00413591	GLEN ROSE 2 W TX US	200.9	32.23333	-97.8	19781013	0	0	0
GHCND:USC00413591	GLEN ROSE 2 W TX US	200.9	32.23333	-97.8	19781014	0	0	0
GHCND:USC00413591	GLEN ROSE 2 W TX US	200.9	32.23333	-97.8	19781015	0	0	0
GHCND:USC00413591	GLEN ROSE 2 W TX US	200.9	32.23333	-97.8	19781016	0	0	0
GHCND:USC00413591	GLEN ROSE 2 W TX US	200.9	32.23333	-97.8	19781017	0	0	0
GHCND:USC00413591	GLEN ROSE 2 W TX US	200.9	32.23333	-97.8	19781018	0	0	0
GHCND:USC00413591	GLEN ROSE 2 W TX US	200.9	32.23333	-97.8	19781019	0	0	0
GHCND:USC00413591	GLEN ROSE 2 W TX US	200.9	32.23333	-97.8	19781020	0	0	0
GHCND:USC00413591	GLEN ROSE 2 W TX US	200.9	32.23333	-97.8	19781021	0	0	0
GHCND:USC00413591	GLEN ROSE 2 W TX US	200.9	32.23333	-97.8	19781022	0	0	0
GHCND:USC00413591	GLEN ROSE 2 W TX US	200.9	32.23333	-97.8	19781023	8	0	0
GHCND:USC00413591	GLEN ROSE 2 W TX US	200.9	32.23333	-97.8	19781024	0	0	0
GHCND:USC00413591	GLEN ROSE 2 W TX US	200.9	32.23333	-97.8	19781025	36	0	0
GHCND:USC00413591	GLEN ROSE 2 W TX US	200.9	32.23333	-97.8	19781026	5	0	0
GHCND:USC00413591	GLEN ROSE 2 W TX US	200.9	32.23333	-97.8	19781027	0	0	0
GHCND:USC00413591	GLEN ROSE 2 W TX US	200.9	32.23333	-97.8	19781028	0	0	0
GHCND:USC00413591	GLEN ROSE 2 W TX US	200.9	32.23333	-97.8	19781029	0	0	0
GHCND:USC00413591	GLEN ROSE 2 W TX US	200.9	32.23333	-97.8	19781030	0	0	0
GHCND:USC00413591	GLEN ROSE 2 W TX US	200.9	32.23333	-97.8	19781031	0	0	0
GHCND:USC00413591	GLEN ROSE 2 W TX US	200.9	32.23333	-97.8	19781101	0	0	0
GHCND:USC00413591	GLEN ROSE 2 W TX US	200.9	32.23333	-97.8	19781102	0	0	0
GHCND:USC00413591	GLEN ROSE 2 W TX US	200.9	32.23333	-97.8	19781103	0	0	0
GHCND:USC00413591	GLEN ROSE 2 W TX US	200.9	32.23333	-97.8	19781104	0	0	0
GHCND:USC00413591	GLEN ROSE 2 W TX US	200.9	32.23333	-97.8	19781105	69	0	0
GHCND:USC00413591	GLEN ROSE 2 W TX US	200.9	32.23333	-97.8	19781106	279	0	0
GHCND:USC00413591	GLEN ROSE 2 W TX US	200.9	32.23333	-97.8	19781107	0	0	0
GHCND:USC00413591	GLEN ROSE 2 W TX US	200.9	32.23333	-97.8	19781108	0	0	0
GHCND:USC00413591	GLEN ROSE 2 W TX US	200.9	32.23333	-97.8	19781109	0	0	0
GHCND:USC00413591	GLEN ROSE 2 W TX US	200.9	32.23333	-97.8	19781110	0	0	0
GHCND:USC00413591	GLEN ROSE 2 W TX US	200.9	32.23333	-97.8	19781111	0	0	0
GHCND:USC00413591	GLEN ROSE 2 W TX US	200.9	32.23333	-97.8	19781112	15	0	0
GHCND:USC00413591	GLEN ROSE 2 W TX US	200.9	32.23333	-97.8	19781113	0	0	0
GHCND:USC00413591	GLEN ROSE 2 W TX US	200.9	32.23333	-97.8	19781114	0	0	0
GHCND:USC00413591	GLEN ROSE 2 W TX US	200.9	32.23333	-97.8	19781115	64	0	0
GHCND:USC00413591	GLEN ROSE 2 W TX US	200.9	32.23333	-97.8	19781116	338	0	0
GHCND:USC00413591	GLEN ROSE 2 W TX US	200.9	32.23333	-97.8	19781117	0	0	0
GHCND:USC00413591	GLEN ROSE 2 W TX US	200.9	32.23333	-97.8	19781118	0	0	0

STATION	STATION_NAME	ELEVATION	LATITUDE	LONGITUDE	DATE	PRCP	SNOW	SNWD	
GHCND:USC00413591	GLEN ROSE 2 W TX US	200.9	32.23333	-97.8	19781119		127	0	0
GHCND:USC00413591	GLEN ROSE 2 W TX US	200.9	32.23333	-97.8	19781120		30	0	0
GHCND:USC00413591	GLEN ROSE 2 W TX US	200.9	32.23333	-97.8	19781121		10	0	0
GHCND:USC00413591	GLEN ROSE 2 W TX US	200.9	32.23333	-97.8	19781122		5	0	0
GHCND:USC00413591	GLEN ROSE 2 W TX US	200.9	32.23333	-97.8	19781123		0	0	0
GHCND:USC00413591	GLEN ROSE 2 W TX US	200.9	32.23333	-97.8	19781124		0	0	0
GHCND:USC00413591	GLEN ROSE 2 W TX US	200.9	32.23333	-97.8	19781125		8	0	0
GHCND:USC00413591	GLEN ROSE 2 W TX US	200.9	32.23333	-97.8	19781126		58	0	0
GHCND:USC00413591	GLEN ROSE 2 W TX US	200.9	32.23333	-97.8	19781127		5	0	0
GHCND:USC00413591	GLEN ROSE 2 W TX US	200.9	32.23333	-97.8	19781128		0	0	0
GHCND:USC00413591	GLEN ROSE 2 W TX US	200.9	32.23333	-97.8	19781129		0	0	0
GHCND:USC00413591	GLEN ROSE 2 W TX US	200.9	32.23333	-97.8	19781130		0	0	0
GHCND:USC00413591	GLEN ROSE 2 W TX US	200.9	32.23333	-97.8	19781201		0	0	0
GHCND:USC00413591	GLEN ROSE 2 W TX US	200.9	32.23333	-97.8	19781202		0	0	0
GHCND:USC00413591	GLEN ROSE 2 W TX US	200.9	32.23333	-97.8	19781203		0	0	0
GHCND:USC00413591	GLEN ROSE 2 W TX US	200.9	32.23333	-97.8	19781204		0	0	0
GHCND:USC00413591	GLEN ROSE 2 W TX US	200.9	32.23333	-97.8	19781205		0	0	0
GHCND:USC00413591	GLEN ROSE 2 W TX US	200.9	32.23333	-97.8	19781206		0	0	0
GHCND:USC00413591	GLEN ROSE 2 W TX US	200.9	32.23333	-97.8	19781207		5	0	0
GHCND:USC00413591	GLEN ROSE 2 W TX US	200.9	32.23333	-97.8	19781208		0	0	0
GHCND:USC00413591	GLEN ROSE 2 W TX US	200.9	32.23333	-97.8	19781209		0	0	0
GHCND:USC00413591	GLEN ROSE 2 W TX US	200.9	32.23333	-97.8	19781210		0	0	0
GHCND:USC00413591	GLEN ROSE 2 W TX US	200.9	32.23333	-97.8	19781211		0	0	0
GHCND:USC00413591	GLEN ROSE 2 W TX US	200.9	32.23333	-97.8	19781212		0	0	0
GHCND:USC00413591	GLEN ROSE 2 W TX US	200.9	32.23333	-97.8	19781213		0	0	0
GHCND:USC00413591	GLEN ROSE 2 W TX US	200.9	32.23333	-97.8	19781214		0	0	0
GHCND:USC00413591	GLEN ROSE 2 W TX US	200.9	32.23333	-97.8	19781215		0	0	0
GHCND:USC00413591	GLEN ROSE 2 W TX US	200.9	32.23333	-97.8	19781216		0	0	0
GHCND:USC00413591	GLEN ROSE 2 W TX US	200.9	32.23333	-97.8	19781217		0	0	0
GHCND:USC00413591	GLEN ROSE 2 W TX US	200.9	32.23333	-97.8	19781218		0	0	0
GHCND:USC00413591	GLEN ROSE 2 W TX US	200.9	32.23333	-97.8	19781219		0	0	0
GHCND:USC00413591	GLEN ROSE 2 W TX US	200.9	32.23333	-97.8	19781220		0	0	0
GHCND:USC00413591	GLEN ROSE 2 W TX US	200.9	32.23333	-97.8	19781221		0	0	0
GHCND:USC00413591	GLEN ROSE 2 W TX US	200.9	32.23333	-97.8	19781222		0	0	0
GHCND:USC00413591	GLEN ROSE 2 W TX US	200.9	32.23333	-97.8	19781223		0	0	0
GHCND:USC00413591	GLEN ROSE 2 W TX US	200.9	32.23333	-97.8	19781224		0	0	0
GHCND:USC00413591	GLEN ROSE 2 W TX US	200.9	32.23333	-97.8	19781225		0	0	0

STATION	STATION_NAME	ELEVATION	LATITUDE	LONGITUDE	DATE	PRCP	SNOW	SNWD
GHCND:USC00413591	GLEN ROSE 2 W TX US	200.9	32.23333	-97.8	19781226	0	0	0
GHCND:USC00413591	GLEN ROSE 2 W TX US	200.9	32.23333	-97.8	19781227	0	0	0
GHCND:USC00413591	GLEN ROSE 2 W TX US	200.9	32.23333	-97.8	19781228	0	0	0
GHCND:USC00413591	GLEN ROSE 2 W TX US	200.9	32.23333	-97.8	19781229	5	0	0
GHCND:USC00413591	GLEN ROSE 2 W TX US	200.9	32.23333	-97.8	19781230	0	0	0
GHCND:USC00413591	GLEN ROSE 2 W TX US	200.9	32.23333	-97.8	19781231	221	38	51
GHCND:USC00413591	GLEN ROSE 2 W TX US	200.9	32.23333	-97.8	19790101	0	0	25
GHCND:USC00413591	GLEN ROSE 2 W TX US	200.9	32.23333	-97.8	19790102	0	0	25
GHCND:USC00413591	GLEN ROSE 2 W TX US	200.9	32.23333	-97.8	19790103	0	0	25
GHCND:USC00413591	GLEN ROSE 2 W TX US	200.9	32.23333	-97.8	19790104	64	0	0
GHCND:USC00413591	GLEN ROSE 2 W TX US	200.9	32.23333	-97.8	19790105	25	0	0
GHCND:USC00413591	GLEN ROSE 2 W TX US	200.9	32.23333	-97.8	19790106	8	0	0
GHCND:USC00413591	GLEN ROSE 2 W TX US	200.9	32.23333	-97.8	19790107	0	0	0
GHCND:USC00413591	GLEN ROSE 2 W TX US	200.9	32.23333	-97.8	19790108	0	0	0
GHCND:USC00413591	GLEN ROSE 2 W TX US	200.9	32.23333	-97.8	19790109	0	0	0
GHCND:USC00413591	GLEN ROSE 2 W TX US	200.9	32.23333	-97.8	19790110	132	0	0
GHCND:USC00413591	GLEN ROSE 2 W TX US	200.9	32.23333	-97.8	19790111	51	0	0
GHCND:USC00413591	GLEN ROSE 2 W TX US	200.9	32.23333	-97.8	19790112	0	0	0
GHCND:USC00413591	GLEN ROSE 2 W TX US	200.9	32.23333	-97.8	19790113	0	0	0
GHCND:USC00413591	GLEN ROSE 2 W TX US	200.9	32.23333	-97.8	19790114	0	0	0
GHCND:USC00413591	GLEN ROSE 2 W TX US	200.9	32.23333	-97.8	19790115	0	0	0
GHCND:USC00413591	GLEN ROSE 2 W TX US	200.9	32.23333	-97.8	19790116	0	0	0
GHCND:USC00413591	GLEN ROSE 2 W TX US	200.9	32.23333	-97.8	19790117	0	0	0
GHCND:USC00413591	GLEN ROSE 2 W TX US	200.9	32.23333	-97.8	19790118	66	0	0
GHCND:USC00413591	GLEN ROSE 2 W TX US	200.9	32.23333	-97.8	19790119	485	0	0
GHCND:USC00413591	GLEN ROSE 2 W TX US	200.9	32.23333	-97.8	19790120	8	0	0
GHCND:USC00413591	GLEN ROSE 2 W TX US	200.9	32.23333	-97.8	19790121	0	0	0
GHCND:USC00413591	GLEN ROSE 2 W TX US	200.9	32.23333	-97.8	19790122	0	0	0
GHCND:USC00413591	GLEN ROSE 2 W TX US	200.9	32.23333	-97.8	19790123	0	0	0
GHCND:USC00413591	GLEN ROSE 2 W TX US	200.9	32.23333	-97.8	19790124	0	0	0
GHCND:USC00413591	GLEN ROSE 2 W TX US	200.9	32.23333	-97.8	19790125	38	0	0
GHCND:USC00413591	GLEN ROSE 2 W TX US	200.9	32.23333	-97.8	19790126	38	0	0
GHCND:USC00413591	GLEN ROSE 2 W TX US	200.9	32.23333	-97.8	19790127	0	0	0
GHCND:USC00413591	GLEN ROSE 2 W TX US	200.9	32.23333	-97.8	19790128	0	0	0
GHCND:USC00413591	GLEN ROSE 2 W TX US	200.9	32.23333	-97.8	19790129	13	5	0
GHCND:USC00413591	GLEN ROSE 2 W TX US	200.9	32.23333	-97.8	19790130	0	0	0
GHCND:USC00413591	GLEN ROSE 2 W TX US	200.9	32.23333	-97.8	19790131	0	0	0

STATION	STATION_NAME	ELEVATION	LATITUDE	LONGITUDE	DATE	PRCP	SNOW	SNWD
GHCND:USC00413591	GLEN ROSE 2 W TX US	200.9	32.23333	-97.8	19790201	0	0	0
GHCND:USC00413591	GLEN ROSE 2 W TX US	200.9	32.23333	-97.8	19790202	0	0	0
GHCND:USC00413591	GLEN ROSE 2 W TX US	200.9	32.23333	-97.8	19790203	0	0	0
GHCND:USC00413591	GLEN ROSE 2 W TX US	200.9	32.23333	-97.8	19790204	30	0	0
GHCND:USC00413591	GLEN ROSE 2 W TX US	200.9	32.23333	-97.8	19790205	112	0	0
GHCND:USC00413591	GLEN ROSE 2 W TX US	200.9	32.23333	-97.8	19790206	130	0	0
GHCND:USC00413591	GLEN ROSE 2 W TX US	200.9	32.23333	-97.8	19790207	5	0	0
GHCND:USC00413591	GLEN ROSE 2 W TX US	200.9	32.23333	-97.8	19790208	0	0	0
GHCND:USC00413591	GLEN ROSE 2 W TX US	200.9	32.23333	-97.8	19790209	0	0	0
GHCND:USC00413591	GLEN ROSE 2 W TX US	200.9	32.23333	-97.8	19790210	0	0	0
GHCND:USC00413591	GLEN ROSE 2 W TX US	200.9	32.23333	-97.8	19790211	0	0	0
GHCND:USC00413591	GLEN ROSE 2 W TX US	200.9	32.23333	-97.8	19790212	0	0	0
GHCND:USC00413591	GLEN ROSE 2 W TX US	200.9	32.23333	-97.8	19790213	0	0	0
GHCND:USC00413591	GLEN ROSE 2 W TX US	200.9	32.23333	-97.8	19790214	0	0	0
GHCND:USC00413591	GLEN ROSE 2 W TX US	200.9	32.23333	-97.8	19790215	0	0	0
GHCND:USC00413591	GLEN ROSE 2 W TX US	200.9	32.23333	-97.8	19790216	0	0	0
GHCND:USC00413591	GLEN ROSE 2 W TX US	200.9	32.23333	-97.8	19790217	201	38	51
GHCND:USC00413591	GLEN ROSE 2 W TX US	200.9	32.23333	-97.8	19790218	0	0	25
GHCND:USC00413591	GLEN ROSE 2 W TX US	200.9	32.23333	-97.8	19790219	0	0	0
GHCND:USC00413591	GLEN ROSE 2 W TX US	200.9	32.23333	-97.8	19790220	0	0	0
GHCND:USC00413591	GLEN ROSE 2 W TX US	200.9	32.23333	-97.8	19790221	0	0	0
GHCND:USC00413591	GLEN ROSE 2 W TX US	200.9	32.23333	-97.8	19790222	0	0	0
GHCND:USC00413591	GLEN ROSE 2 W TX US	200.9	32.23333	-97.8	19790223	0	0	0
GHCND:USC00413591	GLEN ROSE 2 W TX US	200.9	32.23333	-97.8	19790224	173	0	0
GHCND:USC00413591	GLEN ROSE 2 W TX US	200.9	32.23333	-97.8	19790225	0	0	0
GHCND:USC00413591	GLEN ROSE 2 W TX US	200.9	32.23333	-97.8	19790226	0	0	0
GHCND:USC00413591	GLEN ROSE 2 W TX US	200.9	32.23333	-97.8	19790227	0	0	0
GHCND:USC00413591	GLEN ROSE 2 W TX US	200.9	32.23333	-97.8	19790228	74	0	0
GHCND:USC00413591	GLEN ROSE 2 W TX US	200.9	32.23333	-97.8	19790301	0	0	0
GHCND:USC00413591	GLEN ROSE 2 W TX US	200.9	32.23333	-97.8	19790302	38	0	0
GHCND:USC00413591	GLEN ROSE 2 W TX US	200.9	32.23333	-97.8	19790303	135	0	0
GHCND:USC00413591	GLEN ROSE 2 W TX US	200.9	32.23333	-97.8	19790304	0	0	0
GHCND:USC00413591	GLEN ROSE 2 W TX US	200.9	32.23333	-97.8	19790305	0	0	0
GHCND:USC00413591	GLEN ROSE 2 W TX US	200.9	32.23333	-97.8	19790306	0	0	0
GHCND:USC00413591	GLEN ROSE 2 W TX US	200.9	32.23333	-97.8	19790307	0	0	0
GHCND:USC00413591	GLEN ROSE 2 W TX US	200.9	32.23333	-97.8	19790308	0	0	0
GHCND:USC00413591	GLEN ROSE 2 W TX US	200.9	32.23333	-97.8	19790309	0	0	0

STATION	STATION_NAME	ELEVATION	LATITUDE	LONGITUDE	DATE	PRCP	SNOW	SNWD
GHCND:USC00413591	GLEN ROSE 2 W TX US	200.9	32.23333	-97.8	19790310	0	0	0
GHCND:USC00413591	GLEN ROSE 2 W TX US	200.9	32.23333	-97.8	19790311	0	0	0
GHCND:USC00413591	GLEN ROSE 2 W TX US	200.9	32.23333	-97.8	19790312	0	0	0
GHCND:USC00413591	GLEN ROSE 2 W TX US	200.9	32.23333	-97.8	19790313	0	0	0
GHCND:USC00413591	GLEN ROSE 2 W TX US	200.9	32.23333	-97.8	19790314	0	0	0
GHCND:USC00413591	GLEN ROSE 2 W TX US	200.9	32.23333	-97.8	19790315	173	0	0
GHCND:USC00413591	GLEN ROSE 2 W TX US	200.9	32.23333	-97.8	19790316	216	0	0
GHCND:USC00413591	GLEN ROSE 2 W TX US	200.9	32.23333	-97.8	19790317	13	0	0
GHCND:USC00413591	GLEN ROSE 2 W TX US	200.9	32.23333	-97.8	19790318	216	0	0
GHCND:USC00413591	GLEN ROSE 2 W TX US	200.9	32.23333	-97.8	19790319	279	0	0
GHCND:USC00413591	GLEN ROSE 2 W TX US	200.9	32.23333	-97.8	19790320	56	0	0
GHCND:USC00413591	GLEN ROSE 2 W TX US	200.9	32.23333	-97.8	19790321	15	0	0
GHCND:USC00413591	GLEN ROSE 2 W TX US	200.9	32.23333	-97.8	19790322	79	0	0
GHCND:USC00413591	GLEN ROSE 2 W TX US	200.9	32.23333	-97.8	19790323	0	0	0
GHCND:USC00413591	GLEN ROSE 2 W TX US	200.9	32.23333	-97.8	19790324	0	0	0
GHCND:USC00413591	GLEN ROSE 2 W TX US	200.9	32.23333	-97.8	19790325	0	0	0
GHCND:USC00413591	GLEN ROSE 2 W TX US	200.9	32.23333	-97.8	19790326	18	0	0
GHCND:USC00413591	GLEN ROSE 2 W TX US	200.9	32.23333	-97.8	19790327	180	0	0
GHCND:USC00413591	GLEN ROSE 2 W TX US	200.9	32.23333	-97.8	19790328	5	0	0
GHCND:USC00413591	GLEN ROSE 2 W TX US	200.9	32.23333	-97.8	19790329	18	0	0
GHCND:USC00413591	GLEN ROSE 2 W TX US	200.9	32.23333	-97.8	19790330	287	0	0
GHCND:USC00413591	GLEN ROSE 2 W TX US	200.9	32.23333	-97.8	19790331	3	0	0
GHCND:USC00413591	GLEN ROSE 2 W TX US	200.9	32.23333	-97.8	19790401	41	0	0
GHCND:USC00413591	GLEN ROSE 2 W TX US	200.9	32.23333	-97.8	19790402	0	0	0
GHCND:USC00413591	GLEN ROSE 2 W TX US	200.9	32.23333	-97.8	19790403	5	0	0
GHCND:USC00413591	GLEN ROSE 2 W TX US	200.9	32.23333	-97.8	19790404	20	0	0
GHCND:USC00413591	GLEN ROSE 2 W TX US	200.9	32.23333	-97.8	19790405	0	0	0
GHCND:USC00413591	GLEN ROSE 2 W TX US	200.9	32.23333	-97.8	19790406	0	0	0
GHCND:USC00413591	GLEN ROSE 2 W TX US	200.9	32.23333	-97.8	19790407	0	0	0
GHCND:USC00413591	GLEN ROSE 2 W TX US	200.9	32.23333	-97.8	19790408	10	0	0
GHCND:USC00413591	GLEN ROSE 2 W TX US	200.9	32.23333	-97.8	19790409	5	0	0
GHCND:USC00413591	GLEN ROSE 2 W TX US	200.9	32.23333	-97.8	19790410	33	0	0
GHCND:USC00413591	GLEN ROSE 2 W TX US	200.9	32.23333	-97.8	19790411	147	0	0
GHCND:USC00413591	GLEN ROSE 2 W TX US	200.9	32.23333	-97.8	19790412	0	0	0
GHCND:USC00413591	GLEN ROSE 2 W TX US	200.9	32.23333	-97.8	19790413	0	0	0
GHCND:USC00413591	GLEN ROSE 2 W TX US	200.9	32.23333	-97.8	19790414	0	0	0
GHCND:USC00413591	GLEN ROSE 2 W TX US	200.9	32.23333	-97.8	19790415	0	0	0

STATION	STATION_NAME	ELEVATION	LATITUDE	LONGITUDE	DATE	PRCP	SNOW	SNWD
GHCND:USC00413591	GLEN ROSE 2 W TX US	200.9	32.23333	-97.8	19790416		0	0
GHCND:USC00413591	GLEN ROSE 2 W TX US	200.9	32.23333	-97.8	19790417		300	0
GHCND:USC00413591	GLEN ROSE 2 W TX US	200.9	32.23333	-97.8	19790418		175	0
GHCND:USC00413591	GLEN ROSE 2 W TX US	200.9	32.23333	-97.8	19790419		0	0
GHCND:USC00413591	GLEN ROSE 2 W TX US	200.9	32.23333	-97.8	19790420		5	0
GHCND:USC00413591	GLEN ROSE 2 W TX US	200.9	32.23333	-97.8	19790421		0	0
GHCND:USC00413591	GLEN ROSE 2 W TX US	200.9	32.23333	-97.8	19790422		0	0
GHCND:USC00413591	GLEN ROSE 2 W TX US	200.9	32.23333	-97.8	19790423		0	0
GHCND:USC00413591	GLEN ROSE 2 W TX US	200.9	32.23333	-97.8	19790424		0	0
GHCND:USC00413591	GLEN ROSE 2 W TX US	200.9	32.23333	-97.8	19790425		0	0
GHCND:USC00413591	GLEN ROSE 2 W TX US	200.9	32.23333	-97.8	19790426		0	0
GHCND:USC00413591	GLEN ROSE 2 W TX US	200.9	32.23333	-97.8	19790427		38	0
GHCND:USC00413591	GLEN ROSE 2 W TX US	200.9	32.23333	-97.8	19790428		5	0
GHCND:USC00413591	GLEN ROSE 2 W TX US	200.9	32.23333	-97.8	19790429		97	0
GHCND:USC00413591	GLEN ROSE 2 W TX US	200.9	32.23333	-97.8	19790430		0	0
GHCND:USC00413591	GLEN ROSE 2 W TX US	200.9	32.23333	-97.8	19790501		338	0
GHCND:USC00413591	GLEN ROSE 2 W TX US	200.9	32.23333	-97.8	19790502		5	0
GHCND:USC00413591	GLEN ROSE 2 W TX US	200.9	32.23333	-97.8	19790503		1052	0
GHCND:USC00413591	GLEN ROSE 2 W TX US	200.9	32.23333	-97.8	19790504		5	0
GHCND:USC00413591	GLEN ROSE 2 W TX US	200.9	32.23333	-97.8	19790505		0	0
GHCND:USC00413591	GLEN ROSE 2 W TX US	200.9	32.23333	-97.8	19790506		0	0
GHCND:USC00413591	GLEN ROSE 2 W TX US	200.9	32.23333	-97.8	19790507		0	0
GHCND:USC00413591	GLEN ROSE 2 W TX US	200.9	32.23333	-97.8	19790508		0	0
GHCND:USC00413591	GLEN ROSE 2 W TX US	200.9	32.23333	-97.8	19790509		0	0
GHCND:USC00413591	GLEN ROSE 2 W TX US	200.9	32.23333	-97.8	19790510		13	0
GHCND:USC00413591	GLEN ROSE 2 W TX US	200.9	32.23333	-97.8	19790511		89	0
GHCND:USC00413591	GLEN ROSE 2 W TX US	200.9	32.23333	-97.8	19790512		5	0
GHCND:USC00413591	GLEN ROSE 2 W TX US	200.9	32.23333	-97.8	19790513		0	0
GHCND:USC00413591	GLEN ROSE 2 W TX US	200.9	32.23333	-97.8	19790514		0	0
GHCND:USC00413591	GLEN ROSE 2 W TX US	200.9	32.23333	-97.8	19790515		0	0
GHCND:USC00413591	GLEN ROSE 2 W TX US	200.9	32.23333	-97.8	19790516		0	0
GHCND:USC00413591	GLEN ROSE 2 W TX US	200.9	32.23333	-97.8	19790517		0	0
GHCND:USC00413591	GLEN ROSE 2 W TX US	200.9	32.23333	-97.8	19790518		0	0
GHCND:USC00413591	GLEN ROSE 2 W TX US	200.9	32.23333	-97.8	19790519		0	0
GHCND:USC00413591	GLEN ROSE 2 W TX US	200.9	32.23333	-97.8	19790520		0	0
GHCND:USC00413591	GLEN ROSE 2 W TX US	200.9	32.23333	-97.8	19790521		0	0
GHCND:USC00413591	GLEN ROSE 2 W TX US	200.9	32.23333	-97.8	19790522		76	0

STATION	STATION_NAME	ELEVATION	LATITUDE	LONGITUDE	DATE	PRCP	SNOW	SNWD
GHCND:USC00413591	GLEN ROSE 2 W TX US	200.9	32.23333	-97.8	19790523	0	0	0
GHCND:USC00413591	GLEN ROSE 2 W TX US	200.9	32.23333	-97.8	19790524	0	0	0
GHCND:USC00413591	GLEN ROSE 2 W TX US	200.9	32.23333	-97.8	19790525	0	0	0
GHCND:USC00413591	GLEN ROSE 2 W TX US	200.9	32.23333	-97.8	19790526	0	0	0
GHCND:USC00413591	GLEN ROSE 2 W TX US	200.9	32.23333	-97.8	19790527	0	0	0
GHCND:USC00413591	GLEN ROSE 2 W TX US	200.9	32.23333	-97.8	19790528	18	0	0
GHCND:USC00413591	GLEN ROSE 2 W TX US	200.9	32.23333	-97.8	19790529	373	0	0
GHCND:USC00413591	GLEN ROSE 2 W TX US	200.9	32.23333	-97.8	19790530	5	0	0
GHCND:USC00413591	GLEN ROSE 2 W TX US	200.9	32.23333	-97.8	19790531	0	0	0
GHCND:USC00413591	GLEN ROSE 2 W TX US	200.9	32.23333	-97.8	19790601	86	0	0
GHCND:USC00413591	GLEN ROSE 2 W TX US	200.9	32.23333	-97.8	19790602	25	0	0
GHCND:USC00413591	GLEN ROSE 2 W TX US	200.9	32.23333	-97.8	19790603	0	0	0
GHCND:USC00413591	GLEN ROSE 2 W TX US	200.9	32.23333	-97.8	19790604	0	0	0
GHCND:USC00413591	GLEN ROSE 2 W TX US	200.9	32.23333	-97.8	19790605	368	0	0
GHCND:USC00413591	GLEN ROSE 2 W TX US	200.9	32.23333	-97.8	19790606	25	0	0
GHCND:USC00413591	GLEN ROSE 2 W TX US	200.9	32.23333	-97.8	19790607	0	0	0
GHCND:USC00413591	GLEN ROSE 2 W TX US	200.9	32.23333	-97.8	19790608	0	0	0
GHCND:USC00413591	GLEN ROSE 2 W TX US	200.9	32.23333	-97.8	19790609	0	0	0
GHCND:USC00413591	GLEN ROSE 2 W TX US	200.9	32.23333	-97.8	19790610	64	0	0
GHCND:USC00413591	GLEN ROSE 2 W TX US	200.9	32.23333	-97.8	19790611	0	0	0
GHCND:USC00413591	GLEN ROSE 2 W TX US	200.9	32.23333	-97.8	19790612	0	0	0
GHCND:USC00413591	GLEN ROSE 2 W TX US	200.9	32.23333	-97.8	19790613	0	0	0
GHCND:USC00413591	GLEN ROSE 2 W TX US	200.9	32.23333	-97.8	19790614	0	0	0
GHCND:USC00413591	GLEN ROSE 2 W TX US	200.9	32.23333	-97.8	19790615	0	0	0
GHCND:USC00413591	GLEN ROSE 2 W TX US	200.9	32.23333	-97.8	19790616	0	0	0
GHCND:USC00413591	GLEN ROSE 2 W TX US	200.9	32.23333	-97.8	19790617	0	0	0
GHCND:USC00413591	GLEN ROSE 2 W TX US	200.9	32.23333	-97.8	19790618	0	0	0
GHCND:USC00413591	GLEN ROSE 2 W TX US	200.9	32.23333	-97.8	19790619	0	0	0
GHCND:USC00413591	GLEN ROSE 2 W TX US	200.9	32.23333	-97.8	19790620	0	0	0
GHCND:USC00413591	GLEN ROSE 2 W TX US	200.9	32.23333	-97.8	19790621	0	0	0
GHCND:USC00413591	GLEN ROSE 2 W TX US	200.9	32.23333	-97.8	19790622	0	0	0
GHCND:USC00413591	GLEN ROSE 2 W TX US	200.9	32.23333	-97.8	19790623	0	0	0
GHCND:USC00413591	GLEN ROSE 2 W TX US	200.9	32.23333	-97.8	19790624	0	0	0
GHCND:USC00413591	GLEN ROSE 2 W TX US	200.9	32.23333	-97.8	19790625	318	0	0
GHCND:USC00413591	GLEN ROSE 2 W TX US	200.9	32.23333	-97.8	19790626	28	0	0
GHCND:USC00413591	GLEN ROSE 2 W TX US	200.9	32.23333	-97.8	19790627	0	0	0
GHCND:USC00413591	GLEN ROSE 2 W TX US	200.9	32.23333	-97.8	19790628	0	0	0

STATION	STATION_NAME	ELEVATION	LATITUDE	LONGITUDE	DATE	PRCP	SNOW	SNWD
GHCND:USC00413591	GLEN ROSE 2 W TX US	200.9	32.23333	-97.8	19790629	0	0	0
GHCND:USC00413591	GLEN ROSE 2 W TX US	200.9	32.23333	-97.8	19790630	0	0	0
GHCND:USC00413591	GLEN ROSE 2 W TX US	200.9	32.23333	-97.8	19790701	0	0	0
GHCND:USC00413591	GLEN ROSE 2 W TX US	200.9	32.23333	-97.8	19790702	0	0	0
GHCND:USC00413591	GLEN ROSE 2 W TX US	200.9	32.23333	-97.8	19790703	0	0	0
GHCND:USC00413591	GLEN ROSE 2 W TX US	200.9	32.23333	-97.8	19790704	0	0	0
GHCND:USC00413591	GLEN ROSE 2 W TX US	200.9	32.23333	-97.8	19790705	3	0	0
GHCND:USC00413591	GLEN ROSE 2 W TX US	200.9	32.23333	-97.8	19790706	140	0	0
GHCND:USC00413591	GLEN ROSE 2 W TX US	200.9	32.23333	-97.8	19790707	0	0	0
GHCND:USC00413591	GLEN ROSE 2 W TX US	200.9	32.23333	-97.8	19790708	0	0	0
GHCND:USC00413591	GLEN ROSE 2 W TX US	200.9	32.23333	-97.8	19790709	0	0	0
GHCND:USC00413591	GLEN ROSE 2 W TX US	200.9	32.23333	-97.8	19790710	0	0	0
GHCND:USC00413591	GLEN ROSE 2 W TX US	200.9	32.23333	-97.8	19790711	0	0	0
GHCND:USC00413591	GLEN ROSE 2 W TX US	200.9	32.23333	-97.8	19790712	0	0	0
GHCND:USC00413591	GLEN ROSE 2 W TX US	200.9	32.23333	-97.8	19790713	0	0	0
GHCND:USC00413591	GLEN ROSE 2 W TX US	200.9	32.23333	-97.8	19790714	0	0	0
GHCND:USC00413591	GLEN ROSE 2 W TX US	200.9	32.23333	-97.8	19790715	0	0	0
GHCND:USC00413591	GLEN ROSE 2 W TX US	200.9	32.23333	-97.8	19790716	0	0	0
GHCND:USC00413591	GLEN ROSE 2 W TX US	200.9	32.23333	-97.8	19790717	422	0	0
GHCND:USC00413591	GLEN ROSE 2 W TX US	200.9	32.23333	-97.8	19790718	0	0	0
GHCND:USC00413591	GLEN ROSE 2 W TX US	200.9	32.23333	-97.8	19790719	0	0	0
GHCND:USC00413591	GLEN ROSE 2 W TX US	200.9	32.23333	-97.8	19790720	36	0	0
GHCND:USC00413591	GLEN ROSE 2 W TX US	200.9	32.23333	-97.8	19790721	0	0	0
GHCND:USC00413591	GLEN ROSE 2 W TX US	200.9	32.23333	-97.8	19790722	0	0	0
GHCND:USC00413591	GLEN ROSE 2 W TX US	200.9	32.23333	-97.8	19790723	0	0	0
GHCND:USC00413591	GLEN ROSE 2 W TX US	200.9	32.23333	-97.8	19790724	0	0	0
GHCND:USC00413591	GLEN ROSE 2 W TX US	200.9	32.23333	-97.8	19790725	0	0	0
GHCND:USC00413591	GLEN ROSE 2 W TX US	200.9	32.23333	-97.8	19790726	0	0	0
GHCND:USC00413591	GLEN ROSE 2 W TX US	200.9	32.23333	-97.8	19790727	0	0	0
GHCND:USC00413591	GLEN ROSE 2 W TX US	200.9	32.23333	-97.8	19790728	0	0	0
GHCND:USC00413591	GLEN ROSE 2 W TX US	200.9	32.23333	-97.8	19790729	0	0	0
GHCND:USC00413591	GLEN ROSE 2 W TX US	200.9	32.23333	-97.8	19790730	0	0	0
GHCND:USC00413591	GLEN ROSE 2 W TX US	200.9	32.23333	-97.8	19790731	119	0	0
GHCND:USC00413591	GLEN ROSE 2 W TX US	200.9	32.23333	-97.8	19790801	64	0	0
GHCND:USC00413591	GLEN ROSE 2 W TX US	200.9	32.23333	-97.8	19790802	18	0	0
GHCND:USC00413591	GLEN ROSE 2 W TX US	200.9	32.23333	-97.8	19790803	10	0	0
GHCND:USC00413591	GLEN ROSE 2 W TX US	200.9	32.23333	-97.8	19790804	0	0	0



STATION	STATION_NAME	ELEVATION	LATITUDE	LONGITUDE	DATE	PRCP	SNOW	SNWD
GHCND:USC00413591	GLEN ROSE 2 W TX US	200.9	32.23333	-97.8	19790805	0	0	0
GHCND:USC00413591	GLEN ROSE 2 W TX US	200.9	32.23333	-97.8	19790806	0	0	0
GHCND:USC00413591	GLEN ROSE 2 W TX US	200.9	32.23333	-97.8	19790807	0	0	0
GHCND:USC00413591	GLEN ROSE 2 W TX US	200.9	32.23333	-97.8	19790808	0	0	0
GHCND:USC00413591	GLEN ROSE 2 W TX US	200.9	32.23333	-97.8	19790809	0	0	0
GHCND:USC00413591	GLEN ROSE 2 W TX US	200.9	32.23333	-97.8	19790810	10	0	0
GHCND:USC00413591	GLEN ROSE 2 W TX US	200.9	32.23333	-97.8	19790811	180	0	0
GHCND:USC00413591	GLEN ROSE 2 W TX US	200.9	32.23333	-97.8	19790812	0	0	0
GHCND:USC00413591	GLEN ROSE 2 W TX US	200.9	32.23333	-97.8	19790813	0	0	0
GHCND:USC00413591	GLEN ROSE 2 W TX US	200.9	32.23333	-97.8	19790814	0	0	0
GHCND:USC00413591	GLEN ROSE 2 W TX US	200.9	32.23333	-97.8	19790815	0	0	0
GHCND:USC00413591	GLEN ROSE 2 W TX US	200.9	32.23333	-97.8	19790816	0	0	0
GHCND:USC00413591	GLEN ROSE 2 W TX US	200.9	32.23333	-97.8	19790817	0	0	0
GHCND:USC00413591	GLEN ROSE 2 W TX US	200.9	32.23333	-97.8	19790818	0	0	0
GHCND:USC00413591	GLEN ROSE 2 W TX US	200.9	32.23333	-97.8	19790819	0	0	0
GHCND:USC00413591	GLEN ROSE 2 W TX US	200.9	32.23333	-97.8	19790820	0	0	0
GHCND:USC00413591	GLEN ROSE 2 W TX US	200.9	32.23333	-97.8	19790821	64	0	0
GHCND:USC00413591	GLEN ROSE 2 W TX US	200.9	32.23333	-97.8	19790822	0	0	0
GHCND:USC00413591	GLEN ROSE 2 W TX US	200.9	32.23333	-97.8	19790823	53	0	0
GHCND:USC00413591	GLEN ROSE 2 W TX US	200.9	32.23333	-97.8	19790824	0	0	0
GHCND:USC00413591	GLEN ROSE 2 W TX US	200.9	32.23333	-97.8	19790825	41	0	0
GHCND:USC00413591	GLEN ROSE 2 W TX US	200.9	32.23333	-97.8	19790826	0	0	0
GHCND:USC00413591	GLEN ROSE 2 W TX US	200.9	32.23333	-97.8	19790827	0	0	0
GHCND:USC00413591	GLEN ROSE 2 W TX US	200.9	32.23333	-97.8	19790828	0	0	0
GHCND:USC00413591	GLEN ROSE 2 W TX US	200.9	32.23333	-97.8	19790829	0	0	0
GHCND:USC00413591	GLEN ROSE 2 W TX US	200.9	32.23333	-97.8	19790830	0	0	0
GHCND:USC00413591	GLEN ROSE 2 W TX US	200.9	32.23333	-97.8	19790831	0	0	0
GHCND:USC00413591	GLEN ROSE 2 W TX US	200.9	32.23333	-97.8	19790901	0	0	0
GHCND:USC00413591	GLEN ROSE 2 W TX US	200.9	32.23333	-97.8	19790902	0	0	0
GHCND:USC00413591	GLEN ROSE 2 W TX US	200.9	32.23333	-97.8	19790903	0	0	0
GHCND:USC00413591	GLEN ROSE 2 W TX US	200.9	32.23333	-97.8	19790904	0	0	0
GHCND:USC00413591	GLEN ROSE 2 W TX US	200.9	32.23333	-97.8	19790905	0	0	0
GHCND:USC00413591	GLEN ROSE 2 W TX US	200.9	32.23333	-97.8	19790906	25	0	0
GHCND:USC00413591	GLEN ROSE 2 W TX US	200.9	32.23333	-97.8	19790907	0	0	0
GHCND:USC00413591	GLEN ROSE 2 W TX US	200.9	32.23333	-97.8	19790908	0	0	0
GHCND:USC00413591	GLEN ROSE 2 W TX US	200.9	32.23333	-97.8	19790909	0	0	0
GHCND:USC00413591	GLEN ROSE 2 W TX US	200.9	32.23333	-97.8	19790910	0	0	0

STATION	STATION_NAME	ELEVATION	LATITUDE	LONGITUDE	DATE	PRCP	SNOW	SNWD
GHCND:USC00413591	GLEN ROSE 2 W TX US	200.9	32.23333	-97.8	19790911		0	0
GHCND:USC00413591	GLEN ROSE 2 W TX US	200.9	32.23333	-97.8	19790912		0	0
GHCND:USC00413591	GLEN ROSE 2 W TX US	200.9	32.23333	-97.8	19790913		0	0
GHCND:USC00413591	GLEN ROSE 2 W TX US	200.9	32.23333	-97.8	19790914		0	0
GHCND:USC00413591	GLEN ROSE 2 W TX US	200.9	32.23333	-97.8	19790915		0	0
GHCND:USC00413591	GLEN ROSE 2 W TX US	200.9	32.23333	-97.8	19790916		0	0
GHCND:USC00413591	GLEN ROSE 2 W TX US	200.9	32.23333	-97.8	19790917		0	0
GHCND:USC00413591	GLEN ROSE 2 W TX US	200.9	32.23333	-97.8	19790918		0	0
GHCND:USC00413591	GLEN ROSE 2 W TX US	200.9	32.23333	-97.8	19790919		759	0
GHCND:USC00413591	GLEN ROSE 2 W TX US	200.9	32.23333	-97.8	19790920		69	0
GHCND:USC00413591	GLEN ROSE 2 W TX US	200.9	32.23333	-97.8	19790921		0	0
GHCND:USC00413591	GLEN ROSE 2 W TX US	200.9	32.23333	-97.8	19790922		0	0
GHCND:USC00413591	GLEN ROSE 2 W TX US	200.9	32.23333	-97.8	19790923		0	0
GHCND:USC00413591	GLEN ROSE 2 W TX US	200.9	32.23333	-97.8	19790924		0	0
GHCND:USC00413591	GLEN ROSE 2 W TX US	200.9	32.23333	-97.8	19790925		0	0
GHCND:USC00413591	GLEN ROSE 2 W TX US	200.9	32.23333	-97.8	19790926		0	0
GHCND:USC00413591	GLEN ROSE 2 W TX US	200.9	32.23333	-97.8	19790927		0	0
GHCND:USC00413591	GLEN ROSE 2 W TX US	200.9	32.23333	-97.8	19790928		0	0
GHCND:USC00413591	GLEN ROSE 2 W TX US	200.9	32.23333	-97.8	19790929		0	0
GHCND:USC00413591	GLEN ROSE 2 W TX US	200.9	32.23333	-97.8	19790930		0	0
GHCND:USC00413591	GLEN ROSE 2 W TX US	200.9	32.23333	-97.8	19791001		0	0
GHCND:USC00413591	GLEN ROSE 2 W TX US	200.9	32.23333	-97.8	19791002		0	0
GHCND:USC00413591	GLEN ROSE 2 W TX US	200.9	32.23333	-97.8	19791003		0	0
GHCND:USC00413591	GLEN ROSE 2 W TX US	200.9	32.23333	-97.8	19791004		0	0
GHCND:USC00413591	GLEN ROSE 2 W TX US	200.9	32.23333	-97.8	19791005		0	0
GHCND:USC00413591	GLEN ROSE 2 W TX US	200.9	32.23333	-97.8	19791006		0	0
GHCND:USC00413591	GLEN ROSE 2 W TX US	200.9	32.23333	-97.8	19791007		0	0
GHCND:USC00413591	GLEN ROSE 2 W TX US	200.9	32.23333	-97.8	19791008		0	0
GHCND:USC00413591	GLEN ROSE 2 W TX US	200.9	32.23333	-97.8	19791009		0	0
GHCND:USC00413591	GLEN ROSE 2 W TX US	200.9	32.23333	-97.8	19791010		0	0
GHCND:USC00413591	GLEN ROSE 2 W TX US	200.9	32.23333	-97.8	19791011		0	0
GHCND:USC00413591	GLEN ROSE 2 W TX US	200.9	32.23333	-97.8	19791012		0	0
GHCND:USC00413591	GLEN ROSE 2 W TX US	200.9	32.23333	-97.8	19791013		15	0
GHCND:USC00413591	GLEN ROSE 2 W TX US	200.9	32.23333	-97.8	19791014		0	0
GHCND:USC00413591	GLEN ROSE 2 W TX US	200.9	32.23333	-97.8	19791015		203	0
GHCND:USC00413591	GLEN ROSE 2 W TX US	200.9	32.23333	-97.8	19791016		0	0
GHCND:USC00413591	GLEN ROSE 2 W TX US	200.9	32.23333	-97.8	19791017		0	0

STATION	STATION_NAME	ELEVATION	LATITUDE	LONGITUDE	DATE	PRCP	SNOW	SNWD
GHCND:USC00413591	GLEN ROSE 2 W TX US	200.9	32.23333	-97.8	19791018		0	0
GHCND:USC00413591	GLEN ROSE 2 W TX US	200.9	32.23333	-97.8	19791019		0	0
GHCND:USC00413591	GLEN ROSE 2 W TX US	200.9	32.23333	-97.8	19791020		0	0
GHCND:USC00413591	GLEN ROSE 2 W TX US	200.9	32.23333	-97.8	19791021		0	0
GHCND:USC00413591	GLEN ROSE 2 W TX US	200.9	32.23333	-97.8	19791022		58	0
GHCND:USC00413591	GLEN ROSE 2 W TX US	200.9	32.23333	-97.8	19791023		0	0
GHCND:USC00413591	GLEN ROSE 2 W TX US	200.9	32.23333	-97.8	19791024		0	0
GHCND:USC00413591	GLEN ROSE 2 W TX US	200.9	32.23333	-97.8	19791025		0	0
GHCND:USC00413591	GLEN ROSE 2 W TX US	200.9	32.23333	-97.8	19791026		0	0
GHCND:USC00413591	GLEN ROSE 2 W TX US	200.9	32.23333	-97.8	19791027		0	0
GHCND:USC00413591	GLEN ROSE 2 W TX US	200.9	32.23333	-97.8	19791028		0	0
GHCND:USC00413591	GLEN ROSE 2 W TX US	200.9	32.23333	-97.8	19791029		0	0
GHCND:USC00413591	GLEN ROSE 2 W TX US	200.9	32.23333	-97.8	19791030		521	0
GHCND:USC00413591	GLEN ROSE 2 W TX US	200.9	32.23333	-97.8	19791031		0	0
GHCND:USC00413591	GLEN ROSE 2 W TX US	200.9	32.23333	-97.8	19791101		0	0
GHCND:USC00413591	GLEN ROSE 2 W TX US	200.9	32.23333	-97.8	19791102		0	0
GHCND:USC00413591	GLEN ROSE 2 W TX US	200.9	32.23333	-97.8	19791103		0	0
GHCND:USC00413591	GLEN ROSE 2 W TX US	200.9	32.23333	-97.8	19791104		0	0
GHCND:USC00413591	GLEN ROSE 2 W TX US	200.9	32.23333	-97.8	19791105		0	0
GHCND:USC00413591	GLEN ROSE 2 W TX US	200.9	32.23333	-97.8	19791106		0	0
GHCND:USC00413591	GLEN ROSE 2 W TX US	200.9	32.23333	-97.8	19791107		5	0
GHCND:USC00413591	GLEN ROSE 2 W TX US	200.9	32.23333	-97.8	19791108		0	0
GHCND:USC00413591	GLEN ROSE 2 W TX US	200.9	32.23333	-97.8	19791109		41	0
GHCND:USC00413591	GLEN ROSE 2 W TX US	200.9	32.23333	-97.8	19791110		0	0
GHCND:USC00413591	GLEN ROSE 2 W TX US	200.9	32.23333	-97.8	19791111		0	0
GHCND:USC00413591	GLEN ROSE 2 W TX US	200.9	32.23333	-97.8	19791112		0	0
GHCND:USC00413591	GLEN ROSE 2 W TX US	200.9	32.23333	-97.8	19791113		0	0
GHCND:USC00413591	GLEN ROSE 2 W TX US	200.9	32.23333	-97.8	19791114		0	0
GHCND:USC00413591	GLEN ROSE 2 W TX US	200.9	32.23333	-97.8	19791115		0	0
GHCND:USC00413591	GLEN ROSE 2 W TX US	200.9	32.23333	-97.8	19791116		0	0
GHCND:USC00413591	GLEN ROSE 2 W TX US	200.9	32.23333	-97.8	19791117		0	0
GHCND:USC00413591	GLEN ROSE 2 W TX US	200.9	32.23333	-97.8	19791118		0	0
GHCND:USC00413591	GLEN ROSE 2 W TX US	200.9	32.23333	-97.8	19791119		0	0
GHCND:USC00413591	GLEN ROSE 2 W TX US	200.9	32.23333	-97.8	19791120		0	0
GHCND:USC00413591	GLEN ROSE 2 W TX US	200.9	32.23333	-97.8	19791121		51	0
GHCND:USC00413591	GLEN ROSE 2 W TX US	200.9	32.23333	-97.8	19791122		0	0
GHCND:USC00413591	GLEN ROSE 2 W TX US	200.9	32.23333	-97.8	19791123		0	0

STATION	STATION_NAME	ELEVATION	LATITUDE	LONGITUDE	DATE	PRCP	SNOW	SNWD
GHCND:USC00413591	GLEN ROSE 2 W TX US	200.9	32.23333	-97.8	19791124		0	0
GHCND:USC00413591	GLEN ROSE 2 W TX US	200.9	32.23333	-97.8	19791125		5	0
GHCND:USC00413591	GLEN ROSE 2 W TX US	200.9	32.23333	-97.8	19791126		0	0
GHCND:USC00413591	GLEN ROSE 2 W TX US	200.9	32.23333	-97.8	19791127		0	0
GHCND:USC00413591	GLEN ROSE 2 W TX US	200.9	32.23333	-97.8	19791128		0	0
GHCND:USC00413591	GLEN ROSE 2 W TX US	200.9	32.23333	-97.8	19791129		0	0
GHCND:USC00413591	GLEN ROSE 2 W TX US	200.9	32.23333	-97.8	19791130		0	0
GHCND:USC00413591	GLEN ROSE 2 W TX US	200.9	32.23333	-97.8	19791201		0	0
GHCND:USC00413591	GLEN ROSE 2 W TX US	200.9	32.23333	-97.8	19791202		0	0
GHCND:USC00413591	GLEN ROSE 2 W TX US	200.9	32.23333	-97.8	19791203		0	0
GHCND:USC00413591	GLEN ROSE 2 W TX US	200.9	32.23333	-97.8	19791204		0	0
GHCND:USC00413591	GLEN ROSE 2 W TX US	200.9	32.23333	-97.8	19791205		0	0
GHCND:USC00413591	GLEN ROSE 2 W TX US	200.9	32.23333	-97.8	19791206		0	0
GHCND:USC00413591	GLEN ROSE 2 W TX US	200.9	32.23333	-97.8	19791207		0	0
GHCND:USC00413591	GLEN ROSE 2 W TX US	200.9	32.23333	-97.8	19791208		0	0
GHCND:USC00413591	GLEN ROSE 2 W TX US	200.9	32.23333	-97.8	19791209		0	0
GHCND:USC00413591	GLEN ROSE 2 W TX US	200.9	32.23333	-97.8	19791210		0	0
GHCND:USC00413591	GLEN ROSE 2 W TX US	200.9	32.23333	-97.8	19791211		0	0
GHCND:USC00413591	GLEN ROSE 2 W TX US	200.9	32.23333	-97.8	19791212		262	0
GHCND:USC00413591	GLEN ROSE 2 W TX US	200.9	32.23333	-97.8	19791213		13	0
GHCND:USC00413591	GLEN ROSE 2 W TX US	200.9	32.23333	-97.8	19791214		18	0
GHCND:USC00413591	GLEN ROSE 2 W TX US	200.9	32.23333	-97.8	19791215		5	0
GHCND:USC00413591	GLEN ROSE 2 W TX US	200.9	32.23333	-97.8	19791216		0	0
GHCND:USC00413591	GLEN ROSE 2 W TX US	200.9	32.23333	-97.8	19791217		0	0
GHCND:USC00413591	GLEN ROSE 2 W TX US	200.9	32.23333	-97.8	19791218		0	0
GHCND:USC00413591	GLEN ROSE 2 W TX US	200.9	32.23333	-97.8	19791219		0	0
GHCND:USC00413591	GLEN ROSE 2 W TX US	200.9	32.23333	-97.8	19791220		0	0
GHCND:USC00413591	GLEN ROSE 2 W TX US	200.9	32.23333	-97.8	19791221		8	0
GHCND:USC00413591	GLEN ROSE 2 W TX US	200.9	32.23333	-97.8	19791222		135	0
GHCND:USC00413591	GLEN ROSE 2 W TX US	200.9	32.23333	-97.8	19791223		330	0
GHCND:USC00413591	GLEN ROSE 2 W TX US	200.9	32.23333	-97.8	19791224		0	0
GHCND:USC00413591	GLEN ROSE 2 W TX US	200.9	32.23333	-97.8	19791225		0	0
GHCND:USC00413591	GLEN ROSE 2 W TX US	200.9	32.23333	-97.8	19791226		0	0
GHCND:USC00413591	GLEN ROSE 2 W TX US	200.9	32.23333	-97.8	19791227		0	0
GHCND:USC00413591	GLEN ROSE 2 W TX US	200.9	32.23333	-97.8	19791228		290	0
GHCND:USC00413591	GLEN ROSE 2 W TX US	200.9	32.23333	-97.8	19791229		8	0
GHCND:USC00413591	GLEN ROSE 2 W TX US	200.9	32.23333	-97.8	19791230		0	0

STATION	STATION_NAME	ELEVATION	LATITUDE	LONGITUDE	DATE	PRCP	SNOW	SNWD
GHCND:USC00413591	GLEN ROSE 2 W TX US	200.9	32.23333	-97.8	19791231	0	0	0
GHCND:USC00413591	GLEN ROSE 2 W TX US	200.9	32.23333	-97.8	19800101	0	0	0
GHCND:USC00413591	GLEN ROSE 2 W TX US	200.9	32.23333	-97.8	19800102	0	0	0
GHCND:USC00413591	GLEN ROSE 2 W TX US	200.9	32.23333	-97.8	19800103	0	0	0
GHCND:USC00413591	GLEN ROSE 2 W TX US	200.9	32.23333	-97.8	19800104	0	0	0
GHCND:USC00413591	GLEN ROSE 2 W TX US	200.9	32.23333	-97.8	19800105	0	0	0
GHCND:USC00413591	GLEN ROSE 2 W TX US	200.9	32.23333	-97.8	19800106	0	0	0
GHCND:USC00413591	GLEN ROSE 2 W TX US	200.9	32.23333	-97.8	19800107	0	0	0
GHCND:USC00413591	GLEN ROSE 2 W TX US	200.9	32.23333	-97.8	19800108	0	0	0
GHCND:USC00413591	GLEN ROSE 2 W TX US	200.9	32.23333	-97.8	19800109	0	0	0
GHCND:USC00413591	GLEN ROSE 2 W TX US	200.9	32.23333	-97.8	19800110	0	0	0
GHCND:USC00413591	GLEN ROSE 2 W TX US	200.9	32.23333	-97.8	19800111	0	0	0
GHCND:USC00413591	GLEN ROSE 2 W TX US	200.9	32.23333	-97.8	19800112	0	0	0
GHCND:USC00413591	GLEN ROSE 2 W TX US	200.9	32.23333	-97.8	19800113	0	0	0
GHCND:USC00413591	GLEN ROSE 2 W TX US	200.9	32.23333	-97.8	19800114	0	0	0
GHCND:USC00413591	GLEN ROSE 2 W TX US	200.9	32.23333	-97.8	19800115	0	0	0
GHCND:USC00413591	GLEN ROSE 2 W TX US	200.9	32.23333	-97.8	19800116	10	0	0
GHCND:USC00413591	GLEN ROSE 2 W TX US	200.9	32.23333	-97.8	19800117	0	0	0
GHCND:USC00413591	GLEN ROSE 2 W TX US	200.9	32.23333	-97.8	19800118	0	0	0
GHCND:USC00413591	GLEN ROSE 2 W TX US	200.9	32.23333	-97.8	19800119	0	0	0
GHCND:USC00413591	GLEN ROSE 2 W TX US	200.9	32.23333	-97.8	19800120	20	0	0
GHCND:USC00413591	GLEN ROSE 2 W TX US	200.9	32.23333	-97.8	19800121	38	0	0
GHCND:USC00413591	GLEN ROSE 2 W TX US	200.9	32.23333	-97.8	19800122	262	0	0
GHCND:USC00413591	GLEN ROSE 2 W TX US	200.9	32.23333	-97.8	19800123	0	0	0
GHCND:USC00413591	GLEN ROSE 2 W TX US	200.9	32.23333	-97.8	19800124	0	0	0
GHCND:USC00413591	GLEN ROSE 2 W TX US	200.9	32.23333	-97.8	19800125	0	0	0
GHCND:USC00413591	GLEN ROSE 2 W TX US	200.9	32.23333	-97.8	19800126	0	0	0
GHCND:USC00413591	GLEN ROSE 2 W TX US	200.9	32.23333	-97.8	19800127	0	0	0
GHCND:USC00413591	GLEN ROSE 2 W TX US	200.9	32.23333	-97.8	19800128	5	0	0
GHCND:USC00413591	GLEN ROSE 2 W TX US	200.9	32.23333	-97.8	19800129	28	0	0
GHCND:USC00413591	GLEN ROSE 2 W TX US	200.9	32.23333	-97.8	19800130	5	0	0
GHCND:USC00413591	GLEN ROSE 2 W TX US	200.9	32.23333	-97.8	19800131	0	0	0
GHCND:USC00413591	GLEN ROSE 2 W TX US	200.9	32.23333	-97.8	19800201	0	0	0
GHCND:USC00413591	GLEN ROSE 2 W TX US	200.9	32.23333	-97.8	19800202	3	0	0
GHCND:USC00413591	GLEN ROSE 2 W TX US	200.9	32.23333	-97.8	19800203	0	0	0
GHCND:USC00413591	GLEN ROSE 2 W TX US	200.9	32.23333	-97.8	19800204	0	0	0
GHCND:USC00413591	GLEN ROSE 2 W TX US	200.9	32.23333	-97.8	19800205	0	0	0

STATION	STATION_NAME	ELEVATION	LATITUDE	LONGITUDE	DATE	PRCP	SNOW	SNWD
GHCND:USC00413591	GLEN ROSE 2 W TX US	200.9	32.23333	-97.8	19800206	0	0	0
GHCND:USC00413591	GLEN ROSE 2 W TX US	200.9	32.23333	-97.8	19800207	0	0	0
GHCND:USC00413591	GLEN ROSE 2 W TX US	200.9	32.23333	-97.8	19800208	150	0	0
GHCND:USC00413591	GLEN ROSE 2 W TX US	200.9	32.23333	-97.8	19800209	122	38	25
GHCND:USC00413591	GLEN ROSE 2 W TX US	200.9	32.23333	-97.8	19800210	0	0	0
GHCND:USC00413591	GLEN ROSE 2 W TX US	200.9	32.23333	-97.8	19800211	0	0	0
GHCND:USC00413591	GLEN ROSE 2 W TX US	200.9	32.23333	-97.8	19800212	0	0	0
GHCND:USC00413591	GLEN ROSE 2 W TX US	200.9	32.23333	-97.8	19800213	0	0	0
GHCND:USC00413591	GLEN ROSE 2 W TX US	200.9	32.23333	-97.8	19800214	3	0	0
GHCND:USC00413591	GLEN ROSE 2 W TX US	200.9	32.23333	-97.8	19800215	0	0	0
GHCND:USC00413591	GLEN ROSE 2 W TX US	200.9	32.23333	-97.8	19800216	5	0	0
GHCND:USC00413591	GLEN ROSE 2 W TX US	200.9	32.23333	-97.8	19800217	0	0	0
GHCND:USC00413591	GLEN ROSE 2 W TX US	200.9	32.23333	-97.8	19800218	0	0	0
GHCND:USC00413591	GLEN ROSE 2 W TX US	200.9	32.23333	-97.8	19800219	0	0	0
GHCND:USC00413591	GLEN ROSE 2 W TX US	200.9	32.23333	-97.8	19800220	0	0	0
GHCND:USC00413591	GLEN ROSE 2 W TX US	200.9	32.23333	-97.8	19800221	0	0	0
GHCND:USC00413591	GLEN ROSE 2 W TX US	200.9	32.23333	-97.8	19800222	0	0	0
GHCND:USC00413591	GLEN ROSE 2 W TX US	200.9	32.23333	-97.8	19800223	0	0	0
GHCND:USC00413591	GLEN ROSE 2 W TX US	200.9	32.23333	-97.8	19800224	0	0	0
GHCND:USC00413591	GLEN ROSE 2 W TX US	200.9	32.23333	-97.8	19800225	0	0	0
GHCND:USC00413591	GLEN ROSE 2 W TX US	200.9	32.23333	-97.8	19800226	0	0	0
GHCND:USC00413591	GLEN ROSE 2 W TX US	200.9	32.23333	-97.8	19800227	0	0	0
GHCND:USC00413591	GLEN ROSE 2 W TX US	200.9	32.23333	-97.8	19800228	0	0	0
GHCND:USC00413591	GLEN ROSE 2 W TX US	200.9	32.23333	-97.8	19800229	0	0	0
GHCND:USC00413591	GLEN ROSE 2 W TX US	200.9	32.23333	-97.8	19800301	0	0	0
GHCND:USC00413591	GLEN ROSE 2 W TX US	200.9	32.23333	-97.8	19800302	0	0	0
GHCND:USC00413591	GLEN ROSE 2 W TX US	200.9	32.23333	-97.8	19800303	0	0	0
GHCND:USC00413591	GLEN ROSE 2 W TX US	200.9	32.23333	-97.8	19800304	0	0	0
GHCND:USC00413591	GLEN ROSE 2 W TX US	200.9	32.23333	-97.8	19800305	0	0	0
GHCND:USC00413591	GLEN ROSE 2 W TX US	200.9	32.23333	-97.8	19800306	0	0	0
GHCND:USC00413591	GLEN ROSE 2 W TX US	200.9	32.23333	-97.8	19800307	0	0	0
GHCND:USC00413591	GLEN ROSE 2 W TX US	200.9	32.23333	-97.8	19800308	0	0	0
GHCND:USC00413591	GLEN ROSE 2 W TX US	200.9	32.23333	-97.8	19800309	0	0	0
GHCND:USC00413591	GLEN ROSE 2 W TX US	200.9	32.23333	-97.8	19800310	0	0	0
GHCND:USC00413591	GLEN ROSE 2 W TX US	200.9	32.23333	-97.8	19800311	0	0	0
GHCND:USC00413591	GLEN ROSE 2 W TX US	200.9	32.23333	-97.8	19800312	56	0	0
GHCND:USC00413591	GLEN ROSE 2 W TX US	200.9	32.23333	-97.8	19800313	0	0	0

STATION	STATION_NAME	ELEVATION	LATITUDE	LONGITUDE	DATE	PRCP	SNOW	SNWD	
GHCND:USC00413591	GLEN ROSE 2 W TX US	200.9	32.23333	-97.8	19800314		0	0	0
GHCND:USC00413591	GLEN ROSE 2 W TX US	200.9	32.23333	-97.8	19800315		0	0	0
GHCND:USC00413591	GLEN ROSE 2 W TX US	200.9	32.23333	-97.8	19800316		5	0	0
GHCND:USC00413591	GLEN ROSE 2 W TX US	200.9	32.23333	-97.8	19800317		0	0	0
GHCND:USC00413591	GLEN ROSE 2 W TX US	200.9	32.23333	-97.8	19800318		0	0	0
GHCND:USC00413591	GLEN ROSE 2 W TX US	200.9	32.23333	-97.8	19800319		0	0	0
GHCND:USC00413591	GLEN ROSE 2 W TX US	200.9	32.23333	-97.8	19800320		0	0	0
GHCND:USC00413591	GLEN ROSE 2 W TX US	200.9	32.23333	-97.8	19800321		0	0	0
GHCND:USC00413591	GLEN ROSE 2 W TX US	200.9	32.23333	-97.8	19800322		0	0	0
GHCND:USC00413591	GLEN ROSE 2 W TX US	200.9	32.23333	-97.8	19800323		18	0	0
GHCND:USC00413591	GLEN ROSE 2 W TX US	200.9	32.23333	-97.8	19800324		0	0	0
GHCND:USC00413591	GLEN ROSE 2 W TX US	200.9	32.23333	-97.8	19800325		38	0	0
GHCND:USC00413591	GLEN ROSE 2 W TX US	200.9	32.23333	-97.8	19800326		0	0	0
GHCND:USC00413591	GLEN ROSE 2 W TX US	200.9	32.23333	-97.8	19800327		142	0	0
GHCND:USC00413591	GLEN ROSE 2 W TX US	200.9	32.23333	-97.8	19800328		152	0	0
GHCND:USC00413591	GLEN ROSE 2 W TX US	200.9	32.23333	-97.8	19800329		28	0	0
GHCND:USC00413591	GLEN ROSE 2 W TX US	200.9	32.23333	-97.8	19800330		0	0	0
GHCND:USC00413591	GLEN ROSE 2 W TX US	200.9	32.23333	-97.8	19800331		0	0	0
GHCND:USC00413591	GLEN ROSE 2 W TX US	200.9	32.23333	-97.8	19800401		0	0	0
GHCND:USC00413591	GLEN ROSE 2 W TX US	200.9	32.23333	-97.8	19800402		0	0	0
GHCND:USC00413591	GLEN ROSE 2 W TX US	200.9	32.23333	-97.8	19800403		0	0	0
GHCND:USC00413591	GLEN ROSE 2 W TX US	200.9	32.23333	-97.8	19800404		94	0	0
GHCND:USC00413591	GLEN ROSE 2 W TX US	200.9	32.23333	-97.8	19800405		0	0	0
GHCND:USC00413591	GLEN ROSE 2 W TX US	200.9	32.23333	-97.8	19800406		0	0	0
GHCND:USC00413591	GLEN ROSE 2 W TX US	200.9	32.23333	-97.8	19800407		0	0	0
GHCND:USC00413591	GLEN ROSE 2 W TX US	200.9	32.23333	-97.8	19800408		0	0	0
GHCND:USC00413591	GLEN ROSE 2 W TX US	200.9	32.23333	-97.8	19800409		0	0	0
GHCND:USC00413591	GLEN ROSE 2 W TX US	200.9	32.23333	-97.8	19800410		0	0	0
GHCND:USC00413591	GLEN ROSE 2 W TX US	200.9	32.23333	-97.8	19800411		0	0	0
GHCND:USC00413591	GLEN ROSE 2 W TX US	200.9	32.23333	-97.8	19800412		211	0	0
GHCND:USC00413591	GLEN ROSE 2 W TX US	200.9	32.23333	-97.8	19800413		264	0	0
GHCND:USC00413591	GLEN ROSE 2 W TX US	200.9	32.23333	-97.8	19800414		0	0	0
GHCND:USC00413591	GLEN ROSE 2 W TX US	200.9	32.23333	-97.8	19800415		0	0	0
GHCND:USC00413591	GLEN ROSE 2 W TX US	200.9	32.23333	-97.8	19800416		0	0	0
GHCND:USC00413591	GLEN ROSE 2 W TX US	200.9	32.23333	-97.8	19800417		0	0	0
GHCND:USC00413591	GLEN ROSE 2 W TX US	200.9	32.23333	-97.8	19800418		0	0	0
GHCND:USC00413591	GLEN ROSE 2 W TX US	200.9	32.23333	-97.8	19800419		0	0	0

STATION	STATION_NAME	ELEVATION	LATITUDE	LONGITUDE	DATE	PRCP	SNOW	SNWD
GHCND:USC00413591	GLEN ROSE 2 W TX US	200.9	32.23333	-97.8	19800420	0	0	0
GHCND:USC00413591	GLEN ROSE 2 W TX US	200.9	32.23333	-97.8	19800421	0	0	0
GHCND:USC00413591	GLEN ROSE 2 W TX US	200.9	32.23333	-97.8	19800422	0	0	0
GHCND:USC00413591	GLEN ROSE 2 W TX US	200.9	32.23333	-97.8	19800423	0	0	0
GHCND:USC00413591	GLEN ROSE 2 W TX US	200.9	32.23333	-97.8	19800424	13	0	0
GHCND:USC00413591	GLEN ROSE 2 W TX US	200.9	32.23333	-97.8	19800425	274	0	0
GHCND:USC00413591	GLEN ROSE 2 W TX US	200.9	32.23333	-97.8	19800426	0	0	0
GHCND:USC00413591	GLEN ROSE 2 W TX US	200.9	32.23333	-97.8	19800427	0	0	0
GHCND:USC00413591	GLEN ROSE 2 W TX US	200.9	32.23333	-97.8	19800428	0	0	0
GHCND:USC00413591	GLEN ROSE 2 W TX US	200.9	32.23333	-97.8	19800429	0	0	0
GHCND:USC00413591	GLEN ROSE 2 W TX US	200.9	32.23333	-97.8	19800430	0	0	0
GHCND:USC00413591	GLEN ROSE 2 W TX US	200.9	32.23333	-97.8	19800501	38	0	0
GHCND:USC00413591	GLEN ROSE 2 W TX US	200.9	32.23333	-97.8	19800502	117	0	0
GHCND:USC00413591	GLEN ROSE 2 W TX US	200.9	32.23333	-97.8	19800503	0	0	0
GHCND:USC00413591	GLEN ROSE 2 W TX US	200.9	32.23333	-97.8	19800504	0	0	0
GHCND:USC00413591	GLEN ROSE 2 W TX US	200.9	32.23333	-97.8	19800505	0	0	0
GHCND:USC00413591	GLEN ROSE 2 W TX US	200.9	32.23333	-97.8	19800506	8	0	0
GHCND:USC00413591	GLEN ROSE 2 W TX US	200.9	32.23333	-97.8	19800507	378	0	0
GHCND:USC00413591	GLEN ROSE 2 W TX US	200.9	32.23333	-97.8	19800508	183	0	0
GHCND:USC00413591	GLEN ROSE 2 W TX US	200.9	32.23333	-97.8	19800509	0	0	0
GHCND:USC00413591	GLEN ROSE 2 W TX US	200.9	32.23333	-97.8	19800510	0	0	0
GHCND:USC00413591	GLEN ROSE 2 W TX US	200.9	32.23333	-97.8	19800511	0	0	0
GHCND:USC00413591	GLEN ROSE 2 W TX US	200.9	32.23333	-97.8	19800512	76	0	0
GHCND:USC00413591	GLEN ROSE 2 W TX US	200.9	32.23333	-97.8	19800513	28	0	0
GHCND:USC00413591	GLEN ROSE 2 W TX US	200.9	32.23333	-97.8	19800514	76	0	0
GHCND:USC00413591	GLEN ROSE 2 W TX US	200.9	32.23333	-97.8	19800515	754	0	0
GHCND:USC00413591	GLEN ROSE 2 W TX US	200.9	32.23333	-97.8	19800516	0	0	0
GHCND:USC00413591	GLEN ROSE 2 W TX US	200.9	32.23333	-97.8	19800517	0	0	0
GHCND:USC00413591	GLEN ROSE 2 W TX US	200.9	32.23333	-97.8	19800518	0	0	0
GHCND:USC00413591	GLEN ROSE 2 W TX US	200.9	32.23333	-97.8	19800519	0	0	0
GHCND:USC00413591	GLEN ROSE 2 W TX US	200.9	32.23333	-97.8	19800520	0	0	0
GHCND:USC00413591	GLEN ROSE 2 W TX US	200.9	32.23333	-97.8	19800521	107	0	0
GHCND:USC00413591	GLEN ROSE 2 W TX US	200.9	32.23333	-97.8	19800522	0	0	0
GHCND:USC00413591	GLEN ROSE 2 W TX US	200.9	32.23333	-97.8	19800523	0	0	0
GHCND:USC00413591	GLEN ROSE 2 W TX US	200.9	32.23333	-97.8	19800524	0	0	0
GHCND:USC00413591	GLEN ROSE 2 W TX US	200.9	32.23333	-97.8	19800525	0	0	0
GHCND:USC00413591	GLEN ROSE 2 W TX US	200.9	32.23333	-97.8	19800526	0	0	0



STATION	STATION_NAME	ELEVATION	LATITUDE	LONGITUDE	DATE	PRCP	SNOW	SNWD
GHCND:USC00413591	GLEN ROSE 2 W TX US	200.9	32.23333	-97.8	19800527		0	0
GHCND:USC00413591	GLEN ROSE 2 W TX US	200.9	32.23333	-97.8	19800528		13	0
GHCND:USC00413591	GLEN ROSE 2 W TX US	200.9	32.23333	-97.8	19800529		0	0
GHCND:USC00413591	GLEN ROSE 2 W TX US	200.9	32.23333	-97.8	19800530		0	0
GHCND:USC00413591	GLEN ROSE 2 W TX US	200.9	32.23333	-97.8	19800531		0	0
GHCND:USC00413591	GLEN ROSE 2 W TX US	200.9	32.23333	-97.8	19800601		0	0
GHCND:USC00413591	GLEN ROSE 2 W TX US	200.9	32.23333	-97.8	19800602		0	0
GHCND:USC00413591	GLEN ROSE 2 W TX US	200.9	32.23333	-97.8	19800603		0	0
GHCND:USC00413591	GLEN ROSE 2 W TX US	200.9	32.23333	-97.8	19800604		0	0
GHCND:USC00413591	GLEN ROSE 2 W TX US	200.9	32.23333	-97.8	19800605		0	0
GHCND:USC00413591	GLEN ROSE 2 W TX US	200.9	32.23333	-97.8	19800606		0	0
GHCND:USC00413591	GLEN ROSE 2 W TX US	200.9	32.23333	-97.8	19800607		0	0
GHCND:USC00413591	GLEN ROSE 2 W TX US	200.9	32.23333	-97.8	19800608		0	0
GHCND:USC00413591	GLEN ROSE 2 W TX US	200.9	32.23333	-97.8	19800609		259	0
GHCND:USC00413591	GLEN ROSE 2 W TX US	200.9	32.23333	-97.8	19800610		0	0
GHCND:USC00413591	GLEN ROSE 2 W TX US	200.9	32.23333	-97.8	19800611		0	0
GHCND:USC00413591	GLEN ROSE 2 W TX US	200.9	32.23333	-97.8	19800612		0	0
GHCND:USC00413591	GLEN ROSE 2 W TX US	200.9	32.23333	-97.8	19800613		0	0
GHCND:USC00413591	GLEN ROSE 2 W TX US	200.9	32.23333	-97.8	19800614		0	0
GHCND:USC00413591	GLEN ROSE 2 W TX US	200.9	32.23333	-97.8	19800615		0	0
GHCND:USC00413591	GLEN ROSE 2 W TX US	200.9	32.23333	-97.8	19800616		0	0
GHCND:USC00413591	GLEN ROSE 2 W TX US	200.9	32.23333	-97.8	19800617		0	0
GHCND:USC00413591	GLEN ROSE 2 W TX US	200.9	32.23333	-97.8	19800618		0	0
GHCND:USC00413591	GLEN ROSE 2 W TX US	200.9	32.23333	-97.8	19800619		0	0
GHCND:USC00413591	GLEN ROSE 2 W TX US	200.9	32.23333	-97.8	19800620		0	0
GHCND:USC00413591	GLEN ROSE 2 W TX US	200.9	32.23333	-97.8	19800621		38	0
GHCND:USC00413591	GLEN ROSE 2 W TX US	200.9	32.23333	-97.8	19800622		0	0
GHCND:USC00413591	GLEN ROSE 2 W TX US	200.9	32.23333	-97.8	19800623		0	0
GHCND:USC00413591	GLEN ROSE 2 W TX US	200.9	32.23333	-97.8	19800624		0	0
GHCND:USC00413591	GLEN ROSE 2 W TX US	200.9	32.23333	-97.8	19800625		0	0
GHCND:USC00413591	GLEN ROSE 2 W TX US	200.9	32.23333	-97.8	19800626		0	0
GHCND:USC00413591	GLEN ROSE 2 W TX US	200.9	32.23333	-97.8	19800627		0	0
GHCND:USC00413591	GLEN ROSE 2 W TX US	200.9	32.23333	-97.8	19800628		0	0
GHCND:USC00413591	GLEN ROSE 2 W TX US	200.9	32.23333	-97.8	19800629		0	0
GHCND:USC00413591	GLEN ROSE 2 W TX US	200.9	32.23333	-97.8	19800630		0	0
GHCND:USC00413591	GLEN ROSE 2 W TX US	200.9	32.23333	-97.8	19800701		0	0
GHCND:USC00413591	GLEN ROSE 2 W TX US	200.9	32.23333	-97.8	19800702		0	0

STATION	STATION_NAME	ELEVATION	LATITUDE	LONGITUDE	DATE	PRCP	SNOW	SNWD
GHCND:USC00413591	GLEN ROSE 2 W TX US	200.9	32.23333	-97.8	19800703	0	0	0
GHCND:USC00413591	GLEN ROSE 2 W TX US	200.9	32.23333	-97.8	19800704	0	0	0
GHCND:USC00413591	GLEN ROSE 2 W TX US	200.9	32.23333	-97.8	19800705	0	0	0
GHCND:USC00413591	GLEN ROSE 2 W TX US	200.9	32.23333	-97.8	19800706	0	0	0
GHCND:USC00413591	GLEN ROSE 2 W TX US	200.9	32.23333	-97.8	19800707	0	0	0
GHCND:USC00413591	GLEN ROSE 2 W TX US	200.9	32.23333	-97.8	19800708	0	0	0
GHCND:USC00413591	GLEN ROSE 2 W TX US	200.9	32.23333	-97.8	19800709	0	0	0
GHCND:USC00413591	GLEN ROSE 2 W TX US	200.9	32.23333	-97.8	19800710	0	0	0
GHCND:USC00413591	GLEN ROSE 2 W TX US	200.9	32.23333	-97.8	19800711	0	0	0
GHCND:USC00413591	GLEN ROSE 2 W TX US	200.9	32.23333	-97.8	19800712	0	0	0
GHCND:USC00413591	GLEN ROSE 2 W TX US	200.9	32.23333	-97.8	19800713	0	0	0
GHCND:USC00413591	GLEN ROSE 2 W TX US	200.9	32.23333	-97.8	19800714	0	0	0
GHCND:USC00413591	GLEN ROSE 2 W TX US	200.9	32.23333	-97.8	19800715	0	0	0
GHCND:USC00413591	GLEN ROSE 2 W TX US	200.9	32.23333	-97.8	19800716	0	0	0
GHCND:USC00413591	GLEN ROSE 2 W TX US	200.9	32.23333	-97.8	19800717	0	0	0
GHCND:USC00413591	GLEN ROSE 2 W TX US	200.9	32.23333	-97.8	19800718	0	0	0
GHCND:USC00413591	GLEN ROSE 2 W TX US	200.9	32.23333	-97.8	19800719	0	0	0
GHCND:USC00413591	GLEN ROSE 2 W TX US	200.9	32.23333	-97.8	19800720	0	0	0
GHCND:USC00413591	GLEN ROSE 2 W TX US	200.9	32.23333	-97.8	19800721	0	0	0
GHCND:USC00413591	GLEN ROSE 2 W TX US	200.9	32.23333	-97.8	19800722	0	0	0
GHCND:USC00413591	GLEN ROSE 2 W TX US	200.9	32.23333	-97.8	19800723	0	0	0
GHCND:USC00413591	GLEN ROSE 2 W TX US	200.9	32.23333	-97.8	19800724	0	0	0
GHCND:USC00413591	GLEN ROSE 2 W TX US	200.9	32.23333	-97.8	19800725	0	0	0
GHCND:USC00413591	GLEN ROSE 2 W TX US	200.9	32.23333	-97.8	19800726	0	0	0
GHCND:USC00413591	GLEN ROSE 2 W TX US	200.9	32.23333	-97.8	19800727	0	38	0
GHCND:USC00413591	GLEN ROSE 2 W TX US	200.9	32.23333	-97.8	19800728	0	13	0
GHCND:USC00413591	GLEN ROSE 2 W TX US	200.9	32.23333	-97.8	19800729	0	0	0
GHCND:USC00413591	GLEN ROSE 2 W TX US	200.9	32.23333	-97.8	19800730	0	0	0
GHCND:USC00413591	GLEN ROSE 2 W TX US	200.9	32.23333	-97.8	19800731	0	0	0
GHCND:USC00413591	GLEN ROSE 2 W TX US	200.9	32.23333	-97.8	19800801	0	0	0
GHCND:USC00413591	GLEN ROSE 2 W TX US	200.9	32.23333	-97.8	19800802	0	0	0
GHCND:USC00413591	GLEN ROSE 2 W TX US	200.9	32.23333	-97.8	19800803	0	0	0
GHCND:USC00413591	GLEN ROSE 2 W TX US	200.9	32.23333	-97.8	19800804	0	13	0
GHCND:USC00413591	GLEN ROSE 2 W TX US	200.9	32.23333	-97.8	19800805	0	0	0
GHCND:USC00413591	GLEN ROSE 2 W TX US	200.9	32.23333	-97.8	19800806	0	0	0
GHCND:USC00413591	GLEN ROSE 2 W TX US	200.9	32.23333	-97.8	19800807	0	0	0
GHCND:USC00413591	GLEN ROSE 2 W TX US	200.9	32.23333	-97.8	19800808	0	0	0

STATION	STATION_NAME	ELEVATION	LATITUDE	LONGITUDE	DATE	PRCP	SNOW	SNWD
GHCND:USC00413591	GLEN ROSE 2 W TX US	200.9	32.23333	-97.8	19800809	0	0	0
GHCND:USC00413591	GLEN ROSE 2 W TX US	200.9	32.23333	-97.8	19800810	0	0	0
GHCND:USC00413591	GLEN ROSE 2 W TX US	200.9	32.23333	-97.8	19800811	0	0	0
GHCND:USC00413591	GLEN ROSE 2 W TX US	200.9	32.23333	-97.8	19800812	0	0	0
GHCND:USC00413591	GLEN ROSE 2 W TX US	200.9	32.23333	-97.8	19800813	0	0	0
GHCND:USC00413591	GLEN ROSE 2 W TX US	200.9	32.23333	-97.8	19800814	0	0	0
GHCND:USC00413591	GLEN ROSE 2 W TX US	200.9	32.23333	-97.8	19800815	0	0	0
GHCND:USC00413591	GLEN ROSE 2 W TX US	200.9	32.23333	-97.8	19800816	0	0	0
GHCND:USC00413591	GLEN ROSE 2 W TX US	200.9	32.23333	-97.8	19800817	0	0	0
GHCND:USC00413591	GLEN ROSE 2 W TX US	200.9	32.23333	-97.8	19800818	0	0	0
GHCND:USC00413591	GLEN ROSE 2 W TX US	200.9	32.23333	-97.8	19800819	0	0	0
GHCND:USC00413591	GLEN ROSE 2 W TX US	200.9	32.23333	-97.8	19800820	0	0	0
GHCND:USC00413591	GLEN ROSE 2 W TX US	200.9	32.23333	-97.8	19800821	0	0	0
GHCND:USC00413591	GLEN ROSE 2 W TX US	200.9	32.23333	-97.8	19800822	0	0	0
GHCND:USC00413591	GLEN ROSE 2 W TX US	200.9	32.23333	-97.8	19800823	0	0	0
GHCND:USC00413591	GLEN ROSE 2 W TX US	200.9	32.23333	-97.8	19800824	0	0	0
GHCND:USC00413591	GLEN ROSE 2 W TX US	200.9	32.23333	-97.8	19800825	0	0	0
GHCND:USC00413591	GLEN ROSE 2 W TX US	200.9	32.23333	-97.8	19800826	0	0	0
GHCND:USC00413591	GLEN ROSE 2 W TX US	200.9	32.23333	-97.8	19800827	0	0	0
GHCND:USC00413591	GLEN ROSE 2 W TX US	200.9	32.23333	-97.8	19800828	132	0	0
GHCND:USC00413591	GLEN ROSE 2 W TX US	200.9	32.23333	-97.8	19800829	10	0	0
GHCND:USC00413591	GLEN ROSE 2 W TX US	200.9	32.23333	-97.8	19800830	0	0	0
GHCND:USC00413591	GLEN ROSE 2 W TX US	200.9	32.23333	-97.8	19800831	0	0	0
GHCND:USC00413591	GLEN ROSE 2 W TX US	200.9	32.23333	-97.8	19800901	0	0	0
GHCND:USC00413591	GLEN ROSE 2 W TX US	200.9	32.23333	-97.8	19800902	0	0	0
GHCND:USC00413591	GLEN ROSE 2 W TX US	200.9	32.23333	-97.8	19800903	0	0	0
GHCND:USC00413591	GLEN ROSE 2 W TX US	200.9	32.23333	-97.8	19800904	0	0	0
GHCND:USC00413591	GLEN ROSE 2 W TX US	200.9	32.23333	-97.8	19800905	0	0	0
GHCND:USC00413591	GLEN ROSE 2 W TX US	200.9	32.23333	-97.8	19800906	41	0	0
GHCND:USC00413591	GLEN ROSE 2 W TX US	200.9	32.23333	-97.8	19800907	137	0	0
GHCND:USC00413591	GLEN ROSE 2 W TX US	200.9	32.23333	-97.8	19800908	439	0	0
GHCND:USC00413591	GLEN ROSE 2 W TX US	200.9	32.23333	-97.8	19800909	61	0	0
GHCND:USC00413591	GLEN ROSE 2 W TX US	200.9	32.23333	-97.8	19800910	0	0	0
GHCND:USC00413591	GLEN ROSE 2 W TX US	200.9	32.23333	-97.8	19800911	0	0	0
GHCND:USC00413591	GLEN ROSE 2 W TX US	200.9	32.23333	-97.8	19800912	0	0	0
GHCND:USC00413591	GLEN ROSE 2 W TX US	200.9	32.23333	-97.8	19800913	0	0	0
GHCND:USC00413591	GLEN ROSE 2 W TX US	200.9	32.23333	-97.8	19800914	0	0	0

STATION	STATION_NAME	ELEVATION	LATITUDE	LONGITUDE	DATE	PRCP	SNOW	SNWD
GHCND:USC00413591	GLEN ROSE 2 W TX US	200.9	32.23333	-97.8	19800915	0	0	0
GHCND:USC00413591	GLEN ROSE 2 W TX US	200.9	32.23333	-97.8	19800916	0	0	0
GHCND:USC00413591	GLEN ROSE 2 W TX US	200.9	32.23333	-97.8	19800917	0	0	0
GHCND:USC00413591	GLEN ROSE 2 W TX US	200.9	32.23333	-97.8	19800918	0	0	0
GHCND:USC00413591	GLEN ROSE 2 W TX US	200.9	32.23333	-97.8	19800919	0	0	0
GHCND:USC00413591	GLEN ROSE 2 W TX US	200.9	32.23333	-97.8	19800920	0	0	0
GHCND:USC00413591	GLEN ROSE 2 W TX US	200.9	32.23333	-97.8	19800921	0	0	0
GHCND:USC00413591	GLEN ROSE 2 W TX US	200.9	32.23333	-97.8	19800922	0	0	0
GHCND:USC00413591	GLEN ROSE 2 W TX US	200.9	32.23333	-97.8	19800923	0	0	0
GHCND:USC00413591	GLEN ROSE 2 W TX US	200.9	32.23333	-97.8	19800924	0	0	0
GHCND:USC00413591	GLEN ROSE 2 W TX US	200.9	32.23333	-97.8	19800925	64	0	0
GHCND:USC00413591	GLEN ROSE 2 W TX US	200.9	32.23333	-97.8	19800926	109	0	0
GHCND:USC00413591	GLEN ROSE 2 W TX US	200.9	32.23333	-97.8	19800927	262	0	0
GHCND:USC00413591	GLEN ROSE 2 W TX US	200.9	32.23333	-97.8	19800928	15	0	0
GHCND:USC00413591	GLEN ROSE 2 W TX US	200.9	32.23333	-97.8	19800929	333	0	0
GHCND:USC00413591	GLEN ROSE 2 W TX US	200.9	32.23333	-97.8	19800930	5	0	0
GHCND:USC00413591	GLEN ROSE 2 W TX US	200.9	32.23333	-97.8	19801001	0	0	0
GHCND:USC00413591	GLEN ROSE 2 W TX US	200.9	32.23333	-97.8	19801002	0	0	0
GHCND:USC00413591	GLEN ROSE 2 W TX US	200.9	32.23333	-97.8	19801003	0	0	0
GHCND:USC00413591	GLEN ROSE 2 W TX US	200.9	32.23333	-97.8	19801004	0	0	0
GHCND:USC00413591	GLEN ROSE 2 W TX US	200.9	32.23333	-97.8	19801005	0	0	0
GHCND:USC00413591	GLEN ROSE 2 W TX US	200.9	32.23333	-97.8	19801006	0	0	0
GHCND:USC00413591	GLEN ROSE 2 W TX US	200.9	32.23333	-97.8	19801007	0	0	0
GHCND:USC00413591	GLEN ROSE 2 W TX US	200.9	32.23333	-97.8	19801008	0	0	0
GHCND:USC00413591	GLEN ROSE 2 W TX US	200.9	32.23333	-97.8	19801009	0	0	0
GHCND:USC00413591	GLEN ROSE 2 W TX US	200.9	32.23333	-97.8	19801010	0	0	0
GHCND:USC00413591	GLEN ROSE 2 W TX US	200.9	32.23333	-97.8	19801011	0	0	0
GHCND:USC00413591	GLEN ROSE 2 W TX US	200.9	32.23333	-97.8	19801012	0	0	0
GHCND:USC00413591	GLEN ROSE 2 W TX US	200.9	32.23333	-97.8	19801013	0	0	0
GHCND:USC00413591	GLEN ROSE 2 W TX US	200.9	32.23333	-97.8	19801014	0	0	0
GHCND:USC00413591	GLEN ROSE 2 W TX US	200.9	32.23333	-97.8	19801015	0	0	0
GHCND:USC00413591	GLEN ROSE 2 W TX US	200.9	32.23333	-97.8	19801016	0	0	0
GHCND:USC00413591	GLEN ROSE 2 W TX US	200.9	32.23333	-97.8	19801017	10	0	0
GHCND:USC00413591	GLEN ROSE 2 W TX US	200.9	32.23333	-97.8	19801018	28	0	0
GHCND:USC00413591	GLEN ROSE 2 W TX US	200.9	32.23333	-97.8	19801019	0	0	0
GHCND:USC00413591	GLEN ROSE 2 W TX US	200.9	32.23333	-97.8	19801020	0	0	0
GHCND:USC00413591	GLEN ROSE 2 W TX US	200.9	32.23333	-97.8	19801021	0	0	0

STATION	STATION_NAME	ELEVATION	LATITUDE	LONGITUDE	DATE	PRCP	SNOW	SNWD
GHCND:USC00413591	GLEN ROSE 2 W TX US	200.9	32.23333	-97.8	19801022		0	0
GHCND:USC00413591	GLEN ROSE 2 W TX US	200.9	32.23333	-97.8	19801023		36	0
GHCND:USC00413591	GLEN ROSE 2 W TX US	200.9	32.23333	-97.8	19801024		0	0
GHCND:USC00413591	GLEN ROSE 2 W TX US	200.9	32.23333	-97.8	19801025		0	0
GHCND:USC00413591	GLEN ROSE 2 W TX US	200.9	32.23333	-97.8	19801026		0	0
GHCND:USC00413591	GLEN ROSE 2 W TX US	200.9	32.23333	-97.8	19801027		0	0
GHCND:USC00413591	GLEN ROSE 2 W TX US	200.9	32.23333	-97.8	19801028		0	0
GHCND:USC00413591	GLEN ROSE 2 W TX US	200.9	32.23333	-97.8	19801029		0	0
GHCND:USC00413591	GLEN ROSE 2 W TX US	200.9	32.23333	-97.8	19801030		0	0
GHCND:USC00413591	GLEN ROSE 2 W TX US	200.9	32.23333	-97.8	19801031		0	0
GHCND:USC00413591	GLEN ROSE 2 W TX US	200.9	32.23333	-97.8	19801101		0	0
GHCND:USC00413591	GLEN ROSE 2 W TX US	200.9	32.23333	-97.8	19801102		0	0
GHCND:USC00413591	GLEN ROSE 2 W TX US	200.9	32.23333	-97.8	19801103		0	0
GHCND:USC00413591	GLEN ROSE 2 W TX US	200.9	32.23333	-97.8	19801104		0	0
GHCND:USC00413591	GLEN ROSE 2 W TX US	200.9	32.23333	-97.8	19801105		0	0
GHCND:USC00413591	GLEN ROSE 2 W TX US	200.9	32.23333	-97.8	19801106		0	0
GHCND:USC00413591	GLEN ROSE 2 W TX US	200.9	32.23333	-97.8	19801107		0	0
GHCND:USC00413591	GLEN ROSE 2 W TX US	200.9	32.23333	-97.8	19801108		0	0
GHCND:USC00413591	GLEN ROSE 2 W TX US	200.9	32.23333	-97.8	19801109		0	0
GHCND:USC00413591	GLEN ROSE 2 W TX US	200.9	32.23333	-97.8	19801110		0	0
GHCND:USC00413591	GLEN ROSE 2 W TX US	200.9	32.23333	-97.8	19801111		0	0
GHCND:USC00413591	GLEN ROSE 2 W TX US	200.9	32.23333	-97.8	19801112		0	0
GHCND:USC00413591	GLEN ROSE 2 W TX US	200.9	32.23333	-97.8	19801113		0	0
GHCND:USC00413591	GLEN ROSE 2 W TX US	200.9	32.23333	-97.8	19801114		0	0
GHCND:USC00413591	GLEN ROSE 2 W TX US	200.9	32.23333	-97.8	19801115		0	0
GHCND:USC00413591	GLEN ROSE 2 W TX US	200.9	32.23333	-97.8	19801116		290	0
GHCND:USC00413591	GLEN ROSE 2 W TX US	200.9	32.23333	-97.8	19801117		51	0
GHCND:USC00413591	GLEN ROSE 2 W TX US	200.9	32.23333	-97.8	19801118		0	0
GHCND:USC00413591	GLEN ROSE 2 W TX US	200.9	32.23333	-97.8	19801119		0	0
GHCND:USC00413591	GLEN ROSE 2 W TX US	200.9	32.23333	-97.8	19801120		0	0
GHCND:USC00413591	GLEN ROSE 2 W TX US	200.9	32.23333	-97.8	19801121		0	0
GHCND:USC00413591	GLEN ROSE 2 W TX US	200.9	32.23333	-97.8	19801122		81	0
GHCND:USC00413591	GLEN ROSE 2 W TX US	200.9	32.23333	-97.8	19801123		5	0
GHCND:USC00413591	GLEN ROSE 2 W TX US	200.9	32.23333	-97.8	19801124		0	0
GHCND:USC00413591	GLEN ROSE 2 W TX US	200.9	32.23333	-97.8	19801125		18	0
GHCND:USC00413591	GLEN ROSE 2 W TX US	200.9	32.23333	-97.8	19801126		8	0
GHCND:USC00413591	GLEN ROSE 2 W TX US	200.9	32.23333	-97.8	19801127		0	0

STATION	STATION_NAME	ELEVATION	LATITUDE	LONGITUDE	DATE	PRCP	SNOW	SNWD
GHCND:USC00413591	GLEN ROSE 2 W TX US	200.9	32.23333	-97.8	19801128	0	0	0
GHCND:USC00413591	GLEN ROSE 2 W TX US	200.9	32.23333	-97.8	19801129	0	0	0
GHCND:USC00413591	GLEN ROSE 2 W TX US	200.9	32.23333	-97.8	19801130	0	0	0
GHCND:USC00413591	GLEN ROSE 2 W TX US	200.9	32.23333	-97.8	19801201	0	0	0
GHCND:USC00413591	GLEN ROSE 2 W TX US	200.9	32.23333	-97.8	19801202	0	0	0
GHCND:USC00413591	GLEN ROSE 2 W TX US	200.9	32.23333	-97.8	19801203	0	0	0
GHCND:USC00413591	GLEN ROSE 2 W TX US	200.9	32.23333	-97.8	19801204	0	0	0
GHCND:USC00413591	GLEN ROSE 2 W TX US	200.9	32.23333	-97.8	19801205	8	0	0
GHCND:USC00413591	GLEN ROSE 2 W TX US	200.9	32.23333	-97.8	19801206	20	0	0
GHCND:USC00413591	GLEN ROSE 2 W TX US	200.9	32.23333	-97.8	19801207	0	0	0
GHCND:USC00413591	GLEN ROSE 2 W TX US	200.9	32.23333	-97.8	19801208	607	0	0
GHCND:USC00413591	GLEN ROSE 2 W TX US	200.9	32.23333	-97.8	19801209	5	0	0
GHCND:USC00413591	GLEN ROSE 2 W TX US	200.9	32.23333	-97.8	19801210	0	0	0
GHCND:USC00413591	GLEN ROSE 2 W TX US	200.9	32.23333	-97.8	19801211	0	0	0
GHCND:USC00413591	GLEN ROSE 2 W TX US	200.9	32.23333	-97.8	19801212	0	0	0
GHCND:USC00413591	GLEN ROSE 2 W TX US	200.9	32.23333	-97.8	19801213	0	0	0
GHCND:USC00413591	GLEN ROSE 2 W TX US	200.9	32.23333	-97.8	19801214	0	0	0
GHCND:USC00413591	GLEN ROSE 2 W TX US	200.9	32.23333	-97.8	19801215	0	0	0
GHCND:USC00413591	GLEN ROSE 2 W TX US	200.9	32.23333	-97.8	19801216	0	0	0
GHCND:USC00413591	GLEN ROSE 2 W TX US	200.9	32.23333	-97.8	19801217	0	0	0
GHCND:USC00413591	GLEN ROSE 2 W TX US	200.9	32.23333	-97.8	19801218	0	0	0
GHCND:USC00413591	GLEN ROSE 2 W TX US	200.9	32.23333	-97.8	19801219	0	0	0
GHCND:USC00413591	GLEN ROSE 2 W TX US	200.9	32.23333	-97.8	19801220	0	0	0
GHCND:USC00413591	GLEN ROSE 2 W TX US	200.9	32.23333	-97.8	19801221	0	0	0
GHCND:USC00413591	GLEN ROSE 2 W TX US	200.9	32.23333	-97.8	19801222	0	0	0
GHCND:USC00413591	GLEN ROSE 2 W TX US	200.9	32.23333	-97.8	19801223	0	0	0
GHCND:USC00413591	GLEN ROSE 2 W TX US	200.9	32.23333	-97.8	19801224	0	0	0
GHCND:USC00413591	GLEN ROSE 2 W TX US	200.9	32.23333	-97.8	19801225	0	0	0
GHCND:USC00413591	GLEN ROSE 2 W TX US	200.9	32.23333	-97.8	19801226	0	0	0
GHCND:USC00413591	GLEN ROSE 2 W TX US	200.9	32.23333	-97.8	19801227	0	0	0
GHCND:USC00413591	GLEN ROSE 2 W TX US	200.9	32.23333	-97.8	19801228	0	0	0
GHCND:USC00413591	GLEN ROSE 2 W TX US	200.9	32.23333	-97.8	19801229	0	0	0
GHCND:USC00413591	GLEN ROSE 2 W TX US	200.9	32.23333	-97.8	19801230	0	0	0
GHCND:USC00413591	GLEN ROSE 2 W TX US	200.9	32.23333	-97.8	19801231	0	0	0
GHCND:USC00413591	GLEN ROSE 2 W TX US	200.9	32.23333	-97.8	19810101	0	0	0
GHCND:USC00413591	GLEN ROSE 2 W TX US	200.9	32.23333	-97.8	19810102	0	0	0
GHCND:USC00413591	GLEN ROSE 2 W TX US	200.9	32.23333	-97.8	19810103	0	0	0

STATION	STATION_NAME	ELEVATION	LATITUDE	LONGITUDE	DATE	PRCP	SNOW	SNWD
GHCND:USC00413591	GLEN ROSE 2 W TX US	200.9	32.23333	-97.8	19810104		0	0
GHCND:USC00413591	GLEN ROSE 2 W TX US	200.9	32.23333	-97.8	19810105		0	0
GHCND:USC00413591	GLEN ROSE 2 W TX US	200.9	32.23333	-97.8	19810106		10	0
GHCND:USC00413591	GLEN ROSE 2 W TX US	200.9	32.23333	-97.8	19810107		0	0
GHCND:USC00413591	GLEN ROSE 2 W TX US	200.9	32.23333	-97.8	19810108		0	0
GHCND:USC00413591	GLEN ROSE 2 W TX US	200.9	32.23333	-97.8	19810109		76	0
GHCND:USC00413591	GLEN ROSE 2 W TX US	200.9	32.23333	-97.8	19810110		0	0
GHCND:USC00413591	GLEN ROSE 2 W TX US	200.9	32.23333	-97.8	19810111		0	0
GHCND:USC00413591	GLEN ROSE 2 W TX US	200.9	32.23333	-97.8	19810112		0	0
GHCND:USC00413591	GLEN ROSE 2 W TX US	200.9	32.23333	-97.8	19810113		0	0
GHCND:USC00413591	GLEN ROSE 2 W TX US	200.9	32.23333	-97.8	19810114		0	0
GHCND:USC00413591	GLEN ROSE 2 W TX US	200.9	32.23333	-97.8	19810115		0	0
GHCND:USC00413591	GLEN ROSE 2 W TX US	200.9	32.23333	-97.8	19810116		0	0
GHCND:USC00413591	GLEN ROSE 2 W TX US	200.9	32.23333	-97.8	19810117		0	0
GHCND:USC00413591	GLEN ROSE 2 W TX US	200.9	32.23333	-97.8	19810118		8	0
GHCND:USC00413591	GLEN ROSE 2 W TX US	200.9	32.23333	-97.8	19810119		71	0
GHCND:USC00413591	GLEN ROSE 2 W TX US	200.9	32.23333	-97.8	19810120		8	0
GHCND:USC00413591	GLEN ROSE 2 W TX US	200.9	32.23333	-97.8	19810121		0	0
GHCND:USC00413591	GLEN ROSE 2 W TX US	200.9	32.23333	-97.8	19810122		0	0
GHCND:USC00413591	GLEN ROSE 2 W TX US	200.9	32.23333	-97.8	19810123		0	0
GHCND:USC00413591	GLEN ROSE 2 W TX US	200.9	32.23333	-97.8	19810124		0	0
GHCND:USC00413591	GLEN ROSE 2 W TX US	200.9	32.23333	-97.8	19810125		0	0
GHCND:USC00413591	GLEN ROSE 2 W TX US	200.9	32.23333	-97.8	19810126		0	0
GHCND:USC00413591	GLEN ROSE 2 W TX US	200.9	32.23333	-97.8	19810127		0	0
GHCND:USC00413591	GLEN ROSE 2 W TX US	200.9	32.23333	-97.8	19810128		0	0
GHCND:USC00413591	GLEN ROSE 2 W TX US	200.9	32.23333	-97.8	19810129		0	0
GHCND:USC00413591	GLEN ROSE 2 W TX US	200.9	32.23333	-97.8	19810130		0	0
GHCND:USC00413591	GLEN ROSE 2 W TX US	200.9	32.23333	-97.8	19810131		0	0
GHCND:USC00413591	GLEN ROSE 2 W TX US	200.9	32.23333	-97.8	19810201		99	0
GHCND:USC00413591	GLEN ROSE 2 W TX US	200.9	32.23333	-97.8	19810202		0	0
GHCND:USC00413591	GLEN ROSE 2 W TX US	200.9	32.23333	-97.8	19810203		0	0
GHCND:USC00413591	GLEN ROSE 2 W TX US	200.9	32.23333	-97.8	19810204		33	0
GHCND:USC00413591	GLEN ROSE 2 W TX US	200.9	32.23333	-97.8	19810205		30	0
GHCND:USC00413591	GLEN ROSE 2 W TX US	200.9	32.23333	-97.8	19810206		0	0
GHCND:USC00413591	GLEN ROSE 2 W TX US	200.9	32.23333	-97.8	19810207		0	0
GHCND:USC00413591	GLEN ROSE 2 W TX US	200.9	32.23333	-97.8	19810208		0	0
GHCND:USC00413591	GLEN ROSE 2 W TX US	200.9	32.23333	-97.8	19810209		18	0

STATION	STATION_NAME	ELEVATION	LATITUDE	LONGITUDE	DATE	PRCP	SNOW	SNWD
GHCND:USC00413591	GLEN ROSE 2 W TX US	200.9	32.23333	-97.8	19810210	0	0	0
GHCND:USC00413591	GLEN ROSE 2 W TX US	200.9	32.23333	-97.8	19810211	8	0	0
GHCND:USC00413591	GLEN ROSE 2 W TX US	200.9	32.23333	-97.8	19810212	0	0	0
GHCND:USC00413591	GLEN ROSE 2 W TX US	200.9	32.23333	-97.8	19810213	0	0	0
GHCND:USC00413591	GLEN ROSE 2 W TX US	200.9	32.23333	-97.8	19810214	0	0	0
GHCND:USC00413591	GLEN ROSE 2 W TX US	200.9	32.23333	-97.8	19810215	0	0	0
GHCND:USC00413591	GLEN ROSE 2 W TX US	200.9	32.23333	-97.8	19810216	0	0	0
GHCND:USC00413591	GLEN ROSE 2 W TX US	200.9	32.23333	-97.8	19810217	0	0	0
GHCND:USC00413591	GLEN ROSE 2 W TX US	200.9	32.23333	-97.8	19810218	0	0	0
GHCND:USC00413591	GLEN ROSE 2 W TX US	200.9	32.23333	-97.8	19810219	0	0	0
GHCND:USC00413591	GLEN ROSE 2 W TX US	200.9	32.23333	-97.8	19810220	0	0	0
GHCND:USC00413591	GLEN ROSE 2 W TX US	200.9	32.23333	-97.8	19810221	5	0	0
GHCND:USC00413591	GLEN ROSE 2 W TX US	200.9	32.23333	-97.8	19810222	0	0	0
GHCND:USC00413591	GLEN ROSE 2 W TX US	200.9	32.23333	-97.8	19810223	0	0	0
GHCND:USC00413591	GLEN ROSE 2 W TX US	200.9	32.23333	-97.8	19810224	0	0	0
GHCND:USC00413591	GLEN ROSE 2 W TX US	200.9	32.23333	-97.8	19810225	0	0	0
GHCND:USC00413591	GLEN ROSE 2 W TX US	200.9	32.23333	-97.8	19810226	0	0	0
GHCND:USC00413591	GLEN ROSE 2 W TX US	200.9	32.23333	-97.8	19810227	0	0	0
GHCND:USC00413591	GLEN ROSE 2 W TX US	200.9	32.23333	-97.8	19810228	135	0	0
GHCND:USC00413591	GLEN ROSE 2 W TX US	200.9	32.23333	-97.8	19810301	155	0	0
GHCND:USC00413591	GLEN ROSE 2 W TX US	200.9	32.23333	-97.8	19810302	5	0	0
GHCND:USC00413591	GLEN ROSE 2 W TX US	200.9	32.23333	-97.8	19810303	292	0	0
GHCND:USC00413591	GLEN ROSE 2 W TX US	200.9	32.23333	-97.8	19810304	0	0	0
GHCND:USC00413591	GLEN ROSE 2 W TX US	200.9	32.23333	-97.8	19810305	38	0	0
GHCND:USC00413591	GLEN ROSE 2 W TX US	200.9	32.23333	-97.8	19810306	0	0	0
GHCND:USC00413591	GLEN ROSE 2 W TX US	200.9	32.23333	-97.8	19810307	188	0	0
GHCND:USC00413591	GLEN ROSE 2 W TX US	200.9	32.23333	-97.8	19810308	0	0	0
GHCND:USC00413591	GLEN ROSE 2 W TX US	200.9	32.23333	-97.8	19810309	0	0	0
GHCND:USC00413591	GLEN ROSE 2 W TX US	200.9	32.23333	-97.8	19810310	0	0	0
GHCND:USC00413591	GLEN ROSE 2 W TX US	200.9	32.23333	-97.8	19810311	5	0	0
GHCND:USC00413591	GLEN ROSE 2 W TX US	200.9	32.23333	-97.8	19810312	0	0	0
GHCND:USC00413591	GLEN ROSE 2 W TX US	200.9	32.23333	-97.8	19810313	0	0	0
GHCND:USC00413591	GLEN ROSE 2 W TX US	200.9	32.23333	-97.8	19810314	0	0	0
GHCND:USC00413591	GLEN ROSE 2 W TX US	200.9	32.23333	-97.8	19810315	0	0	0
GHCND:USC00413591	GLEN ROSE 2 W TX US	200.9	32.23333	-97.8	19810316	0	0	0
GHCND:USC00413591	GLEN ROSE 2 W TX US	200.9	32.23333	-97.8	19810317	0	0	0
GHCND:USC00413591	GLEN ROSE 2 W TX US	200.9	32.23333	-97.8	19810318	0	0	0



STATION	STATION_NAME	ELEVATION	LATITUDE	LONGITUDE	DATE	PRCP	SNOW	SNWD
GHCND:USC00413591	GLEN ROSE 2 W TX US	200.9	32.23333	-97.8	19810319	0	0	0
GHCND:USC00413591	GLEN ROSE 2 W TX US	200.9	32.23333	-97.8	19810320	0	0	0
GHCND:USC00413591	GLEN ROSE 2 W TX US	200.9	32.23333	-97.8	19810321	0	0	0
GHCND:USC00413591	GLEN ROSE 2 W TX US	200.9	32.23333	-97.8	19810322	0	0	0
GHCND:USC00413591	GLEN ROSE 2 W TX US	200.9	32.23333	-97.8	19810323	0	0	0
GHCND:USC00413591	GLEN ROSE 2 W TX US	200.9	32.23333	-97.8	19810324	0	0	0
GHCND:USC00413591	GLEN ROSE 2 W TX US	200.9	32.23333	-97.8	19810325	0	38	0
GHCND:USC00413591	GLEN ROSE 2 W TX US	200.9	32.23333	-97.8	19810326	0	0	0
GHCND:USC00413591	GLEN ROSE 2 W TX US	200.9	32.23333	-97.8	19810327	0	0	0
GHCND:USC00413591	GLEN ROSE 2 W TX US	200.9	32.23333	-97.8	19810328	0	43	0
GHCND:USC00413591	GLEN ROSE 2 W TX US	200.9	32.23333	-97.8	19810329	0	0	0
GHCND:USC00413591	GLEN ROSE 2 W TX US	200.9	32.23333	-97.8	19810330	0	0	0
GHCND:USC00413591	GLEN ROSE 2 W TX US	200.9	32.23333	-97.8	19810331	0	0	0
GHCND:USC00413591	GLEN ROSE 2 W TX US	200.9	32.23333	-97.8	19810401	0	0	0
GHCND:USC00413591	GLEN ROSE 2 W TX US	200.9	32.23333	-97.8	19810402	0	0	0
GHCND:USC00413591	GLEN ROSE 2 W TX US	200.9	32.23333	-97.8	19810403	0	122	0
GHCND:USC00413591	GLEN ROSE 2 W TX US	200.9	32.23333	-97.8	19810404	0	0	0
GHCND:USC00413591	GLEN ROSE 2 W TX US	200.9	32.23333	-97.8	19810405	0	0	0
GHCND:USC00413591	GLEN ROSE 2 W TX US	200.9	32.23333	-97.8	19810406	0	0	0
GHCND:USC00413591	GLEN ROSE 2 W TX US	200.9	32.23333	-97.8	19810407	0	0	0
GHCND:USC00413591	GLEN ROSE 2 W TX US	200.9	32.23333	-97.8	19810408	0	0	0
GHCND:USC00413591	GLEN ROSE 2 W TX US	200.9	32.23333	-97.8	19810409	0	0	0
GHCND:USC00413591	GLEN ROSE 2 W TX US	200.9	32.23333	-97.8	19810410	0	5	0
GHCND:USC00413591	GLEN ROSE 2 W TX US	200.9	32.23333	-97.8	19810411	0	0	0
GHCND:USC00413591	GLEN ROSE 2 W TX US	200.9	32.23333	-97.8	19810412	0	0	0
GHCND:USC00413591	GLEN ROSE 2 W TX US	200.9	32.23333	-97.8	19810413	0	0	0
GHCND:USC00413591	GLEN ROSE 2 W TX US	200.9	32.23333	-97.8	19810414	0	5	0
GHCND:USC00413591	GLEN ROSE 2 W TX US	200.9	32.23333	-97.8	19810415	0	38	0
GHCND:USC00413591	GLEN ROSE 2 W TX US	200.9	32.23333	-97.8	19810416	0	0	0
GHCND:USC00413591	GLEN ROSE 2 W TX US	200.9	32.23333	-97.8	19810417	0	0	0
GHCND:USC00413591	GLEN ROSE 2 W TX US	200.9	32.23333	-97.8	19810418	0	81	0
GHCND:USC00413591	GLEN ROSE 2 W TX US	200.9	32.23333	-97.8	19810419	0	0	0
GHCND:USC00413591	GLEN ROSE 2 W TX US	200.9	32.23333	-97.8	19810420	0	0	0
GHCND:USC00413591	GLEN ROSE 2 W TX US	200.9	32.23333	-97.8	19810421	0	0	0
GHCND:USC00413591	GLEN ROSE 2 W TX US	200.9	32.23333	-97.8	19810422	0	0	0
GHCND:USC00413591	GLEN ROSE 2 W TX US	200.9	32.23333	-97.8	19810423	0	251	0
GHCND:USC00413591	GLEN ROSE 2 W TX US	200.9	32.23333	-97.8	19810424	0	0	0

STATION	STATION_NAME	ELEVATION	LATITUDE	LONGITUDE	DATE	PRCP	SNOW	SNWD
GHCND:USC00413591	GLEN ROSE 2 W TX US	200.9	32.23333	-97.8	19810425	0	0	0
GHCND:USC00413591	GLEN ROSE 2 W TX US	200.9	32.23333	-97.8	19810426	0	0	0
GHCND:USC00413591	GLEN ROSE 2 W TX US	200.9	32.23333	-97.8	19810427	0	0	0
GHCND:USC00413591	GLEN ROSE 2 W TX US	200.9	32.23333	-97.8	19810428	0	0	0
GHCND:USC00413591	GLEN ROSE 2 W TX US	200.9	32.23333	-97.8	19810429	0	0	0
GHCND:USC00413591	GLEN ROSE 2 W TX US	200.9	32.23333	-97.8	19810430	0	0	0
GHCND:USC00413591	GLEN ROSE 2 W TX US	200.9	32.23333	-97.8	19810501	107	0	0
GHCND:USC00413591	GLEN ROSE 2 W TX US	200.9	32.23333	-97.8	19810502	0	0	0
GHCND:USC00413591	GLEN ROSE 2 W TX US	200.9	32.23333	-97.8	19810503	23	0	0
GHCND:USC00413591	GLEN ROSE 2 W TX US	200.9	32.23333	-97.8	19810504	13	0	0
GHCND:USC00413591	GLEN ROSE 2 W TX US	200.9	32.23333	-97.8	19810505	0	0	0
GHCND:USC00413591	GLEN ROSE 2 W TX US	200.9	32.23333	-97.8	19810506	0	0	0
GHCND:USC00413591	GLEN ROSE 2 W TX US	200.9	32.23333	-97.8	19810507	0	0	0
GHCND:USC00413591	GLEN ROSE 2 W TX US	200.9	32.23333	-97.8	19810508	0	0	0
GHCND:USC00413591	GLEN ROSE 2 W TX US	200.9	32.23333	-97.8	19810509	0	0	0
GHCND:USC00413591	GLEN ROSE 2 W TX US	200.9	32.23333	-97.8	19810510	0	0	0
GHCND:USC00413591	GLEN ROSE 2 W TX US	200.9	32.23333	-97.8	19810511	0	0	0
GHCND:USC00413591	GLEN ROSE 2 W TX US	200.9	32.23333	-97.8	19810512	0	0	0
GHCND:USC00413591	GLEN ROSE 2 W TX US	200.9	32.23333	-97.8	19810513	0	0	0
GHCND:USC00413591	GLEN ROSE 2 W TX US	200.9	32.23333	-97.8	19810514	0	0	0
GHCND:USC00413591	GLEN ROSE 2 W TX US	200.9	32.23333	-97.8	19810515	333	0	0
GHCND:USC00413591	GLEN ROSE 2 W TX US	200.9	32.23333	-97.8	19810516	315	0	0
GHCND:USC00413591	GLEN ROSE 2 W TX US	200.9	32.23333	-97.8	19810517	0	0	0
GHCND:USC00413591	GLEN ROSE 2 W TX US	200.9	32.23333	-97.8	19810518	0	0	0
GHCND:USC00413591	GLEN ROSE 2 W TX US	200.9	32.23333	-97.8	19810519	0	0	0
GHCND:USC00413591	GLEN ROSE 2 W TX US	200.9	32.23333	-97.8	19810520	0	0	0
GHCND:USC00413591	GLEN ROSE 2 W TX US	200.9	32.23333	-97.8	19810521	0	0	0
GHCND:USC00413591	GLEN ROSE 2 W TX US	200.9	32.23333	-97.8	19810522	0	0	0
GHCND:USC00413591	GLEN ROSE 2 W TX US	200.9	32.23333	-97.8	19810523	0	0	0
GHCND:USC00413591	GLEN ROSE 2 W TX US	200.9	32.23333	-97.8	19810524	36	0	0
GHCND:USC00413591	GLEN ROSE 2 W TX US	200.9	32.23333	-97.8	19810525	13	0	0
GHCND:USC00413591	GLEN ROSE 2 W TX US	200.9	32.23333	-97.8	19810526	0	0	0
GHCND:USC00413591	GLEN ROSE 2 W TX US	200.9	32.23333	-97.8	19810527	0	0	0
GHCND:USC00413591	GLEN ROSE 2 W TX US	200.9	32.23333	-97.8	19810528	0	0	0
GHCND:USC00413591	GLEN ROSE 2 W TX US	200.9	32.23333	-97.8	19810529	30	0	0
GHCND:USC00413591	GLEN ROSE 2 W TX US	200.9	32.23333	-97.8	19810530	3	0	0
GHCND:USC00413591	GLEN ROSE 2 W TX US	200.9	32.23333	-97.8	19810531	0	0	0

STATION	STATION_NAME	ELEVATION	LATITUDE	LONGITUDE	DATE	PRCP	SNOW	SNWD
GHCND:USC00413591	GLEN ROSE 2 W TX US	200.9	32.23333	-97.8	19810601		43	0
GHCND:USC00413591	GLEN ROSE 2 W TX US	200.9	32.23333	-97.8	19810602		185	0
GHCND:USC00413591	GLEN ROSE 2 W TX US	200.9	32.23333	-97.8	19810603		330	0
GHCND:USC00413591	GLEN ROSE 2 W TX US	200.9	32.23333	-97.8	19810604		170	0
GHCND:USC00413591	GLEN ROSE 2 W TX US	200.9	32.23333	-97.8	19810605		132	0
GHCND:USC00413591	GLEN ROSE 2 W TX US	200.9	32.23333	-97.8	19810606		117	0
GHCND:USC00413591	GLEN ROSE 2 W TX US	200.9	32.23333	-97.8	19810607		0	0
GHCND:USC00413591	GLEN ROSE 2 W TX US	200.9	32.23333	-97.8	19810608		0	0
GHCND:USC00413591	GLEN ROSE 2 W TX US	200.9	32.23333	-97.8	19810609		0	0
GHCND:USC00413591	GLEN ROSE 2 W TX US	200.9	32.23333	-97.8	19810610		0	0
GHCND:USC00413591	GLEN ROSE 2 W TX US	200.9	32.23333	-97.8	19810611		117	0
GHCND:USC00413591	GLEN ROSE 2 W TX US	200.9	32.23333	-97.8	19810612		0	0
GHCND:USC00413591	GLEN ROSE 2 W TX US	200.9	32.23333	-97.8	19810613		5	0
GHCND:USC00413591	GLEN ROSE 2 W TX US	200.9	32.23333	-97.8	19810614		51	0
GHCND:USC00413591	GLEN ROSE 2 W TX US	200.9	32.23333	-97.8	19810615		0	0
GHCND:USC00413591	GLEN ROSE 2 W TX US	200.9	32.23333	-97.8	19810616		343	0
GHCND:USC00413591	GLEN ROSE 2 W TX US	200.9	32.23333	-97.8	19810617		3	0
GHCND:USC00413591	GLEN ROSE 2 W TX US	200.9	32.23333	-97.8	19810618		0	0
GHCND:USC00413591	GLEN ROSE 2 W TX US	200.9	32.23333	-97.8	19810619		0	0
GHCND:USC00413591	GLEN ROSE 2 W TX US	200.9	32.23333	-97.8	19810620		0	0
GHCND:USC00413591	GLEN ROSE 2 W TX US	200.9	32.23333	-97.8	19810621		0	0
GHCND:USC00413591	GLEN ROSE 2 W TX US	200.9	32.23333	-97.8	19810622		0	0
GHCND:USC00413591	GLEN ROSE 2 W TX US	200.9	32.23333	-97.8	19810623		0	0
GHCND:USC00413591	GLEN ROSE 2 W TX US	200.9	32.23333	-97.8	19810624		0	0
GHCND:USC00413591	GLEN ROSE 2 W TX US	200.9	32.23333	-97.8	19810625		0	0
GHCND:USC00413591	GLEN ROSE 2 W TX US	200.9	32.23333	-97.8	19810626		0	0
GHCND:USC00413591	GLEN ROSE 2 W TX US	200.9	32.23333	-97.8	19810627		0	0
GHCND:USC00413591	GLEN ROSE 2 W TX US	200.9	32.23333	-97.8	19810628		0	0
GHCND:USC00413591	GLEN ROSE 2 W TX US	200.9	32.23333	-97.8	19810629		0	0
GHCND:USC00413591	GLEN ROSE 2 W TX US	200.9	32.23333	-97.8	19810630		0	0
GHCND:USC00413591	GLEN ROSE 2 W TX US	200.9	32.23333	-97.8	19810701		0	0
GHCND:USC00413591	GLEN ROSE 2 W TX US	200.9	32.23333	-97.8	19810702		0	0
GHCND:USC00413591	GLEN ROSE 2 W TX US	200.9	32.23333	-97.8	19810703		0	0
GHCND:USC00413591	GLEN ROSE 2 W TX US	200.9	32.23333	-97.8	19810704		363	0
GHCND:USC00413591	GLEN ROSE 2 W TX US	200.9	32.23333	-97.8	19810705		112	0
GHCND:USC00413591	GLEN ROSE 2 W TX US	200.9	32.23333	-97.8	19810706		0	0
GHCND:USC00413591	GLEN ROSE 2 W TX US	200.9	32.23333	-97.8	19810707		0	0

STATION	STATION_NAME	ELEVATION	LATITUDE	LONGITUDE	DATE	PRCP	SNOW	SNWD
GHCND:USC00413591	GLEN ROSE 2 W TX US	200.9	32.23333	-97.8	19810708	0	0	0
GHCND:USC00413591	GLEN ROSE 2 W TX US	200.9	32.23333	-97.8	19810709	0	0	0
GHCND:USC00413591	GLEN ROSE 2 W TX US	200.9	32.23333	-97.8	19810710	0	0	0
GHCND:USC00413591	GLEN ROSE 2 W TX US	200.9	32.23333	-97.8	19810711	0	0	0
GHCND:USC00413591	GLEN ROSE 2 W TX US	200.9	32.23333	-97.8	19810712	0	0	0
GHCND:USC00413591	GLEN ROSE 2 W TX US	200.9	32.23333	-97.8	19810713	0	0	0
GHCND:USC00413591	GLEN ROSE 2 W TX US	200.9	32.23333	-97.8	19810714	0	0	0
GHCND:USC00413591	GLEN ROSE 2 W TX US	200.9	32.23333	-97.8	19810715	0	0	0
GHCND:USC00413591	GLEN ROSE 2 W TX US	200.9	32.23333	-97.8	19810716	0	0	0
GHCND:USC00413591	GLEN ROSE 2 W TX US	200.9	32.23333	-97.8	19810717	0	0	0
GHCND:USC00413591	GLEN ROSE 2 W TX US	200.9	32.23333	-97.8	19810718	0	0	0
GHCND:USC00413591	GLEN ROSE 2 W TX US	200.9	32.23333	-97.8	19810719	0	0	0
GHCND:USC00413591	GLEN ROSE 2 W TX US	200.9	32.23333	-97.8	19810720	0	0	0
GHCND:USC00413591	GLEN ROSE 2 W TX US	200.9	32.23333	-97.8	19810721	0	0	0
GHCND:USC00413591	GLEN ROSE 2 W TX US	200.9	32.23333	-97.8	19810722	0	0	0
GHCND:USC00413591	GLEN ROSE 2 W TX US	200.9	32.23333	-97.8	19810723	0	0	0
GHCND:USC00413591	GLEN ROSE 2 W TX US	200.9	32.23333	-97.8	19810724	0	0	0
GHCND:USC00413591	GLEN ROSE 2 W TX US	200.9	32.23333	-97.8	19810725	0	0	0
GHCND:USC00413591	GLEN ROSE 2 W TX US	200.9	32.23333	-97.8	19810726	0	0	0
GHCND:USC00413591	GLEN ROSE 2 W TX US	200.9	32.23333	-97.8	19810727	0	0	0
GHCND:USC00413591	GLEN ROSE 2 W TX US	200.9	32.23333	-97.8	19810728	0	0	0
GHCND:USC00413591	GLEN ROSE 2 W TX US	200.9	32.23333	-97.8	19810729	0	0	0
GHCND:USC00413591	GLEN ROSE 2 W TX US	200.9	32.23333	-97.8	19810730	0	0	0
GHCND:USC00413591	GLEN ROSE 2 W TX US	200.9	32.23333	-97.8	19810731	0	0	0
GHCND:USC00413591	GLEN ROSE 2 W TX US	200.9	32.23333	-97.8	19810801	0	0	0
GHCND:USC00413591	GLEN ROSE 2 W TX US	200.9	32.23333	-97.8	19810802	0	0	0
GHCND:USC00413591	GLEN ROSE 2 W TX US	200.9	32.23333	-97.8	19810803	0	0	0
GHCND:USC00413591	GLEN ROSE 2 W TX US	200.9	32.23333	-97.8	19810804	0	0	0
GHCND:USC00413591	GLEN ROSE 2 W TX US	200.9	32.23333	-97.8	19810805	0	0	0
GHCND:USC00413591	GLEN ROSE 2 W TX US	200.9	32.23333	-97.8	19810806	0	0	0
GHCND:USC00413591	GLEN ROSE 2 W TX US	200.9	32.23333	-97.8	19810807	25	0	0
GHCND:USC00413591	GLEN ROSE 2 W TX US	200.9	32.23333	-97.8	19810808	0	0	0
GHCND:USC00413591	GLEN ROSE 2 W TX US	200.9	32.23333	-97.8	19810809	0	0	0
GHCND:USC00413591	GLEN ROSE 2 W TX US	200.9	32.23333	-97.8	19810810	0	0	0
GHCND:USC00413591	GLEN ROSE 2 W TX US	200.9	32.23333	-97.8	19810811	0	0	0
GHCND:USC00413591	GLEN ROSE 2 W TX US	200.9	32.23333	-97.8	19810812	0	0	0
GHCND:USC00413591	GLEN ROSE 2 W TX US	200.9	32.23333	-97.8	19810813	0	0	0

STATION	STATION_NAME	ELEVATION	LATITUDE	LONGITUDE	DATE	PRCP	SNOW	SNWD
GHCND:USC00413591	GLEN ROSE 2 W TX US	200.9	32.23333	-97.8	19810814		0	0
GHCND:USC00413591	GLEN ROSE 2 W TX US	200.9	32.23333	-97.8	19810815		0	0
GHCND:USC00413591	GLEN ROSE 2 W TX US	200.9	32.23333	-97.8	19810816		0	0
GHCND:USC00413591	GLEN ROSE 2 W TX US	200.9	32.23333	-97.8	19810817		521	0
GHCND:USC00413591	GLEN ROSE 2 W TX US	200.9	32.23333	-97.8	19810818		13	0
GHCND:USC00413591	GLEN ROSE 2 W TX US	200.9	32.23333	-97.8	19810819		0	0
GHCND:USC00413591	GLEN ROSE 2 W TX US	200.9	32.23333	-97.8	19810820		0	0
GHCND:USC00413591	GLEN ROSE 2 W TX US	200.9	32.23333	-97.8	19810821		0	0
GHCND:USC00413591	GLEN ROSE 2 W TX US	200.9	32.23333	-97.8	19810822		0	0
GHCND:USC00413591	GLEN ROSE 2 W TX US	200.9	32.23333	-97.8	19810823		0	0
GHCND:USC00413591	GLEN ROSE 2 W TX US	200.9	32.23333	-97.8	19810824		0	0
GHCND:USC00413591	GLEN ROSE 2 W TX US	200.9	32.23333	-97.8	19810825		0	0
GHCND:USC00413591	GLEN ROSE 2 W TX US	200.9	32.23333	-97.8	19810826		0	0
GHCND:USC00413591	GLEN ROSE 2 W TX US	200.9	32.23333	-97.8	19810827		0	0
GHCND:USC00413591	GLEN ROSE 2 W TX US	200.9	32.23333	-97.8	19810828		0	0
GHCND:USC00413591	GLEN ROSE 2 W TX US	200.9	32.23333	-97.8	19810829		0	0
GHCND:USC00413591	GLEN ROSE 2 W TX US	200.9	32.23333	-97.8	19810830		0	0
GHCND:USC00413591	GLEN ROSE 2 W TX US	200.9	32.23333	-97.8	19810831		8	0
GHCND:USC00413591	GLEN ROSE 2 W TX US	200.9	32.23333	-97.8	19810901		46	0
GHCND:USC00413591	GLEN ROSE 2 W TX US	200.9	32.23333	-97.8	19810902		25	0
GHCND:USC00413591	GLEN ROSE 2 W TX US	200.9	32.23333	-97.8	19810903		0	0
GHCND:USC00413591	GLEN ROSE 2 W TX US	200.9	32.23333	-97.8	19810904		8	0
GHCND:USC00413591	GLEN ROSE 2 W TX US	200.9	32.23333	-97.8	19810905		0	0
GHCND:USC00413591	GLEN ROSE 2 W TX US	200.9	32.23333	-97.8	19810906		0	0
GHCND:USC00413591	GLEN ROSE 2 W TX US	200.9	32.23333	-97.8	19810907		0	0
GHCND:USC00413591	GLEN ROSE 2 W TX US	200.9	32.23333	-97.8	19810908		267	0
GHCND:USC00413591	GLEN ROSE 2 W TX US	200.9	32.23333	-97.8	19810909		0	0
GHCND:USC00413591	GLEN ROSE 2 W TX US	200.9	32.23333	-97.8	19810910		0	0
GHCND:USC00413591	GLEN ROSE 2 W TX US	200.9	32.23333	-97.8	19810911		0	0
GHCND:USC00413591	GLEN ROSE 2 W TX US	200.9	32.23333	-97.8	19810912		0	0
GHCND:USC00413591	GLEN ROSE 2 W TX US	200.9	32.23333	-97.8	19810913		8	0
GHCND:USC00413591	GLEN ROSE 2 W TX US	200.9	32.23333	-97.8	19810914		51	0
GHCND:USC00413591	GLEN ROSE 2 W TX US	200.9	32.23333	-97.8	19810915		0	0
GHCND:USC00413591	GLEN ROSE 2 W TX US	200.9	32.23333	-97.8	19810916		0	0
GHCND:USC00413591	GLEN ROSE 2 W TX US	200.9	32.23333	-97.8	19810917		0	0
GHCND:USC00413591	GLEN ROSE 2 W TX US	200.9	32.23333	-97.8	19810918		0	0
GHCND:USC00413591	GLEN ROSE 2 W TX US	200.9	32.23333	-97.8	19810919		0	0

STATION	STATION_NAME	ELEVATION	LATITUDE	LONGITUDE	DATE	PRCP	SNOW	SNWD
GHCND:USC00413591	GLEN ROSE 2 W TX US	200.9	32.23333	-97.8	19810920	0	0	0
GHCND:USC00413591	GLEN ROSE 2 W TX US	200.9	32.23333	-97.8	19810921	0	0	0
GHCND:USC00413591	GLEN ROSE 2 W TX US	200.9	32.23333	-97.8	19810922	0	0	0
GHCND:USC00413591	GLEN ROSE 2 W TX US	200.9	32.23333	-97.8	19810923	0	0	0
GHCND:USC00413591	GLEN ROSE 2 W TX US	200.9	32.23333	-97.8	19810924	0	0	0
GHCND:USC00413591	GLEN ROSE 2 W TX US	200.9	32.23333	-97.8	19810925	0	0	0
GHCND:USC00413591	GLEN ROSE 2 W TX US	200.9	32.23333	-97.8	19810926	0	0	0
GHCND:USC00413591	GLEN ROSE 2 W TX US	200.9	32.23333	-97.8	19810927	0	0	0
GHCND:USC00413591	GLEN ROSE 2 W TX US	200.9	32.23333	-97.8	19810928	0	0	0
GHCND:USC00413591	GLEN ROSE 2 W TX US	200.9	32.23333	-97.8	19810929	0	0	0
GHCND:USC00413591	GLEN ROSE 2 W TX US	200.9	32.23333	-97.8	19810930	0	0	0
GHCND:USC00413591	GLEN ROSE 2 W TX US	200.9	32.23333	-97.8	19811001	0	0	0
GHCND:USC00413591	GLEN ROSE 2 W TX US	200.9	32.23333	-97.8	19811002	0	0	0
GHCND:USC00413591	GLEN ROSE 2 W TX US	200.9	32.23333	-97.8	19811003	0	0	0
GHCND:USC00413591	GLEN ROSE 2 W TX US	200.9	32.23333	-97.8	19811004	0	0	0
GHCND:USC00413591	GLEN ROSE 2 W TX US	200.9	32.23333	-97.8	19811005	0	0	0
GHCND:USC00413591	GLEN ROSE 2 W TX US	200.9	32.23333	-97.8	19811006	30	0	0
GHCND:USC00413591	GLEN ROSE 2 W TX US	200.9	32.23333	-97.8	19811007	599	0	0
GHCND:USC00413591	GLEN ROSE 2 W TX US	200.9	32.23333	-97.8	19811008	5	0	0
GHCND:USC00413591	GLEN ROSE 2 W TX US	200.9	32.23333	-97.8	19811009	33	0	0
GHCND:USC00413591	GLEN ROSE 2 W TX US	200.9	32.23333	-97.8	19811010	43	0	0
GHCND:USC00413591	GLEN ROSE 2 W TX US	200.9	32.23333	-97.8	19811011	74	0	0
GHCND:USC00413591	GLEN ROSE 2 W TX US	200.9	32.23333	-97.8	19811012	0	0	0
GHCND:USC00413591	GLEN ROSE 2 W TX US	200.9	32.23333	-97.8	19811013	838	0	0
GHCND:USC00413591	GLEN ROSE 2 W TX US	200.9	32.23333	-97.8	19811014	0	0	0
GHCND:USC00413591	GLEN ROSE 2 W TX US	200.9	32.23333	-97.8	19811015	0	0	0
GHCND:USC00413591	GLEN ROSE 2 W TX US	200.9	32.23333	-97.8	19811016	264	0	0
GHCND:USC00413591	GLEN ROSE 2 W TX US	200.9	32.23333	-97.8	19811017	51	0	0
GHCND:USC00413591	GLEN ROSE 2 W TX US	200.9	32.23333	-97.8	19811018	0	0	0
GHCND:USC00413591	GLEN ROSE 2 W TX US	200.9	32.23333	-97.8	19811019	0	0	0
GHCND:USC00413591	GLEN ROSE 2 W TX US	200.9	32.23333	-97.8	19811020	0	0	0
GHCND:USC00413591	GLEN ROSE 2 W TX US	200.9	32.23333	-97.8	19811021	56	0	0
GHCND:USC00413591	GLEN ROSE 2 W TX US	200.9	32.23333	-97.8	19811022	231	0	0
GHCND:USC00413591	GLEN ROSE 2 W TX US	200.9	32.23333	-97.8	19811023	0	0	0
GHCND:USC00413591	GLEN ROSE 2 W TX US	200.9	32.23333	-97.8	19811024	0	0	0
GHCND:USC00413591	GLEN ROSE 2 W TX US	200.9	32.23333	-97.8	19811025	0	0	0
GHCND:USC00413591	GLEN ROSE 2 W TX US	200.9	32.23333	-97.8	19811026	0	0	0

STATION	STATION_NAME	ELEVATION	LATITUDE	LONGITUDE	DATE	PRCP	SNOW	SNWD
GHCND:USC00413591	GLEN ROSE 2 W TX US	200.9	32.23333	-97.8	19811027		0	0
GHCND:USC00413591	GLEN ROSE 2 W TX US	200.9	32.23333	-97.8	19811028		0	0
GHCND:USC00413591	GLEN ROSE 2 W TX US	200.9	32.23333	-97.8	19811029		0	0
GHCND:USC00413591	GLEN ROSE 2 W TX US	200.9	32.23333	-97.8	19811030		0	0
GHCND:USC00413591	GLEN ROSE 2 W TX US	200.9	32.23333	-97.8	19811031		64	0
GHCND:USC00413591	GLEN ROSE 2 W TX US	200.9	32.23333	-97.8	19811101		0	0
GHCND:USC00413591	GLEN ROSE 2 W TX US	200.9	32.23333	-97.8	19811102		0	0
GHCND:USC00413591	GLEN ROSE 2 W TX US	200.9	32.23333	-97.8	19811103		0	0
GHCND:USC00413591	GLEN ROSE 2 W TX US	200.9	32.23333	-97.8	19811104		0	0
GHCND:USC00413591	GLEN ROSE 2 W TX US	200.9	32.23333	-97.8	19811105		0	0
GHCND:USC00413591	GLEN ROSE 2 W TX US	200.9	32.23333	-97.8	19811106		0	0
GHCND:USC00413591	GLEN ROSE 2 W TX US	200.9	32.23333	-97.8	19811107		0	0
GHCND:USC00413591	GLEN ROSE 2 W TX US	200.9	32.23333	-97.8	19811108		259	0
GHCND:USC00413591	GLEN ROSE 2 W TX US	200.9	32.23333	-97.8	19811109		0	0
GHCND:USC00413591	GLEN ROSE 2 W TX US	200.9	32.23333	-97.8	19811110		0	0
GHCND:USC00413591	GLEN ROSE 2 W TX US	200.9	32.23333	-97.8	19811111		0	0
GHCND:USC00413591	GLEN ROSE 2 W TX US	200.9	32.23333	-97.8	19811112		0	0
GHCND:USC00413591	GLEN ROSE 2 W TX US	200.9	32.23333	-97.8	19811113		0	0
GHCND:USC00413591	GLEN ROSE 2 W TX US	200.9	32.23333	-97.8	19811114		0	0
GHCND:USC00413591	GLEN ROSE 2 W TX US	200.9	32.23333	-97.8	19811115		0	0
GHCND:USC00413591	GLEN ROSE 2 W TX US	200.9	32.23333	-97.8	19811116		0	0
GHCND:USC00413591	GLEN ROSE 2 W TX US	200.9	32.23333	-97.8	19811117		0	0
GHCND:USC00413591	GLEN ROSE 2 W TX US	200.9	32.23333	-97.8	19811118		0	0
GHCND:USC00413591	GLEN ROSE 2 W TX US	200.9	32.23333	-97.8	19811119		0	0
GHCND:USC00413591	GLEN ROSE 2 W TX US	200.9	32.23333	-97.8	19811120		0	0
GHCND:USC00413591	GLEN ROSE 2 W TX US	200.9	32.23333	-97.8	19811121		0	0
GHCND:USC00413591	GLEN ROSE 2 W TX US	200.9	32.23333	-97.8	19811122		0	0
GHCND:USC00413591	GLEN ROSE 2 W TX US	200.9	32.23333	-97.8	19811123		0	0
GHCND:USC00413591	GLEN ROSE 2 W TX US	200.9	32.23333	-97.8	19811124		0	0
GHCND:USC00413591	GLEN ROSE 2 W TX US	200.9	32.23333	-97.8	19811125		0	0
GHCND:USC00413591	GLEN ROSE 2 W TX US	200.9	32.23333	-97.8	19811126		0	0
GHCND:USC00413591	GLEN ROSE 2 W TX US	200.9	32.23333	-97.8	19811127		0	0
GHCND:USC00413591	GLEN ROSE 2 W TX US	200.9	32.23333	-97.8	19811128		0	0
GHCND:USC00413591	GLEN ROSE 2 W TX US	200.9	32.23333	-97.8	19811129		0	0
GHCND:USC00413591	GLEN ROSE 2 W TX US	200.9	32.23333	-97.8	19811130		381	0
GHCND:USC00413591	GLEN ROSE 2 W TX US	200.9	32.23333	-97.8	19811201		0	0
GHCND:USC00413591	GLEN ROSE 2 W TX US	200.9	32.23333	-97.8	19811202		0	0

STATION	STATION_NAME	ELEVATION	LATITUDE	LONGITUDE	DATE	PRCP	SNOW	SNWD
GHCND:USC00413591	GLEN ROSE 2 W TX US	200.9	32.23333	-97.8	19811203	0	0	0
GHCND:USC00413591	GLEN ROSE 2 W TX US	200.9	32.23333	-97.8	19811204	0	0	0
GHCND:USC00413591	GLEN ROSE 2 W TX US	200.9	32.23333	-97.8	19811205	0	0	0
GHCND:USC00413591	GLEN ROSE 2 W TX US	200.9	32.23333	-97.8	19811206	0	0	0
GHCND:USC00413591	GLEN ROSE 2 W TX US	200.9	32.23333	-97.8	19811207	0	0	0
GHCND:USC00413591	GLEN ROSE 2 W TX US	200.9	32.23333	-97.8	19811208	0	0	0
GHCND:USC00413591	GLEN ROSE 2 W TX US	200.9	32.23333	-97.8	19811209	0	0	0
GHCND:USC00413591	GLEN ROSE 2 W TX US	200.9	32.23333	-97.8	19811210	5	0	0
GHCND:USC00413591	GLEN ROSE 2 W TX US	200.9	32.23333	-97.8	19811211	0	0	0
GHCND:USC00413591	GLEN ROSE 2 W TX US	200.9	32.23333	-97.8	19811212	0	0	0
GHCND:USC00413591	GLEN ROSE 2 W TX US	200.9	32.23333	-97.8	19811213	64	0	0
GHCND:USC00413591	GLEN ROSE 2 W TX US	200.9	32.23333	-97.8	19811214	28	0	0
GHCND:USC00413591	GLEN ROSE 2 W TX US	200.9	32.23333	-97.8	19811215	3	0	0
GHCND:USC00413591	GLEN ROSE 2 W TX US	200.9	32.23333	-97.8	19811216	0	0	0
GHCND:USC00413591	GLEN ROSE 2 W TX US	200.9	32.23333	-97.8	19811217	0	0	0
GHCND:USC00413591	GLEN ROSE 2 W TX US	200.9	32.23333	-97.8	19811218	0	0	0
GHCND:USC00413591	GLEN ROSE 2 W TX US	200.9	32.23333	-97.8	19811219	0	0	0
GHCND:USC00413591	GLEN ROSE 2 W TX US	200.9	32.23333	-97.8	19811220	0	0	0
GHCND:USC00413591	GLEN ROSE 2 W TX US	200.9	32.23333	-97.8	19811221	0	0	0
GHCND:USC00413591	GLEN ROSE 2 W TX US	200.9	32.23333	-97.8	19811222	0	0	0
GHCND:USC00413591	GLEN ROSE 2 W TX US	200.9	32.23333	-97.8	19811223	0	0	0
GHCND:USC00413591	GLEN ROSE 2 W TX US	200.9	32.23333	-97.8	19811224	0	0	0
GHCND:USC00413591	GLEN ROSE 2 W TX US	200.9	32.23333	-97.8	19811225	0	0	0
GHCND:USC00413591	GLEN ROSE 2 W TX US	200.9	32.23333	-97.8	19811226	0	0	0
GHCND:USC00413591	GLEN ROSE 2 W TX US	200.9	32.23333	-97.8	19811227	0	0	0
GHCND:USC00413591	GLEN ROSE 2 W TX US	200.9	32.23333	-97.8	19811228	0	0	0
GHCND:USC00413591	GLEN ROSE 2 W TX US	200.9	32.23333	-97.8	19811229	0	0	0
GHCND:USC00413591	GLEN ROSE 2 W TX US	200.9	32.23333	-97.8	19811230	0	0	0
GHCND:USC00413591	GLEN ROSE 2 W TX US	200.9	32.23333	-97.8	19811231	0	0	0
GHCND:USC00413591	GLEN ROSE 2 W TX US	200.9	32.23333	-97.8	19820101	0	0	0
GHCND:USC00413591	GLEN ROSE 2 W TX US	200.9	32.23333	-97.8	19820102	0	0	0
GHCND:USC00413591	GLEN ROSE 2 W TX US	200.9	32.23333	-97.8	19820103	5	0	0
GHCND:USC00413591	GLEN ROSE 2 W TX US	200.9	32.23333	-97.8	19820104	0	0	0
GHCND:USC00413591	GLEN ROSE 2 W TX US	200.9	32.23333	-97.8	19820105	0	0	0
GHCND:USC00413591	GLEN ROSE 2 W TX US	200.9	32.23333	-97.8	19820106	0	0	0
GHCND:USC00413591	GLEN ROSE 2 W TX US	200.9	32.23333	-97.8	19820107	0	0	0
GHCND:USC00413591	GLEN ROSE 2 W TX US	200.9	32.23333	-97.8	19820108	0	0	0



STATION	STATION_NAME	ELEVATION	LATITUDE	LONGITUDE	DATE	PRCP	SNOW	SNWD
GHCND:USC00413591	GLEN ROSE 2 W TX US	200.9	32.23333	-97.8	19820109	0	0	0
GHCND:USC00413591	GLEN ROSE 2 W TX US	200.9	32.23333	-97.8	19820110	0	0	0
GHCND:USC00413591	GLEN ROSE 2 W TX US	200.9	32.23333	-97.8	19820111	0	0	0
GHCND:USC00413591	GLEN ROSE 2 W TX US	200.9	32.23333	-97.8	19820112	8	0	0
GHCND:USC00413591	GLEN ROSE 2 W TX US	200.9	32.23333	-97.8	19820113	53	9999	76
GHCND:USC00413591	GLEN ROSE 2 W TX US	200.9	32.23333	-97.8	19820114	0	0	0
GHCND:USC00413591	GLEN ROSE 2 W TX US	200.9	32.23333	-97.8	19820115	0	0	0
GHCND:USC00413591	GLEN ROSE 2 W TX US	200.9	32.23333	-97.8	19820116	0	0	0
GHCND:USC00413591	GLEN ROSE 2 W TX US	200.9	32.23333	-97.8	19820117	0	0	0
GHCND:USC00413591	GLEN ROSE 2 W TX US	200.9	32.23333	-97.8	19820118	0	0	0
GHCND:USC00413591	GLEN ROSE 2 W TX US	200.9	32.23333	-97.8	19820119	0	0	0
GHCND:USC00413591	GLEN ROSE 2 W TX US	200.9	32.23333	-97.8	19820120	0	0	0
GHCND:USC00413591	GLEN ROSE 2 W TX US	200.9	32.23333	-97.8	19820121	13	0	0
GHCND:USC00413591	GLEN ROSE 2 W TX US	200.9	32.23333	-97.8	19820122	3	0	0
GHCND:USC00413591	GLEN ROSE 2 W TX US	200.9	32.23333	-97.8	19820123	0	0	0
GHCND:USC00413591	GLEN ROSE 2 W TX US	200.9	32.23333	-97.8	19820124	0	0	0
GHCND:USC00413591	GLEN ROSE 2 W TX US	200.9	32.23333	-97.8	19820125	0	0	0
GHCND:USC00413591	GLEN ROSE 2 W TX US	200.9	32.23333	-97.8	19820126	0	0	0
GHCND:USC00413591	GLEN ROSE 2 W TX US	200.9	32.23333	-97.8	19820127	0	0	0
GHCND:USC00413591	GLEN ROSE 2 W TX US	200.9	32.23333	-97.8	19820128	0	0	0
GHCND:USC00413591	GLEN ROSE 2 W TX US	200.9	32.23333	-97.8	19820129	0	0	0
GHCND:USC00413591	GLEN ROSE 2 W TX US	200.9	32.23333	-97.8	19820130	203	0	0
GHCND:USC00413591	GLEN ROSE 2 W TX US	200.9	32.23333	-97.8	19820131	102	0	0
GHCND:USC00413591	GLEN ROSE 2 W TX US	200.9	32.23333	-97.8	19820201	3	0	0
GHCND:USC00413591	GLEN ROSE 2 W TX US	200.9	32.23333	-97.8	19820202	56	0	0
GHCND:USC00413591	GLEN ROSE 2 W TX US	200.9	32.23333	-97.8	19820203	0	0	0
GHCND:USC00413591	GLEN ROSE 2 W TX US	200.9	32.23333	-97.8	19820204	0	0	0
GHCND:USC00413591	GLEN ROSE 2 W TX US	200.9	32.23333	-97.8	19820205	8	0	0
GHCND:USC00413591	GLEN ROSE 2 W TX US	200.9	32.23333	-97.8	19820206	0	0	0
GHCND:USC00413591	GLEN ROSE 2 W TX US	200.9	32.23333	-97.8	19820207	0	0	0
GHCND:USC00413591	GLEN ROSE 2 W TX US	200.9	32.23333	-97.8	19820208	13	0	0
GHCND:USC00413591	GLEN ROSE 2 W TX US	200.9	32.23333	-97.8	19820209	10	0	0
GHCND:USC00413591	GLEN ROSE 2 W TX US	200.9	32.23333	-97.8	19820210	0	0	0
GHCND:USC00413591	GLEN ROSE 2 W TX US	200.9	32.23333	-97.8	19820211	0	0	0
GHCND:USC00413591	GLEN ROSE 2 W TX US	200.9	32.23333	-97.8	19820212	3	0	0
GHCND:USC00413591	GLEN ROSE 2 W TX US	200.9	32.23333	-97.8	19820213	0	0	0
GHCND:USC00413591	GLEN ROSE 2 W TX US	200.9	32.23333	-97.8	19820214	0	0	0

STATION	STATION_NAME	ELEVATION	LATITUDE	LONGITUDE	DATE	PRCP	SNOW	SNWD
GHCND:USC00413591	GLEN ROSE 2 W TX US	200.9	32.23333	-97.8	19820215	0	0	0
GHCND:USC00413591	GLEN ROSE 2 W TX US	200.9	32.23333	-97.8	19820216	0	0	0
GHCND:USC00413591	GLEN ROSE 2 W TX US	200.9	32.23333	-97.8	19820217	0	0	0
GHCND:USC00413591	GLEN ROSE 2 W TX US	200.9	32.23333	-97.8	19820218	0	0	0
GHCND:USC00413591	GLEN ROSE 2 W TX US	200.9	32.23333	-97.8	19820219	0	0	0
GHCND:USC00413591	GLEN ROSE 2 W TX US	200.9	32.23333	-97.8	19820220	0	0	0
GHCND:USC00413591	GLEN ROSE 2 W TX US	200.9	32.23333	-97.8	19820221	0	0	0
GHCND:USC00413591	GLEN ROSE 2 W TX US	200.9	32.23333	-97.8	19820222	0	0	0
GHCND:USC00413591	GLEN ROSE 2 W TX US	200.9	32.23333	-97.8	19820223	0	0	0
GHCND:USC00413591	GLEN ROSE 2 W TX US	200.9	32.23333	-97.8	19820224	3	0	0
GHCND:USC00413591	GLEN ROSE 2 W TX US	200.9	32.23333	-97.8	19820225	409	0	0
GHCND:USC00413591	GLEN ROSE 2 W TX US	200.9	32.23333	-97.8	19820226	170	8	0
GHCND:USC00413591	GLEN ROSE 2 W TX US	200.9	32.23333	-97.8	19820227	3	0	0
GHCND:USC00413591	GLEN ROSE 2 W TX US	200.9	32.23333	-97.8	19820228	0	0	0
GHCND:USC00413591	GLEN ROSE 2 W TX US	200.9	32.23333	-97.8	19820301	0	0	0
GHCND:USC00413591	GLEN ROSE 2 W TX US	200.9	32.23333	-97.8	19820302	0	0	0
GHCND:USC00413591	GLEN ROSE 2 W TX US	200.9	32.23333	-97.8	19820303	0	0	0
GHCND:USC00413591	GLEN ROSE 2 W TX US	200.9	32.23333	-97.8	19820304	0	0	0
GHCND:USC00413591	GLEN ROSE 2 W TX US	200.9	32.23333	-97.8	19820305	112	9999	0
GHCND:USC00413591	GLEN ROSE 2 W TX US	200.9	32.23333	-97.8	19820306	0	0	0
GHCND:USC00413591	GLEN ROSE 2 W TX US	200.9	32.23333	-97.8	19820307	0	0	0
GHCND:USC00413591	GLEN ROSE 2 W TX US	200.9	32.23333	-97.8	19820308	0	0	0
GHCND:USC00413591	GLEN ROSE 2 W TX US	200.9	32.23333	-97.8	19820309	0	0	0
GHCND:USC00413591	GLEN ROSE 2 W TX US	200.9	32.23333	-97.8	19820310	0	0	0
GHCND:USC00413591	GLEN ROSE 2 W TX US	200.9	32.23333	-97.8	19820311	0	0	0
GHCND:USC00413591	GLEN ROSE 2 W TX US	200.9	32.23333	-97.8	19820312	0	0	0
GHCND:USC00413591	GLEN ROSE 2 W TX US	200.9	32.23333	-97.8	19820313	0	0	0
GHCND:USC00413591	GLEN ROSE 2 W TX US	200.9	32.23333	-97.8	19820314	130	0	0
GHCND:USC00413591	GLEN ROSE 2 W TX US	200.9	32.23333	-97.8	19820315	0	0	0
GHCND:USC00413591	GLEN ROSE 2 W TX US	200.9	32.23333	-97.8	19820316	3	0	0
GHCND:USC00413591	GLEN ROSE 2 W TX US	200.9	32.23333	-97.8	19820317	0	0	0
GHCND:USC00413591	GLEN ROSE 2 W TX US	200.9	32.23333	-97.8	19820318	0	0	0
GHCND:USC00413591	GLEN ROSE 2 W TX US	200.9	32.23333	-97.8	19820319	0	0	0
GHCND:USC00413591	GLEN ROSE 2 W TX US	200.9	32.23333	-97.8	19820320	0	0	0
GHCND:USC00413591	GLEN ROSE 2 W TX US	200.9	32.23333	-97.8	19820321	203	0	0
GHCND:USC00413591	GLEN ROSE 2 W TX US	200.9	32.23333	-97.8	19820322	0	0	0
GHCND:USC00413591	GLEN ROSE 2 W TX US	200.9	32.23333	-97.8	19820323	0	0	0

STATION	STATION_NAME	ELEVATION	LATITUDE	LONGITUDE	DATE	PRCP	SNOW	SNWD
GHCND:USC00413591	GLEN ROSE 2 W TX US	200.9	32.23333	-97.8	19820324		0	0
GHCND:USC00413591	GLEN ROSE 2 W TX US	200.9	32.23333	-97.8	19820325		0	0
GHCND:USC00413591	GLEN ROSE 2 W TX US	200.9	32.23333	-97.8	19820326		0	0
GHCND:USC00413591	GLEN ROSE 2 W TX US	200.9	32.23333	-97.8	19820327		208	0
GHCND:USC00413591	GLEN ROSE 2 W TX US	200.9	32.23333	-97.8	19820328		8	0
GHCND:USC00413591	GLEN ROSE 2 W TX US	200.9	32.23333	-97.8	19820329		3	0
GHCND:USC00413591	GLEN ROSE 2 W TX US	200.9	32.23333	-97.8	19820330		23	0
GHCND:USC00413591	GLEN ROSE 2 W TX US	200.9	32.23333	-97.8	19820331		0	0
GHCND:USC00413591	GLEN ROSE 2 W TX US	200.9	32.23333	-97.8	19820401		0	0
GHCND:USC00413591	GLEN ROSE 2 W TX US	200.9	32.23333	-97.8	19820402		5	0
GHCND:USC00413591	GLEN ROSE 2 W TX US	200.9	32.23333	-97.8	19820403		0	0
GHCND:USC00413591	GLEN ROSE 2 W TX US	200.9	32.23333	-97.8	19820404		0	0
GHCND:USC00413591	GLEN ROSE 2 W TX US	200.9	32.23333	-97.8	19820405		0	0
GHCND:USC00413591	GLEN ROSE 2 W TX US	200.9	32.23333	-97.8	19820406		0	0
GHCND:USC00413591	GLEN ROSE 2 W TX US	200.9	32.23333	-97.8	19820407		0	0
GHCND:USC00413591	GLEN ROSE 2 W TX US	200.9	32.23333	-97.8	19820408		0	0
GHCND:USC00413591	GLEN ROSE 2 W TX US	200.9	32.23333	-97.8	19820409		0	0
GHCND:USC00413591	GLEN ROSE 2 W TX US	200.9	32.23333	-97.8	19820410		102	0
GHCND:USC00413591	GLEN ROSE 2 W TX US	200.9	32.23333	-97.8	19820411		3	0
GHCND:USC00413591	GLEN ROSE 2 W TX US	200.9	32.23333	-97.8	19820412		0	0
GHCND:USC00413591	GLEN ROSE 2 W TX US	200.9	32.23333	-97.8	19820413		0	0
GHCND:USC00413591	GLEN ROSE 2 W TX US	200.9	32.23333	-97.8	19820414		3	0
GHCND:USC00413591	GLEN ROSE 2 W TX US	200.9	32.23333	-97.8	19820415		10	0
GHCND:USC00413591	GLEN ROSE 2 W TX US	200.9	32.23333	-97.8	19820416		0	0
GHCND:USC00413591	GLEN ROSE 2 W TX US	200.9	32.23333	-97.8	19820417		0	0
GHCND:USC00413591	GLEN ROSE 2 W TX US	200.9	32.23333	-97.8	19820418		0	0
GHCND:USC00413591	GLEN ROSE 2 W TX US	200.9	32.23333	-97.8	19820419		0	0
GHCND:USC00413591	GLEN ROSE 2 W TX US	200.9	32.23333	-97.8	19820420		8	0
GHCND:USC00413591	GLEN ROSE 2 W TX US	200.9	32.23333	-97.8	19820421		0	0
GHCND:USC00413591	GLEN ROSE 2 W TX US	200.9	32.23333	-97.8	19820422		236	0
GHCND:USC00413591	GLEN ROSE 2 W TX US	200.9	32.23333	-97.8	19820423		3	0
GHCND:USC00413591	GLEN ROSE 2 W TX US	200.9	32.23333	-97.8	19820424		132	0
GHCND:USC00413591	GLEN ROSE 2 W TX US	200.9	32.23333	-97.8	19820425		3	0
GHCND:USC00413591	GLEN ROSE 2 W TX US	200.9	32.23333	-97.8	19820426		0	0
GHCND:USC00413591	GLEN ROSE 2 W TX US	200.9	32.23333	-97.8	19820427		0	0
GHCND:USC00413591	GLEN ROSE 2 W TX US	200.9	32.23333	-97.8	19820428		218	0
GHCND:USC00413591	GLEN ROSE 2 W TX US	200.9	32.23333	-97.8	19820429		36	0

STATION	STATION_NAME	ELEVATION	LATITUDE	LONGITUDE	DATE	PRCP	SNOW	SNWD
GHCND:USC00413591	GLEN ROSE 2 W TX US	200.9	32.23333	-97.8	19820430		119	0
GHCND:USC00413591	GLEN ROSE 2 W TX US	200.9	32.23333	-97.8	19820501		300	0
GHCND:USC00413591	GLEN ROSE 2 W TX US	200.9	32.23333	-97.8	19820502		3	0
GHCND:USC00413591	GLEN ROSE 2 W TX US	200.9	32.23333	-97.8	19820503		0	0
GHCND:USC00413591	GLEN ROSE 2 W TX US	200.9	32.23333	-97.8	19820504		0	0
GHCND:USC00413591	GLEN ROSE 2 W TX US	200.9	32.23333	-97.8	19820505		3	0
GHCND:USC00413591	GLEN ROSE 2 W TX US	200.9	32.23333	-97.8	19820506		632	0
GHCND:USC00413591	GLEN ROSE 2 W TX US	200.9	32.23333	-97.8	19820507		3	0
GHCND:USC00413591	GLEN ROSE 2 W TX US	200.9	32.23333	-97.8	19820508		0	0
GHCND:USC00413591	GLEN ROSE 2 W TX US	200.9	32.23333	-97.8	19820509		0	0
GHCND:USC00413591	GLEN ROSE 2 W TX US	200.9	32.23333	-97.8	19820510		0	0
GHCND:USC00413591	GLEN ROSE 2 W TX US	200.9	32.23333	-97.8	19820511		0	0
GHCND:USC00413591	GLEN ROSE 2 W TX US	200.9	32.23333	-97.8	19820512		28	0
GHCND:USC00413591	GLEN ROSE 2 W TX US	200.9	32.23333	-97.8	19820513		290	0
GHCND:USC00413591	GLEN ROSE 2 W TX US	200.9	32.23333	-97.8	19820514		0	0
GHCND:USC00413591	GLEN ROSE 2 W TX US	200.9	32.23333	-97.8	19820515		0	0
GHCND:USC00413591	GLEN ROSE 2 W TX US	200.9	32.23333	-97.8	19820516		0	0
GHCND:USC00413591	GLEN ROSE 2 W TX US	200.9	32.23333	-97.8	19820517		64	0
GHCND:USC00413591	GLEN ROSE 2 W TX US	200.9	32.23333	-97.8	19820518		99	0
GHCND:USC00413591	GLEN ROSE 2 W TX US	200.9	32.23333	-97.8	19820519		3	0
GHCND:USC00413591	GLEN ROSE 2 W TX US	200.9	32.23333	-97.8	19820520		0	0
GHCND:USC00413591	GLEN ROSE 2 W TX US	200.9	32.23333	-97.8	19820521		119	0
GHCND:USC00413591	GLEN ROSE 2 W TX US	200.9	32.23333	-97.8	19820522		48	0
GHCND:USC00413591	GLEN ROSE 2 W TX US	200.9	32.23333	-97.8	19820523		46	0
GHCND:USC00413591	GLEN ROSE 2 W TX US	200.9	32.23333	-97.8	19820524		124	0
GHCND:USC00413591	GLEN ROSE 2 W TX US	200.9	32.23333	-97.8	19820525		173	0
GHCND:USC00413591	GLEN ROSE 2 W TX US	200.9	32.23333	-97.8	19820526		132	0
GHCND:USC00413591	GLEN ROSE 2 W TX US	200.9	32.23333	-97.8	19820527		0	0
GHCND:USC00413591	GLEN ROSE 2 W TX US	200.9	32.23333	-97.8	19820528		147	0
GHCND:USC00413591	GLEN ROSE 2 W TX US	200.9	32.23333	-97.8	19820529		0	0
GHCND:USC00413591	GLEN ROSE 2 W TX US	200.9	32.23333	-97.8	19820530		0	0
GHCND:USC00413591	GLEN ROSE 2 W TX US	200.9	32.23333	-97.8	19820531		0	0
GHCND:USC00413591	GLEN ROSE 2 W TX US	200.9	32.23333	-97.8	19820601		0	0
GHCND:USC00413591	GLEN ROSE 2 W TX US	200.9	32.23333	-97.8	19820602		0	0
GHCND:USC00413591	GLEN ROSE 2 W TX US	200.9	32.23333	-97.8	19820603		0	0
GHCND:USC00413591	GLEN ROSE 2 W TX US	200.9	32.23333	-97.8	19820604		10	0
GHCND:USC00413591	GLEN ROSE 2 W TX US	200.9	32.23333	-97.8	19820605		0	0

STATION	STATION_NAME	ELEVATION	LATITUDE	LONGITUDE	DATE	PRCP	SNOW	SNWD
GHCND:USC00413591	GLEN ROSE 2 W TX US	200.9	32.23333	-97.8	19820606	0	0	0
GHCND:USC00413591	GLEN ROSE 2 W TX US	200.9	32.23333	-97.8	19820607	0	0	0
GHCND:USC00413591	GLEN ROSE 2 W TX US	200.9	32.23333	-97.8	19820608	0	0	0
GHCND:USC00413591	GLEN ROSE 2 W TX US	200.9	32.23333	-97.8	19820609	0	0	0
GHCND:USC00413591	GLEN ROSE 2 W TX US	200.9	32.23333	-97.8	19820610	0	0	0
GHCND:USC00413591	GLEN ROSE 2 W TX US	200.9	32.23333	-97.8	19820611	0	0	0
GHCND:USC00413591	GLEN ROSE 2 W TX US	200.9	32.23333	-97.8	19820612	572	0	0
GHCND:USC00413591	GLEN ROSE 2 W TX US	200.9	32.23333	-97.8	19820613	0	0	0
GHCND:USC00413591	GLEN ROSE 2 W TX US	200.9	32.23333	-97.8	19820614	0	0	0
GHCND:USC00413591	GLEN ROSE 2 W TX US	200.9	32.23333	-97.8	19820615	0	0	0
GHCND:USC00413591	GLEN ROSE 2 W TX US	200.9	32.23333	-97.8	19820616	69	0	0
GHCND:USC00413591	GLEN ROSE 2 W TX US	200.9	32.23333	-97.8	19820617	0	0	0
GHCND:USC00413591	GLEN ROSE 2 W TX US	200.9	32.23333	-97.8	19820618	229	0	0
GHCND:USC00413591	GLEN ROSE 2 W TX US	200.9	32.23333	-97.8	19820619	51	0	0
GHCND:USC00413591	GLEN ROSE 2 W TX US	200.9	32.23333	-97.8	19820620	74	0	0
GHCND:USC00413591	GLEN ROSE 2 W TX US	200.9	32.23333	-97.8	19820621	20	0	0
GHCND:USC00413591	GLEN ROSE 2 W TX US	200.9	32.23333	-97.8	19820622	0	0	0
GHCND:USC00413591	GLEN ROSE 2 W TX US	200.9	32.23333	-97.8	19820623	0	0	0
GHCND:USC00413591	GLEN ROSE 2 W TX US	200.9	32.23333	-97.8	19820624	155	0	0
GHCND:USC00413591	GLEN ROSE 2 W TX US	200.9	32.23333	-97.8	19820625	211	0	0
GHCND:USC00413591	GLEN ROSE 2 W TX US	200.9	32.23333	-97.8	19820626	3	0	0
GHCND:USC00413591	GLEN ROSE 2 W TX US	200.9	32.23333	-97.8	19820627	28	0	0
GHCND:USC00413591	GLEN ROSE 2 W TX US	200.9	32.23333	-97.8	19820628	10	0	0
GHCND:USC00413591	GLEN ROSE 2 W TX US	200.9	32.23333	-97.8	19820629	3	0	0
GHCND:USC00413591	GLEN ROSE 2 W TX US	200.9	32.23333	-97.8	19820630	0	0	0
GHCND:USC00413591	GLEN ROSE 2 W TX US	200.9	32.23333	-97.8	19820701	216	0	0
GHCND:USC00413591	GLEN ROSE 2 W TX US	200.9	32.23333	-97.8	19820702	0	0	0
GHCND:USC00413591	GLEN ROSE 2 W TX US	200.9	32.23333	-97.8	19820703	0	0	0
GHCND:USC00413591	GLEN ROSE 2 W TX US	200.9	32.23333	-97.8	19820704	0	0	0
GHCND:USC00413591	GLEN ROSE 2 W TX US	200.9	32.23333	-97.8	19820705	0	0	0
GHCND:USC00413591	GLEN ROSE 2 W TX US	200.9	32.23333	-97.8	19820706	0	0	0
GHCND:USC00413591	GLEN ROSE 2 W TX US	200.9	32.23333	-97.8	19820707	53	0	0
GHCND:USC00413591	GLEN ROSE 2 W TX US	200.9	32.23333	-97.8	19820708	0	0	0
GHCND:USC00413591	GLEN ROSE 2 W TX US	200.9	32.23333	-97.8	19820709	0	0	0
GHCND:USC00413591	GLEN ROSE 2 W TX US	200.9	32.23333	-97.8	19820710	0	0	0
GHCND:USC00413591	GLEN ROSE 2 W TX US	200.9	32.23333	-97.8	19820711	0	0	0
GHCND:USC00413591	GLEN ROSE 2 W TX US	200.9	32.23333	-97.8	19820712	213	0	0

STATION	STATION_NAME	ELEVATION	LATITUDE	LONGITUDE	DATE	PRCP	SNOW	SNWD
GHCND:USC00413591	GLEN ROSE 2 W TX US	200.9	32.23333	-97.8	19820713		23	0
GHCND:USC00413591	GLEN ROSE 2 W TX US	200.9	32.23333	-97.8	19820714		0	0
GHCND:USC00413591	GLEN ROSE 2 W TX US	200.9	32.23333	-97.8	19820715		0	0
GHCND:USC00413591	GLEN ROSE 2 W TX US	200.9	32.23333	-97.8	19820716		0	0
GHCND:USC00413591	GLEN ROSE 2 W TX US	200.9	32.23333	-97.8	19820717		0	0
GHCND:USC00413591	GLEN ROSE 2 W TX US	200.9	32.23333	-97.8	19820718		0	0
GHCND:USC00413591	GLEN ROSE 2 W TX US	200.9	32.23333	-97.8	19820719		0	0
GHCND:USC00413591	GLEN ROSE 2 W TX US	200.9	32.23333	-97.8	19820720		0	0
GHCND:USC00413591	GLEN ROSE 2 W TX US	200.9	32.23333	-97.8	19820721		0	0
GHCND:USC00413591	GLEN ROSE 2 W TX US	200.9	32.23333	-97.8	19820722		0	0
GHCND:USC00413591	GLEN ROSE 2 W TX US	200.9	32.23333	-97.8	19820723		0	0
GHCND:USC00413591	GLEN ROSE 2 W TX US	200.9	32.23333	-97.8	19820724		0	0
GHCND:USC00413591	GLEN ROSE 2 W TX US	200.9	32.23333	-97.8	19820725		18	0
GHCND:USC00413591	GLEN ROSE 2 W TX US	200.9	32.23333	-97.8	19820726		257	0
GHCND:USC00413591	GLEN ROSE 2 W TX US	200.9	32.23333	-97.8	19820727		3	0
GHCND:USC00413591	GLEN ROSE 2 W TX US	200.9	32.23333	-97.8	19820728		0	0
GHCND:USC00413591	GLEN ROSE 2 W TX US	200.9	32.23333	-97.8	19820729		5	0
GHCND:USC00413591	GLEN ROSE 2 W TX US	200.9	32.23333	-97.8	19820730		0	0
GHCND:USC00413591	GLEN ROSE 2 W TX US	200.9	32.23333	-97.8	19820731		0	0
GHCND:USC00413591	GLEN ROSE 2 W TX US	200.9	32.23333	-97.8	19820801		43	0
GHCND:USC00413591	GLEN ROSE 2 W TX US	200.9	32.23333	-97.8	19820802		0	0
GHCND:USC00413591	GLEN ROSE 2 W TX US	200.9	32.23333	-97.8	19820803		0	0
GHCND:USC00413591	GLEN ROSE 2 W TX US	200.9	32.23333	-97.8	19820804		0	0
GHCND:USC00413591	GLEN ROSE 2 W TX US	200.9	32.23333	-97.8	19820805		0	0
GHCND:USC00413591	GLEN ROSE 2 W TX US	200.9	32.23333	-97.8	19820806		0	0
GHCND:USC00413591	GLEN ROSE 2 W TX US	200.9	32.23333	-97.8	19820807		0	0
GHCND:USC00413591	GLEN ROSE 2 W TX US	200.9	32.23333	-97.8	19820808		0	0
GHCND:USC00413591	GLEN ROSE 2 W TX US	200.9	32.23333	-97.8	19820809		89	0
GHCND:USC00413591	GLEN ROSE 2 W TX US	200.9	32.23333	-97.8	19820810		0	0
GHCND:USC00413591	GLEN ROSE 2 W TX US	200.9	32.23333	-97.8	19820811		10	0
GHCND:USC00413591	GLEN ROSE 2 W TX US	200.9	32.23333	-97.8	19820812		0	0
GHCND:USC00413591	GLEN ROSE 2 W TX US	200.9	32.23333	-97.8	19820813		0	0
GHCND:USC00413591	GLEN ROSE 2 W TX US	200.9	32.23333	-97.8	19820814		0	0
GHCND:USC00413591	GLEN ROSE 2 W TX US	200.9	32.23333	-97.8	19820815		0	0
GHCND:USC00413591	GLEN ROSE 2 W TX US	200.9	32.23333	-97.8	19820816		0	0
GHCND:USC00413591	GLEN ROSE 2 W TX US	200.9	32.23333	-97.8	19820817		0	0
GHCND:USC00413591	GLEN ROSE 2 W TX US	200.9	32.23333	-97.8	19820818		23	0

STATION	STATION_NAME	ELEVATION	LATITUDE	LONGITUDE	DATE	PRCP	SNOW	SNWD
GHCND:USC00413591	GLEN ROSE 2 W TX US	200.9	32.23333	-97.8	19820819	0	0	0
GHCND:USC00413591	GLEN ROSE 2 W TX US	200.9	32.23333	-97.8	19820820	0	0	0
GHCND:USC00413591	GLEN ROSE 2 W TX US	200.9	32.23333	-97.8	19820821	0	0	0
GHCND:USC00413591	GLEN ROSE 2 W TX US	200.9	32.23333	-97.8	19820822	0	0	0
GHCND:USC00413591	GLEN ROSE 2 W TX US	200.9	32.23333	-97.8	19820823	0	0	0
GHCND:USC00413591	GLEN ROSE 2 W TX US	200.9	32.23333	-97.8	19820824	0	0	0
GHCND:USC00413591	GLEN ROSE 2 W TX US	200.9	32.23333	-97.8	19820825	0	0	0
GHCND:USC00413591	GLEN ROSE 2 W TX US	200.9	32.23333	-97.8	19820826	0	0	0
GHCND:USC00413591	GLEN ROSE 2 W TX US	200.9	32.23333	-97.8	19820827	0	0	0
GHCND:USC00413591	GLEN ROSE 2 W TX US	200.9	32.23333	-97.8	19820828	8	0	0
GHCND:USC00413591	GLEN ROSE 2 W TX US	200.9	32.23333	-97.8	19820829	0	0	0
GHCND:USC00413591	GLEN ROSE 2 W TX US	200.9	32.23333	-97.8	19820830	0	0	0
GHCND:USC00413591	GLEN ROSE 2 W TX US	200.9	32.23333	-97.8	19820831	0	0	0
GHCND:USC00413591	GLEN ROSE 2 W TX US	200.9	32.23333	-97.8	19820901	0	0	0
GHCND:USC00413591	GLEN ROSE 2 W TX US	200.9	32.23333	-97.8	19820902	0	0	0
GHCND:USC00413591	GLEN ROSE 2 W TX US	200.9	32.23333	-97.8	19820903	0	0	0
GHCND:USC00413591	GLEN ROSE 2 W TX US	200.9	32.23333	-97.8	19820904	0	0	0
GHCND:USC00413591	GLEN ROSE 2 W TX US	200.9	32.23333	-97.8	19820905	0	0	0
GHCND:USC00413591	GLEN ROSE 2 W TX US	200.9	32.23333	-97.8	19820906	0	0	0
GHCND:USC00413591	GLEN ROSE 2 W TX US	200.9	32.23333	-97.8	19820907	0	0	0
GHCND:USC00413591	GLEN ROSE 2 W TX US	200.9	32.23333	-97.8	19820908	0	0	0
GHCND:USC00413591	GLEN ROSE 2 W TX US	200.9	32.23333	-97.8	19820909	0	0	0
GHCND:USC00413591	GLEN ROSE 2 W TX US	200.9	32.23333	-97.8	19820910	0	0	0
GHCND:USC00413591	GLEN ROSE 2 W TX US	200.9	32.23333	-97.8	19820911	0	0	0
GHCND:USC00413591	GLEN ROSE 2 W TX US	200.9	32.23333	-97.8	19820912	0	0	0
GHCND:USC00413591	GLEN ROSE 2 W TX US	200.9	32.23333	-97.8	19820913	0	0	0
GHCND:USC00413591	GLEN ROSE 2 W TX US	200.9	32.23333	-97.8	19820914	0	0	0
GHCND:USC00413591	GLEN ROSE 2 W TX US	200.9	32.23333	-97.8	19820915	0	0	0
GHCND:USC00413591	GLEN ROSE 2 W TX US	200.9	32.23333	-97.8	19820916	13	0	0
GHCND:USC00413591	GLEN ROSE 2 W TX US	200.9	32.23333	-97.8	19820917	0	0	0
GHCND:USC00413591	GLEN ROSE 2 W TX US	200.9	32.23333	-97.8	19820918	0	0	0
GHCND:USC00413591	GLEN ROSE 2 W TX US	200.9	32.23333	-97.8	19820919	0	0	0
GHCND:USC00413591	GLEN ROSE 2 W TX US	200.9	32.23333	-97.8	19820920	0	0	0
GHCND:USC00413591	GLEN ROSE 2 W TX US	200.9	32.23333	-97.8	19820921	0	0	0
GHCND:USC00413591	GLEN ROSE 2 W TX US	200.9	32.23333	-97.8	19820922	0	0	0
GHCND:USC00413591	GLEN ROSE 2 W TX US	200.9	32.23333	-97.8	19820923	0	0	0
GHCND:USC00413591	GLEN ROSE 2 W TX US	200.9	32.23333	-97.8	19820924	0	0	0

STATION	STATION_NAME	ELEVATION	LATITUDE	LONGITUDE	DATE	PRCP	SNOW	SNWD
GHCND:USC00413591	GLEN ROSE 2 W TX US	200.9	32.23333	-97.8	19820925	0	0	0
GHCND:USC00413591	GLEN ROSE 2 W TX US	200.9	32.23333	-97.8	19820926	0	0	0
GHCND:USC00413591	GLEN ROSE 2 W TX US	200.9	32.23333	-97.8	19820927	0	0	0
GHCND:USC00413591	GLEN ROSE 2 W TX US	200.9	32.23333	-97.8	19820928	0	0	0
GHCND:USC00413591	GLEN ROSE 2 W TX US	200.9	32.23333	-97.8	19820929	0	0	0
GHCND:USC00413591	GLEN ROSE 2 W TX US	200.9	32.23333	-97.8	19820930	0	0	0
GHCND:USC00413591	GLEN ROSE 2 W TX US	200.9	32.23333	-97.8	19821001	0	0	0
GHCND:USC00413591	GLEN ROSE 2 W TX US	200.9	32.23333	-97.8	19821002	0	0	0
GHCND:USC00413591	GLEN ROSE 2 W TX US	200.9	32.23333	-97.8	19821003	0	0	0
GHCND:USC00413591	GLEN ROSE 2 W TX US	200.9	32.23333	-97.8	19821004	0	0	0
GHCND:USC00413591	GLEN ROSE 2 W TX US	200.9	32.23333	-97.8	19821005	0	0	0
GHCND:USC00413591	GLEN ROSE 2 W TX US	200.9	32.23333	-97.8	19821006	0	0	0
GHCND:USC00413591	GLEN ROSE 2 W TX US	200.9	32.23333	-97.8	19821007	15	0	0
GHCND:USC00413591	GLEN ROSE 2 W TX US	200.9	32.23333	-97.8	19821008	69	0	0
GHCND:USC00413591	GLEN ROSE 2 W TX US	200.9	32.23333	-97.8	19821009	213	0	0
GHCND:USC00413591	GLEN ROSE 2 W TX US	200.9	32.23333	-97.8	19821010	3	0	0
GHCND:USC00413591	GLEN ROSE 2 W TX US	200.9	32.23333	-97.8	19821011	0	0	0
GHCND:USC00413591	GLEN ROSE 2 W TX US	200.9	32.23333	-97.8	19821012	157	0	0
GHCND:USC00413591	GLEN ROSE 2 W TX US	200.9	32.23333	-97.8	19821013	3	0	0
GHCND:USC00413591	GLEN ROSE 2 W TX US	200.9	32.23333	-97.8	19821014	0	0	0
GHCND:USC00413591	GLEN ROSE 2 W TX US	200.9	32.23333	-97.8	19821015	0	0	0
GHCND:USC00413591	GLEN ROSE 2 W TX US	200.9	32.23333	-97.8	19821016	0	0	0
GHCND:USC00413591	GLEN ROSE 2 W TX US	200.9	32.23333	-97.8	19821017	0	0	0
GHCND:USC00413591	GLEN ROSE 2 W TX US	200.9	32.23333	-97.8	19821018	0	0	0
GHCND:USC00413591	GLEN ROSE 2 W TX US	200.9	32.23333	-97.8	19821019	0	0	0
GHCND:USC00413591	GLEN ROSE 2 W TX US	200.9	32.23333	-97.8	19821020	0	0	0
GHCND:USC00413591	GLEN ROSE 2 W TX US	200.9	32.23333	-97.8	19821021	102	0	0
GHCND:USC00413591	GLEN ROSE 2 W TX US	200.9	32.23333	-97.8	19821022	3	0	0
GHCND:USC00413591	GLEN ROSE 2 W TX US	200.9	32.23333	-97.8	19821023	0	0	0
GHCND:USC00413591	GLEN ROSE 2 W TX US	200.9	32.23333	-97.8	19821024	0	0	0
GHCND:USC00413591	GLEN ROSE 2 W TX US	200.9	32.23333	-97.8	19821025	0	0	0
GHCND:USC00413591	GLEN ROSE 2 W TX US	200.9	32.23333	-97.8	19821026	0	0	0
GHCND:USC00413591	GLEN ROSE 2 W TX US	200.9	32.23333	-97.8	19821027	0	0	0
GHCND:USC00413591	GLEN ROSE 2 W TX US	200.9	32.23333	-97.8	19821028	0	0	0
GHCND:USC00413591	GLEN ROSE 2 W TX US	200.9	32.23333	-97.8	19821029	0	0	0
GHCND:USC00413591	GLEN ROSE 2 W TX US	200.9	32.23333	-97.8	19821030	0	0	0
GHCND:USC00413591	GLEN ROSE 2 W TX US	200.9	32.23333	-97.8	19821031	0	0	0



STATION	STATION_NAME	ELEVATION	LATITUDE	LONGITUDE	DATE	PRCP	SNOW	SNWD
GHCND:USC00413591	GLEN ROSE 2 W TX US	200.9	32.23333	-97.8	19821101		0	0
GHCND:USC00413591	GLEN ROSE 2 W TX US	200.9	32.23333	-97.8	19821102		307	0
GHCND:USC00413591	GLEN ROSE 2 W TX US	200.9	32.23333	-97.8	19821103		5	0
GHCND:USC00413591	GLEN ROSE 2 W TX US	200.9	32.23333	-97.8	19821104		0	0
GHCND:USC00413591	GLEN ROSE 2 W TX US	200.9	32.23333	-97.8	19821105		0	0
GHCND:USC00413591	GLEN ROSE 2 W TX US	200.9	32.23333	-97.8	19821106		0	0
GHCND:USC00413591	GLEN ROSE 2 W TX US	200.9	32.23333	-97.8	19821107		0	0
GHCND:USC00413591	GLEN ROSE 2 W TX US	200.9	32.23333	-97.8	19821108		0	0
GHCND:USC00413591	GLEN ROSE 2 W TX US	200.9	32.23333	-97.8	19821109		0	0
GHCND:USC00413591	GLEN ROSE 2 W TX US	200.9	32.23333	-97.8	19821110		15	0
GHCND:USC00413591	GLEN ROSE 2 W TX US	200.9	32.23333	-97.8	19821111		33	0
GHCND:USC00413591	GLEN ROSE 2 W TX US	200.9	32.23333	-97.8	19821112		30	0
GHCND:USC00413591	GLEN ROSE 2 W TX US	200.9	32.23333	-97.8	19821113		5	0
GHCND:USC00413591	GLEN ROSE 2 W TX US	200.9	32.23333	-97.8	19821114		0	0
GHCND:USC00413591	GLEN ROSE 2 W TX US	200.9	32.23333	-97.8	19821115		0	0
GHCND:USC00413591	GLEN ROSE 2 W TX US	200.9	32.23333	-97.8	19821116		0	0
GHCND:USC00413591	GLEN ROSE 2 W TX US	200.9	32.23333	-97.8	19821117		0	0
GHCND:USC00413591	GLEN ROSE 2 W TX US	200.9	32.23333	-97.8	19821118		0	0
GHCND:USC00413591	GLEN ROSE 2 W TX US	200.9	32.23333	-97.8	19821119		0	0
GHCND:USC00413591	GLEN ROSE 2 W TX US	200.9	32.23333	-97.8	19821120		0	0
GHCND:USC00413591	GLEN ROSE 2 W TX US	200.9	32.23333	-97.8	19821121		0	0
GHCND:USC00413591	GLEN ROSE 2 W TX US	200.9	32.23333	-97.8	19821122		0	0
GHCND:USC00413591	GLEN ROSE 2 W TX US	200.9	32.23333	-97.8	19821123		0	0
GHCND:USC00413591	GLEN ROSE 2 W TX US	200.9	32.23333	-97.8	19821124		15	0
GHCND:USC00413591	GLEN ROSE 2 W TX US	200.9	32.23333	-97.8	19821125		5	0
GHCND:USC00413591	GLEN ROSE 2 W TX US	200.9	32.23333	-97.8	19821126		475	0
GHCND:USC00413591	GLEN ROSE 2 W TX US	200.9	32.23333	-97.8	19821127		147	0
GHCND:USC00413591	GLEN ROSE 2 W TX US	200.9	32.23333	-97.8	19821128		0	0
GHCND:USC00413591	GLEN ROSE 2 W TX US	200.9	32.23333	-97.8	19821129		0	0
GHCND:USC00413591	GLEN ROSE 2 W TX US	200.9	32.23333	-97.8	19821130		0	0
GHCND:USC00413591	GLEN ROSE 2 W TX US	200.9	32.23333	-97.8	19821201		0	0
GHCND:USC00413591	GLEN ROSE 2 W TX US	200.9	32.23333	-97.8	19821202		0	0
GHCND:USC00413591	GLEN ROSE 2 W TX US	200.9	32.23333	-97.8	19821203		8	0
GHCND:USC00413591	GLEN ROSE 2 W TX US	200.9	32.23333	-97.8	19821204		0	0
GHCND:USC00413591	GLEN ROSE 2 W TX US	200.9	32.23333	-97.8	19821205		0	0
GHCND:USC00413591	GLEN ROSE 2 W TX US	200.9	32.23333	-97.8	19821206		0	0
GHCND:USC00413591	GLEN ROSE 2 W TX US	200.9	32.23333	-97.8	19821207		0	0

STATION	STATION_NAME	ELEVATION	LATITUDE	LONGITUDE	DATE	PRCP	SNOW	SNWD
GHCND:USC00413591	GLEN ROSE 2 W TX US	200.9	32.23333	-97.8	19821208		0	0
GHCND:USC00413591	GLEN ROSE 2 W TX US	200.9	32.23333	-97.8	19821209		0	0
GHCND:USC00413591	GLEN ROSE 2 W TX US	200.9	32.23333	-97.8	19821210	130		0
GHCND:USC00413591	GLEN ROSE 2 W TX US	200.9	32.23333	-97.8	19821211	137		0
GHCND:USC00413591	GLEN ROSE 2 W TX US	200.9	32.23333	-97.8	19821212	3		0
GHCND:USC00413591	GLEN ROSE 2 W TX US	200.9	32.23333	-97.8	19821213	0		0
GHCND:USC00413591	GLEN ROSE 2 W TX US	200.9	32.23333	-97.8	19821214	0		0
GHCND:USC00413591	GLEN ROSE 2 W TX US	200.9	32.23333	-97.8	19821215	0		0
GHCND:USC00413591	GLEN ROSE 2 W TX US	200.9	32.23333	-97.8	19821216	0		0
GHCND:USC00413591	GLEN ROSE 2 W TX US	200.9	32.23333	-97.8	19821217	0		0
GHCND:USC00413591	GLEN ROSE 2 W TX US	200.9	32.23333	-97.8	19821218	0		0
GHCND:USC00413591	GLEN ROSE 2 W TX US	200.9	32.23333	-97.8	19821219	0		0
GHCND:USC00413591	GLEN ROSE 2 W TX US	200.9	32.23333	-97.8	19821220	0		0
GHCND:USC00413591	GLEN ROSE 2 W TX US	200.9	32.23333	-97.8	19821221	0		0
GHCND:USC00413591	GLEN ROSE 2 W TX US	200.9	32.23333	-97.8	19821222	0		0
GHCND:USC00413591	GLEN ROSE 2 W TX US	200.9	32.23333	-97.8	19821223	0		0
GHCND:USC00413591	GLEN ROSE 2 W TX US	200.9	32.23333	-97.8	19821224	0		0
GHCND:USC00413591	GLEN ROSE 2 W TX US	200.9	32.23333	-97.8	19821225	0		0
GHCND:USC00413591	GLEN ROSE 2 W TX US	200.9	32.23333	-97.8	19821226	142		0
GHCND:USC00413591	GLEN ROSE 2 W TX US	200.9	32.23333	-97.8	19821227	140		0
GHCND:USC00413591	GLEN ROSE 2 W TX US	200.9	32.23333	-97.8	19821228	5		0
GHCND:USC00413591	GLEN ROSE 2 W TX US	200.9	32.23333	-97.8	19821229	0		0
GHCND:USC00413591	GLEN ROSE 2 W TX US	200.9	32.23333	-97.8	19821230	0		0
GHCND:USC00413591	GLEN ROSE 2 W TX US	200.9	32.23333	-97.8	19821231	69		0
GHCND:USC00413591	GLEN ROSE 2 W TX US	200.9	32.23333	-97.8	19830101	36		0
GHCND:USC00413591	GLEN ROSE 2 W TX US	200.9	32.23333	-97.8	19830102	3		0
GHCND:USC00413591	GLEN ROSE 2 W TX US	200.9	32.23333	-97.8	19830103	3		0
GHCND:USC00413591	GLEN ROSE 2 W TX US	200.9	32.23333	-97.8	19830104	0		0
GHCND:USC00413591	GLEN ROSE 2 W TX US	200.9	32.23333	-97.8	19830105	0		0
GHCND:USC00413591	GLEN ROSE 2 W TX US	200.9	32.23333	-97.8	19830106	0		0
GHCND:USC00413591	GLEN ROSE 2 W TX US	200.9	32.23333	-97.8	19830107	0		0
GHCND:USC00413591	GLEN ROSE 2 W TX US	200.9	32.23333	-97.8	19830108	0		0
GHCND:USC00413591	GLEN ROSE 2 W TX US	200.9	32.23333	-97.8	19830109	3		0
GHCND:USC00413591	GLEN ROSE 2 W TX US	200.9	32.23333	-97.8	19830110	0		0
GHCND:USC00413591	GLEN ROSE 2 W TX US	200.9	32.23333	-97.8	19830111	0		0
GHCND:USC00413591	GLEN ROSE 2 W TX US	200.9	32.23333	-97.8	19830112	0		0
GHCND:USC00413591	GLEN ROSE 2 W TX US	200.9	32.23333	-97.8	19830113	0		0

STATION	STATION_NAME	ELEVATION	LATITUDE	LONGITUDE	DATE	PRCP	SNOW	SNWD
GHCND:USC00413591	GLEN ROSE 2 W TX US	200.9	32.23333	-97.8	19830114	0	0	0
GHCND:USC00413591	GLEN ROSE 2 W TX US	200.9	32.23333	-97.8	19830115	0	0	0
GHCND:USC00413591	GLEN ROSE 2 W TX US	200.9	32.23333	-97.8	19830116	0	0	0
GHCND:USC00413591	GLEN ROSE 2 W TX US	200.9	32.23333	-97.8	19830117	0	0	0
GHCND:USC00413591	GLEN ROSE 2 W TX US	200.9	32.23333	-97.8	19830118	38	0	0
GHCND:USC00413591	GLEN ROSE 2 W TX US	200.9	32.23333	-97.8	19830119	53	0	0
GHCND:USC00413591	GLEN ROSE 2 W TX US	200.9	32.23333	-97.8	19830120	3	0	0
GHCND:USC00413591	GLEN ROSE 2 W TX US	200.9	32.23333	-97.8	19830121	46	9999	9999
GHCND:USC00413591	GLEN ROSE 2 W TX US	200.9	32.23333	-97.8	19830122	13	9999	0
GHCND:USC00413591	GLEN ROSE 2 W TX US	200.9	32.23333	-97.8	19830123	3	0	0
GHCND:USC00413591	GLEN ROSE 2 W TX US	200.9	32.23333	-97.8	19830124	0	0	0
GHCND:USC00413591	GLEN ROSE 2 W TX US	200.9	32.23333	-97.8	19830125	0	0	0
GHCND:USC00413591	GLEN ROSE 2 W TX US	200.9	32.23333	-97.8	19830126	0	0	0
GHCND:USC00413591	GLEN ROSE 2 W TX US	200.9	32.23333	-97.8	19830127	0	0	0
GHCND:USC00413591	GLEN ROSE 2 W TX US	200.9	32.23333	-97.8	19830128	0	0	0
GHCND:USC00413591	GLEN ROSE 2 W TX US	200.9	32.23333	-97.8	19830129	0	0	0
GHCND:USC00413591	GLEN ROSE 2 W TX US	200.9	32.23333	-97.8	19830130	0	0	0
GHCND:USC00413591	GLEN ROSE 2 W TX US	200.9	32.23333	-97.8	19830131	76	0	0
GHCND:USC00413591	GLEN ROSE 2 W TX US	200.9	32.23333	-97.8	19830201	0	0	0
GHCND:USC00413591	GLEN ROSE 2 W TX US	200.9	32.23333	-97.8	19830202	3	0	0
GHCND:USC00413591	GLEN ROSE 2 W TX US	200.9	32.23333	-97.8	19830203	0	0	0
GHCND:USC00413591	GLEN ROSE 2 W TX US	200.9	32.23333	-97.8	19830204	18	0	0
GHCND:USC00413591	GLEN ROSE 2 W TX US	200.9	32.23333	-97.8	19830205	30	0	0
GHCND:USC00413591	GLEN ROSE 2 W TX US	200.9	32.23333	-97.8	19830206	3	0	0
GHCND:USC00413591	GLEN ROSE 2 W TX US	200.9	32.23333	-97.8	19830207	0	0	0
GHCND:USC00413591	GLEN ROSE 2 W TX US	200.9	32.23333	-97.8	19830208	0	0	0
GHCND:USC00413591	GLEN ROSE 2 W TX US	200.9	32.23333	-97.8	19830209	3	0	0
GHCND:USC00413591	GLEN ROSE 2 W TX US	200.9	32.23333	-97.8	19830210	0	0	0
GHCND:USC00413591	GLEN ROSE 2 W TX US	200.9	32.23333	-97.8	19830211	0	0	0
GHCND:USC00413591	GLEN ROSE 2 W TX US	200.9	32.23333	-97.8	19830212	0	0	0
GHCND:USC00413591	GLEN ROSE 2 W TX US	200.9	32.23333	-97.8	19830213	0	0	0
GHCND:USC00413591	GLEN ROSE 2 W TX US	200.9	32.23333	-97.8	19830214	0	0	0
GHCND:USC00413591	GLEN ROSE 2 W TX US	200.9	32.23333	-97.8	19830215	0	0	0
GHCND:USC00413591	GLEN ROSE 2 W TX US	200.9	32.23333	-97.8	19830216	0	0	0
GHCND:USC00413591	GLEN ROSE 2 W TX US	200.9	32.23333	-97.8	19830217	0	0	0
GHCND:USC00413591	GLEN ROSE 2 W TX US	200.9	32.23333	-97.8	19830218	28	0	0
GHCND:USC00413591	GLEN ROSE 2 W TX US	200.9	32.23333	-97.8	19830219	0	0	0

STATION	STATION_NAME	ELEVATION	LATITUDE	LONGITUDE	DATE	PRCP	SNOW	SNWD
GHCND:USC00413591	GLEN ROSE 2 W TX US	200.9	32.23333	-97.8	19830220		53	0
GHCND:USC00413591	GLEN ROSE 2 W TX US	200.9	32.23333	-97.8	19830221		0	0
GHCND:USC00413591	GLEN ROSE 2 W TX US	200.9	32.23333	-97.8	19830222		0	0
GHCND:USC00413591	GLEN ROSE 2 W TX US	200.9	32.23333	-97.8	19830223		0	0
GHCND:USC00413591	GLEN ROSE 2 W TX US	200.9	32.23333	-97.8	19830224		0	0
GHCND:USC00413591	GLEN ROSE 2 W TX US	200.9	32.23333	-97.8	19830225		0	0
GHCND:USC00413591	GLEN ROSE 2 W TX US	200.9	32.23333	-97.8	19830226		0	0
GHCND:USC00413591	GLEN ROSE 2 W TX US	200.9	32.23333	-97.8	19830227		0	0
GHCND:USC00413591	GLEN ROSE 2 W TX US	200.9	32.23333	-97.8	19830228		0	0
GHCND:USC00413591	GLEN ROSE 2 W TX US	200.9	32.23333	-97.8	19830301		0	0
GHCND:USC00413591	GLEN ROSE 2 W TX US	200.9	32.23333	-97.8	19830302		0	0
GHCND:USC00413591	GLEN ROSE 2 W TX US	200.9	32.23333	-97.8	19830303		0	0
GHCND:USC00413591	GLEN ROSE 2 W TX US	200.9	32.23333	-97.8	19830304		203	0
GHCND:USC00413591	GLEN ROSE 2 W TX US	200.9	32.23333	-97.8	19830305		0	0
GHCND:USC00413591	GLEN ROSE 2 W TX US	200.9	32.23333	-97.8	19830306		0	0
GHCND:USC00413591	GLEN ROSE 2 W TX US	200.9	32.23333	-97.8	19830307		0	0
GHCND:USC00413591	GLEN ROSE 2 W TX US	200.9	32.23333	-97.8	19830308		5	0
GHCND:USC00413591	GLEN ROSE 2 W TX US	200.9	32.23333	-97.8	19830309		0	0
GHCND:USC00413591	GLEN ROSE 2 W TX US	200.9	32.23333	-97.8	19830310		0	0
GHCND:USC00413591	GLEN ROSE 2 W TX US	200.9	32.23333	-97.8	19830311		0	0
GHCND:USC00413591	GLEN ROSE 2 W TX US	200.9	32.23333	-97.8	19830312		0	0
GHCND:USC00413591	GLEN ROSE 2 W TX US	200.9	32.23333	-97.8	19830313		0	0
GHCND:USC00413591	GLEN ROSE 2 W TX US	200.9	32.23333	-97.8	19830314		0	0
GHCND:USC00413591	GLEN ROSE 2 W TX US	200.9	32.23333	-97.8	19830315		66	0
GHCND:USC00413591	GLEN ROSE 2 W TX US	200.9	32.23333	-97.8	19830316		81	0
GHCND:USC00413591	GLEN ROSE 2 W TX US	200.9	32.23333	-97.8	19830317		0	0
GHCND:USC00413591	GLEN ROSE 2 W TX US	200.9	32.23333	-97.8	19830318		0	0
GHCND:USC00413591	GLEN ROSE 2 W TX US	200.9	32.23333	-97.8	19830319		0	0
GHCND:USC00413591	GLEN ROSE 2 W TX US	200.9	32.23333	-97.8	19830320		66	0
GHCND:USC00413591	GLEN ROSE 2 W TX US	200.9	32.23333	-97.8	19830321		3	0
GHCND:USC00413591	GLEN ROSE 2 W TX US	200.9	32.23333	-97.8	19830322		0	0
GHCND:USC00413591	GLEN ROSE 2 W TX US	200.9	32.23333	-97.8	19830323		0	0
GHCND:USC00413591	GLEN ROSE 2 W TX US	200.9	32.23333	-97.8	19830324		3	0
GHCND:USC00413591	GLEN ROSE 2 W TX US	200.9	32.23333	-97.8	19830325		0	0
GHCND:USC00413591	GLEN ROSE 2 W TX US	200.9	32.23333	-97.8	19830326		269	0
GHCND:USC00413591	GLEN ROSE 2 W TX US	200.9	32.23333	-97.8	19830327		3	0
GHCND:USC00413591	GLEN ROSE 2 W TX US	200.9	32.23333	-97.8	19830328		0	0

STATION	STATION_NAME	ELEVATION	LATITUDE	LONGITUDE	DATE	PRCP	SNOW	SNWD
GHCND:USC00413591	GLEN ROSE 2 W TX US	200.9	32.23333	-97.8	19830329		0	0
GHCND:USC00413591	GLEN ROSE 2 W TX US	200.9	32.23333	-97.8	19830330		0	0
GHCND:USC00413591	GLEN ROSE 2 W TX US	200.9	32.23333	-97.8	19830331		0	0
GHCND:USC00413591	GLEN ROSE 2 W TX US	200.9	32.23333	-97.8	19830401		8	0
GHCND:USC00413591	GLEN ROSE 2 W TX US	200.9	32.23333	-97.8	19830402		0	0
GHCND:USC00413591	GLEN ROSE 2 W TX US	200.9	32.23333	-97.8	19830403		0	0
GHCND:USC00413591	GLEN ROSE 2 W TX US	200.9	32.23333	-97.8	19830404		0	0
GHCND:USC00413591	GLEN ROSE 2 W TX US	200.9	32.23333	-97.8	19830405		5	0
GHCND:USC00413591	GLEN ROSE 2 W TX US	200.9	32.23333	-97.8	19830406		0	0
GHCND:USC00413591	GLEN ROSE 2 W TX US	200.9	32.23333	-97.8	19830407		0	0
GHCND:USC00413591	GLEN ROSE 2 W TX US	200.9	32.23333	-97.8	19830408		8	0
GHCND:USC00413591	GLEN ROSE 2 W TX US	200.9	32.23333	-97.8	19830409		3	0
GHCND:USC00413591	GLEN ROSE 2 W TX US	200.9	32.23333	-97.8	19830410		0	0
GHCND:USC00413591	GLEN ROSE 2 W TX US	200.9	32.23333	-97.8	19830411		0	0
GHCND:USC00413591	GLEN ROSE 2 W TX US	200.9	32.23333	-97.8	19830412		0	0
GHCND:USC00413591	GLEN ROSE 2 W TX US	200.9	32.23333	-97.8	19830413		5	0
GHCND:USC00413591	GLEN ROSE 2 W TX US	200.9	32.23333	-97.8	19830414		0	0
GHCND:USC00413591	GLEN ROSE 2 W TX US	200.9	32.23333	-97.8	19830415		0	0
GHCND:USC00413591	GLEN ROSE 2 W TX US	200.9	32.23333	-97.8	19830416		0	0
GHCND:USC00413591	GLEN ROSE 2 W TX US	200.9	32.23333	-97.8	19830417		0	0
GHCND:USC00413591	GLEN ROSE 2 W TX US	200.9	32.23333	-97.8	19830418		0	0
GHCND:USC00413591	GLEN ROSE 2 W TX US	200.9	32.23333	-97.8	19830419		0	0
GHCND:USC00413591	GLEN ROSE 2 W TX US	200.9	32.23333	-97.8	19830420		0	0
GHCND:USC00413591	GLEN ROSE 2 W TX US	200.9	32.23333	-97.8	19830421		3	0
GHCND:USC00413591	GLEN ROSE 2 W TX US	200.9	32.23333	-97.8	19830422		109	0
GHCND:USC00413591	GLEN ROSE 2 W TX US	200.9	32.23333	-97.8	19830423		0	0
GHCND:USC00413591	GLEN ROSE 2 W TX US	200.9	32.23333	-97.8	19830424		0	0
GHCND:USC00413591	GLEN ROSE 2 W TX US	200.9	32.23333	-97.8	19830425		0	0
GHCND:USC00413591	GLEN ROSE 2 W TX US	200.9	32.23333	-97.8	19830426		0	0
GHCND:USC00413591	GLEN ROSE 2 W TX US	200.9	32.23333	-97.8	19830427		0	0
GHCND:USC00413591	GLEN ROSE 2 W TX US	200.9	32.23333	-97.8	19830428		0	0
GHCND:USC00413591	GLEN ROSE 2 W TX US	200.9	32.23333	-97.8	19830429		0	0
GHCND:USC00413591	GLEN ROSE 2 W TX US	200.9	32.23333	-97.8	19830430		0	0
GHCND:USC00413591	GLEN ROSE 2 W TX US	200.9	32.23333	-97.8	19830501		0	0
GHCND:USC00413591	GLEN ROSE 2 W TX US	200.9	32.23333	-97.8	19830502		320	0
GHCND:USC00413591	GLEN ROSE 2 W TX US	200.9	32.23333	-97.8	19830503		3	0
GHCND:USC00413591	GLEN ROSE 2 W TX US	200.9	32.23333	-97.8	19830504		0	0

STATION	STATION_NAME	ELEVATION	LATITUDE	LONGITUDE	DATE	PRCP	SNOW	SNWD
GHCND:USC00413591	GLEN ROSE 2 W TX US	200.9	32.23333	-97.8	19830505	0	0	0
GHCND:USC00413591	GLEN ROSE 2 W TX US	200.9	32.23333	-97.8	19830506	0	0	0
GHCND:USC00413591	GLEN ROSE 2 W TX US	200.9	32.23333	-97.8	19830507	0	0	0
GHCND:USC00413591	GLEN ROSE 2 W TX US	200.9	32.23333	-97.8	19830508	0	0	0
GHCND:USC00413591	GLEN ROSE 2 W TX US	200.9	32.23333	-97.8	19830509	0	0	0
GHCND:USC00413591	GLEN ROSE 2 W TX US	200.9	32.23333	-97.8	19830510	43	0	0
GHCND:USC00413591	GLEN ROSE 2 W TX US	200.9	32.23333	-97.8	19830511	99	0	0
GHCND:USC00413591	GLEN ROSE 2 W TX US	200.9	32.23333	-97.8	19830512	3	0	0
GHCND:USC00413591	GLEN ROSE 2 W TX US	200.9	32.23333	-97.8	19830513	0	0	0
GHCND:USC00413591	GLEN ROSE 2 W TX US	200.9	32.23333	-97.8	19830514	381	0	0
GHCND:USC00413591	GLEN ROSE 2 W TX US	200.9	32.23333	-97.8	19830515	5	0	0
GHCND:USC00413591	GLEN ROSE 2 W TX US	200.9	32.23333	-97.8	19830516	0	0	0
GHCND:USC00413591	GLEN ROSE 2 W TX US	200.9	32.23333	-97.8	19830517	0	0	0
GHCND:USC00413591	GLEN ROSE 2 W TX US	200.9	32.23333	-97.8	19830518	33	0	0
GHCND:USC00413591	GLEN ROSE 2 W TX US	200.9	32.23333	-97.8	19830519	0	0	0
GHCND:USC00413591	GLEN ROSE 2 W TX US	200.9	32.23333	-97.8	19830520	56	0	0
GHCND:USC00413591	GLEN ROSE 2 W TX US	200.9	32.23333	-97.8	19830521	94	0	0
GHCND:USC00413591	GLEN ROSE 2 W TX US	200.9	32.23333	-97.8	19830522	0	0	0
GHCND:USC00413591	GLEN ROSE 2 W TX US	200.9	32.23333	-97.8	19830523	724	0	0
GHCND:USC00413591	GLEN ROSE 2 W TX US	200.9	32.23333	-97.8	19830524	0	0	0
GHCND:USC00413591	GLEN ROSE 2 W TX US	200.9	32.23333	-97.8	19830525	0	0	0
GHCND:USC00413591	GLEN ROSE 2 W TX US	200.9	32.23333	-97.8	19830526	3	0	0
GHCND:USC00413591	GLEN ROSE 2 W TX US	200.9	32.23333	-97.8	19830527	0	0	0
GHCND:USC00413591	GLEN ROSE 2 W TX US	200.9	32.23333	-97.8	19830528	15	0	0
GHCND:USC00413591	GLEN ROSE 2 W TX US	200.9	32.23333	-97.8	19830529	0	0	0
GHCND:USC00413591	GLEN ROSE 2 W TX US	200.9	32.23333	-97.8	19830530	69	0	0
GHCND:USC00413591	GLEN ROSE 2 W TX US	200.9	32.23333	-97.8	19830531	269	0	0
GHCND:USC00413591	GLEN ROSE 2 W TX US	200.9	32.23333	-97.8	19830601	3	0	0
GHCND:USC00413591	GLEN ROSE 2 W TX US	200.9	32.23333	-97.8	19830602	0	0	0
GHCND:USC00413591	GLEN ROSE 2 W TX US	200.9	32.23333	-97.8	19830603	0	0	0
GHCND:USC00413591	GLEN ROSE 2 W TX US	200.9	32.23333	-97.8	19830604	3	0	0
GHCND:USC00413591	GLEN ROSE 2 W TX US	200.9	32.23333	-97.8	19830605	0	0	0
GHCND:USC00413591	GLEN ROSE 2 W TX US	200.9	32.23333	-97.8	19830606	163	0	0
GHCND:USC00413591	GLEN ROSE 2 W TX US	200.9	32.23333	-97.8	19830607	0	0	0
GHCND:USC00413591	GLEN ROSE 2 W TX US	200.9	32.23333	-97.8	19830608	0	0	0
GHCND:USC00413591	GLEN ROSE 2 W TX US	200.9	32.23333	-97.8	19830609	0	0	0
GHCND:USC00413591	GLEN ROSE 2 W TX US	200.9	32.23333	-97.8	19830610	0	0	0

STATION	STATION_NAME	ELEVATION	LATITUDE	LONGITUDE	DATE	PRCP	SNOW	SNWD
GHCND:USC00413591	GLEN ROSE 2 W TX US	200.9	32.23333	-97.8	19830611	0	0	0
GHCND:USC00413591	GLEN ROSE 2 W TX US	200.9	32.23333	-97.8	19830612	0	0	0
GHCND:USC00413591	GLEN ROSE 2 W TX US	200.9	32.23333	-97.8	19830613	0	0	0
GHCND:USC00413591	GLEN ROSE 2 W TX US	200.9	32.23333	-97.8	19830614	23	0	0
GHCND:USC00413591	GLEN ROSE 2 W TX US	200.9	32.23333	-97.8	19830615	0	0	0
GHCND:USC00413591	GLEN ROSE 2 W TX US	200.9	32.23333	-97.8	19830616	0	0	0
GHCND:USC00413591	GLEN ROSE 2 W TX US	200.9	32.23333	-97.8	19830617	0	0	0
GHCND:USC00413591	GLEN ROSE 2 W TX US	200.9	32.23333	-97.8	19830618	0	0	0
GHCND:USC00413591	GLEN ROSE 2 W TX US	200.9	32.23333	-97.8	19830619	0	0	0
GHCND:USC00413591	GLEN ROSE 2 W TX US	200.9	32.23333	-97.8	19830620	0	0	0
GHCND:USC00413591	GLEN ROSE 2 W TX US	200.9	32.23333	-97.8	19830621	0	0	0
GHCND:USC00413591	GLEN ROSE 2 W TX US	200.9	32.23333	-97.8	19830622	0	0	0
GHCND:USC00413591	GLEN ROSE 2 W TX US	200.9	32.23333	-97.8	19830623	10	0	0
GHCND:USC00413591	GLEN ROSE 2 W TX US	200.9	32.23333	-97.8	19830624	97	0	0
GHCND:USC00413591	GLEN ROSE 2 W TX US	200.9	32.23333	-97.8	19830625	3	0	0
GHCND:USC00413591	GLEN ROSE 2 W TX US	200.9	32.23333	-97.8	19830626	0	0	0
GHCND:USC00413591	GLEN ROSE 2 W TX US	200.9	32.23333	-97.8	19830627	0	0	0
GHCND:USC00413591	GLEN ROSE 2 W TX US	200.9	32.23333	-97.8	19830628	25	0	0
GHCND:USC00413591	GLEN ROSE 2 W TX US	200.9	32.23333	-97.8	19830629	0	0	0
GHCND:USC00413591	GLEN ROSE 2 W TX US	200.9	32.23333	-97.8	19830630	0	0	0
GHCND:USC00413591	GLEN ROSE 2 W TX US	200.9	32.23333	-97.8	19830701	0	0	0
GHCND:USC00413591	GLEN ROSE 2 W TX US	200.9	32.23333	-97.8	19830702	0	0	0
GHCND:USC00413591	GLEN ROSE 2 W TX US	200.9	32.23333	-97.8	19830703	0	0	0
GHCND:USC00413591	GLEN ROSE 2 W TX US	200.9	32.23333	-97.8	19830704	0	0	0
GHCND:USC00413591	GLEN ROSE 2 W TX US	200.9	32.23333	-97.8	19830705	0	0	0
GHCND:USC00413591	GLEN ROSE 2 W TX US	200.9	32.23333	-97.8	19830706	0	0	0
GHCND:USC00413591	GLEN ROSE 2 W TX US	200.9	32.23333	-97.8	19830707	0	0	0
GHCND:USC00413591	GLEN ROSE 2 W TX US	200.9	32.23333	-97.8	19830708	0	0	0
GHCND:USC00413591	GLEN ROSE 2 W TX US	200.9	32.23333	-97.8	19830709	0	0	0
GHCND:USC00413591	GLEN ROSE 2 W TX US	200.9	32.23333	-97.8	19830710	0	0	0
GHCND:USC00413591	GLEN ROSE 2 W TX US	200.9	32.23333	-97.8	19830711	0	0	0
GHCND:USC00413591	GLEN ROSE 2 W TX US	200.9	32.23333	-97.8	19830712	0	0	0
GHCND:USC00413591	GLEN ROSE 2 W TX US	200.9	32.23333	-97.8	19830713	0	0	0
GHCND:USC00413591	GLEN ROSE 2 W TX US	200.9	32.23333	-97.8	19830714	33	0	0
GHCND:USC00413591	GLEN ROSE 2 W TX US	200.9	32.23333	-97.8	19830715	28	0	0
GHCND:USC00413591	GLEN ROSE 2 W TX US	200.9	32.23333	-97.8	19830716	18	0	0
GHCND:USC00413591	GLEN ROSE 2 W TX US	200.9	32.23333	-97.8	19830717	114	0	0

STATION	STATION_NAME	ELEVATION	LATITUDE	LONGITUDE	DATE	PRCP	SNOW	SNWD
GHCND:USC00413591	GLEN ROSE 2 W TX US	200.9	32.23333	-97.8	19830718	0	0	0
GHCND:USC00413591	GLEN ROSE 2 W TX US	200.9	32.23333	-97.8	19830719	0	0	0
GHCND:USC00413591	GLEN ROSE 2 W TX US	200.9	32.23333	-97.8	19830720	0	0	0
GHCND:USC00413591	GLEN ROSE 2 W TX US	200.9	32.23333	-97.8	19830721	0	0	0
GHCND:USC00413591	GLEN ROSE 2 W TX US	200.9	32.23333	-97.8	19830722	0	0	0
GHCND:USC00413591	GLEN ROSE 2 W TX US	200.9	32.23333	-97.8	19830723	0	0	0
GHCND:USC00413591	GLEN ROSE 2 W TX US	200.9	32.23333	-97.8	19830724	0	0	0
GHCND:USC00413591	GLEN ROSE 2 W TX US	200.9	32.23333	-97.8	19830725	0	0	0
GHCND:USC00413591	GLEN ROSE 2 W TX US	200.9	32.23333	-97.8	19830726	0	0	0
GHCND:USC00413591	GLEN ROSE 2 W TX US	200.9	32.23333	-97.8	19830727	0	0	0
GHCND:USC00413591	GLEN ROSE 2 W TX US	200.9	32.23333	-97.8	19830728	0	0	0
GHCND:USC00413591	GLEN ROSE 2 W TX US	200.9	32.23333	-97.8	19830729	0	0	0
GHCND:USC00413591	GLEN ROSE 2 W TX US	200.9	32.23333	-97.8	19830730	0	0	0
GHCND:USC00413591	GLEN ROSE 2 W TX US	200.9	32.23333	-97.8	19830731	0	0	0
GHCND:USC00413591	GLEN ROSE 2 W TX US	200.9	32.23333	-97.8	19830801	0	0	0
GHCND:USC00413591	GLEN ROSE 2 W TX US	200.9	32.23333	-97.8	19830802	0	0	0
GHCND:USC00413591	GLEN ROSE 2 W TX US	200.9	32.23333	-97.8	19830803	0	0	0
GHCND:USC00413591	GLEN ROSE 2 W TX US	200.9	32.23333	-97.8	19830804	41	0	0
GHCND:USC00413591	GLEN ROSE 2 W TX US	200.9	32.23333	-97.8	19830805	0	0	0
GHCND:USC00413591	GLEN ROSE 2 W TX US	200.9	32.23333	-97.8	19830806	0	0	0
GHCND:USC00413591	GLEN ROSE 2 W TX US	200.9	32.23333	-97.8	19830807	0	0	0
GHCND:USC00413591	GLEN ROSE 2 W TX US	200.9	32.23333	-97.8	19830808	43	0	0
GHCND:USC00413591	GLEN ROSE 2 W TX US	200.9	32.23333	-97.8	19830809	0	0	0
GHCND:USC00413591	GLEN ROSE 2 W TX US	200.9	32.23333	-97.8	19830810	10	0	0
GHCND:USC00413591	GLEN ROSE 2 W TX US	200.9	32.23333	-97.8	19830811	3	0	0
GHCND:USC00413591	GLEN ROSE 2 W TX US	200.9	32.23333	-97.8	19830812	0	0	0
GHCND:USC00413591	GLEN ROSE 2 W TX US	200.9	32.23333	-97.8	19830813	0	0	0
GHCND:USC00413591	GLEN ROSE 2 W TX US	200.9	32.23333	-97.8	19830814	0	0	0
GHCND:USC00413591	GLEN ROSE 2 W TX US	200.9	32.23333	-97.8	19830815	0	0	0
GHCND:USC00413591	GLEN ROSE 2 W TX US	200.9	32.23333	-97.8	19830816	3	0	0
GHCND:USC00413591	GLEN ROSE 2 W TX US	200.9	32.23333	-97.8	19830817	0	0	0
GHCND:USC00413591	GLEN ROSE 2 W TX US	200.9	32.23333	-97.8	19830818	36	0	0
GHCND:USC00413591	GLEN ROSE 2 W TX US	200.9	32.23333	-97.8	19830819	411	0	0
GHCND:USC00413591	GLEN ROSE 2 W TX US	200.9	32.23333	-97.8	19830820	0	0	0
GHCND:USC00413591	GLEN ROSE 2 W TX US	200.9	32.23333	-97.8	19830821	0	0	0
GHCND:USC00413591	GLEN ROSE 2 W TX US	200.9	32.23333	-97.8	19830822	0	0	0
GHCND:USC00413591	GLEN ROSE 2 W TX US	200.9	32.23333	-97.8	19830823	0	0	0



STATION	STATION_NAME	ELEVATION	LATITUDE	LONGITUDE	DATE	PRCP	SNOW	SNWD	
GHCND:USC00413591	GLEN ROSE 2 W TX US	200.9	32.23333	-97.8	19830824		0	0	0
GHCND:USC00413591	GLEN ROSE 2 W TX US	200.9	32.23333	-97.8	19830825		0	0	0
GHCND:USC00413591	GLEN ROSE 2 W TX US	200.9	32.23333	-97.8	19830826		0	0	0
GHCND:USC00413591	GLEN ROSE 2 W TX US	200.9	32.23333	-97.8	19830827		0	0	0
GHCND:USC00413591	GLEN ROSE 2 W TX US	200.9	32.23333	-97.8	19830828		0	0	0
GHCND:USC00413591	GLEN ROSE 2 W TX US	200.9	32.23333	-97.8	19830829		0	0	0
GHCND:USC00413591	GLEN ROSE 2 W TX US	200.9	32.23333	-97.8	19830830		0	0	0
GHCND:USC00413591	GLEN ROSE 2 W TX US	200.9	32.23333	-97.8	19830831		0	0	0
GHCND:USC00413591	GLEN ROSE 2 W TX US	200.9	32.23333	-97.8	19830901		20	0	0
GHCND:USC00413591	GLEN ROSE 2 W TX US	200.9	32.23333	-97.8	19830902		0	0	0
GHCND:USC00413591	GLEN ROSE 2 W TX US	200.9	32.23333	-97.8	19830903		0	0	0
GHCND:USC00413591	GLEN ROSE 2 W TX US	200.9	32.23333	-97.8	19830904		0	0	0
GHCND:USC00413591	GLEN ROSE 2 W TX US	200.9	32.23333	-97.8	19830905		0	0	0
GHCND:USC00413591	GLEN ROSE 2 W TX US	200.9	32.23333	-97.8	19830906		0	0	0
GHCND:USC00413591	GLEN ROSE 2 W TX US	200.9	32.23333	-97.8	19830907		0	0	0
GHCND:USC00413591	GLEN ROSE 2 W TX US	200.9	32.23333	-97.8	19830908		0	0	0
GHCND:USC00413591	GLEN ROSE 2 W TX US	200.9	32.23333	-97.8	19830909		0	0	0
GHCND:USC00413591	GLEN ROSE 2 W TX US	200.9	32.23333	-97.8	19830910		0	0	0
GHCND:USC00413591	GLEN ROSE 2 W TX US	200.9	32.23333	-97.8	19830911		0	0	0
GHCND:USC00413591	GLEN ROSE 2 W TX US	200.9	32.23333	-97.8	19830912		0	0	0
GHCND:USC00413591	GLEN ROSE 2 W TX US	200.9	32.23333	-97.8	19830913		3	0	0
GHCND:USC00413591	GLEN ROSE 2 W TX US	200.9	32.23333	-97.8	19830914		0	0	0
GHCND:USC00413591	GLEN ROSE 2 W TX US	200.9	32.23333	-97.8	19830915		0	0	0
GHCND:USC00413591	GLEN ROSE 2 W TX US	200.9	32.23333	-97.8	19830916		0	0	0
GHCND:USC00413591	GLEN ROSE 2 W TX US	200.9	32.23333	-97.8	19830917		0	0	0
GHCND:USC00413591	GLEN ROSE 2 W TX US	200.9	32.23333	-97.8	19830918		452	0	0
GHCND:USC00413591	GLEN ROSE 2 W TX US	200.9	32.23333	-97.8	19830919		5	0	0
GHCND:USC00413591	GLEN ROSE 2 W TX US	200.9	32.23333	-97.8	19830920		3	0	0
GHCND:USC00413591	GLEN ROSE 2 W TX US	200.9	32.23333	-97.8	19830921		0	0	0
GHCND:USC00413591	GLEN ROSE 2 W TX US	200.9	32.23333	-97.8	19830922		0	0	0
GHCND:USC00413591	GLEN ROSE 2 W TX US	200.9	32.23333	-97.8	19830923		0	0	0
GHCND:USC00413591	GLEN ROSE 2 W TX US	200.9	32.23333	-97.8	19830924		0	0	0
GHCND:USC00413591	GLEN ROSE 2 W TX US	200.9	32.23333	-97.8	19830925		0	0	0
GHCND:USC00413591	GLEN ROSE 2 W TX US	200.9	32.23333	-97.8	19830926		0	0	0
GHCND:USC00413591	GLEN ROSE 2 W TX US	200.9	32.23333	-97.8	19830927		0	0	0
GHCND:USC00413591	GLEN ROSE 2 W TX US	200.9	32.23333	-97.8	19830928		0	0	0
GHCND:USC00413591	GLEN ROSE 2 W TX US	200.9	32.23333	-97.8	19830929		0	0	0

STATION	STATION_NAME	ELEVATION	LATITUDE	LONGITUDE	DATE	PRCP	SNOW	SNWD
GHCND:USC00413591	GLEN ROSE 2 W TX US	200.9	32.23333	-97.8	19830930	0	0	0
GHCND:USC00413591	GLEN ROSE 2 W TX US	200.9	32.23333	-97.8	19831001	0	0	0
GHCND:USC00413591	GLEN ROSE 2 W TX US	200.9	32.23333	-97.8	19831002	0	0	0
GHCND:USC00413591	GLEN ROSE 2 W TX US	200.9	32.23333	-97.8	19831003	0	0	0
GHCND:USC00413591	GLEN ROSE 2 W TX US	200.9	32.23333	-97.8	19831004	0	0	0
GHCND:USC00413591	GLEN ROSE 2 W TX US	200.9	32.23333	-97.8	19831005	0	0	0
GHCND:USC00413591	GLEN ROSE 2 W TX US	200.9	32.23333	-97.8	19831006	86	0	0
GHCND:USC00413591	GLEN ROSE 2 W TX US	200.9	32.23333	-97.8	19831007	239	0	0
GHCND:USC00413591	GLEN ROSE 2 W TX US	200.9	32.23333	-97.8	19831008	3	0	0
GHCND:USC00413591	GLEN ROSE 2 W TX US	200.9	32.23333	-97.8	19831009	58	0	0
GHCND:USC00413591	GLEN ROSE 2 W TX US	200.9	32.23333	-97.8	19831010	3	0	0
GHCND:USC00413591	GLEN ROSE 2 W TX US	200.9	32.23333	-97.8	19831011	0	0	0
GHCND:USC00413591	GLEN ROSE 2 W TX US	200.9	32.23333	-97.8	19831012	0	0	0
GHCND:USC00413591	GLEN ROSE 2 W TX US	200.9	32.23333	-97.8	19831013	0	0	0
GHCND:USC00413591	GLEN ROSE 2 W TX US	200.9	32.23333	-97.8	19831014	0	0	0
GHCND:USC00413591	GLEN ROSE 2 W TX US	200.9	32.23333	-97.8	19831015	0	0	0
GHCND:USC00413591	GLEN ROSE 2 W TX US	200.9	32.23333	-97.8	19831016	0	0	0
GHCND:USC00413591	GLEN ROSE 2 W TX US	200.9	32.23333	-97.8	19831017	0	0	0
GHCND:USC00413591	GLEN ROSE 2 W TX US	200.9	32.23333	-97.8	19831018	0	0	0
GHCND:USC00413591	GLEN ROSE 2 W TX US	200.9	32.23333	-97.8	19831019	0	0	0
GHCND:USC00413591	GLEN ROSE 2 W TX US	200.9	32.23333	-97.8	19831020	38	0	0
GHCND:USC00413591	GLEN ROSE 2 W TX US	200.9	32.23333	-97.8	19831021	0	0	0
GHCND:USC00413591	GLEN ROSE 2 W TX US	200.9	32.23333	-97.8	19831022	0	0	0
GHCND:USC00413591	GLEN ROSE 2 W TX US	200.9	32.23333	-97.8	19831023	0	0	0
GHCND:USC00413591	GLEN ROSE 2 W TX US	200.9	32.23333	-97.8	19831024	0	0	0
GHCND:USC00413591	GLEN ROSE 2 W TX US	200.9	32.23333	-97.8	19831025	0	0	0
GHCND:USC00413591	GLEN ROSE 2 W TX US	200.9	32.23333	-97.8	19831026	0	0	0
GHCND:USC00413591	GLEN ROSE 2 W TX US	200.9	32.23333	-97.8	19831027	0	0	0
GHCND:USC00413591	GLEN ROSE 2 W TX US	200.9	32.23333	-97.8	19831028	0	0	0
GHCND:USC00413591	GLEN ROSE 2 W TX US	200.9	32.23333	-97.8	19831029	0	0	0
GHCND:USC00413591	GLEN ROSE 2 W TX US	200.9	32.23333	-97.8	19831030	0	0	0
GHCND:USC00413591	GLEN ROSE 2 W TX US	200.9	32.23333	-97.8	19831031	0	0	0
GHCND:USC00413591	GLEN ROSE 2 W TX US	200.9	32.23333	-97.8	19831101	0	0	0
GHCND:USC00413591	GLEN ROSE 2 W TX US	200.9	32.23333	-97.8	19831102	0	0	0
GHCND:USC00413591	GLEN ROSE 2 W TX US	200.9	32.23333	-97.8	19831103	8	0	0
GHCND:USC00413591	GLEN ROSE 2 W TX US	200.9	32.23333	-97.8	19831104	8	0	0
GHCND:USC00413591	GLEN ROSE 2 W TX US	200.9	32.23333	-97.8	19831105	5	0	0

STATION	STATION_NAME	ELEVATION	LATITUDE	LONGITUDE	DATE	PRCP	SNOW	SNWD
GHCND:USC00413591	GLEN ROSE 2 W TX US	200.9	32.23333	-97.8	19831106		36	0
GHCND:USC00413591	GLEN ROSE 2 W TX US	200.9	32.23333	-97.8	19831107		3	0
GHCND:USC00413591	GLEN ROSE 2 W TX US	200.9	32.23333	-97.8	19831108		0	0
GHCND:USC00413591	GLEN ROSE 2 W TX US	200.9	32.23333	-97.8	19831109		0	0
GHCND:USC00413591	GLEN ROSE 2 W TX US	200.9	32.23333	-97.8	19831110		0	0
GHCND:USC00413591	GLEN ROSE 2 W TX US	200.9	32.23333	-97.8	19831111		0	0
GHCND:USC00413591	GLEN ROSE 2 W TX US	200.9	32.23333	-97.8	19831112		0	0
GHCND:USC00413591	GLEN ROSE 2 W TX US	200.9	32.23333	-97.8	19831113		0	0
GHCND:USC00413591	GLEN ROSE 2 W TX US	200.9	32.23333	-97.8	19831114		0	0
GHCND:USC00413591	GLEN ROSE 2 W TX US	200.9	32.23333	-97.8	19831115		0	0
GHCND:USC00413591	GLEN ROSE 2 W TX US	200.9	32.23333	-97.8	19831116		0	0
GHCND:USC00413591	GLEN ROSE 2 W TX US	200.9	32.23333	-97.8	19831117		0	0
GHCND:USC00413591	GLEN ROSE 2 W TX US	200.9	32.23333	-97.8	19831118		0	0
GHCND:USC00413591	GLEN ROSE 2 W TX US	200.9	32.23333	-97.8	19831119		13	0
GHCND:USC00413591	GLEN ROSE 2 W TX US	200.9	32.23333	-97.8	19831120		0	0
GHCND:USC00413591	GLEN ROSE 2 W TX US	200.9	32.23333	-97.8	19831121		0	0
GHCND:USC00413591	GLEN ROSE 2 W TX US	200.9	32.23333	-97.8	19831122		0	0
GHCND:USC00413591	GLEN ROSE 2 W TX US	200.9	32.23333	-97.8	19831123		119	0
GHCND:USC00413591	GLEN ROSE 2 W TX US	200.9	32.23333	-97.8	19831124		5	0
GHCND:USC00413591	GLEN ROSE 2 W TX US	200.9	32.23333	-97.8	19831125		3	0
GHCND:USC00413591	GLEN ROSE 2 W TX US	200.9	32.23333	-97.8	19831126		3	0
GHCND:USC00413591	GLEN ROSE 2 W TX US	200.9	32.23333	-97.8	19831127		99	0
GHCND:USC00413591	GLEN ROSE 2 W TX US	200.9	32.23333	-97.8	19831128		3	0
GHCND:USC00413591	GLEN ROSE 2 W TX US	200.9	32.23333	-97.8	19831129		3	0
GHCND:USC00413591	GLEN ROSE 2 W TX US	200.9	32.23333	-97.8	19831130		0	0
GHCND:USC00413591	GLEN ROSE 2 W TX US	200.9	32.23333	-97.8	19831201		8	0
GHCND:USC00413591	GLEN ROSE 2 W TX US	200.9	32.23333	-97.8	19831202		13	0
GHCND:USC00413591	GLEN ROSE 2 W TX US	200.9	32.23333	-97.8	19831203		41	0
GHCND:USC00413591	GLEN ROSE 2 W TX US	200.9	32.23333	-97.8	19831204		3	0
GHCND:USC00413591	GLEN ROSE 2 W TX US	200.9	32.23333	-97.8	19831205		0	0
GHCND:USC00413591	GLEN ROSE 2 W TX US	200.9	32.23333	-97.8	19831206		0	0
GHCND:USC00413591	GLEN ROSE 2 W TX US	200.9	32.23333	-97.8	19831207		0	0
GHCND:USC00413591	GLEN ROSE 2 W TX US	200.9	32.23333	-97.8	19831208		0	0
GHCND:USC00413591	GLEN ROSE 2 W TX US	200.9	32.23333	-97.8	19831209		0	0
GHCND:USC00413591	GLEN ROSE 2 W TX US	200.9	32.23333	-97.8	19831210		0	0
GHCND:USC00413591	GLEN ROSE 2 W TX US	200.9	32.23333	-97.8	19831211		0	0
GHCND:USC00413591	GLEN ROSE 2 W TX US	200.9	32.23333	-97.8	19831212		0	0

STATION	STATION_NAME	ELEVATION	LATITUDE	LONGITUDE	DATE	PRCP	SNOW	SNWD
GHCND:USC00413591	GLEN ROSE 2 W TX US	200.9	32.23333	-97.8	19831213		0	0
GHCND:USC00413591	GLEN ROSE 2 W TX US	200.9	32.23333	-97.8	19831214		0	0
GHCND:USC00413591	GLEN ROSE 2 W TX US	200.9	32.23333	-97.8	19831215		0	0
GHCND:USC00413591	GLEN ROSE 2 W TX US	200.9	32.23333	-97.8	19831216		155	89
GHCND:USC00413591	GLEN ROSE 2 W TX US	200.9	32.23333	-97.8	19831217		3	0
GHCND:USC00413591	GLEN ROSE 2 W TX US	200.9	32.23333	-97.8	19831218		3	0
GHCND:USC00413591	GLEN ROSE 2 W TX US	200.9	32.23333	-97.8	19831219		0	0
GHCND:USC00413591	GLEN ROSE 2 W TX US	200.9	32.23333	-97.8	19831220		0	0
GHCND:USC00413591	GLEN ROSE 2 W TX US	200.9	32.23333	-97.8	19831221		0	0
GHCND:USC00413591	GLEN ROSE 2 W TX US	200.9	32.23333	-97.8	19831222		5	9999
GHCND:USC00413591	GLEN ROSE 2 W TX US	200.9	32.23333	-97.8	19831223		0	0
GHCND:USC00413591	GLEN ROSE 2 W TX US	200.9	32.23333	-97.8	19831224		0	0
GHCND:USC00413591	GLEN ROSE 2 W TX US	200.9	32.23333	-97.8	19831225		0	0
GHCND:USC00413591	GLEN ROSE 2 W TX US	200.9	32.23333	-97.8	19831226		0	0
GHCND:USC00413591	GLEN ROSE 2 W TX US	200.9	32.23333	-97.8	19831227		0	0
GHCND:USC00413591	GLEN ROSE 2 W TX US	200.9	32.23333	-97.8	19831228		0	0
GHCND:USC00413591	GLEN ROSE 2 W TX US	200.9	32.23333	-97.8	19831229		0	0
GHCND:USC00413591	GLEN ROSE 2 W TX US	200.9	32.23333	-97.8	19831230		0	0
GHCND:USC00413591	GLEN ROSE 2 W TX US	200.9	32.23333	-97.8	19831231		0	0
GHCND:USC00413591	GLEN ROSE 2 W TX US	200.9	32.23333	-97.8	19840101		0	0
GHCND:USC00413591	GLEN ROSE 2 W TX US	200.9	32.23333	-97.8	19840102		0	0
GHCND:USC00413591	GLEN ROSE 2 W TX US	200.9	32.23333	-97.8	19840103		0	0
GHCND:USC00413591	GLEN ROSE 2 W TX US	200.9	32.23333	-97.8	19840104		0	0
GHCND:USC00413591	GLEN ROSE 2 W TX US	200.9	32.23333	-97.8	19840105		0	0
GHCND:USC00413591	GLEN ROSE 2 W TX US	200.9	32.23333	-97.8	19840106		0	0
GHCND:USC00413591	GLEN ROSE 2 W TX US	200.9	32.23333	-97.8	19840107		0	0
GHCND:USC00413591	GLEN ROSE 2 W TX US	200.9	32.23333	-97.8	19840108		0	0
GHCND:USC00413591	GLEN ROSE 2 W TX US	200.9	32.23333	-97.8	19840109		251	0
GHCND:USC00413591	GLEN ROSE 2 W TX US	200.9	32.23333	-97.8	19840110		25	0
GHCND:USC00413591	GLEN ROSE 2 W TX US	200.9	32.23333	-97.8	19840111		3	0
GHCND:USC00413591	GLEN ROSE 2 W TX US	200.9	32.23333	-97.8	19840112		0	0
GHCND:USC00413591	GLEN ROSE 2 W TX US	200.9	32.23333	-97.8	19840113		0	0
GHCND:USC00413591	GLEN ROSE 2 W TX US	200.9	32.23333	-97.8	19840114		0	0
GHCND:USC00413591	GLEN ROSE 2 W TX US	200.9	32.23333	-97.8	19840115		3	0
GHCND:USC00413591	GLEN ROSE 2 W TX US	200.9	32.23333	-97.8	19840116		0	0
GHCND:USC00413591	GLEN ROSE 2 W TX US	200.9	32.23333	-97.8	19840117		0	0
GHCND:USC00413591	GLEN ROSE 2 W TX US	200.9	32.23333	-97.8	19840118		0	0

STATION	STATION_NAME	ELEVATION	LATITUDE	LONGITUDE	DATE	PRCP	SNOW	SNWD
GHCND:USC00413591	GLEN ROSE 2 W TX US	200.9	32.23333	-97.8	19840119		0	0 9999
GHCND:USC00413591	GLEN ROSE 2 W TX US	200.9	32.23333	-97.8	19840120		0	0 9999
GHCND:USC00413591	GLEN ROSE 2 W TX US	200.9	32.23333	-97.8	19840121		0	0 9999
GHCND:USC00413591	GLEN ROSE 2 W TX US	200.9	32.23333	-97.8	19840122		10	0 9999
GHCND:USC00413591	GLEN ROSE 2 W TX US	200.9	32.23333	-97.8	19840123		8	0 9999
GHCND:USC00413591	GLEN ROSE 2 W TX US	200.9	32.23333	-97.8	19840124		0	0 9999
GHCND:USC00413591	GLEN ROSE 2 W TX US	200.9	32.23333	-97.8	19840125		0	0 9999
GHCND:USC00413591	GLEN ROSE 2 W TX US	200.9	32.23333	-97.8	19840126		0	0 9999
GHCND:USC00413591	GLEN ROSE 2 W TX US	200.9	32.23333	-97.8	19840127		0	0 9999
GHCND:USC00413591	GLEN ROSE 2 W TX US	200.9	32.23333	-97.8	19840128		0	0 9999
GHCND:USC00413591	GLEN ROSE 2 W TX US	200.9	32.23333	-97.8	19840129		0	0 9999
GHCND:USC00413591	GLEN ROSE 2 W TX US	200.9	32.23333	-97.8	19840130		0	0 9999
GHCND:USC00413591	GLEN ROSE 2 W TX US	200.9	32.23333	-97.8	19840131		0	0 9999
GHCND:USC00413591	GLEN ROSE 2 W TX US	200.9	32.23333	-97.8	19840201		0	0 9999
GHCND:USC00413591	GLEN ROSE 2 W TX US	200.9	32.23333	-97.8	19840202		0	0 9999
GHCND:USC00413591	GLEN ROSE 2 W TX US	200.9	32.23333	-97.8	19840203		0	0 9999
GHCND:USC00413591	GLEN ROSE 2 W TX US	200.9	32.23333	-97.8	19840204		0	0 9999
GHCND:USC00413591	GLEN ROSE 2 W TX US	200.9	32.23333	-97.8	19840205		0	0 9999
GHCND:USC00413591	GLEN ROSE 2 W TX US	200.9	32.23333	-97.8	19840206		0	0 9999
GHCND:USC00413591	GLEN ROSE 2 W TX US	200.9	32.23333	-97.8	19840207		0	0 9999
GHCND:USC00413591	GLEN ROSE 2 W TX US	200.9	32.23333	-97.8	19840208		0	0 9999
GHCND:USC00413591	GLEN ROSE 2 W TX US	200.9	32.23333	-97.8	19840209		48	0 9999
GHCND:USC00413591	GLEN ROSE 2 W TX US	200.9	32.23333	-97.8	19840210		0	0 9999
GHCND:USC00413591	GLEN ROSE 2 W TX US	200.9	32.23333	-97.8	19840211		0	0 9999
GHCND:USC00413591	GLEN ROSE 2 W TX US	200.9	32.23333	-97.8	19840212		0	0 9999
GHCND:USC00413591	GLEN ROSE 2 W TX US	200.9	32.23333	-97.8	19840213		0	0 9999
GHCND:USC00413591	GLEN ROSE 2 W TX US	200.9	32.23333	-97.8	19840214		0	0 9999
GHCND:USC00413591	GLEN ROSE 2 W TX US	200.9	32.23333	-97.8	19840215		0	0 9999
GHCND:USC00413591	GLEN ROSE 2 W TX US	200.9	32.23333	-97.8	19840216		0	0 9999
GHCND:USC00413591	GLEN ROSE 2 W TX US	200.9	32.23333	-97.8	19840217		0	0 9999
GHCND:USC00413591	GLEN ROSE 2 W TX US	200.9	32.23333	-97.8	19840218		79	0 9999
GHCND:USC00413591	GLEN ROSE 2 W TX US	200.9	32.23333	-97.8	19840219		0	0 9999
GHCND:USC00413591	GLEN ROSE 2 W TX US	200.9	32.23333	-97.8	19840220		41	0 9999
GHCND:USC00413591	GLEN ROSE 2 W TX US	200.9	32.23333	-97.8	19840221		3	0 9999
GHCND:USC00413591	GLEN ROSE 2 W TX US	200.9	32.23333	-97.8	19840222		0	0 9999
GHCND:USC00413591	GLEN ROSE 2 W TX US	200.9	32.23333	-97.8	19840223		0	0 9999
GHCND:USC00413591	GLEN ROSE 2 W TX US	200.9	32.23333	-97.8	19840224		0	0 9999

STATION	STATION_NAME	ELEVATION	LATITUDE	LONGITUDE	DATE	PRCP	SNOW	SNWD
GHCND:USC00413591	GLEN ROSE 2 W TX US	200.9	32.23333	-97.8	19840225	0	0	9999
GHCND:USC00413591	GLEN ROSE 2 W TX US	200.9	32.23333	-97.8	19840226	201	0	9999
GHCND:USC00413591	GLEN ROSE 2 W TX US	200.9	32.23333	-97.8	19840227	25	0	9999
GHCND:USC00413591	GLEN ROSE 2 W TX US	200.9	32.23333	-97.8	19840228	0	0	9999
GHCND:USC00413591	GLEN ROSE 2 W TX US	200.9	32.23333	-97.8	19840229	0	0	9999
GHCND:USC00413591	GLEN ROSE 2 W TX US	200.9	32.23333	-97.8	19840301	0	0	9999
GHCND:USC00413591	GLEN ROSE 2 W TX US	200.9	32.23333	-97.8	19840302	0	0	9999
GHCND:USC00413591	GLEN ROSE 2 W TX US	200.9	32.23333	-97.8	19840303	0	0	9999
GHCND:USC00413591	GLEN ROSE 2 W TX US	200.9	32.23333	-97.8	19840304	10	0	9999
GHCND:USC00413591	GLEN ROSE 2 W TX US	200.9	32.23333	-97.8	19840305	3	0	9999
GHCND:USC00413591	GLEN ROSE 2 W TX US	200.9	32.23333	-97.8	19840306	0	0	9999
GHCND:USC00413591	GLEN ROSE 2 W TX US	200.9	32.23333	-97.8	19840307	0	0	9999
GHCND:USC00413591	GLEN ROSE 2 W TX US	200.9	32.23333	-97.8	19840308	0	0	9999
GHCND:USC00413591	GLEN ROSE 2 W TX US	200.9	32.23333	-97.8	19840309	0	0	9999
GHCND:USC00413591	GLEN ROSE 2 W TX US	200.9	32.23333	-97.8	19840310	69	0	9999
GHCND:USC00413591	GLEN ROSE 2 W TX US	200.9	32.23333	-97.8	19840311	102	0	9999
GHCND:USC00413591	GLEN ROSE 2 W TX US	200.9	32.23333	-97.8	19840312	531	0	9999
GHCND:USC00413591	GLEN ROSE 2 W TX US	200.9	32.23333	-97.8	19840313	0	0	9999
GHCND:USC00413591	GLEN ROSE 2 W TX US	200.9	32.23333	-97.8	19840314	0	0	9999
GHCND:USC00413591	GLEN ROSE 2 W TX US	200.9	32.23333	-97.8	19840315	0	0	9999
GHCND:USC00413591	GLEN ROSE 2 W TX US	200.9	32.23333	-97.8	19840316	0	0	9999
GHCND:USC00413591	GLEN ROSE 2 W TX US	200.9	32.23333	-97.8	19840317	0	0	9999
GHCND:USC00413591	GLEN ROSE 2 W TX US	200.9	32.23333	-97.8	19840318	0	0	9999
GHCND:USC00413591	GLEN ROSE 2 W TX US	200.9	32.23333	-97.8	19840319	28	0	9999
GHCND:USC00413591	GLEN ROSE 2 W TX US	200.9	32.23333	-97.8	19840320	0	0	9999
GHCND:USC00413591	GLEN ROSE 2 W TX US	200.9	32.23333	-97.8	19840321	0	0	9999
GHCND:USC00413591	GLEN ROSE 2 W TX US	200.9	32.23333	-97.8	19840322	0	0	9999
GHCND:USC00413591	GLEN ROSE 2 W TX US	200.9	32.23333	-97.8	19840323	780	0	9999
GHCND:USC00413591	GLEN ROSE 2 W TX US	200.9	32.23333	-97.8	19840324	3	0	9999
GHCND:USC00413591	GLEN ROSE 2 W TX US	200.9	32.23333	-97.8	19840325	0	0	9999
GHCND:USC00413591	GLEN ROSE 2 W TX US	200.9	32.23333	-97.8	19840326	0	0	9999
GHCND:USC00413591	GLEN ROSE 2 W TX US	200.9	32.23333	-97.8	19840327	0	0	9999
GHCND:USC00413591	GLEN ROSE 2 W TX US	200.9	32.23333	-97.8	19840328	0	0	9999
GHCND:USC00413591	GLEN ROSE 2 W TX US	200.9	32.23333	-97.8	19840329	0	0	9999
GHCND:USC00413591	GLEN ROSE 2 W TX US	200.9	32.23333	-97.8	19840330	3	0	9999
GHCND:USC00413591	GLEN ROSE 2 W TX US	200.9	32.23333	-97.8	19840331	0	0	9999
GHCND:USC00413591	GLEN ROSE 2 W TX US	200.9	32.23333	-97.8	19840401	0	0	9999

STATION	STATION_NAME	ELEVATION	LATITUDE	LONGITUDE	DATE	PRCP	SNOW	SNWD
GHCND:USC00413591	GLEN ROSE 2 W TX US	200.9	32.23333	-97.8	19840402		89	0 9999
GHCND:USC00413591	GLEN ROSE 2 W TX US	200.9	32.23333	-97.8	19840403		0	0 9999
GHCND:USC00413591	GLEN ROSE 2 W TX US	200.9	32.23333	-97.8	19840404		0	0 9999
GHCND:USC00413591	GLEN ROSE 2 W TX US	200.9	32.23333	-97.8	19840405		0	0 9999
GHCND:USC00413591	GLEN ROSE 2 W TX US	200.9	32.23333	-97.8	19840406		0	0 9999
GHCND:USC00413591	GLEN ROSE 2 W TX US	200.9	32.23333	-97.8	19840407		155	0 9999
GHCND:USC00413591	GLEN ROSE 2 W TX US	200.9	32.23333	-97.8	19840408		3	0 9999
GHCND:USC00413591	GLEN ROSE 2 W TX US	200.9	32.23333	-97.8	19840409		0	0 9999
GHCND:USC00413591	GLEN ROSE 2 W TX US	200.9	32.23333	-97.8	19840410		0	0 9999
GHCND:USC00413591	GLEN ROSE 2 W TX US	200.9	32.23333	-97.8	19840411		0	0 9999
GHCND:USC00413591	GLEN ROSE 2 W TX US	200.9	32.23333	-97.8	19840412		0	0 9999
GHCND:USC00413591	GLEN ROSE 2 W TX US	200.9	32.23333	-97.8	19840413		0	0 9999
GHCND:USC00413591	GLEN ROSE 2 W TX US	200.9	32.23333	-97.8	19840414		0	0 9999
GHCND:USC00413591	GLEN ROSE 2 W TX US	200.9	32.23333	-97.8	19840415		0	0 9999
GHCND:USC00413591	GLEN ROSE 2 W TX US	200.9	32.23333	-97.8	19840416		0	0 9999
GHCND:USC00413591	GLEN ROSE 2 W TX US	200.9	32.23333	-97.8	19840417		0	0 9999
GHCND:USC00413591	GLEN ROSE 2 W TX US	200.9	32.23333	-97.8	19840418		0	0 9999
GHCND:USC00413591	GLEN ROSE 2 W TX US	200.9	32.23333	-97.8	19840419		0	0 9999
GHCND:USC00413591	GLEN ROSE 2 W TX US	200.9	32.23333	-97.8	19840420		0	0 9999
GHCND:USC00413591	GLEN ROSE 2 W TX US	200.9	32.23333	-97.8	19840421		0	0 9999
GHCND:USC00413591	GLEN ROSE 2 W TX US	200.9	32.23333	-97.8	19840422		0	0 9999
GHCND:USC00413591	GLEN ROSE 2 W TX US	200.9	32.23333	-97.8	19840423		0	0 9999
GHCND:USC00413591	GLEN ROSE 2 W TX US	200.9	32.23333	-97.8	19840424		0	0 9999
GHCND:USC00413591	GLEN ROSE 2 W TX US	200.9	32.23333	-97.8	19840425		0	0 9999
GHCND:USC00413591	GLEN ROSE 2 W TX US	200.9	32.23333	-97.8	19840426		0	0 9999
GHCND:USC00413591	GLEN ROSE 2 W TX US	200.9	32.23333	-97.8	19840427		0	0 9999
GHCND:USC00413591	GLEN ROSE 2 W TX US	200.9	32.23333	-97.8	19840428		0	0 9999
GHCND:USC00413591	GLEN ROSE 2 W TX US	200.9	32.23333	-97.8	19840429		0	0 9999
GHCND:USC00413591	GLEN ROSE 2 W TX US	200.9	32.23333	-97.8	19840430		0	0 9999
GHCND:USC00413591	GLEN ROSE 2 W TX US	200.9	32.23333	-97.8	19840501		142	0 0
GHCND:USC00413591	GLEN ROSE 2 W TX US	200.9	32.23333	-97.8	19840502		41	0 0
GHCND:USC00413591	GLEN ROSE 2 W TX US	200.9	32.23333	-97.8	19840503		0	0 0
GHCND:USC00413591	GLEN ROSE 2 W TX US	200.9	32.23333	-97.8	19840504		0	0 0
GHCND:USC00413591	GLEN ROSE 2 W TX US	200.9	32.23333	-97.8	19840505		0	0 0
GHCND:USC00413591	GLEN ROSE 2 W TX US	200.9	32.23333	-97.8	19840506		0	0 0
GHCND:USC00413591	GLEN ROSE 2 W TX US	200.9	32.23333	-97.8	19840507		0	0 0
GHCND:USC00413591	GLEN ROSE 2 W TX US	200.9	32.23333	-97.8	19840508		0	0 0

STATION	STATION_NAME	ELEVATION	LATITUDE	LONGITUDE	DATE	PRCP	SNOW	SNWD
GHCND:USC00413591	GLEN ROSE 2 W TX US	200.9	32.23333	-97.8	19840509	0	0	0
GHCND:USC00413591	GLEN ROSE 2 W TX US	200.9	32.23333	-97.8	19840510	0	0	0
GHCND:USC00413591	GLEN ROSE 2 W TX US	200.9	32.23333	-97.8	19840511	0	0	0
GHCND:USC00413591	GLEN ROSE 2 W TX US	200.9	32.23333	-97.8	19840512	0	0	0
GHCND:USC00413591	GLEN ROSE 2 W TX US	200.9	32.23333	-97.8	19840513	0	0	0
GHCND:USC00413591	GLEN ROSE 2 W TX US	200.9	32.23333	-97.8	19840514	0	0	0
GHCND:USC00413591	GLEN ROSE 2 W TX US	200.9	32.23333	-97.8	19840515	0	0	0
GHCND:USC00413591	GLEN ROSE 2 W TX US	200.9	32.23333	-97.8	19840516	0	0	0
GHCND:USC00413591	GLEN ROSE 2 W TX US	200.9	32.23333	-97.8	19840517	0	0	0
GHCND:USC00413591	GLEN ROSE 2 W TX US	200.9	32.23333	-97.8	19840518	142	0	0
GHCND:USC00413591	GLEN ROSE 2 W TX US	200.9	32.23333	-97.8	19840519	76	0	0
GHCND:USC00413591	GLEN ROSE 2 W TX US	200.9	32.23333	-97.8	19840520	338	0	0
GHCND:USC00413591	GLEN ROSE 2 W TX US	200.9	32.23333	-97.8	19840521	0	0	0
GHCND:USC00413591	GLEN ROSE 2 W TX US	200.9	32.23333	-97.8	19840522	0	0	0
GHCND:USC00413591	GLEN ROSE 2 W TX US	200.9	32.23333	-97.8	19840523	0	0	0
GHCND:USC00413591	GLEN ROSE 2 W TX US	200.9	32.23333	-97.8	19840524	0	0	0
GHCND:USC00413591	GLEN ROSE 2 W TX US	200.9	32.23333	-97.8	19840525	0	0	0
GHCND:USC00413591	GLEN ROSE 2 W TX US	200.9	32.23333	-97.8	19840526	0	0	0
GHCND:USC00413591	GLEN ROSE 2 W TX US	200.9	32.23333	-97.8	19840527	0	0	0
GHCND:USC00413591	GLEN ROSE 2 W TX US	200.9	32.23333	-97.8	19840528	71	0	0
GHCND:USC00413591	GLEN ROSE 2 W TX US	200.9	32.23333	-97.8	19840529	0	0	0
GHCND:USC00413591	GLEN ROSE 2 W TX US	200.9	32.23333	-97.8	19840530	0	0	0
GHCND:USC00413591	GLEN ROSE 2 W TX US	200.9	32.23333	-97.8	19840531	0	0	0
GHCND:USC00413591	GLEN ROSE 2 W TX US	200.9	32.23333	-97.8	19840601	0	0	0
GHCND:USC00413591	GLEN ROSE 2 W TX US	200.9	32.23333	-97.8	19840602	0	0	0
GHCND:USC00413591	GLEN ROSE 2 W TX US	200.9	32.23333	-97.8	19840603	0	0	0
GHCND:USC00413591	GLEN ROSE 2 W TX US	200.9	32.23333	-97.8	19840604	8	0	0
GHCND:USC00413591	GLEN ROSE 2 W TX US	200.9	32.23333	-97.8	19840605	0	0	0
GHCND:USC00413591	GLEN ROSE 2 W TX US	200.9	32.23333	-97.8	19840606	373	0	0
GHCND:USC00413591	GLEN ROSE 2 W TX US	200.9	32.23333	-97.8	19840607	0	0	0
GHCND:USC00413591	GLEN ROSE 2 W TX US	200.9	32.23333	-97.8	19840608	0	0	0
GHCND:USC00413591	GLEN ROSE 2 W TX US	200.9	32.23333	-97.8	19840609	0	0	0
GHCND:USC00413591	GLEN ROSE 2 W TX US	200.9	32.23333	-97.8	19840610	0	0	0
GHCND:USC00413591	GLEN ROSE 2 W TX US	200.9	32.23333	-97.8	19840611	0	0	0
GHCND:USC00413591	GLEN ROSE 2 W TX US	200.9	32.23333	-97.8	19840612	130	0	0
GHCND:USC00413591	GLEN ROSE 2 W TX US	200.9	32.23333	-97.8	19840613	0	0	0
GHCND:USC00413591	GLEN ROSE 2 W TX US	200.9	32.23333	-97.8	19840614	0	0	0



STATION	STATION_NAME	ELEVATION	LATITUDE	LONGITUDE	DATE	PRCP	SNOW	SNWD
GHCND:USC00413591	GLEN ROSE 2 W TX US	200.9	32.23333	-97.8	19840615	0	0	0
GHCND:USC00413591	GLEN ROSE 2 W TX US	200.9	32.23333	-97.8	19840616	0	0	0
GHCND:USC00413591	GLEN ROSE 2 W TX US	200.9	32.23333	-97.8	19840617	0	0	0
GHCND:USC00413591	GLEN ROSE 2 W TX US	200.9	32.23333	-97.8	19840618	0	0	0
GHCND:USC00413591	GLEN ROSE 2 W TX US	200.9	32.23333	-97.8	19840619	0	0	0
GHCND:USC00413591	GLEN ROSE 2 W TX US	200.9	32.23333	-97.8	19840620	0	0	0
GHCND:USC00413591	GLEN ROSE 2 W TX US	200.9	32.23333	-97.8	19840621	0	0	0
GHCND:USC00413591	GLEN ROSE 2 W TX US	200.9	32.23333	-97.8	19840622	0	0	0
GHCND:USC00413591	GLEN ROSE 2 W TX US	200.9	32.23333	-97.8	19840623	0	0	0
GHCND:USC00413591	GLEN ROSE 2 W TX US	200.9	32.23333	-97.8	19840624	0	0	0
GHCND:USC00413591	GLEN ROSE 2 W TX US	200.9	32.23333	-97.8	19840625	0	0	0
GHCND:USC00413591	GLEN ROSE 2 W TX US	200.9	32.23333	-97.8	19840626	8	0	0
GHCND:USC00413591	GLEN ROSE 2 W TX US	200.9	32.23333	-97.8	19840627	89	0	0
GHCND:USC00413591	GLEN ROSE 2 W TX US	200.9	32.23333	-97.8	19840628	48	0	0
GHCND:USC00413591	GLEN ROSE 2 W TX US	200.9	32.23333	-97.8	19840629	0	0	0
GHCND:USC00413591	GLEN ROSE 2 W TX US	200.9	32.23333	-97.8	19840630	0	0	0
GHCND:USC00413591	GLEN ROSE 2 W TX US	200.9	32.23333	-97.8	19840701	0	0	0
GHCND:USC00413591	GLEN ROSE 2 W TX US	200.9	32.23333	-97.8	19840702	0	0	0
GHCND:USC00413591	GLEN ROSE 2 W TX US	200.9	32.23333	-97.8	19840703	0	0	0
GHCND:USC00413591	GLEN ROSE 2 W TX US	200.9	32.23333	-97.8	19840704	0	0	0
GHCND:USC00413591	GLEN ROSE 2 W TX US	200.9	32.23333	-97.8	19840705	51	0	0
GHCND:USC00413591	GLEN ROSE 2 W TX US	200.9	32.23333	-97.8	19840706	0	0	0
GHCND:USC00413591	GLEN ROSE 2 W TX US	200.9	32.23333	-97.8	19840707	0	0	0
GHCND:USC00413591	GLEN ROSE 2 W TX US	200.9	32.23333	-97.8	19840708	0	0	0
GHCND:USC00413591	GLEN ROSE 2 W TX US	200.9	32.23333	-97.8	19840709	0	0	0
GHCND:USC00413591	GLEN ROSE 2 W TX US	200.9	32.23333	-97.8	19840710	0	0	0
GHCND:USC00413591	GLEN ROSE 2 W TX US	200.9	32.23333	-97.8	19840711	0	0	0
GHCND:USC00413591	GLEN ROSE 2 W TX US	200.9	32.23333	-97.8	19840712	147	0	0
GHCND:USC00413591	GLEN ROSE 2 W TX US	200.9	32.23333	-97.8	19840713	0	0	0
GHCND:USC00413591	GLEN ROSE 2 W TX US	200.9	32.23333	-97.8	19840714	0	0	0
GHCND:USC00413591	GLEN ROSE 2 W TX US	200.9	32.23333	-97.8	19840715	0	0	0
GHCND:USC00413591	GLEN ROSE 2 W TX US	200.9	32.23333	-97.8	19840716	0	0	0
GHCND:USC00413591	GLEN ROSE 2 W TX US	200.9	32.23333	-97.8	19840717	300	0	0
GHCND:USC00413591	GLEN ROSE 2 W TX US	200.9	32.23333	-97.8	19840718	3	0	0
GHCND:USC00413591	GLEN ROSE 2 W TX US	200.9	32.23333	-97.8	19840719	0	0	0
GHCND:USC00413591	GLEN ROSE 2 W TX US	200.9	32.23333	-97.8	19840720	0	0	0
GHCND:USC00413591	GLEN ROSE 2 W TX US	200.9	32.23333	-97.8	19840721	0	0	0

STATION	STATION_NAME	ELEVATION	LATITUDE	LONGITUDE	DATE	PRCP	SNOW	SNWD	
GHCND:USC00413591	GLEN ROSE 2 W TX US	200.9	32.23333	-97.8	19840722		0	0	0
GHCND:USC00413591	GLEN ROSE 2 W TX US	200.9	32.23333	-97.8	19840723		0	0	0
GHCND:USC00413591	GLEN ROSE 2 W TX US	200.9	32.23333	-97.8	19840724		20	0	0
GHCND:USC00413591	GLEN ROSE 2 W TX US	200.9	32.23333	-97.8	19840725		0	0	0
GHCND:USC00413591	GLEN ROSE 2 W TX US	200.9	32.23333	-97.8	19840726		5	0	0
GHCND:USC00413591	GLEN ROSE 2 W TX US	200.9	32.23333	-97.8	19840727		20	0	0
GHCND:USC00413591	GLEN ROSE 2 W TX US	200.9	32.23333	-97.8	19840728		0	0	0
GHCND:USC00413591	GLEN ROSE 2 W TX US	200.9	32.23333	-97.8	19840729		0	0	0
GHCND:USC00413591	GLEN ROSE 2 W TX US	200.9	32.23333	-97.8	19840730		0	0	0
GHCND:USC00413591	GLEN ROSE 2 W TX US	200.9	32.23333	-97.8	19840731		0	0	0
GHCND:USC00413591	GLEN ROSE 2 W TX US	200.9	32.23333	-97.8	19840801		0	0	0
GHCND:USC00413591	GLEN ROSE 2 W TX US	200.9	32.23333	-97.8	19840802		0	0	0
GHCND:USC00413591	GLEN ROSE 2 W TX US	200.9	32.23333	-97.8	19840803		0	0	0
GHCND:USC00413591	GLEN ROSE 2 W TX US	200.9	32.23333	-97.8	19840804		0	0	0
GHCND:USC00413591	GLEN ROSE 2 W TX US	200.9	32.23333	-97.8	19840805		0	0	0
GHCND:USC00413591	GLEN ROSE 2 W TX US	200.9	32.23333	-97.8	19840806		0	0	0
GHCND:USC00413591	GLEN ROSE 2 W TX US	200.9	32.23333	-97.8	19840807		0	0	0
GHCND:USC00413591	GLEN ROSE 2 W TX US	200.9	32.23333	-97.8	19840808		0	0	0
GHCND:USC00413591	GLEN ROSE 2 W TX US	200.9	32.23333	-97.8	19840809		0	0	0
GHCND:USC00413591	GLEN ROSE 2 W TX US	200.9	32.23333	-97.8	19840810		0	0	0
GHCND:USC00413591	GLEN ROSE 2 W TX US	200.9	32.23333	-97.8	19840811		13	0	0
GHCND:USC00413591	GLEN ROSE 2 W TX US	200.9	32.23333	-97.8	19840812		102	0	0
GHCND:USC00413591	GLEN ROSE 2 W TX US	200.9	32.23333	-97.8	19840813		0	0	0
GHCND:USC00413591	GLEN ROSE 2 W TX US	200.9	32.23333	-97.8	19840814		0	0	0
GHCND:USC00413591	GLEN ROSE 2 W TX US	200.9	32.23333	-97.8	19840815		5	0	0
GHCND:USC00413591	GLEN ROSE 2 W TX US	200.9	32.23333	-97.8	19840816		0	0	0
GHCND:USC00413591	GLEN ROSE 2 W TX US	200.9	32.23333	-97.8	19840817		0	0	0
GHCND:USC00413591	GLEN ROSE 2 W TX US	200.9	32.23333	-97.8	19840818		0	0	0
GHCND:USC00413591	GLEN ROSE 2 W TX US	200.9	32.23333	-97.8	19840819		0	0	0
GHCND:USC00413591	GLEN ROSE 2 W TX US	200.9	32.23333	-97.8	19840820		41	0	0
GHCND:USC00413591	GLEN ROSE 2 W TX US	200.9	32.23333	-97.8	19840821		3	0	0
GHCND:USC00413591	GLEN ROSE 2 W TX US	200.9	32.23333	-97.8	19840822		0	0	0
GHCND:USC00413591	GLEN ROSE 2 W TX US	200.9	32.23333	-97.8	19840823		0	0	0
GHCND:USC00413591	GLEN ROSE 2 W TX US	200.9	32.23333	-97.8	19840824		0	0	0
GHCND:USC00413591	GLEN ROSE 2 W TX US	200.9	32.23333	-97.8	19840825		0	0	0
GHCND:USC00413591	GLEN ROSE 2 W TX US	200.9	32.23333	-97.8	19840826		0	0	0
GHCND:USC00413591	GLEN ROSE 2 W TX US	200.9	32.23333	-97.8	19840827		0	0	0

STATION	STATION_NAME	ELEVATION	LATITUDE	LONGITUDE	DATE	PRCP	SNOW	SNWD
GHCND:USC00413591	GLEN ROSE 2 W TX US	200.9	32.23333	-97.8	19840828	0	0	0
GHCND:USC00413591	GLEN ROSE 2 W TX US	200.9	32.23333	-97.8	19840829	0	0	0
GHCND:USC00413591	GLEN ROSE 2 W TX US	200.9	32.23333	-97.8	19840830	0	0	0
GHCND:USC00413591	GLEN ROSE 2 W TX US	200.9	32.23333	-97.8	19840831	5	0	0
GHCND:USC00413591	GLEN ROSE 2 W TX US	200.9	32.23333	-97.8	19840901	0	0	0
GHCND:USC00413591	GLEN ROSE 2 W TX US	200.9	32.23333	-97.8	19840902	0	0	0
GHCND:USC00413591	GLEN ROSE 2 W TX US	200.9	32.23333	-97.8	19840903	20	0	0
GHCND:USC00413591	GLEN ROSE 2 W TX US	200.9	32.23333	-97.8	19840904	0	0	0
GHCND:USC00413591	GLEN ROSE 2 W TX US	200.9	32.23333	-97.8	19840905	0	0	0
GHCND:USC00413591	GLEN ROSE 2 W TX US	200.9	32.23333	-97.8	19840906	0	0	0
GHCND:USC00413591	GLEN ROSE 2 W TX US	200.9	32.23333	-97.8	19840907	0	0	0
GHCND:USC00413591	GLEN ROSE 2 W TX US	200.9	32.23333	-97.8	19840908	0	0	0
GHCND:USC00413591	GLEN ROSE 2 W TX US	200.9	32.23333	-97.8	19840909	0	0	0
GHCND:USC00413591	GLEN ROSE 2 W TX US	200.9	32.23333	-97.8	19840910	0	0	0
GHCND:USC00413591	GLEN ROSE 2 W TX US	200.9	32.23333	-97.8	19840911	0	0	0
GHCND:USC00413591	GLEN ROSE 2 W TX US	200.9	32.23333	-97.8	19840912	0	0	0
GHCND:USC00413591	GLEN ROSE 2 W TX US	200.9	32.23333	-97.8	19840913	0	0	0
GHCND:USC00413591	GLEN ROSE 2 W TX US	200.9	32.23333	-97.8	19840914	0	0	0
GHCND:USC00413591	GLEN ROSE 2 W TX US	200.9	32.23333	-97.8	19840915	3	0	0
GHCND:USC00413591	GLEN ROSE 2 W TX US	200.9	32.23333	-97.8	19840916	0	0	0
GHCND:USC00413591	GLEN ROSE 2 W TX US	200.9	32.23333	-97.8	19840917	0	0	0
GHCND:USC00413591	GLEN ROSE 2 W TX US	200.9	32.23333	-97.8	19840918	0	0	0
GHCND:USC00413591	GLEN ROSE 2 W TX US	200.9	32.23333	-97.8	19840919	0	0	0
GHCND:USC00413591	GLEN ROSE 2 W TX US	200.9	32.23333	-97.8	19840920	25	0	0
GHCND:USC00413591	GLEN ROSE 2 W TX US	200.9	32.23333	-97.8	19840921	38	0	0
GHCND:USC00413591	GLEN ROSE 2 W TX US	200.9	32.23333	-97.8	19840922	3	0	0
GHCND:USC00413591	GLEN ROSE 2 W TX US	200.9	32.23333	-97.8	19840923	0	0	0
GHCND:USC00413591	GLEN ROSE 2 W TX US	200.9	32.23333	-97.8	19840924	0	0	0
GHCND:USC00413591	GLEN ROSE 2 W TX US	200.9	32.23333	-97.8	19840925	0	0	0
GHCND:USC00413591	GLEN ROSE 2 W TX US	200.9	32.23333	-97.8	19840926	3	0	0
GHCND:USC00413591	GLEN ROSE 2 W TX US	200.9	32.23333	-97.8	19840927	0	0	0
GHCND:USC00413591	GLEN ROSE 2 W TX US	200.9	32.23333	-97.8	19840928	79	0	0
GHCND:USC00413591	GLEN ROSE 2 W TX US	200.9	32.23333	-97.8	19840929	5	0	0
GHCND:USC00413591	GLEN ROSE 2 W TX US	200.9	32.23333	-97.8	19840930	0	0	0
GHCND:USC00413591	GLEN ROSE 2 W TX US	200.9	32.23333	-97.8	19841001	0	0	0
GHCND:USC00413591	GLEN ROSE 2 W TX US	200.9	32.23333	-97.8	19841002	0	0	0
GHCND:USC00413591	GLEN ROSE 2 W TX US	200.9	32.23333	-97.8	19841003	0	0	0

STATION	STATION_NAME	ELEVATION	LATITUDE	LONGITUDE	DATE	PRCP	SNOW	SNWD	
GHCND:USC00413591	GLEN ROSE 2 W TX US	200.9	32.23333	-97.8	19841004		5	0	0
GHCND:USC00413591	GLEN ROSE 2 W TX US	200.9	32.23333	-97.8	19841005		5	0	0
GHCND:USC00413591	GLEN ROSE 2 W TX US	200.9	32.23333	-97.8	19841006		3	0	0
GHCND:USC00413591	GLEN ROSE 2 W TX US	200.9	32.23333	-97.8	19841007		272	0	0
GHCND:USC00413591	GLEN ROSE 2 W TX US	200.9	32.23333	-97.8	19841008		0	0	0
GHCND:USC00413591	GLEN ROSE 2 W TX US	200.9	32.23333	-97.8	19841009		3	0	0
GHCND:USC00413591	GLEN ROSE 2 W TX US	200.9	32.23333	-97.8	19841010		0	0	0
GHCND:USC00413591	GLEN ROSE 2 W TX US	200.9	32.23333	-97.8	19841011		213	0	0
GHCND:USC00413591	GLEN ROSE 2 W TX US	200.9	32.23333	-97.8	19841012		5	0	0
GHCND:USC00413591	GLEN ROSE 2 W TX US	200.9	32.23333	-97.8	19841013		226	0	0
GHCND:USC00413591	GLEN ROSE 2 W TX US	200.9	32.23333	-97.8	19841014		71	0	0
GHCND:USC00413591	GLEN ROSE 2 W TX US	200.9	32.23333	-97.8	19841015		0	0	0
GHCND:USC00413591	GLEN ROSE 2 W TX US	200.9	32.23333	-97.8	19841016		0	0	0
GHCND:USC00413591	GLEN ROSE 2 W TX US	200.9	32.23333	-97.8	19841017		0	0	0
GHCND:USC00413591	GLEN ROSE 2 W TX US	200.9	32.23333	-97.8	19841018		5	0	0
GHCND:USC00413591	GLEN ROSE 2 W TX US	200.9	32.23333	-97.8	19841019		0	0	0
GHCND:USC00413591	GLEN ROSE 2 W TX US	200.9	32.23333	-97.8	19841020		343	0	0
GHCND:USC00413591	GLEN ROSE 2 W TX US	200.9	32.23333	-97.8	19841021		15	0	0
GHCND:USC00413591	GLEN ROSE 2 W TX US	200.9	32.23333	-97.8	19841022		53	0	0
GHCND:USC00413591	GLEN ROSE 2 W TX US	200.9	32.23333	-97.8	19841023		38	0	0
GHCND:USC00413591	GLEN ROSE 2 W TX US	200.9	32.23333	-97.8	19841024		165	0	0
GHCND:USC00413591	GLEN ROSE 2 W TX US	200.9	32.23333	-97.8	19841025		137	0	0
GHCND:USC00413591	GLEN ROSE 2 W TX US	200.9	32.23333	-97.8	19841026		58	0	0
GHCND:USC00413591	GLEN ROSE 2 W TX US	200.9	32.23333	-97.8	19841027		112	0	0
GHCND:USC00413591	GLEN ROSE 2 W TX US	200.9	32.23333	-97.8	19841028		0	0	0
GHCND:USC00413591	GLEN ROSE 2 W TX US	200.9	32.23333	-97.8	19841029		81	0	0
GHCND:USC00413591	GLEN ROSE 2 W TX US	200.9	32.23333	-97.8	19841030		0	0	0
GHCND:USC00413591	GLEN ROSE 2 W TX US	200.9	32.23333	-97.8	19841031		38	0	0
GHCND:USC00413591	GLEN ROSE 2 W TX US	200.9	32.23333	-97.8	19841101		97	0	0
GHCND:USC00413591	GLEN ROSE 2 W TX US	200.9	32.23333	-97.8	19841102		0	0	0
GHCND:USC00413591	GLEN ROSE 2 W TX US	200.9	32.23333	-97.8	19841103		0	0	0
GHCND:USC00413591	GLEN ROSE 2 W TX US	200.9	32.23333	-97.8	19841104		0	0	0
GHCND:USC00413591	GLEN ROSE 2 W TX US	200.9	32.23333	-97.8	19841105		0	0	0
GHCND:USC00413591	GLEN ROSE 2 W TX US	200.9	32.23333	-97.8	19841106		0	0	0
GHCND:USC00413591	GLEN ROSE 2 W TX US	200.9	32.23333	-97.8	19841107		0	0	0
GHCND:USC00413591	GLEN ROSE 2 W TX US	200.9	32.23333	-97.8	19841108		0	0	0
GHCND:USC00413591	GLEN ROSE 2 W TX US	200.9	32.23333	-97.8	19841109		0	0	0

STATION	STATION_NAME	ELEVATION	LATITUDE	LONGITUDE	DATE	PRCP	SNOW	SNWD
GHCND:USC00413591	GLEN ROSE 2 W TX US	200.9	32.23333	-97.8	19841110	0	0	0
GHCND:USC00413591	GLEN ROSE 2 W TX US	200.9	32.23333	-97.8	19841111	0	0	0
GHCND:USC00413591	GLEN ROSE 2 W TX US	200.9	32.23333	-97.8	19841112	0	0	0
GHCND:USC00413591	GLEN ROSE 2 W TX US	200.9	32.23333	-97.8	19841113	0	0	0
GHCND:USC00413591	GLEN ROSE 2 W TX US	200.9	32.23333	-97.8	19841114	0	0	0
GHCND:USC00413591	GLEN ROSE 2 W TX US	200.9	32.23333	-97.8	19841115	0	0	0
GHCND:USC00413591	GLEN ROSE 2 W TX US	200.9	32.23333	-97.8	19841116	0	0	0
GHCND:USC00413591	GLEN ROSE 2 W TX US	200.9	32.23333	-97.8	19841117	3	0	0
GHCND:USC00413591	GLEN ROSE 2 W TX US	200.9	32.23333	-97.8	19841118	257	0	0
GHCND:USC00413591	GLEN ROSE 2 W TX US	200.9	32.23333	-97.8	19841119	0	0	0
GHCND:USC00413591	GLEN ROSE 2 W TX US	200.9	32.23333	-97.8	19841120	0	0	0
GHCND:USC00413591	GLEN ROSE 2 W TX US	200.9	32.23333	-97.8	19841121	0	0	0
GHCND:USC00413591	GLEN ROSE 2 W TX US	200.9	32.23333	-97.8	19841122	0	0	0
GHCND:USC00413591	GLEN ROSE 2 W TX US	200.9	32.23333	-97.8	19841123	0	0	0
GHCND:USC00413591	GLEN ROSE 2 W TX US	200.9	32.23333	-97.8	19841124	0	0	0
GHCND:USC00413591	GLEN ROSE 2 W TX US	200.9	32.23333	-97.8	19841125	127	0	0
GHCND:USC00413591	GLEN ROSE 2 W TX US	200.9	32.23333	-97.8	19841126	8	0	0
GHCND:USC00413591	GLEN ROSE 2 W TX US	200.9	32.23333	-97.8	19841127	0	0	0
GHCND:USC00413591	GLEN ROSE 2 W TX US	200.9	32.23333	-97.8	19841128	0	0	0
GHCND:USC00413591	GLEN ROSE 2 W TX US	200.9	32.23333	-97.8	19841129	0	0	0
GHCND:USC00413591	GLEN ROSE 2 W TX US	200.9	32.23333	-97.8	19841130	0	0	0
GHCND:USC00413591	GLEN ROSE 2 W TX US	200.9	32.23333	-97.8	19841201	0	0	0
GHCND:USC00413591	GLEN ROSE 2 W TX US	200.9	32.23333	-97.8	19841202	0	0	0
GHCND:USC00413591	GLEN ROSE 2 W TX US	200.9	32.23333	-97.8	19841203	0	0	0
GHCND:USC00413591	GLEN ROSE 2 W TX US	200.9	32.23333	-97.8	19841204	76	0	0
GHCND:USC00413591	GLEN ROSE 2 W TX US	200.9	32.23333	-97.8	19841205	137	0	0
GHCND:USC00413591	GLEN ROSE 2 W TX US	200.9	32.23333	-97.8	19841206	5	0	0
GHCND:USC00413591	GLEN ROSE 2 W TX US	200.9	32.23333	-97.8	19841207	3	0	0
GHCND:USC00413591	GLEN ROSE 2 W TX US	200.9	32.23333	-97.8	19841208	0	0	0
GHCND:USC00413591	GLEN ROSE 2 W TX US	200.9	32.23333	-97.8	19841209	0	0	0
GHCND:USC00413591	GLEN ROSE 2 W TX US	200.9	32.23333	-97.8	19841210	0	0	0
GHCND:USC00413591	GLEN ROSE 2 W TX US	200.9	32.23333	-97.8	19841211	0	0	0
GHCND:USC00413591	GLEN ROSE 2 W TX US	200.9	32.23333	-97.8	19841212	0	0	0
GHCND:USC00413591	GLEN ROSE 2 W TX US	200.9	32.23333	-97.8	19841213	61	0	0
GHCND:USC00413591	GLEN ROSE 2 W TX US	200.9	32.23333	-97.8	19841214	10	0	0
GHCND:USC00413591	GLEN ROSE 2 W TX US	200.9	32.23333	-97.8	19841215	18	0	0
GHCND:USC00413591	GLEN ROSE 2 W TX US	200.9	32.23333	-97.8	19841216	279	0	0

STATION	STATION_NAME	ELEVATION	LATITUDE	LONGITUDE	DATE	PRCP	SNOW	SNWD
GHCND:USC00413591	GLEN ROSE 2 W TX US	200.9	32.23333	-97.8	19841217		10	0
GHCND:USC00413591	GLEN ROSE 2 W TX US	200.9	32.23333	-97.8	19841218		61	0
GHCND:USC00413591	GLEN ROSE 2 W TX US	200.9	32.23333	-97.8	19841219		8	0
GHCND:USC00413591	GLEN ROSE 2 W TX US	200.9	32.23333	-97.8	19841220		3	0
GHCND:USC00413591	GLEN ROSE 2 W TX US	200.9	32.23333	-97.8	19841221		0	0
GHCND:USC00413591	GLEN ROSE 2 W TX US	200.9	32.23333	-97.8	19841222		0	0
GHCND:USC00413591	GLEN ROSE 2 W TX US	200.9	32.23333	-97.8	19841223		0	0
GHCND:USC00413591	GLEN ROSE 2 W TX US	200.9	32.23333	-97.8	19841224		0	0
GHCND:USC00413591	GLEN ROSE 2 W TX US	200.9	32.23333	-97.8	19841225		0	0
GHCND:USC00413591	GLEN ROSE 2 W TX US	200.9	32.23333	-97.8	19841226		0	0
GHCND:USC00413591	GLEN ROSE 2 W TX US	200.9	32.23333	-97.8	19841227		10	0
GHCND:USC00413591	GLEN ROSE 2 W TX US	200.9	32.23333	-97.8	19841228		3	0
GHCND:USC00413591	GLEN ROSE 2 W TX US	200.9	32.23333	-97.8	19841229		51	0
GHCND:USC00413591	GLEN ROSE 2 W TX US	200.9	32.23333	-97.8	19841230		180	0
GHCND:USC00413591	GLEN ROSE 2 W TX US	200.9	32.23333	-97.8	19841231		323	0
GHCND:USC00413591	GLEN ROSE 2 W TX US	200.9	32.23333	-97.8	19850101		3	0
GHCND:USC00413591	GLEN ROSE 2 W TX US	200.9	32.23333	-97.8	19850102		84	102
GHCND:USC00413591	GLEN ROSE 2 W TX US	200.9	32.23333	-97.8	19850103		0	0
GHCND:USC00413591	GLEN ROSE 2 W TX US	200.9	32.23333	-97.8	19850104		0	0
GHCND:USC00413591	GLEN ROSE 2 W TX US	200.9	32.23333	-97.8	19850105		0	0
GHCND:USC00413591	GLEN ROSE 2 W TX US	200.9	32.23333	-97.8	19850106		0	0
GHCND:USC00413591	GLEN ROSE 2 W TX US	200.9	32.23333	-97.8	19850107		0	0
GHCND:USC00413591	GLEN ROSE 2 W TX US	200.9	32.23333	-97.8	19850108		3	0
GHCND:USC00413591	GLEN ROSE 2 W TX US	200.9	32.23333	-97.8	19850109		0	0
GHCND:USC00413591	GLEN ROSE 2 W TX US	200.9	32.23333	-97.8	19850110		0	0
GHCND:USC00413591	GLEN ROSE 2 W TX US	200.9	32.23333	-97.8	19850111		0	0
GHCND:USC00413591	GLEN ROSE 2 W TX US	200.9	32.23333	-97.8	19850112		0	0
GHCND:USC00413591	GLEN ROSE 2 W TX US	200.9	32.23333	-97.8	19850113		25	9999
GHCND:USC00413591	GLEN ROSE 2 W TX US	200.9	32.23333	-97.8	19850114		0	0
GHCND:USC00413591	GLEN ROSE 2 W TX US	200.9	32.23333	-97.8	19850115		0	0
GHCND:USC00413591	GLEN ROSE 2 W TX US	200.9	32.23333	-97.8	19850116		89	0
GHCND:USC00413591	GLEN ROSE 2 W TX US	200.9	32.23333	-97.8	19850117		0	0
GHCND:USC00413591	GLEN ROSE 2 W TX US	200.9	32.23333	-97.8	19850118		0	0
GHCND:USC00413591	GLEN ROSE 2 W TX US	200.9	32.23333	-97.8	19850119		0	0
GHCND:USC00413591	GLEN ROSE 2 W TX US	200.9	32.23333	-97.8	19850120		0	0
GHCND:USC00413591	GLEN ROSE 2 W TX US	200.9	32.23333	-97.8	19850121		0	0
GHCND:USC00413591	GLEN ROSE 2 W TX US	200.9	32.23333	-97.8	19850122		0	0

STATION	STATION_NAME	ELEVATION	LATITUDE	LONGITUDE	DATE	PRCP	SNOW	SNWD
GHCND:USC00413591	GLEN ROSE 2 W TX US	200.9	32.23333	-97.8	19850123	0	0	0
GHCND:USC00413591	GLEN ROSE 2 W TX US	200.9	32.23333	-97.8	19850124	0	0	0
GHCND:USC00413591	GLEN ROSE 2 W TX US	200.9	32.23333	-97.8	19850125	0	0	0
GHCND:USC00413591	GLEN ROSE 2 W TX US	200.9	32.23333	-97.8	19850126	0	0	0
GHCND:USC00413591	GLEN ROSE 2 W TX US	200.9	32.23333	-97.8	19850127	0	0	0
GHCND:USC00413591	GLEN ROSE 2 W TX US	200.9	32.23333	-97.8	19850128	0	0	0
GHCND:USC00413591	GLEN ROSE 2 W TX US	200.9	32.23333	-97.8	19850129	0	0	0
GHCND:USC00413591	GLEN ROSE 2 W TX US	200.9	32.23333	-97.8	19850130	0	0	0
GHCND:USC00413591	GLEN ROSE 2 W TX US	200.9	32.23333	-97.8	19850131	0	0	0
GHCND:USC00413591	GLEN ROSE 2 W TX US	200.9	32.23333	-97.8	19850201	13	25	25
GHCND:USC00413591	GLEN ROSE 2 W TX US	200.9	32.23333	-97.8	19850202	0	0	0
GHCND:USC00413591	GLEN ROSE 2 W TX US	200.9	32.23333	-97.8	19850203	0	0	0
GHCND:USC00413591	GLEN ROSE 2 W TX US	200.9	32.23333	-97.8	19850204	46	0	0
GHCND:USC00413591	GLEN ROSE 2 W TX US	200.9	32.23333	-97.8	19850205	3	0	0
GHCND:USC00413591	GLEN ROSE 2 W TX US	200.9	32.23333	-97.8	19850206	0	0	0
GHCND:USC00413591	GLEN ROSE 2 W TX US	200.9	32.23333	-97.8	19850207	0	0	0
GHCND:USC00413591	GLEN ROSE 2 W TX US	200.9	32.23333	-97.8	19850208	0	0	0
GHCND:USC00413591	GLEN ROSE 2 W TX US	200.9	32.23333	-97.8	19850209	0	0	0
GHCND:USC00413591	GLEN ROSE 2 W TX US	200.9	32.23333	-97.8	19850210	0	0	0
GHCND:USC00413591	GLEN ROSE 2 W TX US	200.9	32.23333	-97.8	19850211	0	0	0
GHCND:USC00413591	GLEN ROSE 2 W TX US	200.9	32.23333	-97.8	19850212	0	0	0
GHCND:USC00413591	GLEN ROSE 2 W TX US	200.9	32.23333	-97.8	19850213	0	0	0
GHCND:USC00413591	GLEN ROSE 2 W TX US	200.9	32.23333	-97.8	19850214	0	0	0
GHCND:USC00413591	GLEN ROSE 2 W TX US	200.9	32.23333	-97.8	19850215	0	0	0
GHCND:USC00413591	GLEN ROSE 2 W TX US	200.9	32.23333	-97.8	19850216	0	0	0
GHCND:USC00413591	GLEN ROSE 2 W TX US	200.9	32.23333	-97.8	19850217	0	0	0
GHCND:USC00413591	GLEN ROSE 2 W TX US	200.9	32.23333	-97.8	19850218	0	0	0
GHCND:USC00413591	GLEN ROSE 2 W TX US	200.9	32.23333	-97.8	19850219	0	0	0
GHCND:USC00413591	GLEN ROSE 2 W TX US	200.9	32.23333	-97.8	19850220	3	0	0
GHCND:USC00413591	GLEN ROSE 2 W TX US	200.9	32.23333	-97.8	19850221	10	0	0
GHCND:USC00413591	GLEN ROSE 2 W TX US	200.9	32.23333	-97.8	19850222	10	0	0
GHCND:USC00413591	GLEN ROSE 2 W TX US	200.9	32.23333	-97.8	19850223	361	0	0
GHCND:USC00413591	GLEN ROSE 2 W TX US	200.9	32.23333	-97.8	19850224	0	0	0
GHCND:USC00413591	GLEN ROSE 2 W TX US	200.9	32.23333	-97.8	19850225	0	0	0
GHCND:USC00413591	GLEN ROSE 2 W TX US	200.9	32.23333	-97.8	19850226	0	0	0
GHCND:USC00413591	GLEN ROSE 2 W TX US	200.9	32.23333	-97.8	19850227	0	0	0
GHCND:USC00413591	GLEN ROSE 2 W TX US	200.9	32.23333	-97.8	19850228	25	0	0

STATION	STATION_NAME	ELEVATION	LATITUDE	LONGITUDE	DATE	PRCP	SNOW	SNWD
GHCND:USC00413591	GLEN ROSE 2 W TX US	200.9	32.23333	-97.8	19850301		0	0
GHCND:USC00413591	GLEN ROSE 2 W TX US	200.9	32.23333	-97.8	19850302		3	0
GHCND:USC00413591	GLEN ROSE 2 W TX US	200.9	32.23333	-97.8	19850303		56	0
GHCND:USC00413591	GLEN ROSE 2 W TX US	200.9	32.23333	-97.8	19850304		0	0
GHCND:USC00413591	GLEN ROSE 2 W TX US	200.9	32.23333	-97.8	19850305		0	0
GHCND:USC00413591	GLEN ROSE 2 W TX US	200.9	32.23333	-97.8	19850306		0	0
GHCND:USC00413591	GLEN ROSE 2 W TX US	200.9	32.23333	-97.8	19850307		0	0
GHCND:USC00413591	GLEN ROSE 2 W TX US	200.9	32.23333	-97.8	19850308		0	0
GHCND:USC00413591	GLEN ROSE 2 W TX US	200.9	32.23333	-97.8	19850309		0	0
GHCND:USC00413591	GLEN ROSE 2 W TX US	200.9	32.23333	-97.8	19850310		0	0
GHCND:USC00413591	GLEN ROSE 2 W TX US	200.9	32.23333	-97.8	19850311		0	0
GHCND:USC00413591	GLEN ROSE 2 W TX US	200.9	32.23333	-97.8	19850312		0	0
GHCND:USC00413591	GLEN ROSE 2 W TX US	200.9	32.23333	-97.8	19850313		30	0
GHCND:USC00413591	GLEN ROSE 2 W TX US	200.9	32.23333	-97.8	19850314		226	0
GHCND:USC00413591	GLEN ROSE 2 W TX US	200.9	32.23333	-97.8	19850315		0	0
GHCND:USC00413591	GLEN ROSE 2 W TX US	200.9	32.23333	-97.8	19850316		5	0
GHCND:USC00413591	GLEN ROSE 2 W TX US	200.9	32.23333	-97.8	19850317		3	0
GHCND:USC00413591	GLEN ROSE 2 W TX US	200.9	32.23333	-97.8	19850318		0	0
GHCND:USC00413591	GLEN ROSE 2 W TX US	200.9	32.23333	-97.8	19850319		0	0
GHCND:USC00413591	GLEN ROSE 2 W TX US	200.9	32.23333	-97.8	19850320		173	0
GHCND:USC00413591	GLEN ROSE 2 W TX US	200.9	32.23333	-97.8	19850321		18	0
GHCND:USC00413591	GLEN ROSE 2 W TX US	200.9	32.23333	-97.8	19850322		3	0
GHCND:USC00413591	GLEN ROSE 2 W TX US	200.9	32.23333	-97.8	19850323		0	0
GHCND:USC00413591	GLEN ROSE 2 W TX US	200.9	32.23333	-97.8	19850324		0	0
GHCND:USC00413591	GLEN ROSE 2 W TX US	200.9	32.23333	-97.8	19850325		0	0
GHCND:USC00413591	GLEN ROSE 2 W TX US	200.9	32.23333	-97.8	19850326		0	0
GHCND:USC00413591	GLEN ROSE 2 W TX US	200.9	32.23333	-97.8	19850327		0	0
GHCND:USC00413591	GLEN ROSE 2 W TX US	200.9	32.23333	-97.8	19850328		0	0
GHCND:USC00413591	GLEN ROSE 2 W TX US	200.9	32.23333	-97.8	19850329		0	0
GHCND:USC00413591	GLEN ROSE 2 W TX US	200.9	32.23333	-97.8	19850330		13	0
GHCND:USC00413591	GLEN ROSE 2 W TX US	200.9	32.23333	-97.8	19850331		0	0
GHCND:USC00413591	GLEN ROSE 2 W TX US	200.9	32.23333	-97.8	19850401		0	0
GHCND:USC00413591	GLEN ROSE 2 W TX US	200.9	32.23333	-97.8	19850402		0	0
GHCND:USC00413591	GLEN ROSE 2 W TX US	200.9	32.23333	-97.8	19850403		0	0
GHCND:USC00413591	GLEN ROSE 2 W TX US	200.9	32.23333	-97.8	19850404		0	0
GHCND:USC00413591	GLEN ROSE 2 W TX US	200.9	32.23333	-97.8	19850405		0	0
GHCND:USC00413591	GLEN ROSE 2 W TX US	200.9	32.23333	-97.8	19850406		0	0



STATION	STATION_NAME	ELEVATION	LATITUDE	LONGITUDE	DATE	PRCP	SNOW	SNWD
GHCND:USC00413591	GLEN ROSE 2 W TX US	200.9	32.23333	-97.8	19850407	0	0	0
GHCND:USC00413591	GLEN ROSE 2 W TX US	200.9	32.23333	-97.8	19850408	0	0	0
GHCND:USC00413591	GLEN ROSE 2 W TX US	200.9	32.23333	-97.8	19850409	0	0	0
GHCND:USC00413591	GLEN ROSE 2 W TX US	200.9	32.23333	-97.8	19850410	3	0	0
GHCND:USC00413591	GLEN ROSE 2 W TX US	200.9	32.23333	-97.8	19850411	0	0	0
GHCND:USC00413591	GLEN ROSE 2 W TX US	200.9	32.23333	-97.8	19850412	0	0	0
GHCND:USC00413591	GLEN ROSE 2 W TX US	200.9	32.23333	-97.8	19850413	163	0	0
GHCND:USC00413591	GLEN ROSE 2 W TX US	200.9	32.23333	-97.8	19850414	0	0	0
GHCND:USC00413591	GLEN ROSE 2 W TX US	200.9	32.23333	-97.8	19850415	0	0	0
GHCND:USC00413591	GLEN ROSE 2 W TX US	200.9	32.23333	-97.8	19850416	0	0	0
GHCND:USC00413591	GLEN ROSE 2 W TX US	200.9	32.23333	-97.8	19850417	0	0	0
GHCND:USC00413591	GLEN ROSE 2 W TX US	200.9	32.23333	-97.8	19850418	0	0	0
GHCND:USC00413591	GLEN ROSE 2 W TX US	200.9	32.23333	-97.8	19850419	0	0	0
GHCND:USC00413591	GLEN ROSE 2 W TX US	200.9	32.23333	-97.8	19850420	0	0	0
GHCND:USC00413591	GLEN ROSE 2 W TX US	200.9	32.23333	-97.8	19850421	0	0	0
GHCND:USC00413591	GLEN ROSE 2 W TX US	200.9	32.23333	-97.8	19850422	185	0	0
GHCND:USC00413591	GLEN ROSE 2 W TX US	200.9	32.23333	-97.8	19850423	0	0	0
GHCND:USC00413591	GLEN ROSE 2 W TX US	200.9	32.23333	-97.8	19850424	0	0	0
GHCND:USC00413591	GLEN ROSE 2 W TX US	200.9	32.23333	-97.8	19850425	0	0	0
GHCND:USC00413591	GLEN ROSE 2 W TX US	200.9	32.23333	-97.8	19850426	0	0	0
GHCND:USC00413591	GLEN ROSE 2 W TX US	200.9	32.23333	-97.8	19850427	15	0	0
GHCND:USC00413591	GLEN ROSE 2 W TX US	200.9	32.23333	-97.8	19850428	653	0	0
GHCND:USC00413591	GLEN ROSE 2 W TX US	200.9	32.23333	-97.8	19850429	10	0	0
GHCND:USC00413591	GLEN ROSE 2 W TX US	200.9	32.23333	-97.8	19850430	0	0	0
GHCND:USC00413591	GLEN ROSE 2 W TX US	200.9	32.23333	-97.8	19850501	0	0	0
GHCND:USC00413591	GLEN ROSE 2 W TX US	200.9	32.23333	-97.8	19850502	0	0	0
GHCND:USC00413591	GLEN ROSE 2 W TX US	200.9	32.23333	-97.8	19850503	0	0	0
GHCND:USC00413591	GLEN ROSE 2 W TX US	200.9	32.23333	-97.8	19850504	0	0	0
GHCND:USC00413591	GLEN ROSE 2 W TX US	200.9	32.23333	-97.8	19850505	0	0	0
GHCND:USC00413591	GLEN ROSE 2 W TX US	200.9	32.23333	-97.8	19850506	0	0	0
GHCND:USC00413591	GLEN ROSE 2 W TX US	200.9	32.23333	-97.8	19850507	0	0	0
GHCND:USC00413591	GLEN ROSE 2 W TX US	200.9	32.23333	-97.8	19850508	76	0	0
GHCND:USC00413591	GLEN ROSE 2 W TX US	200.9	32.23333	-97.8	19850509	0	0	0
GHCND:USC00413591	GLEN ROSE 2 W TX US	200.9	32.23333	-97.8	19850510	0	0	0
GHCND:USC00413591	GLEN ROSE 2 W TX US	200.9	32.23333	-97.8	19850511	0	0	0
GHCND:USC00413591	GLEN ROSE 2 W TX US	200.9	32.23333	-97.8	19850512	0	0	0
GHCND:USC00413591	GLEN ROSE 2 W TX US	200.9	32.23333	-97.8	19850513	94	0	0

STATION	STATION_NAME	ELEVATION	LATITUDE	LONGITUDE	DATE	PRCP	SNOW	SNWD
GHCND:USC00413591	GLEN ROSE 2 W TX US	200.9	32.23333	-97.8	19850514	0	0	0
GHCND:USC00413591	GLEN ROSE 2 W TX US	200.9	32.23333	-97.8	19850515	0	0	0
GHCND:USC00413591	GLEN ROSE 2 W TX US	200.9	32.23333	-97.8	19850516	0	0	0
GHCND:USC00413591	GLEN ROSE 2 W TX US	200.9	32.23333	-97.8	19850517	0	0	0
GHCND:USC00413591	GLEN ROSE 2 W TX US	200.9	32.23333	-97.8	19850518	0	0	0
GHCND:USC00413591	GLEN ROSE 2 W TX US	200.9	32.23333	-97.8	19850519	0	0	0
GHCND:USC00413591	GLEN ROSE 2 W TX US	200.9	32.23333	-97.8	19850520	0	0	0
GHCND:USC00413591	GLEN ROSE 2 W TX US	200.9	32.23333	-97.8	19850521	323	0	0
GHCND:USC00413591	GLEN ROSE 2 W TX US	200.9	32.23333	-97.8	19850522	69	0	0
GHCND:USC00413591	GLEN ROSE 2 W TX US	200.9	32.23333	-97.8	19850523	3	0	0
GHCND:USC00413591	GLEN ROSE 2 W TX US	200.9	32.23333	-97.8	19850524	0	0	0
GHCND:USC00413591	GLEN ROSE 2 W TX US	200.9	32.23333	-97.8	19850525	0	0	0
GHCND:USC00413591	GLEN ROSE 2 W TX US	200.9	32.23333	-97.8	19850526	0	0	0
GHCND:USC00413591	GLEN ROSE 2 W TX US	200.9	32.23333	-97.8	19850527	0	0	0
GHCND:USC00413591	GLEN ROSE 2 W TX US	200.9	32.23333	-97.8	19850528	0	0	0
GHCND:USC00413591	GLEN ROSE 2 W TX US	200.9	32.23333	-97.8	19850529	0	0	0
GHCND:USC00413591	GLEN ROSE 2 W TX US	200.9	32.23333	-97.8	19850530	0	0	0
GHCND:USC00413591	GLEN ROSE 2 W TX US	200.9	32.23333	-97.8	19850531	0	0	0
GHCND:USC00413591	GLEN ROSE 2 W TX US	200.9	32.23333	-97.8	19850601	0	0	0
GHCND:USC00413591	GLEN ROSE 2 W TX US	200.9	32.23333	-97.8	19850602	0	0	0
GHCND:USC00413591	GLEN ROSE 2 W TX US	200.9	32.23333	-97.8	19850603	0	0	0
GHCND:USC00413591	GLEN ROSE 2 W TX US	200.9	32.23333	-97.8	19850604	0	0	0
GHCND:USC00413591	GLEN ROSE 2 W TX US	200.9	32.23333	-97.8	19850605	20	0	0
GHCND:USC00413591	GLEN ROSE 2 W TX US	200.9	32.23333	-97.8	19850606	140	0	0
GHCND:USC00413591	GLEN ROSE 2 W TX US	200.9	32.23333	-97.8	19850607	0	0	0
GHCND:USC00413591	GLEN ROSE 2 W TX US	200.9	32.23333	-97.8	19850608	0	0	0
GHCND:USC00413591	GLEN ROSE 2 W TX US	200.9	32.23333	-97.8	19850609	0	0	0
GHCND:USC00413591	GLEN ROSE 2 W TX US	200.9	32.23333	-97.8	19850610	0	0	0
GHCND:USC00413591	GLEN ROSE 2 W TX US	200.9	32.23333	-97.8	19850611	279	0	0
GHCND:USC00413591	GLEN ROSE 2 W TX US	200.9	32.23333	-97.8	19850612	0	0	0
GHCND:USC00413591	GLEN ROSE 2 W TX US	200.9	32.23333	-97.8	19850613	0	0	0
GHCND:USC00413591	GLEN ROSE 2 W TX US	200.9	32.23333	-97.8	19850614	0	0	0
GHCND:USC00413591	GLEN ROSE 2 W TX US	200.9	32.23333	-97.8	19850615	0	0	0
GHCND:USC00413591	GLEN ROSE 2 W TX US	200.9	32.23333	-97.8	19850616	0	0	0
GHCND:USC00413591	GLEN ROSE 2 W TX US	200.9	32.23333	-97.8	19850617	0	0	0
GHCND:USC00413591	GLEN ROSE 2 W TX US	200.9	32.23333	-97.8	19850618	0	0	0
GHCND:USC00413591	GLEN ROSE 2 W TX US	200.9	32.23333	-97.8	19850619	0	0	0

STATION	STATION_NAME	ELEVATION	LATITUDE	LONGITUDE	DATE	PRCP	SNOW	SNWD
GHCND:USC00413591	GLEN ROSE 2 W TX US	200.9	32.23333	-97.8	19850620	0	0	0
GHCND:USC00413591	GLEN ROSE 2 W TX US	200.9	32.23333	-97.8	19850621	0	0	0
GHCND:USC00413591	GLEN ROSE 2 W TX US	200.9	32.23333	-97.8	19850622	0	0	0
GHCND:USC00413591	GLEN ROSE 2 W TX US	200.9	32.23333	-97.8	19850623	3	0	0
GHCND:USC00413591	GLEN ROSE 2 W TX US	200.9	32.23333	-97.8	19850624	0	0	0
GHCND:USC00413591	GLEN ROSE 2 W TX US	200.9	32.23333	-97.8	19850625	0	0	0
GHCND:USC00413591	GLEN ROSE 2 W TX US	200.9	32.23333	-97.8	19850626	0	0	0
GHCND:USC00413591	GLEN ROSE 2 W TX US	200.9	32.23333	-97.8	19850627	69	0	0
GHCND:USC00413591	GLEN ROSE 2 W TX US	200.9	32.23333	-97.8	19850628	0	0	0
GHCND:USC00413591	GLEN ROSE 2 W TX US	200.9	32.23333	-97.8	19850629	0	0	0
GHCND:USC00413591	GLEN ROSE 2 W TX US	200.9	32.23333	-97.8	19850630	0	0	0
GHCND:USC00413591	GLEN ROSE 2 W TX US	200.9	32.23333	-97.8	19850701	0	0	0
GHCND:USC00413591	GLEN ROSE 2 W TX US	200.9	32.23333	-97.8	19850702	0	0	0
GHCND:USC00413591	GLEN ROSE 2 W TX US	200.9	32.23333	-97.8	19850703	30	0	0
GHCND:USC00413591	GLEN ROSE 2 W TX US	200.9	32.23333	-97.8	19850704	23	0	0
GHCND:USC00413591	GLEN ROSE 2 W TX US	200.9	32.23333	-97.8	19850705	0	0	0
GHCND:USC00413591	GLEN ROSE 2 W TX US	200.9	32.23333	-97.8	19850706	0	0	0
GHCND:USC00413591	GLEN ROSE 2 W TX US	200.9	32.23333	-97.8	19850707	0	0	0
GHCND:USC00413591	GLEN ROSE 2 W TX US	200.9	32.23333	-97.8	19850708	0	0	0
GHCND:USC00413591	GLEN ROSE 2 W TX US	200.9	32.23333	-97.8	19850709	0	0	0
GHCND:USC00413591	GLEN ROSE 2 W TX US	200.9	32.23333	-97.8	19850710	0	0	0
GHCND:USC00413591	GLEN ROSE 2 W TX US	200.9	32.23333	-97.8	19850711	157	0	0
GHCND:USC00413591	GLEN ROSE 2 W TX US	200.9	32.23333	-97.8	19850712	0	0	0
GHCND:USC00413591	GLEN ROSE 2 W TX US	200.9	32.23333	-97.8	19850713	0	0	0
GHCND:USC00413591	GLEN ROSE 2 W TX US	200.9	32.23333	-97.8	19850714	0	0	0
GHCND:USC00413591	GLEN ROSE 2 W TX US	200.9	32.23333	-97.8	19850715	0	0	0
GHCND:USC00413591	GLEN ROSE 2 W TX US	200.9	32.23333	-97.8	19850716	0	0	0
GHCND:USC00413591	GLEN ROSE 2 W TX US	200.9	32.23333	-97.8	19850717	0	0	0
GHCND:USC00413591	GLEN ROSE 2 W TX US	200.9	32.23333	-97.8	19850718	5	0	0
GHCND:USC00413591	GLEN ROSE 2 W TX US	200.9	32.23333	-97.8	19850719	0	0	0
GHCND:USC00413591	GLEN ROSE 2 W TX US	200.9	32.23333	-97.8	19850720	0	0	0
GHCND:USC00413591	GLEN ROSE 2 W TX US	200.9	32.23333	-97.8	19850721	0	0	0
GHCND:USC00413591	GLEN ROSE 2 W TX US	200.9	32.23333	-97.8	19850722	8	0	0
GHCND:USC00413591	GLEN ROSE 2 W TX US	200.9	32.23333	-97.8	19850723	104	0	0
GHCND:USC00413591	GLEN ROSE 2 W TX US	200.9	32.23333	-97.8	19850724	0	0	0
GHCND:USC00413591	GLEN ROSE 2 W TX US	200.9	32.23333	-97.8	19850725	0	0	0
GHCND:USC00413591	GLEN ROSE 2 W TX US	200.9	32.23333	-97.8	19850726	0	0	0

STATION	STATION_NAME	ELEVATION	LATITUDE	LONGITUDE	DATE	PRCP	SNOW	SNWD
GHCND:USC00413591	GLEN ROSE 2 W TX US	200.9	32.23333	-97.8	19850727		0	0
GHCND:USC00413591	GLEN ROSE 2 W TX US	200.9	32.23333	-97.8	19850728		0	0
GHCND:USC00413591	GLEN ROSE 2 W TX US	200.9	32.23333	-97.8	19850729		0	0
GHCND:USC00413591	GLEN ROSE 2 W TX US	200.9	32.23333	-97.8	19850730		0	0
GHCND:USC00413591	GLEN ROSE 2 W TX US	200.9	32.23333	-97.8	19850731		0	0
GHCND:USC00413591	GLEN ROSE 2 W TX US	200.9	32.23333	-97.8	19850801		0	0
GHCND:USC00413591	GLEN ROSE 2 W TX US	200.9	32.23333	-97.8	19850802		0	0
GHCND:USC00413591	GLEN ROSE 2 W TX US	200.9	32.23333	-97.8	19850803		30	0
GHCND:USC00413591	GLEN ROSE 2 W TX US	200.9	32.23333	-97.8	19850804		0	0
GHCND:USC00413591	GLEN ROSE 2 W TX US	200.9	32.23333	-97.8	19850805		0	0
GHCND:USC00413591	GLEN ROSE 2 W TX US	200.9	32.23333	-97.8	19850806		0	0
GHCND:USC00413591	GLEN ROSE 2 W TX US	200.9	32.23333	-97.8	19850807		0	0
GHCND:USC00413591	GLEN ROSE 2 W TX US	200.9	32.23333	-97.8	19850808		0	0
GHCND:USC00413591	GLEN ROSE 2 W TX US	200.9	32.23333	-97.8	19850809		0	0
GHCND:USC00413591	GLEN ROSE 2 W TX US	200.9	32.23333	-97.8	19850810		0	0
GHCND:USC00413591	GLEN ROSE 2 W TX US	200.9	32.23333	-97.8	19850811		0	0
GHCND:USC00413591	GLEN ROSE 2 W TX US	200.9	32.23333	-97.8	19850812		0	0
GHCND:USC00413591	GLEN ROSE 2 W TX US	200.9	32.23333	-97.8	19850813		0	0
GHCND:USC00413591	GLEN ROSE 2 W TX US	200.9	32.23333	-97.8	19850814		0	0
GHCND:USC00413591	GLEN ROSE 2 W TX US	200.9	32.23333	-97.8	19850815		0	0
GHCND:USC00413591	GLEN ROSE 2 W TX US	200.9	32.23333	-97.8	19850816		0	0
GHCND:USC00413591	GLEN ROSE 2 W TX US	200.9	32.23333	-97.8	19850817		0	0
GHCND:USC00413591	GLEN ROSE 2 W TX US	200.9	32.23333	-97.8	19850818		0	0
GHCND:USC00413591	GLEN ROSE 2 W TX US	200.9	32.23333	-97.8	19850819		0	0
GHCND:USC00413591	GLEN ROSE 2 W TX US	200.9	32.23333	-97.8	19850820		89	0
GHCND:USC00413591	GLEN ROSE 2 W TX US	200.9	32.23333	-97.8	19850821		0	0
GHCND:USC00413591	GLEN ROSE 2 W TX US	200.9	32.23333	-97.8	19850822		0	0
GHCND:USC00413591	GLEN ROSE 2 W TX US	200.9	32.23333	-97.8	19850823		0	0
GHCND:USC00413591	GLEN ROSE 2 W TX US	200.9	32.23333	-97.8	19850824		0	0
GHCND:USC00413591	GLEN ROSE 2 W TX US	200.9	32.23333	-97.8	19850825		0	0
GHCND:USC00413591	GLEN ROSE 2 W TX US	200.9	32.23333	-97.8	19850826		0	0
GHCND:USC00413591	GLEN ROSE 2 W TX US	200.9	32.23333	-97.8	19850827		0	0
GHCND:USC00413591	GLEN ROSE 2 W TX US	200.9	32.23333	-97.8	19850828		0	0
GHCND:USC00413591	GLEN ROSE 2 W TX US	200.9	32.23333	-97.8	19850829		0	0
GHCND:USC00413591	GLEN ROSE 2 W TX US	200.9	32.23333	-97.8	19850830		0	0
GHCND:USC00413591	GLEN ROSE 2 W TX US	200.9	32.23333	-97.8	19850831		0	0
GHCND:USC00413591	GLEN ROSE 2 W TX US	200.9	32.23333	-97.8	19850901		0	0

STATION	STATION_NAME	ELEVATION	LATITUDE	LONGITUDE	DATE	PRCP	SNOW	SNWD
GHCND:USC00413591	GLEN ROSE 2 W TX US	200.9	32.23333	-97.8	19850902	0	0	0
GHCND:USC00413591	GLEN ROSE 2 W TX US	200.9	32.23333	-97.8	19850903	0	0	0
GHCND:USC00413591	GLEN ROSE 2 W TX US	200.9	32.23333	-97.8	19850904	0	0	0
GHCND:USC00413591	GLEN ROSE 2 W TX US	200.9	32.23333	-97.8	19850905	0	0	0
GHCND:USC00413591	GLEN ROSE 2 W TX US	200.9	32.23333	-97.8	19850906	18	0	0
GHCND:USC00413591	GLEN ROSE 2 W TX US	200.9	32.23333	-97.8	19850907	0	0	0
GHCND:USC00413591	GLEN ROSE 2 W TX US	200.9	32.23333	-97.8	19850908	0	0	0
GHCND:USC00413591	GLEN ROSE 2 W TX US	200.9	32.23333	-97.8	19850909	0	0	0
GHCND:USC00413591	GLEN ROSE 2 W TX US	200.9	32.23333	-97.8	19850910	0	0	0
GHCND:USC00413591	GLEN ROSE 2 W TX US	200.9	32.23333	-97.8	19850911	51	0	0
GHCND:USC00413591	GLEN ROSE 2 W TX US	200.9	32.23333	-97.8	19850912	0	0	0
GHCND:USC00413591	GLEN ROSE 2 W TX US	200.9	32.23333	-97.8	19850913	0	0	0
GHCND:USC00413591	GLEN ROSE 2 W TX US	200.9	32.23333	-97.8	19850914	249	0	0
GHCND:USC00413591	GLEN ROSE 2 W TX US	200.9	32.23333	-97.8	19850915	3	0	0
GHCND:USC00413591	GLEN ROSE 2 W TX US	200.9	32.23333	-97.8	19850916	0	0	0
GHCND:USC00413591	GLEN ROSE 2 W TX US	200.9	32.23333	-97.8	19850917	0	0	0
GHCND:USC00413591	GLEN ROSE 2 W TX US	200.9	32.23333	-97.8	19850918	0	0	0
GHCND:USC00413591	GLEN ROSE 2 W TX US	200.9	32.23333	-97.8	19850919	0	0	0
GHCND:USC00413591	GLEN ROSE 2 W TX US	200.9	32.23333	-97.8	19850920	0	0	0
GHCND:USC00413591	GLEN ROSE 2 W TX US	200.9	32.23333	-97.8	19850921	0	0	0
GHCND:USC00413591	GLEN ROSE 2 W TX US	200.9	32.23333	-97.8	19850922	0	0	0
GHCND:USC00413591	GLEN ROSE 2 W TX US	200.9	32.23333	-97.8	19850923	0	0	0
GHCND:USC00413591	GLEN ROSE 2 W TX US	200.9	32.23333	-97.8	19850924	0	0	0
GHCND:USC00413591	GLEN ROSE 2 W TX US	200.9	32.23333	-97.8	19850925	0	0	0
GHCND:USC00413591	GLEN ROSE 2 W TX US	200.9	32.23333	-97.8	19850926	0	0	0
GHCND:USC00413591	GLEN ROSE 2 W TX US	200.9	32.23333	-97.8	19850927	0	0	0
GHCND:USC00413591	GLEN ROSE 2 W TX US	200.9	32.23333	-97.8	19850928	3	0	0
GHCND:USC00413591	GLEN ROSE 2 W TX US	200.9	32.23333	-97.8	19850929	112	0	0
GHCND:USC00413591	GLEN ROSE 2 W TX US	200.9	32.23333	-97.8	19850930	3	0	0
GHCND:USC00413591	GLEN ROSE 2 W TX US	200.9	32.23333	-97.8	19851001	0	0	0
GHCND:USC00413591	GLEN ROSE 2 W TX US	200.9	32.23333	-97.8	19851002	0	0	0
GHCND:USC00413591	GLEN ROSE 2 W TX US	200.9	32.23333	-97.8	19851003	0	0	0
GHCND:USC00413591	GLEN ROSE 2 W TX US	200.9	32.23333	-97.8	19851004	0	0	0
GHCND:USC00413591	GLEN ROSE 2 W TX US	200.9	32.23333	-97.8	19851005	0	0	0
GHCND:USC00413591	GLEN ROSE 2 W TX US	200.9	32.23333	-97.8	19851006	0	0	0
GHCND:USC00413591	GLEN ROSE 2 W TX US	200.9	32.23333	-97.8	19851007	0	0	0
GHCND:USC00413591	GLEN ROSE 2 W TX US	200.9	32.23333	-97.8	19851008	0	0	0

STATION	STATION_NAME	ELEVATION	LATITUDE	LONGITUDE	DATE	PRCP	SNOW	SNWD
GHCND:USC00413591	GLEN ROSE 2 W TX US	200.9	32.23333	-97.8	19851009		5	0
GHCND:USC00413591	GLEN ROSE 2 W TX US	200.9	32.23333	-97.8	19851010		53	0
GHCND:USC00413591	GLEN ROSE 2 W TX US	200.9	32.23333	-97.8	19851011		91	0
GHCND:USC00413591	GLEN ROSE 2 W TX US	200.9	32.23333	-97.8	19851012		0	0
GHCND:USC00413591	GLEN ROSE 2 W TX US	200.9	32.23333	-97.8	19851013		0	0
GHCND:USC00413591	GLEN ROSE 2 W TX US	200.9	32.23333	-97.8	19851014		10	0
GHCND:USC00413591	GLEN ROSE 2 W TX US	200.9	32.23333	-97.8	19851015		20	0
GHCND:USC00413591	GLEN ROSE 2 W TX US	200.9	32.23333	-97.8	19851016		0	0
GHCND:USC00413591	GLEN ROSE 2 W TX US	200.9	32.23333	-97.8	19851017		290	0
GHCND:USC00413591	GLEN ROSE 2 W TX US	200.9	32.23333	-97.8	19851018		89	0
GHCND:USC00413591	GLEN ROSE 2 W TX US	200.9	32.23333	-97.8	19851019		714	0
GHCND:USC00413591	GLEN ROSE 2 W TX US	200.9	32.23333	-97.8	19851020		3	0
GHCND:USC00413591	GLEN ROSE 2 W TX US	200.9	32.23333	-97.8	19851021		0	0
GHCND:USC00413591	GLEN ROSE 2 W TX US	200.9	32.23333	-97.8	19851022		0	0
GHCND:USC00413591	GLEN ROSE 2 W TX US	200.9	32.23333	-97.8	19851023		0	0
GHCND:USC00413591	GLEN ROSE 2 W TX US	200.9	32.23333	-97.8	19851024		0	0
GHCND:USC00413591	GLEN ROSE 2 W TX US	200.9	32.23333	-97.8	19851025		3	0
GHCND:USC00413591	GLEN ROSE 2 W TX US	200.9	32.23333	-97.8	19851026		0	0
GHCND:USC00413591	GLEN ROSE 2 W TX US	200.9	32.23333	-97.8	19851027		0	0
GHCND:USC00413591	GLEN ROSE 2 W TX US	200.9	32.23333	-97.8	19851028		0	0
GHCND:USC00413591	GLEN ROSE 2 W TX US	200.9	32.23333	-97.8	19851029		15	0
GHCND:USC00413591	GLEN ROSE 2 W TX US	200.9	32.23333	-97.8	19851030		10	0
GHCND:USC00413591	GLEN ROSE 2 W TX US	200.9	32.23333	-97.8	19851031		0	0
GHCND:USC00413591	GLEN ROSE 2 W TX US	200.9	32.23333	-97.8	19851101		64	0
GHCND:USC00413591	GLEN ROSE 2 W TX US	200.9	32.23333	-97.8	19851102		3	0
GHCND:USC00413591	GLEN ROSE 2 W TX US	200.9	32.23333	-97.8	19851103		0	0
GHCND:USC00413591	GLEN ROSE 2 W TX US	200.9	32.23333	-97.8	19851104		0	0
GHCND:USC00413591	GLEN ROSE 2 W TX US	200.9	32.23333	-97.8	19851105		0	0
GHCND:USC00413591	GLEN ROSE 2 W TX US	200.9	32.23333	-97.8	19851106		0	0
GHCND:USC00413591	GLEN ROSE 2 W TX US	200.9	32.23333	-97.8	19851107		0	0
GHCND:USC00413591	GLEN ROSE 2 W TX US	200.9	32.23333	-97.8	19851108		0	0
GHCND:USC00413591	GLEN ROSE 2 W TX US	200.9	32.23333	-97.8	19851109		0	0
GHCND:USC00413591	GLEN ROSE 2 W TX US	200.9	32.23333	-97.8	19851110		0	0
GHCND:USC00413591	GLEN ROSE 2 W TX US	200.9	32.23333	-97.8	19851111		0	0
GHCND:USC00413591	GLEN ROSE 2 W TX US	200.9	32.23333	-97.8	19851112		0	0
GHCND:USC00413591	GLEN ROSE 2 W TX US	200.9	32.23333	-97.8	19851113		0	0
GHCND:USC00413591	GLEN ROSE 2 W TX US	200.9	32.23333	-97.8	19851114		0	0

STATION	STATION_NAME	ELEVATION	LATITUDE	LONGITUDE	DATE	PRCP	SNOW	SNWD
GHCND:USC00413591	GLEN ROSE 2 W TX US	200.9	32.23333	-97.8	19851115		333	0
GHCND:USC00413591	GLEN ROSE 2 W TX US	200.9	32.23333	-97.8	19851116		3	0
GHCND:USC00413591	GLEN ROSE 2 W TX US	200.9	32.23333	-97.8	19851117		0	0
GHCND:USC00413591	GLEN ROSE 2 W TX US	200.9	32.23333	-97.8	19851118		0	0
GHCND:USC00413591	GLEN ROSE 2 W TX US	200.9	32.23333	-97.8	19851119		0	0
GHCND:USC00413591	GLEN ROSE 2 W TX US	200.9	32.23333	-97.8	19851120		0	0
GHCND:USC00413591	GLEN ROSE 2 W TX US	200.9	32.23333	-97.8	19851121		0	0
GHCND:USC00413591	GLEN ROSE 2 W TX US	200.9	32.23333	-97.8	19851122		0	0
GHCND:USC00413591	GLEN ROSE 2 W TX US	200.9	32.23333	-97.8	19851123		0	0
GHCND:USC00413591	GLEN ROSE 2 W TX US	200.9	32.23333	-97.8	19851124		0	0
GHCND:USC00413591	GLEN ROSE 2 W TX US	200.9	32.23333	-97.8	19851125		0	0
GHCND:USC00413591	GLEN ROSE 2 W TX US	200.9	32.23333	-97.8	19851126		25	0
GHCND:USC00413591	GLEN ROSE 2 W TX US	200.9	32.23333	-97.8	19851127		58	0
GHCND:USC00413591	GLEN ROSE 2 W TX US	200.9	32.23333	-97.8	19851128		0	0
GHCND:USC00413591	GLEN ROSE 2 W TX US	200.9	32.23333	-97.8	19851129		0	0
GHCND:USC00413591	GLEN ROSE 2 W TX US	200.9	32.23333	-97.8	19851130		3	0
GHCND:USC00413591	GLEN ROSE 2 W TX US	200.9	32.23333	-97.8	19851201		20	0
GHCND:USC00413591	GLEN ROSE 2 W TX US	200.9	32.23333	-97.8	19851202		0	0
GHCND:USC00413591	GLEN ROSE 2 W TX US	200.9	32.23333	-97.8	19851203		0	0
GHCND:USC00413591	GLEN ROSE 2 W TX US	200.9	32.23333	-97.8	19851204		0	0
GHCND:USC00413591	GLEN ROSE 2 W TX US	200.9	32.23333	-97.8	19851205		0	0
GHCND:USC00413591	GLEN ROSE 2 W TX US	200.9	32.23333	-97.8	19851206		0	0
GHCND:USC00413591	GLEN ROSE 2 W TX US	200.9	32.23333	-97.8	19851207		0	0
GHCND:USC00413591	GLEN ROSE 2 W TX US	200.9	32.23333	-97.8	19851208		0	0
GHCND:USC00413591	GLEN ROSE 2 W TX US	200.9	32.23333	-97.8	19851209		0	0
GHCND:USC00413591	GLEN ROSE 2 W TX US	200.9	32.23333	-97.8	19851210		53	0
GHCND:USC00413591	GLEN ROSE 2 W TX US	200.9	32.23333	-97.8	19851211		71	0
GHCND:USC00413591	GLEN ROSE 2 W TX US	200.9	32.23333	-97.8	19851212		13	0
GHCND:USC00413591	GLEN ROSE 2 W TX US	200.9	32.23333	-97.8	19851213		0	0
GHCND:USC00413591	GLEN ROSE 2 W TX US	200.9	32.23333	-97.8	19851214		0	0
GHCND:USC00413591	GLEN ROSE 2 W TX US	200.9	32.23333	-97.8	19851215		0	0
GHCND:USC00413591	GLEN ROSE 2 W TX US	200.9	32.23333	-97.8	19851216		0	0
GHCND:USC00413591	GLEN ROSE 2 W TX US	200.9	32.23333	-97.8	19851217		0	0
GHCND:USC00413591	GLEN ROSE 2 W TX US	200.9	32.23333	-97.8	19851218		0	0
GHCND:USC00413591	GLEN ROSE 2 W TX US	200.9	32.23333	-97.8	19851219		0	0
GHCND:USC00413591	GLEN ROSE 2 W TX US	200.9	32.23333	-97.8	19851220		0	0
GHCND:USC00413591	GLEN ROSE 2 W TX US	200.9	32.23333	-97.8	19851221		0	0

STATION	STATION_NAME	ELEVATION	LATITUDE	LONGITUDE	DATE	PRCP	SNOW	SNWD
GHCND:USC00413591	GLEN ROSE 2 W TX US	200.9	32.23333	-97.8	19851222	0	0	0
GHCND:USC00413591	GLEN ROSE 2 W TX US	200.9	32.23333	-97.8	19851223	0	0	0
GHCND:USC00413591	GLEN ROSE 2 W TX US	200.9	32.23333	-97.8	19851224	0	0	0
GHCND:USC00413591	GLEN ROSE 2 W TX US	200.9	32.23333	-97.8	19851225	0	0	0
GHCND:USC00413591	GLEN ROSE 2 W TX US	200.9	32.23333	-97.8	19851226	0	0	0
GHCND:USC00413591	GLEN ROSE 2 W TX US	200.9	32.23333	-97.8	19851227	0	0	0
GHCND:USC00413591	GLEN ROSE 2 W TX US	200.9	32.23333	-97.8	19851228	0	0	0
GHCND:USC00413591	GLEN ROSE 2 W TX US	200.9	32.23333	-97.8	19851229	0	0	0
GHCND:USC00413591	GLEN ROSE 2 W TX US	200.9	32.23333	-97.8	19851230	0	0	0
GHCND:USC00413591	GLEN ROSE 2 W TX US	200.9	32.23333	-97.8	19851231	0	0	0
GHCND:USC00413591	GLEN ROSE 2 W TX US	200.9	32.23333	-97.8	19860101	0	0	0
GHCND:USC00413591	GLEN ROSE 2 W TX US	200.9	32.23333	-97.8	19860102	0	0	0
GHCND:USC00413591	GLEN ROSE 2 W TX US	200.9	32.23333	-97.8	19860103	0	0	0
GHCND:USC00413591	GLEN ROSE 2 W TX US	200.9	32.23333	-97.8	19860104	0	0	0
GHCND:USC00413591	GLEN ROSE 2 W TX US	200.9	32.23333	-97.8	19860105	0	0	0
GHCND:USC00413591	GLEN ROSE 2 W TX US	200.9	32.23333	-97.8	19860106	0	0	0
GHCND:USC00413591	GLEN ROSE 2 W TX US	200.9	32.23333	-97.8	19860107	0	0	0
GHCND:USC00413591	GLEN ROSE 2 W TX US	200.9	32.23333	-97.8	19860108	0	0	0
GHCND:USC00413591	GLEN ROSE 2 W TX US	200.9	32.23333	-97.8	19860109	0	0	0
GHCND:USC00413591	GLEN ROSE 2 W TX US	200.9	32.23333	-97.8	19860110	0	0	0
GHCND:USC00413591	GLEN ROSE 2 W TX US	200.9	32.23333	-97.8	19860111	0	0	0
GHCND:USC00413591	GLEN ROSE 2 W TX US	200.9	32.23333	-97.8	19860112	0	0	0
GHCND:USC00413591	GLEN ROSE 2 W TX US	200.9	32.23333	-97.8	19860113	0	0	0
GHCND:USC00413591	GLEN ROSE 2 W TX US	200.9	32.23333	-97.8	19860114	0	0	0
GHCND:USC00413591	GLEN ROSE 2 W TX US	200.9	32.23333	-97.8	19860115	0	0	0
GHCND:USC00413591	GLEN ROSE 2 W TX US	200.9	32.23333	-97.8	19860116	0	0	0
GHCND:USC00413591	GLEN ROSE 2 W TX US	200.9	32.23333	-97.8	19860117	0	0	0
GHCND:USC00413591	GLEN ROSE 2 W TX US	200.9	32.23333	-97.8	19860118	0	0	0
GHCND:USC00413591	GLEN ROSE 2 W TX US	200.9	32.23333	-97.8	19860119	0	0	0
GHCND:USC00413591	GLEN ROSE 2 W TX US	200.9	32.23333	-97.8	19860120	0	0	0
GHCND:USC00413591	GLEN ROSE 2 W TX US	200.9	32.23333	-97.8	19860121	0	0	0
GHCND:USC00413591	GLEN ROSE 2 W TX US	200.9	32.23333	-97.8	19860122	0	0	0
GHCND:USC00413591	GLEN ROSE 2 W TX US	200.9	32.23333	-97.8	19860123	0	0	0
GHCND:USC00413591	GLEN ROSE 2 W TX US	200.9	32.23333	-97.8	19860124	0	0	0
GHCND:USC00413591	GLEN ROSE 2 W TX US	200.9	32.23333	-97.8	19860125	0	0	0
GHCND:USC00413591	GLEN ROSE 2 W TX US	200.9	32.23333	-97.8	19860126	0	0	0
GHCND:USC00413591	GLEN ROSE 2 W TX US	200.9	32.23333	-97.8	19860127	0	0	0



STATION	STATION_NAME	ELEVATION	LATITUDE	LONGITUDE	DATE	PRCP	SNOW	SNWD
GHCND:USC00413591	GLEN ROSE 2 W TX US	200.9	32.23333	-97.8	19860128	0	0	0
GHCND:USC00413591	GLEN ROSE 2 W TX US	200.9	32.23333	-97.8	19860129	0	0	0
GHCND:USC00413591	GLEN ROSE 2 W TX US	200.9	32.23333	-97.8	19860130	0	0	0
GHCND:USC00413591	GLEN ROSE 2 W TX US	200.9	32.23333	-97.8	19860131	0	0	0
GHCND:USC00413591	GLEN ROSE 2 W TX US	200.9	32.23333	-97.8	19860201	0	0	0
GHCND:USC00413591	GLEN ROSE 2 W TX US	200.9	32.23333	-97.8	19860202	0	0	0
GHCND:USC00413591	GLEN ROSE 2 W TX US	200.9	32.23333	-97.8	19860203	241	0	0
GHCND:USC00413591	GLEN ROSE 2 W TX US	200.9	32.23333	-97.8	19860204	3	0	0
GHCND:USC00413591	GLEN ROSE 2 W TX US	200.9	32.23333	-97.8	19860205	135	0	0
GHCND:USC00413591	GLEN ROSE 2 W TX US	200.9	32.23333	-97.8	19860206	10	0	0
GHCND:USC00413591	GLEN ROSE 2 W TX US	200.9	32.23333	-97.8	19860207	5	0	0
GHCND:USC00413591	GLEN ROSE 2 W TX US	200.9	32.23333	-97.8	19860208	5	0	0
GHCND:USC00413591	GLEN ROSE 2 W TX US	200.9	32.23333	-97.8	19860209	33	0	0
GHCND:USC00413591	GLEN ROSE 2 W TX US	200.9	32.23333	-97.8	19860210	5	0	0
GHCND:USC00413591	GLEN ROSE 2 W TX US	200.9	32.23333	-97.8	19860211	0	0	0
GHCND:USC00413591	GLEN ROSE 2 W TX US	200.9	32.23333	-97.8	19860212	0	0	0
GHCND:USC00413591	GLEN ROSE 2 W TX US	200.9	32.23333	-97.8	19860213	0	0	0
GHCND:USC00413591	GLEN ROSE 2 W TX US	200.9	32.23333	-97.8	19860214	0	0	0
GHCND:USC00413591	GLEN ROSE 2 W TX US	200.9	32.23333	-97.8	19860215	0	0	0
GHCND:USC00413591	GLEN ROSE 2 W TX US	200.9	32.23333	-97.8	19860216	0	0	0
GHCND:USC00413591	GLEN ROSE 2 W TX US	200.9	32.23333	-97.8	19860217	0	0	0
GHCND:USC00413591	GLEN ROSE 2 W TX US	200.9	32.23333	-97.8	19860218	0	0	0
GHCND:USC00413591	GLEN ROSE 2 W TX US	200.9	32.23333	-97.8	19860219	0	0	0
GHCND:USC00413591	GLEN ROSE 2 W TX US	200.9	32.23333	-97.8	19860220	0	0	0
GHCND:USC00413591	GLEN ROSE 2 W TX US	200.9	32.23333	-97.8	19860221	0	0	0
GHCND:USC00413591	GLEN ROSE 2 W TX US	200.9	32.23333	-97.8	19860222	0	0	0
GHCND:USC00413591	GLEN ROSE 2 W TX US	200.9	32.23333	-97.8	19860223	0	0	0
GHCND:USC00413591	GLEN ROSE 2 W TX US	200.9	32.23333	-97.8	19860224	0	0	0
GHCND:USC00413591	GLEN ROSE 2 W TX US	200.9	32.23333	-97.8	19860225	0	0	0
GHCND:USC00413591	GLEN ROSE 2 W TX US	200.9	32.23333	-97.8	19860226	0	0	0
GHCND:USC00413591	GLEN ROSE 2 W TX US	200.9	32.23333	-97.8	19860227	0	0	0
GHCND:USC00413591	GLEN ROSE 2 W TX US	200.9	32.23333	-97.8	19860228	0	0	0
GHCND:USC00413591	GLEN ROSE 2 W TX US	200.9	32.23333	-97.8	19860301	0	0	0
GHCND:USC00413591	GLEN ROSE 2 W TX US	200.9	32.23333	-97.8	19860302	0	0	0
GHCND:USC00413591	GLEN ROSE 2 W TX US	200.9	32.23333	-97.8	19860303	69	0	0
GHCND:USC00413591	GLEN ROSE 2 W TX US	200.9	32.23333	-97.8	19860304	0	0	0
GHCND:USC00413591	GLEN ROSE 2 W TX US	200.9	32.23333	-97.8	19860305	0	0	0

STATION	STATION_NAME	ELEVATION	LATITUDE	LONGITUDE	DATE	PRCP	SNOW	SNWD
GHCND:USC00413591	GLEN ROSE 2 W TX US	200.9	32.23333	-97.8	19860306	0	0	0
GHCND:USC00413591	GLEN ROSE 2 W TX US	200.9	32.23333	-97.8	19860307	0	0	0
GHCND:USC00413591	GLEN ROSE 2 W TX US	200.9	32.23333	-97.8	19860308	0	0	0
GHCND:USC00413591	GLEN ROSE 2 W TX US	200.9	32.23333	-97.8	19860309	0	0	0
GHCND:USC00413591	GLEN ROSE 2 W TX US	200.9	32.23333	-97.8	19860310	0	0	0
GHCND:USC00413591	GLEN ROSE 2 W TX US	200.9	32.23333	-97.8	19860311	0	0	0
GHCND:USC00413591	GLEN ROSE 2 W TX US	200.9	32.23333	-97.8	19860312	0	30	0
GHCND:USC00413591	GLEN ROSE 2 W TX US	200.9	32.23333	-97.8	19860313	0	0	0
GHCND:USC00413591	GLEN ROSE 2 W TX US	200.9	32.23333	-97.8	19860314	0	0	0
GHCND:USC00413591	GLEN ROSE 2 W TX US	200.9	32.23333	-97.8	19860315	0	28	0
GHCND:USC00413591	GLEN ROSE 2 W TX US	200.9	32.23333	-97.8	19860316	0	0	0
GHCND:USC00413591	GLEN ROSE 2 W TX US	200.9	32.23333	-97.8	19860317	0	0	0
GHCND:USC00413591	GLEN ROSE 2 W TX US	200.9	32.23333	-97.8	19860318	0	84	0
GHCND:USC00413591	GLEN ROSE 2 W TX US	200.9	32.23333	-97.8	19860319	0	0	0
GHCND:USC00413591	GLEN ROSE 2 W TX US	200.9	32.23333	-97.8	19860320	0	0	0
GHCND:USC00413591	GLEN ROSE 2 W TX US	200.9	32.23333	-97.8	19860321	0	0	0
GHCND:USC00413591	GLEN ROSE 2 W TX US	200.9	32.23333	-97.8	19860322	0	0	0
GHCND:USC00413591	GLEN ROSE 2 W TX US	200.9	32.23333	-97.8	19860323	0	0	0
GHCND:USC00413591	GLEN ROSE 2 W TX US	200.9	32.23333	-97.8	19860324	0	0	0
GHCND:USC00413591	GLEN ROSE 2 W TX US	200.9	32.23333	-97.8	19860325	0	0	0
GHCND:USC00413591	GLEN ROSE 2 W TX US	200.9	32.23333	-97.8	19860326	0	0	0
GHCND:USC00413591	GLEN ROSE 2 W TX US	200.9	32.23333	-97.8	19860327	0	0	0
GHCND:USC00413591	GLEN ROSE 2 W TX US	200.9	32.23333	-97.8	19860328	0	0	0
GHCND:USC00413591	GLEN ROSE 2 W TX US	200.9	32.23333	-97.8	19860329	0	0	0
GHCND:USC00413591	GLEN ROSE 2 W TX US	200.9	32.23333	-97.8	19860330	0	0	0
GHCND:USC00413591	GLEN ROSE 2 W TX US	200.9	32.23333	-97.8	19860331	0	0	0
GHCND:USC00413591	GLEN ROSE 2 W TX US	200.9	32.23333	-97.8	19860401	0	0	0
GHCND:USC00413591	GLEN ROSE 2 W TX US	200.9	32.23333	-97.8	19860402	0	0	0
GHCND:USC00413591	GLEN ROSE 2 W TX US	200.9	32.23333	-97.8	19860403	0	28	0
GHCND:USC00413591	GLEN ROSE 2 W TX US	200.9	32.23333	-97.8	19860404	0	0	0
GHCND:USC00413591	GLEN ROSE 2 W TX US	200.9	32.23333	-97.8	19860405	0	61	0
GHCND:USC00413591	GLEN ROSE 2 W TX US	200.9	32.23333	-97.8	19860406	0	3	0
GHCND:USC00413591	GLEN ROSE 2 W TX US	200.9	32.23333	-97.8	19860407	0	0	0
GHCND:USC00413591	GLEN ROSE 2 W TX US	200.9	32.23333	-97.8	19860408	0	8	0
GHCND:USC00413591	GLEN ROSE 2 W TX US	200.9	32.23333	-97.8	19860409	0	0	0
GHCND:USC00413591	GLEN ROSE 2 W TX US	200.9	32.23333	-97.8	19860410	0	94	0
GHCND:USC00413591	GLEN ROSE 2 W TX US	200.9	32.23333	-97.8	19860411	0	0	0

STATION	STATION_NAME	ELEVATION	LATITUDE	LONGITUDE	DATE	PRCP	SNOW	SNWD
GHCND:USC00413591	GLEN ROSE 2 W TX US	200.9	32.23333	-97.8	19860412		0	0
GHCND:USC00413591	GLEN ROSE 2 W TX US	200.9	32.23333	-97.8	19860413		23	0
GHCND:USC00413591	GLEN ROSE 2 W TX US	200.9	32.23333	-97.8	19860414		0	0
GHCND:USC00413591	GLEN ROSE 2 W TX US	200.9	32.23333	-97.8	19860415		0	0
GHCND:USC00413591	GLEN ROSE 2 W TX US	200.9	32.23333	-97.8	19860416		0	0
GHCND:USC00413591	GLEN ROSE 2 W TX US	200.9	32.23333	-97.8	19860417		0	0
GHCND:USC00413591	GLEN ROSE 2 W TX US	200.9	32.23333	-97.8	19860418		18	0
GHCND:USC00413591	GLEN ROSE 2 W TX US	200.9	32.23333	-97.8	19860419		97	0
GHCND:USC00413591	GLEN ROSE 2 W TX US	200.9	32.23333	-97.8	19860420		0	0
GHCND:USC00413591	GLEN ROSE 2 W TX US	200.9	32.23333	-97.8	19860421		0	0
GHCND:USC00413591	GLEN ROSE 2 W TX US	200.9	32.23333	-97.8	19860422		0	0
GHCND:USC00413591	GLEN ROSE 2 W TX US	200.9	32.23333	-97.8	19860423		0	0
GHCND:USC00413591	GLEN ROSE 2 W TX US	200.9	32.23333	-97.8	19860424		0	0
GHCND:USC00413591	GLEN ROSE 2 W TX US	200.9	32.23333	-97.8	19860425		0	0
GHCND:USC00413591	GLEN ROSE 2 W TX US	200.9	32.23333	-97.8	19860426		0	0
GHCND:USC00413591	GLEN ROSE 2 W TX US	200.9	32.23333	-97.8	19860427		30	0
GHCND:USC00413591	GLEN ROSE 2 W TX US	200.9	32.23333	-97.8	19860428		0	0
GHCND:USC00413591	GLEN ROSE 2 W TX US	200.9	32.23333	-97.8	19860429		3	0
GHCND:USC00413591	GLEN ROSE 2 W TX US	200.9	32.23333	-97.8	19860430		0	0
GHCND:USC00413591	GLEN ROSE 2 W TX US	200.9	32.23333	-97.8	19860501		147	0
GHCND:USC00413591	GLEN ROSE 2 W TX US	200.9	32.23333	-97.8	19860502		0	0
GHCND:USC00413591	GLEN ROSE 2 W TX US	200.9	32.23333	-97.8	19860503		0	0
GHCND:USC00413591	GLEN ROSE 2 W TX US	200.9	32.23333	-97.8	19860504		0	0
GHCND:USC00413591	GLEN ROSE 2 W TX US	200.9	32.23333	-97.8	19860505		0	0
GHCND:USC00413591	GLEN ROSE 2 W TX US	200.9	32.23333	-97.8	19860506		0	0
GHCND:USC00413591	GLEN ROSE 2 W TX US	200.9	32.23333	-97.8	19860507		0	0
GHCND:USC00413591	GLEN ROSE 2 W TX US	200.9	32.23333	-97.8	19860508		1323	0
GHCND:USC00413591	GLEN ROSE 2 W TX US	200.9	32.23333	-97.8	19860509		0	0
GHCND:USC00413591	GLEN ROSE 2 W TX US	200.9	32.23333	-97.8	19860510		368	0
GHCND:USC00413591	GLEN ROSE 2 W TX US	200.9	32.23333	-97.8	19860511		0	0
GHCND:USC00413591	GLEN ROSE 2 W TX US	200.9	32.23333	-97.8	19860512		0	0
GHCND:USC00413591	GLEN ROSE 2 W TX US	200.9	32.23333	-97.8	19860513		0	0
GHCND:USC00413591	GLEN ROSE 2 W TX US	200.9	32.23333	-97.8	19860514		0	0
GHCND:USC00413591	GLEN ROSE 2 W TX US	200.9	32.23333	-97.8	19860515		0	0
GHCND:USC00413591	GLEN ROSE 2 W TX US	200.9	32.23333	-97.8	19860516		0	0
GHCND:USC00413591	GLEN ROSE 2 W TX US	200.9	32.23333	-97.8	19860517		572	0
GHCND:USC00413591	GLEN ROSE 2 W TX US	200.9	32.23333	-97.8	19860518		3	0

STATION	STATION_NAME	ELEVATION	LATITUDE	LONGITUDE	DATE	PRCP	SNOW	SNWD
GHCND:USC00413591	GLEN ROSE 2 W TX US	200.9	32.23333	-97.8	19860519	0	0	0
GHCND:USC00413591	GLEN ROSE 2 W TX US	200.9	32.23333	-97.8	19860520	0	0	0
GHCND:USC00413591	GLEN ROSE 2 W TX US	200.9	32.23333	-97.8	19860521	0	0	0
GHCND:USC00413591	GLEN ROSE 2 W TX US	200.9	32.23333	-97.8	19860522	0	0	0
GHCND:USC00413591	GLEN ROSE 2 W TX US	200.9	32.23333	-97.8	19860523	0	0	0
GHCND:USC00413591	GLEN ROSE 2 W TX US	200.9	32.23333	-97.8	19860524	0	0	0
GHCND:USC00413591	GLEN ROSE 2 W TX US	200.9	32.23333	-97.8	19860525	97	0	0
GHCND:USC00413591	GLEN ROSE 2 W TX US	200.9	32.23333	-97.8	19860526	3	0	0
GHCND:USC00413591	GLEN ROSE 2 W TX US	200.9	32.23333	-97.8	19860527	8	0	0
GHCND:USC00413591	GLEN ROSE 2 W TX US	200.9	32.23333	-97.8	19860528	0	0	0
GHCND:USC00413591	GLEN ROSE 2 W TX US	200.9	32.23333	-97.8	19860529	0	0	0
GHCND:USC00413591	GLEN ROSE 2 W TX US	200.9	32.23333	-97.8	19860530	46	0	0
GHCND:USC00413591	GLEN ROSE 2 W TX US	200.9	32.23333	-97.8	19860531	117	0	0
GHCND:USC00413591	GLEN ROSE 2 W TX US	200.9	32.23333	-97.8	19860601	478	0	0
GHCND:USC00413591	GLEN ROSE 2 W TX US	200.9	32.23333	-97.8	19860602	13	0	0
GHCND:USC00413591	GLEN ROSE 2 W TX US	200.9	32.23333	-97.8	19860603	135	0	0
GHCND:USC00413591	GLEN ROSE 2 W TX US	200.9	32.23333	-97.8	19860604	5	0	0
GHCND:USC00413591	GLEN ROSE 2 W TX US	200.9	32.23333	-97.8	19860605	498	0	0
GHCND:USC00413591	GLEN ROSE 2 W TX US	200.9	32.23333	-97.8	19860606	23	0	0
GHCND:USC00413591	GLEN ROSE 2 W TX US	200.9	32.23333	-97.8	19860607	0	0	0
GHCND:USC00413591	GLEN ROSE 2 W TX US	200.9	32.23333	-97.8	19860608	241	0	0
GHCND:USC00413591	GLEN ROSE 2 W TX US	200.9	32.23333	-97.8	19860609	0	0	0
GHCND:USC00413591	GLEN ROSE 2 W TX US	200.9	32.23333	-97.8	19860610	0	0	0
GHCND:USC00413591	GLEN ROSE 2 W TX US	200.9	32.23333	-97.8	19860611	124	0	0
GHCND:USC00413591	GLEN ROSE 2 W TX US	200.9	32.23333	-97.8	19860612	0	0	0
GHCND:USC00413591	GLEN ROSE 2 W TX US	200.9	32.23333	-97.8	19860613	0	0	0
GHCND:USC00413591	GLEN ROSE 2 W TX US	200.9	32.23333	-97.8	19860614	0	0	0
GHCND:USC00413591	GLEN ROSE 2 W TX US	200.9	32.23333	-97.8	19860615	0	0	0
GHCND:USC00413591	GLEN ROSE 2 W TX US	200.9	32.23333	-97.8	19860616	99	0	0
GHCND:USC00413591	GLEN ROSE 2 W TX US	200.9	32.23333	-97.8	19860617	0	0	0
GHCND:USC00413591	GLEN ROSE 2 W TX US	200.9	32.23333	-97.8	19860618	0	0	0
GHCND:USC00413591	GLEN ROSE 2 W TX US	200.9	32.23333	-97.8	19860619	20	0	0
GHCND:USC00413591	GLEN ROSE 2 W TX US	200.9	32.23333	-97.8	19860620	0	0	0
GHCND:USC00413591	GLEN ROSE 2 W TX US	200.9	32.23333	-97.8	19860621	0	0	0
GHCND:USC00413591	GLEN ROSE 2 W TX US	200.9	32.23333	-97.8	19860622	0	0	0
GHCND:USC00413591	GLEN ROSE 2 W TX US	200.9	32.23333	-97.8	19860623	0	0	0
GHCND:USC00413591	GLEN ROSE 2 W TX US	200.9	32.23333	-97.8	19860624	0	0	0

STATION	STATION_NAME	ELEVATION	LATITUDE	LONGITUDE	DATE	PRCP	SNOW	SNWD
GHCND:USC00413591	GLEN ROSE 2 W TX US	200.9	32.23333	-97.8	19860625		0	0
GHCND:USC00413591	GLEN ROSE 2 W TX US	200.9	32.23333	-97.8	19860626		0	0
GHCND:USC00413591	GLEN ROSE 2 W TX US	200.9	32.23333	-97.8	19860627		0	0
GHCND:USC00413591	GLEN ROSE 2 W TX US	200.9	32.23333	-97.8	19860628		0	0
GHCND:USC00413591	GLEN ROSE 2 W TX US	200.9	32.23333	-97.8	19860629		0	0
GHCND:USC00413591	GLEN ROSE 2 W TX US	200.9	32.23333	-97.8	19860630		0	0
GHCND:USC00413591	GLEN ROSE 2 W TX US	200.9	32.23333	-97.8	19860701		0	0
GHCND:USC00413591	GLEN ROSE 2 W TX US	200.9	32.23333	-97.8	19860702		0	0
GHCND:USC00413591	GLEN ROSE 2 W TX US	200.9	32.23333	-97.8	19860703		124	0
GHCND:USC00413591	GLEN ROSE 2 W TX US	200.9	32.23333	-97.8	19860704		0	0
GHCND:USC00413591	GLEN ROSE 2 W TX US	200.9	32.23333	-97.8	19860705		0	0
GHCND:USC00413591	GLEN ROSE 2 W TX US	200.9	32.23333	-97.8	19860706		0	0
GHCND:USC00413591	GLEN ROSE 2 W TX US	200.9	32.23333	-97.8	19860707		0	0
GHCND:USC00413591	GLEN ROSE 2 W TX US	200.9	32.23333	-97.8	19860708		0	0
GHCND:USC00413591	GLEN ROSE 2 W TX US	200.9	32.23333	-97.8	19860709		0	0
GHCND:USC00413591	GLEN ROSE 2 W TX US	200.9	32.23333	-97.8	19860710		0	0
GHCND:USC00413591	GLEN ROSE 2 W TX US	200.9	32.23333	-97.8	19860711		0	0
GHCND:USC00413591	GLEN ROSE 2 W TX US	200.9	32.23333	-97.8	19860712		0	0
GHCND:USC00413591	GLEN ROSE 2 W TX US	200.9	32.23333	-97.8	19860713		0	0
GHCND:USC00413591	GLEN ROSE 2 W TX US	200.9	32.23333	-97.8	19860714		0	0
GHCND:USC00413591	GLEN ROSE 2 W TX US	200.9	32.23333	-97.8	19860715		0	0
GHCND:USC00413591	GLEN ROSE 2 W TX US	200.9	32.23333	-97.8	19860716		0	0
GHCND:USC00413591	GLEN ROSE 2 W TX US	200.9	32.23333	-97.8	19860717		0	0
GHCND:USC00413591	GLEN ROSE 2 W TX US	200.9	32.23333	-97.8	19860718		0	0
GHCND:USC00413591	GLEN ROSE 2 W TX US	200.9	32.23333	-97.8	19860719		0	0
GHCND:USC00413591	GLEN ROSE 2 W TX US	200.9	32.23333	-97.8	19860720		0	0
GHCND:USC00413591	GLEN ROSE 2 W TX US	200.9	32.23333	-97.8	19860721		650	0
GHCND:USC00413591	GLEN ROSE 2 W TX US	200.9	32.23333	-97.8	19860722		305	0
GHCND:USC00413591	GLEN ROSE 2 W TX US	200.9	32.23333	-97.8	19860723		0	0
GHCND:USC00413591	GLEN ROSE 2 W TX US	200.9	32.23333	-97.8	19860724		0	0
GHCND:USC00413591	GLEN ROSE 2 W TX US	200.9	32.23333	-97.8	19860725		0	0
GHCND:USC00413591	GLEN ROSE 2 W TX US	200.9	32.23333	-97.8	19860726		0	0
GHCND:USC00413591	GLEN ROSE 2 W TX US	200.9	32.23333	-97.8	19860727		0	0
GHCND:USC00413591	GLEN ROSE 2 W TX US	200.9	32.23333	-97.8	19860728		0	0
GHCND:USC00413591	GLEN ROSE 2 W TX US	200.9	32.23333	-97.8	19860729		0	0
GHCND:USC00413591	GLEN ROSE 2 W TX US	200.9	32.23333	-97.8	19860730		0	0
GHCND:USC00413591	GLEN ROSE 2 W TX US	200.9	32.23333	-97.8	19860731		0	0

STATION	STATION_NAME	ELEVATION	LATITUDE	LONGITUDE	DATE	PRCP	SNOW	SNWD
GHCND:USC00413591	GLEN ROSE 2 W TX US	200.9	32.23333	-97.8	19860801		0	0
GHCND:USC00413591	GLEN ROSE 2 W TX US	200.9	32.23333	-97.8	19860802		3	0
GHCND:USC00413591	GLEN ROSE 2 W TX US	200.9	32.23333	-97.8	19860803		38	0
GHCND:USC00413591	GLEN ROSE 2 W TX US	200.9	32.23333	-97.8	19860804		229	0
GHCND:USC00413591	GLEN ROSE 2 W TX US	200.9	32.23333	-97.8	19860805		0	0
GHCND:USC00413591	GLEN ROSE 2 W TX US	200.9	32.23333	-97.8	19860806		0	0
GHCND:USC00413591	GLEN ROSE 2 W TX US	200.9	32.23333	-97.8	19860807		0	0
GHCND:USC00413591	GLEN ROSE 2 W TX US	200.9	32.23333	-97.8	19860808		0	0
GHCND:USC00413591	GLEN ROSE 2 W TX US	200.9	32.23333	-97.8	19860809		0	0
GHCND:USC00413591	GLEN ROSE 2 W TX US	200.9	32.23333	-97.8	19860810		41	0
GHCND:USC00413591	GLEN ROSE 2 W TX US	200.9	32.23333	-97.8	19860811		3	0
GHCND:USC00413591	GLEN ROSE 2 W TX US	200.9	32.23333	-97.8	19860812		0	0
GHCND:USC00413591	GLEN ROSE 2 W TX US	200.9	32.23333	-97.8	19860813		0	0
GHCND:USC00413591	GLEN ROSE 2 W TX US	200.9	32.23333	-97.8	19860814		0	0
GHCND:USC00413591	GLEN ROSE 2 W TX US	200.9	32.23333	-97.8	19860815		0	0
GHCND:USC00413591	GLEN ROSE 2 W TX US	200.9	32.23333	-97.8	19860816		0	0
GHCND:USC00413591	GLEN ROSE 2 W TX US	200.9	32.23333	-97.8	19860817		0	0
GHCND:USC00413591	GLEN ROSE 2 W TX US	200.9	32.23333	-97.8	19860818		0	0
GHCND:USC00413591	GLEN ROSE 2 W TX US	200.9	32.23333	-97.8	19860819		0	0
GHCND:USC00413591	GLEN ROSE 2 W TX US	200.9	32.23333	-97.8	19860820		0	0
GHCND:USC00413591	GLEN ROSE 2 W TX US	200.9	32.23333	-97.8	19860821		0	0
GHCND:USC00413591	GLEN ROSE 2 W TX US	200.9	32.23333	-97.8	19860822		18	0
GHCND:USC00413591	GLEN ROSE 2 W TX US	200.9	32.23333	-97.8	19860823		0	0
GHCND:USC00413591	GLEN ROSE 2 W TX US	200.9	32.23333	-97.8	19860824		5	0
GHCND:USC00413591	GLEN ROSE 2 W TX US	200.9	32.23333	-97.8	19860825		0	0
GHCND:USC00413591	GLEN ROSE 2 W TX US	200.9	32.23333	-97.8	19860826		0	0
GHCND:USC00413591	GLEN ROSE 2 W TX US	200.9	32.23333	-97.8	19860827		0	0
GHCND:USC00413591	GLEN ROSE 2 W TX US	200.9	32.23333	-97.8	19860828		0	0
GHCND:USC00413591	GLEN ROSE 2 W TX US	200.9	32.23333	-97.8	19860829		0	0
GHCND:USC00413591	GLEN ROSE 2 W TX US	200.9	32.23333	-97.8	19860830		0	0
GHCND:USC00413591	GLEN ROSE 2 W TX US	200.9	32.23333	-97.8	19860831		0	0
GHCND:USC00413591	GLEN ROSE 2 W TX US	200.9	32.23333	-97.8	19860901		203	0
GHCND:USC00413591	GLEN ROSE 2 W TX US	200.9	32.23333	-97.8	19860902		1753	0
GHCND:USC00413591	GLEN ROSE 2 W TX US	200.9	32.23333	-97.8	19860903		0	0
GHCND:USC00413591	GLEN ROSE 2 W TX US	200.9	32.23333	-97.8	19860904		79	0
GHCND:USC00413591	GLEN ROSE 2 W TX US	200.9	32.23333	-97.8	19860905		460	0
GHCND:USC00413591	GLEN ROSE 2 W TX US	200.9	32.23333	-97.8	19860906		493	0

STATION	STATION_NAME	ELEVATION	LATITUDE	LONGITUDE	DATE	PRCP	SNOW	SNWD
GHCND:USC00413591	GLEN ROSE 2 W TX US	200.9	32.23333	-97.8	19860907		3	0
GHCND:USC00413591	GLEN ROSE 2 W TX US	200.9	32.23333	-97.8	19860908		0	0
GHCND:USC00413591	GLEN ROSE 2 W TX US	200.9	32.23333	-97.8	19860909		51	0
GHCND:USC00413591	GLEN ROSE 2 W TX US	200.9	32.23333	-97.8	19860910		3	0
GHCND:USC00413591	GLEN ROSE 2 W TX US	200.9	32.23333	-97.8	19860911		0	0
GHCND:USC00413591	GLEN ROSE 2 W TX US	200.9	32.23333	-97.8	19860912		0	0
GHCND:USC00413591	GLEN ROSE 2 W TX US	200.9	32.23333	-97.8	19860913		0	0
GHCND:USC00413591	GLEN ROSE 2 W TX US	200.9	32.23333	-97.8	19860914		0	0
GHCND:USC00413591	GLEN ROSE 2 W TX US	200.9	32.23333	-97.8	19860915		0	0
GHCND:USC00413591	GLEN ROSE 2 W TX US	200.9	32.23333	-97.8	19860916		0	0
GHCND:USC00413591	GLEN ROSE 2 W TX US	200.9	32.23333	-97.8	19860917		0	0
GHCND:USC00413591	GLEN ROSE 2 W TX US	200.9	32.23333	-97.8	19860918		0	0
GHCND:USC00413591	GLEN ROSE 2 W TX US	200.9	32.23333	-97.8	19860919		0	0
GHCND:USC00413591	GLEN ROSE 2 W TX US	200.9	32.23333	-97.8	19860920		0	0
GHCND:USC00413591	GLEN ROSE 2 W TX US	200.9	32.23333	-97.8	19860921		0	0
GHCND:USC00413591	GLEN ROSE 2 W TX US	200.9	32.23333	-97.8	19860922		0	0
GHCND:USC00413591	GLEN ROSE 2 W TX US	200.9	32.23333	-97.8	19860923		0	0
GHCND:USC00413591	GLEN ROSE 2 W TX US	200.9	32.23333	-97.8	19860924		0	0
GHCND:USC00413591	GLEN ROSE 2 W TX US	200.9	32.23333	-97.8	19860925		0	0
GHCND:USC00413591	GLEN ROSE 2 W TX US	200.9	32.23333	-97.8	19860926		0	0
GHCND:USC00413591	GLEN ROSE 2 W TX US	200.9	32.23333	-97.8	19860927		0	0
GHCND:USC00413591	GLEN ROSE 2 W TX US	200.9	32.23333	-97.8	19860928		3	0
GHCND:USC00413591	GLEN ROSE 2 W TX US	200.9	32.23333	-97.8	19860929		13	0
GHCND:USC00413591	GLEN ROSE 2 W TX US	200.9	32.23333	-97.8	19860930		0	0
GHCND:USC00413591	GLEN ROSE 2 W TX US	200.9	32.23333	-97.8	19861001		0	0
GHCND:USC00413591	GLEN ROSE 2 W TX US	200.9	32.23333	-97.8	19861002		0	0
GHCND:USC00413591	GLEN ROSE 2 W TX US	200.9	32.23333	-97.8	19861003		0	0
GHCND:USC00413591	GLEN ROSE 2 W TX US	200.9	32.23333	-97.8	19861004		36	0
GHCND:USC00413591	GLEN ROSE 2 W TX US	200.9	32.23333	-97.8	19861005		97	0
GHCND:USC00413591	GLEN ROSE 2 W TX US	200.9	32.23333	-97.8	19861006		523	0
GHCND:USC00413591	GLEN ROSE 2 W TX US	200.9	32.23333	-97.8	19861007		28	0
GHCND:USC00413591	GLEN ROSE 2 W TX US	200.9	32.23333	-97.8	19861008		33	0
GHCND:USC00413591	GLEN ROSE 2 W TX US	200.9	32.23333	-97.8	19861009		3	0
GHCND:USC00413591	GLEN ROSE 2 W TX US	200.9	32.23333	-97.8	19861010		0	0
GHCND:USC00413591	GLEN ROSE 2 W TX US	200.9	32.23333	-97.8	19861011		0	0
GHCND:USC00413591	GLEN ROSE 2 W TX US	200.9	32.23333	-97.8	19861012		79	0
GHCND:USC00413591	GLEN ROSE 2 W TX US	200.9	32.23333	-97.8	19861013		0	0

STATION	STATION_NAME	ELEVATION	LATITUDE	LONGITUDE	DATE	PRCP	SNOW	SNWD
GHCND:USC00413591	GLEN ROSE 2 W TX US	200.9	32.23333	-97.8	19861014	0	0	0
GHCND:USC00413591	GLEN ROSE 2 W TX US	200.9	32.23333	-97.8	19861015	0	0	0
GHCND:USC00413591	GLEN ROSE 2 W TX US	200.9	32.23333	-97.8	19861016	0	0	0
GHCND:USC00413591	GLEN ROSE 2 W TX US	200.9	32.23333	-97.8	19861017	0	0	0
GHCND:USC00413591	GLEN ROSE 2 W TX US	200.9	32.23333	-97.8	19861018	0	0	0
GHCND:USC00413591	GLEN ROSE 2 W TX US	200.9	32.23333	-97.8	19861019	0	0	0
GHCND:USC00413591	GLEN ROSE 2 W TX US	200.9	32.23333	-97.8	19861020	0	0	0
GHCND:USC00413591	GLEN ROSE 2 W TX US	200.9	32.23333	-97.8	19861021	5	0	0
GHCND:USC00413591	GLEN ROSE 2 W TX US	200.9	32.23333	-97.8	19861022	69	0	0
GHCND:USC00413591	GLEN ROSE 2 W TX US	200.9	32.23333	-97.8	19861023	99	0	0
GHCND:USC00413591	GLEN ROSE 2 W TX US	200.9	32.23333	-97.8	19861024	8	0	0
GHCND:USC00413591	GLEN ROSE 2 W TX US	200.9	32.23333	-97.8	19861025	0	0	0
GHCND:USC00413591	GLEN ROSE 2 W TX US	200.9	32.23333	-97.8	19861026	0	0	0
GHCND:USC00413591	GLEN ROSE 2 W TX US	200.9	32.23333	-97.8	19861027	0	0	0
GHCND:USC00413591	GLEN ROSE 2 W TX US	200.9	32.23333	-97.8	19861028	0	0	0
GHCND:USC00413591	GLEN ROSE 2 W TX US	200.9	32.23333	-97.8	19861029	0	0	0
GHCND:USC00413591	GLEN ROSE 2 W TX US	200.9	32.23333	-97.8	19861030	0	0	0
GHCND:USC00413591	GLEN ROSE 2 W TX US	200.9	32.23333	-97.8	19861031	0	0	0
GHCND:USC00413591	GLEN ROSE 2 W TX US	200.9	32.23333	-97.8	19861101	0	0	0
GHCND:USC00413591	GLEN ROSE 2 W TX US	200.9	32.23333	-97.8	19861102	0	0	0
GHCND:USC00413591	GLEN ROSE 2 W TX US	200.9	32.23333	-97.8	19861103	0	0	0
GHCND:USC00413591	GLEN ROSE 2 W TX US	200.9	32.23333	-97.8	19861104	86	0	0
GHCND:USC00413591	GLEN ROSE 2 W TX US	200.9	32.23333	-97.8	19861105	0	0	0
GHCND:USC00413591	GLEN ROSE 2 W TX US	200.9	32.23333	-97.8	19861106	0	0	0
GHCND:USC00413591	GLEN ROSE 2 W TX US	200.9	32.23333	-97.8	19861107	0	0	0
GHCND:USC00413591	GLEN ROSE 2 W TX US	200.9	32.23333	-97.8	19861108	0	0	0
GHCND:USC00413591	GLEN ROSE 2 W TX US	200.9	32.23333	-97.8	19861109	0	0	0
GHCND:USC00413591	GLEN ROSE 2 W TX US	200.9	32.23333	-97.8	19861110	46	0	0
GHCND:USC00413591	GLEN ROSE 2 W TX US	200.9	32.23333	-97.8	19861111	23	0	0
GHCND:USC00413591	GLEN ROSE 2 W TX US	200.9	32.23333	-97.8	19861112	13	0	0
GHCND:USC00413591	GLEN ROSE 2 W TX US	200.9	32.23333	-97.8	19861113	0	0	0
GHCND:USC00413591	GLEN ROSE 2 W TX US	200.9	32.23333	-97.8	19861114	5	0	0
GHCND:USC00413591	GLEN ROSE 2 W TX US	200.9	32.23333	-97.8	19861115	0	0	0
GHCND:USC00413591	GLEN ROSE 2 W TX US	200.9	32.23333	-97.8	19861116	0	0	0
GHCND:USC00413591	GLEN ROSE 2 W TX US	200.9	32.23333	-97.8	19861117	0	0	0
GHCND:USC00413591	GLEN ROSE 2 W TX US	200.9	32.23333	-97.8	19861118	0	0	0
GHCND:USC00413591	GLEN ROSE 2 W TX US	200.9	32.23333	-97.8	19861119	0	0	0



STATION	STATION_NAME	ELEVATION	LATITUDE	LONGITUDE	DATE	PRCP	SNOW	SNWD
GHCND:USC00413591	GLEN ROSE 2 W TX US	200.9	32.23333	-97.8	19861120	0	0	0
GHCND:USC00413591	GLEN ROSE 2 W TX US	200.9	32.23333	-97.8	19861121	0	0	0
GHCND:USC00413591	GLEN ROSE 2 W TX US	200.9	32.23333	-97.8	19861122	0	0	0
GHCND:USC00413591	GLEN ROSE 2 W TX US	200.9	32.23333	-97.8	19861123	0	0	0
GHCND:USC00413591	GLEN ROSE 2 W TX US	200.9	32.23333	-97.8	19861124	0	0	0
GHCND:USC00413591	GLEN ROSE 2 W TX US	200.9	32.23333	-97.8	19861125	292	0	0
GHCND:USC00413591	GLEN ROSE 2 W TX US	200.9	32.23333	-97.8	19861126	0	0	0
GHCND:USC00413591	GLEN ROSE 2 W TX US	200.9	32.23333	-97.8	19861127	0	0	0
GHCND:USC00413591	GLEN ROSE 2 W TX US	200.9	32.23333	-97.8	19861128	0	0	0
GHCND:USC00413591	GLEN ROSE 2 W TX US	200.9	32.23333	-97.8	19861129	0	0	0
GHCND:USC00413591	GLEN ROSE 2 W TX US	200.9	32.23333	-97.8	19861130	0	0	0
GHCND:USC00413591	GLEN ROSE 2 W TX US	200.9	32.23333	-97.8	19861201	0	0	0
GHCND:USC00413591	GLEN ROSE 2 W TX US	200.9	32.23333	-97.8	19861202	0	0	0
GHCND:USC00413591	GLEN ROSE 2 W TX US	200.9	32.23333	-97.8	19861203	0	0	0
GHCND:USC00413591	GLEN ROSE 2 W TX US	200.9	32.23333	-97.8	19861204	0	0	0
GHCND:USC00413591	GLEN ROSE 2 W TX US	200.9	32.23333	-97.8	19861205	0	0	0
GHCND:USC00413591	GLEN ROSE 2 W TX US	200.9	32.23333	-97.8	19861206	18	0	0
GHCND:USC00413591	GLEN ROSE 2 W TX US	200.9	32.23333	-97.8	19861207	86	0	0
GHCND:USC00413591	GLEN ROSE 2 W TX US	200.9	32.23333	-97.8	19861208	5	0	0
GHCND:USC00413591	GLEN ROSE 2 W TX US	200.9	32.23333	-97.8	19861209	8	0	0
GHCND:USC00413591	GLEN ROSE 2 W TX US	200.9	32.23333	-97.8	19861210	3	0	0
GHCND:USC00413591	GLEN ROSE 2 W TX US	200.9	32.23333	-97.8	19861211	3	0	0
GHCND:USC00413591	GLEN ROSE 2 W TX US	200.9	32.23333	-97.8	19861212	137	89	25
GHCND:USC00413591	GLEN ROSE 2 W TX US	200.9	32.23333	-97.8	19861213	3	0	0
GHCND:USC00413591	GLEN ROSE 2 W TX US	200.9	32.23333	-97.8	19861214	99	0	0
GHCND:USC00413591	GLEN ROSE 2 W TX US	200.9	32.23333	-97.8	19861215	30	0	0
GHCND:USC00413591	GLEN ROSE 2 W TX US	200.9	32.23333	-97.8	19861216	5	0	0
GHCND:USC00413591	GLEN ROSE 2 W TX US	200.9	32.23333	-97.8	19861217	3	0	0
GHCND:USC00413591	GLEN ROSE 2 W TX US	200.9	32.23333	-97.8	19861218	178	0	0
GHCND:USC00413591	GLEN ROSE 2 W TX US	200.9	32.23333	-97.8	19861219	3	0	0
GHCND:USC00413591	GLEN ROSE 2 W TX US	200.9	32.23333	-97.8	19861220	3	0	0
GHCND:USC00413591	GLEN ROSE 2 W TX US	200.9	32.23333	-97.8	19861221	25	0	0
GHCND:USC00413591	GLEN ROSE 2 W TX US	200.9	32.23333	-97.8	19861222	89	0	0
GHCND:USC00413591	GLEN ROSE 2 W TX US	200.9	32.23333	-97.8	19861223	76	0	0
GHCND:USC00413591	GLEN ROSE 2 W TX US	200.9	32.23333	-97.8	19861224	3	0	0
GHCND:USC00413591	GLEN ROSE 2 W TX US	200.9	32.23333	-97.8	19861225	3	0	0
GHCND:USC00413591	GLEN ROSE 2 W TX US	200.9	32.23333	-97.8	19861226	0	0	0

STATION	STATION_NAME	ELEVATION	LATITUDE	LONGITUDE	DATE	PRCP	SNOW	SNWD
GHCND:USC00413591	GLEN ROSE 2 W TX US	200.9	32.23333	-97.8	19861227	0	0	0
GHCND:USC00413591	GLEN ROSE 2 W TX US	200.9	32.23333	-97.8	19861228	0	0	0
GHCND:USC00413591	GLEN ROSE 2 W TX US	200.9	32.23333	-97.8	19861229	0	0	0
GHCND:USC00413591	GLEN ROSE 2 W TX US	200.9	32.23333	-97.8	19861230	3	0	0
GHCND:USC00413591	GLEN ROSE 2 W TX US	200.9	32.23333	-97.8	19861231	0	0	0
GHCND:USC00413591	GLEN ROSE 2 W TX US	200.9	32.23333	-97.8	19870101	0	0	0
GHCND:USC00413591	GLEN ROSE 2 W TX US	200.9	32.23333	-97.8	19870102	0	0	0
GHCND:USC00413591	GLEN ROSE 2 W TX US	200.9	32.23333	-97.8	19870103	13	0	0
GHCND:USC00413591	GLEN ROSE 2 W TX US	200.9	32.23333	-97.8	19870104	0	0	0
GHCND:USC00413591	GLEN ROSE 2 W TX US	200.9	32.23333	-97.8	19870105	0	0	0
GHCND:USC00413591	GLEN ROSE 2 W TX US	200.9	32.23333	-97.8	19870106	0	0	0
GHCND:USC00413591	GLEN ROSE 2 W TX US	200.9	32.23333	-97.8	19870107	0	0	0
GHCND:USC00413591	GLEN ROSE 2 W TX US	200.9	32.23333	-97.8	19870108	28	0	0
GHCND:USC00413591	GLEN ROSE 2 W TX US	200.9	32.23333	-97.8	19870109	170	0	0
GHCND:USC00413591	GLEN ROSE 2 W TX US	200.9	32.23333	-97.8	19870110	3	0	0
GHCND:USC00413591	GLEN ROSE 2 W TX US	200.9	32.23333	-97.8	19870111	3	0	0
GHCND:USC00413591	GLEN ROSE 2 W TX US	200.9	32.23333	-97.8	19870112	0	0	0
GHCND:USC00413591	GLEN ROSE 2 W TX US	200.9	32.23333	-97.8	19870113	0	0	0
GHCND:USC00413591	GLEN ROSE 2 W TX US	200.9	32.23333	-97.8	19870114	0	0	0
GHCND:USC00413591	GLEN ROSE 2 W TX US	200.9	32.23333	-97.8	19870115	0	0	0
GHCND:USC00413591	GLEN ROSE 2 W TX US	200.9	32.23333	-97.8	19870116	0	0	0
GHCND:USC00413591	GLEN ROSE 2 W TX US	200.9	32.23333	-97.8	19870117	140	0	0
GHCND:USC00413591	GLEN ROSE 2 W TX US	200.9	32.23333	-97.8	19870118	91	0	0
GHCND:USC00413591	GLEN ROSE 2 W TX US	200.9	32.23333	-97.8	19870119	0	0	0
GHCND:USC00413591	GLEN ROSE 2 W TX US	200.9	32.23333	-97.8	19870120	0	0	0
GHCND:USC00413591	GLEN ROSE 2 W TX US	200.9	32.23333	-97.8	19870121	0	0	0
GHCND:USC00413591	GLEN ROSE 2 W TX US	200.9	32.23333	-97.8	19870122	0	0	0
GHCND:USC00413591	GLEN ROSE 2 W TX US	200.9	32.23333	-97.8	19870123	0	0	0
GHCND:USC00413591	GLEN ROSE 2 W TX US	200.9	32.23333	-97.8	19870124	0	0	0
GHCND:USC00413591	GLEN ROSE 2 W TX US	200.9	32.23333	-97.8	19870125	0	0	0
GHCND:USC00413591	GLEN ROSE 2 W TX US	200.9	32.23333	-97.8	19870126	0	0	0
GHCND:USC00413591	GLEN ROSE 2 W TX US	200.9	32.23333	-97.8	19870127	0	0	0
GHCND:USC00413591	GLEN ROSE 2 W TX US	200.9	32.23333	-97.8	19870128	0	0	0
GHCND:USC00413591	GLEN ROSE 2 W TX US	200.9	32.23333	-97.8	19870129	0	0	0
GHCND:USC00413591	GLEN ROSE 2 W TX US	200.9	32.23333	-97.8	19870130	0	0	0
GHCND:USC00413591	GLEN ROSE 2 W TX US	200.9	32.23333	-97.8	19870131	0	0	0
GHCND:USC00413591	GLEN ROSE 2 W TX US	200.9	32.23333	-97.8	19870201	94	0	0

STATION	STATION_NAME	ELEVATION	LATITUDE	LONGITUDE	DATE	PRCP	SNOW	SNWD
GHCND:USC00413591	GLEN ROSE 2 W TX US	200.9	32.23333	-97.8	19870202	0	0	0
GHCND:USC00413591	GLEN ROSE 2 W TX US	200.9	32.23333	-97.8	19870203	0	0	0
GHCND:USC00413591	GLEN ROSE 2 W TX US	200.9	32.23333	-97.8	19870204	0	0	0
GHCND:USC00413591	GLEN ROSE 2 W TX US	200.9	32.23333	-97.8	19870205	8	0	0
GHCND:USC00413591	GLEN ROSE 2 W TX US	200.9	32.23333	-97.8	19870206	112	0	0
GHCND:USC00413591	GLEN ROSE 2 W TX US	200.9	32.23333	-97.8	19870207	0	0	0
GHCND:USC00413591	GLEN ROSE 2 W TX US	200.9	32.23333	-97.8	19870208	0	0	0
GHCND:USC00413591	GLEN ROSE 2 W TX US	200.9	32.23333	-97.8	19870209	0	0	0
GHCND:USC00413591	GLEN ROSE 2 W TX US	200.9	32.23333	-97.8	19870210	0	0	0
GHCND:USC00413591	GLEN ROSE 2 W TX US	200.9	32.23333	-97.8	19870211	0	0	0
GHCND:USC00413591	GLEN ROSE 2 W TX US	200.9	32.23333	-97.8	19870212	0	0	0
GHCND:USC00413591	GLEN ROSE 2 W TX US	200.9	32.23333	-97.8	19870213	0	0	0
GHCND:USC00413591	GLEN ROSE 2 W TX US	200.9	32.23333	-97.8	19870214	0	0	0
GHCND:USC00413591	GLEN ROSE 2 W TX US	200.9	32.23333	-97.8	19870215	109	0	0
GHCND:USC00413591	GLEN ROSE 2 W TX US	200.9	32.23333	-97.8	19870216	0	0	0
GHCND:USC00413591	GLEN ROSE 2 W TX US	200.9	32.23333	-97.8	19870217	0	0	0
GHCND:USC00413591	GLEN ROSE 2 W TX US	200.9	32.23333	-97.8	19870218	0	0	0
GHCND:USC00413591	GLEN ROSE 2 W TX US	200.9	32.23333	-97.8	19870219	0	0	0
GHCND:USC00413591	GLEN ROSE 2 W TX US	200.9	32.23333	-97.8	19870220	295	0	0
GHCND:USC00413591	GLEN ROSE 2 W TX US	200.9	32.23333	-97.8	19870221	0	0	0
GHCND:USC00413591	GLEN ROSE 2 W TX US	200.9	32.23333	-97.8	19870222	5	0	0
GHCND:USC00413591	GLEN ROSE 2 W TX US	200.9	32.23333	-97.8	19870223	0	0	0
GHCND:USC00413591	GLEN ROSE 2 W TX US	200.9	32.23333	-97.8	19870224	119	0	0
GHCND:USC00413591	GLEN ROSE 2 W TX US	200.9	32.23333	-97.8	19870225	15	0	0
GHCND:USC00413591	GLEN ROSE 2 W TX US	200.9	32.23333	-97.8	19870226	185	0	0
GHCND:USC00413591	GLEN ROSE 2 W TX US	200.9	32.23333	-97.8	19870227	8	0	0
GHCND:USC00413591	GLEN ROSE 2 W TX US	200.9	32.23333	-97.8	19870228	188	0	0
GHCND:USC00413591	GLEN ROSE 2 W TX US	200.9	32.23333	-97.8	19870301	0	0	0
GHCND:USC00413591	GLEN ROSE 2 W TX US	200.9	32.23333	-97.8	19870302	0	0	0
GHCND:USC00413591	GLEN ROSE 2 W TX US	200.9	32.23333	-97.8	19870303	0	0	0
GHCND:USC00413591	GLEN ROSE 2 W TX US	200.9	32.23333	-97.8	19870304	0	0	0
GHCND:USC00413591	GLEN ROSE 2 W TX US	200.9	32.23333	-97.8	19870305	0	0	0
GHCND:USC00413591	GLEN ROSE 2 W TX US	200.9	32.23333	-97.8	19870306	0	0	0
GHCND:USC00413591	GLEN ROSE 2 W TX US	200.9	32.23333	-97.8	19870307	0	0	0
GHCND:USC00413591	GLEN ROSE 2 W TX US	200.9	32.23333	-97.8	19870308	0	0	0
GHCND:USC00413591	GLEN ROSE 2 W TX US	200.9	32.23333	-97.8	19870309	0	0	0
GHCND:USC00413591	GLEN ROSE 2 W TX US	200.9	32.23333	-97.8	19870310	0	0	0

STATION	STATION_NAME	ELEVATION	LATITUDE	LONGITUDE	DATE	PRCP	SNOW	SNWD
GHCND:USC00413591	GLEN ROSE 2 W TX US	200.9	32.23333	-97.8	19870311		18	0
GHCND:USC00413591	GLEN ROSE 2 W TX US	200.9	32.23333	-97.8	19870312		0	0
GHCND:USC00413591	GLEN ROSE 2 W TX US	200.9	32.23333	-97.8	19870313		0	0
GHCND:USC00413591	GLEN ROSE 2 W TX US	200.9	32.23333	-97.8	19870314		0	0
GHCND:USC00413591	GLEN ROSE 2 W TX US	200.9	32.23333	-97.8	19870315		0	0
GHCND:USC00413591	GLEN ROSE 2 W TX US	200.9	32.23333	-97.8	19870316		3	0
GHCND:USC00413591	GLEN ROSE 2 W TX US	200.9	32.23333	-97.8	19870317		150	0
GHCND:USC00413591	GLEN ROSE 2 W TX US	200.9	32.23333	-97.8	19870318		0	0
GHCND:USC00413591	GLEN ROSE 2 W TX US	200.9	32.23333	-97.8	19870319		0	0
GHCND:USC00413591	GLEN ROSE 2 W TX US	200.9	32.23333	-97.8	19870320		0	0
GHCND:USC00413591	GLEN ROSE 2 W TX US	200.9	32.23333	-97.8	19870321		0	0
GHCND:USC00413591	GLEN ROSE 2 W TX US	200.9	32.23333	-97.8	19870322		15	0
GHCND:USC00413591	GLEN ROSE 2 W TX US	200.9	32.23333	-97.8	19870323		30	0
GHCND:USC00413591	GLEN ROSE 2 W TX US	200.9	32.23333	-97.8	19870324		3	0
GHCND:USC00413591	GLEN ROSE 2 W TX US	200.9	32.23333	-97.8	19870325		0	0
GHCND:USC00413591	GLEN ROSE 2 W TX US	200.9	32.23333	-97.8	19870326		5	0
GHCND:USC00413591	GLEN ROSE 2 W TX US	200.9	32.23333	-97.8	19870327		0	0
GHCND:USC00413591	GLEN ROSE 2 W TX US	200.9	32.23333	-97.8	19870328		5	0
GHCND:USC00413591	GLEN ROSE 2 W TX US	200.9	32.23333	-97.8	19870329		30	8
GHCND:USC00413591	GLEN ROSE 2 W TX US	200.9	32.23333	-97.8	19870330		3	0
GHCND:USC00413591	GLEN ROSE 2 W TX US	200.9	32.23333	-97.8	19870331		3	0
GHCND:USC00413591	GLEN ROSE 2 W TX US	200.9	32.23333	-97.8	19870401		0	0
GHCND:USC00413591	GLEN ROSE 2 W TX US	200.9	32.23333	-97.8	19870402		0	0
GHCND:USC00413591	GLEN ROSE 2 W TX US	200.9	32.23333	-97.8	19870403		0	0
GHCND:USC00413591	GLEN ROSE 2 W TX US	200.9	32.23333	-97.8	19870404		0	0
GHCND:USC00413591	GLEN ROSE 2 W TX US	200.9	32.23333	-97.8	19870405		33	0
GHCND:USC00413591	GLEN ROSE 2 W TX US	200.9	32.23333	-97.8	19870406		15	0
GHCND:USC00413591	GLEN ROSE 2 W TX US	200.9	32.23333	-97.8	19870407		0	0
GHCND:USC00413591	GLEN ROSE 2 W TX US	200.9	32.23333	-97.8	19870408		0	0
GHCND:USC00413591	GLEN ROSE 2 W TX US	200.9	32.23333	-97.8	19870409		0	0
GHCND:USC00413591	GLEN ROSE 2 W TX US	200.9	32.23333	-97.8	19870410		0	0
GHCND:USC00413591	GLEN ROSE 2 W TX US	200.9	32.23333	-97.8	19870411		0	0
GHCND:USC00413591	GLEN ROSE 2 W TX US	200.9	32.23333	-97.8	19870412		0	0
GHCND:USC00413591	GLEN ROSE 2 W TX US	200.9	32.23333	-97.8	19870413		5	0
GHCND:USC00413591	GLEN ROSE 2 W TX US	200.9	32.23333	-97.8	19870414		0	0
GHCND:USC00413591	GLEN ROSE 2 W TX US	200.9	32.23333	-97.8	19870415		0	0
GHCND:USC00413591	GLEN ROSE 2 W TX US	200.9	32.23333	-97.8	19870416		0	0

STATION	STATION_NAME	ELEVATION	LATITUDE	LONGITUDE	DATE	PRCP	SNOW	SNWD
GHCND:USC00413591	GLEN ROSE 2 W TX US	200.9	32.23333	-97.8	19870417	0	0	0
GHCND:USC00413591	GLEN ROSE 2 W TX US	200.9	32.23333	-97.8	19870418	0	0	0
GHCND:USC00413591	GLEN ROSE 2 W TX US	200.9	32.23333	-97.8	19870419	0	0	0
GHCND:USC00413591	GLEN ROSE 2 W TX US	200.9	32.23333	-97.8	19870420	0	0	0
GHCND:USC00413591	GLEN ROSE 2 W TX US	200.9	32.23333	-97.8	19870421	30	0	0
GHCND:USC00413591	GLEN ROSE 2 W TX US	200.9	32.23333	-97.8	19870422	0	0	0
GHCND:USC00413591	GLEN ROSE 2 W TX US	200.9	32.23333	-97.8	19870423	0	0	0
GHCND:USC00413591	GLEN ROSE 2 W TX US	200.9	32.23333	-97.8	19870424	0	0	0
GHCND:USC00413591	GLEN ROSE 2 W TX US	200.9	32.23333	-97.8	19870425	0	0	0
GHCND:USC00413591	GLEN ROSE 2 W TX US	200.9	32.23333	-97.8	19870426	0	0	0
GHCND:USC00413591	GLEN ROSE 2 W TX US	200.9	32.23333	-97.8	19870427	0	0	0
GHCND:USC00413591	GLEN ROSE 2 W TX US	200.9	32.23333	-97.8	19870428	0	0	0
GHCND:USC00413591	GLEN ROSE 2 W TX US	200.9	32.23333	-97.8	19870429	0	0	0
GHCND:USC00413591	GLEN ROSE 2 W TX US	200.9	32.23333	-97.8	19870430	0	0	0
GHCND:USC00413591	GLEN ROSE 2 W TX US	200.9	32.23333	-97.8	19870501	71	0	0
GHCND:USC00413591	GLEN ROSE 2 W TX US	200.9	32.23333	-97.8	19870502	0	0	0
GHCND:USC00413591	GLEN ROSE 2 W TX US	200.9	32.23333	-97.8	19870503	20	0	0
GHCND:USC00413591	GLEN ROSE 2 W TX US	200.9	32.23333	-97.8	19870504	411	0	0
GHCND:USC00413591	GLEN ROSE 2 W TX US	200.9	32.23333	-97.8	19870505	0	0	0
GHCND:USC00413591	GLEN ROSE 2 W TX US	200.9	32.23333	-97.8	19870506	0	0	0
GHCND:USC00413591	GLEN ROSE 2 W TX US	200.9	32.23333	-97.8	19870507	25	0	0
GHCND:USC00413591	GLEN ROSE 2 W TX US	200.9	32.23333	-97.8	19870508	145	0	0
GHCND:USC00413591	GLEN ROSE 2 W TX US	200.9	32.23333	-97.8	19870509	3	0	0
GHCND:USC00413591	GLEN ROSE 2 W TX US	200.9	32.23333	-97.8	19870510	0	0	0
GHCND:USC00413591	GLEN ROSE 2 W TX US	200.9	32.23333	-97.8	19870511	0	0	0
GHCND:USC00413591	GLEN ROSE 2 W TX US	200.9	32.23333	-97.8	19870512	0	0	0
GHCND:USC00413591	GLEN ROSE 2 W TX US	200.9	32.23333	-97.8	19870513	0	0	0
GHCND:USC00413591	GLEN ROSE 2 W TX US	200.9	32.23333	-97.8	19870514	0	0	0
GHCND:USC00413591	GLEN ROSE 2 W TX US	200.9	32.23333	-97.8	19870515	566	0	0
GHCND:USC00413591	GLEN ROSE 2 W TX US	200.9	32.23333	-97.8	19870516	0	0	0
GHCND:USC00413591	GLEN ROSE 2 W TX US	200.9	32.23333	-97.8	19870517	0	0	0
GHCND:USC00413591	GLEN ROSE 2 W TX US	200.9	32.23333	-97.8	19870518	0	0	0
GHCND:USC00413591	GLEN ROSE 2 W TX US	200.9	32.23333	-97.8	19870519	191	0	0
GHCND:USC00413591	GLEN ROSE 2 W TX US	200.9	32.23333	-97.8	19870520	5	0	0
GHCND:USC00413591	GLEN ROSE 2 W TX US	200.9	32.23333	-97.8	19870521	0	0	0
GHCND:USC00413591	GLEN ROSE 2 W TX US	200.9	32.23333	-97.8	19870522	0	0	0
GHCND:USC00413591	GLEN ROSE 2 W TX US	200.9	32.23333	-97.8	19870523	0	0	0

STATION	STATION_NAME	ELEVATION	LATITUDE	LONGITUDE	DATE	PRCP	SNOW	SNWD	
GHCND:USC00413591	GLEN ROSE 2 W TX US	200.9	32.23333	-97.8	19870524		445	0	0
GHCND:USC00413591	GLEN ROSE 2 W TX US	200.9	32.23333	-97.8	19870525		3	0	0
GHCND:USC00413591	GLEN ROSE 2 W TX US	200.9	32.23333	-97.8	19870526		0	0	0
GHCND:USC00413591	GLEN ROSE 2 W TX US	200.9	32.23333	-97.8	19870527		0	0	0
GHCND:USC00413591	GLEN ROSE 2 W TX US	200.9	32.23333	-97.8	19870528		41	0	0
GHCND:USC00413591	GLEN ROSE 2 W TX US	200.9	32.23333	-97.8	19870529		638	0	0
GHCND:USC00413591	GLEN ROSE 2 W TX US	200.9	32.23333	-97.8	19870530		0	0	0
GHCND:USC00413591	GLEN ROSE 2 W TX US	200.9	32.23333	-97.8	19870531		5	0	0
GHCND:USC00413591	GLEN ROSE 2 W TX US	200.9	32.23333	-97.8	19870601		0	0	0
GHCND:USC00413591	GLEN ROSE 2 W TX US	200.9	32.23333	-97.8	19870602		23	0	0
GHCND:USC00413591	GLEN ROSE 2 W TX US	200.9	32.23333	-97.8	19870603		74	0	0
GHCND:USC00413591	GLEN ROSE 2 W TX US	200.9	32.23333	-97.8	19870604		28	0	0
GHCND:USC00413591	GLEN ROSE 2 W TX US	200.9	32.23333	-97.8	19870605		0	0	0
GHCND:USC00413591	GLEN ROSE 2 W TX US	200.9	32.23333	-97.8	19870606		0	0	0
GHCND:USC00413591	GLEN ROSE 2 W TX US	200.9	32.23333	-97.8	19870607		0	0	0
GHCND:USC00413591	GLEN ROSE 2 W TX US	200.9	32.23333	-97.8	19870608		20	0	0
GHCND:USC00413591	GLEN ROSE 2 W TX US	200.9	32.23333	-97.8	19870609		140	0	0
GHCND:USC00413591	GLEN ROSE 2 W TX US	200.9	32.23333	-97.8	19870610		71	0	0
GHCND:USC00413591	GLEN ROSE 2 W TX US	200.9	32.23333	-97.8	19870611		221	0	0
GHCND:USC00413591	GLEN ROSE 2 W TX US	200.9	32.23333	-97.8	19870612		508	0	0
GHCND:USC00413591	GLEN ROSE 2 W TX US	200.9	32.23333	-97.8	19870613		5	0	0
GHCND:USC00413591	GLEN ROSE 2 W TX US	200.9	32.23333	-97.8	19870614		0	0	0
GHCND:USC00413591	GLEN ROSE 2 W TX US	200.9	32.23333	-97.8	19870615		0	0	0
GHCND:USC00413591	GLEN ROSE 2 W TX US	200.9	32.23333	-97.8	19870616		0	0	0
GHCND:USC00413591	GLEN ROSE 2 W TX US	200.9	32.23333	-97.8	19870617		0	0	0
GHCND:USC00413591	GLEN ROSE 2 W TX US	200.9	32.23333	-97.8	19870618		84	0	0
GHCND:USC00413591	GLEN ROSE 2 W TX US	200.9	32.23333	-97.8	19870619		0	0	0
GHCND:USC00413591	GLEN ROSE 2 W TX US	200.9	32.23333	-97.8	19870620		38	0	0
GHCND:USC00413591	GLEN ROSE 2 W TX US	200.9	32.23333	-97.8	19870621		0	0	0
GHCND:USC00413591	GLEN ROSE 2 W TX US	200.9	32.23333	-97.8	19870622		0	0	0
GHCND:USC00413591	GLEN ROSE 2 W TX US	200.9	32.23333	-97.8	19870623		0	0	0
GHCND:USC00413591	GLEN ROSE 2 W TX US	200.9	32.23333	-97.8	19870624		0	0	0
GHCND:USC00413591	GLEN ROSE 2 W TX US	200.9	32.23333	-97.8	19870625		0	0	0
GHCND:USC00413591	GLEN ROSE 2 W TX US	200.9	32.23333	-97.8	19870626		0	0	0
GHCND:USC00413591	GLEN ROSE 2 W TX US	200.9	32.23333	-97.8	19870627		0	0	0
GHCND:USC00413591	GLEN ROSE 2 W TX US	200.9	32.23333	-97.8	19870628		0	0	0
GHCND:USC00413591	GLEN ROSE 2 W TX US	200.9	32.23333	-97.8	19870629		86	0	0

STATION	STATION_NAME	ELEVATION	LATITUDE	LONGITUDE	DATE	PRCP	SNOW	SNWD
GHCND:USC00413591	GLEN ROSE 2 W TX US	200.9	32.23333	-97.8	19870630		109	0
GHCND:USC00413591	GLEN ROSE 2 W TX US	200.9	32.23333	-97.8	19870701		0	0
GHCND:USC00413591	GLEN ROSE 2 W TX US	200.9	32.23333	-97.8	19870702		13	0
GHCND:USC00413591	GLEN ROSE 2 W TX US	200.9	32.23333	-97.8	19870703		0	0
GHCND:USC00413591	GLEN ROSE 2 W TX US	200.9	32.23333	-97.8	19870704		0	0
GHCND:USC00413591	GLEN ROSE 2 W TX US	200.9	32.23333	-97.8	19870705		0	0
GHCND:USC00413591	GLEN ROSE 2 W TX US	200.9	32.23333	-97.8	19870706		0	0
GHCND:USC00413591	GLEN ROSE 2 W TX US	200.9	32.23333	-97.8	19870707		0	0
GHCND:USC00413591	GLEN ROSE 2 W TX US	200.9	32.23333	-97.8	19870708		0	0
GHCND:USC00413591	GLEN ROSE 2 W TX US	200.9	32.23333	-97.8	19870709		46	0
GHCND:USC00413591	GLEN ROSE 2 W TX US	200.9	32.23333	-97.8	19870710		0	0
GHCND:USC00413591	GLEN ROSE 2 W TX US	200.9	32.23333	-97.8	19870711		0	0
GHCND:USC00413591	GLEN ROSE 2 W TX US	200.9	32.23333	-97.8	19870712		0	0
GHCND:USC00413591	GLEN ROSE 2 W TX US	200.9	32.23333	-97.8	19870713		3	0
GHCND:USC00413591	GLEN ROSE 2 W TX US	200.9	32.23333	-97.8	19870714		0	0
GHCND:USC00413591	GLEN ROSE 2 W TX US	200.9	32.23333	-97.8	19870715		0	0
GHCND:USC00413591	GLEN ROSE 2 W TX US	200.9	32.23333	-97.8	19870716		5	0
GHCND:USC00413591	GLEN ROSE 2 W TX US	200.9	32.23333	-97.8	19870717		79	0
GHCND:USC00413591	GLEN ROSE 2 W TX US	200.9	32.23333	-97.8	19870718		0	0
GHCND:USC00413591	GLEN ROSE 2 W TX US	200.9	32.23333	-97.8	19870719		0	0
GHCND:USC00413591	GLEN ROSE 2 W TX US	200.9	32.23333	-97.8	19870720		0	0
GHCND:USC00413591	GLEN ROSE 2 W TX US	200.9	32.23333	-97.8	19870721		0	0
GHCND:USC00413591	GLEN ROSE 2 W TX US	200.9	32.23333	-97.8	19870722		0	0
GHCND:USC00413591	GLEN ROSE 2 W TX US	200.9	32.23333	-97.8	19870723		0	0
GHCND:USC00413591	GLEN ROSE 2 W TX US	200.9	32.23333	-97.8	19870724		0	0
GHCND:USC00413591	GLEN ROSE 2 W TX US	200.9	32.23333	-97.8	19870725		0	0
GHCND:USC00413591	GLEN ROSE 2 W TX US	200.9	32.23333	-97.8	19870726		0	0
GHCND:USC00413591	GLEN ROSE 2 W TX US	200.9	32.23333	-97.8	19870727		0	0
GHCND:USC00413591	GLEN ROSE 2 W TX US	200.9	32.23333	-97.8	19870728		0	0
GHCND:USC00413591	GLEN ROSE 2 W TX US	200.9	32.23333	-97.8	19870729		0	0
GHCND:USC00413591	GLEN ROSE 2 W TX US	200.9	32.23333	-97.8	19870730		0	0
GHCND:USC00413591	GLEN ROSE 2 W TX US	200.9	32.23333	-97.8	19870731		0	9999
GHCND:USC00413591	GLEN ROSE 2 W TX US	200.9	32.23333	-97.8	19870801		0	0
GHCND:USC00413591	GLEN ROSE 2 W TX US	200.9	32.23333	-97.8	19870802		0	0
GHCND:USC00413591	GLEN ROSE 2 W TX US	200.9	32.23333	-97.8	19870803		0	0
GHCND:USC00413591	GLEN ROSE 2 W TX US	200.9	32.23333	-97.8	19870804		0	0
GHCND:USC00413591	GLEN ROSE 2 W TX US	200.9	32.23333	-97.8	19870805		0	0

STATION	STATION_NAME	ELEVATION	LATITUDE	LONGITUDE	DATE	PRCP	SNOW	SNWD
GHCND:USC00413591	GLEN ROSE 2 W TX US	200.9	32.23333	-97.8	19870806	0	0	0
GHCND:USC00413591	GLEN ROSE 2 W TX US	200.9	32.23333	-97.8	19870807	0	0	0
GHCND:USC00413591	GLEN ROSE 2 W TX US	200.9	32.23333	-97.8	19870808	0	0	0
GHCND:USC00413591	GLEN ROSE 2 W TX US	200.9	32.23333	-97.8	19870809	0	0	0
GHCND:USC00413591	GLEN ROSE 2 W TX US	200.9	32.23333	-97.8	19870810	147	0	0
GHCND:USC00413591	GLEN ROSE 2 W TX US	200.9	32.23333	-97.8	19870811	0	0	0
GHCND:USC00413591	GLEN ROSE 2 W TX US	200.9	32.23333	-97.8	19870812	0	0	0
GHCND:USC00413591	GLEN ROSE 2 W TX US	200.9	32.23333	-97.8	19870813	0	0	0
GHCND:USC00413591	GLEN ROSE 2 W TX US	200.9	32.23333	-97.8	19870814	0	0	0
GHCND:USC00413591	GLEN ROSE 2 W TX US	200.9	32.23333	-97.8	19870815	0	0	0
GHCND:USC00413591	GLEN ROSE 2 W TX US	200.9	32.23333	-97.8	19870816	0	0	0
GHCND:USC00413591	GLEN ROSE 2 W TX US	200.9	32.23333	-97.8	19870817	0	0	0
GHCND:USC00413591	GLEN ROSE 2 W TX US	200.9	32.23333	-97.8	19870818	0	0	0
GHCND:USC00413591	GLEN ROSE 2 W TX US	200.9	32.23333	-97.8	19870819	0	0	0
GHCND:USC00413591	GLEN ROSE 2 W TX US	200.9	32.23333	-97.8	19870820	0	0	0
GHCND:USC00413591	GLEN ROSE 2 W TX US	200.9	32.23333	-97.8	19870821	0	0	0
GHCND:USC00413591	GLEN ROSE 2 W TX US	200.9	32.23333	-97.8	19870822	0	0	0
GHCND:USC00413591	GLEN ROSE 2 W TX US	200.9	32.23333	-97.8	19870823	0	0	0
GHCND:USC00413591	GLEN ROSE 2 W TX US	200.9	32.23333	-97.8	19870824	0	0	0
GHCND:USC00413591	GLEN ROSE 2 W TX US	200.9	32.23333	-97.8	19870825	0	0	0
GHCND:USC00413591	GLEN ROSE 2 W TX US	200.9	32.23333	-97.8	19870826	0	0	0
GHCND:USC00413591	GLEN ROSE 2 W TX US	200.9	32.23333	-97.8	19870827	196	0	0
GHCND:USC00413591	GLEN ROSE 2 W TX US	200.9	32.23333	-97.8	19870828	0	0	0
GHCND:USC00413591	GLEN ROSE 2 W TX US	200.9	32.23333	-97.8	19870829	0	0	0
GHCND:USC00413591	GLEN ROSE 2 W TX US	200.9	32.23333	-97.8	19870830	0	0	0
GHCND:USC00413591	GLEN ROSE 2 W TX US	200.9	32.23333	-97.8	19870831	0	0	0
GHCND:USC00413591	GLEN ROSE 2 W TX US	200.9	32.23333	-97.8	19870901	0	0	0
GHCND:USC00413591	GLEN ROSE 2 W TX US	200.9	32.23333	-97.8	19870902	0	0	0
GHCND:USC00413591	GLEN ROSE 2 W TX US	200.9	32.23333	-97.8	19870903	0	0	0
GHCND:USC00413591	GLEN ROSE 2 W TX US	200.9	32.23333	-97.8	19870904	0	0	0
GHCND:USC00413591	GLEN ROSE 2 W TX US	200.9	32.23333	-97.8	19870905	0	0	0
GHCND:USC00413591	GLEN ROSE 2 W TX US	200.9	32.23333	-97.8	19870906	0	0	0
GHCND:USC00413591	GLEN ROSE 2 W TX US	200.9	32.23333	-97.8	19870907	127	0	0
GHCND:USC00413591	GLEN ROSE 2 W TX US	200.9	32.23333	-97.8	19870908	0	0	0
GHCND:USC00413591	GLEN ROSE 2 W TX US	200.9	32.23333	-97.8	19870909	0	0	0
GHCND:USC00413591	GLEN ROSE 2 W TX US	200.9	32.23333	-97.8	19870910	8	0	0
GHCND:USC00413591	GLEN ROSE 2 W TX US	200.9	32.23333	-97.8	19870911	0	0	0



STATION	STATION_NAME	ELEVATION	LATITUDE	LONGITUDE	DATE	PRCP	SNOW	SNWD
GHCND:USC00413591	GLEN ROSE 2 W TX US	200.9	32.23333	-97.8	19870912		104	0
GHCND:USC00413591	GLEN ROSE 2 W TX US	200.9	32.23333	-97.8	19870913		56	0
GHCND:USC00413591	GLEN ROSE 2 W TX US	200.9	32.23333	-97.8	19870914		0	0
GHCND:USC00413591	GLEN ROSE 2 W TX US	200.9	32.23333	-97.8	19870915		51	0
GHCND:USC00413591	GLEN ROSE 2 W TX US	200.9	32.23333	-97.8	19870916		0	0
GHCND:USC00413591	GLEN ROSE 2 W TX US	200.9	32.23333	-97.8	19870917		0	0
GHCND:USC00413591	GLEN ROSE 2 W TX US	200.9	32.23333	-97.8	19870918		234	0
GHCND:USC00413591	GLEN ROSE 2 W TX US	200.9	32.23333	-97.8	19870919		0	0
GHCND:USC00413591	GLEN ROSE 2 W TX US	200.9	32.23333	-97.8	19870920		0	0
GHCND:USC00413591	GLEN ROSE 2 W TX US	200.9	32.23333	-97.8	19870921		0	0
GHCND:USC00413591	GLEN ROSE 2 W TX US	200.9	32.23333	-97.8	19870922		0	0
GHCND:USC00413591	GLEN ROSE 2 W TX US	200.9	32.23333	-97.8	19870923		0	0
GHCND:USC00413591	GLEN ROSE 2 W TX US	200.9	32.23333	-97.8	19870924		0	0
GHCND:USC00413591	GLEN ROSE 2 W TX US	200.9	32.23333	-97.8	19870925		0	0
GHCND:USC00413591	GLEN ROSE 2 W TX US	200.9	32.23333	-97.8	19870926		0	0
GHCND:USC00413591	GLEN ROSE 2 W TX US	200.9	32.23333	-97.8	19870927		0	0
GHCND:USC00413591	GLEN ROSE 2 W TX US	200.9	32.23333	-97.8	19870928		0	0
GHCND:USC00413591	GLEN ROSE 2 W TX US	200.9	32.23333	-97.8	19870929		0	0
GHCND:USC00413591	GLEN ROSE 2 W TX US	200.9	32.23333	-97.8	19870930		0	0
GHCND:USC00413591	GLEN ROSE 2 W TX US	200.9	32.23333	-97.8	19871001		0	0
GHCND:USC00413591	GLEN ROSE 2 W TX US	200.9	32.23333	-97.8	19871002		0	0
GHCND:USC00413591	GLEN ROSE 2 W TX US	200.9	32.23333	-97.8	19871003		0	0
GHCND:USC00413591	GLEN ROSE 2 W TX US	200.9	32.23333	-97.8	19871004		0	0
GHCND:USC00413591	GLEN ROSE 2 W TX US	200.9	32.23333	-97.8	19871005		0	0
GHCND:USC00413591	GLEN ROSE 2 W TX US	200.9	32.23333	-97.8	19871006		0	0
GHCND:USC00413591	GLEN ROSE 2 W TX US	200.9	32.23333	-97.8	19871007		0	0
GHCND:USC00413591	GLEN ROSE 2 W TX US	200.9	32.23333	-97.8	19871008		0	0
GHCND:USC00413591	GLEN ROSE 2 W TX US	200.9	32.23333	-97.8	19871009		0	0
GHCND:USC00413591	GLEN ROSE 2 W TX US	200.9	32.23333	-97.8	19871010		0	0
GHCND:USC00413591	GLEN ROSE 2 W TX US	200.9	32.23333	-97.8	19871011		0	0
GHCND:USC00413591	GLEN ROSE 2 W TX US	200.9	32.23333	-97.8	19871012		0	0
GHCND:USC00413591	GLEN ROSE 2 W TX US	200.9	32.23333	-97.8	19871013		0	0
GHCND:USC00413591	GLEN ROSE 2 W TX US	200.9	32.23333	-97.8	19871014		0	0
GHCND:USC00413591	GLEN ROSE 2 W TX US	200.9	32.23333	-97.8	19871015		0	0
GHCND:USC00413591	GLEN ROSE 2 W TX US	200.9	32.23333	-97.8	19871016		0	0
GHCND:USC00413591	GLEN ROSE 2 W TX US	200.9	32.23333	-97.8	19871017		0	0
GHCND:USC00413591	GLEN ROSE 2 W TX US	200.9	32.23333	-97.8	19871018		127	0

STATION	STATION_NAME	ELEVATION	LATITUDE	LONGITUDE	DATE	PRCP	SNOW	SNWD	
GHCND:USC00413591	GLEN ROSE 2 W TX US	200.9	32.23333	-97.8	19871019		5	0	0
GHCND:USC00413591	GLEN ROSE 2 W TX US	200.9	32.23333	-97.8	19871020		0	0	0
GHCND:USC00413591	GLEN ROSE 2 W TX US	200.9	32.23333	-97.8	19871021		0	0	0
GHCND:USC00413591	GLEN ROSE 2 W TX US	200.9	32.23333	-97.8	19871022		0	0	0
GHCND:USC00413591	GLEN ROSE 2 W TX US	200.9	32.23333	-97.8	19871023		0	0	0
GHCND:USC00413591	GLEN ROSE 2 W TX US	200.9	32.23333	-97.8	19871024		3	0	0
GHCND:USC00413591	GLEN ROSE 2 W TX US	200.9	32.23333	-97.8	19871025		0	0	0
GHCND:USC00413591	GLEN ROSE 2 W TX US	200.9	32.23333	-97.8	19871026		0	0	0
GHCND:USC00413591	GLEN ROSE 2 W TX US	200.9	32.23333	-97.8	19871027		0	0	0
GHCND:USC00413591	GLEN ROSE 2 W TX US	200.9	32.23333	-97.8	19871028		0	0	0
GHCND:USC00413591	GLEN ROSE 2 W TX US	200.9	32.23333	-97.8	19871029		0	0	0
GHCND:USC00413591	GLEN ROSE 2 W TX US	200.9	32.23333	-97.8	19871030		0	0	0
GHCND:USC00413591	GLEN ROSE 2 W TX US	200.9	32.23333	-97.8	19871031		0	0	0
GHCND:USC00413591	GLEN ROSE 2 W TX US	200.9	32.23333	-97.8	19871101		0	0	0
GHCND:USC00413591	GLEN ROSE 2 W TX US	200.9	32.23333	-97.8	19871102		0	0	0
GHCND:USC00413591	GLEN ROSE 2 W TX US	200.9	32.23333	-97.8	19871103		0	0	0
GHCND:USC00413591	GLEN ROSE 2 W TX US	200.9	32.23333	-97.8	19871104		0	0	0
GHCND:USC00413591	GLEN ROSE 2 W TX US	200.9	32.23333	-97.8	19871105		0	0	0
GHCND:USC00413591	GLEN ROSE 2 W TX US	200.9	32.23333	-97.8	19871106		0	0	0
GHCND:USC00413591	GLEN ROSE 2 W TX US	200.9	32.23333	-97.8	19871107		10	0	0
GHCND:USC00413591	GLEN ROSE 2 W TX US	200.9	32.23333	-97.8	19871108		51	0	0
GHCND:USC00413591	GLEN ROSE 2 W TX US	200.9	32.23333	-97.8	19871109		23	0	0
GHCND:USC00413591	GLEN ROSE 2 W TX US	200.9	32.23333	-97.8	19871110		13	0	0
GHCND:USC00413591	GLEN ROSE 2 W TX US	200.9	32.23333	-97.8	19871111		3	0	0
GHCND:USC00413591	GLEN ROSE 2 W TX US	200.9	32.23333	-97.8	19871112		0	0	0
GHCND:USC00413591	GLEN ROSE 2 W TX US	200.9	32.23333	-97.8	19871113		0	0	0
GHCND:USC00413591	GLEN ROSE 2 W TX US	200.9	32.23333	-97.8	19871114		0	0	0
GHCND:USC00413591	GLEN ROSE 2 W TX US	200.9	32.23333	-97.8	19871115		224	0	0
GHCND:USC00413591	GLEN ROSE 2 W TX US	200.9	32.23333	-97.8	19871116		140	0	0
GHCND:USC00413591	GLEN ROSE 2 W TX US	200.9	32.23333	-97.8	19871117		3	0	0
GHCND:USC00413591	GLEN ROSE 2 W TX US	200.9	32.23333	-97.8	19871118		15	0	0
GHCND:USC00413591	GLEN ROSE 2 W TX US	200.9	32.23333	-97.8	19871119		3	0	0
GHCND:USC00413591	GLEN ROSE 2 W TX US	200.9	32.23333	-97.8	19871120		0	0	0
GHCND:USC00413591	GLEN ROSE 2 W TX US	200.9	32.23333	-97.8	19871121		0	0	0
GHCND:USC00413591	GLEN ROSE 2 W TX US	200.9	32.23333	-97.8	19871122		0	0	0
GHCND:USC00413591	GLEN ROSE 2 W TX US	200.9	32.23333	-97.8	19871123		0	0	0
GHCND:USC00413591	GLEN ROSE 2 W TX US	200.9	32.23333	-97.8	19871124		0	0	0

STATION	STATION_NAME	ELEVATION	LATITUDE	LONGITUDE	DATE	PRCP	SNOW	SNWD
GHCND:USC00413591	GLEN ROSE 2 W TX US	200.9	32.23333	-97.8	19871125		140	0
GHCND:USC00413591	GLEN ROSE 2 W TX US	200.9	32.23333	-97.8	19871126		3	0
GHCND:USC00413591	GLEN ROSE 2 W TX US	200.9	32.23333	-97.8	19871127		64	0
GHCND:USC00413591	GLEN ROSE 2 W TX US	200.9	32.23333	-97.8	19871128		5	0
GHCND:USC00413591	GLEN ROSE 2 W TX US	200.9	32.23333	-97.8	19871129		0	0
GHCND:USC00413591	GLEN ROSE 2 W TX US	200.9	32.23333	-97.8	19871130		0	0
GHCND:USC00413591	GLEN ROSE 2 W TX US	200.9	32.23333	-97.8	19871201		0	0
GHCND:USC00413591	GLEN ROSE 2 W TX US	200.9	32.23333	-97.8	19871202		0	0
GHCND:USC00413591	GLEN ROSE 2 W TX US	200.9	32.23333	-97.8	19871203		0	0
GHCND:USC00413591	GLEN ROSE 2 W TX US	200.9	32.23333	-97.8	19871204		0	0
GHCND:USC00413591	GLEN ROSE 2 W TX US	200.9	32.23333	-97.8	19871205		0	0
GHCND:USC00413591	GLEN ROSE 2 W TX US	200.9	32.23333	-97.8	19871206		25	0
GHCND:USC00413591	GLEN ROSE 2 W TX US	200.9	32.23333	-97.8	19871207		3	0
GHCND:USC00413591	GLEN ROSE 2 W TX US	200.9	32.23333	-97.8	19871208		0	0
GHCND:USC00413591	GLEN ROSE 2 W TX US	200.9	32.23333	-97.8	19871209		0	0
GHCND:USC00413591	GLEN ROSE 2 W TX US	200.9	32.23333	-97.8	19871210		0	0
GHCND:USC00413591	GLEN ROSE 2 W TX US	200.9	32.23333	-97.8	19871211		0	0
GHCND:USC00413591	GLEN ROSE 2 W TX US	200.9	32.23333	-97.8	19871212		0	0
GHCND:USC00413591	GLEN ROSE 2 W TX US	200.9	32.23333	-97.8	19871213		15	0
GHCND:USC00413591	GLEN ROSE 2 W TX US	200.9	32.23333	-97.8	19871214		28	0
GHCND:USC00413591	GLEN ROSE 2 W TX US	200.9	32.23333	-97.8	19871215		0	0
GHCND:USC00413591	GLEN ROSE 2 W TX US	200.9	32.23333	-97.8	19871216		0	0
GHCND:USC00413591	GLEN ROSE 2 W TX US	200.9	32.23333	-97.8	19871217		0	0
GHCND:USC00413591	GLEN ROSE 2 W TX US	200.9	32.23333	-97.8	19871218		10	0
GHCND:USC00413591	GLEN ROSE 2 W TX US	200.9	32.23333	-97.8	19871219		241	0
GHCND:USC00413591	GLEN ROSE 2 W TX US	200.9	32.23333	-97.8	19871220		3	0
GHCND:USC00413591	GLEN ROSE 2 W TX US	200.9	32.23333	-97.8	19871221		0	0
GHCND:USC00413591	GLEN ROSE 2 W TX US	200.9	32.23333	-97.8	19871222		0	0
GHCND:USC00413591	GLEN ROSE 2 W TX US	200.9	32.23333	-97.8	19871223		0	0
GHCND:USC00413591	GLEN ROSE 2 W TX US	200.9	32.23333	-97.8	19871224		30	0
GHCND:USC00413591	GLEN ROSE 2 W TX US	200.9	32.23333	-97.8	19871225		66	0
GHCND:USC00413591	GLEN ROSE 2 W TX US	200.9	32.23333	-97.8	19871226		145	0
GHCND:USC00413591	GLEN ROSE 2 W TX US	200.9	32.23333	-97.8	19871227		0	0
GHCND:USC00413591	GLEN ROSE 2 W TX US	200.9	32.23333	-97.8	19871228		0	0
GHCND:USC00413591	GLEN ROSE 2 W TX US	200.9	32.23333	-97.8	19871229		0	0
GHCND:USC00413591	GLEN ROSE 2 W TX US	200.9	32.23333	-97.8	19871230		0	0
GHCND:USC00413591	GLEN ROSE 2 W TX US	200.9	32.23333	-97.8	19871231		0	0

STATION	STATION_NAME	ELEVATION	LATITUDE	LONGITUDE	DATE	PRCP	SNOW	SNWD
GHCND:USC00413591	GLEN ROSE 2 W TX US	200.9	32.23333	-97.8	19880101	0	0	0
GHCND:USC00413591	GLEN ROSE 2 W TX US	200.9	32.23333	-97.8	19880102	0	0	0
GHCND:USC00413591	GLEN ROSE 2 W TX US	200.9	32.23333	-97.8	19880103	5	0	0
GHCND:USC00413591	GLEN ROSE 2 W TX US	200.9	32.23333	-97.8	19880104	0	0	0
GHCND:USC00413591	GLEN ROSE 2 W TX US	200.9	32.23333	-97.8	19880105	0	0	0
GHCND:USC00413591	GLEN ROSE 2 W TX US	200.9	32.23333	-97.8	19880106	41	3	0
GHCND:USC00413591	GLEN ROSE 2 W TX US	200.9	32.23333	-97.8	19880107	0	0	0
GHCND:USC00413591	GLEN ROSE 2 W TX US	200.9	32.23333	-97.8	19880108	0	0	0
GHCND:USC00413591	GLEN ROSE 2 W TX US	200.9	32.23333	-97.8	19880109	0	0	0
GHCND:USC00413591	GLEN ROSE 2 W TX US	200.9	32.23333	-97.8	19880110	0	0	0
GHCND:USC00413591	GLEN ROSE 2 W TX US	200.9	32.23333	-97.8	19880111	0	0	0
GHCND:USC00413591	GLEN ROSE 2 W TX US	200.9	32.23333	-97.8	19880112	0	0	0
GHCND:USC00413591	GLEN ROSE 2 W TX US	200.9	32.23333	-97.8	19880113	0	0	0
GHCND:USC00413591	GLEN ROSE 2 W TX US	200.9	32.23333	-97.8	19880114	0	0	0
GHCND:USC00413591	GLEN ROSE 2 W TX US	200.9	32.23333	-97.8	19880115	0	0	0
GHCND:USC00413591	GLEN ROSE 2 W TX US	200.9	32.23333	-97.8	19880116	0	0	0
GHCND:USC00413591	GLEN ROSE 2 W TX US	200.9	32.23333	-97.8	19880117	0	0	0
GHCND:USC00413591	GLEN ROSE 2 W TX US	200.9	32.23333	-97.8	19880118	0	0	0
GHCND:USC00413591	GLEN ROSE 2 W TX US	200.9	32.23333	-97.8	19880119	0	0	0
GHCND:USC00413591	GLEN ROSE 2 W TX US	200.9	32.23333	-97.8	19880120	0	0	0
GHCND:USC00413591	GLEN ROSE 2 W TX US	200.9	32.23333	-97.8	19880121	0	0	0
GHCND:USC00413591	GLEN ROSE 2 W TX US	200.9	32.23333	-97.8	19880122	0	0	0
GHCND:USC00413591	GLEN ROSE 2 W TX US	200.9	32.23333	-97.8	19880123	0	0	0
GHCND:USC00413591	GLEN ROSE 2 W TX US	200.9	32.23333	-97.8	19880124	0	0	0
GHCND:USC00413591	GLEN ROSE 2 W TX US	200.9	32.23333	-97.8	19880125	0	0	0
GHCND:USC00413591	GLEN ROSE 2 W TX US	200.9	32.23333	-97.8	19880126	0	0	0
GHCND:USC00413591	GLEN ROSE 2 W TX US	200.9	32.23333	-97.8	19880127	0	0	0
GHCND:USC00413591	GLEN ROSE 2 W TX US	200.9	32.23333	-97.8	19880128	0	0	0
GHCND:USC00413591	GLEN ROSE 2 W TX US	200.9	32.23333	-97.8	19880129	0	0	0
GHCND:USC00413591	GLEN ROSE 2 W TX US	200.9	32.23333	-97.8	19880130	0	0	0
GHCND:USC00413591	GLEN ROSE 2 W TX US	200.9	32.23333	-97.8	19880131	0	0	0
GHCND:USC00413591	GLEN ROSE 2 W TX US	200.9	32.23333	-97.8	19880201	0	0	0
GHCND:USC00413591	GLEN ROSE 2 W TX US	200.9	32.23333	-97.8	19880202	0	0	0
GHCND:USC00413591	GLEN ROSE 2 W TX US	200.9	32.23333	-97.8	19880203	0	0	0
GHCND:USC00413591	GLEN ROSE 2 W TX US	200.9	32.23333	-97.8	19880204	5	0	0
GHCND:USC00413591	GLEN ROSE 2 W TX US	200.9	32.23333	-97.8	19880205	20	33	25
GHCND:USC00413591	GLEN ROSE 2 W TX US	200.9	32.23333	-97.8	19880206	0	0	0

STATION	STATION_NAME	ELEVATION	LATITUDE	LONGITUDE	DATE	PRCP	SNOW	SNWD	
GHCND:USC00413591	GLEN ROSE 2 W TX US	200.9	32.23333	-97.8	19880207		8	0	0
GHCND:USC00413591	GLEN ROSE 2 W TX US	200.9	32.23333	-97.8	19880208		0	0	0
GHCND:USC00413591	GLEN ROSE 2 W TX US	200.9	32.23333	-97.8	19880209		3	0	0
GHCND:USC00413591	GLEN ROSE 2 W TX US	200.9	32.23333	-97.8	19880210		0	0	0
GHCND:USC00413591	GLEN ROSE 2 W TX US	200.9	32.23333	-97.8	19880211		5	3	0
GHCND:USC00413591	GLEN ROSE 2 W TX US	200.9	32.23333	-97.8	19880212		0	0	0
GHCND:USC00413591	GLEN ROSE 2 W TX US	200.9	32.23333	-97.8	19880213		0	0	0
GHCND:USC00413591	GLEN ROSE 2 W TX US	200.9	32.23333	-97.8	19880214		0	0	0
GHCND:USC00413591	GLEN ROSE 2 W TX US	200.9	32.23333	-97.8	19880215		0	0	0
GHCND:USC00413591	GLEN ROSE 2 W TX US	200.9	32.23333	-97.8	19880216		0	0	0
GHCND:USC00413591	GLEN ROSE 2 W TX US	200.9	32.23333	-97.8	19880217		0	0	0
GHCND:USC00413591	GLEN ROSE 2 W TX US	200.9	32.23333	-97.8	19880218		130	0	0
GHCND:USC00413591	GLEN ROSE 2 W TX US	200.9	32.23333	-97.8	19880219		0	0	0
GHCND:USC00413591	GLEN ROSE 2 W TX US	200.9	32.23333	-97.8	19880220		0	0	0
GHCND:USC00413591	GLEN ROSE 2 W TX US	200.9	32.23333	-97.8	19880221		0	0	0
GHCND:USC00413591	GLEN ROSE 2 W TX US	200.9	32.23333	-97.8	19880222		0	0	0
GHCND:USC00413591	GLEN ROSE 2 W TX US	200.9	32.23333	-97.8	19880223		0	0	0
GHCND:USC00413591	GLEN ROSE 2 W TX US	200.9	32.23333	-97.8	19880224		0	0	0
GHCND:USC00413591	GLEN ROSE 2 W TX US	200.9	32.23333	-97.8	19880225		0	0	0
GHCND:USC00413591	GLEN ROSE 2 W TX US	200.9	32.23333	-97.8	19880226		0	0	0
GHCND:USC00413591	GLEN ROSE 2 W TX US	200.9	32.23333	-97.8	19880227		0	0	0
GHCND:USC00413591	GLEN ROSE 2 W TX US	200.9	32.23333	-97.8	19880228		0	0	0
GHCND:USC00413591	GLEN ROSE 2 W TX US	200.9	32.23333	-97.8	19880229		0	0	0
GHCND:USC00413591	GLEN ROSE 2 W TX US	200.9	32.23333	-97.8	19880301		0	0	0
GHCND:USC00413591	GLEN ROSE 2 W TX US	200.9	32.23333	-97.8	19880302		15	0	0
GHCND:USC00413591	GLEN ROSE 2 W TX US	200.9	32.23333	-97.8	19880303		18	0	0
GHCND:USC00413591	GLEN ROSE 2 W TX US	200.9	32.23333	-97.8	19880304		3	0	0
GHCND:USC00413591	GLEN ROSE 2 W TX US	200.9	32.23333	-97.8	19880305		0	0	0
GHCND:USC00413591	GLEN ROSE 2 W TX US	200.9	32.23333	-97.8	19880306		0	0	0
GHCND:USC00413591	GLEN ROSE 2 W TX US	200.9	32.23333	-97.8	19880307		0	0	0
GHCND:USC00413591	GLEN ROSE 2 W TX US	200.9	32.23333	-97.8	19880308		0	0	0
GHCND:USC00413591	GLEN ROSE 2 W TX US	200.9	32.23333	-97.8	19880309		0	0	0
GHCND:USC00413591	GLEN ROSE 2 W TX US	200.9	32.23333	-97.8	19880310		0	0	0
GHCND:USC00413591	GLEN ROSE 2 W TX US	200.9	32.23333	-97.8	19880311		0	0	0
GHCND:USC00413591	GLEN ROSE 2 W TX US	200.9	32.23333	-97.8	19880312		0	0	0
GHCND:USC00413591	GLEN ROSE 2 W TX US	200.9	32.23333	-97.8	19880313		0	0	0
GHCND:USC00413591	GLEN ROSE 2 W TX US	200.9	32.23333	-97.8	19880314		0	0	0

STATION	STATION_NAME	ELEVATION	LATITUDE	LONGITUDE	DATE	PRCP	SNOW	SNWD
GHCND:USC00413591	GLEN ROSE 2 W TX US	200.9	32.23333	-97.8	19880315		0	0
GHCND:USC00413591	GLEN ROSE 2 W TX US	200.9	32.23333	-97.8	19880316		0	0
GHCND:USC00413591	GLEN ROSE 2 W TX US	200.9	32.23333	-97.8	19880317		66	0
GHCND:USC00413591	GLEN ROSE 2 W TX US	200.9	32.23333	-97.8	19880318		0	0
GHCND:USC00413591	GLEN ROSE 2 W TX US	200.9	32.23333	-97.8	19880319		0	0
GHCND:USC00413591	GLEN ROSE 2 W TX US	200.9	32.23333	-97.8	19880320		0	0
GHCND:USC00413591	GLEN ROSE 2 W TX US	200.9	32.23333	-97.8	19880321		0	0
GHCND:USC00413591	GLEN ROSE 2 W TX US	200.9	32.23333	-97.8	19880322		0	0
GHCND:USC00413591	GLEN ROSE 2 W TX US	200.9	32.23333	-97.8	19880323		0	0
GHCND:USC00413591	GLEN ROSE 2 W TX US	200.9	32.23333	-97.8	19880324		0	0
GHCND:USC00413591	GLEN ROSE 2 W TX US	200.9	32.23333	-97.8	19880325		0	0
GHCND:USC00413591	GLEN ROSE 2 W TX US	200.9	32.23333	-97.8	19880326		0	0
GHCND:USC00413591	GLEN ROSE 2 W TX US	200.9	32.23333	-97.8	19880327		0	0
GHCND:USC00413591	GLEN ROSE 2 W TX US	200.9	32.23333	-97.8	19880328		0	0
GHCND:USC00413591	GLEN ROSE 2 W TX US	200.9	32.23333	-97.8	19880329		117	0
GHCND:USC00413591	GLEN ROSE 2 W TX US	200.9	32.23333	-97.8	19880330		0	0
GHCND:USC00413591	GLEN ROSE 2 W TX US	200.9	32.23333	-97.8	19880331		18	0
GHCND:USC00413591	GLEN ROSE 2 W TX US	200.9	32.23333	-97.8	19880401		30	0
GHCND:USC00413591	GLEN ROSE 2 W TX US	200.9	32.23333	-97.8	19880402		0	0
GHCND:USC00413591	GLEN ROSE 2 W TX US	200.9	32.23333	-97.8	19880403		0	0
GHCND:USC00413591	GLEN ROSE 2 W TX US	200.9	32.23333	-97.8	19880404		0	0
GHCND:USC00413591	GLEN ROSE 2 W TX US	200.9	32.23333	-97.8	19880405		0	0
GHCND:USC00413591	GLEN ROSE 2 W TX US	200.9	32.23333	-97.8	19880406		0	0
GHCND:USC00413591	GLEN ROSE 2 W TX US	200.9	32.23333	-97.8	19880407		0	0
GHCND:USC00413591	GLEN ROSE 2 W TX US	200.9	32.23333	-97.8	19880408		0	0
GHCND:USC00413591	GLEN ROSE 2 W TX US	200.9	32.23333	-97.8	19880409		0	0
GHCND:USC00413591	GLEN ROSE 2 W TX US	200.9	32.23333	-97.8	19880410		18	0
GHCND:USC00413591	GLEN ROSE 2 W TX US	200.9	32.23333	-97.8	19880411		0	0
GHCND:USC00413591	GLEN ROSE 2 W TX US	200.9	32.23333	-97.8	19880412		0	0
GHCND:USC00413591	GLEN ROSE 2 W TX US	200.9	32.23333	-97.8	19880413		0	0
GHCND:USC00413591	GLEN ROSE 2 W TX US	200.9	32.23333	-97.8	19880414		0	0
GHCND:USC00413591	GLEN ROSE 2 W TX US	200.9	32.23333	-97.8	19880415		0	0
GHCND:USC00413591	GLEN ROSE 2 W TX US	200.9	32.23333	-97.8	19880416		0	0
GHCND:USC00413591	GLEN ROSE 2 W TX US	200.9	32.23333	-97.8	19880417		79	0
GHCND:USC00413591	GLEN ROSE 2 W TX US	200.9	32.23333	-97.8	19880418		0	0
GHCND:USC00413591	GLEN ROSE 2 W TX US	200.9	32.23333	-97.8	19880419		0	0
GHCND:USC00413591	GLEN ROSE 2 W TX US	200.9	32.23333	-97.8	19880420		0	0

STATION	STATION_NAME	ELEVATION	LATITUDE	LONGITUDE	DATE	PRCP	SNOW	SNWD
GHCND:USC00413591	GLEN ROSE 2 W TX US	200.9	32.23333	-97.8	19880421		0	0
GHCND:USC00413591	GLEN ROSE 2 W TX US	200.9	32.23333	-97.8	19880422		0	0
GHCND:USC00413591	GLEN ROSE 2 W TX US	200.9	32.23333	-97.8	19880423		25	0
GHCND:USC00413591	GLEN ROSE 2 W TX US	200.9	32.23333	-97.8	19880424		0	0
GHCND:USC00413591	GLEN ROSE 2 W TX US	200.9	32.23333	-97.8	19880425		5	0
GHCND:USC00413591	GLEN ROSE 2 W TX US	200.9	32.23333	-97.8	19880426		0	0
GHCND:USC00413591	GLEN ROSE 2 W TX US	200.9	32.23333	-97.8	19880427		0	0
GHCND:USC00413591	GLEN ROSE 2 W TX US	200.9	32.23333	-97.8	19880428		0	0
GHCND:USC00413591	GLEN ROSE 2 W TX US	200.9	32.23333	-97.8	19880429		97	0
GHCND:USC00413591	GLEN ROSE 2 W TX US	200.9	32.23333	-97.8	19880430		193	0
GHCND:USC00413591	GLEN ROSE 2 W TX US	200.9	32.23333	-97.8	19880501		3	0
GHCND:USC00413591	GLEN ROSE 2 W TX US	200.9	32.23333	-97.8	19880502		0	0
GHCND:USC00413591	GLEN ROSE 2 W TX US	200.9	32.23333	-97.8	19880503		0	0
GHCND:USC00413591	GLEN ROSE 2 W TX US	200.9	32.23333	-97.8	19880504		0	0
GHCND:USC00413591	GLEN ROSE 2 W TX US	200.9	32.23333	-97.8	19880505		0	0
GHCND:USC00413591	GLEN ROSE 2 W TX US	200.9	32.23333	-97.8	19880506		0	0
GHCND:USC00413591	GLEN ROSE 2 W TX US	200.9	32.23333	-97.8	19880507		5	0
GHCND:USC00413591	GLEN ROSE 2 W TX US	200.9	32.23333	-97.8	19880508		191	0
GHCND:USC00413591	GLEN ROSE 2 W TX US	200.9	32.23333	-97.8	19880509		0	0
GHCND:USC00413591	GLEN ROSE 2 W TX US	200.9	32.23333	-97.8	19880510		0	0
GHCND:USC00413591	GLEN ROSE 2 W TX US	200.9	32.23333	-97.8	19880511		0	0
GHCND:USC00413591	GLEN ROSE 2 W TX US	200.9	32.23333	-97.8	19880512		0	0
GHCND:USC00413591	GLEN ROSE 2 W TX US	200.9	32.23333	-97.8	19880513		0	0
GHCND:USC00413591	GLEN ROSE 2 W TX US	200.9	32.23333	-97.8	19880514		0	0
GHCND:USC00413591	GLEN ROSE 2 W TX US	200.9	32.23333	-97.8	19880515		0	0
GHCND:USC00413591	GLEN ROSE 2 W TX US	200.9	32.23333	-97.8	19880516		53	0
GHCND:USC00413591	GLEN ROSE 2 W TX US	200.9	32.23333	-97.8	19880517		0	0
GHCND:USC00413591	GLEN ROSE 2 W TX US	200.9	32.23333	-97.8	19880518		0	0
GHCND:USC00413591	GLEN ROSE 2 W TX US	200.9	32.23333	-97.8	19880519		0	0
GHCND:USC00413591	GLEN ROSE 2 W TX US	200.9	32.23333	-97.8	19880520		38	0
GHCND:USC00413591	GLEN ROSE 2 W TX US	200.9	32.23333	-97.8	19880521		175	0
GHCND:USC00413591	GLEN ROSE 2 W TX US	200.9	32.23333	-97.8	19880522		0	0
GHCND:USC00413591	GLEN ROSE 2 W TX US	200.9	32.23333	-97.8	19880523		0	0
GHCND:USC00413591	GLEN ROSE 2 W TX US	200.9	32.23333	-97.8	19880524		0	0
GHCND:USC00413591	GLEN ROSE 2 W TX US	200.9	32.23333	-97.8	19880525		0	0
GHCND:USC00413591	GLEN ROSE 2 W TX US	200.9	32.23333	-97.8	19880526		0	0
GHCND:USC00413591	GLEN ROSE 2 W TX US	200.9	32.23333	-97.8	19880527		0	0

STATION	STATION_NAME	ELEVATION	LATITUDE	LONGITUDE	DATE	PRCP	SNOW	SNWD
GHCND:USC00413591	GLEN ROSE 2 W TX US	200.9	32.23333	-97.8	19880528		0	0
GHCND:USC00413591	GLEN ROSE 2 W TX US	200.9	32.23333	-97.8	19880529		0	0
GHCND:USC00413591	GLEN ROSE 2 W TX US	200.9	32.23333	-97.8	19880530		5	0
GHCND:USC00413591	GLEN ROSE 2 W TX US	200.9	32.23333	-97.8	19880531		61	0
GHCND:USC00413591	GLEN ROSE 2 W TX US	200.9	32.23333	-97.8	19880601		1085	0
GHCND:USC00413591	GLEN ROSE 2 W TX US	200.9	32.23333	-97.8	19880602		305	0
GHCND:USC00413591	GLEN ROSE 2 W TX US	200.9	32.23333	-97.8	19880603		84	0
GHCND:USC00413591	GLEN ROSE 2 W TX US	200.9	32.23333	-97.8	19880604		10	0
GHCND:USC00413591	GLEN ROSE 2 W TX US	200.9	32.23333	-97.8	19880605		0	0
GHCND:USC00413591	GLEN ROSE 2 W TX US	200.9	32.23333	-97.8	19880606		0	0
GHCND:USC00413591	GLEN ROSE 2 W TX US	200.9	32.23333	-97.8	19880607		0	0
GHCND:USC00413591	GLEN ROSE 2 W TX US	200.9	32.23333	-97.8	19880608		0	0
GHCND:USC00413591	GLEN ROSE 2 W TX US	200.9	32.23333	-97.8	19880609		0	0
GHCND:USC00413591	GLEN ROSE 2 W TX US	200.9	32.23333	-97.8	19880610		0	0
GHCND:USC00413591	GLEN ROSE 2 W TX US	200.9	32.23333	-97.8	19880611		0	0
GHCND:USC00413591	GLEN ROSE 2 W TX US	200.9	32.23333	-97.8	19880612		0	0
GHCND:USC00413591	GLEN ROSE 2 W TX US	200.9	32.23333	-97.8	19880613		0	0
GHCND:USC00413591	GLEN ROSE 2 W TX US	200.9	32.23333	-97.8	19880614		0	0
GHCND:USC00413591	GLEN ROSE 2 W TX US	200.9	32.23333	-97.8	19880615		0	0
GHCND:USC00413591	GLEN ROSE 2 W TX US	200.9	32.23333	-97.8	19880616		13	0
GHCND:USC00413591	GLEN ROSE 2 W TX US	200.9	32.23333	-97.8	19880617		0	0
GHCND:USC00413591	GLEN ROSE 2 W TX US	200.9	32.23333	-97.8	19880618		0	0
GHCND:USC00413591	GLEN ROSE 2 W TX US	200.9	32.23333	-97.8	19880619		0	0
GHCND:USC00413591	GLEN ROSE 2 W TX US	200.9	32.23333	-97.8	19880620		0	0
GHCND:USC00413591	GLEN ROSE 2 W TX US	200.9	32.23333	-97.8	19880621		0	0
GHCND:USC00413591	GLEN ROSE 2 W TX US	200.9	32.23333	-97.8	19880622		0	0
GHCND:USC00413591	GLEN ROSE 2 W TX US	200.9	32.23333	-97.8	19880623		0	0
GHCND:USC00413591	GLEN ROSE 2 W TX US	200.9	32.23333	-97.8	19880624		0	0
GHCND:USC00413591	GLEN ROSE 2 W TX US	200.9	32.23333	-97.8	19880625		0	0
GHCND:USC00413591	GLEN ROSE 2 W TX US	200.9	32.23333	-97.8	19880626		20	0
GHCND:USC00413591	GLEN ROSE 2 W TX US	200.9	32.23333	-97.8	19880627		147	0
GHCND:USC00413591	GLEN ROSE 2 W TX US	200.9	32.23333	-97.8	19880628		533	0
GHCND:USC00413591	GLEN ROSE 2 W TX US	200.9	32.23333	-97.8	19880629		0	0
GHCND:USC00413591	GLEN ROSE 2 W TX US	200.9	32.23333	-97.8	19880630		0	0
GHCND:USC00413591	GLEN ROSE 2 W TX US	200.9	32.23333	-97.8	19880701		0	0
GHCND:USC00413591	GLEN ROSE 2 W TX US	200.9	32.23333	-97.8	19880702		170	0
GHCND:USC00413591	GLEN ROSE 2 W TX US	200.9	32.23333	-97.8	19880703		152	0



STATION	STATION_NAME	ELEVATION	LATITUDE	LONGITUDE	DATE	PRCP	SNOW	SNWD
GHCND:USC00413591	GLEN ROSE 2 W TX US	200.9	32.23333	-97.8	19880704		41	0
GHCND:USC00413591	GLEN ROSE 2 W TX US	200.9	32.23333	-97.8	19880705		0	0
GHCND:USC00413591	GLEN ROSE 2 W TX US	200.9	32.23333	-97.8	19880706		0	0
GHCND:USC00413591	GLEN ROSE 2 W TX US	200.9	32.23333	-97.8	19880707		0	0
GHCND:USC00413591	GLEN ROSE 2 W TX US	200.9	32.23333	-97.8	19880708		0	0
GHCND:USC00413591	GLEN ROSE 2 W TX US	200.9	32.23333	-97.8	19880709		0	0
GHCND:USC00413591	GLEN ROSE 2 W TX US	200.9	32.23333	-97.8	19880710		81	0
GHCND:USC00413591	GLEN ROSE 2 W TX US	200.9	32.23333	-97.8	19880711		157	0
GHCND:USC00413591	GLEN ROSE 2 W TX US	200.9	32.23333	-97.8	19880712		8	0
GHCND:USC00413591	GLEN ROSE 2 W TX US	200.9	32.23333	-97.8	19880713		0	0
GHCND:USC00413591	GLEN ROSE 2 W TX US	200.9	32.23333	-97.8	19880714		0	0
GHCND:USC00413591	GLEN ROSE 2 W TX US	200.9	32.23333	-97.8	19880715		0	0
GHCND:USC00413591	GLEN ROSE 2 W TX US	200.9	32.23333	-97.8	19880716		0	0
GHCND:USC00413591	GLEN ROSE 2 W TX US	200.9	32.23333	-97.8	19880717		0	0
GHCND:USC00413591	GLEN ROSE 2 W TX US	200.9	32.23333	-97.8	19880718		0	0
GHCND:USC00413591	GLEN ROSE 2 W TX US	200.9	32.23333	-97.8	19880719		0	0
GHCND:USC00413591	GLEN ROSE 2 W TX US	200.9	32.23333	-97.8	19880720		28	0
GHCND:USC00413591	GLEN ROSE 2 W TX US	200.9	32.23333	-97.8	19880721		0	0
GHCND:USC00413591	GLEN ROSE 2 W TX US	200.9	32.23333	-97.8	19880722		0	0
GHCND:USC00413591	GLEN ROSE 2 W TX US	200.9	32.23333	-97.8	19880723		0	0
GHCND:USC00413591	GLEN ROSE 2 W TX US	200.9	32.23333	-97.8	19880724		0	0
GHCND:USC00413591	GLEN ROSE 2 W TX US	200.9	32.23333	-97.8	19880725		0	0
GHCND:USC00413591	GLEN ROSE 2 W TX US	200.9	32.23333	-97.8	19880726		0	0
GHCND:USC00413591	GLEN ROSE 2 W TX US	200.9	32.23333	-97.8	19880727		0	0
GHCND:USC00413591	GLEN ROSE 2 W TX US	200.9	32.23333	-97.8	19880728		0	0
GHCND:USC00413591	GLEN ROSE 2 W TX US	200.9	32.23333	-97.8	19880729		81	0
GHCND:USC00413591	GLEN ROSE 2 W TX US	200.9	32.23333	-97.8	19880730		0	0
GHCND:USC00413591	GLEN ROSE 2 W TX US	200.9	32.23333	-97.8	19880731		0	0
GHCND:USC00413591	GLEN ROSE 2 W TX US	200.9	32.23333	-97.8	19880801		0	0
GHCND:USC00413591	GLEN ROSE 2 W TX US	200.9	32.23333	-97.8	19880802		15	0
GHCND:USC00413591	GLEN ROSE 2 W TX US	200.9	32.23333	-97.8	19880803		3	0
GHCND:USC00413591	GLEN ROSE 2 W TX US	200.9	32.23333	-97.8	19880804		0	0
GHCND:USC00413591	GLEN ROSE 2 W TX US	200.9	32.23333	-97.8	19880805		0	0
GHCND:USC00413591	GLEN ROSE 2 W TX US	200.9	32.23333	-97.8	19880806		0	0
GHCND:USC00413591	GLEN ROSE 2 W TX US	200.9	32.23333	-97.8	19880807		0	0
GHCND:USC00413591	GLEN ROSE 2 W TX US	200.9	32.23333	-97.8	19880808		0	0
GHCND:USC00413591	GLEN ROSE 2 W TX US	200.9	32.23333	-97.8	19880809		0	0

STATION	STATION_NAME	ELEVATION	LATITUDE	LONGITUDE	DATE	PRCP	SNOW	SNWD
GHCND:USC00413591	GLEN ROSE 2 W TX US	200.9	32.23333	-97.8	19880810		0	0
GHCND:USC00413591	GLEN ROSE 2 W TX US	200.9	32.23333	-97.8	19880811		43	0
GHCND:USC00413591	GLEN ROSE 2 W TX US	200.9	32.23333	-97.8	19880812		3	0
GHCND:USC00413591	GLEN ROSE 2 W TX US	200.9	32.23333	-97.8	19880813		0	0
GHCND:USC00413591	GLEN ROSE 2 W TX US	200.9	32.23333	-97.8	19880814		0	0
GHCND:USC00413591	GLEN ROSE 2 W TX US	200.9	32.23333	-97.8	19880815		0	0
GHCND:USC00413591	GLEN ROSE 2 W TX US	200.9	32.23333	-97.8	19880816		3	0
GHCND:USC00413591	GLEN ROSE 2 W TX US	200.9	32.23333	-97.8	19880817		0	0
GHCND:USC00413591	GLEN ROSE 2 W TX US	200.9	32.23333	-97.8	19880818		0	0
GHCND:USC00413591	GLEN ROSE 2 W TX US	200.9	32.23333	-97.8	19880819		3	0
GHCND:USC00413591	GLEN ROSE 2 W TX US	200.9	32.23333	-97.8	19880820		0	0
GHCND:USC00413591	GLEN ROSE 2 W TX US	200.9	32.23333	-97.8	19880821		0	0
GHCND:USC00413591	GLEN ROSE 2 W TX US	200.9	32.23333	-97.8	19880822		0	0
GHCND:USC00413591	GLEN ROSE 2 W TX US	200.9	32.23333	-97.8	19880823		5	0
GHCND:USC00413591	GLEN ROSE 2 W TX US	200.9	32.23333	-97.8	19880824		0	0
GHCND:USC00413591	GLEN ROSE 2 W TX US	200.9	32.23333	-97.8	19880825		0	0
GHCND:USC00413591	GLEN ROSE 2 W TX US	200.9	32.23333	-97.8	19880826		0	0
GHCND:USC00413591	GLEN ROSE 2 W TX US	200.9	32.23333	-97.8	19880827		0	0
GHCND:USC00413591	GLEN ROSE 2 W TX US	200.9	32.23333	-97.8	19880828		0	0
GHCND:USC00413591	GLEN ROSE 2 W TX US	200.9	32.23333	-97.8	19880829		0	0
GHCND:USC00413591	GLEN ROSE 2 W TX US	200.9	32.23333	-97.8	19880830		0	0
GHCND:USC00413591	GLEN ROSE 2 W TX US	200.9	32.23333	-97.8	19880831		0	0
GHCND:USC00413591	GLEN ROSE 2 W TX US	200.9	32.23333	-97.8	19880901		0	0
GHCND:USC00413591	GLEN ROSE 2 W TX US	200.9	32.23333	-97.8	19880902		0	0
GHCND:USC00413591	GLEN ROSE 2 W TX US	200.9	32.23333	-97.8	19880903		8	0
GHCND:USC00413591	GLEN ROSE 2 W TX US	200.9	32.23333	-97.8	19880904		0	0
GHCND:USC00413591	GLEN ROSE 2 W TX US	200.9	32.23333	-97.8	19880905		0	0
GHCND:USC00413591	GLEN ROSE 2 W TX US	200.9	32.23333	-97.8	19880906		0	0
GHCND:USC00413591	GLEN ROSE 2 W TX US	200.9	32.23333	-97.8	19880907		0	0
GHCND:USC00413591	GLEN ROSE 2 W TX US	200.9	32.23333	-97.8	19880908		0	0
GHCND:USC00413591	GLEN ROSE 2 W TX US	200.9	32.23333	-97.8	19880909		0	0
GHCND:USC00413591	GLEN ROSE 2 W TX US	200.9	32.23333	-97.8	19880910		0	0
GHCND:USC00413591	GLEN ROSE 2 W TX US	200.9	32.23333	-97.8	19880911		0	0
GHCND:USC00413591	GLEN ROSE 2 W TX US	200.9	32.23333	-97.8	19880912		0	0
GHCND:USC00413591	GLEN ROSE 2 W TX US	200.9	32.23333	-97.8	19880913		0	0
GHCND:USC00413591	GLEN ROSE 2 W TX US	200.9	32.23333	-97.8	19880914		0	0
GHCND:USC00413591	GLEN ROSE 2 W TX US	200.9	32.23333	-97.8	19880915		74	0

STATION	STATION_NAME	ELEVATION	LATITUDE	LONGITUDE	DATE	PRCP	SNOW	SNWD
GHCND:USC00413591	GLEN ROSE 2 W TX US	200.9	32.23333	-97.8	19880916		0	0
GHCND:USC00413591	GLEN ROSE 2 W TX US	200.9	32.23333	-97.8	19880917		155	0
GHCND:USC00413591	GLEN ROSE 2 W TX US	200.9	32.23333	-97.8	19880918		3	0
GHCND:USC00413591	GLEN ROSE 2 W TX US	200.9	32.23333	-97.8	19880919		5	0
GHCND:USC00413591	GLEN ROSE 2 W TX US	200.9	32.23333	-97.8	19880920		3	0
GHCND:USC00413591	GLEN ROSE 2 W TX US	200.9	32.23333	-97.8	19880921		0	0
GHCND:USC00413591	GLEN ROSE 2 W TX US	200.9	32.23333	-97.8	19880922		0	0
GHCND:USC00413591	GLEN ROSE 2 W TX US	200.9	32.23333	-97.8	19880923		0	0
GHCND:USC00413591	GLEN ROSE 2 W TX US	200.9	32.23333	-97.8	19880924		0	0
GHCND:USC00413591	GLEN ROSE 2 W TX US	200.9	32.23333	-97.8	19880925		0	0
GHCND:USC00413591	GLEN ROSE 2 W TX US	200.9	32.23333	-97.8	19880926		0	0
GHCND:USC00413591	GLEN ROSE 2 W TX US	200.9	32.23333	-97.8	19880927		0	0
GHCND:USC00413591	GLEN ROSE 2 W TX US	200.9	32.23333	-97.8	19880928		0	0
GHCND:USC00413591	GLEN ROSE 2 W TX US	200.9	32.23333	-97.8	19880929		897	0
GHCND:USC00413591	GLEN ROSE 2 W TX US	200.9	32.23333	-97.8	19880930		229	0
GHCND:USC00413591	GLEN ROSE 2 W TX US	200.9	32.23333	-97.8	19881001		216	0
GHCND:USC00413591	GLEN ROSE 2 W TX US	200.9	32.23333	-97.8	19881002		5	0
GHCND:USC00413591	GLEN ROSE 2 W TX US	200.9	32.23333	-97.8	19881003		0	0
GHCND:USC00413591	GLEN ROSE 2 W TX US	200.9	32.23333	-97.8	19881004		0	0
GHCND:USC00413591	GLEN ROSE 2 W TX US	200.9	32.23333	-97.8	19881005		0	0
GHCND:USC00413591	GLEN ROSE 2 W TX US	200.9	32.23333	-97.8	19881006		0	0
GHCND:USC00413591	GLEN ROSE 2 W TX US	200.9	32.23333	-97.8	19881007		0	0
GHCND:USC00413591	GLEN ROSE 2 W TX US	200.9	32.23333	-97.8	19881008		0	0
GHCND:USC00413591	GLEN ROSE 2 W TX US	200.9	32.23333	-97.8	19881009		0	0
GHCND:USC00413591	GLEN ROSE 2 W TX US	200.9	32.23333	-97.8	19881010		0	0
GHCND:USC00413591	GLEN ROSE 2 W TX US	200.9	32.23333	-97.8	19881011		0	0
GHCND:USC00413591	GLEN ROSE 2 W TX US	200.9	32.23333	-97.8	19881012		0	0
GHCND:USC00413591	GLEN ROSE 2 W TX US	200.9	32.23333	-97.8	19881013		0	0
GHCND:USC00413591	GLEN ROSE 2 W TX US	200.9	32.23333	-97.8	19881014		0	0
GHCND:USC00413591	GLEN ROSE 2 W TX US	200.9	32.23333	-97.8	19881015		0	0
GHCND:USC00413591	GLEN ROSE 2 W TX US	200.9	32.23333	-97.8	19881016		0	0
GHCND:USC00413591	GLEN ROSE 2 W TX US	200.9	32.23333	-97.8	19881017		0	0
GHCND:USC00413591	GLEN ROSE 2 W TX US	200.9	32.23333	-97.8	19881018		0	0
GHCND:USC00413591	GLEN ROSE 2 W TX US	200.9	32.23333	-97.8	19881019		0	0
GHCND:USC00413591	GLEN ROSE 2 W TX US	200.9	32.23333	-97.8	19881020		0	0
GHCND:USC00413591	GLEN ROSE 2 W TX US	200.9	32.23333	-97.8	19881021		0	0
GHCND:USC00413591	GLEN ROSE 2 W TX US	200.9	32.23333	-97.8	19881022		0	0

STATION	STATION_NAME	ELEVATION	LATITUDE	LONGITUDE	DATE	PRCP	SNOW	SNWD
GHCND:USC00413591	GLEN ROSE 2 W TX US	200.9	32.23333	-97.8	19881023		0	0
GHCND:USC00413591	GLEN ROSE 2 W TX US	200.9	32.23333	-97.8	19881024		0	0
GHCND:USC00413591	GLEN ROSE 2 W TX US	200.9	32.23333	-97.8	19881025		0	0
GHCND:USC00413591	GLEN ROSE 2 W TX US	200.9	32.23333	-97.8	19881026		279	0
GHCND:USC00413591	GLEN ROSE 2 W TX US	200.9	32.23333	-97.8	19881027		8	0
GHCND:USC00413591	GLEN ROSE 2 W TX US	200.9	32.23333	-97.8	19881028		0	0
GHCND:USC00413591	GLEN ROSE 2 W TX US	200.9	32.23333	-97.8	19881029		18	0
GHCND:USC00413591	GLEN ROSE 2 W TX US	200.9	32.23333	-97.8	19881030		13	0
GHCND:USC00413591	GLEN ROSE 2 W TX US	200.9	32.23333	-97.8	19881031		122	0
GHCND:USC00413591	GLEN ROSE 2 W TX US	200.9	32.23333	-97.8	19881101		3	0
GHCND:USC00413591	GLEN ROSE 2 W TX US	200.9	32.23333	-97.8	19881102		0	0
GHCND:USC00413591	GLEN ROSE 2 W TX US	200.9	32.23333	-97.8	19881103		0	0
GHCND:USC00413591	GLEN ROSE 2 W TX US	200.9	32.23333	-97.8	19881104		0	0
GHCND:USC00413591	GLEN ROSE 2 W TX US	200.9	32.23333	-97.8	19881105		0	0
GHCND:USC00413591	GLEN ROSE 2 W TX US	200.9	32.23333	-97.8	19881106		0	0
GHCND:USC00413591	GLEN ROSE 2 W TX US	200.9	32.23333	-97.8	19881107		0	0
GHCND:USC00413591	GLEN ROSE 2 W TX US	200.9	32.23333	-97.8	19881108		0	0
GHCND:USC00413591	GLEN ROSE 2 W TX US	200.9	32.23333	-97.8	19881109		0	0
GHCND:USC00413591	GLEN ROSE 2 W TX US	200.9	32.23333	-97.8	19881110		0	0
GHCND:USC00413591	GLEN ROSE 2 W TX US	200.9	32.23333	-97.8	19881111		0	0
GHCND:USC00413591	GLEN ROSE 2 W TX US	200.9	32.23333	-97.8	19881112		0	0
GHCND:USC00413591	GLEN ROSE 2 W TX US	200.9	32.23333	-97.8	19881113		0	0
GHCND:USC00413591	GLEN ROSE 2 W TX US	200.9	32.23333	-97.8	19881114		0	0
GHCND:USC00413591	GLEN ROSE 2 W TX US	200.9	32.23333	-97.8	19881115		0	0
GHCND:USC00413591	GLEN ROSE 2 W TX US	200.9	32.23333	-97.8	19881116		0	0
GHCND:USC00413591	GLEN ROSE 2 W TX US	200.9	32.23333	-97.8	19881117		0	0
GHCND:USC00413591	GLEN ROSE 2 W TX US	200.9	32.23333	-97.8	19881118		0	0
GHCND:USC00413591	GLEN ROSE 2 W TX US	200.9	32.23333	-97.8	19881119		122	0
GHCND:USC00413591	GLEN ROSE 2 W TX US	200.9	32.23333	-97.8	19881120		3	0
GHCND:USC00413591	GLEN ROSE 2 W TX US	200.9	32.23333	-97.8	19881121		0	0
GHCND:USC00413591	GLEN ROSE 2 W TX US	200.9	32.23333	-97.8	19881122		0	0
GHCND:USC00413591	GLEN ROSE 2 W TX US	200.9	32.23333	-97.8	19881123		0	0
GHCND:USC00413591	GLEN ROSE 2 W TX US	200.9	32.23333	-97.8	19881124		0	0
GHCND:USC00413591	GLEN ROSE 2 W TX US	200.9	32.23333	-97.8	19881125		0	0
GHCND:USC00413591	GLEN ROSE 2 W TX US	200.9	32.23333	-97.8	19881126		38	0
GHCND:USC00413591	GLEN ROSE 2 W TX US	200.9	32.23333	-97.8	19881127		0	0
GHCND:USC00413591	GLEN ROSE 2 W TX US	200.9	32.23333	-97.8	19881128		0	0

STATION	STATION_NAME	ELEVATION	LATITUDE	LONGITUDE	DATE	PRCP	SNOW	SNWD
GHCND:USC00413591	GLEN ROSE 2 W TX US	200.9	32.23333	-97.8	19881129	0	0	0
GHCND:USC00413591	GLEN ROSE 2 W TX US	200.9	32.23333	-97.8	19881130	0	0	0
GHCND:USC00413591	GLEN ROSE 2 W TX US	200.9	32.23333	-97.8	19881201	0	0	0
GHCND:USC00413591	GLEN ROSE 2 W TX US	200.9	32.23333	-97.8	19881202	0	0	0
GHCND:USC00413591	GLEN ROSE 2 W TX US	200.9	32.23333	-97.8	19881203	0	0	0
GHCND:USC00413591	GLEN ROSE 2 W TX US	200.9	32.23333	-97.8	19881204	0	0	0
GHCND:USC00413591	GLEN ROSE 2 W TX US	200.9	32.23333	-97.8	19881205	0	0	0
GHCND:USC00413591	GLEN ROSE 2 W TX US	200.9	32.23333	-97.8	19881206	0	0	0
GHCND:USC00413591	GLEN ROSE 2 W TX US	200.9	32.23333	-97.8	19881207	5	0	0
GHCND:USC00413591	GLEN ROSE 2 W TX US	200.9	32.23333	-97.8	19881208	15	0	0
GHCND:USC00413591	GLEN ROSE 2 W TX US	200.9	32.23333	-97.8	19881209	15	0	0
GHCND:USC00413591	GLEN ROSE 2 W TX US	200.9	32.23333	-97.8	19881210	226	0	0
GHCND:USC00413591	GLEN ROSE 2 W TX US	200.9	32.23333	-97.8	19881211	18	0	0
GHCND:USC00413591	GLEN ROSE 2 W TX US	200.9	32.23333	-97.8	19881212	0	0	0
GHCND:USC00413591	GLEN ROSE 2 W TX US	200.9	32.23333	-97.8	19881213	0	0	0
GHCND:USC00413591	GLEN ROSE 2 W TX US	200.9	32.23333	-97.8	19881214	0	0	0
GHCND:USC00413591	GLEN ROSE 2 W TX US	200.9	32.23333	-97.8	19881215	0	0	0
GHCND:USC00413591	GLEN ROSE 2 W TX US	200.9	32.23333	-97.8	19881216	0	0	0
GHCND:USC00413591	GLEN ROSE 2 W TX US	200.9	32.23333	-97.8	19881217	0	0	0
GHCND:USC00413591	GLEN ROSE 2 W TX US	200.9	32.23333	-97.8	19881218	0	0	0
GHCND:USC00413591	GLEN ROSE 2 W TX US	200.9	32.23333	-97.8	19881219	0	0	0
GHCND:USC00413591	GLEN ROSE 2 W TX US	200.9	32.23333	-97.8	19881220	0	0	0
GHCND:USC00413591	GLEN ROSE 2 W TX US	200.9	32.23333	-97.8	19881221	0	0	0
GHCND:USC00413591	GLEN ROSE 2 W TX US	200.9	32.23333	-97.8	19881222	71	0	0
GHCND:USC00413591	GLEN ROSE 2 W TX US	200.9	32.23333	-97.8	19881223	3	0	0
GHCND:USC00413591	GLEN ROSE 2 W TX US	200.9	32.23333	-97.8	19881224	0	0	0
GHCND:USC00413591	GLEN ROSE 2 W TX US	200.9	32.23333	-97.8	19881225	0	0	0
GHCND:USC00413591	GLEN ROSE 2 W TX US	200.9	32.23333	-97.8	19881226	0	0	0
GHCND:USC00413591	GLEN ROSE 2 W TX US	200.9	32.23333	-97.8	19881227	5	0	0
GHCND:USC00413591	GLEN ROSE 2 W TX US	200.9	32.23333	-97.8	19881228	5	0	0
GHCND:USC00413591	GLEN ROSE 2 W TX US	200.9	32.23333	-97.8	19881229	0	0	0
GHCND:USC00413591	GLEN ROSE 2 W TX US	200.9	32.23333	-97.8	19881230	25	0	0
GHCND:USC00413591	GLEN ROSE 2 W TX US	200.9	32.23333	-97.8	19881231	23	0	0
GHCND:USC00413591	GLEN ROSE 2 W TX US	200.9	32.23333	-97.8	19890101	5	0	0
GHCND:USC00413591	GLEN ROSE 2 W TX US	200.9	32.23333	-97.8	19890102	0	0	0
GHCND:USC00413591	GLEN ROSE 2 W TX US	200.9	32.23333	-97.8	19890103	0	0	0
GHCND:USC00413591	GLEN ROSE 2 W TX US	200.9	32.23333	-97.8	19890104	0	0	0

STATION	STATION_NAME	ELEVATION	LATITUDE	LONGITUDE	DATE	PRCP	SNOW	SNWD
GHCND:USC00413591	GLEN ROSE 2 W TX US	200.9	32.23333	-97.8	19890105		5	0
GHCND:USC00413591	GLEN ROSE 2 W TX US	200.9	32.23333	-97.8	19890106		0	0
GHCND:USC00413591	GLEN ROSE 2 W TX US	200.9	32.23333	-97.8	19890107		0	0
GHCND:USC00413591	GLEN ROSE 2 W TX US	200.9	32.23333	-97.8	19890108		8	0
GHCND:USC00413591	GLEN ROSE 2 W TX US	200.9	32.23333	-97.8	19890109		0	0
GHCND:USC00413591	GLEN ROSE 2 W TX US	200.9	32.23333	-97.8	19890110		0	0
GHCND:USC00413591	GLEN ROSE 2 W TX US	200.9	32.23333	-97.8	19890111		0	0
GHCND:USC00413591	GLEN ROSE 2 W TX US	200.9	32.23333	-97.8	19890112		84	0
GHCND:USC00413591	GLEN ROSE 2 W TX US	200.9	32.23333	-97.8	19890113		23	0
GHCND:USC00413591	GLEN ROSE 2 W TX US	200.9	32.23333	-97.8	19890114		5	0
GHCND:USC00413591	GLEN ROSE 2 W TX US	200.9	32.23333	-97.8	19890115		0	0
GHCND:USC00413591	GLEN ROSE 2 W TX US	200.9	32.23333	-97.8	19890116		0	0
GHCND:USC00413591	GLEN ROSE 2 W TX US	200.9	32.23333	-97.8	19890117		0	0
GHCND:USC00413591	GLEN ROSE 2 W TX US	200.9	32.23333	-97.8	19890118		0	0
GHCND:USC00413591	GLEN ROSE 2 W TX US	200.9	32.23333	-97.8	19890119		3	0
GHCND:USC00413591	GLEN ROSE 2 W TX US	200.9	32.23333	-97.8	19890120		0	0
GHCND:USC00413591	GLEN ROSE 2 W TX US	200.9	32.23333	-97.8	19890121		0	0
GHCND:USC00413591	GLEN ROSE 2 W TX US	200.9	32.23333	-97.8	19890122		0	0
GHCND:USC00413591	GLEN ROSE 2 W TX US	200.9	32.23333	-97.8	19890123		0	0
GHCND:USC00413591	GLEN ROSE 2 W TX US	200.9	32.23333	-97.8	19890124		0	0
GHCND:USC00413591	GLEN ROSE 2 W TX US	200.9	32.23333	-97.8	19890125		33	0
GHCND:USC00413591	GLEN ROSE 2 W TX US	200.9	32.23333	-97.8	19890126		13	0
GHCND:USC00413591	GLEN ROSE 2 W TX US	200.9	32.23333	-97.8	19890127		53	0
GHCND:USC00413591	GLEN ROSE 2 W TX US	200.9	32.23333	-97.8	19890128		351	0
GHCND:USC00413591	GLEN ROSE 2 W TX US	200.9	32.23333	-97.8	19890129		10	0
GHCND:USC00413591	GLEN ROSE 2 W TX US	200.9	32.23333	-97.8	19890130		3	0
GHCND:USC00413591	GLEN ROSE 2 W TX US	200.9	32.23333	-97.8	19890131		0	0
GHCND:USC00413591	GLEN ROSE 2 W TX US	199.6	32.23333	-97.8	19890201		0	0
GHCND:USC00413591	GLEN ROSE 2 W TX US	199.6	32.23333	-97.8	19890202		0	0
GHCND:USC00413591	GLEN ROSE 2 W TX US	199.6	32.23333	-97.8	19890203		147	5
GHCND:USC00413591	GLEN ROSE 2 W TX US	199.6	32.23333	-97.8	19890204		0	0
GHCND:USC00413591	GLEN ROSE 2 W TX US	199.6	32.23333	-97.8	19890205		0	0
GHCND:USC00413591	GLEN ROSE 2 W TX US	199.6	32.23333	-97.8	19890206		0	0
GHCND:USC00413591	GLEN ROSE 2 W TX US	199.6	32.23333	-97.8	19890207		0	0
GHCND:USC00413591	GLEN ROSE 2 W TX US	199.6	32.23333	-97.8	19890208		0	0
GHCND:USC00413591	GLEN ROSE 2 W TX US	199.6	32.23333	-97.8	19890209		0	0
GHCND:USC00413591	GLEN ROSE 2 W TX US	199.6	32.23333	-97.8	19890210		0	0

STATION	STATION_NAME	ELEVATION	LATITUDE	LONGITUDE	DATE	PRCP	SNOW	SNWD
GHCND:USC00413591	GLEN ROSE 2 W TX US	199.6	32.23333	-97.8	19890211	0	0	0
GHCND:USC00413591	GLEN ROSE 2 W TX US	199.6	32.23333	-97.8	19890212	18	0	0
GHCND:USC00413591	GLEN ROSE 2 W TX US	199.6	32.23333	-97.8	19890213	20	0	0
GHCND:USC00413591	GLEN ROSE 2 W TX US	199.6	32.23333	-97.8	19890214	0	0	0
GHCND:USC00413591	GLEN ROSE 2 W TX US	199.6	32.23333	-97.8	19890215	81	0	0
GHCND:USC00413591	GLEN ROSE 2 W TX US	199.6	32.23333	-97.8	19890216	132	0	0
GHCND:USC00413591	GLEN ROSE 2 W TX US	199.6	32.23333	-97.8	19890217	396	0	0
GHCND:USC00413591	GLEN ROSE 2 W TX US	199.6	32.23333	-97.8	19890218	203	0	0
GHCND:USC00413591	GLEN ROSE 2 W TX US	199.6	32.23333	-97.8	19890219	5	0	0
GHCND:USC00413591	GLEN ROSE 2 W TX US	199.6	32.23333	-97.8	19890220	0	0	0
GHCND:USC00413591	GLEN ROSE 2 W TX US	199.6	32.23333	-97.8	19890221	0	0	0
GHCND:USC00413591	GLEN ROSE 2 W TX US	199.6	32.23333	-97.8	19890222	0	0	0
GHCND:USC00413591	GLEN ROSE 2 W TX US	199.6	32.23333	-97.8	19890223	0	0	0
GHCND:USC00413591	GLEN ROSE 2 W TX US	199.6	32.23333	-97.8	19890224	0	0	0
GHCND:USC00413591	GLEN ROSE 2 W TX US	199.6	32.23333	-97.8	19890225	0	0	0
GHCND:USC00413591	GLEN ROSE 2 W TX US	199.6	32.23333	-97.8	19890226	0	0	0
GHCND:USC00413591	GLEN ROSE 2 W TX US	199.6	32.23333	-97.8	19890227	0	0	0
GHCND:USC00413591	GLEN ROSE 2 W TX US	199.6	32.23333	-97.8	19890228	0	0	0
GHCND:USC00413591	GLEN ROSE 2 W TX US	199.6	32.23333	-97.8	19890301	0	0	0
GHCND:USC00413591	GLEN ROSE 2 W TX US	199.6	32.23333	-97.8	19890302	0	0	0
GHCND:USC00413591	GLEN ROSE 2 W TX US	199.6	32.23333	-97.8	19890303	0	0	0
GHCND:USC00413591	GLEN ROSE 2 W TX US	199.6	32.23333	-97.8	19890304	23	0	0
GHCND:USC00413591	GLEN ROSE 2 W TX US	199.6	32.23333	-97.8	19890305	66	33	25
GHCND:USC00413591	GLEN ROSE 2 W TX US	199.6	32.23333	-97.8	19890306	0	0	25
GHCND:USC00413591	GLEN ROSE 2 W TX US	199.6	32.23333	-97.8	19890307	0	0	0
GHCND:USC00413591	GLEN ROSE 2 W TX US	199.6	32.23333	-97.8	19890308	0	0	0
GHCND:USC00413591	GLEN ROSE 2 W TX US	199.6	32.23333	-97.8	19890309	0	0	0
GHCND:USC00413591	GLEN ROSE 2 W TX US	199.6	32.23333	-97.8	19890310	0	0	0
GHCND:USC00413591	GLEN ROSE 2 W TX US	199.6	32.23333	-97.8	19890311	0	0	0
GHCND:USC00413591	GLEN ROSE 2 W TX US	199.6	32.23333	-97.8	19890312	0	0	0
GHCND:USC00413591	GLEN ROSE 2 W TX US	199.6	32.23333	-97.8	19890313	0	0	0
GHCND:USC00413591	GLEN ROSE 2 W TX US	199.6	32.23333	-97.8	19890314	0	0	0
GHCND:USC00413591	GLEN ROSE 2 W TX US	199.6	32.23333	-97.8	19890315	0	0	0
GHCND:USC00413591	GLEN ROSE 2 W TX US	199.6	32.23333	-97.8	19890316	0	0	0
GHCND:USC00413591	GLEN ROSE 2 W TX US	199.6	32.23333	-97.8	19890317	0	0	0
GHCND:USC00413591	GLEN ROSE 2 W TX US	199.6	32.23333	-97.8	19890318	0	0	0
GHCND:USC00413591	GLEN ROSE 2 W TX US	199.6	32.23333	-97.8	19890319	0	0	0

STATION	STATION_NAME	ELEVATION	LATITUDE	LONGITUDE	DATE	PRCP	SNOW	SNWD
GHCND:USC00413591	GLEN ROSE 2 W TX US	199.6	32.23333	-97.8	19890320		0	0
GHCND:USC00413591	GLEN ROSE 2 W TX US	199.6	32.23333	-97.8	19890321		94	0
GHCND:USC00413591	GLEN ROSE 2 W TX US	199.6	32.23333	-97.8	19890322		33	0
GHCND:USC00413591	GLEN ROSE 2 W TX US	199.6	32.23333	-97.8	19890323		0	0
GHCND:USC00413591	GLEN ROSE 2 W TX US	199.6	32.23333	-97.8	19890324		0	0
GHCND:USC00413591	GLEN ROSE 2 W TX US	199.6	32.23333	-97.8	19890325		0	0
GHCND:USC00413591	GLEN ROSE 2 W TX US	199.6	32.23333	-97.8	19890326		0	0
GHCND:USC00413591	GLEN ROSE 2 W TX US	199.6	32.23333	-97.8	19890327		0	0
GHCND:USC00413591	GLEN ROSE 2 W TX US	199.6	32.23333	-97.8	19890328		1588	0
GHCND:USC00413591	GLEN ROSE 2 W TX US	199.6	32.23333	-97.8	19890329		97	0
GHCND:USC00413591	GLEN ROSE 2 W TX US	199.6	32.23333	-97.8	19890330		0	0
GHCND:USC00413591	GLEN ROSE 2 W TX US	199.6	32.23333	-97.8	19890331		0	0
GHCND:USC00413591	GLEN ROSE 2 W TX US	199.6	32.23333	-97.8	19890401		0	0
GHCND:USC00413591	GLEN ROSE 2 W TX US	199.6	32.23333	-97.8	19890402		0	0
GHCND:USC00413591	GLEN ROSE 2 W TX US	199.6	32.23333	-97.8	19890403		0	0
GHCND:USC00413591	GLEN ROSE 2 W TX US	199.6	32.23333	-97.8	19890404		0	0
GHCND:USC00413591	GLEN ROSE 2 W TX US	199.6	32.23333	-97.8	19890405		0	0
GHCND:USC00413591	GLEN ROSE 2 W TX US	199.6	32.23333	-97.8	19890406		0	0
GHCND:USC00413591	GLEN ROSE 2 W TX US	199.6	32.23333	-97.8	19890407		0	0
GHCND:USC00413591	GLEN ROSE 2 W TX US	199.6	32.23333	-97.8	19890408		0	0
GHCND:USC00413591	GLEN ROSE 2 W TX US	199.6	32.23333	-97.8	19890409		0	0
GHCND:USC00413591	GLEN ROSE 2 W TX US	199.6	32.23333	-97.8	19890410		0	0
GHCND:USC00413591	GLEN ROSE 2 W TX US	199.6	32.23333	-97.8	19890411		0	0
GHCND:USC00413591	GLEN ROSE 2 W TX US	199.6	32.23333	-97.8	19890412		0	0
GHCND:USC00413591	GLEN ROSE 2 W TX US	199.6	32.23333	-97.8	19890413		0	0
GHCND:USC00413591	GLEN ROSE 2 W TX US	199.6	32.23333	-97.8	19890414		704	0
GHCND:USC00413591	GLEN ROSE 2 W TX US	199.6	32.23333	-97.8	19890415		0	0
GHCND:USC00413591	GLEN ROSE 2 W TX US	199.6	32.23333	-97.8	19890416		0	0
GHCND:USC00413591	GLEN ROSE 2 W TX US	199.6	32.23333	-97.8	19890417		0	0
GHCND:USC00413591	GLEN ROSE 2 W TX US	199.6	32.23333	-97.8	19890418		0	0
GHCND:USC00413591	GLEN ROSE 2 W TX US	199.6	32.23333	-97.8	19890419		0	0
GHCND:USC00413591	GLEN ROSE 2 W TX US	199.6	32.23333	-97.8	19890420		0	0
GHCND:USC00413591	GLEN ROSE 2 W TX US	199.6	32.23333	-97.8	19890421		0	0
GHCND:USC00413591	GLEN ROSE 2 W TX US	199.6	32.23333	-97.8	19890422		0	0
GHCND:USC00413591	GLEN ROSE 2 W TX US	199.6	32.23333	-97.8	19890423		0	0
GHCND:USC00413591	GLEN ROSE 2 W TX US	199.6	32.23333	-97.8	19890424		0	0
GHCND:USC00413591	GLEN ROSE 2 W TX US	199.6	32.23333	-97.8	19890425		0	0



STATION	STATION_NAME	ELEVATION	LATITUDE	LONGITUDE	DATE	PRCP	SNOW	SNWD
GHCND:USC00413591	GLEN ROSE 2 W TX US	199.6	32.23333	-97.8	19890426	0	0	0
GHCND:USC00413591	GLEN ROSE 2 W TX US	199.6	32.23333	-97.8	19890427	0	0	0
GHCND:USC00413591	GLEN ROSE 2 W TX US	199.6	32.23333	-97.8	19890428	0	0	0
GHCND:USC00413591	GLEN ROSE 2 W TX US	199.6	32.23333	-97.8	19890429	0	0	0
GHCND:USC00413591	GLEN ROSE 2 W TX US	199.6	32.23333	-97.8	19890430	10	0	0
GHCND:USC00413591	GLEN ROSE 2 W TX US	199.6	32.23333	-97.8	19890501	74	0	0
GHCND:USC00413591	GLEN ROSE 2 W TX US	199.6	32.23333	-97.8	19890502	0	0	0
GHCND:USC00413591	GLEN ROSE 2 W TX US	199.6	32.23333	-97.8	19890503	183	0	0
GHCND:USC00413591	GLEN ROSE 2 W TX US	199.6	32.23333	-97.8	19890504	218	0	0
GHCND:USC00413591	GLEN ROSE 2 W TX US	199.6	32.23333	-97.8	19890505	452	0	0
GHCND:USC00413591	GLEN ROSE 2 W TX US	199.6	32.23333	-97.8	19890506	0	0	0
GHCND:USC00413591	GLEN ROSE 2 W TX US	199.6	32.23333	-97.8	19890507	107	0	0
GHCND:USC00413591	GLEN ROSE 2 W TX US	199.6	32.23333	-97.8	19890508	8	0	0
GHCND:USC00413591	GLEN ROSE 2 W TX US	199.6	32.23333	-97.8	19890509	0	0	0
GHCND:USC00413591	GLEN ROSE 2 W TX US	199.6	32.23333	-97.8	19890510	0	0	0
GHCND:USC00413591	GLEN ROSE 2 W TX US	199.6	32.23333	-97.8	19890511	0	0	0
GHCND:USC00413591	GLEN ROSE 2 W TX US	199.6	32.23333	-97.8	19890512	0	0	0
GHCND:USC00413591	GLEN ROSE 2 W TX US	199.6	32.23333	-97.8	19890513	180	0	0
GHCND:USC00413591	GLEN ROSE 2 W TX US	199.6	32.23333	-97.8	19890514	51	0	0
GHCND:USC00413591	GLEN ROSE 2 W TX US	199.6	32.23333	-97.8	19890515	0	0	0
GHCND:USC00413591	GLEN ROSE 2 W TX US	199.6	32.23333	-97.8	19890516	20	0	0
GHCND:USC00413591	GLEN ROSE 2 W TX US	199.6	32.23333	-97.8	19890517	1504	0	0
GHCND:USC00413591	GLEN ROSE 2 W TX US	199.6	32.23333	-97.8	19890518	99	0	0
GHCND:USC00413591	GLEN ROSE 2 W TX US	199.6	32.23333	-97.8	19890519	0	0	0
GHCND:USC00413591	GLEN ROSE 2 W TX US	199.6	32.23333	-97.8	19890520	0	0	0
GHCND:USC00413591	GLEN ROSE 2 W TX US	199.6	32.23333	-97.8	19890521	0	0	0
GHCND:USC00413591	GLEN ROSE 2 W TX US	199.6	32.23333	-97.8	19890522	0	0	0
GHCND:USC00413591	GLEN ROSE 2 W TX US	199.6	32.23333	-97.8	19890523	0	0	0
GHCND:USC00413591	GLEN ROSE 2 W TX US	199.6	32.23333	-97.8	19890524	0	0	0
GHCND:USC00413591	GLEN ROSE 2 W TX US	199.6	32.23333	-97.8	19890525	0	0	0
GHCND:USC00413591	GLEN ROSE 2 W TX US	199.6	32.23333	-97.8	19890526	0	0	0
GHCND:USC00413591	GLEN ROSE 2 W TX US	199.6	32.23333	-97.8	19890527	0	0	0
GHCND:USC00413591	GLEN ROSE 2 W TX US	199.6	32.23333	-97.8	19890528	0	0	0
GHCND:USC00413591	GLEN ROSE 2 W TX US	199.6	32.23333	-97.8	19890529	0	0	0
GHCND:USC00413591	GLEN ROSE 2 W TX US	199.6	32.23333	-97.8	19890530	0	0	0
GHCND:USC00413591	GLEN ROSE 2 W TX US	199.6	32.23333	-97.8	19890531	0	0	0
GHCND:USC00413591	GLEN ROSE 2 W TX US	199.6	32.23333	-97.8	19890601	0	0	0

STATION	STATION_NAME	ELEVATION	LATITUDE	LONGITUDE	DATE	PRCP	SNOW	SNWD
GHCND:USC00413591	GLEN ROSE 2 W TX US	199.6	32.23333	-97.8	19890602	0	0	0
GHCND:USC00413591	GLEN ROSE 2 W TX US	199.6	32.23333	-97.8	19890603	140	0	0
GHCND:USC00413591	GLEN ROSE 2 W TX US	199.6	32.23333	-97.8	19890604	279	0	0
GHCND:USC00413591	GLEN ROSE 2 W TX US	199.6	32.23333	-97.8	19890605	3	0	0
GHCND:USC00413591	GLEN ROSE 2 W TX US	199.6	32.23333	-97.8	19890606	0	0	0
GHCND:USC00413591	GLEN ROSE 2 W TX US	199.6	32.23333	-97.8	19890607	378	0	0
GHCND:USC00413591	GLEN ROSE 2 W TX US	199.6	32.23333	-97.8	19890608	41	0	0
GHCND:USC00413591	GLEN ROSE 2 W TX US	199.6	32.23333	-97.8	19890609	3	0	0
GHCND:USC00413591	GLEN ROSE 2 W TX US	199.6	32.23333	-97.8	19890610	5	0	0
GHCND:USC00413591	GLEN ROSE 2 W TX US	199.6	32.23333	-97.8	19890611	470	0	0
GHCND:USC00413591	GLEN ROSE 2 W TX US	199.6	32.23333	-97.8	19890612	30	0	0
GHCND:USC00413591	GLEN ROSE 2 W TX US	199.6	32.23333	-97.8	19890613	493	0	0
GHCND:USC00413591	GLEN ROSE 2 W TX US	199.6	32.23333	-97.8	19890614	701	0	0
GHCND:USC00413591	GLEN ROSE 2 W TX US	199.6	32.23333	-97.8	19890615	23	0	0
GHCND:USC00413591	GLEN ROSE 2 W TX US	199.6	32.23333	-97.8	19890616	0	0	0
GHCND:USC00413591	GLEN ROSE 2 W TX US	199.6	32.23333	-97.8	19890617	0	0	0
GHCND:USC00413591	GLEN ROSE 2 W TX US	199.6	32.23333	-97.8	19890618	0	0	0
GHCND:USC00413591	GLEN ROSE 2 W TX US	199.6	32.23333	-97.8	19890619	0	0	0
GHCND:USC00413591	GLEN ROSE 2 W TX US	199.6	32.23333	-97.8	19890620	0	0	0
GHCND:USC00413591	GLEN ROSE 2 W TX US	199.6	32.23333	-97.8	19890621	0	0	0
GHCND:USC00413591	GLEN ROSE 2 W TX US	199.6	32.23333	-97.8	19890622	0	0	0
GHCND:USC00413591	GLEN ROSE 2 W TX US	199.6	32.23333	-97.8	19890623	0	0	0
GHCND:USC00413591	GLEN ROSE 2 W TX US	199.6	32.23333	-97.8	19890624	0	0	0
GHCND:USC00413591	GLEN ROSE 2 W TX US	199.6	32.23333	-97.8	19890625	0	0	0
GHCND:USC00413591	GLEN ROSE 2 W TX US	199.6	32.23333	-97.8	19890626	30	0	0
GHCND:USC00413591	GLEN ROSE 2 W TX US	199.6	32.23333	-97.8	19890627	5	0	0
GHCND:USC00413591	GLEN ROSE 2 W TX US	199.6	32.23333	-97.8	19890628	0	0	0
GHCND:USC00413591	GLEN ROSE 2 W TX US	199.6	32.23333	-97.8	19890629	0	0	0
GHCND:USC00413591	GLEN ROSE 2 W TX US	199.6	32.23333	-97.8	19890630	0	0	0
GHCND:USC00413591	GLEN ROSE 2 W TX US	199.6	32.23333	-97.8	19890701	0	0	0
GHCND:USC00413591	GLEN ROSE 2 W TX US	199.6	32.23333	-97.8	19890702	0	0	0
GHCND:USC00413591	GLEN ROSE 2 W TX US	199.6	32.23333	-97.8	19890703	0	0	0
GHCND:USC00413591	GLEN ROSE 2 W TX US	199.6	32.23333	-97.8	19890704	0	0	0
GHCND:USC00413591	GLEN ROSE 2 W TX US	199.6	32.23333	-97.8	19890705	0	0	0
GHCND:USC00413591	GLEN ROSE 2 W TX US	199.6	32.23333	-97.8	19890706	0	0	0
GHCND:USC00413591	GLEN ROSE 2 W TX US	199.6	32.23333	-97.8	19890707	0	0	0
GHCND:USC00413591	GLEN ROSE 2 W TX US	199.6	32.23333	-97.8	19890708	0	0	0

STATION	STATION_NAME	ELEVATION	LATITUDE	LONGITUDE	DATE	PRCP	SNOW	SNWD
GHCND:USC00413591	GLEN ROSE 2 W TX US	199.6	32.23333	-97.8	19890709	0	0	0
GHCND:USC00413591	GLEN ROSE 2 W TX US	199.6	32.23333	-97.8	19890710	0	0	0
GHCND:USC00413591	GLEN ROSE 2 W TX US	199.6	32.23333	-97.8	19890711	0	0	0
GHCND:USC00413591	GLEN ROSE 2 W TX US	199.6	32.23333	-97.8	19890712	0	0	0
GHCND:USC00413591	GLEN ROSE 2 W TX US	199.6	32.23333	-97.8	19890713	0	0	0
GHCND:USC00413591	GLEN ROSE 2 W TX US	199.6	32.23333	-97.8	19890714	0	0	0
GHCND:USC00413591	GLEN ROSE 2 W TX US	199.6	32.23333	-97.8	19890715	0	0	0
GHCND:USC00413591	GLEN ROSE 2 W TX US	199.6	32.23333	-97.8	19890716	0	0	0
GHCND:USC00413591	GLEN ROSE 2 W TX US	199.6	32.23333	-97.8	19890717	0	0	0
GHCND:USC00413591	GLEN ROSE 2 W TX US	199.6	32.23333	-97.8	19890718	0	0	0
GHCND:USC00413591	GLEN ROSE 2 W TX US	199.6	32.23333	-97.8	19890719	0	0	0
GHCND:USC00413591	GLEN ROSE 2 W TX US	199.6	32.23333	-97.8	19890720	0	0	0
GHCND:USC00413591	GLEN ROSE 2 W TX US	199.6	32.23333	-97.8	19890721	0	0	0
GHCND:USC00413591	GLEN ROSE 2 W TX US	199.6	32.23333	-97.8	19890722	0	0	0
GHCND:USC00413591	GLEN ROSE 2 W TX US	199.6	32.23333	-97.8	19890723	0	0	0
GHCND:USC00413591	GLEN ROSE 2 W TX US	199.6	32.23333	-97.8	19890724	0	0	0
GHCND:USC00413591	GLEN ROSE 2 W TX US	199.6	32.23333	-97.8	19890725	0	0	0
GHCND:USC00413591	GLEN ROSE 2 W TX US	199.6	32.23333	-97.8	19890726	0	0	0
GHCND:USC00413591	GLEN ROSE 2 W TX US	199.6	32.23333	-97.8	19890727	0	0	0
GHCND:USC00413591	GLEN ROSE 2 W TX US	199.6	32.23333	-97.8	19890728	0	0	0
GHCND:USC00413591	GLEN ROSE 2 W TX US	199.6	32.23333	-97.8	19890729	5	0	0
GHCND:USC00413591	GLEN ROSE 2 W TX US	199.6	32.23333	-97.8	19890730	0	0	0
GHCND:USC00413591	GLEN ROSE 2 W TX US	199.6	32.23333	-97.8	19890731	0	0	0
GHCND:USC00413591	GLEN ROSE 2 W TX US	199.6	32.23333	-97.8	19890801	0	0	0
GHCND:USC00413591	GLEN ROSE 2 W TX US	199.6	32.23333	-97.8	19890802	114	0	0
GHCND:USC00413591	GLEN ROSE 2 W TX US	199.6	32.23333	-97.8	19890803	109	0	0
GHCND:USC00413591	GLEN ROSE 2 W TX US	199.6	32.23333	-97.8	19890804	0	0	0
GHCND:USC00413591	GLEN ROSE 2 W TX US	199.6	32.23333	-97.8	19890805	0	0	0
GHCND:USC00413591	GLEN ROSE 2 W TX US	199.6	32.23333	-97.8	19890806	0	0	0
GHCND:USC00413591	GLEN ROSE 2 W TX US	199.6	32.23333	-97.8	19890807	551	0	0
GHCND:USC00413591	GLEN ROSE 2 W TX US	199.6	32.23333	-97.8	19890808	180	0	0
GHCND:USC00413591	GLEN ROSE 2 W TX US	199.6	32.23333	-97.8	19890809	0	0	0
GHCND:USC00413591	GLEN ROSE 2 W TX US	199.6	32.23333	-97.8	19890810	0	0	0
GHCND:USC00413591	GLEN ROSE 2 W TX US	199.6	32.23333	-97.8	19890811	0	0	0
GHCND:USC00413591	GLEN ROSE 2 W TX US	199.6	32.23333	-97.8	19890812	0	0	0
GHCND:USC00413591	GLEN ROSE 2 W TX US	199.6	32.23333	-97.8	19890813	0	0	0
GHCND:USC00413591	GLEN ROSE 2 W TX US	199.6	32.23333	-97.8	19890814	0	0	0

STATION	STATION_NAME	ELEVATION	LATITUDE	LONGITUDE	DATE	PRCP	SNOW	SNWD	
GHCND:USC00413591	GLEN ROSE 2 W TX US	199.6	32.23333	-97.8	19890815		58	0	0
GHCND:USC00413591	GLEN ROSE 2 W TX US	199.6	32.23333	-97.8	19890816		0	0	0
GHCND:USC00413591	GLEN ROSE 2 W TX US	199.6	32.23333	-97.8	19890817		64	0	0
GHCND:USC00413591	GLEN ROSE 2 W TX US	199.6	32.23333	-97.8	19890818		0	0	0
GHCND:USC00413591	GLEN ROSE 2 W TX US	199.6	32.23333	-97.8	19890819		0	0	0
GHCND:USC00413591	GLEN ROSE 2 W TX US	199.6	32.23333	-97.8	19890820		0	0	0
GHCND:USC00413591	GLEN ROSE 2 W TX US	199.6	32.23333	-97.8	19890821		0	0	0
GHCND:USC00413591	GLEN ROSE 2 W TX US	199.6	32.23333	-97.8	19890822		0	0	0
GHCND:USC00413591	GLEN ROSE 2 W TX US	199.6	32.23333	-97.8	19890823		0	0	0
GHCND:USC00413591	GLEN ROSE 2 W TX US	199.6	32.23333	-97.8	19890824		0	0	0
GHCND:USC00413591	GLEN ROSE 2 W TX US	199.6	32.23333	-97.8	19890825		0	0	0
GHCND:USC00413591	GLEN ROSE 2 W TX US	199.6	32.23333	-97.8	19890826		0	0	0
GHCND:USC00413591	GLEN ROSE 2 W TX US	199.6	32.23333	-97.8	19890827		0	0	0
GHCND:USC00413591	GLEN ROSE 2 W TX US	199.6	32.23333	-97.8	19890828		0	0	0
GHCND:USC00413591	GLEN ROSE 2 W TX US	199.6	32.23333	-97.8	19890829		0	0	0
GHCND:USC00413591	GLEN ROSE 2 W TX US	199.6	32.23333	-97.8	19890830		0	0	0
GHCND:USC00413591	GLEN ROSE 2 W TX US	199.6	32.23333	-97.8	19890831		0	0	0
GHCND:USC00413591	GLEN ROSE 2 W TX US	199.6	32.23333	-97.8	19890901		0	0	0
GHCND:USC00413591	GLEN ROSE 2 W TX US	199.6	32.23333	-97.8	19890902		0	0	0
GHCND:USC00413591	GLEN ROSE 2 W TX US	199.6	32.23333	-97.8	19890903		0	0	0
GHCND:USC00413591	GLEN ROSE 2 W TX US	199.6	32.23333	-97.8	19890904		0	0	0
GHCND:USC00413591	GLEN ROSE 2 W TX US	199.6	32.23333	-97.8	19890905		0	0	0
GHCND:USC00413591	GLEN ROSE 2 W TX US	199.6	32.23333	-97.8	19890906		0	0	0
GHCND:USC00413591	GLEN ROSE 2 W TX US	199.6	32.23333	-97.8	19890907		0	0	0
GHCND:USC00413591	GLEN ROSE 2 W TX US	199.6	32.23333	-97.8	19890908		0	0	0
GHCND:USC00413591	GLEN ROSE 2 W TX US	199.6	32.23333	-97.8	19890909		0	0	0
GHCND:USC00413591	GLEN ROSE 2 W TX US	199.6	32.23333	-97.8	19890910		119	0	0
GHCND:USC00413591	GLEN ROSE 2 W TX US	199.6	32.23333	-97.8	19890911		0	0	0
GHCND:USC00413591	GLEN ROSE 2 W TX US	199.6	32.23333	-97.8	19890912		208	0	0
GHCND:USC00413591	GLEN ROSE 2 W TX US	199.6	32.23333	-97.8	19890913		264	0	0
GHCND:USC00413591	GLEN ROSE 2 W TX US	199.6	32.23333	-97.8	19890914		297	0	0
GHCND:USC00413591	GLEN ROSE 2 W TX US	199.6	32.23333	-97.8	19890915		0	0	0
GHCND:USC00413591	GLEN ROSE 2 W TX US	199.6	32.23333	-97.8	19890916		0	0	0
GHCND:USC00413591	GLEN ROSE 2 W TX US	199.6	32.23333	-97.8	19890917		0	0	0
GHCND:USC00413591	GLEN ROSE 2 W TX US	199.6	32.23333	-97.8	19890918		0	0	0
GHCND:USC00413591	GLEN ROSE 2 W TX US	199.6	32.23333	-97.8	19890919		0	0	0
GHCND:USC00413591	GLEN ROSE 2 W TX US	199.6	32.23333	-97.8	19890920		0	0	0

STATION	STATION_NAME	ELEVATION	LATITUDE	LONGITUDE	DATE	PRCP	SNOW	SNWD
GHCND:USC00413591	GLEN ROSE 2 W TX US	199.6	32.23333	-97.8	19890921		0	0
GHCND:USC00413591	GLEN ROSE 2 W TX US	199.6	32.23333	-97.8	19890922		0	0
GHCND:USC00413591	GLEN ROSE 2 W TX US	199.6	32.23333	-97.8	19890923		0	0
GHCND:USC00413591	GLEN ROSE 2 W TX US	199.6	32.23333	-97.8	19890924		0	0
GHCND:USC00413591	GLEN ROSE 2 W TX US	199.6	32.23333	-97.8	19890925		0	0
GHCND:USC00413591	GLEN ROSE 2 W TX US	199.6	32.23333	-97.8	19890926		0	0
GHCND:USC00413591	GLEN ROSE 2 W TX US	199.6	32.23333	-97.8	19890927		0	0
GHCND:USC00413591	GLEN ROSE 2 W TX US	199.6	32.23333	-97.8	19890928		0	0
GHCND:USC00413591	GLEN ROSE 2 W TX US	199.6	32.23333	-97.8	19890929		0	0
GHCND:USC00413591	GLEN ROSE 2 W TX US	199.6	32.23333	-97.8	19890930		0	0
GHCND:USC00413591	GLEN ROSE 2 W TX US	199.6	32.23333	-97.8	19891001		0	0
GHCND:USC00413591	GLEN ROSE 2 W TX US	199.6	32.23333	-97.8	19891002		0	0
GHCND:USC00413591	GLEN ROSE 2 W TX US	199.6	32.23333	-97.8	19891003		0	0
GHCND:USC00413591	GLEN ROSE 2 W TX US	199.6	32.23333	-97.8	19891004		0	0
GHCND:USC00413591	GLEN ROSE 2 W TX US	199.6	32.23333	-97.8	19891005		0	0
GHCND:USC00413591	GLEN ROSE 2 W TX US	199.6	32.23333	-97.8	19891006		0	0
GHCND:USC00413591	GLEN ROSE 2 W TX US	199.6	32.23333	-97.8	19891007		0	0
GHCND:USC00413591	GLEN ROSE 2 W TX US	199.6	32.23333	-97.8	19891008		0	0
GHCND:USC00413591	GLEN ROSE 2 W TX US	199.6	32.23333	-97.8	19891009		0	0
GHCND:USC00413591	GLEN ROSE 2 W TX US	199.6	32.23333	-97.8	19891010		0	0
GHCND:USC00413591	GLEN ROSE 2 W TX US	199.6	32.23333	-97.8	19891011		0	0
GHCND:USC00413591	GLEN ROSE 2 W TX US	199.6	32.23333	-97.8	19891012		0	0
GHCND:USC00413591	GLEN ROSE 2 W TX US	199.6	32.23333	-97.8	19891013		0	0
GHCND:USC00413591	GLEN ROSE 2 W TX US	199.6	32.23333	-97.8	19891014		0	0
GHCND:USC00413591	GLEN ROSE 2 W TX US	199.6	32.23333	-97.8	19891015		0	0
GHCND:USC00413591	GLEN ROSE 2 W TX US	199.6	32.23333	-97.8	19891016		0	0
GHCND:USC00413591	GLEN ROSE 2 W TX US	199.6	32.23333	-97.8	19891017		0	0
GHCND:USC00413591	GLEN ROSE 2 W TX US	199.6	32.23333	-97.8	19891018		69	0
GHCND:USC00413591	GLEN ROSE 2 W TX US	199.6	32.23333	-97.8	19891019		0	0
GHCND:USC00413591	GLEN ROSE 2 W TX US	199.6	32.23333	-97.8	19891020		0	0
GHCND:USC00413591	GLEN ROSE 2 W TX US	199.6	32.23333	-97.8	19891021		0	0
GHCND:USC00413591	GLEN ROSE 2 W TX US	199.6	32.23333	-97.8	19891022		0	0
GHCND:USC00413591	GLEN ROSE 2 W TX US	199.6	32.23333	-97.8	19891023		0	0
GHCND:USC00413591	GLEN ROSE 2 W TX US	199.6	32.23333	-97.8	19891024		0	0
GHCND:USC00413591	GLEN ROSE 2 W TX US	199.6	32.23333	-97.8	19891025		0	0
GHCND:USC00413591	GLEN ROSE 2 W TX US	199.6	32.23333	-97.8	19891026		0	0
GHCND:USC00413591	GLEN ROSE 2 W TX US	199.6	32.23333	-97.8	19891027		0	0

STATION	STATION_NAME	ELEVATION	LATITUDE	LONGITUDE	DATE	PRCP	SNOW	SNWD
GHCND:USC00413591	GLEN ROSE 2 W TX US	199.6	32.23333	-97.8	19891028		0	0
GHCND:USC00413591	GLEN ROSE 2 W TX US	199.6	32.23333	-97.8	19891029		0	0
GHCND:USC00413591	GLEN ROSE 2 W TX US	199.6	32.23333	-97.8	19891030		241	0
GHCND:USC00413591	GLEN ROSE 2 W TX US	199.6	32.23333	-97.8	19891031		5	0
GHCND:USC00413591	GLEN ROSE 2 W TX US	199.6	32.23333	-97.8	19891101		0	0
GHCND:USC00413591	GLEN ROSE 2 W TX US	199.6	32.23333	-97.8	19891102		0	0
GHCND:USC00413591	GLEN ROSE 2 W TX US	199.6	32.23333	-97.8	19891103		0	0
GHCND:USC00413591	GLEN ROSE 2 W TX US	199.6	32.23333	-97.8	19891104		0	0
GHCND:USC00413591	GLEN ROSE 2 W TX US	199.6	32.23333	-97.8	19891105		0	0
GHCND:USC00413591	GLEN ROSE 2 W TX US	199.6	32.23333	-97.8	19891106		0	0
GHCND:USC00413591	GLEN ROSE 2 W TX US	199.6	32.23333	-97.8	19891107		0	0
GHCND:USC00413591	GLEN ROSE 2 W TX US	199.6	32.23333	-97.8	19891108		0	0
GHCND:USC00413591	GLEN ROSE 2 W TX US	199.6	32.23333	-97.8	19891109		0	0
GHCND:USC00413591	GLEN ROSE 2 W TX US	199.6	32.23333	-97.8	19891110		0	0
GHCND:USC00413591	GLEN ROSE 2 W TX US	199.6	32.23333	-97.8	19891111		0	0
GHCND:USC00413591	GLEN ROSE 2 W TX US	199.6	32.23333	-97.8	19891112		0	0
GHCND:USC00413591	GLEN ROSE 2 W TX US	199.6	32.23333	-97.8	19891113		0	0
GHCND:USC00413591	GLEN ROSE 2 W TX US	199.6	32.23333	-97.8	19891114		0	0
GHCND:USC00413591	GLEN ROSE 2 W TX US	199.6	32.23333	-97.8	19891115		0	0
GHCND:USC00413591	GLEN ROSE 2 W TX US	199.6	32.23333	-97.8	19891116		0	0
GHCND:USC00413591	GLEN ROSE 2 W TX US	199.6	32.23333	-97.8	19891117		0	0
GHCND:USC00413591	GLEN ROSE 2 W TX US	199.6	32.23333	-97.8	19891118		0	0
GHCND:USC00413591	GLEN ROSE 2 W TX US	199.6	32.23333	-97.8	19891119		0	0
GHCND:USC00413591	GLEN ROSE 2 W TX US	199.6	32.23333	-97.8	19891120		0	0
GHCND:USC00413591	GLEN ROSE 2 W TX US	199.6	32.23333	-97.8	19891121		0	0
GHCND:USC00413591	GLEN ROSE 2 W TX US	199.6	32.23333	-97.8	19891122		130	0
GHCND:USC00413591	GLEN ROSE 2 W TX US	199.6	32.23333	-97.8	19891123		0	0
GHCND:USC00413591	GLEN ROSE 2 W TX US	199.6	32.23333	-97.8	19891124		0	0
GHCND:USC00413591	GLEN ROSE 2 W TX US	199.6	32.23333	-97.8	19891125		0	0
GHCND:USC00413591	GLEN ROSE 2 W TX US	199.6	32.23333	-97.8	19891126		0	0
GHCND:USC00413591	GLEN ROSE 2 W TX US	199.6	32.23333	-97.8	19891127		0	0
GHCND:USC00413591	GLEN ROSE 2 W TX US	199.6	32.23333	-97.8	19891128		0	0
GHCND:USC00413591	GLEN ROSE 2 W TX US	199.6	32.23333	-97.8	19891129		0	0
GHCND:USC00413591	GLEN ROSE 2 W TX US	199.6	32.23333	-97.8	19891130		0	0
GHCND:USC00413591	GLEN ROSE 2 W TX US	199.6	32.23333	-97.8	19891201		18	0
GHCND:USC00413591	GLEN ROSE 2 W TX US	199.6	32.23333	-97.8	19891202		5	0
GHCND:USC00413591	GLEN ROSE 2 W TX US	199.6	32.23333	-97.8	19891203		0	0

STATION	STATION_NAME	ELEVATION	LATITUDE	LONGITUDE	DATE	PRCP	SNOW	SNWD
GHCND:USC00413591	GLEN ROSE 2 W TX US	199.6	32.23333	-97.8	19891204	0	0	0
GHCND:USC00413591	GLEN ROSE 2 W TX US	199.6	32.23333	-97.8	19891205	0	0	0
GHCND:USC00413591	GLEN ROSE 2 W TX US	199.6	32.23333	-97.8	19891206	0	0	0
GHCND:USC00413591	GLEN ROSE 2 W TX US	199.6	32.23333	-97.8	19891207	0	0	0
GHCND:USC00413591	GLEN ROSE 2 W TX US	199.6	32.23333	-97.8	19891208	5	0	0
GHCND:USC00413591	GLEN ROSE 2 W TX US	199.6	32.23333	-97.8	19891209	0	0	0
GHCND:USC00413591	GLEN ROSE 2 W TX US	199.6	32.23333	-97.8	19891210	0	0	0
GHCND:USC00413591	GLEN ROSE 2 W TX US	199.6	32.23333	-97.8	19891211	0	0	0
GHCND:USC00413591	GLEN ROSE 2 W TX US	199.6	32.23333	-97.8	19891212	0	0	0
GHCND:USC00413591	GLEN ROSE 2 W TX US	199.6	32.23333	-97.8	19891213	0	0	0
GHCND:USC00413591	GLEN ROSE 2 W TX US	199.6	32.23333	-97.8	19891214	0	0	0
GHCND:USC00413591	GLEN ROSE 2 W TX US	199.6	32.23333	-97.8	19891215	0	0	0
GHCND:USC00413591	GLEN ROSE 2 W TX US	199.6	32.23333	-97.8	19891216	0	0	0
GHCND:USC00413591	GLEN ROSE 2 W TX US	199.6	32.23333	-97.8	19891217	0	0	0
GHCND:USC00413591	GLEN ROSE 2 W TX US	199.6	32.23333	-97.8	19891218	0	0	0
GHCND:USC00413591	GLEN ROSE 2 W TX US	199.6	32.23333	-97.8	19891219	3	0	0
GHCND:USC00413591	GLEN ROSE 2 W TX US	199.6	32.23333	-97.8	19891220	0	0	0
GHCND:USC00413591	GLEN ROSE 2 W TX US	199.6	32.23333	-97.8	19891221	0	0	0
GHCND:USC00413591	GLEN ROSE 2 W TX US	199.6	32.23333	-97.8	19891222	0	0	0
GHCND:USC00413591	GLEN ROSE 2 W TX US	199.6	32.23333	-97.8	19891223	0	0	0
GHCND:USC00413591	GLEN ROSE 2 W TX US	199.6	32.23333	-97.8	19891224	0	0	0
GHCND:USC00413591	GLEN ROSE 2 W TX US	199.6	32.23333	-97.8	19891225	0	0	0
GHCND:USC00413591	GLEN ROSE 2 W TX US	199.6	32.23333	-97.8	19891226	0	0	0
GHCND:USC00413591	GLEN ROSE 2 W TX US	199.6	32.23333	-97.8	19891227	0	0	0
GHCND:USC00413591	GLEN ROSE 2 W TX US	199.6	32.23333	-97.8	19891228	0	0	0
GHCND:USC00413591	GLEN ROSE 2 W TX US	199.6	32.23333	-97.8	19891229	5	0	0
GHCND:USC00413591	GLEN ROSE 2 W TX US	199.6	32.23333	-97.8	19891230	0	0	0
GHCND:USC00413591	GLEN ROSE 2 W TX US	199.6	32.23333	-97.8	19891231	99	0	0
GHCND:USC00413591	GLEN ROSE 2 W TX US	199.6	32.23333	-97.8	19900101	0	0	0
GHCND:USC00413591	GLEN ROSE 2 W TX US	199.6	32.23333	-97.8	19900102	0	0	0
GHCND:USC00413591	GLEN ROSE 2 W TX US	199.6	32.23333	-97.8	19900103	0	0	0
GHCND:USC00413591	GLEN ROSE 2 W TX US	199.6	32.23333	-97.8	19900104	18	0	0
GHCND:USC00413591	GLEN ROSE 2 W TX US	199.6	32.23333	-97.8	19900105	0	0	0
GHCND:USC00413591	GLEN ROSE 2 W TX US	199.6	32.23333	-97.8	19900106	13	0	0
GHCND:USC00413591	GLEN ROSE 2 W TX US	199.6	32.23333	-97.8	19900107	0	0	0
GHCND:USC00413591	GLEN ROSE 2 W TX US	199.6	32.23333	-97.8	19900108	0	0	0
GHCND:USC00413591	GLEN ROSE 2 W TX US	199.6	32.23333	-97.8	19900109	0	0	0

STATION	STATION_NAME	ELEVATION	LATITUDE	LONGITUDE	DATE	PRCP	SNOW	SNWD
GHCND:USC00413591	GLEN ROSE 2 W TX US	199.6	32.23333	-97.8	19900110	0	0	0
GHCND:USC00413591	GLEN ROSE 2 W TX US	199.6	32.23333	-97.8	19900111	0	0	0
GHCND:USC00413591	GLEN ROSE 2 W TX US	199.6	32.23333	-97.8	19900112	0	0	0
GHCND:USC00413591	GLEN ROSE 2 W TX US	199.6	32.23333	-97.8	19900113	0	0	0
GHCND:USC00413591	GLEN ROSE 2 W TX US	199.6	32.23333	-97.8	19900114	0	0	0
GHCND:USC00413591	GLEN ROSE 2 W TX US	199.6	32.23333	-97.8	19900115	0	0	0
GHCND:USC00413591	GLEN ROSE 2 W TX US	199.6	32.23333	-97.8	19900116	0	0	0
GHCND:USC00413591	GLEN ROSE 2 W TX US	199.6	32.23333	-97.8	19900117	97	0	0
GHCND:USC00413591	GLEN ROSE 2 W TX US	199.6	32.23333	-97.8	19900118	91	0	0
GHCND:USC00413591	GLEN ROSE 2 W TX US	199.6	32.23333	-97.8	19900119	483	0	0
GHCND:USC00413591	GLEN ROSE 2 W TX US	199.6	32.23333	-97.8	19900120	56	0	0
GHCND:USC00413591	GLEN ROSE 2 W TX US	199.6	32.23333	-97.8	19900121	0	0	0
GHCND:USC00413591	GLEN ROSE 2 W TX US	199.6	32.23333	-97.8	19900122	0	0	0
GHCND:USC00413591	GLEN ROSE 2 W TX US	199.6	32.23333	-97.8	19900123	0	0	0
GHCND:USC00413591	GLEN ROSE 2 W TX US	199.6	32.23333	-97.8	19900124	0	0	0
GHCND:USC00413591	GLEN ROSE 2 W TX US	199.6	32.23333	-97.8	19900125	0	0	0
GHCND:USC00413591	GLEN ROSE 2 W TX US	199.6	32.23333	-97.8	19900126	0	0	0
GHCND:USC00413591	GLEN ROSE 2 W TX US	199.6	32.23333	-97.8	19900127	0	0	0
GHCND:USC00413591	GLEN ROSE 2 W TX US	199.6	32.23333	-97.8	19900128	0	0	0
GHCND:USC00413591	GLEN ROSE 2 W TX US	199.6	32.23333	-97.8	19900129	36	0	0
GHCND:USC00413591	GLEN ROSE 2 W TX US	199.6	32.23333	-97.8	19900130	0	0	0
GHCND:USC00413591	GLEN ROSE 2 W TX US	199.6	32.23333	-97.8	19900131	0	0	0
GHCND:USC00413591	GLEN ROSE 2 W TX US	199.6	32.23333	-97.8	19900201	409	0	0
GHCND:USC00413591	GLEN ROSE 2 W TX US	199.6	32.23333	-97.8	19900202	61	0	0
GHCND:USC00413591	GLEN ROSE 2 W TX US	199.6	32.23333	-97.8	19900203	3	0	0
GHCND:USC00413591	GLEN ROSE 2 W TX US	199.6	32.23333	-97.8	19900204	0	0	0
GHCND:USC00413591	GLEN ROSE 2 W TX US	199.6	32.23333	-97.8	19900205	0	0	0
GHCND:USC00413591	GLEN ROSE 2 W TX US	199.6	32.23333	-97.8	19900206	0	0	0
GHCND:USC00413591	GLEN ROSE 2 W TX US	199.6	32.23333	-97.8	19900207	0	0	0
GHCND:USC00413591	GLEN ROSE 2 W TX US	199.6	32.23333	-97.8	19900208	0	0	0
GHCND:USC00413591	GLEN ROSE 2 W TX US	199.6	32.23333	-97.8	19900209	0	0	0
GHCND:USC00413591	GLEN ROSE 2 W TX US	199.6	32.23333	-97.8	19900210	127	0	0
GHCND:USC00413591	GLEN ROSE 2 W TX US	199.6	32.23333	-97.8	19900211	0	0	0
GHCND:USC00413591	GLEN ROSE 2 W TX US	199.6	32.23333	-97.8	19900212	0	0	0
GHCND:USC00413591	GLEN ROSE 2 W TX US	199.6	32.23333	-97.8	19900213	0	0	0
GHCND:USC00413591	GLEN ROSE 2 W TX US	199.6	32.23333	-97.8	19900214	0	0	0
GHCND:USC00413591	GLEN ROSE 2 W TX US	199.6	32.23333	-97.8	19900215	13	0	0



STATION	STATION_NAME	ELEVATION	LATITUDE	LONGITUDE	DATE	PRCP	SNOW	SNWD
GHCND:USC00413591	GLEN ROSE 2 W TX US	199.6	32.23333	-97.8	19900216	0	0	0
GHCND:USC00413591	GLEN ROSE 2 W TX US	199.6	32.23333	-97.8	19900217	0	0	0
GHCND:USC00413591	GLEN ROSE 2 W TX US	199.6	32.23333	-97.8	19900218	0	0	0
GHCND:USC00413591	GLEN ROSE 2 W TX US	199.6	32.23333	-97.8	19900219	0	0	0
GHCND:USC00413591	GLEN ROSE 2 W TX US	199.6	32.23333	-97.8	19900220	3	0	0
GHCND:USC00413591	GLEN ROSE 2 W TX US	199.6	32.23333	-97.8	19900221	152	0	0
GHCND:USC00413591	GLEN ROSE 2 W TX US	199.6	32.23333	-97.8	19900222	140	0	0
GHCND:USC00413591	GLEN ROSE 2 W TX US	199.6	32.23333	-97.8	19900223	3	0	0
GHCND:USC00413591	GLEN ROSE 2 W TX US	199.6	32.23333	-97.8	19900224	0	0	0
GHCND:USC00413591	GLEN ROSE 2 W TX US	199.6	32.23333	-97.8	19900225	0	0	0
GHCND:USC00413591	GLEN ROSE 2 W TX US	199.6	32.23333	-97.8	19900226	0	0	0
GHCND:USC00413591	GLEN ROSE 2 W TX US	199.6	32.23333	-97.8	19900227	0	0	0
GHCND:USC00413591	GLEN ROSE 2 W TX US	199.6	32.23333	-97.8	19900228	81	0	0
GHCND:USC00413591	GLEN ROSE 2 W TX US	199.6	32.23333	-97.8	19900301	8	0	0
GHCND:USC00413591	GLEN ROSE 2 W TX US	199.6	32.23333	-97.8	19900302	0	0	0
GHCND:USC00413591	GLEN ROSE 2 W TX US	199.6	32.23333	-97.8	19900303	0	0	0
GHCND:USC00413591	GLEN ROSE 2 W TX US	199.6	32.23333	-97.8	19900304	0	0	0
GHCND:USC00413591	GLEN ROSE 2 W TX US	199.6	32.23333	-97.8	19900305	0	0	0
GHCND:USC00413591	GLEN ROSE 2 W TX US	199.6	32.23333	-97.8	19900306	0	0	0
GHCND:USC00413591	GLEN ROSE 2 W TX US	199.6	32.23333	-97.8	19900307	107	0	0
GHCND:USC00413591	GLEN ROSE 2 W TX US	199.6	32.23333	-97.8	19900308	30	0	0
GHCND:USC00413591	GLEN ROSE 2 W TX US	199.6	32.23333	-97.8	19900309	0	0	0
GHCND:USC00413591	GLEN ROSE 2 W TX US	199.6	32.23333	-97.8	19900310	0	0	0
GHCND:USC00413591	GLEN ROSE 2 W TX US	199.6	32.23333	-97.8	19900311	724	0	0
GHCND:USC00413591	GLEN ROSE 2 W TX US	199.6	32.23333	-97.8	19900312	89	0	0
GHCND:USC00413591	GLEN ROSE 2 W TX US	199.6	32.23333	-97.8	19900313	0	0	0
GHCND:USC00413591	GLEN ROSE 2 W TX US	199.6	32.23333	-97.8	19900314	0	0	0
GHCND:USC00413591	GLEN ROSE 2 W TX US	199.6	32.23333	-97.8	19900315	89	0	0
GHCND:USC00413591	GLEN ROSE 2 W TX US	199.6	32.23333	-97.8	19900316	0	0	0
GHCND:USC00413591	GLEN ROSE 2 W TX US	199.6	32.23333	-97.8	19900317	0	0	0
GHCND:USC00413591	GLEN ROSE 2 W TX US	199.6	32.23333	-97.8	19900318	0	0	0
GHCND:USC00413591	GLEN ROSE 2 W TX US	199.6	32.23333	-97.8	19900319	0	0	0
GHCND:USC00413591	GLEN ROSE 2 W TX US	199.6	32.23333	-97.8	19900320	0	0	0
GHCND:USC00413591	GLEN ROSE 2 W TX US	199.6	32.23333	-97.8	19900321	0	0	0
GHCND:USC00413591	GLEN ROSE 2 W TX US	199.6	32.23333	-97.8	19900322	0	0	0
GHCND:USC00413591	GLEN ROSE 2 W TX US	199.6	32.23333	-97.8	19900323	0	0	0
GHCND:USC00413591	GLEN ROSE 2 W TX US	199.6	32.23333	-97.8	19900324	0	0	0

STATION	STATION_NAME	ELEVATION	LATITUDE	LONGITUDE	DATE	PRCP	SNOW	SNWD
GHCND:USC00413591	GLEN ROSE 2 W TX US	199.6	32.23333	-97.8	19900325		23	0
GHCND:USC00413591	GLEN ROSE 2 W TX US	199.6	32.23333	-97.8	19900326		41	0
GHCND:USC00413591	GLEN ROSE 2 W TX US	199.6	32.23333	-97.8	19900327		0	0
GHCND:USC00413591	GLEN ROSE 2 W TX US	199.6	32.23333	-97.8	19900328		109	0
GHCND:USC00413591	GLEN ROSE 2 W TX US	199.6	32.23333	-97.8	19900329		8	0
GHCND:USC00413591	GLEN ROSE 2 W TX US	199.6	32.23333	-97.8	19900330		30	0
GHCND:USC00413591	GLEN ROSE 2 W TX US	199.6	32.23333	-97.8	19900331		13	0
GHCND:USC00413591	GLEN ROSE 2 W TX US	199.6	32.23333	-97.8	19900401		0	0
GHCND:USC00413591	GLEN ROSE 2 W TX US	199.6	32.23333	-97.8	19900402		30	0
GHCND:USC00413591	GLEN ROSE 2 W TX US	199.6	32.23333	-97.8	19900403		0	0
GHCND:USC00413591	GLEN ROSE 2 W TX US	199.6	32.23333	-97.8	19900404		0	0
GHCND:USC00413591	GLEN ROSE 2 W TX US	199.6	32.23333	-97.8	19900405		0	0
GHCND:USC00413591	GLEN ROSE 2 W TX US	199.6	32.23333	-97.8	19900406		185	0
GHCND:USC00413591	GLEN ROSE 2 W TX US	199.6	32.23333	-97.8	19900407		0	0
GHCND:USC00413591	GLEN ROSE 2 W TX US	199.6	32.23333	-97.8	19900408		0	0
GHCND:USC00413591	GLEN ROSE 2 W TX US	199.6	32.23333	-97.8	19900409		0	0
GHCND:USC00413591	GLEN ROSE 2 W TX US	199.6	32.23333	-97.8	19900410		0	0
GHCND:USC00413591	GLEN ROSE 2 W TX US	199.6	32.23333	-97.8	19900411		0	0
GHCND:USC00413591	GLEN ROSE 2 W TX US	199.6	32.23333	-97.8	19900412		0	0
GHCND:USC00413591	GLEN ROSE 2 W TX US	199.6	32.23333	-97.8	19900413		0	0
GHCND:USC00413591	GLEN ROSE 2 W TX US	199.6	32.23333	-97.8	19900414		211	0
GHCND:USC00413591	GLEN ROSE 2 W TX US	199.6	32.23333	-97.8	19900415		0	0
GHCND:USC00413591	GLEN ROSE 2 W TX US	199.6	32.23333	-97.8	19900416		0	0
GHCND:USC00413591	GLEN ROSE 2 W TX US	199.6	32.23333	-97.8	19900417		28	0
GHCND:USC00413591	GLEN ROSE 2 W TX US	199.6	32.23333	-97.8	19900418		3	0
GHCND:USC00413591	GLEN ROSE 2 W TX US	199.6	32.23333	-97.8	19900419		25	0
GHCND:USC00413591	GLEN ROSE 2 W TX US	199.6	32.23333	-97.8	19900420		30	0
GHCND:USC00413591	GLEN ROSE 2 W TX US	199.6	32.23333	-97.8	19900421		140	0
GHCND:USC00413591	GLEN ROSE 2 W TX US	199.6	32.23333	-97.8	19900422		0	0
GHCND:USC00413591	GLEN ROSE 2 W TX US	199.6	32.23333	-97.8	19900423		0	0
GHCND:USC00413591	GLEN ROSE 2 W TX US	199.6	32.23333	-97.8	19900424		0	0
GHCND:USC00413591	GLEN ROSE 2 W TX US	199.6	32.23333	-97.8	19900425		0	0
GHCND:USC00413591	GLEN ROSE 2 W TX US	199.6	32.23333	-97.8	19900426		874	0
GHCND:USC00413591	GLEN ROSE 2 W TX US	199.6	32.23333	-97.8	19900427		0	0
GHCND:USC00413591	GLEN ROSE 2 W TX US	199.6	32.23333	-97.8	19900428		0	0
GHCND:USC00413591	GLEN ROSE 2 W TX US	199.6	32.23333	-97.8	19900429		0	0
GHCND:USC00413591	GLEN ROSE 2 W TX US	199.6	32.23333	-97.8	19900430		0	0

STATION	STATION_NAME	ELEVATION	LATITUDE	LONGITUDE	DATE	PRCP	SNOW	SNWD
GHCND:USC00413591	GLEN ROSE 2 W TX US	199.6	32.23333	-97.8	19900501	0	0	0
GHCND:USC00413591	GLEN ROSE 2 W TX US	199.6	32.23333	-97.8	19900502	638	0	0
GHCND:USC00413591	GLEN ROSE 2 W TX US	199.6	32.23333	-97.8	19900503	455	0	0
GHCND:USC00413591	GLEN ROSE 2 W TX US	199.6	32.23333	-97.8	19900504	3	0	0
GHCND:USC00413591	GLEN ROSE 2 W TX US	199.6	32.23333	-97.8	19900505	0	0	0
GHCND:USC00413591	GLEN ROSE 2 W TX US	199.6	32.23333	-97.8	19900506	0	0	0
GHCND:USC00413591	GLEN ROSE 2 W TX US	199.6	32.23333	-97.8	19900507	0	0	0
GHCND:USC00413591	GLEN ROSE 2 W TX US	199.6	32.23333	-97.8	19900508	0	0	0
GHCND:USC00413591	GLEN ROSE 2 W TX US	199.6	32.23333	-97.8	19900509	0	0	0
GHCND:USC00413591	GLEN ROSE 2 W TX US	199.6	32.23333	-97.8	19900510	0	0	0
GHCND:USC00413591	GLEN ROSE 2 W TX US	199.6	32.23333	-97.8	19900511	13	0	0
GHCND:USC00413591	GLEN ROSE 2 W TX US	199.6	32.23333	-97.8	19900512	140	0	0
GHCND:USC00413591	GLEN ROSE 2 W TX US	199.6	32.23333	-97.8	19900513	0	0	0
GHCND:USC00413591	GLEN ROSE 2 W TX US	199.6	32.23333	-97.8	19900514	0	0	0
GHCND:USC00413591	GLEN ROSE 2 W TX US	199.6	32.23333	-97.8	19900515	0	0	0
GHCND:USC00413591	GLEN ROSE 2 W TX US	199.6	32.23333	-97.8	19900516	20	0	0
GHCND:USC00413591	GLEN ROSE 2 W TX US	199.6	32.23333	-97.8	19900517	0	0	0
GHCND:USC00413591	GLEN ROSE 2 W TX US	199.6	32.23333	-97.8	19900518	13	0	0
GHCND:USC00413591	GLEN ROSE 2 W TX US	199.6	32.23333	-97.8	19900519	0	0	0
GHCND:USC00413591	GLEN ROSE 2 W TX US	199.6	32.23333	-97.8	19900520	0	0	0
GHCND:USC00413591	GLEN ROSE 2 W TX US	199.6	32.23333	-97.8	19900521	33	0	0
GHCND:USC00413591	GLEN ROSE 2 W TX US	199.6	32.23333	-97.8	19900522	0	0	0
GHCND:USC00413591	GLEN ROSE 2 W TX US	199.6	32.23333	-97.8	19900523	0	0	0
GHCND:USC00413591	GLEN ROSE 2 W TX US	199.6	32.23333	-97.8	19900524	0	0	0
GHCND:USC00413591	GLEN ROSE 2 W TX US	199.6	32.23333	-97.8	19900525	0	0	0
GHCND:USC00413591	GLEN ROSE 2 W TX US	199.6	32.23333	-97.8	19900526	0	0	0
GHCND:USC00413591	GLEN ROSE 2 W TX US	199.6	32.23333	-97.8	19900527	157	0	0
GHCND:USC00413591	GLEN ROSE 2 W TX US	199.6	32.23333	-97.8	19900528	170	0	0
GHCND:USC00413591	GLEN ROSE 2 W TX US	199.6	32.23333	-97.8	19900529	3	0	0
GHCND:USC00413591	GLEN ROSE 2 W TX US	199.6	32.23333	-97.8	19900530	630	0	0
GHCND:USC00413591	GLEN ROSE 2 W TX US	199.6	32.23333	-97.8	19900531	10	0	0
GHCND:USC00413591	GLEN ROSE 2 W TX US	199.6	32.23333	-97.8	19900601	28	0	0
GHCND:USC00413591	GLEN ROSE 2 W TX US	199.6	32.23333	-97.8	19900602	5	0	0
GHCND:USC00413591	GLEN ROSE 2 W TX US	199.6	32.23333	-97.8	19900603	0	0	0
GHCND:USC00413591	GLEN ROSE 2 W TX US	199.6	32.23333	-97.8	19900604	292	0	0
GHCND:USC00413591	GLEN ROSE 2 W TX US	199.6	32.23333	-97.8	19900605	0	0	0
GHCND:USC00413591	GLEN ROSE 2 W TX US	199.6	32.23333	-97.8	19900606	0	0	0

STATION	STATION_NAME	ELEVATION	LATITUDE	LONGITUDE	DATE	PRCP	SNOW	SNWD
GHCND:USC00413591	GLEN ROSE 2 W TX US	199.6	32.23333	-97.8	19900607	0	0	0
GHCND:USC00413591	GLEN ROSE 2 W TX US	199.6	32.23333	-97.8	19900608	0	0	0
GHCND:USC00413591	GLEN ROSE 2 W TX US	199.6	32.23333	-97.8	19900609	0	0	0
GHCND:USC00413591	GLEN ROSE 2 W TX US	199.6	32.23333	-97.8	19900610	0	0	0
GHCND:USC00413591	GLEN ROSE 2 W TX US	199.6	32.23333	-97.8	19900611	0	0	0
GHCND:USC00413591	GLEN ROSE 2 W TX US	199.6	32.23333	-97.8	19900612	0	0	0
GHCND:USC00413591	GLEN ROSE 2 W TX US	199.6	32.23333	-97.8	19900613	0	0	0
GHCND:USC00413591	GLEN ROSE 2 W TX US	199.6	32.23333	-97.8	19900614	0	0	0
GHCND:USC00413591	GLEN ROSE 2 W TX US	199.6	32.23333	-97.8	19900615	0	0	0
GHCND:USC00413591	GLEN ROSE 2 W TX US	199.6	32.23333	-97.8	19900616	0	0	0
GHCND:USC00413591	GLEN ROSE 2 W TX US	199.6	32.23333	-97.8	19900617	0	0	0
GHCND:USC00413591	GLEN ROSE 2 W TX US	199.6	32.23333	-97.8	19900618	0	0	0
GHCND:USC00413591	GLEN ROSE 2 W TX US	199.6	32.23333	-97.8	19900619	0	0	0
GHCND:USC00413591	GLEN ROSE 2 W TX US	199.6	32.23333	-97.8	19900620	0	0	0
GHCND:USC00413591	GLEN ROSE 2 W TX US	199.6	32.23333	-97.8	19900621	0	0	0
GHCND:USC00413591	GLEN ROSE 2 W TX US	199.6	32.23333	-97.8	19900622	0	0	0
GHCND:USC00413591	GLEN ROSE 2 W TX US	199.6	32.23333	-97.8	19900623	0	0	0
GHCND:USC00413591	GLEN ROSE 2 W TX US	199.6	32.23333	-97.8	19900624	612	0	0
GHCND:USC00413591	GLEN ROSE 2 W TX US	199.6	32.23333	-97.8	19900625	18	0	0
GHCND:USC00413591	GLEN ROSE 2 W TX US	199.6	32.23333	-97.8	19900626	0	0	0
GHCND:USC00413591	GLEN ROSE 2 W TX US	199.6	32.23333	-97.8	19900627	0	0	0
GHCND:USC00413591	GLEN ROSE 2 W TX US	199.6	32.23333	-97.8	19900628	0	0	0
GHCND:USC00413591	GLEN ROSE 2 W TX US	199.6	32.23333	-97.8	19900629	0	0	0
GHCND:USC00413591	GLEN ROSE 2 W TX US	199.6	32.23333	-97.8	19900630	0	0	0
GHCND:USC00413591	GLEN ROSE 2 W TX US	199.6	32.23333	-97.8	19900701	0	0	0
GHCND:USC00413591	GLEN ROSE 2 W TX US	199.6	32.23333	-97.8	19900702	0	0	0
GHCND:USC00413591	GLEN ROSE 2 W TX US	199.6	32.23333	-97.8	19900703	0	0	0
GHCND:USC00413591	GLEN ROSE 2 W TX US	199.6	32.23333	-97.8	19900704	0	0	0
GHCND:USC00413591	GLEN ROSE 2 W TX US	199.6	32.23333	-97.8	19900705	0	0	0
GHCND:USC00413591	GLEN ROSE 2 W TX US	199.6	32.23333	-97.8	19900706	0	0	0
GHCND:USC00413591	GLEN ROSE 2 W TX US	199.6	32.23333	-97.8	19900707	0	0	0
GHCND:USC00413591	GLEN ROSE 2 W TX US	199.6	32.23333	-97.8	19900708	0	0	0
GHCND:USC00413591	GLEN ROSE 2 W TX US	199.6	32.23333	-97.8	19900709	0	0	0
GHCND:USC00413591	GLEN ROSE 2 W TX US	199.6	32.23333	-97.8	19900710	0	0	0
GHCND:USC00413591	GLEN ROSE 2 W TX US	199.6	32.23333	-97.8	19900711	0	0	0
GHCND:USC00413591	GLEN ROSE 2 W TX US	199.6	32.23333	-97.8	19900712	0	0	0
GHCND:USC00413591	GLEN ROSE 2 W TX US	199.6	32.23333	-97.8	19900713	0	0	0

STATION	STATION_NAME	ELEVATION	LATITUDE	LONGITUDE	DATE	PRCP	SNOW	SNWD
GHCND:USC00413591	GLEN ROSE 2 W TX US	199.6	32.23333	-97.8	19900714	0	0	0
GHCND:USC00413591	GLEN ROSE 2 W TX US	199.6	32.23333	-97.8	19900715	0	0	0
GHCND:USC00413591	GLEN ROSE 2 W TX US	199.6	32.23333	-97.8	19900716	13	0	0
GHCND:USC00413591	GLEN ROSE 2 W TX US	199.6	32.23333	-97.8	19900717	38	0	0
GHCND:USC00413591	GLEN ROSE 2 W TX US	199.6	32.23333	-97.8	19900718	28	0	0
GHCND:USC00413591	GLEN ROSE 2 W TX US	199.6	32.23333	-97.8	19900719	3	0	0
GHCND:USC00413591	GLEN ROSE 2 W TX US	199.6	32.23333	-97.8	19900720	15	0	0
GHCND:USC00413591	GLEN ROSE 2 W TX US	199.6	32.23333	-97.8	19900721	0	0	0
GHCND:USC00413591	GLEN ROSE 2 W TX US	199.6	32.23333	-97.8	19900722	0	0	0
GHCND:USC00413591	GLEN ROSE 2 W TX US	199.6	32.23333	-97.8	19900723	109	0	0
GHCND:USC00413591	GLEN ROSE 2 W TX US	199.6	32.23333	-97.8	19900724	25	0	0
GHCND:USC00413591	GLEN ROSE 2 W TX US	199.6	32.23333	-97.8	19900725	38	0	0
GHCND:USC00413591	GLEN ROSE 2 W TX US	199.6	32.23333	-97.8	19900726	0	0	0
GHCND:USC00413591	GLEN ROSE 2 W TX US	199.6	32.23333	-97.8	19900727	0	0	0
GHCND:USC00413591	GLEN ROSE 2 W TX US	199.6	32.23333	-97.8	19900728	0	0	0
GHCND:USC00413591	GLEN ROSE 2 W TX US	199.6	32.23333	-97.8	19900729	0	0	0
GHCND:USC00413591	GLEN ROSE 2 W TX US	199.6	32.23333	-97.8	19900730	0	0	0
GHCND:USC00413591	GLEN ROSE 2 W TX US	199.6	32.23333	-97.8	19900731	335	0	0
GHCND:USC00413591	GLEN ROSE 2 W TX US	199.6	32.23333	-97.8	19900801	3	0	0
GHCND:USC00413591	GLEN ROSE 2 W TX US	199.6	32.23333	-97.8	19900802	43	0	0
GHCND:USC00413591	GLEN ROSE 2 W TX US	199.6	32.23333	-97.8	19900803	0	0	0
GHCND:USC00413591	GLEN ROSE 2 W TX US	199.6	32.23333	-97.8	19900804	836	0	0
GHCND:USC00413591	GLEN ROSE 2 W TX US	199.6	32.23333	-97.8	19900805	320	0	0
GHCND:USC00413591	GLEN ROSE 2 W TX US	199.6	32.23333	-97.8	19900806	0	0	0
GHCND:USC00413591	GLEN ROSE 2 W TX US	199.6	32.23333	-97.8	19900807	0	0	0
GHCND:USC00413591	GLEN ROSE 2 W TX US	199.6	32.23333	-97.8	19900808	0	0	0
GHCND:USC00413591	GLEN ROSE 2 W TX US	199.6	32.23333	-97.8	19900809	0	0	0
GHCND:USC00413591	GLEN ROSE 2 W TX US	199.6	32.23333	-97.8	19900810	0	0	0
GHCND:USC00413591	GLEN ROSE 2 W TX US	199.6	32.23333	-97.8	19900811	0	0	0
GHCND:USC00413591	GLEN ROSE 2 W TX US	199.6	32.23333	-97.8	19900812	0	0	0
GHCND:USC00413591	GLEN ROSE 2 W TX US	199.6	32.23333	-97.8	19900813	0	0	0
GHCND:USC00413591	GLEN ROSE 2 W TX US	199.6	32.23333	-97.8	19900814	0	0	0
GHCND:USC00413591	GLEN ROSE 2 W TX US	199.6	32.23333	-97.8	19900815	0	0	0
GHCND:USC00413591	GLEN ROSE 2 W TX US	199.6	32.23333	-97.8	19900816	0	0	0
GHCND:USC00413591	GLEN ROSE 2 W TX US	199.6	32.23333	-97.8	19900817	0	0	0
GHCND:USC00413591	GLEN ROSE 2 W TX US	199.6	32.23333	-97.8	19900818	64	0	0
GHCND:USC00413591	GLEN ROSE 2 W TX US	199.6	32.23333	-97.8	19900819	0	0	0

STATION	STATION_NAME	ELEVATION	LATITUDE	LONGITUDE	DATE	PRCP	SNOW	SNWD
GHCND:USC00413591	GLEN ROSE 2 W TX US	199.6	32.23333	-97.8	19900820	0	0	0
GHCND:USC00413591	GLEN ROSE 2 W TX US	199.6	32.23333	-97.8	19900821	0	0	0
GHCND:USC00413591	GLEN ROSE 2 W TX US	199.6	32.23333	-97.8	19900822	0	0	0
GHCND:USC00413591	GLEN ROSE 2 W TX US	199.6	32.23333	-97.8	19900823	0	0	0
GHCND:USC00413591	GLEN ROSE 2 W TX US	199.6	32.23333	-97.8	19900824	0	0	0
GHCND:USC00413591	GLEN ROSE 2 W TX US	199.6	32.23333	-97.8	19900825	0	0	0
GHCND:USC00413591	GLEN ROSE 2 W TX US	199.6	32.23333	-97.8	19900826	0	0	0
GHCND:USC00413591	GLEN ROSE 2 W TX US	199.6	32.23333	-97.8	19900827	0	0	0
GHCND:USC00413591	GLEN ROSE 2 W TX US	199.6	32.23333	-97.8	19900828	0	0	0
GHCND:USC00413591	GLEN ROSE 2 W TX US	199.6	32.23333	-97.8	19900829	0	0	0
GHCND:USC00413591	GLEN ROSE 2 W TX US	199.6	32.23333	-97.8	19900830	0	0	0
GHCND:USC00413591	GLEN ROSE 2 W TX US	199.6	32.23333	-97.8	19900831	0	0	0
GHCND:USC00413591	GLEN ROSE 2 W TX US	199.6	32.23333	-97.8	19900901	0	0	0
GHCND:USC00413591	GLEN ROSE 2 W TX US	199.6	32.23333	-97.8	19900902	112	0	0
GHCND:USC00413591	GLEN ROSE 2 W TX US	199.6	32.23333	-97.8	19900903	0	0	0
GHCND:USC00413591	GLEN ROSE 2 W TX US	199.6	32.23333	-97.8	19900904	0	0	0
GHCND:USC00413591	GLEN ROSE 2 W TX US	199.6	32.23333	-97.8	19900905	0	0	0
GHCND:USC00413591	GLEN ROSE 2 W TX US	199.6	32.23333	-97.8	19900906	0	0	0
GHCND:USC00413591	GLEN ROSE 2 W TX US	199.6	32.23333	-97.8	19900907	0	0	0
GHCND:USC00413591	GLEN ROSE 2 W TX US	199.6	32.23333	-97.8	19900908	165	0	0
GHCND:USC00413591	GLEN ROSE 2 W TX US	199.6	32.23333	-97.8	19900909	30	0	0
GHCND:USC00413591	GLEN ROSE 2 W TX US	199.6	32.23333	-97.8	19900910	0	0	0
GHCND:USC00413591	GLEN ROSE 2 W TX US	199.6	32.23333	-97.8	19900911	0	0	0
GHCND:USC00413591	GLEN ROSE 2 W TX US	199.6	32.23333	-97.8	19900912	0	0	0
GHCND:USC00413591	GLEN ROSE 2 W TX US	199.6	32.23333	-97.8	19900913	0	0	0
GHCND:USC00413591	GLEN ROSE 2 W TX US	199.6	32.23333	-97.8	19900914	0	0	0
GHCND:USC00413591	GLEN ROSE 2 W TX US	199.6	32.23333	-97.8	19900915	0	0	0
GHCND:USC00413591	GLEN ROSE 2 W TX US	199.6	32.23333	-97.8	19900916	0	0	0
GHCND:USC00413591	GLEN ROSE 2 W TX US	199.6	32.23333	-97.8	19900917	25	0	0
GHCND:USC00413591	GLEN ROSE 2 W TX US	199.6	32.23333	-97.8	19900918	0	0	0
GHCND:USC00413591	GLEN ROSE 2 W TX US	199.6	32.23333	-97.8	19900919	0	0	0
GHCND:USC00413591	GLEN ROSE 2 W TX US	199.6	32.23333	-97.8	19900920	5	0	0
GHCND:USC00413591	GLEN ROSE 2 W TX US	199.6	32.23333	-97.8	19900921	211	0	0
GHCND:USC00413591	GLEN ROSE 2 W TX US	199.6	32.23333	-97.8	19900922	79	0	0
GHCND:USC00413591	GLEN ROSE 2 W TX US	199.6	32.23333	-97.8	19900923	28	0	0
GHCND:USC00413591	GLEN ROSE 2 W TX US	199.6	32.23333	-97.8	19900924	0	0	0
GHCND:USC00413591	GLEN ROSE 2 W TX US	199.6	32.23333	-97.8	19900925	0	0	0

STATION	STATION_NAME	ELEVATION	LATITUDE	LONGITUDE	DATE	PRCP	SNOW	SNWD
GHCND:USC00413591	GLEN ROSE 2 W TX US	199.6	32.23333	-97.8	19900926	0	0	0
GHCND:USC00413591	GLEN ROSE 2 W TX US	199.6	32.23333	-97.8	19900927	0	0	0
GHCND:USC00413591	GLEN ROSE 2 W TX US	199.6	32.23333	-97.8	19900928	0	0	0
GHCND:USC00413591	GLEN ROSE 2 W TX US	199.6	32.23333	-97.8	19900929	0	0	0
GHCND:USC00413591	GLEN ROSE 2 W TX US	199.6	32.23333	-97.8	19900930	0	0	0
GHCND:USC00413591	GLEN ROSE 2 W TX US	199.6	32.23333	-97.8	19901001	0	0	0
GHCND:USC00413591	GLEN ROSE 2 W TX US	199.6	32.23333	-97.8	19901002	0	0	0
GHCND:USC00413591	GLEN ROSE 2 W TX US	199.6	32.23333	-97.8	19901003	86	0	0
GHCND:USC00413591	GLEN ROSE 2 W TX US	199.6	32.23333	-97.8	19901004	25	0	0
GHCND:USC00413591	GLEN ROSE 2 W TX US	199.6	32.23333	-97.8	19901005	0	0	0
GHCND:USC00413591	GLEN ROSE 2 W TX US	199.6	32.23333	-97.8	19901006	0	0	0
GHCND:USC00413591	GLEN ROSE 2 W TX US	199.6	32.23333	-97.8	19901007	0	0	0
GHCND:USC00413591	GLEN ROSE 2 W TX US	199.6	32.23333	-97.8	19901008	0	0	0
GHCND:USC00413591	GLEN ROSE 2 W TX US	199.6	32.23333	-97.8	19901009	437	0	0
GHCND:USC00413591	GLEN ROSE 2 W TX US	199.6	32.23333	-97.8	19901010	0	0	0
GHCND:USC00413591	GLEN ROSE 2 W TX US	199.6	32.23333	-97.8	19901011	0	0	0
GHCND:USC00413591	GLEN ROSE 2 W TX US	199.6	32.23333	-97.8	19901012	0	0	0
GHCND:USC00413591	GLEN ROSE 2 W TX US	199.6	32.23333	-97.8	19901013	0	0	0
GHCND:USC00413591	GLEN ROSE 2 W TX US	199.6	32.23333	-97.8	19901014	0	0	0
GHCND:USC00413591	GLEN ROSE 2 W TX US	199.6	32.23333	-97.8	19901015	0	0	0
GHCND:USC00413591	GLEN ROSE 2 W TX US	199.6	32.23333	-97.8	19901016	0	0	0
GHCND:USC00413591	GLEN ROSE 2 W TX US	199.6	32.23333	-97.8	19901017	0	0	0
GHCND:USC00413591	GLEN ROSE 2 W TX US	199.6	32.23333	-97.8	19901018	124	0	0
GHCND:USC00413591	GLEN ROSE 2 W TX US	199.6	32.23333	-97.8	19901019	0	0	0
GHCND:USC00413591	GLEN ROSE 2 W TX US	199.6	32.23333	-97.8	19901020	0	0	0
GHCND:USC00413591	GLEN ROSE 2 W TX US	199.6	32.23333	-97.8	19901021	79	0	0
GHCND:USC00413591	GLEN ROSE 2 W TX US	199.6	32.23333	-97.8	19901022	0	0	0
GHCND:USC00413591	GLEN ROSE 2 W TX US	199.6	32.23333	-97.8	19901023	0	0	0
GHCND:USC00413591	GLEN ROSE 2 W TX US	199.6	32.23333	-97.8	19901024	0	0	0
GHCND:USC00413591	GLEN ROSE 2 W TX US	199.6	32.23333	-97.8	19901025	0	0	0
GHCND:USC00413591	GLEN ROSE 2 W TX US	199.6	32.23333	-97.8	19901026	0	0	0
GHCND:USC00413591	GLEN ROSE 2 W TX US	199.6	32.23333	-97.8	19901027	0	0	0
GHCND:USC00413591	GLEN ROSE 2 W TX US	199.6	32.23333	-97.8	19901028	0	0	0
GHCND:USC00413591	GLEN ROSE 2 W TX US	199.6	32.23333	-97.8	19901029	0	0	0
GHCND:USC00413591	GLEN ROSE 2 W TX US	199.6	32.23333	-97.8	19901030	0	0	0
GHCND:USC00413591	GLEN ROSE 2 W TX US	199.6	32.23333	-97.8	19901031	0	0	0
GHCND:USC00413591	GLEN ROSE 2 W TX US	199.6	32.23333	-97.8	19901101	0	0	0

STATION	STATION_NAME	ELEVATION	LATITUDE	LONGITUDE	DATE	PRCP	SNOW	SNWD
GHCND:USC00413591	GLEN ROSE 2 W TX US	199.6	32.23333	-97.8	19901102	0	0	0
GHCND:USC00413591	GLEN ROSE 2 W TX US	199.6	32.23333	-97.8	19901103	66	0	0
GHCND:USC00413591	GLEN ROSE 2 W TX US	199.6	32.23333	-97.8	19901104	203	0	0
GHCND:USC00413591	GLEN ROSE 2 W TX US	199.6	32.23333	-97.8	19901105	8	0	0
GHCND:USC00413591	GLEN ROSE 2 W TX US	199.6	32.23333	-97.8	19901106	0	0	0
GHCND:USC00413591	GLEN ROSE 2 W TX US	199.6	32.23333	-97.8	19901107	0	0	0
GHCND:USC00413591	GLEN ROSE 2 W TX US	199.6	32.23333	-97.8	19901108	409	0	0
GHCND:USC00413591	GLEN ROSE 2 W TX US	199.6	32.23333	-97.8	19901109	48	0	0
GHCND:USC00413591	GLEN ROSE 2 W TX US	199.6	32.23333	-97.8	19901110	0	0	0
GHCND:USC00413591	GLEN ROSE 2 W TX US	199.6	32.23333	-97.8	19901111	0	0	0
GHCND:USC00413591	GLEN ROSE 2 W TX US	199.6	32.23333	-97.8	19901112	0	0	0
GHCND:USC00413591	GLEN ROSE 2 W TX US	199.6	32.23333	-97.8	19901113	0	0	0
GHCND:USC00413591	GLEN ROSE 2 W TX US	199.6	32.23333	-97.8	19901114	0	0	0
GHCND:USC00413591	GLEN ROSE 2 W TX US	199.6	32.23333	-97.8	19901115	0	0	0
GHCND:USC00413591	GLEN ROSE 2 W TX US	199.6	32.23333	-97.8	19901116	0	0	0
GHCND:USC00413591	GLEN ROSE 2 W TX US	199.6	32.23333	-97.8	19901117	0	0	0
GHCND:USC00413591	GLEN ROSE 2 W TX US	199.6	32.23333	-97.8	19901118	0	0	0
GHCND:USC00413591	GLEN ROSE 2 W TX US	199.6	32.23333	-97.8	19901119	0	0	0
GHCND:USC00413591	GLEN ROSE 2 W TX US	199.6	32.23333	-97.8	19901120	0	0	0
GHCND:USC00413591	GLEN ROSE 2 W TX US	199.6	32.23333	-97.8	19901121	5	0	0
GHCND:USC00413591	GLEN ROSE 2 W TX US	199.6	32.23333	-97.8	19901122	117	0	0
GHCND:USC00413591	GLEN ROSE 2 W TX US	199.6	32.23333	-97.8	19901123	18	0	0
GHCND:USC00413591	GLEN ROSE 2 W TX US	199.6	32.23333	-97.8	19901124	0	0	0
GHCND:USC00413591	GLEN ROSE 2 W TX US	199.6	32.23333	-97.8	19901125	0	0	0
GHCND:USC00413591	GLEN ROSE 2 W TX US	199.6	32.23333	-97.8	19901126	0	0	0
GHCND:USC00413591	GLEN ROSE 2 W TX US	199.6	32.23333	-97.8	19901127	8	0	0
GHCND:USC00413591	GLEN ROSE 2 W TX US	199.6	32.23333	-97.8	19901128	10	0	0
GHCND:USC00413591	GLEN ROSE 2 W TX US	199.6	32.23333	-97.8	19901129	0	0	0
GHCND:USC00413591	GLEN ROSE 2 W TX US	199.6	32.23333	-97.8	19901130	0	0	0
GHCND:USC00413591	GLEN ROSE 2 W TX US	199.6	32.23333	-97.8	19901201	0	0	0
GHCND:USC00413591	GLEN ROSE 2 W TX US	199.6	32.23333	-97.8	19901202	0	0	0
GHCND:USC00413591	GLEN ROSE 2 W TX US	199.6	32.23333	-97.8	19901203	69	0	0
GHCND:USC00413591	GLEN ROSE 2 W TX US	199.6	32.23333	-97.8	19901204	0	0	0
GHCND:USC00413591	GLEN ROSE 2 W TX US	199.6	32.23333	-97.8	19901205	0	0	0
GHCND:USC00413591	GLEN ROSE 2 W TX US	199.6	32.23333	-97.8	19901206	0	0	0
GHCND:USC00413591	GLEN ROSE 2 W TX US	199.6	32.23333	-97.8	19901207	0	0	0
GHCND:USC00413591	GLEN ROSE 2 W TX US	199.6	32.23333	-97.8	19901208	0	0	0



STATION	STATION_NAME	ELEVATION	LATITUDE	LONGITUDE	DATE	PRCP	SNOW	SNWD
GHCND:USC00413591	GLEN ROSE 2 W TX US	199.6	32.23333	-97.8	19901209	0	0	0
GHCND:USC00413591	GLEN ROSE 2 W TX US	199.6	32.23333	-97.8	19901210	0	0	0
GHCND:USC00413591	GLEN ROSE 2 W TX US	199.6	32.23333	-97.8	19901211	0	0	0
GHCND:USC00413591	GLEN ROSE 2 W TX US	199.6	32.23333	-97.8	19901212	0	0	0
GHCND:USC00413591	GLEN ROSE 2 W TX US	199.6	32.23333	-97.8	19901213	0	0	0
GHCND:USC00413591	GLEN ROSE 2 W TX US	199.6	32.23333	-97.8	19901214	0	0	0
GHCND:USC00413591	GLEN ROSE 2 W TX US	199.6	32.23333	-97.8	19901215	0	0	0
GHCND:USC00413591	GLEN ROSE 2 W TX US	199.6	32.23333	-97.8	19901216	13	0	0
GHCND:USC00413591	GLEN ROSE 2 W TX US	199.6	32.23333	-97.8	19901217	8	0	0
GHCND:USC00413591	GLEN ROSE 2 W TX US	199.6	32.23333	-97.8	19901218	38	0	0
GHCND:USC00413591	GLEN ROSE 2 W TX US	199.6	32.23333	-97.8	19901219	0	0	0
GHCND:USC00413591	GLEN ROSE 2 W TX US	199.6	32.23333	-97.8	19901220	0	0	0
GHCND:USC00413591	GLEN ROSE 2 W TX US	199.6	32.23333	-97.8	19901221	0	0	0
GHCND:USC00413591	GLEN ROSE 2 W TX US	199.6	32.23333	-97.8	19901222	5	25	25
GHCND:USC00413591	GLEN ROSE 2 W TX US	199.6	32.23333	-97.8	19901223	0	0	0
GHCND:USC00413591	GLEN ROSE 2 W TX US	199.6	32.23333	-97.8	19901224	0	0	0
GHCND:USC00413591	GLEN ROSE 2 W TX US	199.6	32.23333	-97.8	19901225	0	0	0
GHCND:USC00413591	GLEN ROSE 2 W TX US	199.6	32.23333	-97.8	19901226	5	0	0
GHCND:USC00413591	GLEN ROSE 2 W TX US	199.6	32.23333	-97.8	19901227	46	0	0
GHCND:USC00413591	GLEN ROSE 2 W TX US	199.6	32.23333	-97.8	19901228	0	0	0
GHCND:USC00413591	GLEN ROSE 2 W TX US	199.6	32.23333	-97.8	19901229	41	0	0
GHCND:USC00413591	GLEN ROSE 2 W TX US	199.6	32.23333	-97.8	19901230	5	9999	9999
GHCND:USC00413591	GLEN ROSE 2 W TX US	199.6	32.23333	-97.8	19901231	0	0	0
GHCND:USC00413591	GLEN ROSE 2 W TX US	199.6	32.23333	-97.8	19910101	0	0	0
GHCND:USC00413591	GLEN ROSE 2 W TX US	199.6	32.23333	-97.8	19910102	0	0	0
GHCND:USC00413591	GLEN ROSE 2 W TX US	199.6	32.23333	-97.8	19910103	5	0	0
GHCND:USC00413591	GLEN ROSE 2 W TX US	199.6	32.23333	-97.8	19910104	25	0	0
GHCND:USC00413591	GLEN ROSE 2 W TX US	199.6	32.23333	-97.8	19910105	20	0	0
GHCND:USC00413591	GLEN ROSE 2 W TX US	199.6	32.23333	-97.8	19910106	46	0	0
GHCND:USC00413591	GLEN ROSE 2 W TX US	199.6	32.23333	-97.8	19910107	25	0	0
GHCND:USC00413591	GLEN ROSE 2 W TX US	199.6	32.23333	-97.8	19910108	0	0	0
GHCND:USC00413591	GLEN ROSE 2 W TX US	199.6	32.23333	-97.8	19910109	183	0	0
GHCND:USC00413591	GLEN ROSE 2 W TX US	199.6	32.23333	-97.8	19910110	124	0	0
GHCND:USC00413591	GLEN ROSE 2 W TX US	199.6	32.23333	-97.8	19910111	8	0	0
GHCND:USC00413591	GLEN ROSE 2 W TX US	199.6	32.23333	-97.8	19910112	0	0	0
GHCND:USC00413591	GLEN ROSE 2 W TX US	199.6	32.23333	-97.8	19910113	0	0	0
GHCND:USC00413591	GLEN ROSE 2 W TX US	199.6	32.23333	-97.8	19910114	0	0	0

STATION	STATION_NAME	ELEVATION	LATITUDE	LONGITUDE	DATE	PRCP	SNOW	SNWD
GHCND:USC00413591	GLEN ROSE 2 W TX US	199.6	32.23333	-97.8	19910115		18	0
GHCND:USC00413591	GLEN ROSE 2 W TX US	199.6	32.23333	-97.8	19910116		0	0
GHCND:USC00413591	GLEN ROSE 2 W TX US	199.6	32.23333	-97.8	19910117		0	0
GHCND:USC00413591	GLEN ROSE 2 W TX US	199.6	32.23333	-97.8	19910118		320	0
GHCND:USC00413591	GLEN ROSE 2 W TX US	199.6	32.23333	-97.8	19910119		53	0
GHCND:USC00413591	GLEN ROSE 2 W TX US	199.6	32.23333	-97.8	19910120		0	0
GHCND:USC00413591	GLEN ROSE 2 W TX US	199.6	32.23333	-97.8	19910121		0	0
GHCND:USC00413591	GLEN ROSE 2 W TX US	199.6	32.23333	-97.8	19910122		0	0
GHCND:USC00413591	GLEN ROSE 2 W TX US	199.6	32.23333	-97.8	19910123		0	0
GHCND:USC00413591	GLEN ROSE 2 W TX US	199.6	32.23333	-97.8	19910124		48	0
GHCND:USC00413591	GLEN ROSE 2 W TX US	199.6	32.23333	-97.8	19910125		0	0
GHCND:USC00413591	GLEN ROSE 2 W TX US	199.6	32.23333	-97.8	19910126		0	0
GHCND:USC00413591	GLEN ROSE 2 W TX US	199.6	32.23333	-97.8	19910127		0	0
GHCND:USC00413591	GLEN ROSE 2 W TX US	199.6	32.23333	-97.8	19910128		0	0
GHCND:USC00413591	GLEN ROSE 2 W TX US	199.6	32.23333	-97.8	19910129		0	0
GHCND:USC00413591	GLEN ROSE 2 W TX US	199.6	32.23333	-97.8	19910130		64	13
GHCND:USC00413591	GLEN ROSE 2 W TX US	199.6	32.23333	-97.8	19910131		0	0
GHCND:USC00413591	GLEN ROSE 2 W TX US	199.6	32.23333	-97.8	19910201		0	0
GHCND:USC00413591	GLEN ROSE 2 W TX US	199.6	32.23333	-97.8	19910202		0	0
GHCND:USC00413591	GLEN ROSE 2 W TX US	199.6	32.23333	-97.8	19910203		0	0
GHCND:USC00413591	GLEN ROSE 2 W TX US	199.6	32.23333	-97.8	19910204		0	0
GHCND:USC00413591	GLEN ROSE 2 W TX US	199.6	32.23333	-97.8	19910205		15	0
GHCND:USC00413591	GLEN ROSE 2 W TX US	199.6	32.23333	-97.8	19910206		5	0
GHCND:USC00413591	GLEN ROSE 2 W TX US	199.6	32.23333	-97.8	19910207		0	0
GHCND:USC00413591	GLEN ROSE 2 W TX US	199.6	32.23333	-97.8	19910208		0	0
GHCND:USC00413591	GLEN ROSE 2 W TX US	199.6	32.23333	-97.8	19910209		0	0
GHCND:USC00413591	GLEN ROSE 2 W TX US	199.6	32.23333	-97.8	19910210		0	0
GHCND:USC00413591	GLEN ROSE 2 W TX US	199.6	32.23333	-97.8	19910211		0	0
GHCND:USC00413591	GLEN ROSE 2 W TX US	199.6	32.23333	-97.8	19910212		20	0
GHCND:USC00413591	GLEN ROSE 2 W TX US	199.6	32.23333	-97.8	19910213		5	0
GHCND:USC00413591	GLEN ROSE 2 W TX US	199.6	32.23333	-97.8	19910214		0	0
GHCND:USC00413591	GLEN ROSE 2 W TX US	199.6	32.23333	-97.8	19910215		0	0
GHCND:USC00413591	GLEN ROSE 2 W TX US	199.6	32.23333	-97.8	19910216		0	0
GHCND:USC00413591	GLEN ROSE 2 W TX US	199.6	32.23333	-97.8	19910217		0	0
GHCND:USC00413591	GLEN ROSE 2 W TX US	199.6	32.23333	-97.8	19910218		20	0
GHCND:USC00413591	GLEN ROSE 2 W TX US	199.6	32.23333	-97.8	19910219		0	0
GHCND:USC00413591	GLEN ROSE 2 W TX US	199.6	32.23333	-97.8	19910220		0	0
GHCND:USC00413591	GLEN ROSE 2 W TX US	199.6	32.23333	-97.8	19910220		0	0

STATION	STATION_NAME	ELEVATION	LATITUDE	LONGITUDE	DATE	PRCP	SNOW	SNWD	
GHCND:USC00413591	GLEN ROSE 2 W TX US	199.6	32.23333	-97.8	19910221		64	0	0
GHCND:USC00413591	GLEN ROSE 2 W TX US	199.6	32.23333	-97.8	19910222		64	0	0
GHCND:USC00413591	GLEN ROSE 2 W TX US	199.6	32.23333	-97.8	19910223		0	0	0
GHCND:USC00413591	GLEN ROSE 2 W TX US	199.6	32.23333	-97.8	19910224		0	0	0
GHCND:USC00413591	GLEN ROSE 2 W TX US	199.6	32.23333	-97.8	19910225		0	0	0
GHCND:USC00413591	GLEN ROSE 2 W TX US	199.6	32.23333	-97.8	19910226		0	0	0
GHCND:USC00413591	GLEN ROSE 2 W TX US	199.6	32.23333	-97.8	19910227		0	0	0
GHCND:USC00413591	GLEN ROSE 2 W TX US	199.6	32.23333	-97.8	19910228		0	0	0
GHCND:USC00413591	GLEN ROSE 2 W TX US	199.6	32.23333	-97.8	19910301		48	0	0
GHCND:USC00413591	GLEN ROSE 2 W TX US	199.6	32.23333	-97.8	19910302		0	0	0
GHCND:USC00413591	GLEN ROSE 2 W TX US	199.6	32.23333	-97.8	19910303		0	0	0
GHCND:USC00413591	GLEN ROSE 2 W TX US	199.6	32.23333	-97.8	19910304		0	0	0
GHCND:USC00413591	GLEN ROSE 2 W TX US	199.6	32.23333	-97.8	19910305		0	0	0
GHCND:USC00413591	GLEN ROSE 2 W TX US	199.6	32.23333	-97.8	19910306		0	0	0
GHCND:USC00413591	GLEN ROSE 2 W TX US	199.6	32.23333	-97.8	19910307		0	0	0
GHCND:USC00413591	GLEN ROSE 2 W TX US	199.6	32.23333	-97.8	19910308		0	0	0
GHCND:USC00413591	GLEN ROSE 2 W TX US	199.6	32.23333	-97.8	19910309		0	0	0
GHCND:USC00413591	GLEN ROSE 2 W TX US	199.6	32.23333	-97.8	19910310		0	0	0
GHCND:USC00413591	GLEN ROSE 2 W TX US	199.6	32.23333	-97.8	19910311		0	0	0
GHCND:USC00413591	GLEN ROSE 2 W TX US	199.6	32.23333	-97.8	19910312		0	0	0
GHCND:USC00413591	GLEN ROSE 2 W TX US	199.6	32.23333	-97.8	19910313		0	0	0
GHCND:USC00413591	GLEN ROSE 2 W TX US	199.6	32.23333	-97.8	19910314		0	0	0
GHCND:USC00413591	GLEN ROSE 2 W TX US	199.6	32.23333	-97.8	19910315		0	0	0
GHCND:USC00413591	GLEN ROSE 2 W TX US	199.6	32.23333	-97.8	19910316		13	0	0
GHCND:USC00413591	GLEN ROSE 2 W TX US	199.6	32.23333	-97.8	19910317		13	0	0
GHCND:USC00413591	GLEN ROSE 2 W TX US	199.6	32.23333	-97.8	19910318		0	0	0
GHCND:USC00413591	GLEN ROSE 2 W TX US	199.6	32.23333	-97.8	19910319		0	0	0
GHCND:USC00413591	GLEN ROSE 2 W TX US	199.6	32.23333	-97.8	19910320		0	0	0
GHCND:USC00413591	GLEN ROSE 2 W TX US	199.6	32.23333	-97.8	19910321		0	0	0
GHCND:USC00413591	GLEN ROSE 2 W TX US	199.6	32.23333	-97.8	19910322		0	0	0
GHCND:USC00413591	GLEN ROSE 2 W TX US	199.6	32.23333	-97.8	19910323		0	0	0
GHCND:USC00413591	GLEN ROSE 2 W TX US	199.6	32.23333	-97.8	19910324		0	0	0
GHCND:USC00413591	GLEN ROSE 2 W TX US	199.6	32.23333	-97.8	19910325		0	0	0
GHCND:USC00413591	GLEN ROSE 2 W TX US	199.6	32.23333	-97.8	19910326		0	0	0
GHCND:USC00413591	GLEN ROSE 2 W TX US	199.6	32.23333	-97.8	19910327		107	0	0
GHCND:USC00413591	GLEN ROSE 2 W TX US	199.6	32.23333	-97.8	19910328		5	0	0
GHCND:USC00413591	GLEN ROSE 2 W TX US	199.6	32.23333	-97.8	19910329		0	0	0

STATION	STATION_NAME	ELEVATION	LATITUDE	LONGITUDE	DATE	PRCP	SNOW	SNWD
GHCND:USC00413591	GLEN ROSE 2 W TX US	199.6	32.23333	-97.8	19910330	0	0	0
GHCND:USC00413591	GLEN ROSE 2 W TX US	199.6	32.23333	-97.8	19910331	0	0	0
GHCND:USC00413591	GLEN ROSE 2 W TX US	199.6	32.23333	-97.8	19910401	0	0	0
GHCND:USC00413591	GLEN ROSE 2 W TX US	199.6	32.23333	-97.8	19910402	0	0	0
GHCND:USC00413591	GLEN ROSE 2 W TX US	199.6	32.23333	-97.8	19910403	0	0	0
GHCND:USC00413591	GLEN ROSE 2 W TX US	199.6	32.23333	-97.8	19910404	0	0	0
GHCND:USC00413591	GLEN ROSE 2 W TX US	199.6	32.23333	-97.8	19910405	0	0	0
GHCND:USC00413591	GLEN ROSE 2 W TX US	199.6	32.23333	-97.8	19910406	0	0	0
GHCND:USC00413591	GLEN ROSE 2 W TX US	199.6	32.23333	-97.8	19910407	0	0	0
GHCND:USC00413591	GLEN ROSE 2 W TX US	199.6	32.23333	-97.8	19910408	0	0	0
GHCND:USC00413591	GLEN ROSE 2 W TX US	199.6	32.23333	-97.8	19910409	0	0	0
GHCND:USC00413591	GLEN ROSE 2 W TX US	199.6	32.23333	-97.8	19910410	0	0	0
GHCND:USC00413591	GLEN ROSE 2 W TX US	199.6	32.23333	-97.8	19910411	0	0	0
GHCND:USC00413591	GLEN ROSE 2 W TX US	199.6	32.23333	-97.8	19910412	33	0	0
GHCND:USC00413591	GLEN ROSE 2 W TX US	199.6	32.23333	-97.8	19910413	0	0	0
GHCND:USC00413591	GLEN ROSE 2 W TX US	199.6	32.23333	-97.8	19910414	447	0	0
GHCND:USC00413591	GLEN ROSE 2 W TX US	199.6	32.23333	-97.8	19910415	0	0	0
GHCND:USC00413591	GLEN ROSE 2 W TX US	199.6	32.23333	-97.8	19910416	0	0	0
GHCND:USC00413591	GLEN ROSE 2 W TX US	199.6	32.23333	-97.8	19910417	0	0	0
GHCND:USC00413591	GLEN ROSE 2 W TX US	199.6	32.23333	-97.8	19910418	150	0	0
GHCND:USC00413591	GLEN ROSE 2 W TX US	199.6	32.23333	-97.8	19910419	0	0	0
GHCND:USC00413591	GLEN ROSE 2 W TX US	199.6	32.23333	-97.8	19910420	0	0	0
GHCND:USC00413591	GLEN ROSE 2 W TX US	199.6	32.23333	-97.8	19910421	0	0	0
GHCND:USC00413591	GLEN ROSE 2 W TX US	199.6	32.23333	-97.8	19910422	0	0	0
GHCND:USC00413591	GLEN ROSE 2 W TX US	199.6	32.23333	-97.8	19910423	0	0	0
GHCND:USC00413591	GLEN ROSE 2 W TX US	199.6	32.23333	-97.8	19910424	0	0	0
GHCND:USC00413591	GLEN ROSE 2 W TX US	199.6	32.23333	-97.8	19910425	178	0	0
GHCND:USC00413591	GLEN ROSE 2 W TX US	199.6	32.23333	-97.8	19910426	0	0	0
GHCND:USC00413591	GLEN ROSE 2 W TX US	199.6	32.23333	-97.8	19910427	0	0	0
GHCND:USC00413591	GLEN ROSE 2 W TX US	199.6	32.23333	-97.8	19910428	0	0	0
GHCND:USC00413591	GLEN ROSE 2 W TX US	199.6	32.23333	-97.8	19910429	43	0	0
GHCND:USC00413591	GLEN ROSE 2 W TX US	199.6	32.23333	-97.8	19910430	0	0	0
GHCND:USC00413591	GLEN ROSE 2 W TX US	199.6	32.23333	-97.8	19910501	0	0	0
GHCND:USC00413591	GLEN ROSE 2 W TX US	199.6	32.23333	-97.8	19910502	0	0	0
GHCND:USC00413591	GLEN ROSE 2 W TX US	199.6	32.23333	-97.8	19910503	81	0	0
GHCND:USC00413591	GLEN ROSE 2 W TX US	199.6	32.23333	-97.8	19910504	13	0	0
GHCND:USC00413591	GLEN ROSE 2 W TX US	199.6	32.23333	-97.8	19910505	109	0	0

STATION	STATION_NAME	ELEVATION	LATITUDE	LONGITUDE	DATE	PRCP	SNOW	SNWD
GHCND:USC00413591	GLEN ROSE 2 W TX US	199.6	32.23333	-97.8	19910506	0	0	0
GHCND:USC00413591	GLEN ROSE 2 W TX US	199.6	32.23333	-97.8	19910507	0	0	0
GHCND:USC00413591	GLEN ROSE 2 W TX US	199.6	32.23333	-97.8	19910508	516	0	0
GHCND:USC00413591	GLEN ROSE 2 W TX US	199.6	32.23333	-97.8	19910509	0	0	0
GHCND:USC00413591	GLEN ROSE 2 W TX US	199.6	32.23333	-97.8	19910510	0	0	0
GHCND:USC00413591	GLEN ROSE 2 W TX US	199.6	32.23333	-97.8	19910511	0	0	0
GHCND:USC00413591	GLEN ROSE 2 W TX US	199.6	32.23333	-97.8	19910512	0	0	0
GHCND:USC00413591	GLEN ROSE 2 W TX US	199.6	32.23333	-97.8	19910513	0	0	0
GHCND:USC00413591	GLEN ROSE 2 W TX US	199.6	32.23333	-97.8	19910514	325	0	0
GHCND:USC00413591	GLEN ROSE 2 W TX US	199.6	32.23333	-97.8	19910515	5	0	0
GHCND:USC00413591	GLEN ROSE 2 W TX US	199.6	32.23333	-97.8	19910516	0	0	0
GHCND:USC00413591	GLEN ROSE 2 W TX US	199.6	32.23333	-97.8	19910517	0	0	0
GHCND:USC00413591	GLEN ROSE 2 W TX US	199.6	32.23333	-97.8	19910518	0	0	0
GHCND:USC00413591	GLEN ROSE 2 W TX US	199.6	32.23333	-97.8	19910519	0	0	0
GHCND:USC00413591	GLEN ROSE 2 W TX US	199.6	32.23333	-97.8	19910520	20	0	0
GHCND:USC00413591	GLEN ROSE 2 W TX US	199.6	32.23333	-97.8	19910521	64	0	0
GHCND:USC00413591	GLEN ROSE 2 W TX US	199.6	32.23333	-97.8	19910522	0	0	0
GHCND:USC00413591	GLEN ROSE 2 W TX US	199.6	32.23333	-97.8	19910523	0	0	0
GHCND:USC00413591	GLEN ROSE 2 W TX US	199.6	32.23333	-97.8	19910524	0	0	0
GHCND:USC00413591	GLEN ROSE 2 W TX US	199.6	32.23333	-97.8	19910525	224	0	0
GHCND:USC00413591	GLEN ROSE 2 W TX US	199.6	32.23333	-97.8	19910526	3	0	0
GHCND:USC00413591	GLEN ROSE 2 W TX US	199.6	32.23333	-97.8	19910527	0	0	0
GHCND:USC00413591	GLEN ROSE 2 W TX US	199.6	32.23333	-97.8	19910528	0	0	0
GHCND:USC00413591	GLEN ROSE 2 W TX US	199.6	32.23333	-97.8	19910529	0	0	0
GHCND:USC00413591	GLEN ROSE 2 W TX US	199.6	32.23333	-97.8	19910530	0	0	0
GHCND:USC00413591	GLEN ROSE 2 W TX US	199.6	32.23333	-97.8	19910531	0	0	0
GHCND:USC00413591	GLEN ROSE 2 W TX US	199.6	32.23333	-97.8	19910601	0	0	0
GHCND:USC00413591	GLEN ROSE 2 W TX US	199.6	32.23333	-97.8	19910602	0	0	0
GHCND:USC00413591	GLEN ROSE 2 W TX US	199.6	32.23333	-97.8	19910603	1024	0	0
GHCND:USC00413591	GLEN ROSE 2 W TX US	199.6	32.23333	-97.8	19910604	56	0	0
GHCND:USC00413591	GLEN ROSE 2 W TX US	199.6	32.23333	-97.8	19910605	0	0	0
GHCND:USC00413591	GLEN ROSE 2 W TX US	199.6	32.23333	-97.8	19910606	33	0	0
GHCND:USC00413591	GLEN ROSE 2 W TX US	199.6	32.23333	-97.8	19910607	165	0	0
GHCND:USC00413591	GLEN ROSE 2 W TX US	199.6	32.23333	-97.8	19910608	0	0	0
GHCND:USC00413591	GLEN ROSE 2 W TX US	199.6	32.23333	-97.8	19910609	0	0	0
GHCND:USC00413591	GLEN ROSE 2 W TX US	199.6	32.23333	-97.8	19910610	0	0	0
GHCND:USC00413591	GLEN ROSE 2 W TX US	199.6	32.23333	-97.8	19910611	0	0	0

STATION	STATION_NAME	ELEVATION	LATITUDE	LONGITUDE	DATE	PRCP	SNOW	SNWD
GHCND:USC00413591	GLEN ROSE 2 W TX US	199.6	32.23333	-97.8	19910612		0	0
GHCND:USC00413591	GLEN ROSE 2 W TX US	199.6	32.23333	-97.8	19910613		0	0
GHCND:USC00413591	GLEN ROSE 2 W TX US	199.6	32.23333	-97.8	19910614		0	0
GHCND:USC00413591	GLEN ROSE 2 W TX US	199.6	32.23333	-97.8	19910615		157	0
GHCND:USC00413591	GLEN ROSE 2 W TX US	199.6	32.23333	-97.8	19910616		5	0
GHCND:USC00413591	GLEN ROSE 2 W TX US	199.6	32.23333	-97.8	19910617		20	0
GHCND:USC00413591	GLEN ROSE 2 W TX US	199.6	32.23333	-97.8	19910618		0	0
GHCND:USC00413591	GLEN ROSE 2 W TX US	199.6	32.23333	-97.8	19910619		0	0
GHCND:USC00413591	GLEN ROSE 2 W TX US	199.6	32.23333	-97.8	19910620		0	0
GHCND:USC00413591	GLEN ROSE 2 W TX US	199.6	32.23333	-97.8	19910621		0	0
GHCND:USC00413591	GLEN ROSE 2 W TX US	199.6	32.23333	-97.8	19910622		0	0
GHCND:USC00413591	GLEN ROSE 2 W TX US	199.6	32.23333	-97.8	19910623		0	0
GHCND:USC00413591	GLEN ROSE 2 W TX US	199.6	32.23333	-97.8	19910624		0	0
GHCND:USC00413591	GLEN ROSE 2 W TX US	199.6	32.23333	-97.8	19910625		0	0
GHCND:USC00413591	GLEN ROSE 2 W TX US	199.6	32.23333	-97.8	19910626		0	0
GHCND:USC00413591	GLEN ROSE 2 W TX US	199.6	32.23333	-97.8	19910627		0	0
GHCND:USC00413591	GLEN ROSE 2 W TX US	199.6	32.23333	-97.8	19910628		0	0
GHCND:USC00413591	GLEN ROSE 2 W TX US	199.6	32.23333	-97.8	19910629		0	0
GHCND:USC00413591	GLEN ROSE 2 W TX US	199.6	32.23333	-97.8	19910630		71	0
GHCND:USC00413591	GLEN ROSE 2 W TX US	199.6	32.23333	-97.8	19910701		0	0
GHCND:USC00413591	GLEN ROSE 2 W TX US	199.6	32.23333	-97.8	19910702		0	0
GHCND:USC00413591	GLEN ROSE 2 W TX US	199.6	32.23333	-97.8	19910703		0	0
GHCND:USC00413591	GLEN ROSE 2 W TX US	199.6	32.23333	-97.8	19910704		71	0
GHCND:USC00413591	GLEN ROSE 2 W TX US	199.6	32.23333	-97.8	19910705		0	0
GHCND:USC00413591	GLEN ROSE 2 W TX US	199.6	32.23333	-97.8	19910706		0	0
GHCND:USC00413591	GLEN ROSE 2 W TX US	199.6	32.23333	-97.8	19910707		0	0
GHCND:USC00413591	GLEN ROSE 2 W TX US	199.6	32.23333	-97.8	19910708		0	0
GHCND:USC00413591	GLEN ROSE 2 W TX US	199.6	32.23333	-97.8	19910709		0	0
GHCND:USC00413591	GLEN ROSE 2 W TX US	199.6	32.23333	-97.8	19910710		0	0
GHCND:USC00413591	GLEN ROSE 2 W TX US	199.6	32.23333	-97.8	19910711		0	0
GHCND:USC00413591	GLEN ROSE 2 W TX US	199.6	32.23333	-97.8	19910712		0	0
GHCND:USC00413591	GLEN ROSE 2 W TX US	199.6	32.23333	-97.8	19910713		0	0
GHCND:USC00413591	GLEN ROSE 2 W TX US	199.6	32.23333	-97.8	19910714		0	0
GHCND:USC00413591	GLEN ROSE 2 W TX US	199.6	32.23333	-97.8	19910715		0	0
GHCND:USC00413591	GLEN ROSE 2 W TX US	199.6	32.23333	-97.8	19910716		0	0
GHCND:USC00413591	GLEN ROSE 2 W TX US	199.6	32.23333	-97.8	19910717		0	0
GHCND:USC00413591	GLEN ROSE 2 W TX US	199.6	32.23333	-97.8	19910718		0	0

STATION	STATION_NAME	ELEVATION	LATITUDE	LONGITUDE	DATE	PRCP	SNOW	SNWD
GHCND:USC00413591	GLEN ROSE 2 W TX US	199.6	32.23333	-97.8	19910719	0	0	0
GHCND:USC00413591	GLEN ROSE 2 W TX US	199.6	32.23333	-97.8	19910720	0	0	0
GHCND:USC00413591	GLEN ROSE 2 W TX US	199.6	32.23333	-97.8	19910721	0	0	0
GHCND:USC00413591	GLEN ROSE 2 W TX US	199.6	32.23333	-97.8	19910722	0	0	0
GHCND:USC00413591	GLEN ROSE 2 W TX US	199.6	32.23333	-97.8	19910723	0	0	0
GHCND:USC00413591	GLEN ROSE 2 W TX US	199.6	32.23333	-97.8	19910724	0	0	0
GHCND:USC00413591	GLEN ROSE 2 W TX US	199.6	32.23333	-97.8	19910725	51	0	0
GHCND:USC00413591	GLEN ROSE 2 W TX US	199.6	32.23333	-97.8	19910726	13	0	0
GHCND:USC00413591	GLEN ROSE 2 W TX US	199.6	32.23333	-97.8	19910727	5	0	0
GHCND:USC00413591	GLEN ROSE 2 W TX US	199.6	32.23333	-97.8	19910728	48	0	0
GHCND:USC00413591	GLEN ROSE 2 W TX US	199.6	32.23333	-97.8	19910729	58	0	0
GHCND:USC00413591	GLEN ROSE 2 W TX US	199.6	32.23333	-97.8	19910730	0	0	0
GHCND:USC00413591	GLEN ROSE 2 W TX US	199.6	32.23333	-97.8	19910731	0	0	0
GHCND:USC00413591	GLEN ROSE 2 W TX US	199.6	32.23333	-97.8	19910801	0	0	0
GHCND:USC00413591	GLEN ROSE 2 W TX US	199.6	32.23333	-97.8	19910802	0	0	0
GHCND:USC00413591	GLEN ROSE 2 W TX US	199.6	32.23333	-97.8	19910803	0	0	0
GHCND:USC00413591	GLEN ROSE 2 W TX US	199.6	32.23333	-97.8	19910804	0	0	0
GHCND:USC00413591	GLEN ROSE 2 W TX US	199.6	32.23333	-97.8	19910805	0	0	0
GHCND:USC00413591	GLEN ROSE 2 W TX US	199.6	32.23333	-97.8	19910806	0	0	0
GHCND:USC00413591	GLEN ROSE 2 W TX US	199.6	32.23333	-97.8	19910807	0	0	0
GHCND:USC00413591	GLEN ROSE 2 W TX US	199.6	32.23333	-97.8	19910808	0	0	0
GHCND:USC00413591	GLEN ROSE 2 W TX US	199.6	32.23333	-97.8	19910809	0	0	0
GHCND:USC00413591	GLEN ROSE 2 W TX US	199.6	32.23333	-97.8	19910810	137	0	0
GHCND:USC00413591	GLEN ROSE 2 W TX US	199.6	32.23333	-97.8	19910811	231	0	0
GHCND:USC00413591	GLEN ROSE 2 W TX US	199.6	32.23333	-97.8	19910812	160	0	0
GHCND:USC00413591	GLEN ROSE 2 W TX US	199.6	32.23333	-97.8	19910813	119	0	0
GHCND:USC00413591	GLEN ROSE 2 W TX US	199.6	32.23333	-97.8	19910814	752	0	0
GHCND:USC00413591	GLEN ROSE 2 W TX US	199.6	32.23333	-97.8	19910815	5	0	0
GHCND:USC00413591	GLEN ROSE 2 W TX US	199.6	32.23333	-97.8	19910816	0	0	0
GHCND:USC00413591	GLEN ROSE 2 W TX US	199.6	32.23333	-97.8	19910817	0	0	0
GHCND:USC00413591	GLEN ROSE 2 W TX US	199.6	32.23333	-97.8	19910818	0	0	0
GHCND:USC00413591	GLEN ROSE 2 W TX US	199.6	32.23333	-97.8	19910819	0	0	0
GHCND:USC00413591	GLEN ROSE 2 W TX US	199.6	32.23333	-97.8	19910820	0	0	0
GHCND:USC00413591	GLEN ROSE 2 W TX US	199.6	32.23333	-97.8	19910821	0	0	0
GHCND:USC00413591	GLEN ROSE 2 W TX US	199.6	32.23333	-97.8	19910822	10	0	0
GHCND:USC00413591	GLEN ROSE 2 W TX US	199.6	32.23333	-97.8	19910823	0	0	0
GHCND:USC00413591	GLEN ROSE 2 W TX US	199.6	32.23333	-97.8	19910824	0	0	0

STATION	STATION_NAME	ELEVATION	LATITUDE	LONGITUDE	DATE	PRCP	SNOW	SNWD
GHCND:USC00413591	GLEN ROSE 2 W TX US	199.6	32.23333	-97.8	19910825	0	0	0
GHCND:USC00413591	GLEN ROSE 2 W TX US	199.6	32.23333	-97.8	19910826	0	0	0
GHCND:USC00413591	GLEN ROSE 2 W TX US	199.6	32.23333	-97.8	19910827	0	0	0
GHCND:USC00413591	GLEN ROSE 2 W TX US	199.6	32.23333	-97.8	19910828	0	0	0
GHCND:USC00413591	GLEN ROSE 2 W TX US	199.6	32.23333	-97.8	19910829	178	0	0
GHCND:USC00413591	GLEN ROSE 2 W TX US	199.6	32.23333	-97.8	19910830	46	0	0
GHCND:USC00413591	GLEN ROSE 2 W TX US	199.6	32.23333	-97.8	19910831	0	0	0
GHCND:USC00413591	GLEN ROSE 2 W TX US	199.6	32.23333	-97.8	19910901	0	0	0
GHCND:USC00413591	GLEN ROSE 2 W TX US	199.6	32.23333	-97.8	19910902	0	0	0
GHCND:USC00413591	GLEN ROSE 2 W TX US	199.6	32.23333	-97.8	19910903	0	0	0
GHCND:USC00413591	GLEN ROSE 2 W TX US	199.6	32.23333	-97.8	19910904	0	0	0
GHCND:USC00413591	GLEN ROSE 2 W TX US	199.6	32.23333	-97.8	19910905	0	0	0
GHCND:USC00413591	GLEN ROSE 2 W TX US	199.6	32.23333	-97.8	19910906	0	0	0
GHCND:USC00413591	GLEN ROSE 2 W TX US	199.6	32.23333	-97.8	19910907	25	0	0
GHCND:USC00413591	GLEN ROSE 2 W TX US	199.6	32.23333	-97.8	19910908	132	0	0
GHCND:USC00413591	GLEN ROSE 2 W TX US	199.6	32.23333	-97.8	19910909	0	0	0
GHCND:USC00413591	GLEN ROSE 2 W TX US	199.6	32.23333	-97.8	19910910	0	0	0
GHCND:USC00413591	GLEN ROSE 2 W TX US	199.6	32.23333	-97.8	19910911	0	0	0
GHCND:USC00413591	GLEN ROSE 2 W TX US	199.6	32.23333	-97.8	19910912	0	0	0
GHCND:USC00413591	GLEN ROSE 2 W TX US	199.6	32.23333	-97.8	19910913	0	0	0
GHCND:USC00413591	GLEN ROSE 2 W TX US	199.6	32.23333	-97.8	19910914	0	0	0
GHCND:USC00413591	GLEN ROSE 2 W TX US	199.6	32.23333	-97.8	19910915	0	0	0
GHCND:USC00413591	GLEN ROSE 2 W TX US	199.6	32.23333	-97.8	19910916	0	0	0
GHCND:USC00413591	GLEN ROSE 2 W TX US	199.6	32.23333	-97.8	19910917	460	0	0
GHCND:USC00413591	GLEN ROSE 2 W TX US	199.6	32.23333	-97.8	19910918	196	0	0
GHCND:USC00413591	GLEN ROSE 2 W TX US	199.6	32.23333	-97.8	19910919	178	0	0
GHCND:USC00413591	GLEN ROSE 2 W TX US	199.6	32.23333	-97.8	19910920	15	0	0
GHCND:USC00413591	GLEN ROSE 2 W TX US	199.6	32.23333	-97.8	19910921	0	0	0
GHCND:USC00413591	GLEN ROSE 2 W TX US	199.6	32.23333	-97.8	19910922	0	0	0
GHCND:USC00413591	GLEN ROSE 2 W TX US	199.6	32.23333	-97.8	19910923	25	0	0
GHCND:USC00413591	GLEN ROSE 2 W TX US	199.6	32.23333	-97.8	19910924	0	0	0
GHCND:USC00413591	GLEN ROSE 2 W TX US	199.6	32.23333	-97.8	19910925	41	0	0
GHCND:USC00413591	GLEN ROSE 2 W TX US	199.6	32.23333	-97.8	19910926	0	0	0
GHCND:USC00413591	GLEN ROSE 2 W TX US	199.6	32.23333	-97.8	19910927	0	0	0
GHCND:USC00413591	GLEN ROSE 2 W TX US	199.6	32.23333	-97.8	19910928	0	0	0
GHCND:USC00413591	GLEN ROSE 2 W TX US	199.6	32.23333	-97.8	19910929	0	0	0
GHCND:USC00413591	GLEN ROSE 2 W TX US	199.6	32.23333	-97.8	19910930	0	0	0



STATION	STATION_NAME	ELEVATION	LATITUDE	LONGITUDE	DATE	PRCP	SNOW	SNWD
GHCND:USC00413591	GLEN ROSE 2 W TX US	199.6	32.23333	-97.8	19911001	0	0	0
GHCND:USC00413591	GLEN ROSE 2 W TX US	199.6	32.23333	-97.8	19911002	0	0	0
GHCND:USC00413591	GLEN ROSE 2 W TX US	199.6	32.23333	-97.8	19911003	0	0	0
GHCND:USC00413591	GLEN ROSE 2 W TX US	199.6	32.23333	-97.8	19911004	0	0	0
GHCND:USC00413591	GLEN ROSE 2 W TX US	199.6	32.23333	-97.8	19911005	0	0	0
GHCND:USC00413591	GLEN ROSE 2 W TX US	199.6	32.23333	-97.8	19911006	0	0	0
GHCND:USC00413591	GLEN ROSE 2 W TX US	199.6	32.23333	-97.8	19911007	0	0	0
GHCND:USC00413591	GLEN ROSE 2 W TX US	199.6	32.23333	-97.8	19911008	0	0	0
GHCND:USC00413591	GLEN ROSE 2 W TX US	199.6	32.23333	-97.8	19911009	0	0	0
GHCND:USC00413591	GLEN ROSE 2 W TX US	199.6	32.23333	-97.8	19911010	0	0	0
GHCND:USC00413591	GLEN ROSE 2 W TX US	199.6	32.23333	-97.8	19911011	0	0	0
GHCND:USC00413591	GLEN ROSE 2 W TX US	199.6	32.23333	-97.8	19911012	0	0	0
GHCND:USC00413591	GLEN ROSE 2 W TX US	199.6	32.23333	-97.8	19911013	0	0	0
GHCND:USC00413591	GLEN ROSE 2 W TX US	199.6	32.23333	-97.8	19911014	0	0	0
GHCND:USC00413591	GLEN ROSE 2 W TX US	199.6	32.23333	-97.8	19911015	0	0	0
GHCND:USC00413591	GLEN ROSE 2 W TX US	199.6	32.23333	-97.8	19911016	0	0	0
GHCND:USC00413591	GLEN ROSE 2 W TX US	199.6	32.23333	-97.8	19911017	0	0	0
GHCND:USC00413591	GLEN ROSE 2 W TX US	199.6	32.23333	-97.8	19911018	0	0	0
GHCND:USC00413591	GLEN ROSE 2 W TX US	199.6	32.23333	-97.8	19911019	0	0	0
GHCND:USC00413591	GLEN ROSE 2 W TX US	199.6	32.23333	-97.8	19911020	0	0	0
GHCND:USC00413591	GLEN ROSE 2 W TX US	199.6	32.23333	-97.8	19911021	0	0	0
GHCND:USC00413591	GLEN ROSE 2 W TX US	199.6	32.23333	-97.8	19911022	0	0	0
GHCND:USC00413591	GLEN ROSE 2 W TX US	199.6	32.23333	-97.8	19911023	0	0	0
GHCND:USC00413591	GLEN ROSE 2 W TX US	199.6	32.23333	-97.8	19911024	0	0	0
GHCND:USC00413591	GLEN ROSE 2 W TX US	199.6	32.23333	-97.8	19911025	0	0	0
GHCND:USC00413591	GLEN ROSE 2 W TX US	199.6	32.23333	-97.8	19911026	439	0	0
GHCND:USC00413591	GLEN ROSE 2 W TX US	199.6	32.23333	-97.8	19911027	1229	0	0
GHCND:USC00413591	GLEN ROSE 2 W TX US	199.6	32.23333	-97.8	19911028	267	0	0
GHCND:USC00413591	GLEN ROSE 2 W TX US	199.6	32.23333	-97.8	19911029	419	0	0
GHCND:USC00413591	GLEN ROSE 2 W TX US	199.6	32.23333	-97.8	19911030	5	0	0
GHCND:USC00413591	GLEN ROSE 2 W TX US	199.6	32.23333	-97.8	19911031	333	0	0
GHCND:USC00413591	GLEN ROSE 2 W TX US	199.6	32.23333	-97.8	19911101	0	0	0
GHCND:USC00413591	GLEN ROSE 2 W TX US	199.6	32.23333	-97.8	19911102	0	0	0
GHCND:USC00413591	GLEN ROSE 2 W TX US	199.6	32.23333	-97.8	19911103	0	0	0
GHCND:USC00413591	GLEN ROSE 2 W TX US	199.6	32.23333	-97.8	19911104	0	0	0
GHCND:USC00413591	GLEN ROSE 2 W TX US	199.6	32.23333	-97.8	19911105	0	0	0
GHCND:USC00413591	GLEN ROSE 2 W TX US	199.6	32.23333	-97.8	19911106	0	0	0

STATION	STATION_NAME	ELEVATION	LATITUDE	LONGITUDE	DATE	PRCP	SNOW	SNWD
GHCND:USC00413591	GLEN ROSE 2 W TX US	199.6	32.23333	-97.8	19911107	0	0	0
GHCND:USC00413591	GLEN ROSE 2 W TX US	199.6	32.23333	-97.8	19911108	0	0	0
GHCND:USC00413591	GLEN ROSE 2 W TX US	199.6	32.23333	-97.8	19911109	0	0	0
GHCND:USC00413591	GLEN ROSE 2 W TX US	199.6	32.23333	-97.8	19911110	0	0	0
GHCND:USC00413591	GLEN ROSE 2 W TX US	199.6	32.23333	-97.8	19911111	0	0	0
GHCND:USC00413591	GLEN ROSE 2 W TX US	199.6	32.23333	-97.8	19911112	0	0	0
GHCND:USC00413591	GLEN ROSE 2 W TX US	199.6	32.23333	-97.8	19911113	3	0	0
GHCND:USC00413591	GLEN ROSE 2 W TX US	199.6	32.23333	-97.8	19911114	5	0	0
GHCND:USC00413591	GLEN ROSE 2 W TX US	199.6	32.23333	-97.8	19911115	0	0	0
GHCND:USC00413591	GLEN ROSE 2 W TX US	199.6	32.23333	-97.8	19911116	0	0	0
GHCND:USC00413591	GLEN ROSE 2 W TX US	199.6	32.23333	-97.8	19911117	137	0	0
GHCND:USC00413591	GLEN ROSE 2 W TX US	199.6	32.23333	-97.8	19911118	0	0	0
GHCND:USC00413591	GLEN ROSE 2 W TX US	199.6	32.23333	-97.8	19911119	175	0	0
GHCND:USC00413591	GLEN ROSE 2 W TX US	199.6	32.23333	-97.8	19911120	0	0	0
GHCND:USC00413591	GLEN ROSE 2 W TX US	199.6	32.23333	-97.8	19911121	0	0	0
GHCND:USC00413591	GLEN ROSE 2 W TX US	199.6	32.23333	-97.8	19911122	0	0	0
GHCND:USC00413591	GLEN ROSE 2 W TX US	199.6	32.23333	-97.8	19911123	0	0	0
GHCND:USC00413591	GLEN ROSE 2 W TX US	199.6	32.23333	-97.8	19911124	0	0	0
GHCND:USC00413591	GLEN ROSE 2 W TX US	199.6	32.23333	-97.8	19911125	0	0	0
GHCND:USC00413591	GLEN ROSE 2 W TX US	199.6	32.23333	-97.8	19911126	0	0	0
GHCND:USC00413591	GLEN ROSE 2 W TX US	199.6	32.23333	-97.8	19911127	0	0	0
GHCND:USC00413591	GLEN ROSE 2 W TX US	199.6	32.23333	-97.8	19911128	0	0	0
GHCND:USC00413591	GLEN ROSE 2 W TX US	199.6	32.23333	-97.8	19911129	0	0	0
GHCND:USC00413591	GLEN ROSE 2 W TX US	199.6	32.23333	-97.8	19911130	0	0	0
GHCND:USC00413591	GLEN ROSE 2 W TX US	199.6	32.23333	-97.8	19911201	18	0	0
GHCND:USC00413591	GLEN ROSE 2 W TX US	199.6	32.23333	-97.8	19911202	97	0	0
GHCND:USC00413591	GLEN ROSE 2 W TX US	199.6	32.23333	-97.8	19911203	0	0	0
GHCND:USC00413591	GLEN ROSE 2 W TX US	199.6	32.23333	-97.8	19911204	0	0	0
GHCND:USC00413591	GLEN ROSE 2 W TX US	199.6	32.23333	-97.8	19911205	0	0	0
GHCND:USC00413591	GLEN ROSE 2 W TX US	199.6	32.23333	-97.8	19911206	0	0	0
GHCND:USC00413591	GLEN ROSE 2 W TX US	199.6	32.23333	-97.8	19911207	0	0	0
GHCND:USC00413591	GLEN ROSE 2 W TX US	199.6	32.23333	-97.8	19911208	0	0	0
GHCND:USC00413591	GLEN ROSE 2 W TX US	199.6	32.23333	-97.8	19911209	109	0	0
GHCND:USC00413591	GLEN ROSE 2 W TX US	199.6	32.23333	-97.8	19911210	0	0	0
GHCND:USC00413591	GLEN ROSE 2 W TX US	199.6	32.23333	-97.8	19911211	142	0	0
GHCND:USC00413591	GLEN ROSE 2 W TX US	199.6	32.23333	-97.8	19911212	8	0	0
GHCND:USC00413591	GLEN ROSE 2 W TX US	199.6	32.23333	-97.8	19911213	0	0	0

STATION	STATION_NAME	ELEVATION	LATITUDE	LONGITUDE	DATE	PRCP	SNOW	SNWD
GHCND:USC00413591	GLEN ROSE 2 W TX US	199.6	32.23333	-97.8	19911214		0	0
GHCND:USC00413591	GLEN ROSE 2 W TX US	199.6	32.23333	-97.8	19911215		0	0
GHCND:USC00413591	GLEN ROSE 2 W TX US	199.6	32.23333	-97.8	19911216		0	0
GHCND:USC00413591	GLEN ROSE 2 W TX US	199.6	32.23333	-97.8	19911217		0	0
GHCND:USC00413591	GLEN ROSE 2 W TX US	199.6	32.23333	-97.8	19911218		28	0
GHCND:USC00413591	GLEN ROSE 2 W TX US	199.6	32.23333	-97.8	19911219		290	0
GHCND:USC00413591	GLEN ROSE 2 W TX US	199.6	32.23333	-97.8	19911220		1814	0
GHCND:USC00413591	GLEN ROSE 2 W TX US	199.6	32.23333	-97.8	19911221		218	0
GHCND:USC00413591	GLEN ROSE 2 W TX US	199.6	32.23333	-97.8	19911222		58	0
GHCND:USC00413591	GLEN ROSE 2 W TX US	199.6	32.23333	-97.8	19911223		23	0
GHCND:USC00413591	GLEN ROSE 2 W TX US	199.6	32.23333	-97.8	19911224		0	0
GHCND:USC00413591	GLEN ROSE 2 W TX US	199.6	32.23333	-97.8	19911225		0	0
GHCND:USC00413591	GLEN ROSE 2 W TX US	199.6	32.23333	-97.8	19911226		89	0
GHCND:USC00413591	GLEN ROSE 2 W TX US	199.6	32.23333	-97.8	19911227		5	0
GHCND:USC00413591	GLEN ROSE 2 W TX US	199.6	32.23333	-97.8	19911228		0	0
GHCND:USC00413591	GLEN ROSE 2 W TX US	199.6	32.23333	-97.8	19911229		0	0
GHCND:USC00413591	GLEN ROSE 2 W TX US	199.6	32.23333	-97.8	19911230		0	0
GHCND:USC00413591	GLEN ROSE 2 W TX US	199.6	32.23333	-97.8	19911231		0	0
GHCND:USC00413591	GLEN ROSE 2 W TX US	199.6	32.23333	-97.8	19920101		91	0
GHCND:USC00413591	GLEN ROSE 2 W TX US	199.6	32.23333	-97.8	19920102		3	0
GHCND:USC00413591	GLEN ROSE 2 W TX US	199.6	32.23333	-97.8	19920103		3	0
GHCND:USC00413591	GLEN ROSE 2 W TX US	199.6	32.23333	-97.8	19920104		0	0
GHCND:USC00413591	GLEN ROSE 2 W TX US	199.6	32.23333	-97.8	19920105		15	0
GHCND:USC00413591	GLEN ROSE 2 W TX US	199.6	32.23333	-97.8	19920106		0	0
GHCND:USC00413591	GLEN ROSE 2 W TX US	199.6	32.23333	-97.8	19920107		13	0
GHCND:USC00413591	GLEN ROSE 2 W TX US	199.6	32.23333	-97.8	19920108		8	0
GHCND:USC00413591	GLEN ROSE 2 W TX US	199.6	32.23333	-97.8	19920109		0	0
GHCND:USC00413591	GLEN ROSE 2 W TX US	199.6	32.23333	-97.8	19920110		0	0
GHCND:USC00413591	GLEN ROSE 2 W TX US	199.6	32.23333	-97.8	19920111		0	0
GHCND:USC00413591	GLEN ROSE 2 W TX US	199.6	32.23333	-97.8	19920112		38	0
GHCND:USC00413591	GLEN ROSE 2 W TX US	199.6	32.23333	-97.8	19920113		3	0
GHCND:USC00413591	GLEN ROSE 2 W TX US	199.6	32.23333	-97.8	19920114		0	0
GHCND:USC00413591	GLEN ROSE 2 W TX US	199.6	32.23333	-97.8	19920115		0	0
GHCND:USC00413591	GLEN ROSE 2 W TX US	199.6	32.23333	-97.8	19920116		0	0
GHCND:USC00413591	GLEN ROSE 2 W TX US	199.6	32.23333	-97.8	19920117		58	0
GHCND:USC00413591	GLEN ROSE 2 W TX US	199.6	32.23333	-97.8	19920118		173	0
GHCND:USC00413591	GLEN ROSE 2 W TX US	199.6	32.23333	-97.8	19920119		28	0

STATION	STATION_NAME	ELEVATION	LATITUDE	LONGITUDE	DATE	PRCP	SNOW	SNWD
GHCND:USC00413591	GLEN ROSE 2 W TX US	199.6	32.23333	-97.8	19920120		0	0
GHCND:USC00413591	GLEN ROSE 2 W TX US	199.6	32.23333	-97.8	19920121		0	0
GHCND:USC00413591	GLEN ROSE 2 W TX US	199.6	32.23333	-97.8	19920122		64	0
GHCND:USC00413591	GLEN ROSE 2 W TX US	199.6	32.23333	-97.8	19920123		0	0
GHCND:USC00413591	GLEN ROSE 2 W TX US	199.6	32.23333	-97.8	19920124		0	0
GHCND:USC00413591	GLEN ROSE 2 W TX US	199.6	32.23333	-97.8	19920125		0	0
GHCND:USC00413591	GLEN ROSE 2 W TX US	199.6	32.23333	-97.8	19920126		193	0
GHCND:USC00413591	GLEN ROSE 2 W TX US	199.6	32.23333	-97.8	19920127		119	0
GHCND:USC00413591	GLEN ROSE 2 W TX US	199.6	32.23333	-97.8	19920128		36	0
GHCND:USC00413591	GLEN ROSE 2 W TX US	199.6	32.23333	-97.8	19920129		5	0
GHCND:USC00413591	GLEN ROSE 2 W TX US	199.6	32.23333	-97.8	19920130		5	0
GHCND:USC00413591	GLEN ROSE 2 W TX US	199.6	32.23333	-97.8	19920131		0	0
GHCND:USC00413591	GLEN ROSE 2 W TX US	199.6	32.23333	-97.8	19920201		0	0
GHCND:USC00413591	GLEN ROSE 2 W TX US	199.6	32.23333	-97.8	19920202		43	0
GHCND:USC00413591	GLEN ROSE 2 W TX US	199.6	32.23333	-97.8	19920203		206	0
GHCND:USC00413591	GLEN ROSE 2 W TX US	199.6	32.23333	-97.8	19920204		485	0
GHCND:USC00413591	GLEN ROSE 2 W TX US	199.6	32.23333	-97.8	19920205		18	0
GHCND:USC00413591	GLEN ROSE 2 W TX US	199.6	32.23333	-97.8	19920206		0	0
GHCND:USC00413591	GLEN ROSE 2 W TX US	199.6	32.23333	-97.8	19920207		0	0
GHCND:USC00413591	GLEN ROSE 2 W TX US	199.6	32.23333	-97.8	19920208		0	0
GHCND:USC00413591	GLEN ROSE 2 W TX US	199.6	32.23333	-97.8	19920209		0	0
GHCND:USC00413591	GLEN ROSE 2 W TX US	199.6	32.23333	-97.8	19920210		0	0
GHCND:USC00413591	GLEN ROSE 2 W TX US	199.6	32.23333	-97.8	19920211		0	0
GHCND:USC00413591	GLEN ROSE 2 W TX US	199.6	32.23333	-97.8	19920212		10	0
GHCND:USC00413591	GLEN ROSE 2 W TX US	199.6	32.23333	-97.8	19920213		0	0
GHCND:USC00413591	GLEN ROSE 2 W TX US	199.6	32.23333	-97.8	19920214		13	0
GHCND:USC00413591	GLEN ROSE 2 W TX US	199.6	32.23333	-97.8	19920215		0	0
GHCND:USC00413591	GLEN ROSE 2 W TX US	199.6	32.23333	-97.8	19920216		0	0
GHCND:USC00413591	GLEN ROSE 2 W TX US	199.6	32.23333	-97.8	19920217		0	0
GHCND:USC00413591	GLEN ROSE 2 W TX US	199.6	32.23333	-97.8	19920218		0	0
GHCND:USC00413591	GLEN ROSE 2 W TX US	199.6	32.23333	-97.8	19920219		0	0
GHCND:USC00413591	GLEN ROSE 2 W TX US	199.6	32.23333	-97.8	19920220		0	0
GHCND:USC00413591	GLEN ROSE 2 W TX US	199.6	32.23333	-97.8	19920221		0	0
GHCND:USC00413591	GLEN ROSE 2 W TX US	199.6	32.23333	-97.8	19920222		51	0
GHCND:USC00413591	GLEN ROSE 2 W TX US	199.6	32.23333	-97.8	19920223		0	0
GHCND:USC00413591	GLEN ROSE 2 W TX US	199.6	32.23333	-97.8	19920224		396	0
GHCND:USC00413591	GLEN ROSE 2 W TX US	199.6	32.23333	-97.8	19920225		274	0

STATION	STATION_NAME	ELEVATION	LATITUDE	LONGITUDE	DATE	PRCP	SNOW	SNWD
GHCND:USC00413591	GLEN ROSE 2 W TX US	199.6	32.23333	-97.8	19920226		0	0
GHCND:USC00413591	GLEN ROSE 2 W TX US	199.6	32.23333	-97.8	19920227		0	0
GHCND:USC00413591	GLEN ROSE 2 W TX US	199.6	32.23333	-97.8	19920228		0	0
GHCND:USC00413591	GLEN ROSE 2 W TX US	199.6	32.23333	-97.8	19920229		0	0
GHCND:USC00413591	GLEN ROSE 2 W TX US	199.6	32.23333	-97.8	19920301		0	0
GHCND:USC00413591	GLEN ROSE 2 W TX US	199.6	32.23333	-97.8	19920302		0	0
GHCND:USC00413591	GLEN ROSE 2 W TX US	199.6	32.23333	-97.8	19920303		5	0
GHCND:USC00413591	GLEN ROSE 2 W TX US	199.6	32.23333	-97.8	19920304		345	0
GHCND:USC00413591	GLEN ROSE 2 W TX US	199.6	32.23333	-97.8	19920305		3	0
GHCND:USC00413591	GLEN ROSE 2 W TX US	199.6	32.23333	-97.8	19920306		0	0
GHCND:USC00413591	GLEN ROSE 2 W TX US	199.6	32.23333	-97.8	19920307		0	0
GHCND:USC00413591	GLEN ROSE 2 W TX US	199.6	32.23333	-97.8	19920308		0	0
GHCND:USC00413591	GLEN ROSE 2 W TX US	199.6	32.23333	-97.8	19920309		81	0
GHCND:USC00413591	GLEN ROSE 2 W TX US	199.6	32.23333	-97.8	19920310		0	0
GHCND:USC00413591	GLEN ROSE 2 W TX US	199.6	32.23333	-97.8	19920311		0	0
GHCND:USC00413591	GLEN ROSE 2 W TX US	199.6	32.23333	-97.8	19920312		0	0
GHCND:USC00413591	GLEN ROSE 2 W TX US	199.6	32.23333	-97.8	19920313		0	0
GHCND:USC00413591	GLEN ROSE 2 W TX US	199.6	32.23333	-97.8	19920314		0	0
GHCND:USC00413591	GLEN ROSE 2 W TX US	199.6	32.23333	-97.8	19920315		0	0
GHCND:USC00413591	GLEN ROSE 2 W TX US	199.6	32.23333	-97.8	19920316		0	0
GHCND:USC00413591	GLEN ROSE 2 W TX US	199.6	32.23333	-97.8	19920317		8	0
GHCND:USC00413591	GLEN ROSE 2 W TX US	199.6	32.23333	-97.8	19920318		36	0
GHCND:USC00413591	GLEN ROSE 2 W TX US	199.6	32.23333	-97.8	19920319		0	0
GHCND:USC00413591	GLEN ROSE 2 W TX US	199.6	32.23333	-97.8	19920320		0	0
GHCND:USC00413591	GLEN ROSE 2 W TX US	199.6	32.23333	-97.8	19920321		0	0
GHCND:USC00413591	GLEN ROSE 2 W TX US	199.6	32.23333	-97.8	19920322		0	0
GHCND:USC00413591	GLEN ROSE 2 W TX US	199.6	32.23333	-97.8	19920323		0	0
GHCND:USC00413591	GLEN ROSE 2 W TX US	199.6	32.23333	-97.8	19920324		0	0
GHCND:USC00413591	GLEN ROSE 2 W TX US	199.6	32.23333	-97.8	19920325		0	0
GHCND:USC00413591	GLEN ROSE 2 W TX US	199.6	32.23333	-97.8	19920326		0	0
GHCND:USC00413591	GLEN ROSE 2 W TX US	199.6	32.23333	-97.8	19920327		0	0
GHCND:USC00413591	GLEN ROSE 2 W TX US	199.6	32.23333	-97.8	19920328		28	0
GHCND:USC00413591	GLEN ROSE 2 W TX US	199.6	32.23333	-97.8	19920329		0	0
GHCND:USC00413591	GLEN ROSE 2 W TX US	199.6	32.23333	-97.8	19920330		0	0
GHCND:USC00413591	GLEN ROSE 2 W TX US	199.6	32.23333	-97.8	19920331		0	0
GHCND:USC00413591	GLEN ROSE 2 W TX US	199.6	32.23333	-97.8	19920401		0	0
GHCND:USC00413591	GLEN ROSE 2 W TX US	199.6	32.23333	-97.8	19920402		94	0

STATION	STATION_NAME	ELEVATION	LATITUDE	LONGITUDE	DATE	PRCP	SNOW	SNWD
GHCND:USC00413591	GLEN ROSE 2 W TX US	199.6	32.23333	-97.8	19920403		0	0
GHCND:USC00413591	GLEN ROSE 2 W TX US	199.6	32.23333	-97.8	19920404		0	0
GHCND:USC00413591	GLEN ROSE 2 W TX US	199.6	32.23333	-97.8	19920405		23	0
GHCND:USC00413591	GLEN ROSE 2 W TX US	199.6	32.23333	-97.8	19920406		160	0
GHCND:USC00413591	GLEN ROSE 2 W TX US	199.6	32.23333	-97.8	19920407		0	0
GHCND:USC00413591	GLEN ROSE 2 W TX US	199.6	32.23333	-97.8	19920408		0	0
GHCND:USC00413591	GLEN ROSE 2 W TX US	199.6	32.23333	-97.8	19920409		0	0
GHCND:USC00413591	GLEN ROSE 2 W TX US	199.6	32.23333	-97.8	19920410		0	0
GHCND:USC00413591	GLEN ROSE 2 W TX US	199.6	32.23333	-97.8	19920411		0	0
GHCND:USC00413591	GLEN ROSE 2 W TX US	199.6	32.23333	-97.8	19920412		0	0
GHCND:USC00413591	GLEN ROSE 2 W TX US	199.6	32.23333	-97.8	19920413		0	0
GHCND:USC00413591	GLEN ROSE 2 W TX US	199.6	32.23333	-97.8	19920414		0	0
GHCND:USC00413591	GLEN ROSE 2 W TX US	199.6	32.23333	-97.8	19920415		0	0
GHCND:USC00413591	GLEN ROSE 2 W TX US	199.6	32.23333	-97.8	19920416		0	0
GHCND:USC00413591	GLEN ROSE 2 W TX US	199.6	32.23333	-97.8	19920417		160	0
GHCND:USC00413591	GLEN ROSE 2 W TX US	199.6	32.23333	-97.8	19920418		0	0
GHCND:USC00413591	GLEN ROSE 2 W TX US	199.6	32.23333	-97.8	19920419		208	0
GHCND:USC00413591	GLEN ROSE 2 W TX US	199.6	32.23333	-97.8	19920420		0	0
GHCND:USC00413591	GLEN ROSE 2 W TX US	199.6	32.23333	-97.8	19920421		0	0
GHCND:USC00413591	GLEN ROSE 2 W TX US	199.6	32.23333	-97.8	19920422		0	0
GHCND:USC00413591	GLEN ROSE 2 W TX US	199.6	32.23333	-97.8	19920423		0	0
GHCND:USC00413591	GLEN ROSE 2 W TX US	199.6	32.23333	-97.8	19920424		0	0
GHCND:USC00413591	GLEN ROSE 2 W TX US	199.6	32.23333	-97.8	19920425		0	0
GHCND:USC00413591	GLEN ROSE 2 W TX US	199.6	32.23333	-97.8	19920426		0	0
GHCND:USC00413591	GLEN ROSE 2 W TX US	199.6	32.23333	-97.8	19920427		0	0
GHCND:USC00413591	GLEN ROSE 2 W TX US	199.6	32.23333	-97.8	19920428		0	0
GHCND:USC00413591	GLEN ROSE 2 W TX US	199.6	32.23333	-97.8	19920429		0	0
GHCND:USC00413591	GLEN ROSE 2 W TX US	199.6	32.23333	-97.8	19920430		0	0
GHCND:USC00413591	GLEN ROSE 2 W TX US	199.6	32.23333	-97.8	19920501		0	0
GHCND:USC00413591	GLEN ROSE 2 W TX US	199.6	32.23333	-97.8	19920502		0	0
GHCND:USC00413591	GLEN ROSE 2 W TX US	199.6	32.23333	-97.8	19920503		0	0
GHCND:USC00413591	GLEN ROSE 2 W TX US	199.6	32.23333	-97.8	19920504		30	0
GHCND:USC00413591	GLEN ROSE 2 W TX US	199.6	32.23333	-97.8	19920505		0	0
GHCND:USC00413591	GLEN ROSE 2 W TX US	199.6	32.23333	-97.8	19920506		0	0
GHCND:USC00413591	GLEN ROSE 2 W TX US	199.6	32.23333	-97.8	19920507		0	0
GHCND:USC00413591	GLEN ROSE 2 W TX US	199.6	32.23333	-97.8	19920508		0	0
GHCND:USC00413591	GLEN ROSE 2 W TX US	199.6	32.23333	-97.8	19920509		0	0

STATION	STATION_NAME	ELEVATION	LATITUDE	LONGITUDE	DATE	PRCP	SNOW	SNWD
GHCND:USC00413591	GLEN ROSE 2 W TX US	199.6	32.23333	-97.8	19920510	0	0	0
GHCND:USC00413591	GLEN ROSE 2 W TX US	199.6	32.23333	-97.8	19920511	0	0	0
GHCND:USC00413591	GLEN ROSE 2 W TX US	199.6	32.23333	-97.8	19920512	0	0	0
GHCND:USC00413591	GLEN ROSE 2 W TX US	199.6	32.23333	-97.8	19920513	0	0	0
GHCND:USC00413591	GLEN ROSE 2 W TX US	199.6	32.23333	-97.8	19920514	0	0	0
GHCND:USC00413591	GLEN ROSE 2 W TX US	199.6	32.23333	-97.8	19920515	0	0	0
GHCND:USC00413591	GLEN ROSE 2 W TX US	199.6	32.23333	-97.8	19920516	241	0	0
GHCND:USC00413591	GLEN ROSE 2 W TX US	199.6	32.23333	-97.8	19920517	25	0	0
GHCND:USC00413591	GLEN ROSE 2 W TX US	199.6	32.23333	-97.8	19920518	5	0	0
GHCND:USC00413591	GLEN ROSE 2 W TX US	199.6	32.23333	-97.8	19920519	904	0	0
GHCND:USC00413591	GLEN ROSE 2 W TX US	199.6	32.23333	-97.8	19920520	0	0	0
GHCND:USC00413591	GLEN ROSE 2 W TX US	199.6	32.23333	-97.8	19920521	483	0	0
GHCND:USC00413591	GLEN ROSE 2 W TX US	199.6	32.23333	-97.8	19920522	0	0	0
GHCND:USC00413591	GLEN ROSE 2 W TX US	199.6	32.23333	-97.8	19920523	0	0	0
GHCND:USC00413591	GLEN ROSE 2 W TX US	199.6	32.23333	-97.8	19920524	0	0	0
GHCND:USC00413591	GLEN ROSE 2 W TX US	199.6	32.23333	-97.8	19920525	97	0	0
GHCND:USC00413591	GLEN ROSE 2 W TX US	199.6	32.23333	-97.8	19920526	3	0	0
GHCND:USC00413591	GLEN ROSE 2 W TX US	199.6	32.23333	-97.8	19920527	0	0	0
GHCND:USC00413591	GLEN ROSE 2 W TX US	199.6	32.23333	-97.8	19920528	109	0	0
GHCND:USC00413591	GLEN ROSE 2 W TX US	199.6	32.23333	-97.8	19920529	0	0	0
GHCND:USC00413591	GLEN ROSE 2 W TX US	199.6	32.23333	-97.8	19920530	5	0	0
GHCND:USC00413591	GLEN ROSE 2 W TX US	199.6	32.23333	-97.8	19920531	38	0	0
GHCND:USC00413591	GLEN ROSE 2 W TX US	199.6	32.23333	-97.8	19920601	0	0	0
GHCND:USC00413591	GLEN ROSE 2 W TX US	199.6	32.23333	-97.8	19920602	46	0	0
GHCND:USC00413591	GLEN ROSE 2 W TX US	199.6	32.23333	-97.8	19920603	0	0	0
GHCND:USC00413591	GLEN ROSE 2 W TX US	199.6	32.23333	-97.8	19920604	0	0	0
GHCND:USC00413591	GLEN ROSE 2 W TX US	199.6	32.23333	-97.8	19920605	0	0	0
GHCND:USC00413591	GLEN ROSE 2 W TX US	199.6	32.23333	-97.8	19920606	56	0	0
GHCND:USC00413591	GLEN ROSE 2 W TX US	199.6	32.23333	-97.8	19920607	10	0	0
GHCND:USC00413591	GLEN ROSE 2 W TX US	199.6	32.23333	-97.8	19920608	3	0	0
GHCND:USC00413591	GLEN ROSE 2 W TX US	199.6	32.23333	-97.8	19920609	0	0	0
GHCND:USC00413591	GLEN ROSE 2 W TX US	199.6	32.23333	-97.8	19920610	0	0	0
GHCND:USC00413591	GLEN ROSE 2 W TX US	199.6	32.23333	-97.8	19920611	152	0	0
GHCND:USC00413591	GLEN ROSE 2 W TX US	199.6	32.23333	-97.8	19920612	0	0	0
GHCND:USC00413591	GLEN ROSE 2 W TX US	199.6	32.23333	-97.8	19920613	15	0	0
GHCND:USC00413591	GLEN ROSE 2 W TX US	199.6	32.23333	-97.8	19920614	0	0	0
GHCND:USC00413591	GLEN ROSE 2 W TX US	199.6	32.23333	-97.8	19920615	0	0	0

STATION	STATION_NAME	ELEVATION	LATITUDE	LONGITUDE	DATE	PRCP	SNOW	SNWD
GHCND:USC00413591	GLEN ROSE 2 W TX US	199.6	32.23333	-97.8	19920616		0	0
GHCND:USC00413591	GLEN ROSE 2 W TX US	199.6	32.23333	-97.8	19920617		0	0
GHCND:USC00413591	GLEN ROSE 2 W TX US	199.6	32.23333	-97.8	19920618		0	0
GHCND:USC00413591	GLEN ROSE 2 W TX US	199.6	32.23333	-97.8	19920619		0	0
GHCND:USC00413591	GLEN ROSE 2 W TX US	199.6	32.23333	-97.8	19920620		0	0
GHCND:USC00413591	GLEN ROSE 2 W TX US	199.6	32.23333	-97.8	19920621		180	0
GHCND:USC00413591	GLEN ROSE 2 W TX US	199.6	32.23333	-97.8	19920622		20	0
GHCND:USC00413591	GLEN ROSE 2 W TX US	199.6	32.23333	-97.8	19920623		0	0
GHCND:USC00413591	GLEN ROSE 2 W TX US	199.6	32.23333	-97.8	19920624		0	0
GHCND:USC00413591	GLEN ROSE 2 W TX US	199.6	32.23333	-97.8	19920625		0	0
GHCND:USC00413591	GLEN ROSE 2 W TX US	199.6	32.23333	-97.8	19920626		478	0
GHCND:USC00413591	GLEN ROSE 2 W TX US	199.6	32.23333	-97.8	19920627		53	0
GHCND:USC00413591	GLEN ROSE 2 W TX US	199.6	32.23333	-97.8	19920628		48	0
GHCND:USC00413591	GLEN ROSE 2 W TX US	199.6	32.23333	-97.8	19920629		0	0
GHCND:USC00413591	GLEN ROSE 2 W TX US	199.6	32.23333	-97.8	19920630		0	0
GHCND:USC00413591	GLEN ROSE 2 W TX US	199.6	32.23333	-97.8	19920701		0	0
GHCND:USC00413591	GLEN ROSE 2 W TX US	199.6	32.23333	-97.8	19920702		0	0
GHCND:USC00413591	GLEN ROSE 2 W TX US	199.6	32.23333	-97.8	19920703		51	0
GHCND:USC00413591	GLEN ROSE 2 W TX US	199.6	32.23333	-97.8	19920704		0	0
GHCND:USC00413591	GLEN ROSE 2 W TX US	199.6	32.23333	-97.8	19920705		0	0
GHCND:USC00413591	GLEN ROSE 2 W TX US	199.6	32.23333	-97.8	19920706		0	0
GHCND:USC00413591	GLEN ROSE 2 W TX US	199.6	32.23333	-97.8	19920707		0	0
GHCND:USC00413591	GLEN ROSE 2 W TX US	199.6	32.23333	-97.8	19920708		0	0
GHCND:USC00413591	GLEN ROSE 2 W TX US	199.6	32.23333	-97.8	19920709		0	0
GHCND:USC00413591	GLEN ROSE 2 W TX US	199.6	32.23333	-97.8	19920710		0	0
GHCND:USC00413591	GLEN ROSE 2 W TX US	199.6	32.23333	-97.8	19920711		0	0
GHCND:USC00413591	GLEN ROSE 2 W TX US	199.6	32.23333	-97.8	19920712		0	0
GHCND:USC00413591	GLEN ROSE 2 W TX US	199.6	32.23333	-97.8	19920713		0	0
GHCND:USC00413591	GLEN ROSE 2 W TX US	199.6	32.23333	-97.8	19920714		0	0
GHCND:USC00413591	GLEN ROSE 2 W TX US	199.6	32.23333	-97.8	19920715		180	0
GHCND:USC00413591	GLEN ROSE 2 W TX US	199.6	32.23333	-97.8	19920716		0	0
GHCND:USC00413591	GLEN ROSE 2 W TX US	199.6	32.23333	-97.8	19920717		0	0
GHCND:USC00413591	GLEN ROSE 2 W TX US	199.6	32.23333	-97.8	19920718		13	0
GHCND:USC00413591	GLEN ROSE 2 W TX US	199.6	32.23333	-97.8	19920719		0	0
GHCND:USC00413591	GLEN ROSE 2 W TX US	199.6	32.23333	-97.8	19920720		13	0
GHCND:USC00413591	GLEN ROSE 2 W TX US	199.6	32.23333	-97.8	19920721		0	0
GHCND:USC00413591	GLEN ROSE 2 W TX US	199.6	32.23333	-97.8	19920722		0	0



STATION	STATION_NAME	ELEVATION	LATITUDE	LONGITUDE	DATE	PRCP	SNOW	SNWD	
GHCND:USC00413591	GLEN ROSE 2 W TX US	199.6	32.23333	-97.8	19920723		0	0	0
GHCND:USC00413591	GLEN ROSE 2 W TX US	199.6	32.23333	-97.8	19920724		0	0	0
GHCND:USC00413591	GLEN ROSE 2 W TX US	199.6	32.23333	-97.8	19920725		0	0	0
GHCND:USC00413591	GLEN ROSE 2 W TX US	199.6	32.23333	-97.8	19920726		0	0	0
GHCND:USC00413591	GLEN ROSE 2 W TX US	199.6	32.23333	-97.8	19920727		71	0	0
GHCND:USC00413591	GLEN ROSE 2 W TX US	199.6	32.23333	-97.8	19920728		71	0	0
GHCND:USC00413591	GLEN ROSE 2 W TX US	199.6	32.23333	-97.8	19920729		0	0	0
GHCND:USC00413591	GLEN ROSE 2 W TX US	199.6	32.23333	-97.8	19920730		0	0	0
GHCND:USC00413591	GLEN ROSE 2 W TX US	199.6	32.23333	-97.8	19920731		0	0	0
GHCND:USC00413591	GLEN ROSE 2 W TX US	199.6	32.23333	-97.8	19920801		58	0	0
GHCND:USC00413591	GLEN ROSE 2 W TX US	199.6	32.23333	-97.8	19920802		518	0	0
GHCND:USC00413591	GLEN ROSE 2 W TX US	199.6	32.23333	-97.8	19920803		483	0	0
GHCND:USC00413591	GLEN ROSE 2 W TX US	199.6	32.23333	-97.8	19920804		0	0	0
GHCND:USC00413591	GLEN ROSE 2 W TX US	199.6	32.23333	-97.8	19920805		0	0	0
GHCND:USC00413591	GLEN ROSE 2 W TX US	199.6	32.23333	-97.8	19920806		0	0	0
GHCND:USC00413591	GLEN ROSE 2 W TX US	199.6	32.23333	-97.8	19920807		0	0	0
GHCND:USC00413591	GLEN ROSE 2 W TX US	199.6	32.23333	-97.8	19920808		0	0	0
GHCND:USC00413591	GLEN ROSE 2 W TX US	199.6	32.23333	-97.8	19920809		0	0	0
GHCND:USC00413591	GLEN ROSE 2 W TX US	199.6	32.23333	-97.8	19920810		0	0	0
GHCND:USC00413591	GLEN ROSE 2 W TX US	199.6	32.23333	-97.8	19920811		0	0	0
GHCND:USC00413591	GLEN ROSE 2 W TX US	199.6	32.23333	-97.8	19920812		13	0	0
GHCND:USC00413591	GLEN ROSE 2 W TX US	199.6	32.23333	-97.8	19920813		0	0	0
GHCND:USC00413591	GLEN ROSE 2 W TX US	199.6	32.23333	-97.8	19920814		0	0	0
GHCND:USC00413591	GLEN ROSE 2 W TX US	199.6	32.23333	-97.8	19920815		0	0	0
GHCND:USC00413591	GLEN ROSE 2 W TX US	199.6	32.23333	-97.8	19920816		0	0	0
GHCND:USC00413591	GLEN ROSE 2 W TX US	199.6	32.23333	-97.8	19920817		0	0	0
GHCND:USC00413591	GLEN ROSE 2 W TX US	199.6	32.23333	-97.8	19920818		0	0	0
GHCND:USC00413591	GLEN ROSE 2 W TX US	199.6	32.23333	-97.8	19920819		112	0	0
GHCND:USC00413591	GLEN ROSE 2 W TX US	199.6	32.23333	-97.8	19920820		0	0	0
GHCND:USC00413591	GLEN ROSE 2 W TX US	199.6	32.23333	-97.8	19920821		0	0	0
GHCND:USC00413591	GLEN ROSE 2 W TX US	199.6	32.23333	-97.8	19920822		0	0	0
GHCND:USC00413591	GLEN ROSE 2 W TX US	199.6	32.23333	-97.8	19920823		0	0	0
GHCND:USC00413591	GLEN ROSE 2 W TX US	199.6	32.23333	-97.8	19920824		0	0	0
GHCND:USC00413591	GLEN ROSE 2 W TX US	199.6	32.23333	-97.8	19920825		0	0	0
GHCND:USC00413591	GLEN ROSE 2 W TX US	199.6	32.23333	-97.8	19920826		0	0	0
GHCND:USC00413591	GLEN ROSE 2 W TX US	199.6	32.23333	-97.8	19920827		0	0	0
GHCND:USC00413591	GLEN ROSE 2 W TX US	199.6	32.23333	-97.8	19920828		0	0	0

STATION	STATION_NAME	ELEVATION	LATITUDE	LONGITUDE	DATE	PRCP	SNOW	SNWD
GHCND:USC00413591	GLEN ROSE 2 W TX US	199.6	32.23333	-97.8	19920829		0	0
GHCND:USC00413591	GLEN ROSE 2 W TX US	199.6	32.23333	-97.8	19920830		0	0
GHCND:USC00413591	GLEN ROSE 2 W TX US	199.6	32.23333	-97.8	19920831		0	0
GHCND:USC00413591	GLEN ROSE 2 W TX US	199.6	32.23333	-97.8	19920901		267	0
GHCND:USC00413591	GLEN ROSE 2 W TX US	199.6	32.23333	-97.8	19920902		0	0
GHCND:USC00413591	GLEN ROSE 2 W TX US	199.6	32.23333	-97.8	19920903		0	0
GHCND:USC00413591	GLEN ROSE 2 W TX US	199.6	32.23333	-97.8	19920904		0	0
GHCND:USC00413591	GLEN ROSE 2 W TX US	199.6	32.23333	-97.8	19920905		0	0
GHCND:USC00413591	GLEN ROSE 2 W TX US	199.6	32.23333	-97.8	19920906		0	0
GHCND:USC00413591	GLEN ROSE 2 W TX US	199.6	32.23333	-97.8	19920907		0	0
GHCND:USC00413591	GLEN ROSE 2 W TX US	199.6	32.23333	-97.8	19920908		0	0
GHCND:USC00413591	GLEN ROSE 2 W TX US	199.6	32.23333	-97.8	19920909		0	0
GHCND:USC00413591	GLEN ROSE 2 W TX US	199.6	32.23333	-97.8	19920910		119	0
GHCND:USC00413591	GLEN ROSE 2 W TX US	199.6	32.23333	-97.8	19920911		8	0
GHCND:USC00413591	GLEN ROSE 2 W TX US	199.6	32.23333	-97.8	19920912		0	0
GHCND:USC00413591	GLEN ROSE 2 W TX US	199.6	32.23333	-97.8	19920913		0	0
GHCND:USC00413591	GLEN ROSE 2 W TX US	199.6	32.23333	-97.8	19920914		0	0
GHCND:USC00413591	GLEN ROSE 2 W TX US	199.6	32.23333	-97.8	19920915		0	0
GHCND:USC00413591	GLEN ROSE 2 W TX US	199.6	32.23333	-97.8	19920916		0	0
GHCND:USC00413591	GLEN ROSE 2 W TX US	199.6	32.23333	-97.8	19920917		0	0
GHCND:USC00413591	GLEN ROSE 2 W TX US	199.6	32.23333	-97.8	19920918		0	0
GHCND:USC00413591	GLEN ROSE 2 W TX US	199.6	32.23333	-97.8	19920919		0	0
GHCND:USC00413591	GLEN ROSE 2 W TX US	199.6	32.23333	-97.8	19920920		0	0
GHCND:USC00413591	GLEN ROSE 2 W TX US	199.6	32.23333	-97.8	19920921		30	0
GHCND:USC00413591	GLEN ROSE 2 W TX US	199.6	32.23333	-97.8	19920922		0	0
GHCND:USC00413591	GLEN ROSE 2 W TX US	199.6	32.23333	-97.8	19920923		0	0
GHCND:USC00413591	GLEN ROSE 2 W TX US	199.6	32.23333	-97.8	19920924		0	0
GHCND:USC00413591	GLEN ROSE 2 W TX US	199.6	32.23333	-97.8	19920925		0	0
GHCND:USC00413591	GLEN ROSE 2 W TX US	199.6	32.23333	-97.8	19920926		0	0
GHCND:USC00413591	GLEN ROSE 2 W TX US	199.6	32.23333	-97.8	19920927		0	0
GHCND:USC00413591	GLEN ROSE 2 W TX US	199.6	32.23333	-97.8	19920928		0	0
GHCND:USC00413591	GLEN ROSE 2 W TX US	199.6	32.23333	-97.8	19920929		0	0
GHCND:USC00413591	GLEN ROSE 2 W TX US	199.6	32.23333	-97.8	19920930		0	0
GHCND:USC00413591	GLEN ROSE 2 W TX US	199.6	32.23333	-97.8	19921001		0	0
GHCND:USC00413591	GLEN ROSE 2 W TX US	199.6	32.23333	-97.8	19921002		0	0
GHCND:USC00413591	GLEN ROSE 2 W TX US	199.6	32.23333	-97.8	19921003		0	0
GHCND:USC00413591	GLEN ROSE 2 W TX US	199.6	32.23333	-97.8	19921004		0	0

STATION	STATION_NAME	ELEVATION	LATITUDE	LONGITUDE	DATE	PRCP	SNOW	SNWD
GHCND:USC00413591	GLEN ROSE 2 W TX US	199.6	32.23333	-97.8	19921005	0	0	0
GHCND:USC00413591	GLEN ROSE 2 W TX US	199.6	32.23333	-97.8	19921006	0	0	0
GHCND:USC00413591	GLEN ROSE 2 W TX US	199.6	32.23333	-97.8	19921007	0	0	0
GHCND:USC00413591	GLEN ROSE 2 W TX US	199.6	32.23333	-97.8	19921008	36	0	0
GHCND:USC00413591	GLEN ROSE 2 W TX US	199.6	32.23333	-97.8	19921009	0	0	0
GHCND:USC00413591	GLEN ROSE 2 W TX US	199.6	32.23333	-97.8	19921010	0	0	0
GHCND:USC00413591	GLEN ROSE 2 W TX US	199.6	32.23333	-97.8	19921011	0	0	0
GHCND:USC00413591	GLEN ROSE 2 W TX US	199.6	32.23333	-97.8	19921012	0	0	0
GHCND:USC00413591	GLEN ROSE 2 W TX US	199.6	32.23333	-97.8	19921013	0	0	0
GHCND:USC00413591	GLEN ROSE 2 W TX US	199.6	32.23333	-97.8	19921014	0	0	0
GHCND:USC00413591	GLEN ROSE 2 W TX US	199.6	32.23333	-97.8	19921015	0	0	0
GHCND:USC00413591	GLEN ROSE 2 W TX US	199.6	32.23333	-97.8	19921016	0	0	0
GHCND:USC00413591	GLEN ROSE 2 W TX US	199.6	32.23333	-97.8	19921017	0	0	0
GHCND:USC00413591	GLEN ROSE 2 W TX US	199.6	32.23333	-97.8	19921018	0	0	0
GHCND:USC00413591	GLEN ROSE 2 W TX US	199.6	32.23333	-97.8	19921019	0	0	0
GHCND:USC00413591	GLEN ROSE 2 W TX US	199.6	32.23333	-97.8	19921020	0	0	0
GHCND:USC00413591	GLEN ROSE 2 W TX US	199.6	32.23333	-97.8	19921021	0	0	0
GHCND:USC00413591	GLEN ROSE 2 W TX US	199.6	32.23333	-97.8	19921022	0	0	0
GHCND:USC00413591	GLEN ROSE 2 W TX US	199.6	32.23333	-97.8	19921023	0	0	0
GHCND:USC00413591	GLEN ROSE 2 W TX US	199.6	32.23333	-97.8	19921024	0	0	0
GHCND:USC00413591	GLEN ROSE 2 W TX US	199.6	32.23333	-97.8	19921025	0	0	0
GHCND:USC00413591	GLEN ROSE 2 W TX US	199.6	32.23333	-97.8	19921026	0	0	0
GHCND:USC00413591	GLEN ROSE 2 W TX US	199.6	32.23333	-97.8	19921027	0	0	0
GHCND:USC00413591	GLEN ROSE 2 W TX US	199.6	32.23333	-97.8	19921028	0	0	0
GHCND:USC00413591	GLEN ROSE 2 W TX US	199.6	32.23333	-97.8	19921029	0	0	0
GHCND:USC00413591	GLEN ROSE 2 W TX US	199.6	32.23333	-97.8	19921030	36	0	0
GHCND:USC00413591	GLEN ROSE 2 W TX US	199.6	32.23333	-97.8	19921031	0	0	0
GHCND:USC00413591	GLEN ROSE 2 W TX US	199.6	32.23333	-97.8	19921101	284	0	0
GHCND:USC00413591	GLEN ROSE 2 W TX US	199.6	32.23333	-97.8	19921102	0	0	0
GHCND:USC00413591	GLEN ROSE 2 W TX US	199.6	32.23333	-97.8	19921103	0	0	0
GHCND:USC00413591	GLEN ROSE 2 W TX US	199.6	32.23333	-97.8	19921104	0	0	0
GHCND:USC00413591	GLEN ROSE 2 W TX US	199.6	32.23333	-97.8	19921105	0	0	0
GHCND:USC00413591	GLEN ROSE 2 W TX US	199.6	32.23333	-97.8	19921106	0	0	0
GHCND:USC00413591	GLEN ROSE 2 W TX US	199.6	32.23333	-97.8	19921107	0	0	0
GHCND:USC00413591	GLEN ROSE 2 W TX US	199.6	32.23333	-97.8	19921108	0	0	0
GHCND:USC00413591	GLEN ROSE 2 W TX US	199.6	32.23333	-97.8	19921109	15	0	0
GHCND:USC00413591	GLEN ROSE 2 W TX US	199.6	32.23333	-97.8	19921110	3	0	0

STATION	STATION_NAME	ELEVATION	LATITUDE	LONGITUDE	DATE	PRCP	SNOW	SNWD
GHCND:USC00413591	GLEN ROSE 2 W TX US	199.6	32.23333	-97.8	19921111		0	0
GHCND:USC00413591	GLEN ROSE 2 W TX US	199.6	32.23333	-97.8	19921112		56	0
GHCND:USC00413591	GLEN ROSE 2 W TX US	199.6	32.23333	-97.8	19921113		0	0
GHCND:USC00413591	GLEN ROSE 2 W TX US	199.6	32.23333	-97.8	19921114		0	0
GHCND:USC00413591	GLEN ROSE 2 W TX US	199.6	32.23333	-97.8	19921115		0	0
GHCND:USC00413591	GLEN ROSE 2 W TX US	199.6	32.23333	-97.8	19921116		0	0
GHCND:USC00413591	GLEN ROSE 2 W TX US	199.6	32.23333	-97.8	19921117		0	0
GHCND:USC00413591	GLEN ROSE 2 W TX US	199.6	32.23333	-97.8	19921118		0	0
GHCND:USC00413591	GLEN ROSE 2 W TX US	199.6	32.23333	-97.8	19921119		246	0
GHCND:USC00413591	GLEN ROSE 2 W TX US	199.6	32.23333	-97.8	19921120		5	0
GHCND:USC00413591	GLEN ROSE 2 W TX US	199.6	32.23333	-97.8	19921121		109	0
GHCND:USC00413591	GLEN ROSE 2 W TX US	199.6	32.23333	-97.8	19921122		5	0
GHCND:USC00413591	GLEN ROSE 2 W TX US	199.6	32.23333	-97.8	19921123		0	0
GHCND:USC00413591	GLEN ROSE 2 W TX US	199.6	32.23333	-97.8	19921124		119	0
GHCND:USC00413591	GLEN ROSE 2 W TX US	199.6	32.23333	-97.8	19921125		0	0
GHCND:USC00413591	GLEN ROSE 2 W TX US	199.6	32.23333	-97.8	19921126		0	0
GHCND:USC00413591	GLEN ROSE 2 W TX US	199.6	32.23333	-97.8	19921127		0	0
GHCND:USC00413591	GLEN ROSE 2 W TX US	199.6	32.23333	-97.8	19921128		0	0
GHCND:USC00413591	GLEN ROSE 2 W TX US	199.6	32.23333	-97.8	19921129		0	0
GHCND:USC00413591	GLEN ROSE 2 W TX US	199.6	32.23333	-97.8	19921130		0	0
GHCND:USC00413591	GLEN ROSE 2 W TX US	199.6	32.23333	-97.8	19921201		0	0
GHCND:USC00413591	GLEN ROSE 2 W TX US	199.6	32.23333	-97.8	19921202		0	0
GHCND:USC00413591	GLEN ROSE 2 W TX US	199.6	32.23333	-97.8	19921203		0	0
GHCND:USC00413591	GLEN ROSE 2 W TX US	199.6	32.23333	-97.8	19921204		0	0
GHCND:USC00413591	GLEN ROSE 2 W TX US	199.6	32.23333	-97.8	19921205		0	0
GHCND:USC00413591	GLEN ROSE 2 W TX US	199.6	32.23333	-97.8	19921206		0	0
GHCND:USC00413591	GLEN ROSE 2 W TX US	199.6	32.23333	-97.8	19921207		0	0
GHCND:USC00413591	GLEN ROSE 2 W TX US	199.6	32.23333	-97.8	19921208		18	0
GHCND:USC00413591	GLEN ROSE 2 W TX US	199.6	32.23333	-97.8	19921209		56	0
GHCND:USC00413591	GLEN ROSE 2 W TX US	199.6	32.23333	-97.8	19921210		0	0
GHCND:USC00413591	GLEN ROSE 2 W TX US	199.6	32.23333	-97.8	19921211		0	0
GHCND:USC00413591	GLEN ROSE 2 W TX US	199.6	32.23333	-97.8	19921212		0	0
GHCND:USC00413591	GLEN ROSE 2 W TX US	199.6	32.23333	-97.8	19921213		119	0
GHCND:USC00413591	GLEN ROSE 2 W TX US	199.6	32.23333	-97.8	19921214		417	0
GHCND:USC00413591	GLEN ROSE 2 W TX US	199.6	32.23333	-97.8	19921215		236	0
GHCND:USC00413591	GLEN ROSE 2 W TX US	199.6	32.23333	-97.8	19921216		0	0
GHCND:USC00413591	GLEN ROSE 2 W TX US	199.6	32.23333	-97.8	19921217		8	0

STATION	STATION_NAME	ELEVATION	LATITUDE	LONGITUDE	DATE	PRCP	SNOW	SNWD
GHCND:USC00413591	GLEN ROSE 2 W TX US	199.6	32.23333	-97.8	19921218	0	0	0
GHCND:USC00413591	GLEN ROSE 2 W TX US	199.6	32.23333	-97.8	19921219	0	0	0
GHCND:USC00413591	GLEN ROSE 2 W TX US	199.6	32.23333	-97.8	19921220	0	0	0
GHCND:USC00413591	GLEN ROSE 2 W TX US	199.6	32.23333	-97.8	19921221	0	0	0
GHCND:USC00413591	GLEN ROSE 2 W TX US	199.6	32.23333	-97.8	19921222	0	0	0
GHCND:USC00413591	GLEN ROSE 2 W TX US	199.6	32.23333	-97.8	19921223	0	0	0
GHCND:USC00413591	GLEN ROSE 2 W TX US	199.6	32.23333	-97.8	19921224	0	0	0
GHCND:USC00413591	GLEN ROSE 2 W TX US	199.6	32.23333	-97.8	19921225	0	0	0
GHCND:USC00413591	GLEN ROSE 2 W TX US	199.6	32.23333	-97.8	19921226	0	0	0
GHCND:USC00413591	GLEN ROSE 2 W TX US	199.6	32.23333	-97.8	19921227	0	0	0
GHCND:USC00413591	GLEN ROSE 2 W TX US	199.6	32.23333	-97.8	19921228	0	0	0
GHCND:USC00413591	GLEN ROSE 2 W TX US	199.6	32.23333	-97.8	19921229	0	0	0
GHCND:USC00413591	GLEN ROSE 2 W TX US	199.6	32.23333	-97.8	19921230	0	0	0
GHCND:USC00413591	GLEN ROSE 2 W TX US	199.6	32.23333	-97.8	19921231	0	0	0
GHCND:USC00413591	GLEN ROSE 2 W TX US	199.6	32.23333	-97.8	19930101	97	9999	9999
GHCND:USC00413591	GLEN ROSE 2 W TX US	199.6	32.23333	-97.8	19930102	0	0	0
GHCND:USC00413591	GLEN ROSE 2 W TX US	199.6	32.23333	-97.8	19930103	3	0	0
GHCND:USC00413591	GLEN ROSE 2 W TX US	199.6	32.23333	-97.8	19930104	41	0	0
GHCND:USC00413591	GLEN ROSE 2 W TX US	199.6	32.23333	-97.8	19930105	0	0	0
GHCND:USC00413591	GLEN ROSE 2 W TX US	199.6	32.23333	-97.8	19930106	33	0	0
GHCND:USC00413591	GLEN ROSE 2 W TX US	199.6	32.23333	-97.8	19930107	5	0	0
GHCND:USC00413591	GLEN ROSE 2 W TX US	199.6	32.23333	-97.8	19930108	8	0	0
GHCND:USC00413591	GLEN ROSE 2 W TX US	199.6	32.23333	-97.8	19930109	130	0	0
GHCND:USC00413591	GLEN ROSE 2 W TX US	199.6	32.23333	-97.8	19930110	0	0	0
GHCND:USC00413591	GLEN ROSE 2 W TX US	199.6	32.23333	-97.8	19930111	25	0	0
GHCND:USC00413591	GLEN ROSE 2 W TX US	199.6	32.23333	-97.8	19930112	0	0	0
GHCND:USC00413591	GLEN ROSE 2 W TX US	199.6	32.23333	-97.8	19930113	0	0	0
GHCND:USC00413591	GLEN ROSE 2 W TX US	199.6	32.23333	-97.8	19930114	0	0	0
GHCND:USC00413591	GLEN ROSE 2 W TX US	199.6	32.23333	-97.8	19930115	3	0	0
GHCND:USC00413591	GLEN ROSE 2 W TX US	199.6	32.23333	-97.8	19930116	0	0	0
GHCND:USC00413591	GLEN ROSE 2 W TX US	199.6	32.23333	-97.8	19930117	0	0	0
GHCND:USC00413591	GLEN ROSE 2 W TX US	199.6	32.23333	-97.8	19930118	0	0	0
GHCND:USC00413591	GLEN ROSE 2 W TX US	199.6	32.23333	-97.8	19930119	109	0	0
GHCND:USC00413591	GLEN ROSE 2 W TX US	199.6	32.23333	-97.8	19930120	122	0	0
GHCND:USC00413591	GLEN ROSE 2 W TX US	199.6	32.23333	-97.8	19930121	0	0	0
GHCND:USC00413591	GLEN ROSE 2 W TX US	199.6	32.23333	-97.8	19930122	0	0	0
GHCND:USC00413591	GLEN ROSE 2 W TX US	199.6	32.23333	-97.8	19930123	0	0	0

STATION	STATION_NAME	ELEVATION	LATITUDE	LONGITUDE	DATE	PRCP	SNOW	SNWD
GHCND:USC00413591	GLEN ROSE 2 W TX US	199.6	32.23333	-97.8	19930124		0	0
GHCND:USC00413591	GLEN ROSE 2 W TX US	199.6	32.23333	-97.8	19930125		0	0
GHCND:USC00413591	GLEN ROSE 2 W TX US	199.6	32.23333	-97.8	19930126		0	0
GHCND:USC00413591	GLEN ROSE 2 W TX US	199.6	32.23333	-97.8	19930127		0	0
GHCND:USC00413591	GLEN ROSE 2 W TX US	199.6	32.23333	-97.8	19930128		30	0
GHCND:USC00413591	GLEN ROSE 2 W TX US	199.6	32.23333	-97.8	19930129		99	0
GHCND:USC00413591	GLEN ROSE 2 W TX US	199.6	32.23333	-97.8	19930130		0	0
GHCND:USC00413591	GLEN ROSE 2 W TX US	199.6	32.23333	-97.8	19930131		0	0
GHCND:USC00413591	GLEN ROSE 2 W TX US	199.6	32.23333	-97.8	19930201		0	0
GHCND:USC00413591	GLEN ROSE 2 W TX US	199.6	32.23333	-97.8	19930202		0	0
GHCND:USC00413591	GLEN ROSE 2 W TX US	199.6	32.23333	-97.8	19930203		236	0
GHCND:USC00413591	GLEN ROSE 2 W TX US	199.6	32.23333	-97.8	19930204		15	0
GHCND:USC00413591	GLEN ROSE 2 W TX US	199.6	32.23333	-97.8	19930205		0	0
GHCND:USC00413591	GLEN ROSE 2 W TX US	199.6	32.23333	-97.8	19930206		0	0
GHCND:USC00413591	GLEN ROSE 2 W TX US	199.6	32.23333	-97.8	19930207		0	0
GHCND:USC00413591	GLEN ROSE 2 W TX US	199.6	32.23333	-97.8	19930208		0	0
GHCND:USC00413591	GLEN ROSE 2 W TX US	199.6	32.23333	-97.8	19930209		0	0
GHCND:USC00413591	GLEN ROSE 2 W TX US	199.6	32.23333	-97.8	19930210		86	0
GHCND:USC00413591	GLEN ROSE 2 W TX US	199.6	32.23333	-97.8	19930211		5	0
GHCND:USC00413591	GLEN ROSE 2 W TX US	199.6	32.23333	-97.8	19930212		0	0
GHCND:USC00413591	GLEN ROSE 2 W TX US	199.6	32.23333	-97.8	19930213		0	0
GHCND:USC00413591	GLEN ROSE 2 W TX US	199.6	32.23333	-97.8	19930214		5	0
GHCND:USC00413591	GLEN ROSE 2 W TX US	199.6	32.23333	-97.8	19930215		112	0
GHCND:USC00413591	GLEN ROSE 2 W TX US	199.6	32.23333	-97.8	19930216		0	0
GHCND:USC00413591	GLEN ROSE 2 W TX US	199.6	32.23333	-97.8	19930217		0	0
GHCND:USC00413591	GLEN ROSE 2 W TX US	199.6	32.23333	-97.8	19930218		0	0
GHCND:USC00413591	GLEN ROSE 2 W TX US	199.6	32.23333	-97.8	19930219		0	0
GHCND:USC00413591	GLEN ROSE 2 W TX US	199.6	32.23333	-97.8	19930220		0	0
GHCND:USC00413591	GLEN ROSE 2 W TX US	199.6	32.23333	-97.8	19930221		0	0
GHCND:USC00413591	GLEN ROSE 2 W TX US	199.6	32.23333	-97.8	19930222		0	0
GHCND:USC00413591	GLEN ROSE 2 W TX US	199.6	32.23333	-97.8	19930223		0	0
GHCND:USC00413591	GLEN ROSE 2 W TX US	199.6	32.23333	-97.8	19930224		91	0
GHCND:USC00413591	GLEN ROSE 2 W TX US	199.6	32.23333	-97.8	19930225		213	0
GHCND:USC00413591	GLEN ROSE 2 W TX US	199.6	32.23333	-97.8	19930226		0	0
GHCND:USC00413591	GLEN ROSE 2 W TX US	199.6	32.23333	-97.8	19930227		0	0
GHCND:USC00413591	GLEN ROSE 2 W TX US	199.6	32.23333	-97.8	19930228		56	0
GHCND:USC00413591	GLEN ROSE 2 W TX US	199.6	32.23333	-97.8	19930301		61	0

STATION	STATION_NAME	ELEVATION	LATITUDE	LONGITUDE	DATE	PRCP	SNOW	SNWD
GHCND:USC00413591	GLEN ROSE 2 W TX US	199.6	32.23333	-97.8	19930302	0	0	0
GHCND:USC00413591	GLEN ROSE 2 W TX US	199.6	32.23333	-97.8	19930303	0	0	0
GHCND:USC00413591	GLEN ROSE 2 W TX US	199.6	32.23333	-97.8	19930304	0	0	0
GHCND:USC00413591	GLEN ROSE 2 W TX US	199.6	32.23333	-97.8	19930305	0	0	0
GHCND:USC00413591	GLEN ROSE 2 W TX US	199.6	32.23333	-97.8	19930306	0	0	0
GHCND:USC00413591	GLEN ROSE 2 W TX US	199.6	32.23333	-97.8	19930307	0	0	0
GHCND:USC00413591	GLEN ROSE 2 W TX US	199.6	32.23333	-97.8	19930308	0	0	0
GHCND:USC00413591	GLEN ROSE 2 W TX US	199.6	32.23333	-97.8	19930309	0	0	0
GHCND:USC00413591	GLEN ROSE 2 W TX US	199.6	32.23333	-97.8	19930310	0	0	0
GHCND:USC00413591	GLEN ROSE 2 W TX US	199.6	32.23333	-97.8	19930311	0	30	0
GHCND:USC00413591	GLEN ROSE 2 W TX US	199.6	32.23333	-97.8	19930312	119	0	0
GHCND:USC00413591	GLEN ROSE 2 W TX US	199.6	32.23333	-97.8	19930313	0	0	0
GHCND:USC00413591	GLEN ROSE 2 W TX US	199.6	32.23333	-97.8	19930314	0	0	0
GHCND:USC00413591	GLEN ROSE 2 W TX US	199.6	32.23333	-97.8	19930315	0	0	0
GHCND:USC00413591	GLEN ROSE 2 W TX US	199.6	32.23333	-97.8	19930316	5	0	0
GHCND:USC00413591	GLEN ROSE 2 W TX US	199.6	32.23333	-97.8	19930317	0	0	0
GHCND:USC00413591	GLEN ROSE 2 W TX US	199.6	32.23333	-97.8	19930318	0	0	0
GHCND:USC00413591	GLEN ROSE 2 W TX US	199.6	32.23333	-97.8	19930319	183	0	0
GHCND:USC00413591	GLEN ROSE 2 W TX US	199.6	32.23333	-97.8	19930320	0	0	0
GHCND:USC00413591	GLEN ROSE 2 W TX US	199.6	32.23333	-97.8	19930321	0	0	0
GHCND:USC00413591	GLEN ROSE 2 W TX US	199.6	32.23333	-97.8	19930322	66	0	0
GHCND:USC00413591	GLEN ROSE 2 W TX US	199.6	32.23333	-97.8	19930323	0	0	0
GHCND:USC00413591	GLEN ROSE 2 W TX US	199.6	32.23333	-97.8	19930324	0	0	0
GHCND:USC00413591	GLEN ROSE 2 W TX US	199.6	32.23333	-97.8	19930325	0	0	0
GHCND:USC00413591	GLEN ROSE 2 W TX US	199.6	32.23333	-97.8	19930326	0	0	0
GHCND:USC00413591	GLEN ROSE 2 W TX US	199.6	32.23333	-97.8	19930327	0	0	0
GHCND:USC00413591	GLEN ROSE 2 W TX US	199.6	32.23333	-97.8	19930328	244	0	0
GHCND:USC00413591	GLEN ROSE 2 W TX US	199.6	32.23333	-97.8	19930329	0	0	0
GHCND:USC00413591	GLEN ROSE 2 W TX US	199.6	32.23333	-97.8	19930330	0	0	0
GHCND:USC00413591	GLEN ROSE 2 W TX US	199.6	32.23333	-97.8	19930331	0	0	0
GHCND:USC00413591	GLEN ROSE 2 W TX US	199.6	32.23333	-97.8	19930401	0	0	0
GHCND:USC00413591	GLEN ROSE 2 W TX US	199.6	32.23333	-97.8	19930402	0	0	0
GHCND:USC00413591	GLEN ROSE 2 W TX US	199.6	32.23333	-97.8	19930403	0	0	0
GHCND:USC00413591	GLEN ROSE 2 W TX US	199.6	32.23333	-97.8	19930404	76	0	0
GHCND:USC00413591	GLEN ROSE 2 W TX US	199.6	32.23333	-97.8	19930405	0	0	0
GHCND:USC00413591	GLEN ROSE 2 W TX US	199.6	32.23333	-97.8	19930406	0	0	0
GHCND:USC00413591	GLEN ROSE 2 W TX US	199.6	32.23333	-97.8	19930407	102	0	0

STATION	STATION_NAME	ELEVATION	LATITUDE	LONGITUDE	DATE	PRCP	SNOW	SNWD
GHCND:USC00413591	GLEN ROSE 2 W TX US	199.6	32.23333	-97.8	19930408		5	0
GHCND:USC00413591	GLEN ROSE 2 W TX US	199.6	32.23333	-97.8	19930409		0	0
GHCND:USC00413591	GLEN ROSE 2 W TX US	199.6	32.23333	-97.8	19930410		0	0
GHCND:USC00413591	GLEN ROSE 2 W TX US	199.6	32.23333	-97.8	19930411		0	0
GHCND:USC00413591	GLEN ROSE 2 W TX US	199.6	32.23333	-97.8	19930412		0	0
GHCND:USC00413591	GLEN ROSE 2 W TX US	199.6	32.23333	-97.8	19930413		0	0
GHCND:USC00413591	GLEN ROSE 2 W TX US	199.6	32.23333	-97.8	19930414		107	0
GHCND:USC00413591	GLEN ROSE 2 W TX US	199.6	32.23333	-97.8	19930415		0	0
GHCND:USC00413591	GLEN ROSE 2 W TX US	199.6	32.23333	-97.8	19930416		0	0
GHCND:USC00413591	GLEN ROSE 2 W TX US	199.6	32.23333	-97.8	19930417		0	0
GHCND:USC00413591	GLEN ROSE 2 W TX US	199.6	32.23333	-97.8	19930418		152	0
GHCND:USC00413591	GLEN ROSE 2 W TX US	199.6	32.23333	-97.8	19930419		0	0
GHCND:USC00413591	GLEN ROSE 2 W TX US	199.6	32.23333	-97.8	19930420		0	0
GHCND:USC00413591	GLEN ROSE 2 W TX US	199.6	32.23333	-97.8	19930421		0	0
GHCND:USC00413591	GLEN ROSE 2 W TX US	199.6	32.23333	-97.8	19930422		0	0
GHCND:USC00413591	GLEN ROSE 2 W TX US	199.6	32.23333	-97.8	19930423		0	0
GHCND:USC00413591	GLEN ROSE 2 W TX US	199.6	32.23333	-97.8	19930424		0	0
GHCND:USC00413591	GLEN ROSE 2 W TX US	199.6	32.23333	-97.8	19930425		0	0
GHCND:USC00413591	GLEN ROSE 2 W TX US	199.6	32.23333	-97.8	19930426		0	0
GHCND:USC00413591	GLEN ROSE 2 W TX US	199.6	32.23333	-97.8	19930427		0	0
GHCND:USC00413591	GLEN ROSE 2 W TX US	199.6	32.23333	-97.8	19930428		0	0
GHCND:USC00413591	GLEN ROSE 2 W TX US	199.6	32.23333	-97.8	19930429		267	0
GHCND:USC00413591	GLEN ROSE 2 W TX US	199.6	32.23333	-97.8	19930430		0	0
GHCND:USC00413591	GLEN ROSE 2 W TX US	199.6	32.23333	-97.8	19930501		0	0
GHCND:USC00413591	GLEN ROSE 2 W TX US	199.6	32.23333	-97.8	19930502		211	0
GHCND:USC00413591	GLEN ROSE 2 W TX US	199.6	32.23333	-97.8	19930503		0	0
GHCND:USC00413591	GLEN ROSE 2 W TX US	199.6	32.23333	-97.8	19930504		0	0
GHCND:USC00413591	GLEN ROSE 2 W TX US	199.6	32.23333	-97.8	19930505		89	0
GHCND:USC00413591	GLEN ROSE 2 W TX US	199.6	32.23333	-97.8	19930506		0	0
GHCND:USC00413591	GLEN ROSE 2 W TX US	199.6	32.23333	-97.8	19930507		0	0
GHCND:USC00413591	GLEN ROSE 2 W TX US	199.6	32.23333	-97.8	19930508		0	0
GHCND:USC00413591	GLEN ROSE 2 W TX US	199.6	32.23333	-97.8	19930509		130	0
GHCND:USC00413591	GLEN ROSE 2 W TX US	199.6	32.23333	-97.8	19930510		0	0
GHCND:USC00413591	GLEN ROSE 2 W TX US	199.6	32.23333	-97.8	19930511		0	0
GHCND:USC00413591	GLEN ROSE 2 W TX US	199.6	32.23333	-97.8	19930512		0	0
GHCND:USC00413591	GLEN ROSE 2 W TX US	199.6	32.23333	-97.8	19930513		0	0
GHCND:USC00413591	GLEN ROSE 2 W TX US	199.6	32.23333	-97.8	19930514		0	0



STATION	STATION_NAME	ELEVATION	LATITUDE	LONGITUDE	DATE	PRCP	SNOW	SNWD	
GHCND:USC00413591	GLEN ROSE 2 W TX US	199.6	32.23333	-97.8	19930515		0	0	0
GHCND:USC00413591	GLEN ROSE 2 W TX US	199.6	32.23333	-97.8	19930516		0	0	0
GHCND:USC00413591	GLEN ROSE 2 W TX US	199.6	32.23333	-97.8	19930517		0	0	0
GHCND:USC00413591	GLEN ROSE 2 W TX US	199.6	32.23333	-97.8	19930518		0	0	0
GHCND:USC00413591	GLEN ROSE 2 W TX US	199.6	32.23333	-97.8	19930519		0	0	0
GHCND:USC00413591	GLEN ROSE 2 W TX US	199.6	32.23333	-97.8	19930520		0	0	0
GHCND:USC00413591	GLEN ROSE 2 W TX US	199.6	32.23333	-97.8	19930521		0	0	0
GHCND:USC00413591	GLEN ROSE 2 W TX US	199.6	32.23333	-97.8	19930522		0	0	0
GHCND:USC00413591	GLEN ROSE 2 W TX US	199.6	32.23333	-97.8	19930523		137	0	0
GHCND:USC00413591	GLEN ROSE 2 W TX US	199.6	32.23333	-97.8	19930524		0	0	0
GHCND:USC00413591	GLEN ROSE 2 W TX US	199.6	32.23333	-97.8	19930525		0	0	0
GHCND:USC00413591	GLEN ROSE 2 W TX US	199.6	32.23333	-97.8	19930526		0	0	0
GHCND:USC00413591	GLEN ROSE 2 W TX US	199.6	32.23333	-97.8	19930527		0	0	0
GHCND:USC00413591	GLEN ROSE 2 W TX US	199.6	32.23333	-97.8	19930528		191	0	0
GHCND:USC00413591	GLEN ROSE 2 W TX US	199.6	32.23333	-97.8	19930529		18	0	0
GHCND:USC00413591	GLEN ROSE 2 W TX US	199.6	32.23333	-97.8	19930530		0	0	0
GHCND:USC00413591	GLEN ROSE 2 W TX US	199.6	32.23333	-97.8	19930531		0	0	0
GHCND:USC00413591	GLEN ROSE 2 W TX US	199.6	32.23333	-97.8	19930601		0	0	0
GHCND:USC00413591	GLEN ROSE 2 W TX US	199.6	32.23333	-97.8	19930602		0	0	0
GHCND:USC00413591	GLEN ROSE 2 W TX US	199.6	32.23333	-97.8	19930603		0	0	0
GHCND:USC00413591	GLEN ROSE 2 W TX US	199.6	32.23333	-97.8	19930604		0	0	0
GHCND:USC00413591	GLEN ROSE 2 W TX US	199.6	32.23333	-97.8	19930605		0	0	0
GHCND:USC00413591	GLEN ROSE 2 W TX US	199.6	32.23333	-97.8	19930606		0	0	0
GHCND:USC00413591	GLEN ROSE 2 W TX US	199.6	32.23333	-97.8	19930607		0	0	0
GHCND:USC00413591	GLEN ROSE 2 W TX US	199.6	32.23333	-97.8	19930608		0	0	0
GHCND:USC00413591	GLEN ROSE 2 W TX US	199.6	32.23333	-97.8	19930609		0	0	0
GHCND:USC00413591	GLEN ROSE 2 W TX US	199.6	32.23333	-97.8	19930610		297	0	0
GHCND:USC00413591	GLEN ROSE 2 W TX US	199.6	32.23333	-97.8	19930611		25	0	0
GHCND:USC00413591	GLEN ROSE 2 W TX US	199.6	32.23333	-97.8	19930612		0	0	0
GHCND:USC00413591	GLEN ROSE 2 W TX US	199.6	32.23333	-97.8	19930613		0	0	0
GHCND:USC00413591	GLEN ROSE 2 W TX US	199.6	32.23333	-97.8	19930614		0	0	0
GHCND:USC00413591	GLEN ROSE 2 W TX US	199.6	32.23333	-97.8	19930615		0	0	0
GHCND:USC00413591	GLEN ROSE 2 W TX US	199.6	32.23333	-97.8	19930616		30	0	0
GHCND:USC00413591	GLEN ROSE 2 W TX US	199.6	32.23333	-97.8	19930617		0	0	0
GHCND:USC00413591	GLEN ROSE 2 W TX US	199.6	32.23333	-97.8	19930618		46	0	0
GHCND:USC00413591	GLEN ROSE 2 W TX US	199.6	32.23333	-97.8	19930619		0	0	0
GHCND:USC00413591	GLEN ROSE 2 W TX US	199.6	32.23333	-97.8	19930620		0	0	0

STATION	STATION_NAME	ELEVATION	LATITUDE	LONGITUDE	DATE	PRCP	SNOW	SNWD
GHCND:USC00413591	GLEN ROSE 2 W TX US	199.6	32.23333	-97.8	19930621		0	0
GHCND:USC00413591	GLEN ROSE 2 W TX US	199.6	32.23333	-97.8	19930622		0	0
GHCND:USC00413591	GLEN ROSE 2 W TX US	199.6	32.23333	-97.8	19930623		36	0
GHCND:USC00413591	GLEN ROSE 2 W TX US	199.6	32.23333	-97.8	19930624		0	0
GHCND:USC00413591	GLEN ROSE 2 W TX US	199.6	32.23333	-97.8	19930625		290	0
GHCND:USC00413591	GLEN ROSE 2 W TX US	199.6	32.23333	-97.8	19930626		318	0
GHCND:USC00413591	GLEN ROSE 2 W TX US	199.6	32.23333	-97.8	19930627		0	0
GHCND:USC00413591	GLEN ROSE 2 W TX US	199.6	32.23333	-97.8	19930628		0	0
GHCND:USC00413591	GLEN ROSE 2 W TX US	199.6	32.23333	-97.8	19930629		0	0
GHCND:USC00413591	GLEN ROSE 2 W TX US	199.6	32.23333	-97.8	19930630		0	0
GHCND:USC00413591	GLEN ROSE 2 W TX US	199.6	32.23333	-97.8	19930701		0	0
GHCND:USC00413591	GLEN ROSE 2 W TX US	199.6	32.23333	-97.8	19930702		0	0
GHCND:USC00413591	GLEN ROSE 2 W TX US	199.6	32.23333	-97.8	19930703		0	0
GHCND:USC00413591	GLEN ROSE 2 W TX US	199.6	32.23333	-97.8	19930704		0	0
GHCND:USC00413591	GLEN ROSE 2 W TX US	199.6	32.23333	-97.8	19930705		0	0
GHCND:USC00413591	GLEN ROSE 2 W TX US	199.6	32.23333	-97.8	19930706		0	0
GHCND:USC00413591	GLEN ROSE 2 W TX US	199.6	32.23333	-97.8	19930707		0	0
GHCND:USC00413591	GLEN ROSE 2 W TX US	199.6	32.23333	-97.8	19930708		0	0
GHCND:USC00413591	GLEN ROSE 2 W TX US	199.6	32.23333	-97.8	19930709		0	0
GHCND:USC00413591	GLEN ROSE 2 W TX US	199.6	32.23333	-97.8	19930710		0	0
GHCND:USC00413591	GLEN ROSE 2 W TX US	199.6	32.23333	-97.8	19930711		0	0
GHCND:USC00413591	GLEN ROSE 2 W TX US	199.6	32.23333	-97.8	19930712		0	0
GHCND:USC00413591	GLEN ROSE 2 W TX US	199.6	32.23333	-97.8	19930713		0	0
GHCND:USC00413591	GLEN ROSE 2 W TX US	199.6	32.23333	-97.8	19930714		0	0
GHCND:USC00413591	GLEN ROSE 2 W TX US	199.6	32.23333	-97.8	19930715		0	0
GHCND:USC00413591	GLEN ROSE 2 W TX US	199.6	32.23333	-97.8	19930716		0	0
GHCND:USC00413591	GLEN ROSE 2 W TX US	199.6	32.23333	-97.8	19930717		0	0
GHCND:USC00413591	GLEN ROSE 2 W TX US	199.6	32.23333	-97.8	19930718		0	0
GHCND:USC00413591	GLEN ROSE 2 W TX US	199.6	32.23333	-97.8	19930719		0	0
GHCND:USC00413591	GLEN ROSE 2 W TX US	199.6	32.23333	-97.8	19930720		0	0
GHCND:USC00413591	GLEN ROSE 2 W TX US	199.6	32.23333	-97.8	19930721		0	0
GHCND:USC00413591	GLEN ROSE 2 W TX US	199.6	32.23333	-97.8	19930722		0	0
GHCND:USC00413591	GLEN ROSE 2 W TX US	199.6	32.23333	-97.8	19930723		0	0
GHCND:USC00413591	GLEN ROSE 2 W TX US	199.6	32.23333	-97.8	19930724		0	0
GHCND:USC00413591	GLEN ROSE 2 W TX US	199.6	32.23333	-97.8	19930725		0	0
GHCND:USC00413591	GLEN ROSE 2 W TX US	199.6	32.23333	-97.8	19930726		0	0
GHCND:USC00413591	GLEN ROSE 2 W TX US	199.6	32.23333	-97.8	19930727		0	0

STATION	STATION_NAME	ELEVATION	LATITUDE	LONGITUDE	DATE	PRCP	SNOW	SNWD
GHCND:USC00413591	GLEN ROSE 2 W TX US	199.6	32.23333	-97.8	19930728	0	0	0
GHCND:USC00413591	GLEN ROSE 2 W TX US	199.6	32.23333	-97.8	19930729	0	0	0
GHCND:USC00413591	GLEN ROSE 2 W TX US	199.6	32.23333	-97.8	19930730	0	0	0
GHCND:USC00413591	GLEN ROSE 2 W TX US	199.6	32.23333	-97.8	19930731	0	0	0
GHCND:USC00413591	GLEN ROSE 2 W TX US	199.6	32.23333	-97.8	19930801	0	0	0
GHCND:USC00413591	GLEN ROSE 2 W TX US	199.6	32.23333	-97.8	19930802	0	0	0
GHCND:USC00413591	GLEN ROSE 2 W TX US	199.6	32.23333	-97.8	19930803	8	0	0
GHCND:USC00413591	GLEN ROSE 2 W TX US	199.6	32.23333	-97.8	19930804	25	0	0
GHCND:USC00413591	GLEN ROSE 2 W TX US	199.6	32.23333	-97.8	19930805	5	0	0
GHCND:USC00413591	GLEN ROSE 2 W TX US	199.6	32.23333	-97.8	19930806	0	0	0
GHCND:USC00413591	GLEN ROSE 2 W TX US	199.6	32.23333	-97.8	19930807	13	0	0
GHCND:USC00413591	GLEN ROSE 2 W TX US	199.6	32.23333	-97.8	19930808	0	0	0
GHCND:USC00413591	GLEN ROSE 2 W TX US	199.6	32.23333	-97.8	19930809	0	0	0
GHCND:USC00413591	GLEN ROSE 2 W TX US	199.6	32.23333	-97.8	19930810	0	0	0
GHCND:USC00413591	GLEN ROSE 2 W TX US	199.6	32.23333	-97.8	19930811	0	0	0
GHCND:USC00413591	GLEN ROSE 2 W TX US	199.6	32.23333	-97.8	19930812	0	0	0
GHCND:USC00413591	GLEN ROSE 2 W TX US	199.6	32.23333	-97.8	19930813	0	0	0
GHCND:USC00413591	GLEN ROSE 2 W TX US	199.6	32.23333	-97.8	19930814	0	0	0
GHCND:USC00413591	GLEN ROSE 2 W TX US	199.6	32.23333	-97.8	19930815	0	0	0
GHCND:USC00413591	GLEN ROSE 2 W TX US	199.6	32.23333	-97.8	19930816	0	0	0
GHCND:USC00413591	GLEN ROSE 2 W TX US	199.6	32.23333	-97.8	19930817	0	0	0
GHCND:USC00413591	GLEN ROSE 2 W TX US	199.6	32.23333	-97.8	19930818	0	0	0
GHCND:USC00413591	GLEN ROSE 2 W TX US	199.6	32.23333	-97.8	19930819	0	0	0
GHCND:USC00413591	GLEN ROSE 2 W TX US	199.6	32.23333	-97.8	19930820	0	0	0
GHCND:USC00413591	GLEN ROSE 2 W TX US	199.6	32.23333	-97.8	19930821	0	0	0
GHCND:USC00413591	GLEN ROSE 2 W TX US	199.6	32.23333	-97.8	19930822	0	0	0
GHCND:USC00413591	GLEN ROSE 2 W TX US	199.6	32.23333	-97.8	19930823	20	0	0
GHCND:USC00413591	GLEN ROSE 2 W TX US	199.6	32.23333	-97.8	19930824	18	0	0
GHCND:USC00413591	GLEN ROSE 2 W TX US	199.6	32.23333	-97.8	19930825	0	0	0
GHCND:USC00413591	GLEN ROSE 2 W TX US	199.6	32.23333	-97.8	19930826	0	0	0
GHCND:USC00413591	GLEN ROSE 2 W TX US	199.6	32.23333	-97.8	19930827	0	0	0
GHCND:USC00413591	GLEN ROSE 2 W TX US	199.6	32.23333	-97.8	19930828	0	0	0
GHCND:USC00413591	GLEN ROSE 2 W TX US	199.6	32.23333	-97.8	19930829	0	0	0
GHCND:USC00413591	GLEN ROSE 2 W TX US	199.6	32.23333	-97.8	19930830	0	0	0
GHCND:USC00413591	GLEN ROSE 2 W TX US	199.6	32.23333	-97.8	19930831	112	0	0
GHCND:USC00413591	GLEN ROSE 2 W TX US	199.6	32.23333	-97.8	19930901	0	0	0
GHCND:USC00413591	GLEN ROSE 2 W TX US	199.6	32.23333	-97.8	19930902	0	0	0

STATION	STATION_NAME	ELEVATION	LATITUDE	LONGITUDE	DATE	PRCP	SNOW	SNWD
GHCND:USC00413591	GLEN ROSE 2 W TX US	199.6	32.23333	-97.8	19930903		5	0
GHCND:USC00413591	GLEN ROSE 2 W TX US	199.6	32.23333	-97.8	19930904		0	0
GHCND:USC00413591	GLEN ROSE 2 W TX US	199.6	32.23333	-97.8	19930905		0	0
GHCND:USC00413591	GLEN ROSE 2 W TX US	199.6	32.23333	-97.8	19930906		0	0
GHCND:USC00413591	GLEN ROSE 2 W TX US	199.6	32.23333	-97.8	19930907		0	0
GHCND:USC00413591	GLEN ROSE 2 W TX US	199.6	32.23333	-97.8	19930908		0	0
GHCND:USC00413591	GLEN ROSE 2 W TX US	199.6	32.23333	-97.8	19930909		0	0
GHCND:USC00413591	GLEN ROSE 2 W TX US	199.6	32.23333	-97.8	19930910		0	0
GHCND:USC00413591	GLEN ROSE 2 W TX US	199.6	32.23333	-97.8	19930911		0	0
GHCND:USC00413591	GLEN ROSE 2 W TX US	199.6	32.23333	-97.8	19930912		0	0
GHCND:USC00413591	GLEN ROSE 2 W TX US	199.6	32.23333	-97.8	19930913		64	0
GHCND:USC00413591	GLEN ROSE 2 W TX US	199.6	32.23333	-97.8	19930914		310	0
GHCND:USC00413591	GLEN ROSE 2 W TX US	199.6	32.23333	-97.8	19930915		0	0
GHCND:USC00413591	GLEN ROSE 2 W TX US	199.6	32.23333	-97.8	19930916		0	0
GHCND:USC00413591	GLEN ROSE 2 W TX US	199.6	32.23333	-97.8	19930917		0	0
GHCND:USC00413591	GLEN ROSE 2 W TX US	199.6	32.23333	-97.8	19930918		0	0
GHCND:USC00413591	GLEN ROSE 2 W TX US	199.6	32.23333	-97.8	19930919		0	0
GHCND:USC00413591	GLEN ROSE 2 W TX US	199.6	32.23333	-97.8	19930920		0	0
GHCND:USC00413591	GLEN ROSE 2 W TX US	199.6	32.23333	-97.8	19930921		0	0
GHCND:USC00413591	GLEN ROSE 2 W TX US	199.6	32.23333	-97.8	19930922		0	0
GHCND:USC00413591	GLEN ROSE 2 W TX US	199.6	32.23333	-97.8	19930923		0	0
GHCND:USC00413591	GLEN ROSE 2 W TX US	199.6	32.23333	-97.8	19930924		0	0
GHCND:USC00413591	GLEN ROSE 2 W TX US	199.6	32.23333	-97.8	19930925		180	0
GHCND:USC00413591	GLEN ROSE 2 W TX US	199.6	32.23333	-97.8	19930926		76	0
GHCND:USC00413591	GLEN ROSE 2 W TX US	199.6	32.23333	-97.8	19930927		0	0
GHCND:USC00413591	GLEN ROSE 2 W TX US	199.6	32.23333	-97.8	19930928		0	0
GHCND:USC00413591	GLEN ROSE 2 W TX US	199.6	32.23333	-97.8	19930929		0	0
GHCND:USC00413591	GLEN ROSE 2 W TX US	199.6	32.23333	-97.8	19930930		0	0
GHCND:USC00413591	GLEN ROSE 2 W TX US	199.6	32.23333	-97.8	19931001		0	0
GHCND:USC00413591	GLEN ROSE 2 W TX US	199.6	32.23333	-97.8	19931002		0	0
GHCND:USC00413591	GLEN ROSE 2 W TX US	199.6	32.23333	-97.8	19931003		51	0
GHCND:USC00413591	GLEN ROSE 2 W TX US	199.6	32.23333	-97.8	19931004		51	0
GHCND:USC00413591	GLEN ROSE 2 W TX US	199.6	32.23333	-97.8	19931005		0	0
GHCND:USC00413591	GLEN ROSE 2 W TX US	199.6	32.23333	-97.8	19931006		0	0
GHCND:USC00413591	GLEN ROSE 2 W TX US	199.6	32.23333	-97.8	19931007		0	0
GHCND:USC00413591	GLEN ROSE 2 W TX US	199.6	32.23333	-97.8	19931008		0	0
GHCND:USC00413591	GLEN ROSE 2 W TX US	199.6	32.23333	-97.8	19931009		0	0

STATION	STATION_NAME	ELEVATION	LATITUDE	LONGITUDE	DATE	PRCP	SNOW	SNWD
GHCND:USC00413591	GLEN ROSE 2 W TX US	199.6	32.23333	-97.8	19931010	0	0	0
GHCND:USC00413591	GLEN ROSE 2 W TX US	199.6	32.23333	-97.8	19931011	0	0	0
GHCND:USC00413591	GLEN ROSE 2 W TX US	199.6	32.23333	-97.8	19931012	0	0	0
GHCND:USC00413591	GLEN ROSE 2 W TX US	199.6	32.23333	-97.8	19931013	528	0	0
GHCND:USC00413591	GLEN ROSE 2 W TX US	199.6	32.23333	-97.8	19931014	0	0	0
GHCND:USC00413591	GLEN ROSE 2 W TX US	199.6	32.23333	-97.8	19931015	0	0	0
GHCND:USC00413591	GLEN ROSE 2 W TX US	199.6	32.23333	-97.8	19931016	0	0	0
GHCND:USC00413591	GLEN ROSE 2 W TX US	199.6	32.23333	-97.8	19931017	0	0	0
GHCND:USC00413591	GLEN ROSE 2 W TX US	199.6	32.23333	-97.8	19931018	655	0	0
GHCND:USC00413591	GLEN ROSE 2 W TX US	199.6	32.23333	-97.8	19931019	112	0	0
GHCND:USC00413591	GLEN ROSE 2 W TX US	199.6	32.23333	-97.8	19931020	145	0	0
GHCND:USC00413591	GLEN ROSE 2 W TX US	199.6	32.23333	-97.8	19931021	0	0	0
GHCND:USC00413591	GLEN ROSE 2 W TX US	199.6	32.23333	-97.8	19931022	0	0	0
GHCND:USC00413591	GLEN ROSE 2 W TX US	199.6	32.23333	-97.8	19931023	0	0	0
GHCND:USC00413591	GLEN ROSE 2 W TX US	199.6	32.23333	-97.8	19931024	0	0	0
GHCND:USC00413591	GLEN ROSE 2 W TX US	199.6	32.23333	-97.8	19931025	0	0	0
GHCND:USC00413591	GLEN ROSE 2 W TX US	199.6	32.23333	-97.8	19931026	0	0	0
GHCND:USC00413591	GLEN ROSE 2 W TX US	199.6	32.23333	-97.8	19931027	0	0	0
GHCND:USC00413591	GLEN ROSE 2 W TX US	199.6	32.23333	-97.8	19931028	0	0	0
GHCND:USC00413591	GLEN ROSE 2 W TX US	199.6	32.23333	-97.8	19931029	23	9999	9999
GHCND:USC00413591	GLEN ROSE 2 W TX US	199.6	32.23333	-97.8	19931030	0	0	0
GHCND:USC00413591	GLEN ROSE 2 W TX US	199.6	32.23333	-97.8	19931031	0	0	0
GHCND:USC00413591	GLEN ROSE 2 W TX US	199.6	32.23333	-97.8	19931101	0	0	0
GHCND:USC00413591	GLEN ROSE 2 W TX US	199.6	32.23333	-97.8	19931102	10	0	0
GHCND:USC00413591	GLEN ROSE 2 W TX US	199.6	32.23333	-97.8	19931103	0	0	0
GHCND:USC00413591	GLEN ROSE 2 W TX US	199.6	32.23333	-97.8	19931104	0	0	0
GHCND:USC00413591	GLEN ROSE 2 W TX US	199.6	32.23333	-97.8	19931105	0	0	0
GHCND:USC00413591	GLEN ROSE 2 W TX US	199.6	32.23333	-97.8	19931106	0	0	0
GHCND:USC00413591	GLEN ROSE 2 W TX US	199.6	32.23333	-97.8	19931107	0	0	0
GHCND:USC00413591	GLEN ROSE 2 W TX US	199.6	32.23333	-97.8	19931108	0	0	0
GHCND:USC00413591	GLEN ROSE 2 W TX US	199.6	32.23333	-97.8	19931109	3	0	0
GHCND:USC00413591	GLEN ROSE 2 W TX US	199.6	32.23333	-97.8	19931110	0	0	0
GHCND:USC00413591	GLEN ROSE 2 W TX US	199.6	32.23333	-97.8	19931111	0	0	0
GHCND:USC00413591	GLEN ROSE 2 W TX US	199.6	32.23333	-97.8	19931112	10	0	0
GHCND:USC00413591	GLEN ROSE 2 W TX US	199.6	32.23333	-97.8	19931113	0	0	0
GHCND:USC00413591	GLEN ROSE 2 W TX US	199.6	32.23333	-97.8	19931114	117	0	0
GHCND:USC00413591	GLEN ROSE 2 W TX US	199.6	32.23333	-97.8	19931115	0	0	0

STATION	STATION_NAME	ELEVATION	LATITUDE	LONGITUDE	DATE	PRCP	SNOW	SNWD
GHCND:USC00413591	GLEN ROSE 2 W TX US	199.6	32.23333	-97.8	19931116		107	0 0
GHCND:USC00413591	GLEN ROSE 2 W TX US	199.6	32.23333	-97.8	19931117		0	0 0
GHCND:USC00413591	GLEN ROSE 2 W TX US	199.6	32.23333	-97.8	19931118		0	0 0
GHCND:USC00413591	GLEN ROSE 2 W TX US	199.6	32.23333	-97.8	19931119		0	0 0
GHCND:USC00413591	GLEN ROSE 2 W TX US	199.6	32.23333	-97.8	19931120		0	0 0
GHCND:USC00413591	GLEN ROSE 2 W TX US	199.6	32.23333	-97.8	19931121		0	0 0
GHCND:USC00413591	GLEN ROSE 2 W TX US	199.6	32.23333	-97.8	19931122		0	0 0
GHCND:USC00413591	GLEN ROSE 2 W TX US	199.6	32.23333	-97.8	19931123		0	0 0
GHCND:USC00413591	GLEN ROSE 2 W TX US	199.6	32.23333	-97.8	19931124		0	0 0
GHCND:USC00413591	GLEN ROSE 2 W TX US	199.6	32.23333	-97.8	19931125		91	20 25
GHCND:USC00413591	GLEN ROSE 2 W TX US	199.6	32.23333	-97.8	19931126		0	0 9999
GHCND:USC00413591	GLEN ROSE 2 W TX US	199.6	32.23333	-97.8	19931127		0	0 9999
GHCND:USC00413591	GLEN ROSE 2 W TX US	199.6	32.23333	-97.8	19931128		0	0 9999
GHCND:USC00413591	GLEN ROSE 2 W TX US	199.6	32.23333	-97.8	19931129		0	0 0
GHCND:USC00413591	GLEN ROSE 2 W TX US	199.6	32.23333	-97.8	19931130		0	0 0
GHCND:USC00413591	GLEN ROSE 2 W TX US	199.6	32.23333	-97.8	19931201		0	0 0
GHCND:USC00413591	GLEN ROSE 2 W TX US	199.6	32.23333	-97.8	19931202		8	0 0
GHCND:USC00413591	GLEN ROSE 2 W TX US	199.6	32.23333	-97.8	19931203		157	0 0
GHCND:USC00413591	GLEN ROSE 2 W TX US	199.6	32.23333	-97.8	19931204		0	0 0
GHCND:USC00413591	GLEN ROSE 2 W TX US	199.6	32.23333	-97.8	19931205		0	0 0
GHCND:USC00413591	GLEN ROSE 2 W TX US	199.6	32.23333	-97.8	19931206		0	0 0
GHCND:USC00413591	GLEN ROSE 2 W TX US	199.6	32.23333	-97.8	19931207		0	0 0
GHCND:USC00413591	GLEN ROSE 2 W TX US	199.6	32.23333	-97.8	19931208		0	0 0
GHCND:USC00413591	GLEN ROSE 2 W TX US	199.6	32.23333	-97.8	19931209		0	0 0
GHCND:USC00413591	GLEN ROSE 2 W TX US	199.6	32.23333	-97.8	19931210		0	0 0
GHCND:USC00413591	GLEN ROSE 2 W TX US	199.6	32.23333	-97.8	19931211		0	0 0
GHCND:USC00413591	GLEN ROSE 2 W TX US	199.6	32.23333	-97.8	19931212		0	0 0
GHCND:USC00413591	GLEN ROSE 2 W TX US	199.6	32.23333	-97.8	19931213		178	0 0
GHCND:USC00413591	GLEN ROSE 2 W TX US	199.6	32.23333	-97.8	19931214		0	0 0
GHCND:USC00413591	GLEN ROSE 2 W TX US	199.6	32.23333	-97.8	19931215		0	0 0
GHCND:USC00413591	GLEN ROSE 2 W TX US	199.6	32.23333	-97.8	19931216		0	0 0
GHCND:USC00413591	GLEN ROSE 2 W TX US	199.6	32.23333	-97.8	19931217		0	0 0
GHCND:USC00413591	GLEN ROSE 2 W TX US	199.6	32.23333	-97.8	19931218		0	0 0
GHCND:USC00413591	GLEN ROSE 2 W TX US	199.6	32.23333	-97.8	19931219		0	0 0
GHCND:USC00413591	GLEN ROSE 2 W TX US	199.6	32.23333	-97.8	19931220		0	0 0
GHCND:USC00413591	GLEN ROSE 2 W TX US	199.6	32.23333	-97.8	19931221		0	0 0
GHCND:USC00413591	GLEN ROSE 2 W TX US	199.6	32.23333	-97.8	19931222		180	9999 9999

STATION	STATION_NAME	ELEVATION	LATITUDE	LONGITUDE	DATE	PRCP	SNOW	SNWD
GHCND:USC00413591	GLEN ROSE 2 W TX US	199.6	32.23333	-97.8	19931223	0	0	0
GHCND:USC00413591	GLEN ROSE 2 W TX US	199.6	32.23333	-97.8	19931224	0	0	0
GHCND:USC00413591	GLEN ROSE 2 W TX US	199.6	32.23333	-97.8	19931225	0	0	0
GHCND:USC00413591	GLEN ROSE 2 W TX US	199.6	32.23333	-97.8	19931226	0	0	0
GHCND:USC00413591	GLEN ROSE 2 W TX US	199.6	32.23333	-97.8	19931227	0	0	0
GHCND:USC00413591	GLEN ROSE 2 W TX US	199.6	32.23333	-97.8	19931228	0	0	0
GHCND:USC00413591	GLEN ROSE 2 W TX US	199.6	32.23333	-97.8	19931229	0	0	0
GHCND:USC00413591	GLEN ROSE 2 W TX US	199.6	32.23333	-97.8	19931230	0	0	0
GHCND:USC00413591	GLEN ROSE 2 W TX US	199.6	32.23333	-97.8	19931231	0	0	0
GHCND:USC00413591	GLEN ROSE 2 W TX US	199.6	32.23333	-97.8	19940101	0	0	0
GHCND:USC00413591	GLEN ROSE 2 W TX US	199.6	32.23333	-97.8	19940102	0	0	0
GHCND:USC00413591	GLEN ROSE 2 W TX US	199.6	32.23333	-97.8	19940103	0	0	0
GHCND:USC00413591	GLEN ROSE 2 W TX US	199.6	32.23333	-97.8	19940104	0	0	0
GHCND:USC00413591	GLEN ROSE 2 W TX US	199.6	32.23333	-97.8	19940105	0	0	0
GHCND:USC00413591	GLEN ROSE 2 W TX US	199.6	32.23333	-97.8	19940106	0	0	0
GHCND:USC00413591	GLEN ROSE 2 W TX US	199.6	32.23333	-97.8	19940107	0	0	0
GHCND:USC00413591	GLEN ROSE 2 W TX US	199.6	32.23333	-97.8	19940108	0	0	0
GHCND:USC00413591	GLEN ROSE 2 W TX US	199.6	32.23333	-97.8	19940109	0	0	0
GHCND:USC00413591	GLEN ROSE 2 W TX US	199.6	32.23333	-97.8	19940110	0	0	0
GHCND:USC00413591	GLEN ROSE 2 W TX US	199.6	32.23333	-97.8	19940111	36	0	0
GHCND:USC00413591	GLEN ROSE 2 W TX US	199.6	32.23333	-97.8	19940112	0	0	0
GHCND:USC00413591	GLEN ROSE 2 W TX US	199.6	32.23333	-97.8	19940113	8	0	0
GHCND:USC00413591	GLEN ROSE 2 W TX US	199.6	32.23333	-97.8	19940114	0	0	0
GHCND:USC00413591	GLEN ROSE 2 W TX US	199.6	32.23333	-97.8	19940115	0	0	0
GHCND:USC00413591	GLEN ROSE 2 W TX US	199.6	32.23333	-97.8	19940116	0	0	0
GHCND:USC00413591	GLEN ROSE 2 W TX US	199.6	32.23333	-97.8	19940117	30	0	0
GHCND:USC00413591	GLEN ROSE 2 W TX US	199.6	32.23333	-97.8	19940118	0	0	0
GHCND:USC00413591	GLEN ROSE 2 W TX US	199.6	32.23333	-97.8	19940119	0	0	0
GHCND:USC00413591	GLEN ROSE 2 W TX US	199.6	32.23333	-97.8	19940120	33	0	0
GHCND:USC00413591	GLEN ROSE 2 W TX US	199.6	32.23333	-97.8	19940121	41	0	0
GHCND:USC00413591	GLEN ROSE 2 W TX US	199.6	32.23333	-97.8	19940122	193	0	0
GHCND:USC00413591	GLEN ROSE 2 W TX US	199.6	32.23333	-97.8	19940123	8	0	0
GHCND:USC00413591	GLEN ROSE 2 W TX US	199.6	32.23333	-97.8	19940124	5	0	0
GHCND:USC00413591	GLEN ROSE 2 W TX US	199.6	32.23333	-97.8	19940125	8	0	0
GHCND:USC00413591	GLEN ROSE 2 W TX US	199.6	32.23333	-97.8	19940126	5	0	0
GHCND:USC00413591	GLEN ROSE 2 W TX US	199.6	32.23333	-97.8	19940127	13	9999	9999
GHCND:USC00413591	GLEN ROSE 2 W TX US	199.6	32.23333	-97.8	19940128	0	0	0

STATION	STATION_NAME	ELEVATION	LATITUDE	LONGITUDE	DATE	PRCP	SNOW	SNWD
GHCND:USC00413591	GLEN ROSE 2 W TX US	199.6	32.23333	-97.8	19940129	0	0	0
GHCND:USC00413591	GLEN ROSE 2 W TX US	199.6	32.23333	-97.8	19940130	0	0	0
GHCND:USC00413591	GLEN ROSE 2 W TX US	199.6	32.23333	-97.8	19940131	0	0	0
GHCND:USC00413591	GLEN ROSE 2 W TX US	199.6	32.23333	-97.8	19940201	0	0	0
GHCND:USC00413591	GLEN ROSE 2 W TX US	199.6	32.23333	-97.8	19940202	0	0	0
GHCND:USC00413591	GLEN ROSE 2 W TX US	199.6	32.23333	-97.8	19940203	0	0	0
GHCND:USC00413591	GLEN ROSE 2 W TX US	199.6	32.23333	-97.8	19940204	0	0	0
GHCND:USC00413591	GLEN ROSE 2 W TX US	199.6	32.23333	-97.8	19940205	0	0	0
GHCND:USC00413591	GLEN ROSE 2 W TX US	199.6	32.23333	-97.8	19940206	0	0	0
GHCND:USC00413591	GLEN ROSE 2 W TX US	199.6	32.23333	-97.8	19940207	0	0	0
GHCND:USC00413591	GLEN ROSE 2 W TX US	199.6	32.23333	-97.8	19940208	0	0	0
GHCND:USC00413591	GLEN ROSE 2 W TX US	199.6	32.23333	-97.8	19940209	36	0	0
GHCND:USC00413591	GLEN ROSE 2 W TX US	199.6	32.23333	-97.8	19940210	38	0	0
GHCND:USC00413591	GLEN ROSE 2 W TX US	199.6	32.23333	-97.8	19940211	0	0	0
GHCND:USC00413591	GLEN ROSE 2 W TX US	199.6	32.23333	-97.8	19940212	0	0	0
GHCND:USC00413591	GLEN ROSE 2 W TX US	199.6	32.23333	-97.8	19940213	0	0	0
GHCND:USC00413591	GLEN ROSE 2 W TX US	199.6	32.23333	-97.8	19940214	0	0	0
GHCND:USC00413591	GLEN ROSE 2 W TX US	199.6	32.23333	-97.8	19940215	0	0	0
GHCND:USC00413591	GLEN ROSE 2 W TX US	199.6	32.23333	-97.8	19940216	0	0	0
GHCND:USC00413591	GLEN ROSE 2 W TX US	199.6	32.23333	-97.8	19940217	0	0	0
GHCND:USC00413591	GLEN ROSE 2 W TX US	199.6	32.23333	-97.8	19940218	0	0	0
GHCND:USC00413591	GLEN ROSE 2 W TX US	199.6	32.23333	-97.8	19940219	0	0	0
GHCND:USC00413591	GLEN ROSE 2 W TX US	199.6	32.23333	-97.8	19940220	28	0	0
GHCND:USC00413591	GLEN ROSE 2 W TX US	199.6	32.23333	-97.8	19940221	8	0	0
GHCND:USC00413591	GLEN ROSE 2 W TX US	199.6	32.23333	-97.8	19940222	310	0	0
GHCND:USC00413591	GLEN ROSE 2 W TX US	199.6	32.23333	-97.8	19940223	0	0	0
GHCND:USC00413591	GLEN ROSE 2 W TX US	199.6	32.23333	-97.8	19940224	0	0	0
GHCND:USC00413591	GLEN ROSE 2 W TX US	199.6	32.23333	-97.8	19940225	0	0	0
GHCND:USC00413591	GLEN ROSE 2 W TX US	199.6	32.23333	-97.8	19940226	0	0	0
GHCND:USC00413591	GLEN ROSE 2 W TX US	199.6	32.23333	-97.8	19940227	0	0	0
GHCND:USC00413591	GLEN ROSE 2 W TX US	199.6	32.23333	-97.8	19940228	102	0	0
GHCND:USC00413591	GLEN ROSE 2 W TX US	199.6	32.23333	-97.8	19940301	89	0	0
GHCND:USC00413591	GLEN ROSE 2 W TX US	199.6	32.23333	-97.8	19940302	0	0	0
GHCND:USC00413591	GLEN ROSE 2 W TX US	199.6	32.23333	-97.8	19940303	0	0	0
GHCND:USC00413591	GLEN ROSE 2 W TX US	199.6	32.23333	-97.8	19940304	0	0	0
GHCND:USC00413591	GLEN ROSE 2 W TX US	199.6	32.23333	-97.8	19940305	0	0	0
GHCND:USC00413591	GLEN ROSE 2 W TX US	199.6	32.23333	-97.8	19940306	0	0	0



STATION	STATION_NAME	ELEVATION	LATITUDE	LONGITUDE	DATE	PRCP	SNOW	SNWD
GHCND:USC00413591	GLEN ROSE 2 W TX US	199.6	32.23333	-97.8	19940307		0	0
GHCND:USC00413591	GLEN ROSE 2 W TX US	199.6	32.23333	-97.8	19940308		43	0
GHCND:USC00413591	GLEN ROSE 2 W TX US	199.6	32.23333	-97.8	19940309		5	0
GHCND:USC00413591	GLEN ROSE 2 W TX US	199.6	32.23333	-97.8	19940310		0	0
GHCND:USC00413591	GLEN ROSE 2 W TX US	199.6	32.23333	-97.8	19940311		0	0
GHCND:USC00413591	GLEN ROSE 2 W TX US	199.6	32.23333	-97.8	19940312		5	0
GHCND:USC00413591	GLEN ROSE 2 W TX US	199.6	32.23333	-97.8	19940313		51	0
GHCND:USC00413591	GLEN ROSE 2 W TX US	199.6	32.23333	-97.8	19940314		0	0
GHCND:USC00413591	GLEN ROSE 2 W TX US	199.6	32.23333	-97.8	19940315		0	0
GHCND:USC00413591	GLEN ROSE 2 W TX US	199.6	32.23333	-97.8	19940316		0	0
GHCND:USC00413591	GLEN ROSE 2 W TX US	199.6	32.23333	-97.8	19940317		0	0
GHCND:USC00413591	GLEN ROSE 2 W TX US	199.6	32.23333	-97.8	19940318		0	0
GHCND:USC00413591	GLEN ROSE 2 W TX US	199.6	32.23333	-97.8	19940319		0	0
GHCND:USC00413591	GLEN ROSE 2 W TX US	199.6	32.23333	-97.8	19940320		0	0
GHCND:USC00413591	GLEN ROSE 2 W TX US	199.6	32.23333	-97.8	19940321		0	0
GHCND:USC00413591	GLEN ROSE 2 W TX US	199.6	32.23333	-97.8	19940322		0	0
GHCND:USC00413591	GLEN ROSE 2 W TX US	199.6	32.23333	-97.8	19940323		0	0
GHCND:USC00413591	GLEN ROSE 2 W TX US	199.6	32.23333	-97.8	19940324		25	0
GHCND:USC00413591	GLEN ROSE 2 W TX US	199.6	32.23333	-97.8	19940325		0	0
GHCND:USC00413591	GLEN ROSE 2 W TX US	199.6	32.23333	-97.8	19940326		203	0
GHCND:USC00413591	GLEN ROSE 2 W TX US	199.6	32.23333	-97.8	19940327		0	0
GHCND:USC00413591	GLEN ROSE 2 W TX US	199.6	32.23333	-97.8	19940328		0	0
GHCND:USC00413591	GLEN ROSE 2 W TX US	199.6	32.23333	-97.8	19940329		0	0
GHCND:USC00413591	GLEN ROSE 2 W TX US	199.6	32.23333	-97.8	19940330		0	0
GHCND:USC00413591	GLEN ROSE 2 W TX US	199.6	32.23333	-97.8	19940331		0	0
GHCND:USC00413591	GLEN ROSE 2 W TX US	199.6	32.23333	-97.8	19940401		0	0
GHCND:USC00413591	GLEN ROSE 2 W TX US	199.6	32.23333	-97.8	19940402		0	0
GHCND:USC00413591	GLEN ROSE 2 W TX US	199.6	32.23333	-97.8	19940403		5	0
GHCND:USC00413591	GLEN ROSE 2 W TX US	199.6	32.23333	-97.8	19940404		0	0
GHCND:USC00413591	GLEN ROSE 2 W TX US	199.6	32.23333	-97.8	19940405		0	0
GHCND:USC00413591	GLEN ROSE 2 W TX US	199.6	32.23333	-97.8	19940406		0	0
GHCND:USC00413591	GLEN ROSE 2 W TX US	199.6	32.23333	-97.8	19940407		0	0
GHCND:USC00413591	GLEN ROSE 2 W TX US	199.6	32.23333	-97.8	19940408		0	0
GHCND:USC00413591	GLEN ROSE 2 W TX US	199.6	32.23333	-97.8	19940409		0	0
GHCND:USC00413591	GLEN ROSE 2 W TX US	199.6	32.23333	-97.8	19940410		0	0
GHCND:USC00413591	GLEN ROSE 2 W TX US	199.6	32.23333	-97.8	19940411		5	0
GHCND:USC00413591	GLEN ROSE 2 W TX US	199.6	32.23333	-97.8	19940412		0	0

STATION	STATION_NAME	ELEVATION	LATITUDE	LONGITUDE	DATE	PRCP	SNOW	SNWD
GHCND:USC00413591	GLEN ROSE 2 W TX US	199.6	32.23333	-97.8	19940413	0	0	0
GHCND:USC00413591	GLEN ROSE 2 W TX US	199.6	32.23333	-97.8	19940414	0	0	0
GHCND:USC00413591	GLEN ROSE 2 W TX US	199.6	32.23333	-97.8	19940415	0	0	0
GHCND:USC00413591	GLEN ROSE 2 W TX US	199.6	32.23333	-97.8	19940416	0	0	0
GHCND:USC00413591	GLEN ROSE 2 W TX US	199.6	32.23333	-97.8	19940417	0	0	0
GHCND:USC00413591	GLEN ROSE 2 W TX US	199.6	32.23333	-97.8	19940418	0	0	0
GHCND:USC00413591	GLEN ROSE 2 W TX US	199.6	32.23333	-97.8	19940419	0	0	0
GHCND:USC00413591	GLEN ROSE 2 W TX US	199.6	32.23333	-97.8	19940420	48	0	0
GHCND:USC00413591	GLEN ROSE 2 W TX US	199.6	32.23333	-97.8	19940421	3	0	0
GHCND:USC00413591	GLEN ROSE 2 W TX US	199.6	32.23333	-97.8	19940422	0	0	0
GHCND:USC00413591	GLEN ROSE 2 W TX US	199.6	32.23333	-97.8	19940423	0	0	0
GHCND:USC00413591	GLEN ROSE 2 W TX US	199.6	32.23333	-97.8	19940424	0	0	0
GHCND:USC00413591	GLEN ROSE 2 W TX US	199.6	32.23333	-97.8	19940425	0	0	0
GHCND:USC00413591	GLEN ROSE 2 W TX US	199.6	32.23333	-97.8	19940426	0	0	0
GHCND:USC00413591	GLEN ROSE 2 W TX US	199.6	32.23333	-97.8	19940427	353	0	0
GHCND:USC00413591	GLEN ROSE 2 W TX US	199.6	32.23333	-97.8	19940428	89	0	0
GHCND:USC00413591	GLEN ROSE 2 W TX US	199.6	32.23333	-97.8	19940429	107	0	0
GHCND:USC00413591	GLEN ROSE 2 W TX US	199.6	32.23333	-97.8	19940430	0	0	0
GHCND:USC00413591	GLEN ROSE 2 W TX US	199.6	32.23333	-97.8	19940501	0	0	0
GHCND:USC00413591	GLEN ROSE 2 W TX US	199.6	32.23333	-97.8	19940502	46	0	0
GHCND:USC00413591	GLEN ROSE 2 W TX US	199.6	32.23333	-97.8	19940503	3	0	0
GHCND:USC00413591	GLEN ROSE 2 W TX US	199.6	32.23333	-97.8	19940504	0	0	0
GHCND:USC00413591	GLEN ROSE 2 W TX US	199.6	32.23333	-97.8	19940505	0	0	0
GHCND:USC00413591	GLEN ROSE 2 W TX US	199.6	32.23333	-97.8	19940506	0	0	0
GHCND:USC00413591	GLEN ROSE 2 W TX US	199.6	32.23333	-97.8	19940507	0	0	0
GHCND:USC00413591	GLEN ROSE 2 W TX US	199.6	32.23333	-97.8	19940508	0	0	0
GHCND:USC00413591	GLEN ROSE 2 W TX US	199.6	32.23333	-97.8	19940509	203	0	0
GHCND:USC00413591	GLEN ROSE 2 W TX US	199.6	32.23333	-97.8	19940510	10	0	0
GHCND:USC00413591	GLEN ROSE 2 W TX US	199.6	32.23333	-97.8	19940511	274	0	0
GHCND:USC00413591	GLEN ROSE 2 W TX US	199.6	32.23333	-97.8	19940512	381	0	0
GHCND:USC00413591	GLEN ROSE 2 W TX US	199.6	32.23333	-97.8	19940513	132	0	0
GHCND:USC00413591	GLEN ROSE 2 W TX US	199.6	32.23333	-97.8	19940514	0	0	0
GHCND:USC00413591	GLEN ROSE 2 W TX US	199.6	32.23333	-97.8	19940515	0	0	0
GHCND:USC00413591	GLEN ROSE 2 W TX US	199.6	32.23333	-97.8	19940516	102	0	0
GHCND:USC00413591	GLEN ROSE 2 W TX US	199.6	32.23333	-97.8	19940517	0	0	0
GHCND:USC00413591	GLEN ROSE 2 W TX US	199.6	32.23333	-97.8	19940518	0	0	0
GHCND:USC00413591	GLEN ROSE 2 W TX US	199.6	32.23333	-97.8	19940519	0	0	0

STATION	STATION_NAME	ELEVATION	LATITUDE	LONGITUDE	DATE	PRCP	SNOW	SNWD
GHCND:USC00413591	GLEN ROSE 2 W TX US	199.6	32.23333	-97.8	19940520	0	0	0
GHCND:USC00413591	GLEN ROSE 2 W TX US	199.6	32.23333	-97.8	19940521	0	0	0
GHCND:USC00413591	GLEN ROSE 2 W TX US	199.6	32.23333	-97.8	19940522	0	0	0
GHCND:USC00413591	GLEN ROSE 2 W TX US	199.6	32.23333	-97.8	19940523	0	0	0
GHCND:USC00413591	GLEN ROSE 2 W TX US	199.6	32.23333	-97.8	19940524	0	0	0
GHCND:USC00413591	GLEN ROSE 2 W TX US	199.6	32.23333	-97.8	19940525	0	0	0
GHCND:USC00413591	GLEN ROSE 2 W TX US	199.6	32.23333	-97.8	19940526	107	0	0
GHCND:USC00413591	GLEN ROSE 2 W TX US	199.6	32.23333	-97.8	19940527	81	0	0
GHCND:USC00413591	GLEN ROSE 2 W TX US	199.6	32.23333	-97.8	19940528	0	0	0
GHCND:USC00413591	GLEN ROSE 2 W TX US	199.6	32.23333	-97.8	19940529	0	0	0
GHCND:USC00413591	GLEN ROSE 2 W TX US	199.6	32.23333	-97.8	19940530	0	0	0
GHCND:USC00413591	GLEN ROSE 2 W TX US	199.6	32.23333	-97.8	19940531	0	0	0
GHCND:USC00413591	GLEN ROSE 2 W TX US	199.6	32.23333	-97.8	19940601	0	0	0
GHCND:USC00413591	GLEN ROSE 2 W TX US	199.6	32.23333	-97.8	19940602	0	0	0
GHCND:USC00413591	GLEN ROSE 2 W TX US	199.6	32.23333	-97.8	19940603	0	0	0
GHCND:USC00413591	GLEN ROSE 2 W TX US	199.6	32.23333	-97.8	19940604	0	0	0
GHCND:USC00413591	GLEN ROSE 2 W TX US	199.6	32.23333	-97.8	19940605	0	0	0
GHCND:USC00413591	GLEN ROSE 2 W TX US	199.6	32.23333	-97.8	19940606	0	0	0
GHCND:USC00413591	GLEN ROSE 2 W TX US	199.6	32.23333	-97.8	19940607	0	0	0
GHCND:USC00413591	GLEN ROSE 2 W TX US	199.6	32.23333	-97.8	19940608	0	0	0
GHCND:USC00413591	GLEN ROSE 2 W TX US	199.6	32.23333	-97.8	19940609	76	0	0
GHCND:USC00413591	GLEN ROSE 2 W TX US	199.6	32.23333	-97.8	19940610	0	0	0
GHCND:USC00413591	GLEN ROSE 2 W TX US	199.6	32.23333	-97.8	19940611	226	0	0
GHCND:USC00413591	GLEN ROSE 2 W TX US	199.6	32.23333	-97.8	19940612	0	0	0
GHCND:USC00413591	GLEN ROSE 2 W TX US	199.6	32.23333	-97.8	19940613	0	0	0
GHCND:USC00413591	GLEN ROSE 2 W TX US	199.6	32.23333	-97.8	19940614	0	0	0
GHCND:USC00413591	GLEN ROSE 2 W TX US	199.6	32.23333	-97.8	19940615	36	0	0
GHCND:USC00413591	GLEN ROSE 2 W TX US	199.6	32.23333	-97.8	19940616	0	0	0
GHCND:USC00413591	GLEN ROSE 2 W TX US	199.6	32.23333	-97.8	19940617	0	0	0
GHCND:USC00413591	GLEN ROSE 2 W TX US	199.6	32.23333	-97.8	19940618	0	0	0
GHCND:USC00413591	GLEN ROSE 2 W TX US	199.6	32.23333	-97.8	19940619	28	0	0
GHCND:USC00413591	GLEN ROSE 2 W TX US	199.6	32.23333	-97.8	19940620	43	0	0
GHCND:USC00413591	GLEN ROSE 2 W TX US	199.6	32.23333	-97.8	19940621	0	0	0
GHCND:USC00413591	GLEN ROSE 2 W TX US	199.6	32.23333	-97.8	19940622	0	0	0
GHCND:USC00413591	GLEN ROSE 2 W TX US	199.6	32.23333	-97.8	19940623	13	0	0
GHCND:USC00413591	GLEN ROSE 2 W TX US	199.6	32.23333	-97.8	19940624	0	0	0
GHCND:USC00413591	GLEN ROSE 2 W TX US	199.6	32.23333	-97.8	19940625	0	0	0

STATION	STATION_NAME	ELEVATION	LATITUDE	LONGITUDE	DATE	PRCP	SNOW	SNWD
GHCND:USC00413591	GLEN ROSE 2 W TX US	199.6	32.23333	-97.8	19940626		0	0
GHCND:USC00413591	GLEN ROSE 2 W TX US	199.6	32.23333	-97.8	19940627		0	0
GHCND:USC00413591	GLEN ROSE 2 W TX US	199.6	32.23333	-97.8	19940628		0	0
GHCND:USC00413591	GLEN ROSE 2 W TX US	199.6	32.23333	-97.8	19940629		0	0
GHCND:USC00413591	GLEN ROSE 2 W TX US	199.6	32.23333	-97.8	19940630		10	0
GHCND:USC00413591	GLEN ROSE 2 W TX US	199.6	32.23333	-97.8	19940701		0	0
GHCND:USC00413591	GLEN ROSE 2 W TX US	199.6	32.23333	-97.8	19940702		0	0
GHCND:USC00413591	GLEN ROSE 2 W TX US	199.6	32.23333	-97.8	19940703		0	0
GHCND:USC00413591	GLEN ROSE 2 W TX US	199.6	32.23333	-97.8	19940704		0	0
GHCND:USC00413591	GLEN ROSE 2 W TX US	199.6	32.23333	-97.8	19940705		0	0
GHCND:USC00413591	GLEN ROSE 2 W TX US	199.6	32.23333	-97.8	19940706		246	0
GHCND:USC00413591	GLEN ROSE 2 W TX US	199.6	32.23333	-97.8	19940707		0	0
GHCND:USC00413591	GLEN ROSE 2 W TX US	199.6	32.23333	-97.8	19940708		0	0
GHCND:USC00413591	GLEN ROSE 2 W TX US	199.6	32.23333	-97.8	19940709		0	0
GHCND:USC00413591	GLEN ROSE 2 W TX US	199.6	32.23333	-97.8	19940710		43	0
GHCND:USC00413591	GLEN ROSE 2 W TX US	199.6	32.23333	-97.8	19940711		0	0
GHCND:USC00413591	GLEN ROSE 2 W TX US	199.6	32.23333	-97.8	19940712		0	0
GHCND:USC00413591	GLEN ROSE 2 W TX US	199.6	32.23333	-97.8	19940713		0	0
GHCND:USC00413591	GLEN ROSE 2 W TX US	199.6	32.23333	-97.8	19940714		140	0
GHCND:USC00413591	GLEN ROSE 2 W TX US	199.6	32.23333	-97.8	19940715		0	0
GHCND:USC00413591	GLEN ROSE 2 W TX US	199.6	32.23333	-97.8	19940716		0	0
GHCND:USC00413591	GLEN ROSE 2 W TX US	199.6	32.23333	-97.8	19940717		0	0
GHCND:USC00413591	GLEN ROSE 2 W TX US	199.6	32.23333	-97.8	19940718		0	0
GHCND:USC00413591	GLEN ROSE 2 W TX US	199.6	32.23333	-97.8	19940719		0	0
GHCND:USC00413591	GLEN ROSE 2 W TX US	199.6	32.23333	-97.8	19940720		0	0
GHCND:USC00413591	GLEN ROSE 2 W TX US	199.6	32.23333	-97.8	19940721		0	0
GHCND:USC00413591	GLEN ROSE 2 W TX US	199.6	32.23333	-97.8	19940722		0	0
GHCND:USC00413591	GLEN ROSE 2 W TX US	199.6	32.23333	-97.8	19940723		0	0
GHCND:USC00413591	GLEN ROSE 2 W TX US	199.6	32.23333	-97.8	19940724		0	0
GHCND:USC00413591	GLEN ROSE 2 W TX US	199.6	32.23333	-97.8	19940725		0	0
GHCND:USC00413591	GLEN ROSE 2 W TX US	199.6	32.23333	-97.8	19940726		0	0
GHCND:USC00413591	GLEN ROSE 2 W TX US	199.6	32.23333	-97.8	19940727		0	0
GHCND:USC00413591	GLEN ROSE 2 W TX US	199.6	32.23333	-97.8	19940728		0	0
GHCND:USC00413591	GLEN ROSE 2 W TX US	199.6	32.23333	-97.8	19940729		0	0
GHCND:USC00413591	GLEN ROSE 2 W TX US	199.6	32.23333	-97.8	19940730		30	0
GHCND:USC00413591	GLEN ROSE 2 W TX US	199.6	32.23333	-97.8	19940731		0	0
GHCND:USC00413591	GLEN ROSE 2 W TX US	199.6	32.23333	-97.8	19940801		0	0

STATION	STATION_NAME	ELEVATION	LATITUDE	LONGITUDE	DATE	PRCP	SNOW	SNWD
GHCND:USC00413591	GLEN ROSE 2 W TX US	199.6	32.23333	-97.8	19940802	0	0	0
GHCND:USC00413591	GLEN ROSE 2 W TX US	199.6	32.23333	-97.8	19940803	0	0	0
GHCND:USC00413591	GLEN ROSE 2 W TX US	199.6	32.23333	-97.8	19940804	0	0	0
GHCND:USC00413591	GLEN ROSE 2 W TX US	199.6	32.23333	-97.8	19940805	0	0	0
GHCND:USC00413591	GLEN ROSE 2 W TX US	199.6	32.23333	-97.8	19940806	0	0	0
GHCND:USC00413591	GLEN ROSE 2 W TX US	199.6	32.23333	-97.8	19940807	0	0	0
GHCND:USC00413591	GLEN ROSE 2 W TX US	199.6	32.23333	-97.8	19940808	0	38	0
GHCND:USC00413591	GLEN ROSE 2 W TX US	199.6	32.23333	-97.8	19940809	0	0	0
GHCND:USC00413591	GLEN ROSE 2 W TX US	199.6	32.23333	-97.8	19940810	0	0	0
GHCND:USC00413591	GLEN ROSE 2 W TX US	199.6	32.23333	-97.8	19940811	0	0	0
GHCND:USC00413591	GLEN ROSE 2 W TX US	199.6	32.23333	-97.8	19940812	0	0	0
GHCND:USC00413591	GLEN ROSE 2 W TX US	199.6	32.23333	-97.8	19940813	0	0	0
GHCND:USC00413591	GLEN ROSE 2 W TX US	199.6	32.23333	-97.8	19940814	0	0	0
GHCND:USC00413591	GLEN ROSE 2 W TX US	199.6	32.23333	-97.8	19940815	0	0	0
GHCND:USC00413591	GLEN ROSE 2 W TX US	199.6	32.23333	-97.8	19940816	0	0	0
GHCND:USC00413591	GLEN ROSE 2 W TX US	199.6	32.23333	-97.8	19940817	0	0	0
GHCND:USC00413591	GLEN ROSE 2 W TX US	199.6	32.23333	-97.8	19940818	0	130	0
GHCND:USC00413591	GLEN ROSE 2 W TX US	199.6	32.23333	-97.8	19940819	0	0	0
GHCND:USC00413591	GLEN ROSE 2 W TX US	199.6	32.23333	-97.8	19940820	0	0	0
GHCND:USC00413591	GLEN ROSE 2 W TX US	199.6	32.23333	-97.8	19940821	0	183	0
GHCND:USC00413591	GLEN ROSE 2 W TX US	199.6	32.23333	-97.8	19940822	0	0	0
GHCND:USC00413591	GLEN ROSE 2 W TX US	199.6	32.23333	-97.8	19940823	0	0	0
GHCND:USC00413591	GLEN ROSE 2 W TX US	199.6	32.23333	-97.8	19940824	0	0	0
GHCND:USC00413591	GLEN ROSE 2 W TX US	199.6	32.23333	-97.8	19940825	0	0	0
GHCND:USC00413591	GLEN ROSE 2 W TX US	199.6	32.23333	-97.8	19940826	0	0	0
GHCND:USC00413591	GLEN ROSE 2 W TX US	199.6	32.23333	-97.8	19940827	0	0	0
GHCND:USC00413591	GLEN ROSE 2 W TX US	199.6	32.23333	-97.8	19940828	0	0	0
GHCND:USC00413591	GLEN ROSE 2 W TX US	199.6	32.23333	-97.8	19940829	0	0	0
GHCND:USC00413591	GLEN ROSE 2 W TX US	199.6	32.23333	-97.8	19940830	0	0	0
GHCND:USC00413591	GLEN ROSE 2 W TX US	199.6	32.23333	-97.8	19940831	0	74	0
GHCND:USC00413591	GLEN ROSE 2 W TX US	199.6	32.23333	-97.8	19940901	0	693	0
GHCND:USC00413591	GLEN ROSE 2 W TX US	199.6	32.23333	-97.8	19940902	0	99	0
GHCND:USC00413591	GLEN ROSE 2 W TX US	199.6	32.23333	-97.8	19940903	0	0	0
GHCND:USC00413591	GLEN ROSE 2 W TX US	199.6	32.23333	-97.8	19940904	0	0	0
GHCND:USC00413591	GLEN ROSE 2 W TX US	199.6	32.23333	-97.8	19940905	0	0	0
GHCND:USC00413591	GLEN ROSE 2 W TX US	199.6	32.23333	-97.8	19940906	0	0	0
GHCND:USC00413591	GLEN ROSE 2 W TX US	199.6	32.23333	-97.8	19940907	0	81	0

STATION	STATION_NAME	ELEVATION	LATITUDE	LONGITUDE	DATE	PRCP	SNOW	SNWD
GHCND:USC00413591	GLEN ROSE 2 W TX US	199.6	32.23333	-97.8	19940908		89	0
GHCND:USC00413591	GLEN ROSE 2 W TX US	199.6	32.23333	-97.8	19940909		152	0
GHCND:USC00413591	GLEN ROSE 2 W TX US	199.6	32.23333	-97.8	19940910		0	0
GHCND:USC00413591	GLEN ROSE 2 W TX US	199.6	32.23333	-97.8	19940911		0	0
GHCND:USC00413591	GLEN ROSE 2 W TX US	199.6	32.23333	-97.8	19940912		0	0
GHCND:USC00413591	GLEN ROSE 2 W TX US	199.6	32.23333	-97.8	19940913		0	0
GHCND:USC00413591	GLEN ROSE 2 W TX US	199.6	32.23333	-97.8	19940914		74	0
GHCND:USC00413591	GLEN ROSE 2 W TX US	199.6	32.23333	-97.8	19940915		46	0
GHCND:USC00413591	GLEN ROSE 2 W TX US	199.6	32.23333	-97.8	19940916		208	0
GHCND:USC00413591	GLEN ROSE 2 W TX US	199.6	32.23333	-97.8	19940917		0	0
GHCND:USC00413591	GLEN ROSE 2 W TX US	199.6	32.23333	-97.8	19940918		0	0
GHCND:USC00413591	GLEN ROSE 2 W TX US	199.6	32.23333	-97.8	19940919		0	0
GHCND:USC00413591	GLEN ROSE 2 W TX US	199.6	32.23333	-97.8	19940920		0	0
GHCND:USC00413591	GLEN ROSE 2 W TX US	199.6	32.23333	-97.8	19940921		0	0
GHCND:USC00413591	GLEN ROSE 2 W TX US	199.6	32.23333	-97.8	19940922		28	0
GHCND:USC00413591	GLEN ROSE 2 W TX US	199.6	32.23333	-97.8	19940923		0	0
GHCND:USC00413591	GLEN ROSE 2 W TX US	199.6	32.23333	-97.8	19940924		0	0
GHCND:USC00413591	GLEN ROSE 2 W TX US	199.6	32.23333	-97.8	19940925		0	0
GHCND:USC00413591	GLEN ROSE 2 W TX US	199.6	32.23333	-97.8	19940926		0	0
GHCND:USC00413591	GLEN ROSE 2 W TX US	199.6	32.23333	-97.8	19940927		0	0
GHCND:USC00413591	GLEN ROSE 2 W TX US	199.6	32.23333	-97.8	19940928		0	0
GHCND:USC00413591	GLEN ROSE 2 W TX US	199.6	32.23333	-97.8	19940929		0	0
GHCND:USC00413591	GLEN ROSE 2 W TX US	199.6	32.23333	-97.8	19940930		0	0
GHCND:USC00413591	GLEN ROSE 2 W TX US	199.6	32.23333	-97.8	19941001		0	0
GHCND:USC00413591	GLEN ROSE 2 W TX US	199.6	32.23333	-97.8	19941002		0	0
GHCND:USC00413591	GLEN ROSE 2 W TX US	199.6	32.23333	-97.8	19941003		53	0
GHCND:USC00413591	GLEN ROSE 2 W TX US	199.6	32.23333	-97.8	19941004		0	0
GHCND:USC00413591	GLEN ROSE 2 W TX US	199.6	32.23333	-97.8	19941005		0	0
GHCND:USC00413591	GLEN ROSE 2 W TX US	199.6	32.23333	-97.8	19941006		0	0
GHCND:USC00413591	GLEN ROSE 2 W TX US	199.6	32.23333	-97.8	19941007		43	0
GHCND:USC00413591	GLEN ROSE 2 W TX US	199.6	32.23333	-97.8	19941008		89	0
GHCND:USC00413591	GLEN ROSE 2 W TX US	199.6	32.23333	-97.8	19941009		0	0
GHCND:USC00413591	GLEN ROSE 2 W TX US	199.6	32.23333	-97.8	19941010		0	0
GHCND:USC00413591	GLEN ROSE 2 W TX US	199.6	32.23333	-97.8	19941011		0	0
GHCND:USC00413591	GLEN ROSE 2 W TX US	199.6	32.23333	-97.8	19941012		0	0
GHCND:USC00413591	GLEN ROSE 2 W TX US	199.6	32.23333	-97.8	19941013		0	0
GHCND:USC00413591	GLEN ROSE 2 W TX US	199.6	32.23333	-97.8	19941014		0	0

STATION	STATION_NAME	ELEVATION	LATITUDE	LONGITUDE	DATE	PRCP	SNOW	SNWD	
GHCND:USC00413591	GLEN ROSE 2 W TX US	199.6	32.23333	-97.8	19941015		94	0	0
GHCND:USC00413591	GLEN ROSE 2 W TX US	199.6	32.23333	-97.8	19941016		13	0	0
GHCND:USC00413591	GLEN ROSE 2 W TX US	199.6	32.23333	-97.8	19941017		5	0	0
GHCND:USC00413591	GLEN ROSE 2 W TX US	199.6	32.23333	-97.8	19941018		429	0	0
GHCND:USC00413591	GLEN ROSE 2 W TX US	199.6	32.23333	-97.8	19941019		0	0	0
GHCND:USC00413591	GLEN ROSE 2 W TX US	199.6	32.23333	-97.8	19941020		457	0	0
GHCND:USC00413591	GLEN ROSE 2 W TX US	199.6	32.23333	-97.8	19941021		221	0	0
GHCND:USC00413591	GLEN ROSE 2 W TX US	199.6	32.23333	-97.8	19941022		0	0	0
GHCND:USC00413591	GLEN ROSE 2 W TX US	199.6	32.23333	-97.8	19941023		0	0	0
GHCND:USC00413591	GLEN ROSE 2 W TX US	199.6	32.23333	-97.8	19941024		53	0	0
GHCND:USC00413591	GLEN ROSE 2 W TX US	199.6	32.23333	-97.8	19941025		58	0	0
GHCND:USC00413591	GLEN ROSE 2 W TX US	199.6	32.23333	-97.8	19941026		0	0	0
GHCND:USC00413591	GLEN ROSE 2 W TX US	199.6	32.23333	-97.8	19941027		0	0	0
GHCND:USC00413591	GLEN ROSE 2 W TX US	199.6	32.23333	-97.8	19941028		0	0	0
GHCND:USC00413591	GLEN ROSE 2 W TX US	199.6	32.23333	-97.8	19941029		0	0	0
GHCND:USC00413591	GLEN ROSE 2 W TX US	199.6	32.23333	-97.8	19941030		0	0	0
GHCND:USC00413591	GLEN ROSE 2 W TX US	199.6	32.23333	-97.8	19941031		0	0	0
GHCND:USC00413591	GLEN ROSE 2 W TX US	199.6	32.23333	-97.8	19941101		0	0	0
GHCND:USC00413591	GLEN ROSE 2 W TX US	199.6	32.23333	-97.8	19941102		0	0	0
GHCND:USC00413591	GLEN ROSE 2 W TX US	199.6	32.23333	-97.8	19941103		76	0	0
GHCND:USC00413591	GLEN ROSE 2 W TX US	199.6	32.23333	-97.8	19941104		18	0	0
GHCND:USC00413591	GLEN ROSE 2 W TX US	199.6	32.23333	-97.8	19941105		297	0	0
GHCND:USC00413591	GLEN ROSE 2 W TX US	199.6	32.23333	-97.8	19941106		0	0	0
GHCND:USC00413591	GLEN ROSE 2 W TX US	199.6	32.23333	-97.8	19941107		0	0	0
GHCND:USC00413591	GLEN ROSE 2 W TX US	199.6	32.23333	-97.8	19941108		0	0	0
GHCND:USC00413591	GLEN ROSE 2 W TX US	199.6	32.23333	-97.8	19941109		130	0	0
GHCND:USC00413591	GLEN ROSE 2 W TX US	199.6	32.23333	-97.8	19941110		0	0	0
GHCND:USC00413591	GLEN ROSE 2 W TX US	199.6	32.23333	-97.8	19941111		0	0	0
GHCND:USC00413591	GLEN ROSE 2 W TX US	199.6	32.23333	-97.8	19941112		0	0	0
GHCND:USC00413591	GLEN ROSE 2 W TX US	199.6	32.23333	-97.8	19941113		0	0	0
GHCND:USC00413591	GLEN ROSE 2 W TX US	199.6	32.23333	-97.8	19941114		140	0	0
GHCND:USC00413591	GLEN ROSE 2 W TX US	199.6	32.23333	-97.8	19941115		155	0	0
GHCND:USC00413591	GLEN ROSE 2 W TX US	199.6	32.23333	-97.8	19941116		0	0	0
GHCND:USC00413591	GLEN ROSE 2 W TX US	199.6	32.23333	-97.8	19941117		0	0	0
GHCND:USC00413591	GLEN ROSE 2 W TX US	199.6	32.23333	-97.8	19941118		5	0	0
GHCND:USC00413591	GLEN ROSE 2 W TX US	199.6	32.23333	-97.8	19941119		99	0	0
GHCND:USC00413591	GLEN ROSE 2 W TX US	199.6	32.23333	-97.8	19941120		155	0	0

STATION	STATION_NAME	ELEVATION	LATITUDE	LONGITUDE	DATE	PRCP	SNOW	SNWD
GHCND:USC00413591	GLEN ROSE 2 W TX US	199.6	32.23333	-97.8	19941121	0	0	0
GHCND:USC00413591	GLEN ROSE 2 W TX US	199.6	32.23333	-97.8	19941122	0	0	0
GHCND:USC00413591	GLEN ROSE 2 W TX US	199.6	32.23333	-97.8	19941123	3	0	0
GHCND:USC00413591	GLEN ROSE 2 W TX US	199.6	32.23333	-97.8	19941124	43	0	0
GHCND:USC00413591	GLEN ROSE 2 W TX US	199.6	32.23333	-97.8	19941125	0	0	0
GHCND:USC00413591	GLEN ROSE 2 W TX US	199.6	32.23333	-97.8	19941126	0	0	0
GHCND:USC00413591	GLEN ROSE 2 W TX US	199.6	32.23333	-97.8	19941127	0	0	0
GHCND:USC00413591	GLEN ROSE 2 W TX US	199.6	32.23333	-97.8	19941128	0	0	0
GHCND:USC00413591	GLEN ROSE 2 W TX US	199.6	32.23333	-97.8	19941129	0	0	0
GHCND:USC00413591	GLEN ROSE 2 W TX US	199.6	32.23333	-97.8	19941130	0	0	0
GHCND:USC00413591	GLEN ROSE 2 W TX US	199.6	32.23333	-97.8	19941201	0	0	0
GHCND:USC00413591	GLEN ROSE 2 W TX US	199.6	32.23333	-97.8	19941202	0	0	0
GHCND:USC00413591	GLEN ROSE 2 W TX US	199.6	32.23333	-97.8	19941203	3	0	0
GHCND:USC00413591	GLEN ROSE 2 W TX US	199.6	32.23333	-97.8	19941204	0	0	0
GHCND:USC00413591	GLEN ROSE 2 W TX US	199.6	32.23333	-97.8	19941205	0	0	0
GHCND:USC00413591	GLEN ROSE 2 W TX US	199.6	32.23333	-97.8	19941206	0	0	0
GHCND:USC00413591	GLEN ROSE 2 W TX US	199.6	32.23333	-97.8	19941207	0	0	0
GHCND:USC00413591	GLEN ROSE 2 W TX US	199.6	32.23333	-97.8	19941208	25	0	0
GHCND:USC00413591	GLEN ROSE 2 W TX US	199.6	32.23333	-97.8	19941209	318	0	0
GHCND:USC00413591	GLEN ROSE 2 W TX US	199.6	32.23333	-97.8	19941210	43	0	0
GHCND:USC00413591	GLEN ROSE 2 W TX US	199.6	32.23333	-97.8	19941211	0	0	0
GHCND:USC00413591	GLEN ROSE 2 W TX US	199.6	32.23333	-97.8	19941212	0	0	0
GHCND:USC00413591	GLEN ROSE 2 W TX US	199.6	32.23333	-97.8	19941213	0	0	0
GHCND:USC00413591	GLEN ROSE 2 W TX US	199.6	32.23333	-97.8	19941214	66	0	0
GHCND:USC00413591	GLEN ROSE 2 W TX US	199.6	32.23333	-97.8	19941215	13	0	0
GHCND:USC00413591	GLEN ROSE 2 W TX US	199.6	32.23333	-97.8	19941216	8	0	0
GHCND:USC00413591	GLEN ROSE 2 W TX US	199.6	32.23333	-97.8	19941217	0	0	0
GHCND:USC00413591	GLEN ROSE 2 W TX US	199.6	32.23333	-97.8	19941218	0	0	0
GHCND:USC00413591	GLEN ROSE 2 W TX US	199.6	32.23333	-97.8	19941219	0	0	0
GHCND:USC00413591	GLEN ROSE 2 W TX US	199.6	32.23333	-97.8	19941220	0	0	0
GHCND:USC00413591	GLEN ROSE 2 W TX US	199.6	32.23333	-97.8	19941221	0	0	0
GHCND:USC00413591	GLEN ROSE 2 W TX US	199.6	32.23333	-97.8	19941222	0	0	0
GHCND:USC00413591	GLEN ROSE 2 W TX US	199.6	32.23333	-97.8	19941223	0	0	0
GHCND:USC00413591	GLEN ROSE 2 W TX US	199.6	32.23333	-97.8	19941224	0	0	0
GHCND:USC00413591	GLEN ROSE 2 W TX US	199.6	32.23333	-97.8	19941225	0	0	0
GHCND:USC00413591	GLEN ROSE 2 W TX US	199.6	32.23333	-97.8	19941226	0	0	0
GHCND:USC00413591	GLEN ROSE 2 W TX US	199.6	32.23333	-97.8	19941227	0	0	0



STATION	STATION_NAME	ELEVATION	LATITUDE	LONGITUDE	DATE	PRCP	SNOW	SNWD	
GHCND:USC00413591	GLEN ROSE 2 W TX US	199.6	32.23333	-97.8	19941228		249	0	0
GHCND:USC00413591	GLEN ROSE 2 W TX US	199.6	32.23333	-97.8	19941229		0	0	0
GHCND:USC00413591	GLEN ROSE 2 W TX US	199.6	32.23333	-97.8	19941230		0	0	0
GHCND:USC00413591	GLEN ROSE 2 W TX US	199.6	32.23333	-97.8	19941231		41	0	0
GHCND:USC00413591	GLEN ROSE 2 W TX US	199.6	32.23333	-97.8	19950101		0	0	0
GHCND:USC00413591	GLEN ROSE 2 W TX US	199.6	32.23333	-97.8	19950102		0	0	0
GHCND:USC00413591	GLEN ROSE 2 W TX US	199.6	32.23333	-97.8	19950103		25	0	0
GHCND:USC00413591	GLEN ROSE 2 W TX US	199.6	32.23333	-97.8	19950104		0	0	0
GHCND:USC00413591	GLEN ROSE 2 W TX US	199.6	32.23333	-97.8	19950105		0	0	0
GHCND:USC00413591	GLEN ROSE 2 W TX US	199.6	32.23333	-97.8	19950106		0	0	0
GHCND:USC00413591	GLEN ROSE 2 W TX US	199.6	32.23333	-97.8	19950107		0	0	0
GHCND:USC00413591	GLEN ROSE 2 W TX US	199.6	32.23333	-97.8	19950108		0	0	0
GHCND:USC00413591	GLEN ROSE 2 W TX US	199.6	32.23333	-97.8	19950109		0	0	0
GHCND:USC00413591	GLEN ROSE 2 W TX US	199.6	32.23333	-97.8	19950110		0	0	0
GHCND:USC00413591	GLEN ROSE 2 W TX US	199.6	32.23333	-97.8	19950111		0	0	0
GHCND:USC00413591	GLEN ROSE 2 W TX US	199.6	32.23333	-97.8	19950112		0	0	0
GHCND:USC00413591	GLEN ROSE 2 W TX US	199.6	32.23333	-97.8	19950113		0	0	0
GHCND:USC00413591	GLEN ROSE 2 W TX US	199.6	32.23333	-97.8	19950114		0	0	0
GHCND:USC00413591	GLEN ROSE 2 W TX US	199.6	32.23333	-97.8	19950115		0	0	0
GHCND:USC00413591	GLEN ROSE 2 W TX US	199.6	32.23333	-97.8	19950116		0	0	0
GHCND:USC00413591	GLEN ROSE 2 W TX US	199.6	32.23333	-97.8	19950117		43	0	0
GHCND:USC00413591	GLEN ROSE 2 W TX US	199.6	32.23333	-97.8	19950118		201	0	0
GHCND:USC00413591	GLEN ROSE 2 W TX US	199.6	32.23333	-97.8	19950119		0	0	0
GHCND:USC00413591	GLEN ROSE 2 W TX US	199.6	32.23333	-97.8	19950120		0	0	0
GHCND:USC00413591	GLEN ROSE 2 W TX US	199.6	32.23333	-97.8	19950121		0	0	0
GHCND:USC00413591	GLEN ROSE 2 W TX US	199.6	32.23333	-97.8	19950122		0	0	0
GHCND:USC00413591	GLEN ROSE 2 W TX US	199.6	32.23333	-97.8	19950123		0	0	0
GHCND:USC00413591	GLEN ROSE 2 W TX US	199.6	32.23333	-97.8	19950124		0	0	0
GHCND:USC00413591	GLEN ROSE 2 W TX US	199.6	32.23333	-97.8	19950125		0	0	0
GHCND:USC00413591	GLEN ROSE 2 W TX US	199.6	32.23333	-97.8	19950126		71	0	0
GHCND:USC00413591	GLEN ROSE 2 W TX US	199.6	32.23333	-97.8	19950127		0	0	0
GHCND:USC00413591	GLEN ROSE 2 W TX US	199.6	32.23333	-97.8	19950128		0	0	0
GHCND:USC00413591	GLEN ROSE 2 W TX US	199.6	32.23333	-97.8	19950129		0	0	0
GHCND:USC00413591	GLEN ROSE 2 W TX US	199.6	32.23333	-97.8	19950130		0	0	0
GHCND:USC00413591	GLEN ROSE 2 W TX US	199.6	32.23333	-97.8	19950131		0	0	0
GHCND:USC00413591	GLEN ROSE 2 W TX US	199.6	32.23333	-97.8	19950201		0	0	0
GHCND:USC00413591	GLEN ROSE 2 W TX US	199.6	32.23333	-97.8	19950202		0	0	0

STATION	STATION_NAME	ELEVATION	LATITUDE	LONGITUDE	DATE	PRCP	SNOW	SNWD
GHCND:USC00413591	GLEN ROSE 2 W TX US	199.6	32.23333	-97.8	19950203	0	0	0
GHCND:USC00413591	GLEN ROSE 2 W TX US	199.6	32.23333	-97.8	19950204	0	0	0
GHCND:USC00413591	GLEN ROSE 2 W TX US	199.6	32.23333	-97.8	19950205	0	0	0
GHCND:USC00413591	GLEN ROSE 2 W TX US	199.6	32.23333	-97.8	19950206	0	0	0
GHCND:USC00413591	GLEN ROSE 2 W TX US	199.6	32.23333	-97.8	19950207	0	0	0
GHCND:USC00413591	GLEN ROSE 2 W TX US	199.6	32.23333	-97.8	19950208	0	0	0
GHCND:USC00413591	GLEN ROSE 2 W TX US	199.6	32.23333	-97.8	19950209	0	0	0
GHCND:USC00413591	GLEN ROSE 2 W TX US	199.6	32.23333	-97.8	19950210	0	0	0
GHCND:USC00413591	GLEN ROSE 2 W TX US	199.6	32.23333	-97.8	19950211	23	0	0
GHCND:USC00413591	GLEN ROSE 2 W TX US	199.6	32.23333	-97.8	19950212	0	0	0
GHCND:USC00413591	GLEN ROSE 2 W TX US	199.6	32.23333	-97.8	19950213	23	0	0
GHCND:USC00413591	GLEN ROSE 2 W TX US	199.6	32.23333	-97.8	19950214	10	0	0
GHCND:USC00413591	GLEN ROSE 2 W TX US	199.6	32.23333	-97.8	19950215	0	0	0
GHCND:USC00413591	GLEN ROSE 2 W TX US	199.6	32.23333	-97.8	19950216	38	0	0
GHCND:USC00413591	GLEN ROSE 2 W TX US	199.6	32.23333	-97.8	19950217	0	0	0
GHCND:USC00413591	GLEN ROSE 2 W TX US	199.6	32.23333	-97.8	19950218	0	0	0
GHCND:USC00413591	GLEN ROSE 2 W TX US	199.6	32.23333	-97.8	19950219	0	0	0
GHCND:USC00413591	GLEN ROSE 2 W TX US	199.6	32.23333	-97.8	19950220	0	0	0
GHCND:USC00413591	GLEN ROSE 2 W TX US	199.6	32.23333	-97.8	19950221	0	0	0
GHCND:USC00413591	GLEN ROSE 2 W TX US	199.6	32.23333	-97.8	19950222	0	0	0
GHCND:USC00413591	GLEN ROSE 2 W TX US	199.6	32.23333	-97.8	19950223	0	0	0
GHCND:USC00413591	GLEN ROSE 2 W TX US	199.6	32.23333	-97.8	19950224	0	0	0
GHCND:USC00413591	GLEN ROSE 2 W TX US	199.6	32.23333	-97.8	19950225	33	0	0
GHCND:USC00413591	GLEN ROSE 2 W TX US	199.6	32.23333	-97.8	19950226	23	0	0
GHCND:USC00413591	GLEN ROSE 2 W TX US	199.6	32.23333	-97.8	19950227	0	0	0
GHCND:USC00413591	GLEN ROSE 2 W TX US	199.6	32.23333	-97.8	19950228	0	0	0
GHCND:USC00413591	GLEN ROSE 2 W TX US	199.6	32.23333	-97.8	19950301	0	0	0
GHCND:USC00413591	GLEN ROSE 2 W TX US	199.6	32.23333	-97.8	19950302	36	0	0
GHCND:USC00413591	GLEN ROSE 2 W TX US	199.6	32.23333	-97.8	19950303	18	0	0
GHCND:USC00413591	GLEN ROSE 2 W TX US	199.6	32.23333	-97.8	19950304	0	0	0
GHCND:USC00413591	GLEN ROSE 2 W TX US	199.6	32.23333	-97.8	19950305	0	0	0
GHCND:USC00413591	GLEN ROSE 2 W TX US	199.6	32.23333	-97.8	19950306	0	0	0
GHCND:USC00413591	GLEN ROSE 2 W TX US	199.6	32.23333	-97.8	19950307	279	0	0
GHCND:USC00413591	GLEN ROSE 2 W TX US	199.6	32.23333	-97.8	19950308	0	0	0
GHCND:USC00413591	GLEN ROSE 2 W TX US	199.6	32.23333	-97.8	19950309	0	0	0
GHCND:USC00413591	GLEN ROSE 2 W TX US	199.6	32.23333	-97.8	19950310	0	0	0
GHCND:USC00413591	GLEN ROSE 2 W TX US	199.6	32.23333	-97.8	19950311	0	0	0

STATION	STATION_NAME	ELEVATION	LATITUDE	LONGITUDE	DATE	PRCP	SNOW	SNWD
GHCND:USC00413591	GLEN ROSE 2 W TX US	199.6	32.23333	-97.8	19950312		0	0
GHCND:USC00413591	GLEN ROSE 2 W TX US	199.6	32.23333	-97.8	19950313		521	0
GHCND:USC00413591	GLEN ROSE 2 W TX US	199.6	32.23333	-97.8	19950314		94	0
GHCND:USC00413591	GLEN ROSE 2 W TX US	199.6	32.23333	-97.8	19950315		30	0
GHCND:USC00413591	GLEN ROSE 2 W TX US	199.6	32.23333	-97.8	19950316		18	0
GHCND:USC00413591	GLEN ROSE 2 W TX US	199.6	32.23333	-97.8	19950317		0	0
GHCND:USC00413591	GLEN ROSE 2 W TX US	199.6	32.23333	-97.8	19950318		0	0
GHCND:USC00413591	GLEN ROSE 2 W TX US	199.6	32.23333	-97.8	19950319		0	0
GHCND:USC00413591	GLEN ROSE 2 W TX US	199.6	32.23333	-97.8	19950320		0	0
GHCND:USC00413591	GLEN ROSE 2 W TX US	199.6	32.23333	-97.8	19950321		0	0
GHCND:USC00413591	GLEN ROSE 2 W TX US	199.6	32.23333	-97.8	19950322		0	0
GHCND:USC00413591	GLEN ROSE 2 W TX US	199.6	32.23333	-97.8	19950323		0	0
GHCND:USC00413591	GLEN ROSE 2 W TX US	199.6	32.23333	-97.8	19950324		0	0
GHCND:USC00413591	GLEN ROSE 2 W TX US	199.6	32.23333	-97.8	19950325		119	0
GHCND:USC00413591	GLEN ROSE 2 W TX US	199.6	32.23333	-97.8	19950326		10	0
GHCND:USC00413591	GLEN ROSE 2 W TX US	199.6	32.23333	-97.8	19950327		0	0
GHCND:USC00413591	GLEN ROSE 2 W TX US	199.6	32.23333	-97.8	19950328		74	0
GHCND:USC00413591	GLEN ROSE 2 W TX US	199.6	32.23333	-97.8	19950329		71	0
GHCND:USC00413591	GLEN ROSE 2 W TX US	199.6	32.23333	-97.8	19950330		0	0
GHCND:USC00413591	GLEN ROSE 2 W TX US	199.6	32.23333	-97.8	19950331		0	0
GHCND:USC00413591	GLEN ROSE 2 W TX US	199.6	32.23333	-97.8	19950401		0	0
GHCND:USC00413591	GLEN ROSE 2 W TX US	199.6	32.23333	-97.8	19950402		0	0
GHCND:USC00413591	GLEN ROSE 2 W TX US	199.6	32.23333	-97.8	19950403		0	0
GHCND:USC00413591	GLEN ROSE 2 W TX US	199.6	32.23333	-97.8	19950404		140	0
GHCND:USC00413591	GLEN ROSE 2 W TX US	199.6	32.23333	-97.8	19950405		221	0
GHCND:USC00413591	GLEN ROSE 2 W TX US	199.6	32.23333	-97.8	19950406		0	0
GHCND:USC00413591	GLEN ROSE 2 W TX US	199.6	32.23333	-97.8	19950407		0	0
GHCND:USC00413591	GLEN ROSE 2 W TX US	199.6	32.23333	-97.8	19950408		0	0
GHCND:USC00413591	GLEN ROSE 2 W TX US	199.6	32.23333	-97.8	19950409		0	0
GHCND:USC00413591	GLEN ROSE 2 W TX US	199.6	32.23333	-97.8	19950410		168	0
GHCND:USC00413591	GLEN ROSE 2 W TX US	199.6	32.23333	-97.8	19950411		3	0
GHCND:USC00413591	GLEN ROSE 2 W TX US	199.6	32.23333	-97.8	19950412		0	0
GHCND:USC00413591	GLEN ROSE 2 W TX US	199.6	32.23333	-97.8	19950413		0	0
GHCND:USC00413591	GLEN ROSE 2 W TX US	199.6	32.23333	-97.8	19950414		0	0
GHCND:USC00413591	GLEN ROSE 2 W TX US	199.6	32.23333	-97.8	19950415		0	0
GHCND:USC00413591	GLEN ROSE 2 W TX US	199.6	32.23333	-97.8	19950416		0	0
GHCND:USC00413591	GLEN ROSE 2 W TX US	199.6	32.23333	-97.8	19950417		5	0

STATION	STATION_NAME	ELEVATION	LATITUDE	LONGITUDE	DATE	PRCP	SNOW	SNWD
GHCND:USC00413591	GLEN ROSE 2 W TX US	199.6	32.23333	-97.8	19950418		81	0
GHCND:USC00413591	GLEN ROSE 2 W TX US	199.6	32.23333	-97.8	19950419		8	0
GHCND:USC00413591	GLEN ROSE 2 W TX US	199.6	32.23333	-97.8	19950420		74	0
GHCND:USC00413591	GLEN ROSE 2 W TX US	199.6	32.23333	-97.8	19950421		0	0
GHCND:USC00413591	GLEN ROSE 2 W TX US	199.6	32.23333	-97.8	19950422		0	0
GHCND:USC00413591	GLEN ROSE 2 W TX US	199.6	32.23333	-97.8	19950423		0	0
GHCND:USC00413591	GLEN ROSE 2 W TX US	199.6	32.23333	-97.8	19950424		0	0
GHCND:USC00413591	GLEN ROSE 2 W TX US	199.6	32.23333	-97.8	19950425		0	0
GHCND:USC00413591	GLEN ROSE 2 W TX US	199.6	32.23333	-97.8	19950426		0	0
GHCND:USC00413591	GLEN ROSE 2 W TX US	199.6	32.23333	-97.8	19950427		10	0
GHCND:USC00413591	GLEN ROSE 2 W TX US	199.6	32.23333	-97.8	19950428		0	0
GHCND:USC00413591	GLEN ROSE 2 W TX US	199.6	32.23333	-97.8	19950429		0	0
GHCND:USC00413591	GLEN ROSE 2 W TX US	199.6	32.23333	-97.8	19950430		46	0
GHCND:USC00413591	GLEN ROSE 2 W TX US	199.6	32.23333	-97.8	19950501		0	0
GHCND:USC00413591	GLEN ROSE 2 W TX US	199.6	32.23333	-97.8	19950502		0	0
GHCND:USC00413591	GLEN ROSE 2 W TX US	199.6	32.23333	-97.8	19950503		81	0
GHCND:USC00413591	GLEN ROSE 2 W TX US	199.6	32.23333	-97.8	19950504		0	0
GHCND:USC00413591	GLEN ROSE 2 W TX US	199.6	32.23333	-97.8	19950505		0	0
GHCND:USC00413591	GLEN ROSE 2 W TX US	199.6	32.23333	-97.8	19950506		368	0
GHCND:USC00413591	GLEN ROSE 2 W TX US	199.6	32.23333	-97.8	19950507		0	0
GHCND:USC00413591	GLEN ROSE 2 W TX US	199.6	32.23333	-97.8	19950508		399	0
GHCND:USC00413591	GLEN ROSE 2 W TX US	199.6	32.23333	-97.8	19950509		0	0
GHCND:USC00413591	GLEN ROSE 2 W TX US	199.6	32.23333	-97.8	19950510		0	0
GHCND:USC00413591	GLEN ROSE 2 W TX US	199.6	32.23333	-97.8	19950511		25	0
GHCND:USC00413591	GLEN ROSE 2 W TX US	199.6	32.23333	-97.8	19950512		0	0
GHCND:USC00413591	GLEN ROSE 2 W TX US	199.6	32.23333	-97.8	19950513		0	0
GHCND:USC00413591	GLEN ROSE 2 W TX US	199.6	32.23333	-97.8	19950514		0	0
GHCND:USC00413591	GLEN ROSE 2 W TX US	199.6	32.23333	-97.8	19950515		0	0
GHCND:USC00413591	GLEN ROSE 2 W TX US	199.6	32.23333	-97.8	19950516		0	0
GHCND:USC00413591	GLEN ROSE 2 W TX US	199.6	32.23333	-97.8	19950517		0	0
GHCND:USC00413591	GLEN ROSE 2 W TX US	199.6	32.23333	-97.8	19950518		0	0
GHCND:USC00413591	GLEN ROSE 2 W TX US	199.6	32.23333	-97.8	19950519		0	0
GHCND:USC00413591	GLEN ROSE 2 W TX US	199.6	32.23333	-97.8	19950520		0	0
GHCND:USC00413591	GLEN ROSE 2 W TX US	199.6	32.23333	-97.8	19950521		0	0
GHCND:USC00413591	GLEN ROSE 2 W TX US	199.6	32.23333	-97.8	19950522		0	0
GHCND:USC00413591	GLEN ROSE 2 W TX US	199.6	32.23333	-97.8	19950523		0	0
GHCND:USC00413591	GLEN ROSE 2 W TX US	199.6	32.23333	-97.8	19950524		86	0

STATION	STATION_NAME	ELEVATION	LATITUDE	LONGITUDE	DATE	PRCP	SNOW	SNWD
GHCND:USC00413591	GLEN ROSE 2 W TX US	199.6	32.23333	-97.8	19950525		79	0
GHCND:USC00413591	GLEN ROSE 2 W TX US	199.6	32.23333	-97.8	19950526		0	0
GHCND:USC00413591	GLEN ROSE 2 W TX US	199.6	32.23333	-97.8	19950527		81	0
GHCND:USC00413591	GLEN ROSE 2 W TX US	199.6	32.23333	-97.8	19950528		0	0
GHCND:USC00413591	GLEN ROSE 2 W TX US	199.6	32.23333	-97.8	19950529		10	0
GHCND:USC00413591	GLEN ROSE 2 W TX US	199.6	32.23333	-97.8	19950530		117	0
GHCND:USC00413591	GLEN ROSE 2 W TX US	199.6	32.23333	-97.8	19950531		155	0
GHCND:USC00413591	GLEN ROSE 2 W TX US	199.6	32.23333	-97.8	19950601		66	0
GHCND:USC00413591	GLEN ROSE 2 W TX US	199.6	32.23333	-97.8	19950602		0	0
GHCND:USC00413591	GLEN ROSE 2 W TX US	199.6	32.23333	-97.8	19950603		0	0
GHCND:USC00413591	GLEN ROSE 2 W TX US	199.6	32.23333	-97.8	19950604		0	0
GHCND:USC00413591	GLEN ROSE 2 W TX US	199.6	32.23333	-97.8	19950605		51	0
GHCND:USC00413591	GLEN ROSE 2 W TX US	199.6	32.23333	-97.8	19950606		130	0
GHCND:USC00413591	GLEN ROSE 2 W TX US	199.6	32.23333	-97.8	19950607		0	0
GHCND:USC00413591	GLEN ROSE 2 W TX US	199.6	32.23333	-97.8	19950608		0	0
GHCND:USC00413591	GLEN ROSE 2 W TX US	199.6	32.23333	-97.8	19950609		0	0
GHCND:USC00413591	GLEN ROSE 2 W TX US	199.6	32.23333	-97.8	19950610		0	0
GHCND:USC00413591	GLEN ROSE 2 W TX US	199.6	32.23333	-97.8	19950611		686	0
GHCND:USC00413591	GLEN ROSE 2 W TX US	199.6	32.23333	-97.8	19950612		0	0
GHCND:USC00413591	GLEN ROSE 2 W TX US	199.6	32.23333	-97.8	19950613		0	0
GHCND:USC00413591	GLEN ROSE 2 W TX US	199.6	32.23333	-97.8	19950614		0	0
GHCND:USC00413591	GLEN ROSE 2 W TX US	199.6	32.23333	-97.8	19950615		0	0
GHCND:USC00413591	GLEN ROSE 2 W TX US	199.6	32.23333	-97.8	19950616		0	0
GHCND:USC00413591	GLEN ROSE 2 W TX US	199.6	32.23333	-97.8	19950617		0	0
GHCND:USC00413591	GLEN ROSE 2 W TX US	199.6	32.23333	-97.8	19950618		0	0
GHCND:USC00413591	GLEN ROSE 2 W TX US	199.6	32.23333	-97.8	19950619		0	0
GHCND:USC00413591	GLEN ROSE 2 W TX US	199.6	32.23333	-97.8	19950620		0	0
GHCND:USC00413591	GLEN ROSE 2 W TX US	199.6	32.23333	-97.8	19950621		0	0
GHCND:USC00413591	GLEN ROSE 2 W TX US	199.6	32.23333	-97.8	19950622		0	0
GHCND:USC00413591	GLEN ROSE 2 W TX US	199.6	32.23333	-97.8	19950623		0	0
GHCND:USC00413591	GLEN ROSE 2 W TX US	199.6	32.23333	-97.8	19950624		0	0
GHCND:USC00413591	GLEN ROSE 2 W TX US	199.6	32.23333	-97.8	19950625		0	0
GHCND:USC00413591	GLEN ROSE 2 W TX US	199.6	32.23333	-97.8	19950626		0	0
GHCND:USC00413591	GLEN ROSE 2 W TX US	199.6	32.23333	-97.8	19950627		152	0
GHCND:USC00413591	GLEN ROSE 2 W TX US	199.6	32.23333	-97.8	19950628		0	0
GHCND:USC00413591	GLEN ROSE 2 W TX US	199.6	32.23333	-97.8	19950629		3	0
GHCND:USC00413591	GLEN ROSE 2 W TX US	199.6	32.23333	-97.8	19950630		0	0

STATION	STATION_NAME	ELEVATION	LATITUDE	LONGITUDE	DATE	PRCP	SNOW	SNWD
GHCND:USC00413591	GLEN ROSE 2 W TX US	199.6	32.23333	-97.8	19950701		0	0
GHCND:USC00413591	GLEN ROSE 2 W TX US	199.6	32.23333	-97.8	19950702		0	0
GHCND:USC00413591	GLEN ROSE 2 W TX US	199.6	32.23333	-97.8	19950703		69	0
GHCND:USC00413591	GLEN ROSE 2 W TX US	199.6	32.23333	-97.8	19950704		0	0
GHCND:USC00413591	GLEN ROSE 2 W TX US	199.6	32.23333	-97.8	19950705		160	0
GHCND:USC00413591	GLEN ROSE 2 W TX US	199.6	32.23333	-97.8	19950706		0	0
GHCND:USC00413591	GLEN ROSE 2 W TX US	199.6	32.23333	-97.8	19950707		0	0
GHCND:USC00413591	GLEN ROSE 2 W TX US	199.6	32.23333	-97.8	19950708		0	0
GHCND:USC00413591	GLEN ROSE 2 W TX US	199.6	32.23333	-97.8	19950709		0	0
GHCND:USC00413591	GLEN ROSE 2 W TX US	199.6	32.23333	-97.8	19950710		0	0
GHCND:USC00413591	GLEN ROSE 2 W TX US	199.6	32.23333	-97.8	19950711		0	0
GHCND:USC00413591	GLEN ROSE 2 W TX US	199.6	32.23333	-97.8	19950712		0	0
GHCND:USC00413591	GLEN ROSE 2 W TX US	199.6	32.23333	-97.8	19950713		0	0
GHCND:USC00413591	GLEN ROSE 2 W TX US	199.6	32.23333	-97.8	19950714		0	0
GHCND:USC00413591	GLEN ROSE 2 W TX US	199.6	32.23333	-97.8	19950715		0	0
GHCND:USC00413591	GLEN ROSE 2 W TX US	199.6	32.23333	-97.8	19950716		66	0
GHCND:USC00413591	GLEN ROSE 2 W TX US	199.6	32.23333	-97.8	19950717		0	0
GHCND:USC00413591	GLEN ROSE 2 W TX US	199.6	32.23333	-97.8	19950718		5	0
GHCND:USC00413591	GLEN ROSE 2 W TX US	199.6	32.23333	-97.8	19950719		0	0
GHCND:USC00413591	GLEN ROSE 2 W TX US	199.6	32.23333	-97.8	19950720		0	0
GHCND:USC00413591	GLEN ROSE 2 W TX US	199.6	32.23333	-97.8	19950721		0	0
GHCND:USC00413591	GLEN ROSE 2 W TX US	199.6	32.23333	-97.8	19950722		0	0
GHCND:USC00413591	GLEN ROSE 2 W TX US	199.6	32.23333	-97.8	19950723		18	0
GHCND:USC00413591	GLEN ROSE 2 W TX US	199.6	32.23333	-97.8	19950724		0	0
GHCND:USC00413591	GLEN ROSE 2 W TX US	199.6	32.23333	-97.8	19950725		0	0
GHCND:USC00413591	GLEN ROSE 2 W TX US	199.6	32.23333	-97.8	19950726		0	0
GHCND:USC00413591	GLEN ROSE 2 W TX US	199.6	32.23333	-97.8	19950727		0	0
GHCND:USC00413591	GLEN ROSE 2 W TX US	199.6	32.23333	-97.8	19950728		0	0
GHCND:USC00413591	GLEN ROSE 2 W TX US	199.6	32.23333	-97.8	19950729		0	0
GHCND:USC00413591	GLEN ROSE 2 W TX US	199.6	32.23333	-97.8	19950730		0	0
GHCND:USC00413591	GLEN ROSE 2 W TX US	199.6	32.23333	-97.8	19950731		2154	0
GHCND:USC00413591	GLEN ROSE 2 W TX US	199.6	32.23333	-97.8	19950801		114	0
GHCND:USC00413591	GLEN ROSE 2 W TX US	199.6	32.23333	-97.8	19950802		48	0
GHCND:USC00413591	GLEN ROSE 2 W TX US	199.6	32.23333	-97.8	19950803		213	0
GHCND:USC00413591	GLEN ROSE 2 W TX US	199.6	32.23333	-97.8	19950804		0	0
GHCND:USC00413591	GLEN ROSE 2 W TX US	199.6	32.23333	-97.8	19950805		0	0
GHCND:USC00413591	GLEN ROSE 2 W TX US	199.6	32.23333	-97.8	19950806		0	0

STATION	STATION_NAME	ELEVATION	LATITUDE	LONGITUDE	DATE	PRCP	SNOW	SNWD
GHCND:USC00413591	GLEN ROSE 2 W TX US	199.6	32.23333	-97.8	19950807	0	0	0
GHCND:USC00413591	GLEN ROSE 2 W TX US	199.6	32.23333	-97.8	19950808	0	0	0
GHCND:USC00413591	GLEN ROSE 2 W TX US	199.6	32.23333	-97.8	19950809	0	0	0
GHCND:USC00413591	GLEN ROSE 2 W TX US	199.6	32.23333	-97.8	19950810	0	0	0
GHCND:USC00413591	GLEN ROSE 2 W TX US	199.6	32.23333	-97.8	19950811	0	0	0
GHCND:USC00413591	GLEN ROSE 2 W TX US	199.6	32.23333	-97.8	19950812	0	0	0
GHCND:USC00413591	GLEN ROSE 2 W TX US	199.6	32.23333	-97.8	19950813	0	0	0
GHCND:USC00413591	GLEN ROSE 2 W TX US	199.6	32.23333	-97.8	19950814	0	0	0
GHCND:USC00413591	GLEN ROSE 2 W TX US	199.6	32.23333	-97.8	19950815	0	0	0
GHCND:USC00413591	GLEN ROSE 2 W TX US	199.6	32.23333	-97.8	19950816	0	0	0
GHCND:USC00413591	GLEN ROSE 2 W TX US	199.6	32.23333	-97.8	19950817	0	0	0
GHCND:USC00413591	GLEN ROSE 2 W TX US	199.6	32.23333	-97.8	19950818	0	0	0
GHCND:USC00413591	GLEN ROSE 2 W TX US	199.6	32.23333	-97.8	19950819	0	0	0
GHCND:USC00413591	GLEN ROSE 2 W TX US	199.6	32.23333	-97.8	19950820	0	0	0
GHCND:USC00413591	GLEN ROSE 2 W TX US	199.6	32.23333	-97.8	19950821	0	0	0
GHCND:USC00413591	GLEN ROSE 2 W TX US	199.6	32.23333	-97.8	19950822	0	0	0
GHCND:USC00413591	GLEN ROSE 2 W TX US	199.6	32.23333	-97.8	19950823	0	0	0
GHCND:USC00413591	GLEN ROSE 2 W TX US	199.6	32.23333	-97.8	19950824	0	0	0
GHCND:USC00413591	GLEN ROSE 2 W TX US	199.6	32.23333	-97.8	19950825	0	0	0
GHCND:USC00413591	GLEN ROSE 2 W TX US	199.6	32.23333	-97.8	19950826	0	0	0
GHCND:USC00413591	GLEN ROSE 2 W TX US	199.6	32.23333	-97.8	19950827	0	0	0
GHCND:USC00413591	GLEN ROSE 2 W TX US	199.6	32.23333	-97.8	19950828	0	0	0
GHCND:USC00413591	GLEN ROSE 2 W TX US	199.6	32.23333	-97.8	19950829	0	0	0
GHCND:USC00413591	GLEN ROSE 2 W TX US	199.6	32.23333	-97.8	19950830	0	0	0
GHCND:USC00413591	GLEN ROSE 2 W TX US	199.6	32.23333	-97.8	19950831	152	0	0
GHCND:USC00413591	GLEN ROSE 2 W TX US	199.6	32.23333	-97.8	19950901	0	0	0
GHCND:USC00413591	GLEN ROSE 2 W TX US	199.6	32.23333	-97.8	19950902	0	0	0
GHCND:USC00413591	GLEN ROSE 2 W TX US	199.6	32.23333	-97.8	19950903	0	0	0
GHCND:USC00413591	GLEN ROSE 2 W TX US	199.6	32.23333	-97.8	19950904	0	0	0
GHCND:USC00413591	GLEN ROSE 2 W TX US	199.6	32.23333	-97.8	19950905	0	0	0
GHCND:USC00413591	GLEN ROSE 2 W TX US	199.6	32.23333	-97.8	19950906	23	0	0
GHCND:USC00413591	GLEN ROSE 2 W TX US	199.6	32.23333	-97.8	19950907	0	0	0
GHCND:USC00413591	GLEN ROSE 2 W TX US	199.6	32.23333	-97.8	19950908	18	0	0
GHCND:USC00413591	GLEN ROSE 2 W TX US	199.6	32.23333	-97.8	19950909	0	0	0
GHCND:USC00413591	GLEN ROSE 2 W TX US	199.6	32.23333	-97.8	19950910	0	0	0
GHCND:USC00413591	GLEN ROSE 2 W TX US	199.6	32.23333	-97.8	19950911	0	0	0
GHCND:USC00413591	GLEN ROSE 2 W TX US	199.6	32.23333	-97.8	19950912	0	0	0

STATION	STATION_NAME	ELEVATION	LATITUDE	LONGITUDE	DATE	PRCP	SNOW	SNWD
GHCND:USC00413591	GLEN ROSE 2 W TX US	199.6	32.23333	-97.8	19950913	168	0	0
GHCND:USC00413591	GLEN ROSE 2 W TX US	199.6	32.23333	-97.8	19950914	18	0	0
GHCND:USC00413591	GLEN ROSE 2 W TX US	199.6	32.23333	-97.8	19950915	0	0	0
GHCND:USC00413591	GLEN ROSE 2 W TX US	199.6	32.23333	-97.8	19950916	0	0	0
GHCND:USC00413591	GLEN ROSE 2 W TX US	199.6	32.23333	-97.8	19950917	56	0	0
GHCND:USC00413591	GLEN ROSE 2 W TX US	199.6	32.23333	-97.8	19950918	191	0	0
GHCND:USC00413591	GLEN ROSE 2 W TX US	199.6	32.23333	-97.8	19950919	30	0	0
GHCND:USC00413591	GLEN ROSE 2 W TX US	199.6	32.23333	-97.8	19950920	0	0	0
GHCND:USC00413591	GLEN ROSE 2 W TX US	199.6	32.23333	-97.8	19950921	193	0	0
GHCND:USC00413591	GLEN ROSE 2 W TX US	199.6	32.23333	-97.8	19950922	0	0	0
GHCND:USC00413591	GLEN ROSE 2 W TX US	199.6	32.23333	-97.8	19950923	0	0	0
GHCND:USC00413591	GLEN ROSE 2 W TX US	199.6	32.23333	-97.8	19950924	0	0	0
GHCND:USC00413591	GLEN ROSE 2 W TX US	199.6	32.23333	-97.8	19950925	0	0	0
GHCND:USC00413591	GLEN ROSE 2 W TX US	199.6	32.23333	-97.8	19950926	0	0	0
GHCND:USC00413591	GLEN ROSE 2 W TX US	199.6	32.23333	-97.8	19950927	0	0	0
GHCND:USC00413591	GLEN ROSE 2 W TX US	199.6	32.23333	-97.8	19950928	0	0	0
GHCND:USC00413591	GLEN ROSE 2 W TX US	199.6	32.23333	-97.8	19950929	0	0	0
GHCND:USC00413591	GLEN ROSE 2 W TX US	199.6	32.23333	-97.8	19950930	0	0	0
GHCND:USC00413591	GLEN ROSE 2 W TX US	199.6	32.23333	-97.8	19951001	0	0	0
GHCND:USC00413591	GLEN ROSE 2 W TX US	199.6	32.23333	-97.8	19951002	36	0	0
GHCND:USC00413591	GLEN ROSE 2 W TX US	199.6	32.23333	-97.8	19951003	0	0	0
GHCND:USC00413591	GLEN ROSE 2 W TX US	199.6	32.23333	-97.8	19951004	0	0	0
GHCND:USC00413591	GLEN ROSE 2 W TX US	199.6	32.23333	-97.8	19951005	0	0	0
GHCND:USC00413591	GLEN ROSE 2 W TX US	199.6	32.23333	-97.8	19951006	0	0	0
GHCND:USC00413591	GLEN ROSE 2 W TX US	199.6	32.23333	-97.8	19951007	0	0	0
GHCND:USC00413591	GLEN ROSE 2 W TX US	199.6	32.23333	-97.8	19951008	0	0	0
GHCND:USC00413591	GLEN ROSE 2 W TX US	199.6	32.23333	-97.8	19951009	0	0	0
GHCND:USC00413591	GLEN ROSE 2 W TX US	199.6	32.23333	-97.8	19951010	0	0	0
GHCND:USC00413591	GLEN ROSE 2 W TX US	199.6	32.23333	-97.8	19951011	0	0	0
GHCND:USC00413591	GLEN ROSE 2 W TX US	199.6	32.23333	-97.8	19951012	0	0	0
GHCND:USC00413591	GLEN ROSE 2 W TX US	199.6	32.23333	-97.8	19951013	0	0	0
GHCND:USC00413591	GLEN ROSE 2 W TX US	199.6	32.23333	-97.8	19951014	0	0	0
GHCND:USC00413591	GLEN ROSE 2 W TX US	199.6	32.23333	-97.8	19951015	0	0	0
GHCND:USC00413591	GLEN ROSE 2 W TX US	199.6	32.23333	-97.8	19951016	0	0	0
GHCND:USC00413591	GLEN ROSE 2 W TX US	199.6	32.23333	-97.8	19951017	0	0	0
GHCND:USC00413591	GLEN ROSE 2 W TX US	199.6	32.23333	-97.8	19951018	0	0	0
GHCND:USC00413591	GLEN ROSE 2 W TX US	199.6	32.23333	-97.8	19951019	0	0	0



STATION	STATION_NAME	ELEVATION	LATITUDE	LONGITUDE	DATE	PRCP	SNOW	SNWD
GHCND:USC00413591	GLEN ROSE 2 W TX US	199.6	32.23333	-97.8	19951020	0	0	0
GHCND:USC00413591	GLEN ROSE 2 W TX US	199.6	32.23333	-97.8	19951021	0	0	0
GHCND:USC00413591	GLEN ROSE 2 W TX US	199.6	32.23333	-97.8	19951022	0	0	0
GHCND:USC00413591	GLEN ROSE 2 W TX US	199.6	32.23333	-97.8	19951023	0	0	0
GHCND:USC00413591	GLEN ROSE 2 W TX US	199.6	32.23333	-97.8	19951024	0	0	0
GHCND:USC00413591	GLEN ROSE 2 W TX US	199.6	32.23333	-97.8	19951025	0	0	0
GHCND:USC00413591	GLEN ROSE 2 W TX US	199.6	32.23333	-97.8	19951026	0	0	0
GHCND:USC00413591	GLEN ROSE 2 W TX US	199.6	32.23333	-97.8	19951027	0	0	0
GHCND:USC00413591	GLEN ROSE 2 W TX US	199.6	32.23333	-97.8	19951028	0	0	0
GHCND:USC00413591	GLEN ROSE 2 W TX US	199.6	32.23333	-97.8	19951029	0	0	0
GHCND:USC00413591	GLEN ROSE 2 W TX US	199.6	32.23333	-97.8	19951030	23	0	0
GHCND:USC00413591	GLEN ROSE 2 W TX US	199.6	32.23333	-97.8	19951031	127	0	0
GHCND:USC00413591	GLEN ROSE 2 W TX US	199.6	32.23333	-97.8	19951101	170	0	0
GHCND:USC00413591	GLEN ROSE 2 W TX US	199.6	32.23333	-97.8	19951102	0	0	0
GHCND:USC00413591	GLEN ROSE 2 W TX US	199.6	32.23333	-97.8	19951103	0	0	0
GHCND:USC00413591	GLEN ROSE 2 W TX US	199.6	32.23333	-97.8	19951104	36	0	0
GHCND:USC00413591	GLEN ROSE 2 W TX US	199.6	32.23333	-97.8	19951105	0	0	0
GHCND:USC00413591	GLEN ROSE 2 W TX US	199.6	32.23333	-97.8	19951106	5	0	0
GHCND:USC00413591	GLEN ROSE 2 W TX US	199.6	32.23333	-97.8	19951107	0	0	0
GHCND:USC00413591	GLEN ROSE 2 W TX US	199.6	32.23333	-97.8	19951108	0	0	0
GHCND:USC00413591	GLEN ROSE 2 W TX US	199.6	32.23333	-97.8	19951109	0	0	0
GHCND:USC00413591	GLEN ROSE 2 W TX US	199.6	32.23333	-97.8	19951110	0	0	0
GHCND:USC00413591	GLEN ROSE 2 W TX US	199.6	32.23333	-97.8	19951111	0	0	0
GHCND:USC00413591	GLEN ROSE 2 W TX US	199.6	32.23333	-97.8	19951112	0	0	0
GHCND:USC00413591	GLEN ROSE 2 W TX US	199.6	32.23333	-97.8	19951113	0	0	0
GHCND:USC00413591	GLEN ROSE 2 W TX US	199.6	32.23333	-97.8	19951114	0	0	0
GHCND:USC00413591	GLEN ROSE 2 W TX US	199.6	32.23333	-97.8	19951115	0	0	0
GHCND:USC00413591	GLEN ROSE 2 W TX US	199.6	32.23333	-97.8	19951116	0	0	0
GHCND:USC00413591	GLEN ROSE 2 W TX US	199.6	32.23333	-97.8	19951117	48	0	0
GHCND:USC00413591	GLEN ROSE 2 W TX US	199.6	32.23333	-97.8	19951118	5	0	0
GHCND:USC00413591	GLEN ROSE 2 W TX US	199.6	32.23333	-97.8	19951119	0	0	0
GHCND:USC00413591	GLEN ROSE 2 W TX US	199.6	32.23333	-97.8	19951120	0	0	0
GHCND:USC00413591	GLEN ROSE 2 W TX US	199.6	32.23333	-97.8	19951121	0	0	0
GHCND:USC00413591	GLEN ROSE 2 W TX US	199.6	32.23333	-97.8	19951122	0	0	0
GHCND:USC00413591	GLEN ROSE 2 W TX US	199.6	32.23333	-97.8	19951123	0	0	0
GHCND:USC00413591	GLEN ROSE 2 W TX US	199.6	32.23333	-97.8	19951124	0	0	0
GHCND:USC00413591	GLEN ROSE 2 W TX US	199.6	32.23333	-97.8	19951125	0	0	0

STATION	STATION_NAME	ELEVATION	LATITUDE	LONGITUDE	DATE	PRCP	SNOW	SNWD
GHCND:USC00413591	GLEN ROSE 2 W TX US	199.6	32.23333	-97.8	19951126	0	0	0
GHCND:USC00413591	GLEN ROSE 2 W TX US	199.6	32.23333	-97.8	19951127	0	0	0
GHCND:USC00413591	GLEN ROSE 2 W TX US	199.6	32.23333	-97.8	19951128	5	9999	0
GHCND:USC00413591	GLEN ROSE 2 W TX US	199.6	32.23333	-97.8	19951129	0	0	0
GHCND:USC00413591	GLEN ROSE 2 W TX US	199.6	32.23333	-97.8	19951130	0	0	0
GHCND:USC00413591	GLEN ROSE 2 W TX US	199.6	32.23333	-97.8	19951201	0	0	0
GHCND:USC00413591	GLEN ROSE 2 W TX US	199.6	32.23333	-97.8	19951202	0	0	0
GHCND:USC00413591	GLEN ROSE 2 W TX US	199.6	32.23333	-97.8	19951203	0	0	0
GHCND:USC00413591	GLEN ROSE 2 W TX US	199.6	32.23333	-97.8	19951204	0	0	0
GHCND:USC00413591	GLEN ROSE 2 W TX US	199.6	32.23333	-97.8	19951205	0	0	0
GHCND:USC00413591	GLEN ROSE 2 W TX US	199.6	32.23333	-97.8	19951206	0	0	0
GHCND:USC00413591	GLEN ROSE 2 W TX US	199.6	32.23333	-97.8	19951207	0	0	0
GHCND:USC00413591	GLEN ROSE 2 W TX US	199.6	32.23333	-97.8	19951208	18	0	0
GHCND:USC00413591	GLEN ROSE 2 W TX US	199.6	32.23333	-97.8	19951209	0	0	0
GHCND:USC00413591	GLEN ROSE 2 W TX US	199.6	32.23333	-97.8	19951210	0	0	0
GHCND:USC00413591	GLEN ROSE 2 W TX US	199.6	32.23333	-97.8	19951211	0	0	0
GHCND:USC00413591	GLEN ROSE 2 W TX US	199.6	32.23333	-97.8	19951212	0	0	0
GHCND:USC00413591	GLEN ROSE 2 W TX US	199.6	32.23333	-97.8	19951213	0	0	0
GHCND:USC00413591	GLEN ROSE 2 W TX US	199.6	32.23333	-97.8	19951214	0	0	0
GHCND:USC00413591	GLEN ROSE 2 W TX US	199.6	32.23333	-97.8	19951215	0	0	0
GHCND:USC00413591	GLEN ROSE 2 W TX US	199.6	32.23333	-97.8	19951216	0	0	0
GHCND:USC00413591	GLEN ROSE 2 W TX US	199.6	32.23333	-97.8	19951217	185	0	0
GHCND:USC00413591	GLEN ROSE 2 W TX US	199.6	32.23333	-97.8	19951218	84	0	0
GHCND:USC00413591	GLEN ROSE 2 W TX US	199.6	32.23333	-97.8	19951219	0	0	0
GHCND:USC00413591	GLEN ROSE 2 W TX US	199.6	32.23333	-97.8	19951220	0	0	0
GHCND:USC00413591	GLEN ROSE 2 W TX US	199.6	32.23333	-97.8	19951221	0	0	0
GHCND:USC00413591	GLEN ROSE 2 W TX US	199.6	32.23333	-97.8	19951222	0	0	0
GHCND:USC00413591	GLEN ROSE 2 W TX US	199.6	32.23333	-97.8	19951223	0	0	0
GHCND:USC00413591	GLEN ROSE 2 W TX US	199.6	32.23333	-97.8	19951224	0	0	0
GHCND:USC00413591	GLEN ROSE 2 W TX US	199.6	32.23333	-97.8	19951225	0	0	0
GHCND:USC00413591	GLEN ROSE 2 W TX US	199.6	32.23333	-97.8	19951226	0	0	0
GHCND:USC00413591	GLEN ROSE 2 W TX US	199.6	32.23333	-97.8	19951227	0	0	0
GHCND:USC00413591	GLEN ROSE 2 W TX US	199.6	32.23333	-97.8	19951228	0	0	0
GHCND:USC00413591	GLEN ROSE 2 W TX US	199.6	32.23333	-97.8	19951229	0	0	0
GHCND:USC00413591	GLEN ROSE 2 W TX US	199.6	32.23333	-97.8	19951230	10	0	0
GHCND:USC00413591	GLEN ROSE 2 W TX US	199.6	32.23333	-97.8	19951231	0	0	0
GHCND:USC00413591	GLEN ROSE 2 W TX US	199.6	32.23333	-97.8	19960101	15	0	0

STATION	STATION_NAME	ELEVATION	LATITUDE	LONGITUDE	DATE	PRCP	SNOW	SNWD
GHCND:USC00413591	GLEN ROSE 2 W TX US	199.6	32.23333	-97.8	19960102		36	0
GHCND:USC00413591	GLEN ROSE 2 W TX US	199.6	32.23333	-97.8	19960103		0	0
GHCND:USC00413591	GLEN ROSE 2 W TX US	199.6	32.23333	-97.8	19960104		0	0
GHCND:USC00413591	GLEN ROSE 2 W TX US	199.6	32.23333	-97.8	19960105		0	0
GHCND:USC00413591	GLEN ROSE 2 W TX US	199.6	32.23333	-97.8	19960106		0	0
GHCND:USC00413591	GLEN ROSE 2 W TX US	199.6	32.23333	-97.8	19960107		0	0
GHCND:USC00413591	GLEN ROSE 2 W TX US	199.6	32.23333	-97.8	19960108		0	0
GHCND:USC00413591	GLEN ROSE 2 W TX US	199.6	32.23333	-97.8	19960109		0	0
GHCND:USC00413591	GLEN ROSE 2 W TX US	199.6	32.23333	-97.8	19960110		0	0
GHCND:USC00413591	GLEN ROSE 2 W TX US	199.6	32.23333	-97.8	19960111		0	0
GHCND:USC00413591	GLEN ROSE 2 W TX US	199.6	32.23333	-97.8	19960112		0	0
GHCND:USC00413591	GLEN ROSE 2 W TX US	199.6	32.23333	-97.8	19960113		0	0
GHCND:USC00413591	GLEN ROSE 2 W TX US	199.6	32.23333	-97.8	19960114		0	0
GHCND:USC00413591	GLEN ROSE 2 W TX US	199.6	32.23333	-97.8	19960115		0	0
GHCND:USC00413591	GLEN ROSE 2 W TX US	199.6	32.23333	-97.8	19960116		0	0
GHCND:USC00413591	GLEN ROSE 2 W TX US	199.6	32.23333	-97.8	19960117		0	0
GHCND:USC00413591	GLEN ROSE 2 W TX US	199.6	32.23333	-97.8	19960118		56	0
GHCND:USC00413591	GLEN ROSE 2 W TX US	199.6	32.23333	-97.8	19960119		15	0
GHCND:USC00413591	GLEN ROSE 2 W TX US	199.6	32.23333	-97.8	19960120		0	0
GHCND:USC00413591	GLEN ROSE 2 W TX US	199.6	32.23333	-97.8	19960121		0	0
GHCND:USC00413591	GLEN ROSE 2 W TX US	199.6	32.23333	-97.8	19960122		0	0
GHCND:USC00413591	GLEN ROSE 2 W TX US	199.6	32.23333	-97.8	19960123		0	0
GHCND:USC00413591	GLEN ROSE 2 W TX US	199.6	32.23333	-97.8	19960124		0	0
GHCND:USC00413591	GLEN ROSE 2 W TX US	199.6	32.23333	-97.8	19960125		0	0
GHCND:USC00413591	GLEN ROSE 2 W TX US	199.6	32.23333	-97.8	19960126		0	0
GHCND:USC00413591	GLEN ROSE 2 W TX US	199.6	32.23333	-97.8	19960127		0	0
GHCND:USC00413591	GLEN ROSE 2 W TX US	199.6	32.23333	-97.8	19960128		0	0
GHCND:USC00413591	GLEN ROSE 2 W TX US	199.6	32.23333	-97.8	19960129		0	0
GHCND:USC00413591	GLEN ROSE 2 W TX US	199.6	32.23333	-97.8	19960130		0	0
GHCND:USC00413591	GLEN ROSE 2 W TX US	199.6	32.23333	-97.8	19960131		0	0
GHCND:USC00413591	GLEN ROSE 2 W TX US	199.6	32.23333	-97.8	19960201		0	30
GHCND:USC00413591	GLEN ROSE 2 W TX US	199.6	32.23333	-97.8	19960202		84	9999
GHCND:USC00413591	GLEN ROSE 2 W TX US	199.6	32.23333	-97.8	19960203		0	8
GHCND:USC00413591	GLEN ROSE 2 W TX US	199.6	32.23333	-97.8	19960204		0	0
GHCND:USC00413591	GLEN ROSE 2 W TX US	199.6	32.23333	-97.8	19960205		0	0
GHCND:USC00413591	GLEN ROSE 2 W TX US	199.6	32.23333	-97.8	19960206		0	0
GHCND:USC00413591	GLEN ROSE 2 W TX US	199.6	32.23333	-97.8	19960207		0	0

STATION	STATION_NAME	ELEVATION	LATITUDE	LONGITUDE	DATE	PRCP	SNOW	SNWD
GHCND:USC00413591	GLEN ROSE 2 W TX US	199.6	32.23333	-97.8	19960208	0	0	0
GHCND:USC00413591	GLEN ROSE 2 W TX US	199.6	32.23333	-97.8	19960209	0	0	0
GHCND:USC00413591	GLEN ROSE 2 W TX US	199.6	32.23333	-97.8	19960210	0	0	0
GHCND:USC00413591	GLEN ROSE 2 W TX US	199.6	32.23333	-97.8	19960211	0	0	0
GHCND:USC00413591	GLEN ROSE 2 W TX US	199.6	32.23333	-97.8	19960212	0	0	0
GHCND:USC00413591	GLEN ROSE 2 W TX US	199.6	32.23333	-97.8	19960213	0	0	0
GHCND:USC00413591	GLEN ROSE 2 W TX US	199.6	32.23333	-97.8	19960214	0	0	0
GHCND:USC00413591	GLEN ROSE 2 W TX US	199.6	32.23333	-97.8	19960215	0	0	0
GHCND:USC00413591	GLEN ROSE 2 W TX US	199.6	32.23333	-97.8	19960216	0	0	0
GHCND:USC00413591	GLEN ROSE 2 W TX US	199.6	32.23333	-97.8	19960217	0	0	0
GHCND:USC00413591	GLEN ROSE 2 W TX US	199.6	32.23333	-97.8	19960218	0	0	0
GHCND:USC00413591	GLEN ROSE 2 W TX US	199.6	32.23333	-97.8	19960219	0	0	0
GHCND:USC00413591	GLEN ROSE 2 W TX US	199.6	32.23333	-97.8	19960220	0	0	0
GHCND:USC00413591	GLEN ROSE 2 W TX US	199.6	32.23333	-97.8	19960221	0	0	0
GHCND:USC00413591	GLEN ROSE 2 W TX US	199.6	32.23333	-97.8	19960222	0	0	0
GHCND:USC00413591	GLEN ROSE 2 W TX US	199.6	32.23333	-97.8	19960223	0	0	0
GHCND:USC00413591	GLEN ROSE 2 W TX US	199.6	32.23333	-97.8	19960224	0	0	0
GHCND:USC00413591	GLEN ROSE 2 W TX US	199.6	32.23333	-97.8	19960225	0	0	0
GHCND:USC00413591	GLEN ROSE 2 W TX US	199.6	32.23333	-97.8	19960226	0	0	0
GHCND:USC00413591	GLEN ROSE 2 W TX US	199.6	32.23333	-97.8	19960227	0	0	0
GHCND:USC00413591	GLEN ROSE 2 W TX US	199.6	32.23333	-97.8	19960228	0	18	0
GHCND:USC00413591	GLEN ROSE 2 W TX US	199.6	32.23333	-97.8	19960229	5	9999	0
GHCND:USC00413591	GLEN ROSE 2 W TX US	199.6	32.23333	-97.8	19960301	0	0	0
GHCND:USC00413591	GLEN ROSE 2 W TX US	199.6	32.23333	-97.8	19960302	0	0	0
GHCND:USC00413591	GLEN ROSE 2 W TX US	199.6	32.23333	-97.8	19960303	0	0	0
GHCND:USC00413591	GLEN ROSE 2 W TX US	199.6	32.23333	-97.8	19960304	0	0	0
GHCND:USC00413591	GLEN ROSE 2 W TX US	199.6	32.23333	-97.8	19960305	0	0	0
GHCND:USC00413591	GLEN ROSE 2 W TX US	199.6	32.23333	-97.8	19960306	0	0	0
GHCND:USC00413591	GLEN ROSE 2 W TX US	199.6	32.23333	-97.8	19960307	0	0	0
GHCND:USC00413591	GLEN ROSE 2 W TX US	199.6	32.23333	-97.8	19960308	0	0	0
GHCND:USC00413591	GLEN ROSE 2 W TX US	199.6	32.23333	-97.8	19960309	0	0	0
GHCND:USC00413591	GLEN ROSE 2 W TX US	199.6	32.23333	-97.8	19960310	0	0	0
GHCND:USC00413591	GLEN ROSE 2 W TX US	199.6	32.23333	-97.8	19960311	0	0	0
GHCND:USC00413591	GLEN ROSE 2 W TX US	199.6	32.23333	-97.8	19960312	0	0	0
GHCND:USC00413591	GLEN ROSE 2 W TX US	199.6	32.23333	-97.8	19960313	0	0	0
GHCND:USC00413591	GLEN ROSE 2 W TX US	199.6	32.23333	-97.8	19960314	0	0	0
GHCND:USC00413591	GLEN ROSE 2 W TX US	199.6	32.23333	-97.8	19960315	0	0	0

STATION	STATION_NAME	ELEVATION	LATITUDE	LONGITUDE	DATE	PRCP	SNOW	SNWD
GHCND:USC00413591	GLEN ROSE 2 W TX US	199.6	32.23333	-97.8	19960316		0	0
GHCND:USC00413591	GLEN ROSE 2 W TX US	199.6	32.23333	-97.8	19960317		0	0
GHCND:USC00413591	GLEN ROSE 2 W TX US	199.6	32.23333	-97.8	19960318		25	0
GHCND:USC00413591	GLEN ROSE 2 W TX US	199.6	32.23333	-97.8	19960319		0	0
GHCND:USC00413591	GLEN ROSE 2 W TX US	199.6	32.23333	-97.8	19960320		0	0
GHCND:USC00413591	GLEN ROSE 2 W TX US	199.6	32.23333	-97.8	19960321		0	0
GHCND:USC00413591	GLEN ROSE 2 W TX US	199.6	32.23333	-97.8	19960322		0	0
GHCND:USC00413591	GLEN ROSE 2 W TX US	199.6	32.23333	-97.8	19960323		0	0
GHCND:USC00413591	GLEN ROSE 2 W TX US	199.6	32.23333	-97.8	19960324		5	0
GHCND:USC00413591	GLEN ROSE 2 W TX US	199.6	32.23333	-97.8	19960325		0	0
GHCND:USC00413591	GLEN ROSE 2 W TX US	199.6	32.23333	-97.8	19960326		10	9999
GHCND:USC00413591	GLEN ROSE 2 W TX US	199.6	32.23333	-97.8	19960327		300	0
GHCND:USC00413591	GLEN ROSE 2 W TX US	199.6	32.23333	-97.8	19960328		5	0
GHCND:USC00413591	GLEN ROSE 2 W TX US	199.6	32.23333	-97.8	19960329		0	0
GHCND:USC00413591	GLEN ROSE 2 W TX US	199.6	32.23333	-97.8	19960330		0	0
GHCND:USC00413591	GLEN ROSE 2 W TX US	199.6	32.23333	-97.8	19960331		0	0
GHCND:USC00413591	GLEN ROSE 2 W TX US	199.6	32.23333	-97.8	19960401		0	0
GHCND:USC00413591	GLEN ROSE 2 W TX US	199.6	32.23333	-97.8	19960402		0	0
GHCND:USC00413591	GLEN ROSE 2 W TX US	199.6	32.23333	-97.8	19960403		0	0
GHCND:USC00413591	GLEN ROSE 2 W TX US	199.6	32.23333	-97.8	19960404		0	0
GHCND:USC00413591	GLEN ROSE 2 W TX US	199.6	32.23333	-97.8	19960405		478	9999
GHCND:USC00413591	GLEN ROSE 2 W TX US	199.6	32.23333	-97.8	19960406		10	9999
GHCND:USC00413591	GLEN ROSE 2 W TX US	199.6	32.23333	-97.8	19960407		0	0
GHCND:USC00413591	GLEN ROSE 2 W TX US	199.6	32.23333	-97.8	19960408		0	0
GHCND:USC00413591	GLEN ROSE 2 W TX US	199.6	32.23333	-97.8	19960409		0	0
GHCND:USC00413591	GLEN ROSE 2 W TX US	199.6	32.23333	-97.8	19960410		0	0
GHCND:USC00413591	GLEN ROSE 2 W TX US	199.6	32.23333	-97.8	19960411		0	0
GHCND:USC00413591	GLEN ROSE 2 W TX US	199.6	32.23333	-97.8	19960412		8	0
GHCND:USC00413591	GLEN ROSE 2 W TX US	199.6	32.23333	-97.8	19960413		0	0
GHCND:USC00413591	GLEN ROSE 2 W TX US	199.6	32.23333	-97.8	19960414		3	0
GHCND:USC00413591	GLEN ROSE 2 W TX US	199.6	32.23333	-97.8	19960415		0	0
GHCND:USC00413591	GLEN ROSE 2 W TX US	199.6	32.23333	-97.8	19960416		0	0
GHCND:USC00413591	GLEN ROSE 2 W TX US	199.6	32.23333	-97.8	19960417		0	0
GHCND:USC00413591	GLEN ROSE 2 W TX US	199.6	32.23333	-97.8	19960418		0	0
GHCND:USC00413591	GLEN ROSE 2 W TX US	199.6	32.23333	-97.8	19960419		0	0
GHCND:USC00413591	GLEN ROSE 2 W TX US	199.6	32.23333	-97.8	19960420		0	0
GHCND:USC00413591	GLEN ROSE 2 W TX US	199.6	32.23333	-97.8	19960421		0	0

STATION	STATION_NAME	ELEVATION	LATITUDE	LONGITUDE	DATE	PRCP	SNOW	SNWD
GHCND:USC00413591	GLEN ROSE 2 W TX US	199.6	32.23333	-97.8	19960422		257	0
GHCND:USC00413591	GLEN ROSE 2 W TX US	199.6	32.23333	-97.8	19960423		0	0
GHCND:USC00413591	GLEN ROSE 2 W TX US	199.6	32.23333	-97.8	19960424		0	0
GHCND:USC00413591	GLEN ROSE 2 W TX US	199.6	32.23333	-97.8	19960425		0	0
GHCND:USC00413591	GLEN ROSE 2 W TX US	199.6	32.23333	-97.8	19960426		0	0
GHCND:USC00413591	GLEN ROSE 2 W TX US	199.6	32.23333	-97.8	19960427		0	0
GHCND:USC00413591	GLEN ROSE 2 W TX US	199.6	32.23333	-97.8	19960428		0	0
GHCND:USC00413591	GLEN ROSE 2 W TX US	199.6	32.23333	-97.8	19960429		0	0
GHCND:USC00413591	GLEN ROSE 2 W TX US	199.6	32.23333	-97.8	19960430		0	0
GHCND:USC00413591	GLEN ROSE 2 W TX US	199.6	32.23333	-97.8	19960501		0	0
GHCND:USC00413591	GLEN ROSE 2 W TX US	199.6	32.23333	-97.8	19960502		0	0
GHCND:USC00413591	GLEN ROSE 2 W TX US	199.6	32.23333	-97.8	19960503		0	0
GHCND:USC00413591	GLEN ROSE 2 W TX US	199.6	32.23333	-97.8	19960504		0	0
GHCND:USC00413591	GLEN ROSE 2 W TX US	199.6	32.23333	-97.8	19960505		0	0
GHCND:USC00413591	GLEN ROSE 2 W TX US	199.6	32.23333	-97.8	19960506		41	0
GHCND:USC00413591	GLEN ROSE 2 W TX US	199.6	32.23333	-97.8	19960507		0	0
GHCND:USC00413591	GLEN ROSE 2 W TX US	199.6	32.23333	-97.8	19960508		0	0
GHCND:USC00413591	GLEN ROSE 2 W TX US	199.6	32.23333	-97.8	19960509		0	0
GHCND:USC00413591	GLEN ROSE 2 W TX US	199.6	32.23333	-97.8	19960510		0	0
GHCND:USC00413591	GLEN ROSE 2 W TX US	199.6	32.23333	-97.8	19960511		0	0
GHCND:USC00413591	GLEN ROSE 2 W TX US	199.6	32.23333	-97.8	19960512		0	0
GHCND:USC00413591	GLEN ROSE 2 W TX US	199.6	32.23333	-97.8	19960513		0	0
GHCND:USC00413591	GLEN ROSE 2 W TX US	199.6	32.23333	-97.8	19960514		0	0
GHCND:USC00413591	GLEN ROSE 2 W TX US	199.6	32.23333	-97.8	19960515		0	0
GHCND:USC00413591	GLEN ROSE 2 W TX US	199.6	32.23333	-97.8	19960516		0	0
GHCND:USC00413591	GLEN ROSE 2 W TX US	199.6	32.23333	-97.8	19960517		0	0
GHCND:USC00413591	GLEN ROSE 2 W TX US	199.6	32.23333	-97.8	19960518		0	0
GHCND:USC00413591	GLEN ROSE 2 W TX US	199.6	32.23333	-97.8	19960519		0	0
GHCND:USC00413591	GLEN ROSE 2 W TX US	199.6	32.23333	-97.8	19960520		0	0
GHCND:USC00413591	GLEN ROSE 2 W TX US	199.6	32.23333	-97.8	19960521		0	0
GHCND:USC00413591	GLEN ROSE 2 W TX US	199.6	32.23333	-97.8	19960522		0	0
GHCND:USC00413591	GLEN ROSE 2 W TX US	199.6	32.23333	-97.8	19960523		0	0
GHCND:USC00413591	GLEN ROSE 2 W TX US	199.6	32.23333	-97.8	19960524		0	0
GHCND:USC00413591	GLEN ROSE 2 W TX US	199.6	32.23333	-97.8	19960525		0	0
GHCND:USC00413591	GLEN ROSE 2 W TX US	199.6	32.23333	-97.8	19960526		0	0
GHCND:USC00413591	GLEN ROSE 2 W TX US	199.6	32.23333	-97.8	19960527		0	0
GHCND:USC00413591	GLEN ROSE 2 W TX US	199.6	32.23333	-97.8	19960528		0	0

STATION	STATION_NAME	ELEVATION	LATITUDE	LONGITUDE	DATE	PRCP	SNOW	SNWD
GHCND:USC00413591	GLEN ROSE 2 W TX US	199.6	32.23333	-97.8	19960529	0	0	0
GHCND:USC00413591	GLEN ROSE 2 W TX US	199.6	32.23333	-97.8	19960530	0	0	0
GHCND:USC00413591	GLEN ROSE 2 W TX US	199.6	32.23333	-97.8	19960531	206	0	0
GHCND:USC00413591	GLEN ROSE 2 W TX US	199.6	32.23333	-97.8	19960601	0	0	0
GHCND:USC00413591	GLEN ROSE 2 W TX US	199.6	32.23333	-97.8	19960602	0	0	0
GHCND:USC00413591	GLEN ROSE 2 W TX US	199.6	32.23333	-97.8	19960603	0	0	0
GHCND:USC00413591	GLEN ROSE 2 W TX US	199.6	32.23333	-97.8	19960604	269	0	0
GHCND:USC00413591	GLEN ROSE 2 W TX US	199.6	32.23333	-97.8	19960605	0	0	0
GHCND:USC00413591	GLEN ROSE 2 W TX US	199.6	32.23333	-97.8	19960606	0	0	0
GHCND:USC00413591	GLEN ROSE 2 W TX US	199.6	32.23333	-97.8	19960607	305	0	0
GHCND:USC00413591	GLEN ROSE 2 W TX US	199.6	32.23333	-97.8	19960608	0	0	0
GHCND:USC00413591	GLEN ROSE 2 W TX US	199.6	32.23333	-97.8	19960609	0	0	0
GHCND:USC00413591	GLEN ROSE 2 W TX US	199.6	32.23333	-97.8	19960610	13	0	0
GHCND:USC00413591	GLEN ROSE 2 W TX US	199.6	32.23333	-97.8	19960611	0	0	0
GHCND:USC00413591	GLEN ROSE 2 W TX US	199.6	32.23333	-97.8	19960612	0	0	0
GHCND:USC00413591	GLEN ROSE 2 W TX US	199.6	32.23333	-97.8	19960613	117	0	0
GHCND:USC00413591	GLEN ROSE 2 W TX US	199.6	32.23333	-97.8	19960614	0	0	0
GHCND:USC00413591	GLEN ROSE 2 W TX US	199.6	32.23333	-97.8	19960615	0	0	0
GHCND:USC00413591	GLEN ROSE 2 W TX US	199.6	32.23333	-97.8	19960616	0	0	0
GHCND:USC00413591	GLEN ROSE 2 W TX US	199.6	32.23333	-97.8	19960617	8	0	0
GHCND:USC00413591	GLEN ROSE 2 W TX US	199.6	32.23333	-97.8	19960618	0	0	0
GHCND:USC00413591	GLEN ROSE 2 W TX US	199.6	32.23333	-97.8	19960619	0	0	0
GHCND:USC00413591	GLEN ROSE 2 W TX US	199.6	32.23333	-97.8	19960620	0	0	0
GHCND:USC00413591	GLEN ROSE 2 W TX US	199.6	32.23333	-97.8	19960621	0	0	0
GHCND:USC00413591	GLEN ROSE 2 W TX US	199.6	32.23333	-97.8	19960622	0	0	0
GHCND:USC00413591	GLEN ROSE 2 W TX US	199.6	32.23333	-97.8	19960623	0	0	0
GHCND:USC00413591	GLEN ROSE 2 W TX US	199.6	32.23333	-97.8	19960624	0	0	0
GHCND:USC00413591	GLEN ROSE 2 W TX US	199.6	32.23333	-97.8	19960625	0	0	0
GHCND:USC00413591	GLEN ROSE 2 W TX US	199.6	32.23333	-97.8	19960626	28	0	0
GHCND:USC00413591	GLEN ROSE 2 W TX US	199.6	32.23333	-97.8	19960627	0	0	0
GHCND:USC00413591	GLEN ROSE 2 W TX US	199.6	32.23333	-97.8	19960628	0	0	0
GHCND:USC00413591	GLEN ROSE 2 W TX US	199.6	32.23333	-97.8	19960629	0	0	0
GHCND:USC00413591	GLEN ROSE 2 W TX US	199.6	32.23333	-97.8	19960630	0	0	0
GHCND:USC00413591	GLEN ROSE 2 W TX US	199.6	32.23333	-97.8	19960701	0	0	0
GHCND:USC00413591	GLEN ROSE 2 W TX US	199.6	32.23333	-97.8	19960702	0	0	0
GHCND:USC00413591	GLEN ROSE 2 W TX US	199.6	32.23333	-97.8	19960703	0	0	0
GHCND:USC00413591	GLEN ROSE 2 W TX US	199.6	32.23333	-97.8	19960704	0	0	0

STATION	STATION_NAME	ELEVATION	LATITUDE	LONGITUDE	DATE	PRCP	SNOW	SNWD
GHCND:USC00413591	GLEN ROSE 2 W TX US	199.6	32.23333	-97.8	19960705	0	0	0
GHCND:USC00413591	GLEN ROSE 2 W TX US	199.6	32.23333	-97.8	19960706	0	0	0
GHCND:USC00413591	GLEN ROSE 2 W TX US	199.6	32.23333	-97.8	19960707	0	0	0
GHCND:USC00413591	GLEN ROSE 2 W TX US	199.6	32.23333	-97.8	19960708	0	0	0
GHCND:USC00413591	GLEN ROSE 2 W TX US	199.6	32.23333	-97.8	19960709	0	0	0
GHCND:USC00413591	GLEN ROSE 2 W TX US	199.6	32.23333	-97.8	19960710	5	0	0
GHCND:USC00413591	GLEN ROSE 2 W TX US	199.6	32.23333	-97.8	19960711	279	0	0
GHCND:USC00413591	GLEN ROSE 2 W TX US	199.6	32.23333	-97.8	19960712	56	0	0
GHCND:USC00413591	GLEN ROSE 2 W TX US	199.6	32.23333	-97.8	19960713	0	0	0
GHCND:USC00413591	GLEN ROSE 2 W TX US	199.6	32.23333	-97.8	19960714	0	0	0
GHCND:USC00413591	GLEN ROSE 2 W TX US	199.6	32.23333	-97.8	19960715	157	0	0
GHCND:USC00413591	GLEN ROSE 2 W TX US	199.6	32.23333	-97.8	19960716	0	0	0
GHCND:USC00413591	GLEN ROSE 2 W TX US	199.6	32.23333	-97.8	19960717	0	0	0
GHCND:USC00413591	GLEN ROSE 2 W TX US	199.6	32.23333	-97.8	19960718	0	0	0
GHCND:USC00413591	GLEN ROSE 2 W TX US	199.6	32.23333	-97.8	19960719	0	0	0
GHCND:USC00413591	GLEN ROSE 2 W TX US	199.6	32.23333	-97.8	19960720	0	0	0
GHCND:USC00413591	GLEN ROSE 2 W TX US	199.6	32.23333	-97.8	19960721	0	0	0
GHCND:USC00413591	GLEN ROSE 2 W TX US	199.6	32.23333	-97.8	19960722	0	0	0
GHCND:USC00413591	GLEN ROSE 2 W TX US	199.6	32.23333	-97.8	19960723	23	0	0
GHCND:USC00413591	GLEN ROSE 2 W TX US	199.6	32.23333	-97.8	19960724	0	0	0
GHCND:USC00413591	GLEN ROSE 2 W TX US	199.6	32.23333	-97.8	19960725	0	0	0
GHCND:USC00413591	GLEN ROSE 2 W TX US	199.6	32.23333	-97.8	19960726	0	0	0
GHCND:USC00413591	GLEN ROSE 2 W TX US	199.6	32.23333	-97.8	19960727	61	0	0
GHCND:USC00413591	GLEN ROSE 2 W TX US	199.6	32.23333	-97.8	19960728	10	0	0
GHCND:USC00413591	GLEN ROSE 2 W TX US	199.6	32.23333	-97.8	19960729	0	0	0
GHCND:USC00413591	GLEN ROSE 2 W TX US	199.6	32.23333	-97.8	19960730	0	0	0
GHCND:USC00413591	GLEN ROSE 2 W TX US	199.6	32.23333	-97.8	19960731	0	0	0
GHCND:USC00413591	GLEN ROSE 2 W TX US	199.6	32.23333	-97.8	19960801	0	0	0
GHCND:USC00413591	GLEN ROSE 2 W TX US	199.6	32.23333	-97.8	19960802	0	0	0
GHCND:USC00413591	GLEN ROSE 2 W TX US	199.6	32.23333	-97.8	19960803	0	0	0
GHCND:USC00413591	GLEN ROSE 2 W TX US	199.6	32.23333	-97.8	19960804	0	0	0
GHCND:USC00413591	GLEN ROSE 2 W TX US	199.6	32.23333	-97.8	19960805	0	0	0
GHCND:USC00413591	GLEN ROSE 2 W TX US	199.6	32.23333	-97.8	19960806	0	0	0
GHCND:USC00413591	GLEN ROSE 2 W TX US	199.6	32.23333	-97.8	19960807	0	0	0
GHCND:USC00413591	GLEN ROSE 2 W TX US	199.6	32.23333	-97.8	19960808	25	0	0
GHCND:USC00413591	GLEN ROSE 2 W TX US	199.6	32.23333	-97.8	19960809	38	0	0
GHCND:USC00413591	GLEN ROSE 2 W TX US	199.6	32.23333	-97.8	19960810	160	0	0



STATION	STATION_NAME	ELEVATION	LATITUDE	LONGITUDE	DATE	PRCP	SNOW	SNWD
GHCND:USC00413591	GLEN ROSE 2 W TX US	199.6	32.23333	-97.8	19960811		3	0
GHCND:USC00413591	GLEN ROSE 2 W TX US	199.6	32.23333	-97.8	19960812		0	0
GHCND:USC00413591	GLEN ROSE 2 W TX US	199.6	32.23333	-97.8	19960813		0	0
GHCND:USC00413591	GLEN ROSE 2 W TX US	199.6	32.23333	-97.8	19960814		0	0
GHCND:USC00413591	GLEN ROSE 2 W TX US	199.6	32.23333	-97.8	19960815		0	0
GHCND:USC00413591	GLEN ROSE 2 W TX US	199.6	32.23333	-97.8	19960816		25	0
GHCND:USC00413591	GLEN ROSE 2 W TX US	199.6	32.23333	-97.8	19960817		201	0
GHCND:USC00413591	GLEN ROSE 2 W TX US	199.6	32.23333	-97.8	19960818		3	0
GHCND:USC00413591	GLEN ROSE 2 W TX US	199.6	32.23333	-97.8	19960819		0	0
GHCND:USC00413591	GLEN ROSE 2 W TX US	199.6	32.23333	-97.8	19960820		0	0
GHCND:USC00413591	GLEN ROSE 2 W TX US	199.6	32.23333	-97.8	19960821		0	0
GHCND:USC00413591	GLEN ROSE 2 W TX US	199.6	32.23333	-97.8	19960822		0	0
GHCND:USC00413591	GLEN ROSE 2 W TX US	199.6	32.23333	-97.8	19960823		86	0
GHCND:USC00413591	GLEN ROSE 2 W TX US	199.6	32.23333	-97.8	19960824		48	0
GHCND:USC00413591	GLEN ROSE 2 W TX US	199.6	32.23333	-97.8	19960825		10	0
GHCND:USC00413591	GLEN ROSE 2 W TX US	199.6	32.23333	-97.8	19960826		0	0
GHCND:USC00413591	GLEN ROSE 2 W TX US	199.6	32.23333	-97.8	19960827		318	0
GHCND:USC00413591	GLEN ROSE 2 W TX US	199.6	32.23333	-97.8	19960828		114	0
GHCND:USC00413591	GLEN ROSE 2 W TX US	199.6	32.23333	-97.8	19960829		577	0
GHCND:USC00413591	GLEN ROSE 2 W TX US	199.6	32.23333	-97.8	19960830		777	0
GHCND:USC00413591	GLEN ROSE 2 W TX US	199.6	32.23333	-97.8	19960831		41	0
GHCND:USC00413591	GLEN ROSE 2 W TX US	199.6	32.23333	-97.8	19960901		3	0
GHCND:USC00413591	GLEN ROSE 2 W TX US	199.6	32.23333	-97.8	19960902		5	0
GHCND:USC00413591	GLEN ROSE 2 W TX US	199.6	32.23333	-97.8	19960903		480	0
GHCND:USC00413591	GLEN ROSE 2 W TX US	199.6	32.23333	-97.8	19960904		0	0
GHCND:USC00413591	GLEN ROSE 2 W TX US	199.6	32.23333	-97.8	19960905		0	0
GHCND:USC00413591	GLEN ROSE 2 W TX US	199.6	32.23333	-97.8	19960906		0	0
GHCND:USC00413591	GLEN ROSE 2 W TX US	199.6	32.23333	-97.8	19960907		0	0
GHCND:USC00413591	GLEN ROSE 2 W TX US	199.6	32.23333	-97.8	19960908		5	0
GHCND:USC00413591	GLEN ROSE 2 W TX US	199.6	32.23333	-97.8	19960909		0	0
GHCND:USC00413591	GLEN ROSE 2 W TX US	199.6	32.23333	-97.8	19960910		0	0
GHCND:USC00413591	GLEN ROSE 2 W TX US	199.6	32.23333	-97.8	19960911		0	0
GHCND:USC00413591	GLEN ROSE 2 W TX US	199.6	32.23333	-97.8	19960912		0	0
GHCND:USC00413591	GLEN ROSE 2 W TX US	199.6	32.23333	-97.8	19960913		0	0
GHCND:USC00413591	GLEN ROSE 2 W TX US	199.6	32.23333	-97.8	19960914		0	0
GHCND:USC00413591	GLEN ROSE 2 W TX US	199.6	32.23333	-97.8	19960915		257	0
GHCND:USC00413591	GLEN ROSE 2 W TX US	199.6	32.23333	-97.8	19960916		0	0

STATION	STATION_NAME	ELEVATION	LATITUDE	LONGITUDE	DATE	PRCP	SNOW	SNWD
GHCND:USC00413591	GLEN ROSE 2 W TX US	199.6	32.23333	-97.8	19960917		0	0
GHCND:USC00413591	GLEN ROSE 2 W TX US	199.6	32.23333	-97.8	19960918		104	0
GHCND:USC00413591	GLEN ROSE 2 W TX US	199.6	32.23333	-97.8	19960919		178	0
GHCND:USC00413591	GLEN ROSE 2 W TX US	199.6	32.23333	-97.8	19960920		64	0
GHCND:USC00413591	GLEN ROSE 2 W TX US	199.6	32.23333	-97.8	19960921		0	0
GHCND:USC00413591	GLEN ROSE 2 W TX US	199.6	32.23333	-97.8	19960922		0	0
GHCND:USC00413591	GLEN ROSE 2 W TX US	199.6	32.23333	-97.8	19960923		0	0
GHCND:USC00413591	GLEN ROSE 2 W TX US	199.6	32.23333	-97.8	19960924		0	0
GHCND:USC00413591	GLEN ROSE 2 W TX US	199.6	32.23333	-97.8	19960925		0	0
GHCND:USC00413591	GLEN ROSE 2 W TX US	199.6	32.23333	-97.8	19960926		36	0
GHCND:USC00413591	GLEN ROSE 2 W TX US	199.6	32.23333	-97.8	19960927		0	0
GHCND:USC00413591	GLEN ROSE 2 W TX US	199.6	32.23333	-97.8	19960928		0	0
GHCND:USC00413591	GLEN ROSE 2 W TX US	199.6	32.23333	-97.8	19960929		0	0
GHCND:USC00413591	GLEN ROSE 2 W TX US	199.6	32.23333	-97.8	19960930		0	0
GHCND:USC00413591	GLEN ROSE 2 W TX US	199.6	32.23333	-97.8	19961001		0	0
GHCND:USC00413591	GLEN ROSE 2 W TX US	199.6	32.23333	-97.8	19961002		0	0
GHCND:USC00413591	GLEN ROSE 2 W TX US	199.6	32.23333	-97.8	19961003		5	0
GHCND:USC00413591	GLEN ROSE 2 W TX US	199.6	32.23333	-97.8	19961004		0	0
GHCND:USC00413591	GLEN ROSE 2 W TX US	199.6	32.23333	-97.8	19961005		0	0
GHCND:USC00413591	GLEN ROSE 2 W TX US	199.6	32.23333	-97.8	19961006		0	0
GHCND:USC00413591	GLEN ROSE 2 W TX US	199.6	32.23333	-97.8	19961007		0	0
GHCND:USC00413591	GLEN ROSE 2 W TX US	199.6	32.23333	-97.8	19961008		0	0
GHCND:USC00413591	GLEN ROSE 2 W TX US	199.6	32.23333	-97.8	19961009		0	0
GHCND:USC00413591	GLEN ROSE 2 W TX US	199.6	32.23333	-97.8	19961010		0	0
GHCND:USC00413591	GLEN ROSE 2 W TX US	199.6	32.23333	-97.8	19961011		0	0
GHCND:USC00413591	GLEN ROSE 2 W TX US	199.6	32.23333	-97.8	19961012		0	0
GHCND:USC00413591	GLEN ROSE 2 W TX US	199.6	32.23333	-97.8	19961013		0	0
GHCND:USC00413591	GLEN ROSE 2 W TX US	199.6	32.23333	-97.8	19961014		0	0
GHCND:USC00413591	GLEN ROSE 2 W TX US	199.6	32.23333	-97.8	19961015		0	0
GHCND:USC00413591	GLEN ROSE 2 W TX US	199.6	32.23333	-97.8	19961016		0	0
GHCND:USC00413591	GLEN ROSE 2 W TX US	199.6	32.23333	-97.8	19961017		0	0
GHCND:USC00413591	GLEN ROSE 2 W TX US	199.6	32.23333	-97.8	19961018		0	0
GHCND:USC00413591	GLEN ROSE 2 W TX US	199.6	32.23333	-97.8	19961019		0	0
GHCND:USC00413591	GLEN ROSE 2 W TX US	199.6	32.23333	-97.8	19961020		0	0
GHCND:USC00413591	GLEN ROSE 2 W TX US	199.6	32.23333	-97.8	19961021		25	0
GHCND:USC00413591	GLEN ROSE 2 W TX US	199.6	32.23333	-97.8	19961022		241	0
GHCND:USC00413591	GLEN ROSE 2 W TX US	199.6	32.23333	-97.8	19961023		0	0

STATION	STATION_NAME	ELEVATION	LATITUDE	LONGITUDE	DATE	PRCP	SNOW	SNWD
GHCND:USC00413591	GLEN ROSE 2 W TX US	199.6	32.23333	-97.8	19961024	0	0	0
GHCND:USC00413591	GLEN ROSE 2 W TX US	199.6	32.23333	-97.8	19961025	0	0	0
GHCND:USC00413591	GLEN ROSE 2 W TX US	199.6	32.23333	-97.8	19961026	0	0	0
GHCND:USC00413591	GLEN ROSE 2 W TX US	199.6	32.23333	-97.8	19961027	46	0	0
GHCND:USC00413591	GLEN ROSE 2 W TX US	199.6	32.23333	-97.8	19961028	485	0	0
GHCND:USC00413591	GLEN ROSE 2 W TX US	199.6	32.23333	-97.8	19961029	8	0	0
GHCND:USC00413591	GLEN ROSE 2 W TX US	199.6	32.23333	-97.8	19961030	0	0	0
GHCND:USC00413591	GLEN ROSE 2 W TX US	199.6	32.23333	-97.8	19961031	0	0	0
GHCND:USC00413591	GLEN ROSE 2 W TX US	199.6	32.23333	-97.8	19961101	5	0	0
GHCND:USC00413591	GLEN ROSE 2 W TX US	199.6	32.23333	-97.8	19961102	0	0	0
GHCND:USC00413591	GLEN ROSE 2 W TX US	199.6	32.23333	-97.8	19961103	0	0	0
GHCND:USC00413591	GLEN ROSE 2 W TX US	199.6	32.23333	-97.8	19961104	0	0	0
GHCND:USC00413591	GLEN ROSE 2 W TX US	199.6	32.23333	-97.8	19961105	0	0	0
GHCND:USC00413591	GLEN ROSE 2 W TX US	199.6	32.23333	-97.8	19961106	0	0	0
GHCND:USC00413591	GLEN ROSE 2 W TX US	199.6	32.23333	-97.8	19961107	244	0	0
GHCND:USC00413591	GLEN ROSE 2 W TX US	199.6	32.23333	-97.8	19961108	0	0	0
GHCND:USC00413591	GLEN ROSE 2 W TX US	199.6	32.23333	-97.8	19961109	0	0	0
GHCND:USC00413591	GLEN ROSE 2 W TX US	199.6	32.23333	-97.8	19961110	0	0	0
GHCND:USC00413591	GLEN ROSE 2 W TX US	199.6	32.23333	-97.8	19961111	0	0	0
GHCND:USC00413591	GLEN ROSE 2 W TX US	199.6	32.23333	-97.8	19961112	0	0	0
GHCND:USC00413591	GLEN ROSE 2 W TX US	199.6	32.23333	-97.8	19961113	0	0	0
GHCND:USC00413591	GLEN ROSE 2 W TX US	199.6	32.23333	-97.8	19961114	0	0	0
GHCND:USC00413591	GLEN ROSE 2 W TX US	199.6	32.23333	-97.8	19961115	8	0	0
GHCND:USC00413591	GLEN ROSE 2 W TX US	199.6	32.23333	-97.8	19961116	3	0	0
GHCND:USC00413591	GLEN ROSE 2 W TX US	199.6	32.23333	-97.8	19961117	130	0	0
GHCND:USC00413591	GLEN ROSE 2 W TX US	199.6	32.23333	-97.8	19961118	0	0	0
GHCND:USC00413591	GLEN ROSE 2 W TX US	199.6	32.23333	-97.8	19961119	0	0	0
GHCND:USC00413591	GLEN ROSE 2 W TX US	199.6	32.23333	-97.8	19961120	0	0	0
GHCND:USC00413591	GLEN ROSE 2 W TX US	199.6	32.23333	-97.8	19961121	0	0	0
GHCND:USC00413591	GLEN ROSE 2 W TX US	199.6	32.23333	-97.8	19961122	0	0	0
GHCND:USC00413591	GLEN ROSE 2 W TX US	199.6	32.23333	-97.8	19961123	3	0	0
GHCND:USC00413591	GLEN ROSE 2 W TX US	199.6	32.23333	-97.8	19961124	330	0	0
GHCND:USC00413591	GLEN ROSE 2 W TX US	199.6	32.23333	-97.8	19961125	76	38	9999
GHCND:USC00413591	GLEN ROSE 2 W TX US	199.6	32.23333	-97.8	19961126	0	0	9999
GHCND:USC00413591	GLEN ROSE 2 W TX US	199.6	32.23333	-97.8	19961127	0	0	0
GHCND:USC00413591	GLEN ROSE 2 W TX US	199.6	32.23333	-97.8	19961128	0	0	0
GHCND:USC00413591	GLEN ROSE 2 W TX US	199.6	32.23333	-97.8	19961129	224	0	0

STATION	STATION_NAME	ELEVATION	LATITUDE	LONGITUDE	DATE	PRCP	SNOW	SNWD
GHCND:USC00413591	GLEN ROSE 2 W TX US	199.6	32.23333	-97.8	19961130		3	0
GHCND:USC00413591	GLEN ROSE 2 W TX US	199.6	32.23333	-97.8	19961201		0	0
GHCND:USC00413591	GLEN ROSE 2 W TX US	199.6	32.23333	-97.8	19961202		0	0
GHCND:USC00413591	GLEN ROSE 2 W TX US	199.6	32.23333	-97.8	19961203		0	0
GHCND:USC00413591	GLEN ROSE 2 W TX US	199.6	32.23333	-97.8	19961204		5	0
GHCND:USC00413591	GLEN ROSE 2 W TX US	199.6	32.23333	-97.8	19961205		0	0
GHCND:USC00413591	GLEN ROSE 2 W TX US	199.6	32.23333	-97.8	19961206		0	0
GHCND:USC00413591	GLEN ROSE 2 W TX US	199.6	32.23333	-97.8	19961207		0	0
GHCND:USC00413591	GLEN ROSE 2 W TX US	199.6	32.23333	-97.8	19961208		0	0
GHCND:USC00413591	GLEN ROSE 2 W TX US	199.6	32.23333	-97.8	19961209		0	0
GHCND:USC00413591	GLEN ROSE 2 W TX US	199.6	32.23333	-97.8	19961210		0	0
GHCND:USC00413591	GLEN ROSE 2 W TX US	199.6	32.23333	-97.8	19961211		0	0
GHCND:USC00413591	GLEN ROSE 2 W TX US	199.6	32.23333	-97.8	19961212		0	0
GHCND:USC00413591	GLEN ROSE 2 W TX US	199.6	32.23333	-97.8	19961213		0	0
GHCND:USC00413591	GLEN ROSE 2 W TX US	199.6	32.23333	-97.8	19961214		0	0
GHCND:USC00413591	GLEN ROSE 2 W TX US	199.6	32.23333	-97.8	19961215		81	9999
GHCND:USC00413591	GLEN ROSE 2 W TX US	199.6	32.23333	-97.8	19961216		30	9999
GHCND:USC00413591	GLEN ROSE 2 W TX US	199.6	32.23333	-97.8	19961217		0	9999
GHCND:USC00413591	GLEN ROSE 2 W TX US	199.6	32.23333	-97.8	19961218		0	9999
GHCND:USC00413591	GLEN ROSE 2 W TX US	199.6	32.23333	-97.8	19961219		0	9999
GHCND:USC00413591	GLEN ROSE 2 W TX US	199.6	32.23333	-97.8	19961220		0	9999
GHCND:USC00413591	GLEN ROSE 2 W TX US	199.6	32.23333	-97.8	19961221		0	9999
GHCND:USC00413591	GLEN ROSE 2 W TX US	199.6	32.23333	-97.8	19961222		0	9999
GHCND:USC00413591	GLEN ROSE 2 W TX US	199.6	32.23333	-97.8	19961223		0	0
GHCND:USC00413591	GLEN ROSE 2 W TX US	199.6	32.23333	-97.8	19961224		0	0
GHCND:USC00413591	GLEN ROSE 2 W TX US	199.6	32.23333	-97.8	19961225		0	0
GHCND:USC00413591	GLEN ROSE 2 W TX US	199.6	32.23333	-97.8	19961226		0	0
GHCND:USC00413591	GLEN ROSE 2 W TX US	199.6	32.23333	-97.8	19961227		0	0
GHCND:USC00413591	GLEN ROSE 2 W TX US	199.6	32.23333	-97.8	19961228		0	0
GHCND:USC00413591	GLEN ROSE 2 W TX US	199.6	32.23333	-97.8	19961229		0	0
GHCND:USC00413591	GLEN ROSE 2 W TX US	199.6	32.23333	-97.8	19961230		0	0
GHCND:USC00413591	GLEN ROSE 2 W TX US	199.6	32.23333	-97.8	19961231		0	0
GHCND:USC00413591	GLEN ROSE 2 W TX US	199.6	32.23333	-97.8	19970101		0	0
GHCND:USC00413591	GLEN ROSE 2 W TX US	199.6	32.23333	-97.8	19970102		0	0
GHCND:USC00413591	GLEN ROSE 2 W TX US	199.6	32.23333	-97.8	19970103		0	0
GHCND:USC00413591	GLEN ROSE 2 W TX US	199.6	32.23333	-97.8	19970104		0	0
GHCND:USC00413591	GLEN ROSE 2 W TX US	199.6	32.23333	-97.8	19970105		0	0

STATION	STATION_NAME	ELEVATION	LATITUDE	LONGITUDE	DATE	PRCP	SNOW	SNWD	
GHCND:USC00413591	GLEN ROSE 2 W TX US	199.6	32.23333	-97.8	19970106		178	102	9999
GHCND:USC00413591	GLEN ROSE 2 W TX US	199.6	32.23333	-97.8	19970107		0	0	9999
GHCND:USC00413591	GLEN ROSE 2 W TX US	199.6	32.23333	-97.8	19970108		130	9999	9999
GHCND:USC00413591	GLEN ROSE 2 W TX US	199.6	32.23333	-97.8	19970109		0	0	9999
GHCND:USC00413591	GLEN ROSE 2 W TX US	199.6	32.23333	-97.8	19970110		0	0	9999
GHCND:USC00413591	GLEN ROSE 2 W TX US	199.6	32.23333	-97.8	19970111		0	0	9999
GHCND:USC00413591	GLEN ROSE 2 W TX US	199.6	32.23333	-97.8	19970112		3	9999	9999
GHCND:USC00413591	GLEN ROSE 2 W TX US	199.6	32.23333	-97.8	19970113		0	0	9999
GHCND:USC00413591	GLEN ROSE 2 W TX US	199.6	32.23333	-97.8	19970114		0	0	9999
GHCND:USC00413591	GLEN ROSE 2 W TX US	199.6	32.23333	-97.8	19970115		0	0	9999
GHCND:USC00413591	GLEN ROSE 2 W TX US	199.6	32.23333	-97.8	19970116		0	0	9999
GHCND:USC00413591	GLEN ROSE 2 W TX US	199.6	32.23333	-97.8	19970117		0	0	9999
GHCND:USC00413591	GLEN ROSE 2 W TX US	199.6	32.23333	-97.8	19970118		0	0	9999
GHCND:USC00413591	GLEN ROSE 2 W TX US	199.6	32.23333	-97.8	19970119		0	0	0
GHCND:USC00413591	GLEN ROSE 2 W TX US	199.6	32.23333	-97.8	19970120		0	0	0
GHCND:USC00413591	GLEN ROSE 2 W TX US	199.6	32.23333	-97.8	19970121		0	0	0
GHCND:USC00413591	GLEN ROSE 2 W TX US	199.6	32.23333	-97.8	19970122		0	0	0
GHCND:USC00413591	GLEN ROSE 2 W TX US	199.6	32.23333	-97.8	19970123		5	0	0
GHCND:USC00413591	GLEN ROSE 2 W TX US	199.6	32.23333	-97.8	19970124		0	0	0
GHCND:USC00413591	GLEN ROSE 2 W TX US	199.6	32.23333	-97.8	19970125		0	0	0
GHCND:USC00413591	GLEN ROSE 2 W TX US	199.6	32.23333	-97.8	19970126		0	0	0
GHCND:USC00413591	GLEN ROSE 2 W TX US	199.6	32.23333	-97.8	19970127		0	0	0
GHCND:USC00413591	GLEN ROSE 2 W TX US	199.6	32.23333	-97.8	19970128		0	0	0
GHCND:USC00413591	GLEN ROSE 2 W TX US	199.6	32.23333	-97.8	19970129		0	0	0
GHCND:USC00413591	GLEN ROSE 2 W TX US	199.6	32.23333	-97.8	19970130		0	0	0
GHCND:USC00413591	GLEN ROSE 2 W TX US	199.6	32.23333	-97.8	19970131		0	0	0
GHCND:USC00413591	GLEN ROSE 2 W TX US	199.6	32.23333	-97.8	19970201		0	0	0
GHCND:USC00413591	GLEN ROSE 2 W TX US	199.6	32.23333	-97.8	19970202		0	0	0
GHCND:USC00413591	GLEN ROSE 2 W TX US	199.6	32.23333	-97.8	19970203		0	0	0
GHCND:USC00413591	GLEN ROSE 2 W TX US	199.6	32.23333	-97.8	19970204		0	0	0
GHCND:USC00413591	GLEN ROSE 2 W TX US	199.6	32.23333	-97.8	19970205		0	0	0
GHCND:USC00413591	GLEN ROSE 2 W TX US	199.6	32.23333	-97.8	19970206		348	0	0
GHCND:USC00413591	GLEN ROSE 2 W TX US	199.6	32.23333	-97.8	19970207		97	0	0
GHCND:USC00413591	GLEN ROSE 2 W TX US	199.6	32.23333	-97.8	19970208		0	0	0
GHCND:USC00413591	GLEN ROSE 2 W TX US	199.6	32.23333	-97.8	19970209		0	0	0
GHCND:USC00413591	GLEN ROSE 2 W TX US	199.6	32.23333	-97.8	19970210		0	0	0
GHCND:USC00413591	GLEN ROSE 2 W TX US	199.6	32.23333	-97.8	19970211		0	0	0

STATION	STATION_NAME	ELEVATION	LATITUDE	LONGITUDE	DATE	PRCP	SNOW	SNWD
GHCND:USC00413591	GLEN ROSE 2 W TX US	199.6	32.23333	-97.8	19970212	521	0	0
GHCND:USC00413591	GLEN ROSE 2 W TX US	199.6	32.23333	-97.8	19970213	127	0	0
GHCND:USC00413591	GLEN ROSE 2 W TX US	199.6	32.23333	-97.8	19970214	0	0	0
GHCND:USC00413591	GLEN ROSE 2 W TX US	199.6	32.23333	-97.8	19970215	0	0	0
GHCND:USC00413591	GLEN ROSE 2 W TX US	199.6	32.23333	-97.8	19970216	0	0	0
GHCND:USC00413591	GLEN ROSE 2 W TX US	199.6	32.23333	-97.8	19970217	0	0	0
GHCND:USC00413591	GLEN ROSE 2 W TX US	199.6	32.23333	-97.8	19970218	0	0	0
GHCND:USC00413591	GLEN ROSE 2 W TX US	199.6	32.23333	-97.8	19970219	495	0	0
GHCND:USC00413591	GLEN ROSE 2 W TX US	199.6	32.23333	-97.8	19970220	389	0	0
GHCND:USC00413591	GLEN ROSE 2 W TX US	199.6	32.23333	-97.8	19970221	0	0	0
GHCND:USC00413591	GLEN ROSE 2 W TX US	199.6	32.23333	-97.8	19970222	0	0	0
GHCND:USC00413591	GLEN ROSE 2 W TX US	199.6	32.23333	-97.8	19970223	0	0	0
GHCND:USC00413591	GLEN ROSE 2 W TX US	199.6	32.23333	-97.8	19970224	155	0	0
GHCND:USC00413591	GLEN ROSE 2 W TX US	199.6	32.23333	-97.8	19970225	84	0	0
GHCND:USC00413591	GLEN ROSE 2 W TX US	199.6	32.23333	-97.8	19970226	104	0	0
GHCND:USC00413591	GLEN ROSE 2 W TX US	199.6	32.23333	-97.8	19970227	0	0	0
GHCND:USC00413591	GLEN ROSE 2 W TX US	199.6	32.23333	-97.8	19970228	0	0	0
GHCND:USC00413591	GLEN ROSE 2 W TX US	199.6	32.23333	-97.8	19970301	0	0	0
GHCND:USC00413591	GLEN ROSE 2 W TX US	199.6	32.23333	-97.8	19970302	325	0	0
GHCND:USC00413591	GLEN ROSE 2 W TX US	199.6	32.23333	-97.8	19970303	3	0	0
GHCND:USC00413591	GLEN ROSE 2 W TX US	199.6	32.23333	-97.8	19970304	0	0	0
GHCND:USC00413591	GLEN ROSE 2 W TX US	199.6	32.23333	-97.8	19970305	8	0	0
GHCND:USC00413591	GLEN ROSE 2 W TX US	199.6	32.23333	-97.8	19970306	0	0	0
GHCND:USC00413591	GLEN ROSE 2 W TX US	199.6	32.23333	-97.8	19970307	0	0	0
GHCND:USC00413591	GLEN ROSE 2 W TX US	199.6	32.23333	-97.8	19970308	0	0	0
GHCND:USC00413591	GLEN ROSE 2 W TX US	199.6	32.23333	-97.8	19970309	3	0	0
GHCND:USC00413591	GLEN ROSE 2 W TX US	199.6	32.23333	-97.8	19970310	56	0	0
GHCND:USC00413591	GLEN ROSE 2 W TX US	199.6	32.23333	-97.8	19970311	0	0	0
GHCND:USC00413591	GLEN ROSE 2 W TX US	199.6	32.23333	-97.8	19970312	163	0	0
GHCND:USC00413591	GLEN ROSE 2 W TX US	199.6	32.23333	-97.8	19970313	0	0	0
GHCND:USC00413591	GLEN ROSE 2 W TX US	199.6	32.23333	-97.8	19970314	0	0	0
GHCND:USC00413591	GLEN ROSE 2 W TX US	199.6	32.23333	-97.8	19970315	0	0	0
GHCND:USC00413591	GLEN ROSE 2 W TX US	199.6	32.23333	-97.8	19970316	0	0	0
GHCND:USC00413591	GLEN ROSE 2 W TX US	199.6	32.23333	-97.8	19970317	0	0	0
GHCND:USC00413591	GLEN ROSE 2 W TX US	199.6	32.23333	-97.8	19970318	0	0	0
GHCND:USC00413591	GLEN ROSE 2 W TX US	199.6	32.23333	-97.8	19970319	0	0	0
GHCND:USC00413591	GLEN ROSE 2 W TX US	199.6	32.23333	-97.8	19970320	0	0	0

STATION	STATION_NAME	ELEVATION	LATITUDE	LONGITUDE	DATE	PRCP	SNOW	SNWD
GHCND:USC00413591	GLEN ROSE 2 W TX US	199.6	32.23333	-97.8	19970321	0	0	0
GHCND:USC00413591	GLEN ROSE 2 W TX US	199.6	32.23333	-97.8	19970322	0	0	0
GHCND:USC00413591	GLEN ROSE 2 W TX US	199.6	32.23333	-97.8	19970323	0	0	0
GHCND:USC00413591	GLEN ROSE 2 W TX US	199.6	32.23333	-97.8	19970324	0	0	0
GHCND:USC00413591	GLEN ROSE 2 W TX US	199.6	32.23333	-97.8	19970325	163	0	0
GHCND:USC00413591	GLEN ROSE 2 W TX US	199.6	32.23333	-97.8	19970326	0	0	0
GHCND:USC00413591	GLEN ROSE 2 W TX US	199.6	32.23333	-97.8	19970327	0	0	0
GHCND:USC00413591	GLEN ROSE 2 W TX US	199.6	32.23333	-97.8	19970328	0	0	0
GHCND:USC00413591	GLEN ROSE 2 W TX US	199.6	32.23333	-97.8	19970329	0	0	0
GHCND:USC00413591	GLEN ROSE 2 W TX US	199.6	32.23333	-97.8	19970330	15	0	0
GHCND:USC00413591	GLEN ROSE 2 W TX US	199.6	32.23333	-97.8	19970331	0	0	0
GHCND:USC00413591	GLEN ROSE 2 W TX US	199.6	32.23333	-97.8	19970401	0	0	0
GHCND:USC00413591	GLEN ROSE 2 W TX US	199.6	32.23333	-97.8	19970402	0	0	0
GHCND:USC00413591	GLEN ROSE 2 W TX US	199.6	32.23333	-97.8	19970403	41	0	0
GHCND:USC00413591	GLEN ROSE 2 W TX US	199.6	32.23333	-97.8	19970404	389	0	0
GHCND:USC00413591	GLEN ROSE 2 W TX US	199.6	32.23333	-97.8	19970405	81	0	0
GHCND:USC00413591	GLEN ROSE 2 W TX US	199.6	32.23333	-97.8	19970406	0	0	0
GHCND:USC00413591	GLEN ROSE 2 W TX US	199.6	32.23333	-97.8	19970407	0	0	0
GHCND:USC00413591	GLEN ROSE 2 W TX US	199.6	32.23333	-97.8	19970408	8	0	0
GHCND:USC00413591	GLEN ROSE 2 W TX US	199.6	32.23333	-97.8	19970409	3	0	0
GHCND:USC00413591	GLEN ROSE 2 W TX US	199.6	32.23333	-97.8	19970410	0	0	0
GHCND:USC00413591	GLEN ROSE 2 W TX US	199.6	32.23333	-97.8	19970411	84	0	0
GHCND:USC00413591	GLEN ROSE 2 W TX US	199.6	32.23333	-97.8	19970412	0	0	0
GHCND:USC00413591	GLEN ROSE 2 W TX US	199.6	32.23333	-97.8	19970413	0	0	0
GHCND:USC00413591	GLEN ROSE 2 W TX US	199.6	32.23333	-97.8	19970414	0	0	0
GHCND:USC00413591	GLEN ROSE 2 W TX US	199.6	32.23333	-97.8	19970415	0	0	0
GHCND:USC00413591	GLEN ROSE 2 W TX US	199.6	32.23333	-97.8	19970416	0	0	0
GHCND:USC00413591	GLEN ROSE 2 W TX US	199.6	32.23333	-97.8	19970417	0	0	0
GHCND:USC00413591	GLEN ROSE 2 W TX US	199.6	32.23333	-97.8	19970418	0	0	0
GHCND:USC00413591	GLEN ROSE 2 W TX US	199.6	32.23333	-97.8	19970419	0	0	0
GHCND:USC00413591	GLEN ROSE 2 W TX US	199.6	32.23333	-97.8	19970420	0	0	0
GHCND:USC00413591	GLEN ROSE 2 W TX US	199.6	32.23333	-97.8	19970421	53	0	0
GHCND:USC00413591	GLEN ROSE 2 W TX US	199.6	32.23333	-97.8	19970422	0	0	0
GHCND:USC00413591	GLEN ROSE 2 W TX US	199.6	32.23333	-97.8	19970423	0	0	0
GHCND:USC00413591	GLEN ROSE 2 W TX US	199.6	32.23333	-97.8	19970424	0	0	0
GHCND:USC00413591	GLEN ROSE 2 W TX US	199.6	32.23333	-97.8	19970425	478	0	0
GHCND:USC00413591	GLEN ROSE 2 W TX US	199.6	32.23333	-97.8	19970426	173	0	0

STATION	STATION_NAME	ELEVATION	LATITUDE	LONGITUDE	DATE	PRCP	SNOW	SNWD
GHCND:USC00413591	GLEN ROSE 2 W TX US	199.6	32.23333	-97.8	19970427		3	0
GHCND:USC00413591	GLEN ROSE 2 W TX US	199.6	32.23333	-97.8	19970428		0	0
GHCND:USC00413591	GLEN ROSE 2 W TX US	199.6	32.23333	-97.8	19970429		0	0
GHCND:USC00413591	GLEN ROSE 2 W TX US	199.6	32.23333	-97.8	19970430		0	0
GHCND:USC00413591	GLEN ROSE 2 W TX US	199.6	32.23333	-97.8	19970501		0	0
GHCND:USC00413591	GLEN ROSE 2 W TX US	199.6	32.23333	-97.8	19970502		0	0
GHCND:USC00413591	GLEN ROSE 2 W TX US	199.6	32.23333	-97.8	19970503		0	0
GHCND:USC00413591	GLEN ROSE 2 W TX US	199.6	32.23333	-97.8	19970504		0	0
GHCND:USC00413591	GLEN ROSE 2 W TX US	199.6	32.23333	-97.8	19970505		0	0
GHCND:USC00413591	GLEN ROSE 2 W TX US	199.6	32.23333	-97.8	19970506		0	0
GHCND:USC00413591	GLEN ROSE 2 W TX US	199.6	32.23333	-97.8	19970507		0	0
GHCND:USC00413591	GLEN ROSE 2 W TX US	199.6	32.23333	-97.8	19970508		0	0
GHCND:USC00413591	GLEN ROSE 2 W TX US	199.6	32.23333	-97.8	19970509		366	0
GHCND:USC00413591	GLEN ROSE 2 W TX US	199.6	32.23333	-97.8	19970510		0	0
GHCND:USC00413591	GLEN ROSE 2 W TX US	199.6	32.23333	-97.8	19970511		0	0
GHCND:USC00413591	GLEN ROSE 2 W TX US	199.6	32.23333	-97.8	19970512		3	0
GHCND:USC00413591	GLEN ROSE 2 W TX US	199.6	32.23333	-97.8	19970513		0	0
GHCND:USC00413591	GLEN ROSE 2 W TX US	199.6	32.23333	-97.8	19970514		0	0
GHCND:USC00413591	GLEN ROSE 2 W TX US	199.6	32.23333	-97.8	19970515		13	0
GHCND:USC00413591	GLEN ROSE 2 W TX US	199.6	32.23333	-97.8	19970516		0	0
GHCND:USC00413591	GLEN ROSE 2 W TX US	199.6	32.23333	-97.8	19970517		0	0
GHCND:USC00413591	GLEN ROSE 2 W TX US	199.6	32.23333	-97.8	19970518		0	0
GHCND:USC00413591	GLEN ROSE 2 W TX US	199.6	32.23333	-97.8	19970519		0	0
GHCND:USC00413591	GLEN ROSE 2 W TX US	199.6	32.23333	-97.8	19970520		33	0
GHCND:USC00413591	GLEN ROSE 2 W TX US	199.6	32.23333	-97.8	19970521		28	0
GHCND:USC00413591	GLEN ROSE 2 W TX US	199.6	32.23333	-97.8	19970522		0	0
GHCND:USC00413591	GLEN ROSE 2 W TX US	199.6	32.23333	-97.8	19970523		61	0
GHCND:USC00413591	GLEN ROSE 2 W TX US	199.6	32.23333	-97.8	19970524		30	0
GHCND:USC00413591	GLEN ROSE 2 W TX US	199.6	32.23333	-97.8	19970525		0	0
GHCND:USC00413591	GLEN ROSE 2 W TX US	199.6	32.23333	-97.8	19970526		0	0
GHCND:USC00413591	GLEN ROSE 2 W TX US	199.6	32.23333	-97.8	19970527		0	0
GHCND:USC00413591	GLEN ROSE 2 W TX US	199.6	32.23333	-97.8	19970528		0	0
GHCND:USC00413591	GLEN ROSE 2 W TX US	199.6	32.23333	-97.8	19970529		0	0
GHCND:USC00413591	GLEN ROSE 2 W TX US	199.6	32.23333	-97.8	19970530		231	0
GHCND:USC00413591	GLEN ROSE 2 W TX US	199.6	32.23333	-97.8	19970531		8	0
GHCND:USC00413591	GLEN ROSE 2 W TX US	199.6	32.23333	-97.8	19970601		0	0
GHCND:USC00413591	GLEN ROSE 2 W TX US	199.6	32.23333	-97.8	19970602		0	0



STATION	STATION_NAME	ELEVATION	LATITUDE	LONGITUDE	DATE	PRCP	SNOW	SNWD
GHCND:USC00413591	GLEN ROSE 2 W TX US	199.6	32.23333	-97.8	19970603	0	0	0
GHCND:USC00413591	GLEN ROSE 2 W TX US	199.6	32.23333	-97.8	19970604	0	0	0
GHCND:USC00413591	GLEN ROSE 2 W TX US	199.6	32.23333	-97.8	19970605	0	0	0
GHCND:USC00413591	GLEN ROSE 2 W TX US	199.6	32.23333	-97.8	19970606	41	0	0
GHCND:USC00413591	GLEN ROSE 2 W TX US	199.6	32.23333	-97.8	19970607	0	0	0
GHCND:USC00413591	GLEN ROSE 2 W TX US	199.6	32.23333	-97.8	19970608	36	0	0
GHCND:USC00413591	GLEN ROSE 2 W TX US	199.6	32.23333	-97.8	19970609	18	0	0
GHCND:USC00413591	GLEN ROSE 2 W TX US	199.6	32.23333	-97.8	19970610	292	0	0
GHCND:USC00413591	GLEN ROSE 2 W TX US	199.6	32.23333	-97.8	19970611	0	0	0
GHCND:USC00413591	GLEN ROSE 2 W TX US	199.6	32.23333	-97.8	19970612	0	0	0
GHCND:USC00413591	GLEN ROSE 2 W TX US	199.6	32.23333	-97.8	19970613	0	0	0
GHCND:USC00413591	GLEN ROSE 2 W TX US	199.6	32.23333	-97.8	19970614	0	0	0
GHCND:USC00413591	GLEN ROSE 2 W TX US	199.6	32.23333	-97.8	19970615	102	0	0
GHCND:USC00413591	GLEN ROSE 2 W TX US	199.6	32.23333	-97.8	19970616	0	0	0
GHCND:USC00413591	GLEN ROSE 2 W TX US	199.6	32.23333	-97.8	19970617	66	0	0
GHCND:USC00413591	GLEN ROSE 2 W TX US	199.6	32.23333	-97.8	19970618	0	0	0
GHCND:USC00413591	GLEN ROSE 2 W TX US	199.6	32.23333	-97.8	19970619	0	0	0
GHCND:USC00413591	GLEN ROSE 2 W TX US	199.6	32.23333	-97.8	19970620	0	0	0
GHCND:USC00413591	GLEN ROSE 2 W TX US	199.6	32.23333	-97.8	19970621	0	0	0
GHCND:USC00413591	GLEN ROSE 2 W TX US	199.6	32.23333	-97.8	19970622	457	0	0
GHCND:USC00413591	GLEN ROSE 2 W TX US	199.6	32.23333	-97.8	19970623	124	0	0
GHCND:USC00413591	GLEN ROSE 2 W TX US	199.6	32.23333	-97.8	19970624	0	0	0
GHCND:USC00413591	GLEN ROSE 2 W TX US	199.6	32.23333	-97.8	19970625	0	0	0
GHCND:USC00413591	GLEN ROSE 2 W TX US	199.6	32.23333	-97.8	19970626	0	0	0
GHCND:USC00413591	GLEN ROSE 2 W TX US	199.6	32.23333	-97.8	19970627	0	0	0
GHCND:USC00413591	GLEN ROSE 2 W TX US	199.6	32.23333	-97.8	19970628	5	0	0
GHCND:USC00413591	GLEN ROSE 2 W TX US	199.6	32.23333	-97.8	19970629	0	0	0
GHCND:USC00413591	GLEN ROSE 2 W TX US	199.6	32.23333	-97.8	19970630	0	0	0
GHCND:USC00413591	GLEN ROSE 2 W TX US	199.6	32.23333	-97.8	19970701	0	0	0
GHCND:USC00413591	GLEN ROSE 2 W TX US	199.6	32.23333	-97.8	19970702	0	0	0
GHCND:USC00413591	GLEN ROSE 2 W TX US	199.6	32.23333	-97.8	19970703	0	0	0
GHCND:USC00413591	GLEN ROSE 2 W TX US	199.6	32.23333	-97.8	19970704	0	0	0
GHCND:USC00413591	GLEN ROSE 2 W TX US	199.6	32.23333	-97.8	19970705	0	0	0
GHCND:USC00413591	GLEN ROSE 2 W TX US	199.6	32.23333	-97.8	19970706	330	0	0
GHCND:USC00413591	GLEN ROSE 2 W TX US	199.6	32.23333	-97.8	19970707	0	0	0
GHCND:USC00413591	GLEN ROSE 2 W TX US	199.6	32.23333	-97.8	19970708	0	0	0
GHCND:USC00413591	GLEN ROSE 2 W TX US	199.6	32.23333	-97.8	19970709	5	0	0

STATION	STATION_NAME	ELEVATION	LATITUDE	LONGITUDE	DATE	PRCP	SNOW	SNWD
GHCND:USC00413591	GLEN ROSE 2 W TX US	199.6	32.23333	-97.8	19970710	0	0	0
GHCND:USC00413591	GLEN ROSE 2 W TX US	199.6	32.23333	-97.8	19970711	0	0	0
GHCND:USC00413591	GLEN ROSE 2 W TX US	199.6	32.23333	-97.8	19970712	0	0	0
GHCND:USC00413591	GLEN ROSE 2 W TX US	199.6	32.23333	-97.8	19970713	0	0	0
GHCND:USC00413591	GLEN ROSE 2 W TX US	199.6	32.23333	-97.8	19970714	0	0	0
GHCND:USC00413591	GLEN ROSE 2 W TX US	199.6	32.23333	-97.8	19970715	0	0	0
GHCND:USC00413591	GLEN ROSE 2 W TX US	199.6	32.23333	-97.8	19970716	0	0	0
GHCND:USC00413591	GLEN ROSE 2 W TX US	199.6	32.23333	-97.8	19970717	0	0	0
GHCND:USC00413591	GLEN ROSE 2 W TX US	199.6	32.23333	-97.8	19970718	0	0	0
GHCND:USC00413591	GLEN ROSE 2 W TX US	199.6	32.23333	-97.8	19970719	0	0	0
GHCND:USC00413591	GLEN ROSE 2 W TX US	199.6	32.23333	-97.8	19970720	0	0	0
GHCND:USC00413591	GLEN ROSE 2 W TX US	199.6	32.23333	-97.8	19970721	0	0	0
GHCND:USC00413591	GLEN ROSE 2 W TX US	199.6	32.23333	-97.8	19970722	0	0	0
GHCND:USC00413591	GLEN ROSE 2 W TX US	199.6	32.23333	-97.8	19970723	0	0	0
GHCND:USC00413591	GLEN ROSE 2 W TX US	199.6	32.23333	-97.8	19970724	0	0	0
GHCND:USC00413591	GLEN ROSE 2 W TX US	199.6	32.23333	-97.8	19970725	0	0	0
GHCND:USC00413591	GLEN ROSE 2 W TX US	199.6	32.23333	-97.8	19970726	0	0	0
GHCND:USC00413591	GLEN ROSE 2 W TX US	199.6	32.23333	-97.8	19970727	0	0	0
GHCND:USC00413591	GLEN ROSE 2 W TX US	199.6	32.23333	-97.8	19970728	0	0	0
GHCND:USC00413591	GLEN ROSE 2 W TX US	199.6	32.23333	-97.8	19970729	0	0	0
GHCND:USC00413591	GLEN ROSE 2 W TX US	199.6	32.23333	-97.8	19970730	0	0	0
GHCND:USC00413591	GLEN ROSE 2 W TX US	199.6	32.23333	-97.8	19970731	0	0	0
GHCND:USC00413591	GLEN ROSE 2 W TX US	199.6	32.23333	-97.8	19970801	0	0	9999
GHCND:USC00413591	GLEN ROSE 2 W TX US	199.6	32.23333	-97.8	19970802	0	0	0
GHCND:USC00413591	GLEN ROSE 2 W TX US	199.6	32.23333	-97.8	19970803	0	0	0
GHCND:USC00413591	GLEN ROSE 2 W TX US	199.6	32.23333	-97.8	19970804	0	0	0
GHCND:USC00413591	GLEN ROSE 2 W TX US	199.6	32.23333	-97.8	19970805	0	0	0
GHCND:USC00413591	GLEN ROSE 2 W TX US	199.6	32.23333	-97.8	19970806	0	0	0
GHCND:USC00413591	GLEN ROSE 2 W TX US	199.6	32.23333	-97.8	19970807	264	0	0
GHCND:USC00413591	GLEN ROSE 2 W TX US	199.6	32.23333	-97.8	19970808	20	0	0
GHCND:USC00413591	GLEN ROSE 2 W TX US	199.6	32.23333	-97.8	19970809	0	0	0
GHCND:USC00413591	GLEN ROSE 2 W TX US	199.6	32.23333	-97.8	19970810	0	0	0
GHCND:USC00413591	GLEN ROSE 2 W TX US	199.6	32.23333	-97.8	19970811	0	0	0
GHCND:USC00413591	GLEN ROSE 2 W TX US	199.6	32.23333	-97.8	19970812	0	0	0
GHCND:USC00413591	GLEN ROSE 2 W TX US	199.6	32.23333	-97.8	19970813	0	0	0
GHCND:USC00413591	GLEN ROSE 2 W TX US	199.6	32.23333	-97.8	19970814	0	0	0
GHCND:USC00413591	GLEN ROSE 2 W TX US	199.6	32.23333	-97.8	19970815	0	0	0

STATION	STATION_NAME	ELEVATION	LATITUDE	LONGITUDE	DATE	PRCP	SNOW	SNWD
GHCND:USC00413591	GLEN ROSE 2 W TX US	199.6	32.23333	-97.8	19970816	0	0	0
GHCND:USC00413591	GLEN ROSE 2 W TX US	199.6	32.23333	-97.8	19970817	0	0	0
GHCND:USC00413591	GLEN ROSE 2 W TX US	199.6	32.23333	-97.8	19970818	0	0	0
GHCND:USC00413591	GLEN ROSE 2 W TX US	199.6	32.23333	-97.8	19970819	0	0	0
GHCND:USC00413591	GLEN ROSE 2 W TX US	199.6	32.23333	-97.8	19970820	0	0	0
GHCND:USC00413591	GLEN ROSE 2 W TX US	199.6	32.23333	-97.8	19970821	0	0	0
GHCND:USC00413591	GLEN ROSE 2 W TX US	199.6	32.23333	-97.8	19970822	0	0	0
GHCND:USC00413591	GLEN ROSE 2 W TX US	199.6	32.23333	-97.8	19970823	0	0	0
GHCND:USC00413591	GLEN ROSE 2 W TX US	199.6	32.23333	-97.8	19970824	0	0	0
GHCND:USC00413591	GLEN ROSE 2 W TX US	199.6	32.23333	-97.8	19970825	0	0	0
GHCND:USC00413591	GLEN ROSE 2 W TX US	199.6	32.23333	-97.8	19970826	0	0	0
GHCND:USC00413591	GLEN ROSE 2 W TX US	199.6	32.23333	-97.8	19970827	0	0	0
GHCND:USC00413591	GLEN ROSE 2 W TX US	199.6	32.23333	-97.8	19970828	0	0	0
GHCND:USC00413591	GLEN ROSE 2 W TX US	199.6	32.23333	-97.8	19970829	0	0	0
GHCND:USC00413591	GLEN ROSE 2 W TX US	199.6	32.23333	-97.8	19970830	0	0	0
GHCND:USC00413591	GLEN ROSE 2 W TX US	199.6	32.23333	-97.8	19970831	0	0	0
GHCND:USC00413591	GLEN ROSE 2 W TX US	199.6	32.23333	-97.8	19970901	0	0	0
GHCND:USC00413591	GLEN ROSE 2 W TX US	199.6	32.23333	-97.8	19970902	0	0	0
GHCND:USC00413591	GLEN ROSE 2 W TX US	199.6	32.23333	-97.8	19970903	0	30	0
GHCND:USC00413591	GLEN ROSE 2 W TX US	199.6	32.23333	-97.8	19970904	0	10	0
GHCND:USC00413591	GLEN ROSE 2 W TX US	199.6	32.23333	-97.8	19970905	0	0	0
GHCND:USC00413591	GLEN ROSE 2 W TX US	199.6	32.23333	-97.8	19970906	0	0	0
GHCND:USC00413591	GLEN ROSE 2 W TX US	199.6	32.23333	-97.8	19970907	0	0	0
GHCND:USC00413591	GLEN ROSE 2 W TX US	199.6	32.23333	-97.8	19970908	0	0	0
GHCND:USC00413591	GLEN ROSE 2 W TX US	199.6	32.23333	-97.8	19970909	0	0	0
GHCND:USC00413591	GLEN ROSE 2 W TX US	199.6	32.23333	-97.8	19970910	0	0	0
GHCND:USC00413591	GLEN ROSE 2 W TX US	199.6	32.23333	-97.8	19970911	0	0	0
GHCND:USC00413591	GLEN ROSE 2 W TX US	199.6	32.23333	-97.8	19970912	0	0	0
GHCND:USC00413591	GLEN ROSE 2 W TX US	199.6	32.23333	-97.8	19970913	0	0	0
GHCND:USC00413591	GLEN ROSE 2 W TX US	199.6	32.23333	-97.8	19970914	0	0	0
GHCND:USC00413591	GLEN ROSE 2 W TX US	199.6	32.23333	-97.8	19970915	0	0	0
GHCND:USC00413591	GLEN ROSE 2 W TX US	199.6	32.23333	-97.8	19970916	0	0	0
GHCND:USC00413591	GLEN ROSE 2 W TX US	199.6	32.23333	-97.8	19970917	0	0	0
GHCND:USC00413591	GLEN ROSE 2 W TX US	199.6	32.23333	-97.8	19970918	0	0	0
GHCND:USC00413591	GLEN ROSE 2 W TX US	199.6	32.23333	-97.8	19970919	0	0	0
GHCND:USC00413591	GLEN ROSE 2 W TX US	199.6	32.23333	-97.8	19970920	0	0	0
GHCND:USC00413591	GLEN ROSE 2 W TX US	199.6	32.23333	-97.8	19970921	0	0	0

STATION	STATION_NAME	ELEVATION	LATITUDE	LONGITUDE	DATE	PRCP	SNOW	SNWD	
GHCND:USC00413591	GLEN ROSE 2 W TX US	199.6	32.23333	-97.8	19970922		30	0	0
GHCND:USC00413591	GLEN ROSE 2 W TX US	199.6	32.23333	-97.8	19970923		51	0	0
GHCND:USC00413591	GLEN ROSE 2 W TX US	199.6	32.23333	-97.8	19970924		0	0	0
GHCND:USC00413591	GLEN ROSE 2 W TX US	199.6	32.23333	-97.8	19970925		0	0	0
GHCND:USC00413591	GLEN ROSE 2 W TX US	199.6	32.23333	-97.8	19970926		0	0	0
GHCND:USC00413591	GLEN ROSE 2 W TX US	199.6	32.23333	-97.8	19970927		0	0	0
GHCND:USC00413591	GLEN ROSE 2 W TX US	199.6	32.23333	-97.8	19970928		0	0	0
GHCND:USC00413591	GLEN ROSE 2 W TX US	199.6	32.23333	-97.8	19970929		0	0	0
GHCND:USC00413591	GLEN ROSE 2 W TX US	199.6	32.23333	-97.8	19970930		0	0	0
GHCND:USC00413591	GLEN ROSE 2 W TX US	199.6	32.23333	-97.8	19971001		0	0	0
GHCND:USC00413591	GLEN ROSE 2 W TX US	199.6	32.23333	-97.8	19971002		0	0	0
GHCND:USC00413591	GLEN ROSE 2 W TX US	199.6	32.23333	-97.8	19971003		0	0	0
GHCND:USC00413591	GLEN ROSE 2 W TX US	199.6	32.23333	-97.8	19971004		0	0	0
GHCND:USC00413591	GLEN ROSE 2 W TX US	199.6	32.23333	-97.8	19971005		0	0	0
GHCND:USC00413591	GLEN ROSE 2 W TX US	199.6	32.23333	-97.8	19971006		53	0	0
GHCND:USC00413591	GLEN ROSE 2 W TX US	199.6	32.23333	-97.8	19971007		97	0	0
GHCND:USC00413591	GLEN ROSE 2 W TX US	199.6	32.23333	-97.8	19971008		46	0	0
GHCND:USC00413591	GLEN ROSE 2 W TX US	199.6	32.23333	-97.8	19971009		109	0	0
GHCND:USC00413591	GLEN ROSE 2 W TX US	199.6	32.23333	-97.8	19971010		43	0	0
GHCND:USC00413591	GLEN ROSE 2 W TX US	199.6	32.23333	-97.8	19971011		140	0	0
GHCND:USC00413591	GLEN ROSE 2 W TX US	199.6	32.23333	-97.8	19971012		274	0	0
GHCND:USC00413591	GLEN ROSE 2 W TX US	199.6	32.23333	-97.8	19971013		84	0	0
GHCND:USC00413591	GLEN ROSE 2 W TX US	199.6	32.23333	-97.8	19971014		0	0	0
GHCND:USC00413591	GLEN ROSE 2 W TX US	199.6	32.23333	-97.8	19971015		0	0	0
GHCND:USC00413591	GLEN ROSE 2 W TX US	199.6	32.23333	-97.8	19971016		0	0	0
GHCND:USC00413591	GLEN ROSE 2 W TX US	199.6	32.23333	-97.8	19971017		0	0	0
GHCND:USC00413591	GLEN ROSE 2 W TX US	199.6	32.23333	-97.8	19971018		0	0	0
GHCND:USC00413591	GLEN ROSE 2 W TX US	199.6	32.23333	-97.8	19971019		0	0	0
GHCND:USC00413591	GLEN ROSE 2 W TX US	199.6	32.23333	-97.8	19971020		0	0	0
GHCND:USC00413591	GLEN ROSE 2 W TX US	199.6	32.23333	-97.8	19971021		64	0	0
GHCND:USC00413591	GLEN ROSE 2 W TX US	199.6	32.23333	-97.8	19971022		0	0	0
GHCND:USC00413591	GLEN ROSE 2 W TX US	199.6	32.23333	-97.8	19971023		427	0	0
GHCND:USC00413591	GLEN ROSE 2 W TX US	199.6	32.23333	-97.8	19971024		3	0	0
GHCND:USC00413591	GLEN ROSE 2 W TX US	199.6	32.23333	-97.8	19971025		0	0	0
GHCND:USC00413591	GLEN ROSE 2 W TX US	199.6	32.23333	-97.8	19971026		0	0	0
GHCND:USC00413591	GLEN ROSE 2 W TX US	199.6	32.23333	-97.8	19971027		0	0	0
GHCND:USC00413591	GLEN ROSE 2 W TX US	199.6	32.23333	-97.8	19971028		0	0	0

STATION	STATION_NAME	ELEVATION	LATITUDE	LONGITUDE	DATE	PRCP	SNOW	SNWD
GHCND:USC00413591	GLEN ROSE 2 W TX US	199.6	32.23333	-97.8	19971029	0	0	0
GHCND:USC00413591	GLEN ROSE 2 W TX US	199.6	32.23333	-97.8	19971030	0	0	0
GHCND:USC00413591	GLEN ROSE 2 W TX US	199.6	32.23333	-97.8	19971031	0	0	0
GHCND:USC00413591	GLEN ROSE 2 W TX US	199.6	32.23333	-97.8	19971101	0	0	0
GHCND:USC00413591	GLEN ROSE 2 W TX US	199.6	32.23333	-97.8	19971102	0	0	0
GHCND:USC00413591	GLEN ROSE 2 W TX US	199.6	32.23333	-97.8	19971103	0	0	0
GHCND:USC00413591	GLEN ROSE 2 W TX US	199.6	32.23333	-97.8	19971104	0	0	0
GHCND:USC00413591	GLEN ROSE 2 W TX US	199.6	32.23333	-97.8	19971105	0	0	0
GHCND:USC00413591	GLEN ROSE 2 W TX US	199.6	32.23333	-97.8	19971106	0	0	0
GHCND:USC00413591	GLEN ROSE 2 W TX US	199.6	32.23333	-97.8	19971107	0	0	0
GHCND:USC00413591	GLEN ROSE 2 W TX US	199.6	32.23333	-97.8	19971108	0	0	0
GHCND:USC00413591	GLEN ROSE 2 W TX US	199.6	32.23333	-97.8	19971109	20	0	0
GHCND:USC00413591	GLEN ROSE 2 W TX US	199.6	32.23333	-97.8	19971110	0	0	0
GHCND:USC00413591	GLEN ROSE 2 W TX US	199.6	32.23333	-97.8	19971111	0	0	0
GHCND:USC00413591	GLEN ROSE 2 W TX US	199.6	32.23333	-97.8	19971112	150	0	0
GHCND:USC00413591	GLEN ROSE 2 W TX US	199.6	32.23333	-97.8	19971113	94	0	0
GHCND:USC00413591	GLEN ROSE 2 W TX US	199.6	32.23333	-97.8	19971114	0	0	0
GHCND:USC00413591	GLEN ROSE 2 W TX US	199.6	32.23333	-97.8	19971115	30	0	0
GHCND:USC00413591	GLEN ROSE 2 W TX US	199.6	32.23333	-97.8	19971116	0	0	0
GHCND:USC00413591	GLEN ROSE 2 W TX US	199.6	32.23333	-97.8	19971117	0	0	0
GHCND:USC00413591	GLEN ROSE 2 W TX US	199.6	32.23333	-97.8	19971118	0	0	0
GHCND:USC00413591	GLEN ROSE 2 W TX US	199.6	32.23333	-97.8	19971119	0	0	0
GHCND:USC00413591	GLEN ROSE 2 W TX US	199.6	32.23333	-97.8	19971120	0	0	0
GHCND:USC00413591	GLEN ROSE 2 W TX US	199.6	32.23333	-97.8	19971121	0	0	0
GHCND:USC00413591	GLEN ROSE 2 W TX US	199.6	32.23333	-97.8	19971122	0	0	0
GHCND:USC00413591	GLEN ROSE 2 W TX US	199.6	32.23333	-97.8	19971123	0	0	0
GHCND:USC00413591	GLEN ROSE 2 W TX US	199.6	32.23333	-97.8	19971124	0	0	0
GHCND:USC00413591	GLEN ROSE 2 W TX US	199.6	32.23333	-97.8	19971125	0	0	0
GHCND:USC00413591	GLEN ROSE 2 W TX US	199.6	32.23333	-97.8	19971126	0	0	0
GHCND:USC00413591	GLEN ROSE 2 W TX US	199.6	32.23333	-97.8	19971127	0	0	0
GHCND:USC00413591	GLEN ROSE 2 W TX US	199.6	32.23333	-97.8	19971128	84	0	0
GHCND:USC00413591	GLEN ROSE 2 W TX US	199.6	32.23333	-97.8	19971129	0	0	0
GHCND:USC00413591	GLEN ROSE 2 W TX US	199.6	32.23333	-97.8	19971130	0	0	0
GHCND:USC00413591	GLEN ROSE 2 W TX US	199.6	32.23333	-97.8	19971201	0	0	0
GHCND:USC00413591	GLEN ROSE 2 W TX US	199.6	32.23333	-97.8	19971202	201	0	0
GHCND:USC00413591	GLEN ROSE 2 W TX US	199.6	32.23333	-97.8	19971203	0	0	0
GHCND:USC00413591	GLEN ROSE 2 W TX US	199.6	32.23333	-97.8	19971204	8	0	0

STATION	STATION_NAME	ELEVATION	LATITUDE	LONGITUDE	DATE	PRCP	SNOW	SNWD
GHCND:USC00413591	GLEN ROSE 2 W TX US	199.6	32.23333	-97.8	19971205		0	0
GHCND:USC00413591	GLEN ROSE 2 W TX US	199.6	32.23333	-97.8	19971206		0	0
GHCND:USC00413591	GLEN ROSE 2 W TX US	199.6	32.23333	-97.8	19971207		218	0
GHCND:USC00413591	GLEN ROSE 2 W TX US	199.6	32.23333	-97.8	19971208		5	0
GHCND:USC00413591	GLEN ROSE 2 W TX US	199.6	32.23333	-97.8	19971209		0	0
GHCND:USC00413591	GLEN ROSE 2 W TX US	199.6	32.23333	-97.8	19971210		0	0
GHCND:USC00413591	GLEN ROSE 2 W TX US	199.6	32.23333	-97.8	19971211		0	0
GHCND:USC00413591	GLEN ROSE 2 W TX US	199.6	32.23333	-97.8	19971212		0	0
GHCND:USC00413591	GLEN ROSE 2 W TX US	199.6	32.23333	-97.8	19971213		0	0
GHCND:USC00413591	GLEN ROSE 2 W TX US	199.6	32.23333	-97.8	19971214		0	0
GHCND:USC00413591	GLEN ROSE 2 W TX US	199.6	32.23333	-97.8	19971215		0	0
GHCND:USC00413591	GLEN ROSE 2 W TX US	199.6	32.23333	-97.8	19971216		0	0
GHCND:USC00413591	GLEN ROSE 2 W TX US	199.6	32.23333	-97.8	19971217		0	0
GHCND:USC00413591	GLEN ROSE 2 W TX US	199.6	32.23333	-97.8	19971218		0	0
GHCND:USC00413591	GLEN ROSE 2 W TX US	199.6	32.23333	-97.8	19971219		0	0
GHCND:USC00413591	GLEN ROSE 2 W TX US	199.6	32.23333	-97.8	19971220		404	0
GHCND:USC00413591	GLEN ROSE 2 W TX US	199.6	32.23333	-97.8	19971221		137	0
GHCND:USC00413591	GLEN ROSE 2 W TX US	199.6	32.23333	-97.8	19971222		0	0
GHCND:USC00413591	GLEN ROSE 2 W TX US	199.6	32.23333	-97.8	19971223		112	0
GHCND:USC00413591	GLEN ROSE 2 W TX US	199.6	32.23333	-97.8	19971224		0	0
GHCND:USC00413591	GLEN ROSE 2 W TX US	199.6	32.23333	-97.8	19971225		0	0
GHCND:USC00413591	GLEN ROSE 2 W TX US	199.6	32.23333	-97.8	19971226		71	8
GHCND:USC00413591	GLEN ROSE 2 W TX US	199.6	32.23333	-97.8	19971227		0	0
GHCND:USC00413591	GLEN ROSE 2 W TX US	199.6	32.23333	-97.8	19971228		0	0
GHCND:USC00413591	GLEN ROSE 2 W TX US	199.6	32.23333	-97.8	19971229		0	0
GHCND:USC00413591	GLEN ROSE 2 W TX US	199.6	32.23333	-97.8	19971230		0	0
GHCND:USC00413591	GLEN ROSE 2 W TX US	199.6	32.23333	-97.8	19971231		0	0
GHCND:USC00413591	GLEN ROSE 2 W TX US	199.6	32.23333	-97.8	19980101		0	0
GHCND:USC00413591	GLEN ROSE 2 W TX US	199.6	32.23333	-97.8	19980102		0	0
GHCND:USC00413591	GLEN ROSE 2 W TX US	199.6	32.23333	-97.8	19980103		0	0
GHCND:USC00413591	GLEN ROSE 2 W TX US	199.6	32.23333	-97.8	19980104		30	0
GHCND:USC00413591	GLEN ROSE 2 W TX US	199.6	32.23333	-97.8	19980105		8	0
GHCND:USC00413591	GLEN ROSE 2 W TX US	199.6	32.23333	-97.8	19980106		74	0
GHCND:USC00413591	GLEN ROSE 2 W TX US	199.6	32.23333	-97.8	19980107		89	0
GHCND:USC00413591	GLEN ROSE 2 W TX US	199.6	32.23333	-97.8	19980108		20	0
GHCND:USC00413591	GLEN ROSE 2 W TX US	199.6	32.23333	-97.8	19980109		0	0
GHCND:USC00413591	GLEN ROSE 2 W TX US	199.6	32.23333	-97.8	19980110		0	0

STATION	STATION_NAME	ELEVATION	LATITUDE	LONGITUDE	DATE	PRCP	SNOW	SNWD	
GHCND:USC00413591	GLEN ROSE 2 W TX US	199.6	32.23333	-97.8	19980111		48	0	0
GHCND:USC00413591	GLEN ROSE 2 W TX US	199.6	32.23333	-97.8	19980112		5	0	0
GHCND:USC00413591	GLEN ROSE 2 W TX US	199.6	32.23333	-97.8	19980113		0	0	0
GHCND:USC00413591	GLEN ROSE 2 W TX US	199.6	32.23333	-97.8	19980114		0	0	0
GHCND:USC00413591	GLEN ROSE 2 W TX US	199.6	32.23333	-97.8	19980115		3	0	0
GHCND:USC00413591	GLEN ROSE 2 W TX US	199.6	32.23333	-97.8	19980116		0	0	0
GHCND:USC00413591	GLEN ROSE 2 W TX US	199.6	32.23333	-97.8	19980117		0	0	0
GHCND:USC00413591	GLEN ROSE 2 W TX US	199.6	32.23333	-97.8	19980118		0	0	0
GHCND:USC00413591	GLEN ROSE 2 W TX US	199.6	32.23333	-97.8	19980119		0	0	0
GHCND:USC00413591	GLEN ROSE 2 W TX US	199.6	32.23333	-97.8	19980120		0	0	0
GHCND:USC00413591	GLEN ROSE 2 W TX US	199.6	32.23333	-97.8	19980121		10	0	0
GHCND:USC00413591	GLEN ROSE 2 W TX US	199.6	32.23333	-97.8	19980122		0	0	0
GHCND:USC00413591	GLEN ROSE 2 W TX US	199.6	32.23333	-97.8	19980123		0	0	0
GHCND:USC00413591	GLEN ROSE 2 W TX US	199.6	32.23333	-97.8	19980124		0	0	0
GHCND:USC00413591	GLEN ROSE 2 W TX US	199.6	32.23333	-97.8	19980125		0	0	0
GHCND:USC00413591	GLEN ROSE 2 W TX US	199.6	32.23333	-97.8	19980126		0	0	0
GHCND:USC00413591	GLEN ROSE 2 W TX US	199.6	32.23333	-97.8	19980127		0	0	0
GHCND:USC00413591	GLEN ROSE 2 W TX US	199.6	32.23333	-97.8	19980128		0	0	0
GHCND:USC00413591	GLEN ROSE 2 W TX US	199.6	32.23333	-97.8	19980129		0	0	0
GHCND:USC00413591	GLEN ROSE 2 W TX US	199.6	32.23333	-97.8	19980130		0	0	0
GHCND:USC00413591	GLEN ROSE 2 W TX US	199.6	32.23333	-97.8	19980131		122	0	0
GHCND:USC00413591	GLEN ROSE 2 W TX US	199.6	32.23333	-97.8	19980201		0	0	0
GHCND:USC00413591	GLEN ROSE 2 W TX US	199.6	32.23333	-97.8	19980202		0	0	0
GHCND:USC00413591	GLEN ROSE 2 W TX US	199.6	32.23333	-97.8	19980203		0	0	0
GHCND:USC00413591	GLEN ROSE 2 W TX US	199.6	32.23333	-97.8	19980204		0	0	0
GHCND:USC00413591	GLEN ROSE 2 W TX US	199.6	32.23333	-97.8	19980205		20	0	0
GHCND:USC00413591	GLEN ROSE 2 W TX US	199.6	32.23333	-97.8	19980206		0	0	0
GHCND:USC00413591	GLEN ROSE 2 W TX US	199.6	32.23333	-97.8	19980207		3	0	0
GHCND:USC00413591	GLEN ROSE 2 W TX US	199.6	32.23333	-97.8	19980208		0	0	0
GHCND:USC00413591	GLEN ROSE 2 W TX US	199.6	32.23333	-97.8	19980209		0	0	0
GHCND:USC00413591	GLEN ROSE 2 W TX US	199.6	32.23333	-97.8	19980210		18	0	0
GHCND:USC00413591	GLEN ROSE 2 W TX US	199.6	32.23333	-97.8	19980211		0	0	0
GHCND:USC00413591	GLEN ROSE 2 W TX US	199.6	32.23333	-97.8	19980212		56	0	0
GHCND:USC00413591	GLEN ROSE 2 W TX US	199.6	32.23333	-97.8	19980213		23	0	0
GHCND:USC00413591	GLEN ROSE 2 W TX US	199.6	32.23333	-97.8	19980214		0	0	0
GHCND:USC00413591	GLEN ROSE 2 W TX US	199.6	32.23333	-97.8	19980215		8	0	0
GHCND:USC00413591	GLEN ROSE 2 W TX US	199.6	32.23333	-97.8	19980216		58	0	0

STATION	STATION_NAME	ELEVATION	LATITUDE	LONGITUDE	DATE	PRCP	SNOW	SNWD
GHCND:USC00413591	GLEN ROSE 2 W TX US	199.6	32.23333	-97.8	19980217		0	0
GHCND:USC00413591	GLEN ROSE 2 W TX US	199.6	32.23333	-97.8	19980218		25	0
GHCND:USC00413591	GLEN ROSE 2 W TX US	199.6	32.23333	-97.8	19980219		33	0
GHCND:USC00413591	GLEN ROSE 2 W TX US	199.6	32.23333	-97.8	19980220		3	0
GHCND:USC00413591	GLEN ROSE 2 W TX US	199.6	32.23333	-97.8	19980221		91	0
GHCND:USC00413591	GLEN ROSE 2 W TX US	199.6	32.23333	-97.8	19980222		292	0
GHCND:USC00413591	GLEN ROSE 2 W TX US	199.6	32.23333	-97.8	19980223		0	0
GHCND:USC00413591	GLEN ROSE 2 W TX US	199.6	32.23333	-97.8	19980224		0	0
GHCND:USC00413591	GLEN ROSE 2 W TX US	199.6	32.23333	-97.8	19980225		0	0
GHCND:USC00413591	GLEN ROSE 2 W TX US	199.6	32.23333	-97.8	19980226		650	0
GHCND:USC00413591	GLEN ROSE 2 W TX US	199.6	32.23333	-97.8	19980227		0	0
GHCND:USC00413591	GLEN ROSE 2 W TX US	199.6	32.23333	-97.8	19980228		0	0
GHCND:USC00413591	GLEN ROSE 2 W TX US	199.6	32.23333	-97.8	19980301		0	0
GHCND:USC00413591	GLEN ROSE 2 W TX US	199.6	32.23333	-97.8	19980302		0	0
GHCND:USC00413591	GLEN ROSE 2 W TX US	199.6	32.23333	-97.8	19980303		0	0
GHCND:USC00413591	GLEN ROSE 2 W TX US	199.6	32.23333	-97.8	19980304		0	0
GHCND:USC00413591	GLEN ROSE 2 W TX US	199.6	32.23333	-97.8	19980305		0	0
GHCND:USC00413591	GLEN ROSE 2 W TX US	199.6	32.23333	-97.8	19980306		89	0
GHCND:USC00413591	GLEN ROSE 2 W TX US	199.6	32.23333	-97.8	19980307		74	0
GHCND:USC00413591	GLEN ROSE 2 W TX US	199.6	32.23333	-97.8	19980308		18	0
GHCND:USC00413591	GLEN ROSE 2 W TX US	199.6	32.23333	-97.8	19980309		0	0
GHCND:USC00413591	GLEN ROSE 2 W TX US	199.6	32.23333	-97.8	19980310		0	0
GHCND:USC00413591	GLEN ROSE 2 W TX US	199.6	32.23333	-97.8	19980311		0	0
GHCND:USC00413591	GLEN ROSE 2 W TX US	199.6	32.23333	-97.8	19980312		0	0
GHCND:USC00413591	GLEN ROSE 2 W TX US	199.6	32.23333	-97.8	19980313		0	0
GHCND:USC00413591	GLEN ROSE 2 W TX US	199.6	32.23333	-97.8	19980314		20	0
GHCND:USC00413591	GLEN ROSE 2 W TX US	199.6	32.23333	-97.8	19980315		117	0
GHCND:USC00413591	GLEN ROSE 2 W TX US	199.6	32.23333	-97.8	19980316		1019	0
GHCND:USC00413591	GLEN ROSE 2 W TX US	199.6	32.23333	-97.8	19980317		3	0
GHCND:USC00413591	GLEN ROSE 2 W TX US	199.6	32.23333	-97.8	19980318		0	0
GHCND:USC00413591	GLEN ROSE 2 W TX US	199.6	32.23333	-97.8	19980319		8	0
GHCND:USC00413591	GLEN ROSE 2 W TX US	199.6	32.23333	-97.8	19980320		0	0
GHCND:USC00413591	GLEN ROSE 2 W TX US	199.6	32.23333	-97.8	19980321		0	0
GHCND:USC00413591	GLEN ROSE 2 W TX US	199.6	32.23333	-97.8	19980322		0	0
GHCND:USC00413591	GLEN ROSE 2 W TX US	199.6	32.23333	-97.8	19980323		0	0
GHCND:USC00413591	GLEN ROSE 2 W TX US	199.6	32.23333	-97.8	19980324		0	0
GHCND:USC00413591	GLEN ROSE 2 W TX US	199.6	32.23333	-97.8	19980325		0	0



STATION	STATION_NAME	ELEVATION	LATITUDE	LONGITUDE	DATE	PRCP	SNOW	SNWD
GHCND:USC00413591	GLEN ROSE 2 W TX US	199.6	32.23333	-97.8	19980326	0	0	0
GHCND:USC00413591	GLEN ROSE 2 W TX US	199.6	32.23333	-97.8	19980327	0	0	0
GHCND:USC00413591	GLEN ROSE 2 W TX US	199.6	32.23333	-97.8	19980328	0	0	0
GHCND:USC00413591	GLEN ROSE 2 W TX US	199.6	32.23333	-97.8	19980329	3	0	0
GHCND:USC00413591	GLEN ROSE 2 W TX US	199.6	32.23333	-97.8	19980330	0	0	0
GHCND:USC00413591	GLEN ROSE 2 W TX US	199.6	32.23333	-97.8	19980331	107	0	0
GHCND:USC00413591	GLEN ROSE 2 W TX US	199.6	32.23333	-97.8	19980401	0	0	0
GHCND:USC00413591	GLEN ROSE 2 W TX US	199.6	32.23333	-97.8	19980402	0	0	0
GHCND:USC00413591	GLEN ROSE 2 W TX US	199.6	32.23333	-97.8	19980403	0	0	0
GHCND:USC00413591	GLEN ROSE 2 W TX US	199.6	32.23333	-97.8	19980404	0	0	0
GHCND:USC00413591	GLEN ROSE 2 W TX US	199.6	32.23333	-97.8	19980405	0	0	0
GHCND:USC00413591	GLEN ROSE 2 W TX US	199.6	32.23333	-97.8	19980406	0	0	0
GHCND:USC00413591	GLEN ROSE 2 W TX US	199.6	32.23333	-97.8	19980407	0	0	0
GHCND:USC00413591	GLEN ROSE 2 W TX US	199.6	32.23333	-97.8	19980408	0	0	0
GHCND:USC00413591	GLEN ROSE 2 W TX US	199.6	32.23333	-97.8	19980409	0	0	0
GHCND:USC00413591	GLEN ROSE 2 W TX US	199.6	32.23333	-97.8	19980410	0	0	0
GHCND:USC00413591	GLEN ROSE 2 W TX US	199.6	32.23333	-97.8	19980411	0	0	0
GHCND:USC00413591	GLEN ROSE 2 W TX US	199.6	32.23333	-97.8	19980412	0	0	0
GHCND:USC00413591	GLEN ROSE 2 W TX US	199.6	32.23333	-97.8	19980413	0	0	0
GHCND:USC00413591	GLEN ROSE 2 W TX US	199.6	32.23333	-97.8	19980414	0	0	0
GHCND:USC00413591	GLEN ROSE 2 W TX US	199.6	32.23333	-97.8	19980415	0	0	0
GHCND:USC00413591	GLEN ROSE 2 W TX US	199.6	32.23333	-97.8	19980416	0	0	0
GHCND:USC00413591	GLEN ROSE 2 W TX US	199.6	32.23333	-97.8	19980417	0	0	0
GHCND:USC00413591	GLEN ROSE 2 W TX US	199.6	32.23333	-97.8	19980418	3	0	0
GHCND:USC00413591	GLEN ROSE 2 W TX US	199.6	32.23333	-97.8	19980419	0	0	0
GHCND:USC00413591	GLEN ROSE 2 W TX US	199.6	32.23333	-97.8	19980420	0	0	0
GHCND:USC00413591	GLEN ROSE 2 W TX US	199.6	32.23333	-97.8	19980421	74	0	0
GHCND:USC00413591	GLEN ROSE 2 W TX US	199.6	32.23333	-97.8	19980422	0	0	0
GHCND:USC00413591	GLEN ROSE 2 W TX US	199.6	32.23333	-97.8	19980423	0	0	0
GHCND:USC00413591	GLEN ROSE 2 W TX US	199.6	32.23333	-97.8	19980424	0	0	0
GHCND:USC00413591	GLEN ROSE 2 W TX US	199.6	32.23333	-97.8	19980425	0	0	0
GHCND:USC00413591	GLEN ROSE 2 W TX US	199.6	32.23333	-97.8	19980426	10	0	0
GHCND:USC00413591	GLEN ROSE 2 W TX US	199.6	32.23333	-97.8	19980427	0	0	0
GHCND:USC00413591	GLEN ROSE 2 W TX US	199.6	32.23333	-97.8	19980428	0	0	0
GHCND:USC00413591	GLEN ROSE 2 W TX US	199.6	32.23333	-97.8	19980429	0	0	0
GHCND:USC00413591	GLEN ROSE 2 W TX US	199.6	32.23333	-97.8	19980430	0	0	0
GHCND:USC00413591	GLEN ROSE 2 W TX US	199.6	32.23333	-97.8	19980501	0	0	0

STATION	STATION_NAME	ELEVATION	LATITUDE	LONGITUDE	DATE	PRCP	SNOW	SNWD
GHCND:USC00413591	GLEN ROSE 2 W TX US	199.6	32.23333	-97.8	19980502	0	0	0
GHCND:USC00413591	GLEN ROSE 2 W TX US	199.6	32.23333	-97.8	19980503	0	0	0
GHCND:USC00413591	GLEN ROSE 2 W TX US	199.6	32.23333	-97.8	19980504	0	0	0
GHCND:USC00413591	GLEN ROSE 2 W TX US	199.6	32.23333	-97.8	19980505	0	0	0
GHCND:USC00413591	GLEN ROSE 2 W TX US	199.6	32.23333	-97.8	19980506	0	0	0
GHCND:USC00413591	GLEN ROSE 2 W TX US	199.6	32.23333	-97.8	19980507	0	0	0
GHCND:USC00413591	GLEN ROSE 2 W TX US	199.6	32.23333	-97.8	19980508	0	0	0
GHCND:USC00413591	GLEN ROSE 2 W TX US	199.6	32.23333	-97.8	19980509	0	0	0
GHCND:USC00413591	GLEN ROSE 2 W TX US	199.6	32.23333	-97.8	19980510	0	0	0
GHCND:USC00413591	GLEN ROSE 2 W TX US	199.6	32.23333	-97.8	19980511	0	0	0
GHCND:USC00413591	GLEN ROSE 2 W TX US	199.6	32.23333	-97.8	19980512	0	0	0
GHCND:USC00413591	GLEN ROSE 2 W TX US	199.6	32.23333	-97.8	19980513	0	0	0
GHCND:USC00413591	GLEN ROSE 2 W TX US	199.6	32.23333	-97.8	19980514	0	0	0
GHCND:USC00413591	GLEN ROSE 2 W TX US	199.6	32.23333	-97.8	19980515	0	0	0
GHCND:USC00413591	GLEN ROSE 2 W TX US	199.6	32.23333	-97.8	19980516	0	0	0
GHCND:USC00413591	GLEN ROSE 2 W TX US	199.6	32.23333	-97.8	19980517	0	0	0
GHCND:USC00413591	GLEN ROSE 2 W TX US	199.6	32.23333	-97.8	19980518	0	0	0
GHCND:USC00413591	GLEN ROSE 2 W TX US	199.6	32.23333	-97.8	19980519	0	0	0
GHCND:USC00413591	GLEN ROSE 2 W TX US	199.6	32.23333	-97.8	19980520	0	0	0
GHCND:USC00413591	GLEN ROSE 2 W TX US	199.6	32.23333	-97.8	19980521	0	0	0
GHCND:USC00413591	GLEN ROSE 2 W TX US	199.6	32.23333	-97.8	19980522	0	0	0
GHCND:USC00413591	GLEN ROSE 2 W TX US	199.6	32.23333	-97.8	19980523	0	0	0
GHCND:USC00413591	GLEN ROSE 2 W TX US	199.6	32.23333	-97.8	19980524	0	0	0
GHCND:USC00413591	GLEN ROSE 2 W TX US	199.6	32.23333	-97.8	19980525	0	0	0
GHCND:USC00413591	GLEN ROSE 2 W TX US	199.6	32.23333	-97.8	19980526	74	0	0
GHCND:USC00413591	GLEN ROSE 2 W TX US	199.6	32.23333	-97.8	19980527	330	0	0
GHCND:USC00413591	GLEN ROSE 2 W TX US	199.6	32.23333	-97.8	19980528	0	0	0
GHCND:USC00413591	GLEN ROSE 2 W TX US	199.6	32.23333	-97.8	19980529	0	0	0
GHCND:USC00413591	GLEN ROSE 2 W TX US	199.6	32.23333	-97.8	19980530	0	0	0
GHCND:USC00413591	GLEN ROSE 2 W TX US	199.6	32.23333	-97.8	19980531	0	0	0
GHCND:USC00413591	GLEN ROSE 2 W TX US	199.6	32.23333	-97.8	19980601	0	0	0
GHCND:USC00413591	GLEN ROSE 2 W TX US	199.6	32.23333	-97.8	19980602	0	0	0
GHCND:USC00413591	GLEN ROSE 2 W TX US	199.6	32.23333	-97.8	19980603	0	0	0
GHCND:USC00413591	GLEN ROSE 2 W TX US	199.6	32.23333	-97.8	19980604	0	0	0
GHCND:USC00413591	GLEN ROSE 2 W TX US	199.6	32.23333	-97.8	19980605	318	0	0
GHCND:USC00413591	GLEN ROSE 2 W TX US	199.6	32.23333	-97.8	19980606	0	0	0
GHCND:USC00413591	GLEN ROSE 2 W TX US	199.6	32.23333	-97.8	19980607	0	0	0

STATION	STATION_NAME	ELEVATION	LATITUDE	LONGITUDE	DATE	PRCP	SNOW	SNWD
GHCND:USC00413591	GLEN ROSE 2 W TX US	199.6	32.23333	-97.8	19980608		0	0
GHCND:USC00413591	GLEN ROSE 2 W TX US	199.6	32.23333	-97.8	19980609		0	0
GHCND:USC00413591	GLEN ROSE 2 W TX US	199.6	32.23333	-97.8	19980610		46	0
GHCND:USC00413591	GLEN ROSE 2 W TX US	199.6	32.23333	-97.8	19980611		89	0
GHCND:USC00413591	GLEN ROSE 2 W TX US	199.6	32.23333	-97.8	19980612		0	0
GHCND:USC00413591	GLEN ROSE 2 W TX US	199.6	32.23333	-97.8	19980613		0	0
GHCND:USC00413591	GLEN ROSE 2 W TX US	199.6	32.23333	-97.8	19980614		0	0
GHCND:USC00413591	GLEN ROSE 2 W TX US	199.6	32.23333	-97.8	19980615		0	0
GHCND:USC00413591	GLEN ROSE 2 W TX US	199.6	32.23333	-97.8	19980616		0	0
GHCND:USC00413591	GLEN ROSE 2 W TX US	199.6	32.23333	-97.8	19980617		0	0
GHCND:USC00413591	GLEN ROSE 2 W TX US	199.6	32.23333	-97.8	19980618		0	0
GHCND:USC00413591	GLEN ROSE 2 W TX US	199.6	32.23333	-97.8	19980619		0	0
GHCND:USC00413591	GLEN ROSE 2 W TX US	199.6	32.23333	-97.8	19980620		0	0
GHCND:USC00413591	GLEN ROSE 2 W TX US	199.6	32.23333	-97.8	19980621		0	0
GHCND:USC00413591	GLEN ROSE 2 W TX US	199.6	32.23333	-97.8	19980622		0	0
GHCND:USC00413591	GLEN ROSE 2 W TX US	199.6	32.23333	-97.8	19980623		0	0
GHCND:USC00413591	GLEN ROSE 2 W TX US	199.6	32.23333	-97.8	19980624		0	0
GHCND:USC00413591	GLEN ROSE 2 W TX US	199.6	32.23333	-97.8	19980625		0	0
GHCND:USC00413591	GLEN ROSE 2 W TX US	199.6	32.23333	-97.8	19980626		0	0
GHCND:USC00413591	GLEN ROSE 2 W TX US	199.6	32.23333	-97.8	19980627		0	0
GHCND:USC00413591	GLEN ROSE 2 W TX US	199.6	32.23333	-97.8	19980628		0	0
GHCND:USC00413591	GLEN ROSE 2 W TX US	199.6	32.23333	-97.8	19980629		0	0
GHCND:USC00413591	GLEN ROSE 2 W TX US	199.6	32.23333	-97.8	19980630		0	0
GHCND:USC00413591	GLEN ROSE 2 W TX US	199.6	32.23333	-97.8	19980701		0	0
GHCND:USC00413591	GLEN ROSE 2 W TX US	199.6	32.23333	-97.8	19980702		0	0
GHCND:USC00413591	GLEN ROSE 2 W TX US	199.6	32.23333	-97.8	19980703		0	0
GHCND:USC00413591	GLEN ROSE 2 W TX US	199.6	32.23333	-97.8	19980704		53	0
GHCND:USC00413591	GLEN ROSE 2 W TX US	199.6	32.23333	-97.8	19980705		33	0
GHCND:USC00413591	GLEN ROSE 2 W TX US	199.6	32.23333	-97.8	19980706		0	0
GHCND:USC00413591	GLEN ROSE 2 W TX US	199.6	32.23333	-97.8	19980707		0	0
GHCND:USC00413591	GLEN ROSE 2 W TX US	199.6	32.23333	-97.8	19980708		0	0
GHCND:USC00413591	GLEN ROSE 2 W TX US	199.6	32.23333	-97.8	19980709		0	0
GHCND:USC00413591	GLEN ROSE 2 W TX US	199.6	32.23333	-97.8	19980710		0	0
GHCND:USC00413591	GLEN ROSE 2 W TX US	199.6	32.23333	-97.8	19980711		0	0
GHCND:USC00413591	GLEN ROSE 2 W TX US	199.6	32.23333	-97.8	19980712		8	0
GHCND:USC00413591	GLEN ROSE 2 W TX US	199.6	32.23333	-97.8	19980713		66	0
GHCND:USC00413591	GLEN ROSE 2 W TX US	199.6	32.23333	-97.8	19980714		0	0

STATION	STATION_NAME	ELEVATION	LATITUDE	LONGITUDE	DATE	PRCP	SNOW	SNWD
GHCND:USC00413591	GLEN ROSE 2 W TX US	199.6	32.23333	-97.8	19980715		0	0
GHCND:USC00413591	GLEN ROSE 2 W TX US	199.6	32.23333	-97.8	19980716		0	0
GHCND:USC00413591	GLEN ROSE 2 W TX US	199.6	32.23333	-97.8	19980717		8	0
GHCND:USC00413591	GLEN ROSE 2 W TX US	199.6	32.23333	-97.8	19980718		0	0
GHCND:USC00413591	GLEN ROSE 2 W TX US	199.6	32.23333	-97.8	19980719		0	0
GHCND:USC00413591	GLEN ROSE 2 W TX US	199.6	32.23333	-97.8	19980720		0	0
GHCND:USC00413591	GLEN ROSE 2 W TX US	199.6	32.23333	-97.8	19980721		0	0
GHCND:USC00413591	GLEN ROSE 2 W TX US	199.6	32.23333	-97.8	19980722		0	0
GHCND:USC00413591	GLEN ROSE 2 W TX US	199.6	32.23333	-97.8	19980723		0	0
GHCND:USC00413591	GLEN ROSE 2 W TX US	199.6	32.23333	-97.8	19980724		0	0
GHCND:USC00413591	GLEN ROSE 2 W TX US	199.6	32.23333	-97.8	19980725		0	0
GHCND:USC00413591	GLEN ROSE 2 W TX US	199.6	32.23333	-97.8	19980726		0	0
GHCND:USC00413591	GLEN ROSE 2 W TX US	199.6	32.23333	-97.8	19980727		0	0
GHCND:USC00413591	GLEN ROSE 2 W TX US	199.6	32.23333	-97.8	19980728		0	0
GHCND:USC00413591	GLEN ROSE 2 W TX US	199.6	32.23333	-97.8	19980729		0	0
GHCND:USC00413591	GLEN ROSE 2 W TX US	199.6	32.23333	-97.8	19980730		0	0
GHCND:USC00413591	GLEN ROSE 2 W TX US	199.6	32.23333	-97.8	19980731		0	0
GHCND:USC00413591	GLEN ROSE 2 W TX US	199.6	32.23333	-97.8	19980801		0	0
GHCND:USC00413591	GLEN ROSE 2 W TX US	199.6	32.23333	-97.8	19980802		0	0
GHCND:USC00413591	GLEN ROSE 2 W TX US	199.6	32.23333	-97.8	19980803		0	0
GHCND:USC00413591	GLEN ROSE 2 W TX US	199.6	32.23333	-97.8	19980804		0	0
GHCND:USC00413591	GLEN ROSE 2 W TX US	199.6	32.23333	-97.8	19980805		10	0
GHCND:USC00413591	GLEN ROSE 2 W TX US	199.6	32.23333	-97.8	19980806		18	0
GHCND:USC00413591	GLEN ROSE 2 W TX US	199.6	32.23333	-97.8	19980807		5	0
GHCND:USC00413591	GLEN ROSE 2 W TX US	199.6	32.23333	-97.8	19980808		0	0
GHCND:USC00413591	GLEN ROSE 2 W TX US	199.6	32.23333	-97.8	19980809		0	0
GHCND:USC00413591	GLEN ROSE 2 W TX US	199.6	32.23333	-97.8	19980810		0	0
GHCND:USC00413591	GLEN ROSE 2 W TX US	199.6	32.23333	-97.8	19980811		0	0
GHCND:USC00413591	GLEN ROSE 2 W TX US	199.6	32.23333	-97.8	19980812		0	0
GHCND:USC00413591	GLEN ROSE 2 W TX US	199.6	32.23333	-97.8	19980813		119	0
GHCND:USC00413591	GLEN ROSE 2 W TX US	199.6	32.23333	-97.8	19980814		0	0
GHCND:USC00413591	GLEN ROSE 2 W TX US	199.6	32.23333	-97.8	19980815		0	0
GHCND:USC00413591	GLEN ROSE 2 W TX US	199.6	32.23333	-97.8	19980816		0	0
GHCND:USC00413591	GLEN ROSE 2 W TX US	199.6	32.23333	-97.8	19980817		0	0
GHCND:USC00413591	GLEN ROSE 2 W TX US	199.6	32.23333	-97.8	19980818		8	0
GHCND:USC00413591	GLEN ROSE 2 W TX US	199.6	32.23333	-97.8	19980819		0	0
GHCND:USC00413591	GLEN ROSE 2 W TX US	199.6	32.23333	-97.8	19980820		0	0

STATION	STATION_NAME	ELEVATION	LATITUDE	LONGITUDE	DATE	PRCP	SNOW	SNWD	
GHCND:USC00413591	GLEN ROSE 2 W TX US	199.6	32.23333	-97.8	19980821		79	0	0
GHCND:USC00413591	GLEN ROSE 2 W TX US	199.6	32.23333	-97.8	19980822		0	0	0
GHCND:USC00413591	GLEN ROSE 2 W TX US	199.6	32.23333	-97.8	19980823		0	0	0
GHCND:USC00413591	GLEN ROSE 2 W TX US	199.6	32.23333	-97.8	19980824		0	0	0
GHCND:USC00413591	GLEN ROSE 2 W TX US	199.6	32.23333	-97.8	19980825		0	0	0
GHCND:USC00413591	GLEN ROSE 2 W TX US	199.6	32.23333	-97.8	19980826		0	0	0
GHCND:USC00413591	GLEN ROSE 2 W TX US	199.6	32.23333	-97.8	19980827		0	0	0
GHCND:USC00413591	GLEN ROSE 2 W TX US	199.6	32.23333	-97.8	19980828		0	0	0
GHCND:USC00413591	GLEN ROSE 2 W TX US	199.6	32.23333	-97.8	19980829		33	0	0
GHCND:USC00413591	GLEN ROSE 2 W TX US	199.6	32.23333	-97.8	19980830		0	0	0
GHCND:USC00413591	GLEN ROSE 2 W TX US	199.6	32.23333	-97.8	19980831		0	0	0
GHCND:USC00413591	GLEN ROSE 2 W TX US	199.6	32.23333	-97.8	19980901		0	0	0
GHCND:USC00413591	GLEN ROSE 2 W TX US	199.6	32.23333	-97.8	19980902		0	0	0
GHCND:USC00413591	GLEN ROSE 2 W TX US	199.6	32.23333	-97.8	19980903		0	0	0
GHCND:USC00413591	GLEN ROSE 2 W TX US	199.6	32.23333	-97.8	19980904		0	0	0
GHCND:USC00413591	GLEN ROSE 2 W TX US	199.6	32.23333	-97.8	19980905		0	0	0
GHCND:USC00413591	GLEN ROSE 2 W TX US	199.6	32.23333	-97.8	19980906		0	0	0
GHCND:USC00413591	GLEN ROSE 2 W TX US	199.6	32.23333	-97.8	19980907		0	0	0
GHCND:USC00413591	GLEN ROSE 2 W TX US	199.6	32.23333	-97.8	19980908		0	0	0
GHCND:USC00413591	GLEN ROSE 2 W TX US	199.6	32.23333	-97.8	19980909		0	0	0
GHCND:USC00413591	GLEN ROSE 2 W TX US	199.6	32.23333	-97.8	19980910		0	0	0
GHCND:USC00413591	GLEN ROSE 2 W TX US	199.6	32.23333	-97.8	19980911		38	0	0
GHCND:USC00413591	GLEN ROSE 2 W TX US	199.6	32.23333	-97.8	19980912		94	0	0
GHCND:USC00413591	GLEN ROSE 2 W TX US	199.6	32.23333	-97.8	19980913		20	0	0
GHCND:USC00413591	GLEN ROSE 2 W TX US	199.6	32.23333	-97.8	19980914		13	0	0
GHCND:USC00413591	GLEN ROSE 2 W TX US	199.6	32.23333	-97.8	19980915		5	0	0
GHCND:USC00413591	GLEN ROSE 2 W TX US	199.6	32.23333	-97.8	19980916		79	0	0
GHCND:USC00413591	GLEN ROSE 2 W TX US	199.6	32.23333	-97.8	19980917		102	0	0
GHCND:USC00413591	GLEN ROSE 2 W TX US	199.6	32.23333	-97.8	19980918		0	0	0
GHCND:USC00413591	GLEN ROSE 2 W TX US	199.6	32.23333	-97.8	19980919		0	0	0
GHCND:USC00413591	GLEN ROSE 2 W TX US	199.6	32.23333	-97.8	19980920		0	0	0
GHCND:USC00413591	GLEN ROSE 2 W TX US	199.6	32.23333	-97.8	19980921		0	0	0
GHCND:USC00413591	GLEN ROSE 2 W TX US	199.6	32.23333	-97.8	19980922		0	0	0
GHCND:USC00413591	GLEN ROSE 2 W TX US	199.6	32.23333	-97.8	19980923		0	0	0
GHCND:USC00413591	GLEN ROSE 2 W TX US	199.6	32.23333	-97.8	19980924		0	0	0
GHCND:USC00413591	GLEN ROSE 2 W TX US	199.6	32.23333	-97.8	19980925		0	0	0
GHCND:USC00413591	GLEN ROSE 2 W TX US	199.6	32.23333	-97.8	19980926		0	0	0

STATION	STATION_NAME	ELEVATION	LATITUDE	LONGITUDE	DATE	PRCP	SNOW	SNWD
GHCND:USC00413591	GLEN ROSE 2 W TX US	199.6	32.23333	-97.8	19980927	0	0	0
GHCND:USC00413591	GLEN ROSE 2 W TX US	199.6	32.23333	-97.8	19980928	8	0	0
GHCND:USC00413591	GLEN ROSE 2 W TX US	199.6	32.23333	-97.8	19980929	0	0	0
GHCND:USC00413591	GLEN ROSE 2 W TX US	199.6	32.23333	-97.8	19980930	0	0	0
GHCND:USC00413591	GLEN ROSE 2 W TX US	199.6	32.23333	-97.8	19981001	0	0	9999
GHCND:USC00413591	GLEN ROSE 2 W TX US	199.6	32.23333	-97.8	19981002	8	0	9999
GHCND:USC00413591	GLEN ROSE 2 W TX US	199.6	32.23333	-97.8	19981003	386	0	9999
GHCND:USC00413591	GLEN ROSE 2 W TX US	199.6	32.23333	-97.8	19981004	0	0	9999
GHCND:USC00413591	GLEN ROSE 2 W TX US	199.6	32.23333	-97.8	19981005	107	0	9999
GHCND:USC00413591	GLEN ROSE 2 W TX US	199.6	32.23333	-97.8	19981006	185	0	9999
GHCND:USC00413591	GLEN ROSE 2 W TX US	199.6	32.23333	-97.8	19981007	0	0	9999
GHCND:USC00413591	GLEN ROSE 2 W TX US	199.6	32.23333	-97.8	19981008	0	0	9999
GHCND:USC00413591	GLEN ROSE 2 W TX US	199.6	32.23333	-97.8	19981009	0	0	9999
GHCND:USC00413591	GLEN ROSE 2 W TX US	199.6	32.23333	-97.8	19981010	0	0	9999
GHCND:USC00413591	GLEN ROSE 2 W TX US	199.6	32.23333	-97.8	19981011	0	0	9999
GHCND:USC00413591	GLEN ROSE 2 W TX US	199.6	32.23333	-97.8	19981012	0	0	9999
GHCND:USC00413591	GLEN ROSE 2 W TX US	199.6	32.23333	-97.8	19981013	0	0	9999
GHCND:USC00413591	GLEN ROSE 2 W TX US	199.6	32.23333	-97.8	19981014	0	0	9999
GHCND:USC00413591	GLEN ROSE 2 W TX US	199.6	32.23333	-97.8	19981015	0	0	9999
GHCND:USC00413591	GLEN ROSE 2 W TX US	199.6	32.23333	-97.8	19981016	0	0	9999
GHCND:USC00413591	GLEN ROSE 2 W TX US	199.6	32.23333	-97.8	19981017	84	0	9999
GHCND:USC00413591	GLEN ROSE 2 W TX US	199.6	32.23333	-97.8	19981018	0	0	9999
GHCND:USC00413591	GLEN ROSE 2 W TX US	199.6	32.23333	-97.8	19981019	0	0	9999
GHCND:USC00413591	GLEN ROSE 2 W TX US	199.6	32.23333	-97.8	19981020	46	0	9999
GHCND:USC00413591	GLEN ROSE 2 W TX US	199.6	32.23333	-97.8	19981021	76	0	9999
GHCND:USC00413591	GLEN ROSE 2 W TX US	199.6	32.23333	-97.8	19981022	0	0	9999
GHCND:USC00413591	GLEN ROSE 2 W TX US	199.6	32.23333	-97.8	19981023	0	0	9999
GHCND:USC00413591	GLEN ROSE 2 W TX US	199.6	32.23333	-97.8	19981024	0	0	9999
GHCND:USC00413591	GLEN ROSE 2 W TX US	199.6	32.23333	-97.8	19981025	0	0	9999
GHCND:USC00413591	GLEN ROSE 2 W TX US	199.6	32.23333	-97.8	19981026	0	0	9999
GHCND:USC00413591	GLEN ROSE 2 W TX US	199.6	32.23333	-97.8	19981027	0	0	9999
GHCND:USC00413591	GLEN ROSE 2 W TX US	199.6	32.23333	-97.8	19981028	0	0	9999
GHCND:USC00413591	GLEN ROSE 2 W TX US	199.6	32.23333	-97.8	19981029	0	0	9999
GHCND:USC00413591	GLEN ROSE 2 W TX US	199.6	32.23333	-97.8	19981030	0	0	9999
GHCND:USC00413591	GLEN ROSE 2 W TX US	199.6	32.23333	-97.8	19981031	0	0	9999
GHCND:USC00413591	GLEN ROSE 2 W TX US	199.6	32.23333	-97.8	19981101	406	0	0
GHCND:USC00413591	GLEN ROSE 2 W TX US	199.6	32.23333	-97.8	19981102	0	0	0

STATION	STATION_NAME	ELEVATION	LATITUDE	LONGITUDE	DATE	PRCP	SNOW	SNWD
GHCND:USC00413591	GLEN ROSE 2 W TX US	199.6	32.23333	-97.8	19981103	0	0	0
GHCND:USC00413591	GLEN ROSE 2 W TX US	199.6	32.23333	-97.8	19981104	0	0	0
GHCND:USC00413591	GLEN ROSE 2 W TX US	199.6	32.23333	-97.8	19981105	0	0	0
GHCND:USC00413591	GLEN ROSE 2 W TX US	199.6	32.23333	-97.8	19981106	0	0	0
GHCND:USC00413591	GLEN ROSE 2 W TX US	199.6	32.23333	-97.8	19981107	25	0	0
GHCND:USC00413591	GLEN ROSE 2 W TX US	199.6	32.23333	-97.8	19981108	3	0	0
GHCND:USC00413591	GLEN ROSE 2 W TX US	199.6	32.23333	-97.8	19981109	0	0	0
GHCND:USC00413591	GLEN ROSE 2 W TX US	199.6	32.23333	-97.8	19981110	0	0	0
GHCND:USC00413591	GLEN ROSE 2 W TX US	199.6	32.23333	-97.8	19981111	0	0	0
GHCND:USC00413591	GLEN ROSE 2 W TX US	199.6	32.23333	-97.8	19981112	213	0	0
GHCND:USC00413591	GLEN ROSE 2 W TX US	199.6	32.23333	-97.8	19981113	729	0	0
GHCND:USC00413591	GLEN ROSE 2 W TX US	199.6	32.23333	-97.8	19981114	13	0	0
GHCND:USC00413591	GLEN ROSE 2 W TX US	199.6	32.23333	-97.8	19981115	0	0	0
GHCND:USC00413591	GLEN ROSE 2 W TX US	199.6	32.23333	-97.8	19981116	0	0	0
GHCND:USC00413591	GLEN ROSE 2 W TX US	199.6	32.23333	-97.8	19981117	3	0	0
GHCND:USC00413591	GLEN ROSE 2 W TX US	199.6	32.23333	-97.8	19981118	0	0	0
GHCND:USC00413591	GLEN ROSE 2 W TX US	199.6	32.23333	-97.8	19981119	0	0	0
GHCND:USC00413591	GLEN ROSE 2 W TX US	199.6	32.23333	-97.8	19981120	0	0	0
GHCND:USC00413591	GLEN ROSE 2 W TX US	199.6	32.23333	-97.8	19981121	0	0	0
GHCND:USC00413591	GLEN ROSE 2 W TX US	199.6	32.23333	-97.8	19981122	0	0	0
GHCND:USC00413591	GLEN ROSE 2 W TX US	199.6	32.23333	-97.8	19981123	0	0	0
GHCND:USC00413591	GLEN ROSE 2 W TX US	199.6	32.23333	-97.8	19981124	0	0	0
GHCND:USC00413591	GLEN ROSE 2 W TX US	199.6	32.23333	-97.8	19981125	0	0	0
GHCND:USC00413591	GLEN ROSE 2 W TX US	199.6	32.23333	-97.8	19981126	0	0	0
GHCND:USC00413591	GLEN ROSE 2 W TX US	199.6	32.23333	-97.8	19981127	0	0	0
GHCND:USC00413591	GLEN ROSE 2 W TX US	199.6	32.23333	-97.8	19981128	0	0	0
GHCND:USC00413591	GLEN ROSE 2 W TX US	199.6	32.23333	-97.8	19981129	0	0	0
GHCND:USC00413591	GLEN ROSE 2 W TX US	199.6	32.23333	-97.8	19981130	66	0	0
GHCND:USC00413591	GLEN ROSE 2 W TX US	199.6	32.23333	-97.8	19981201	3	0	0
GHCND:USC00413591	GLEN ROSE 2 W TX US	199.6	32.23333	-97.8	19981202	0	0	0
GHCND:USC00413591	GLEN ROSE 2 W TX US	199.6	32.23333	-97.8	19981203	3	0	0
GHCND:USC00413591	GLEN ROSE 2 W TX US	199.6	32.23333	-97.8	19981204	43	0	0
GHCND:USC00413591	GLEN ROSE 2 W TX US	199.6	32.23333	-97.8	19981205	0	0	0
GHCND:USC00413591	GLEN ROSE 2 W TX US	199.6	32.23333	-97.8	19981206	0	0	0
GHCND:USC00413591	GLEN ROSE 2 W TX US	199.6	32.23333	-97.8	19981207	58	0	0
GHCND:USC00413591	GLEN ROSE 2 W TX US	199.6	32.23333	-97.8	19981208	18	0	0
GHCND:USC00413591	GLEN ROSE 2 W TX US	199.6	32.23333	-97.8	19981209	3	0	0

STATION	STATION_NAME	ELEVATION	LATITUDE	LONGITUDE	DATE	PRCP	SNOW	SNWD
GHCND:USC00413591	GLEN ROSE 2 W TX US	199.6	32.23333	-97.8	19981210		221	0
GHCND:USC00413591	GLEN ROSE 2 W TX US	199.6	32.23333	-97.8	19981211		74	0
GHCND:USC00413591	GLEN ROSE 2 W TX US	199.6	32.23333	-97.8	19981212		69	0
GHCND:USC00413591	GLEN ROSE 2 W TX US	199.6	32.23333	-97.8	19981213		0	0
GHCND:USC00413591	GLEN ROSE 2 W TX US	199.6	32.23333	-97.8	19981214		0	0
GHCND:USC00413591	GLEN ROSE 2 W TX US	199.6	32.23333	-97.8	19981215		0	0
GHCND:USC00413591	GLEN ROSE 2 W TX US	199.6	32.23333	-97.8	19981216		0	0
GHCND:USC00413591	GLEN ROSE 2 W TX US	199.6	32.23333	-97.8	19981217		0	0
GHCND:USC00413591	GLEN ROSE 2 W TX US	199.6	32.23333	-97.8	19981218		69	0
GHCND:USC00413591	GLEN ROSE 2 W TX US	199.6	32.23333	-97.8	19981219		5	0
GHCND:USC00413591	GLEN ROSE 2 W TX US	199.6	32.23333	-97.8	19981220		8	0
GHCND:USC00413591	GLEN ROSE 2 W TX US	199.6	32.23333	-97.8	19981221		13	9999
GHCND:USC00413591	GLEN ROSE 2 W TX US	199.6	32.23333	-97.8	19981222		0	0
GHCND:USC00413591	GLEN ROSE 2 W TX US	199.6	32.23333	-97.8	19981223		15	9999
GHCND:USC00413591	GLEN ROSE 2 W TX US	199.6	32.23333	-97.8	19981224		0	0
GHCND:USC00413591	GLEN ROSE 2 W TX US	199.6	32.23333	-97.8	19981225		0	0
GHCND:USC00413591	GLEN ROSE 2 W TX US	199.6	32.23333	-97.8	19981226		0	0
GHCND:USC00413591	GLEN ROSE 2 W TX US	199.6	32.23333	-97.8	19981227		0	0
GHCND:USC00413591	GLEN ROSE 2 W TX US	199.6	32.23333	-97.8	19981228		0	0
GHCND:USC00413591	GLEN ROSE 2 W TX US	199.6	32.23333	-97.8	19981229		0	0
GHCND:USC00413591	GLEN ROSE 2 W TX US	199.6	32.23333	-97.8	19981230		0	0
GHCND:USC00413591	GLEN ROSE 2 W TX US	199.6	32.23333	-97.8	19981231		0	0
GHCND:USC00413591	GLEN ROSE 2 W TX US	199.6	32.23333	-97.8	19990101		0	0
GHCND:USC00413591	GLEN ROSE 2 W TX US	199.6	32.23333	-97.8	19990102		0	0
GHCND:USC00413591	GLEN ROSE 2 W TX US	199.6	32.23333	-97.8	19990103		0	0
GHCND:USC00413591	GLEN ROSE 2 W TX US	199.6	32.23333	-97.8	19990104		0	0
GHCND:USC00413591	GLEN ROSE 2 W TX US	199.6	32.23333	-97.8	19990105		0	0
GHCND:USC00413591	GLEN ROSE 2 W TX US	199.6	32.23333	-97.8	19990106		0	0
GHCND:USC00413591	GLEN ROSE 2 W TX US	199.6	32.23333	-97.8	19990107		0	0
GHCND:USC00413591	GLEN ROSE 2 W TX US	199.6	32.23333	-97.8	19990108		0	0
GHCND:USC00413591	GLEN ROSE 2 W TX US	199.6	32.23333	-97.8	19990109		0	0
GHCND:USC00413591	GLEN ROSE 2 W TX US	199.6	32.23333	-97.8	19990110		0	0
GHCND:USC00413591	GLEN ROSE 2 W TX US	199.6	32.23333	-97.8	19990111		0	0
GHCND:USC00413591	GLEN ROSE 2 W TX US	199.6	32.23333	-97.8	19990112		0	0
GHCND:USC00413591	GLEN ROSE 2 W TX US	199.6	32.23333	-97.8	19990113		0	0
GHCND:USC00413591	GLEN ROSE 2 W TX US	199.6	32.23333	-97.8	19990114		0	0
GHCND:USC00413591	GLEN ROSE 2 W TX US	199.6	32.23333	-97.8	19990115		0	0



STATION	STATION_NAME	ELEVATION	LATITUDE	LONGITUDE	DATE	PRCP	SNOW	SNWD
GHCND:USC00413591	GLEN ROSE 2 W TX US	199.6	32.23333	-97.8	19990116	0	0	0
GHCND:USC00413591	GLEN ROSE 2 W TX US	199.6	32.23333	-97.8	19990117	0	0	0
GHCND:USC00413591	GLEN ROSE 2 W TX US	199.6	32.23333	-97.8	19990118	0	0	0
GHCND:USC00413591	GLEN ROSE 2 W TX US	199.6	32.23333	-97.8	19990119	0	0	0
GHCND:USC00413591	GLEN ROSE 2 W TX US	199.6	32.23333	-97.8	19990120	0	0	0
GHCND:USC00413591	GLEN ROSE 2 W TX US	199.6	32.23333	-97.8	19990121	0	0	0
GHCND:USC00413591	GLEN ROSE 2 W TX US	199.6	32.23333	-97.8	19990122	0	0	0
GHCND:USC00413591	GLEN ROSE 2 W TX US	199.6	32.23333	-97.8	19990123	0	0	0
GHCND:USC00413591	GLEN ROSE 2 W TX US	199.6	32.23333	-97.8	19990124	0	0	0
GHCND:USC00413591	GLEN ROSE 2 W TX US	199.6	32.23333	-97.8	19990125	0	0	0
GHCND:USC00413591	GLEN ROSE 2 W TX US	199.6	32.23333	-97.8	19990126	0	0	0
GHCND:USC00413591	GLEN ROSE 2 W TX US	199.6	32.23333	-97.8	19990127	0	0	0
GHCND:USC00413591	GLEN ROSE 2 W TX US	199.6	32.23333	-97.8	19990128	0	0	0
GHCND:USC00413591	GLEN ROSE 2 W TX US	199.6	32.23333	-97.8	19990129	279	0	0
GHCND:USC00413591	GLEN ROSE 2 W TX US	199.6	32.23333	-97.8	19990130	3	0	0
GHCND:USC00413591	GLEN ROSE 2 W TX US	199.6	32.23333	-97.8	19990131	0	0	0
GHCND:USC00413591	GLEN ROSE 2 W TX US	199.6	32.23333	-97.8	19990201	0	0	0
GHCND:USC00413591	GLEN ROSE 2 W TX US	199.6	32.23333	-97.8	19990202	0	0	0
GHCND:USC00413591	GLEN ROSE 2 W TX US	199.6	32.23333	-97.8	19990203	0	0	0
GHCND:USC00413591	GLEN ROSE 2 W TX US	199.6	32.23333	-97.8	19990204	0	0	0
GHCND:USC00413591	GLEN ROSE 2 W TX US	199.6	32.23333	-97.8	19990205	0	0	0
GHCND:USC00413591	GLEN ROSE 2 W TX US	199.6	32.23333	-97.8	19990206	0	0	0
GHCND:USC00413591	GLEN ROSE 2 W TX US	199.6	32.23333	-97.8	19990207	8	0	0
GHCND:USC00413591	GLEN ROSE 2 W TX US	199.6	32.23333	-97.8	19990208	0	0	0
GHCND:USC00413591	GLEN ROSE 2 W TX US	199.6	32.23333	-97.8	19990209	0	0	0
GHCND:USC00413591	GLEN ROSE 2 W TX US	199.6	32.23333	-97.8	19990210	0	0	0
GHCND:USC00413591	GLEN ROSE 2 W TX US	199.6	32.23333	-97.8	19990211	0	0	0
GHCND:USC00413591	GLEN ROSE 2 W TX US	199.6	32.23333	-97.8	19990212	0	0	0
GHCND:USC00413591	GLEN ROSE 2 W TX US	199.6	32.23333	-97.8	19990213	0	0	0
GHCND:USC00413591	GLEN ROSE 2 W TX US	199.6	32.23333	-97.8	19990214	0	0	0
GHCND:USC00413591	GLEN ROSE 2 W TX US	199.6	32.23333	-97.8	19990215	0	0	0
GHCND:USC00413591	GLEN ROSE 2 W TX US	199.6	32.23333	-97.8	19990216	0	0	0
GHCND:USC00413591	GLEN ROSE 2 W TX US	199.6	32.23333	-97.8	19990217	0	0	0
GHCND:USC00413591	GLEN ROSE 2 W TX US	199.6	32.23333	-97.8	19990218	0	0	0
GHCND:USC00413591	GLEN ROSE 2 W TX US	199.6	32.23333	-97.8	19990219	0	0	0
GHCND:USC00413591	GLEN ROSE 2 W TX US	199.6	32.23333	-97.8	19990220	0	0	0
GHCND:USC00413591	GLEN ROSE 2 W TX US	199.6	32.23333	-97.8	19990221	0	0	0

STATION	STATION_NAME	ELEVATION	LATITUDE	LONGITUDE	DATE	PRCP	SNOW	SNWD
GHCND:USC00413591	GLEN ROSE 2 W TX US	199.6	32.23333	-97.8	19990222	0	0	0
GHCND:USC00413591	GLEN ROSE 2 W TX US	199.6	32.23333	-97.8	19990223	0	0	0
GHCND:USC00413591	GLEN ROSE 2 W TX US	199.6	32.23333	-97.8	19990224	0	0	0
GHCND:USC00413591	GLEN ROSE 2 W TX US	199.6	32.23333	-97.8	19990225	0	0	0
GHCND:USC00413591	GLEN ROSE 2 W TX US	199.6	32.23333	-97.8	19990226	0	0	0
GHCND:USC00413591	GLEN ROSE 2 W TX US	199.6	32.23333	-97.8	19990227	0	0	0
GHCND:USC00413591	GLEN ROSE 2 W TX US	199.6	32.23333	-97.8	19990228	0	0	0
GHCND:USC00413591	GLEN ROSE 2 W TX US	199.6	32.23333	-97.8	19990301	0	0	0
GHCND:USC00413591	GLEN ROSE 2 W TX US	199.6	32.23333	-97.8	19990302	0	0	0
GHCND:USC00413591	GLEN ROSE 2 W TX US	199.6	32.23333	-97.8	19990303	0	0	0
GHCND:USC00413591	GLEN ROSE 2 W TX US	199.6	32.23333	-97.8	19990304	0	0	0
GHCND:USC00413591	GLEN ROSE 2 W TX US	199.6	32.23333	-97.8	19990305	0	0	0
GHCND:USC00413591	GLEN ROSE 2 W TX US	199.6	32.23333	-97.8	19990306	0	0	0
GHCND:USC00413591	GLEN ROSE 2 W TX US	199.6	32.23333	-97.8	19990307	5	0	0
GHCND:USC00413591	GLEN ROSE 2 W TX US	199.6	32.23333	-97.8	19990308	130	0	0
GHCND:USC00413591	GLEN ROSE 2 W TX US	199.6	32.23333	-97.8	19990309	0	0	0
GHCND:USC00413591	GLEN ROSE 2 W TX US	199.6	32.23333	-97.8	19990310	0	0	0
GHCND:USC00413591	GLEN ROSE 2 W TX US	199.6	32.23333	-97.8	19990311	5	0	0
GHCND:USC00413591	GLEN ROSE 2 W TX US	199.6	32.23333	-97.8	19990312	30	0	0
GHCND:USC00413591	GLEN ROSE 2 W TX US	199.6	32.23333	-97.8	19990313	3	0	0
GHCND:USC00413591	GLEN ROSE 2 W TX US	199.6	32.23333	-97.8	19990314	0	0	0
GHCND:USC00413591	GLEN ROSE 2 W TX US	199.6	32.23333	-97.8	19990315	0	0	0
GHCND:USC00413591	GLEN ROSE 2 W TX US	199.6	32.23333	-97.8	19990316	0	0	0
GHCND:USC00413591	GLEN ROSE 2 W TX US	199.6	32.23333	-97.8	19990317	0	0	0
GHCND:USC00413591	GLEN ROSE 2 W TX US	199.6	32.23333	-97.8	19990318	231	0	0
GHCND:USC00413591	GLEN ROSE 2 W TX US	199.6	32.23333	-97.8	19990319	51	0	0
GHCND:USC00413591	GLEN ROSE 2 W TX US	199.6	32.23333	-97.8	19990320	0	0	0
GHCND:USC00413591	GLEN ROSE 2 W TX US	199.6	32.23333	-97.8	19990321	0	0	0
GHCND:USC00413591	GLEN ROSE 2 W TX US	199.6	32.23333	-97.8	19990322	0	0	0
GHCND:USC00413591	GLEN ROSE 2 W TX US	199.6	32.23333	-97.8	19990323	0	0	0
GHCND:USC00413591	GLEN ROSE 2 W TX US	199.6	32.23333	-97.8	19990324	0	0	0
GHCND:USC00413591	GLEN ROSE 2 W TX US	199.6	32.23333	-97.8	19990325	0	0	0
GHCND:USC00413591	GLEN ROSE 2 W TX US	199.6	32.23333	-97.8	19990326	0	0	0
GHCND:USC00413591	GLEN ROSE 2 W TX US	199.6	32.23333	-97.8	19990327	23	0	0
GHCND:USC00413591	GLEN ROSE 2 W TX US	199.6	32.23333	-97.8	19990328	43	0	0
GHCND:USC00413591	GLEN ROSE 2 W TX US	199.6	32.23333	-97.8	19990329	0	0	0
GHCND:USC00413591	GLEN ROSE 2 W TX US	199.6	32.23333	-97.8	19990330	0	0	0

STATION	STATION_NAME	ELEVATION	LATITUDE	LONGITUDE	DATE	PRCP	SNOW	SNWD	
GHCND:USC00413591	GLEN ROSE 2 W TX US	199.6	32.23333	-97.8	19990331		0	0	0
GHCND:USC00413591	GLEN ROSE 2 W TX US	199.6	32.23333	-97.8	19990401		0	0	0
GHCND:USC00413591	GLEN ROSE 2 W TX US	199.6	32.23333	-97.8	19990402		0	0	0
GHCND:USC00413591	GLEN ROSE 2 W TX US	199.6	32.23333	-97.8	19990403		0	0	0
GHCND:USC00413591	GLEN ROSE 2 W TX US	199.6	32.23333	-97.8	19990404		0	0	0
GHCND:USC00413591	GLEN ROSE 2 W TX US	199.6	32.23333	-97.8	19990405		0	0	0
GHCND:USC00413591	GLEN ROSE 2 W TX US	199.6	32.23333	-97.8	19990406		0	0	0
GHCND:USC00413591	GLEN ROSE 2 W TX US	199.6	32.23333	-97.8	19990407		0	0	0
GHCND:USC00413591	GLEN ROSE 2 W TX US	199.6	32.23333	-97.8	19990408		0	0	0
GHCND:USC00413591	GLEN ROSE 2 W TX US	199.6	32.23333	-97.8	19990409		0	0	0
GHCND:USC00413591	GLEN ROSE 2 W TX US	199.6	32.23333	-97.8	19990410		0	0	0
GHCND:USC00413591	GLEN ROSE 2 W TX US	199.6	32.23333	-97.8	19990411		0	0	0
GHCND:USC00413591	GLEN ROSE 2 W TX US	199.6	32.23333	-97.8	19990412		0	0	0
GHCND:USC00413591	GLEN ROSE 2 W TX US	199.6	32.23333	-97.8	19990413		0	0	0
GHCND:USC00413591	GLEN ROSE 2 W TX US	199.6	32.23333	-97.8	19990414		58	0	0
GHCND:USC00413591	GLEN ROSE 2 W TX US	199.6	32.23333	-97.8	19990415		0	0	0
GHCND:USC00413591	GLEN ROSE 2 W TX US	199.6	32.23333	-97.8	19990416		0	0	0
GHCND:USC00413591	GLEN ROSE 2 W TX US	199.6	32.23333	-97.8	19990417		0	0	0
GHCND:USC00413591	GLEN ROSE 2 W TX US	199.6	32.23333	-97.8	19990418		0	0	0
GHCND:USC00413591	GLEN ROSE 2 W TX US	199.6	32.23333	-97.8	19990419		0	0	0
GHCND:USC00413591	GLEN ROSE 2 W TX US	199.6	32.23333	-97.8	19990420		0	0	0
GHCND:USC00413591	GLEN ROSE 2 W TX US	199.6	32.23333	-97.8	19990421		0	0	0
GHCND:USC00413591	GLEN ROSE 2 W TX US	199.6	32.23333	-97.8	19990422		0	0	0
GHCND:USC00413591	GLEN ROSE 2 W TX US	199.6	32.23333	-97.8	19990423		0	0	0
GHCND:USC00413591	GLEN ROSE 2 W TX US	199.6	32.23333	-97.8	19990424		0	0	0
GHCND:USC00413591	GLEN ROSE 2 W TX US	199.6	32.23333	-97.8	19990425		5	0	0
GHCND:USC00413591	GLEN ROSE 2 W TX US	199.6	32.23333	-97.8	19990426		203	0	0
GHCND:USC00413591	GLEN ROSE 2 W TX US	199.6	32.23333	-97.8	19990427		0	0	0
GHCND:USC00413591	GLEN ROSE 2 W TX US	199.6	32.23333	-97.8	19990428		0	0	0
GHCND:USC00413591	GLEN ROSE 2 W TX US	199.6	32.23333	-97.8	19990429		0	0	0
GHCND:USC00413591	GLEN ROSE 2 W TX US	199.6	32.23333	-97.8	19990430		0	0	0
GHCND:USC00413591	GLEN ROSE 2 W TX US	199.6	32.23333	-97.8	19990501		38	0	0
GHCND:USC00413591	GLEN ROSE 2 W TX US	199.6	32.23333	-97.8	19990502		102	0	0
GHCND:USC00413591	GLEN ROSE 2 W TX US	199.6	32.23333	-97.8	19990503		0	0	0
GHCND:USC00413591	GLEN ROSE 2 W TX US	199.6	32.23333	-97.8	19990504		23	0	0
GHCND:USC00413591	GLEN ROSE 2 W TX US	199.6	32.23333	-97.8	19990505		0	0	0
GHCND:USC00413591	GLEN ROSE 2 W TX US	199.6	32.23333	-97.8	19990506		0	0	0

STATION	STATION_NAME	ELEVATION	LATITUDE	LONGITUDE	DATE	PRCP	SNOW	SNWD
GHCND:USC00413591	GLEN ROSE 2 W TX US	199.6	32.23333	-97.8	19990507		0	0
GHCND:USC00413591	GLEN ROSE 2 W TX US	199.6	32.23333	-97.8	19990508		0	0
GHCND:USC00413591	GLEN ROSE 2 W TX US	199.6	32.23333	-97.8	19990509		0	0
GHCND:USC00413591	GLEN ROSE 2 W TX US	199.6	32.23333	-97.8	19990510		198	0
GHCND:USC00413591	GLEN ROSE 2 W TX US	199.6	32.23333	-97.8	19990511		0	0
GHCND:USC00413591	GLEN ROSE 2 W TX US	199.6	32.23333	-97.8	19990512		0	0
GHCND:USC00413591	GLEN ROSE 2 W TX US	199.6	32.23333	-97.8	19990513		13	0
GHCND:USC00413591	GLEN ROSE 2 W TX US	199.6	32.23333	-97.8	19990514		0	0
GHCND:USC00413591	GLEN ROSE 2 W TX US	199.6	32.23333	-97.8	19990515		0	0
GHCND:USC00413591	GLEN ROSE 2 W TX US	199.6	32.23333	-97.8	19990516		0	0
GHCND:USC00413591	GLEN ROSE 2 W TX US	199.6	32.23333	-97.8	19990517		8	0
GHCND:USC00413591	GLEN ROSE 2 W TX US	199.6	32.23333	-97.8	19990518		0	0
GHCND:USC00413591	GLEN ROSE 2 W TX US	199.6	32.23333	-97.8	19990519		0	0
GHCND:USC00413591	GLEN ROSE 2 W TX US	199.6	32.23333	-97.8	19990520		0	0
GHCND:USC00413591	GLEN ROSE 2 W TX US	199.6	32.23333	-97.8	19990521		0	0
GHCND:USC00413591	GLEN ROSE 2 W TX US	199.6	32.23333	-97.8	19990522		0	0
GHCND:USC00413591	GLEN ROSE 2 W TX US	199.6	32.23333	-97.8	19990523		0	0
GHCND:USC00413591	GLEN ROSE 2 W TX US	199.6	32.23333	-97.8	19990524		0	0
GHCND:USC00413591	GLEN ROSE 2 W TX US	199.6	32.23333	-97.8	19990525		0	0
GHCND:USC00413591	GLEN ROSE 2 W TX US	199.6	32.23333	-97.8	19990526		239	0
GHCND:USC00413591	GLEN ROSE 2 W TX US	199.6	32.23333	-97.8	19990527		28	0
GHCND:USC00413591	GLEN ROSE 2 W TX US	199.6	32.23333	-97.8	19990528		122	0
GHCND:USC00413591	GLEN ROSE 2 W TX US	199.6	32.23333	-97.8	19990529		0	0
GHCND:USC00413591	GLEN ROSE 2 W TX US	199.6	32.23333	-97.8	19990530		0	0
GHCND:USC00413591	GLEN ROSE 2 W TX US	199.6	32.23333	-97.8	19990531		0	0
GHCND:USC00413591	GLEN ROSE 2 W TX US	199.6	32.23333	-97.8	19990601		0	0
GHCND:USC00413591	GLEN ROSE 2 W TX US	199.6	32.23333	-97.8	19990602		434	0
GHCND:USC00413591	GLEN ROSE 2 W TX US	199.6	32.23333	-97.8	19990603		0	0
GHCND:USC00413591	GLEN ROSE 2 W TX US	199.6	32.23333	-97.8	19990604		0	0
GHCND:USC00413591	GLEN ROSE 2 W TX US	199.6	32.23333	-97.8	19990605		0	0
GHCND:USC00413591	GLEN ROSE 2 W TX US	199.6	32.23333	-97.8	19990606		0	0
GHCND:USC00413591	GLEN ROSE 2 W TX US	199.6	32.23333	-97.8	19990607		0	0
GHCND:USC00413591	GLEN ROSE 2 W TX US	199.6	32.23333	-97.8	19990608		0	0
GHCND:USC00413591	GLEN ROSE 2 W TX US	199.6	32.23333	-97.8	19990609		0	0
GHCND:USC00413591	GLEN ROSE 2 W TX US	199.6	32.23333	-97.8	19990610		0	0
GHCND:USC00413591	GLEN ROSE 2 W TX US	199.6	32.23333	-97.8	19990611		74	0
GHCND:USC00413591	GLEN ROSE 2 W TX US	199.6	32.23333	-97.8	19990612		30	0

STATION	STATION_NAME	ELEVATION	LATITUDE	LONGITUDE	DATE	PRCP	SNOW	SNWD
GHCND:USC00413591	GLEN ROSE 2 W TX US	199.6	32.23333	-97.8	19990613		0	0
GHCND:USC00413591	GLEN ROSE 2 W TX US	199.6	32.23333	-97.8	19990614		0	0
GHCND:USC00413591	GLEN ROSE 2 W TX US	199.6	32.23333	-97.8	19990615		0	0
GHCND:USC00413591	GLEN ROSE 2 W TX US	199.6	32.23333	-97.8	19990616	249	0	0
GHCND:USC00413591	GLEN ROSE 2 W TX US	199.6	32.23333	-97.8	19990617		0	0
GHCND:USC00413591	GLEN ROSE 2 W TX US	199.6	32.23333	-97.8	19990618		0	0
GHCND:USC00413591	GLEN ROSE 2 W TX US	199.6	32.23333	-97.8	19990619		0	0
GHCND:USC00413591	GLEN ROSE 2 W TX US	199.6	32.23333	-97.8	19990620		0	0
GHCND:USC00413591	GLEN ROSE 2 W TX US	199.6	32.23333	-97.8	19990621	15	0	0
GHCND:USC00413591	GLEN ROSE 2 W TX US	199.6	32.23333	-97.8	19990622	56	0	0
GHCND:USC00413591	GLEN ROSE 2 W TX US	199.6	32.23333	-97.8	19990623		0	0
GHCND:USC00413591	GLEN ROSE 2 W TX US	199.6	32.23333	-97.8	19990624	10	0	0
GHCND:USC00413591	GLEN ROSE 2 W TX US	199.6	32.23333	-97.8	19990625	183	0	0
GHCND:USC00413591	GLEN ROSE 2 W TX US	199.6	32.23333	-97.8	19990626		0	0
GHCND:USC00413591	GLEN ROSE 2 W TX US	199.6	32.23333	-97.8	19990627		0	0
GHCND:USC00413591	GLEN ROSE 2 W TX US	199.6	32.23333	-97.8	19990628		0	0
GHCND:USC00413591	GLEN ROSE 2 W TX US	199.6	32.23333	-97.8	19990629		0	0
GHCND:USC00413591	GLEN ROSE 2 W TX US	199.6	32.23333	-97.8	19990630		0	0
GHCND:USC00413591	GLEN ROSE 2 W TX US	199.6	32.23333	-97.8	19990701		0	0
GHCND:USC00413591	GLEN ROSE 2 W TX US	199.6	32.23333	-97.8	19990702		0	0
GHCND:USC00413591	GLEN ROSE 2 W TX US	199.6	32.23333	-97.8	19990703		0	0
GHCND:USC00413591	GLEN ROSE 2 W TX US	199.6	32.23333	-97.8	19990704		0	0
GHCND:USC00413591	GLEN ROSE 2 W TX US	199.6	32.23333	-97.8	19990705		0	0
GHCND:USC00413591	GLEN ROSE 2 W TX US	199.6	32.23333	-97.8	19990706	23	0	0
GHCND:USC00413591	GLEN ROSE 2 W TX US	199.6	32.23333	-97.8	19990707		0	0
GHCND:USC00413591	GLEN ROSE 2 W TX US	199.6	32.23333	-97.8	19990708		0	0
GHCND:USC00413591	GLEN ROSE 2 W TX US	199.6	32.23333	-97.8	19990709		0	0
GHCND:USC00413591	GLEN ROSE 2 W TX US	199.6	32.23333	-97.8	19990710	56	0	0
GHCND:USC00413591	GLEN ROSE 2 W TX US	199.6	32.23333	-97.8	19990711	28	0	0
GHCND:USC00413591	GLEN ROSE 2 W TX US	199.6	32.23333	-97.8	19990712		0	0
GHCND:USC00413591	GLEN ROSE 2 W TX US	199.6	32.23333	-97.8	19990713		0	0
GHCND:USC00413591	GLEN ROSE 2 W TX US	199.6	32.23333	-97.8	19990714		0	0
GHCND:USC00413591	GLEN ROSE 2 W TX US	199.6	32.23333	-97.8	19990715		0	0
GHCND:USC00413591	GLEN ROSE 2 W TX US	199.6	32.23333	-97.8	19990716		0	0
GHCND:USC00413591	GLEN ROSE 2 W TX US	199.6	32.23333	-97.8	19990717		0	0
GHCND:USC00413591	GLEN ROSE 2 W TX US	199.6	32.23333	-97.8	19990718		0	0
GHCND:USC00413591	GLEN ROSE 2 W TX US	199.6	32.23333	-97.8	19990719		0	0

STATION	STATION_NAME	ELEVATION	LATITUDE	LONGITUDE	DATE	PRCP	SNOW	SNWD	
GHCND:USC00413591	GLEN ROSE 2 W TX US	199.6	32.23333	-97.8	19990720		20	0	0
GHCND:USC00413591	GLEN ROSE 2 W TX US	199.6	32.23333	-97.8	19990721		33	0	0
GHCND:USC00413591	GLEN ROSE 2 W TX US	199.6	32.23333	-97.8	19990722		0	0	0
GHCND:USC00413591	GLEN ROSE 2 W TX US	199.6	32.23333	-97.8	19990723		0	0	0
GHCND:USC00413591	GLEN ROSE 2 W TX US	199.6	32.23333	-97.8	19990724		0	0	0
GHCND:USC00413591	GLEN ROSE 2 W TX US	199.6	32.23333	-97.8	19990725		0	0	0
GHCND:USC00413591	GLEN ROSE 2 W TX US	199.6	32.23333	-97.8	19990726		0	0	0
GHCND:USC00413591	GLEN ROSE 2 W TX US	199.6	32.23333	-97.8	19990727		0	0	0
GHCND:USC00413591	GLEN ROSE 2 W TX US	199.6	32.23333	-97.8	19990728		0	0	0
GHCND:USC00413591	GLEN ROSE 2 W TX US	199.6	32.23333	-97.8	19990729		0	0	0
GHCND:USC00413591	GLEN ROSE 2 W TX US	199.6	32.23333	-97.8	19990730		0	0	0
GHCND:USC00413591	GLEN ROSE 2 W TX US	199.6	32.23333	-97.8	19990731		0	0	0
GHCND:USC00413591	GLEN ROSE 2 W TX US	199.6	32.23333	-97.8	19990801		0	0	0
GHCND:USC00413591	GLEN ROSE 2 W TX US	199.6	32.23333	-97.8	19990802		0	0	0
GHCND:USC00413591	GLEN ROSE 2 W TX US	199.6	32.23333	-97.8	19990803		0	0	0
GHCND:USC00413591	GLEN ROSE 2 W TX US	199.6	32.23333	-97.8	19990804		0	0	0
GHCND:USC00413591	GLEN ROSE 2 W TX US	199.6	32.23333	-97.8	19990805		0	0	0
GHCND:USC00413591	GLEN ROSE 2 W TX US	199.6	32.23333	-97.8	19990806		0	0	0
GHCND:USC00413591	GLEN ROSE 2 W TX US	199.6	32.23333	-97.8	19990807		0	0	0
GHCND:USC00413591	GLEN ROSE 2 W TX US	199.6	32.23333	-97.8	19990808		0	0	0
GHCND:USC00413591	GLEN ROSE 2 W TX US	199.6	32.23333	-97.8	19990809		0	0	0
GHCND:USC00413591	GLEN ROSE 2 W TX US	199.6	32.23333	-97.8	19990810		0	0	0
GHCND:USC00413591	GLEN ROSE 2 W TX US	199.6	32.23333	-97.8	19990811		0	0	0
GHCND:USC00413591	GLEN ROSE 2 W TX US	199.6	32.23333	-97.8	19990812		0	0	0
GHCND:USC00413591	GLEN ROSE 2 W TX US	199.6	32.23333	-97.8	19990813		33	0	0
GHCND:USC00413591	GLEN ROSE 2 W TX US	199.6	32.23333	-97.8	19990814		0	0	0
GHCND:USC00413591	GLEN ROSE 2 W TX US	199.6	32.23333	-97.8	19990815		0	0	0
GHCND:USC00413591	GLEN ROSE 2 W TX US	199.6	32.23333	-97.8	19990816		0	0	0
GHCND:USC00413591	GLEN ROSE 2 W TX US	199.6	32.23333	-97.8	19990817		0	0	0
GHCND:USC00413591	GLEN ROSE 2 W TX US	199.6	32.23333	-97.8	19990818		0	0	0
GHCND:USC00413591	GLEN ROSE 2 W TX US	199.6	32.23333	-97.8	19990819		0	0	0
GHCND:USC00413591	GLEN ROSE 2 W TX US	199.6	32.23333	-97.8	19990820		0	0	0
GHCND:USC00413591	GLEN ROSE 2 W TX US	199.6	32.23333	-97.8	19990821		0	0	0
GHCND:USC00413591	GLEN ROSE 2 W TX US	199.6	32.23333	-97.8	19990822		0	0	0
GHCND:USC00413591	GLEN ROSE 2 W TX US	199.6	32.23333	-97.8	19990823		0	0	0
GHCND:USC00413591	GLEN ROSE 2 W TX US	199.6	32.23333	-97.8	19990824		0	0	0
GHCND:USC00413591	GLEN ROSE 2 W TX US	199.6	32.23333	-97.8	19990825		0	0	0

STATION	STATION_NAME	ELEVATION	LATITUDE	LONGITUDE	DATE	PRCP	SNOW	SNWD
GHCND:USC00413591	GLEN ROSE 2 W TX US	199.6	32.23333	-97.8	19990826	0	0	0
GHCND:USC00413591	GLEN ROSE 2 W TX US	199.6	32.23333	-97.8	19990827	0	0	0
GHCND:USC00413591	GLEN ROSE 2 W TX US	199.6	32.23333	-97.8	19990828	0	0	0
GHCND:USC00413591	GLEN ROSE 2 W TX US	199.6	32.23333	-97.8	19990829	0	0	0
GHCND:USC00413591	GLEN ROSE 2 W TX US	199.6	32.23333	-97.8	19990830	0	0	0
GHCND:USC00413591	GLEN ROSE 2 W TX US	199.6	32.23333	-97.8	19990831	0	0	0
GHCND:USC00413591	GLEN ROSE 2 W TX US	199.6	32.23333	-97.8	19990901	0	0	0
GHCND:USC00413591	GLEN ROSE 2 W TX US	199.6	32.23333	-97.8	19990902	0	0	0
GHCND:USC00413591	GLEN ROSE 2 W TX US	199.6	32.23333	-97.8	19990903	0	0	0
GHCND:USC00413591	GLEN ROSE 2 W TX US	199.6	32.23333	-97.8	19990904	0	0	0
GHCND:USC00413591	GLEN ROSE 2 W TX US	199.6	32.23333	-97.8	19990905	0	0	0
GHCND:USC00413591	GLEN ROSE 2 W TX US	199.6	32.23333	-97.8	19990906	119	0	0
GHCND:USC00413591	GLEN ROSE 2 W TX US	199.6	32.23333	-97.8	19990907	0	0	0
GHCND:USC00413591	GLEN ROSE 2 W TX US	199.6	32.23333	-97.8	19990908	0	0	0
GHCND:USC00413591	GLEN ROSE 2 W TX US	199.6	32.23333	-97.8	19990909	28	0	0
GHCND:USC00413591	GLEN ROSE 2 W TX US	199.6	32.23333	-97.8	19990910	0	0	0
GHCND:USC00413591	GLEN ROSE 2 W TX US	199.6	32.23333	-97.8	19990911	0	0	0
GHCND:USC00413591	GLEN ROSE 2 W TX US	199.6	32.23333	-97.8	19990912	0	0	0
GHCND:USC00413591	GLEN ROSE 2 W TX US	199.6	32.23333	-97.8	19990913	91	0	0
GHCND:USC00413591	GLEN ROSE 2 W TX US	199.6	32.23333	-97.8	19990914	0	0	0
GHCND:USC00413591	GLEN ROSE 2 W TX US	199.6	32.23333	-97.8	19990915	0	0	0
GHCND:USC00413591	GLEN ROSE 2 W TX US	199.6	32.23333	-97.8	19990916	0	0	0
GHCND:USC00413591	GLEN ROSE 2 W TX US	199.6	32.23333	-97.8	19990917	0	0	0
GHCND:USC00413591	GLEN ROSE 2 W TX US	199.6	32.23333	-97.8	19990918	0	0	0
GHCND:USC00413591	GLEN ROSE 2 W TX US	199.6	32.23333	-97.8	19990919	0	0	0
GHCND:USC00413591	GLEN ROSE 2 W TX US	199.6	32.23333	-97.8	19990920	0	0	0
GHCND:USC00413591	GLEN ROSE 2 W TX US	199.6	32.23333	-97.8	19990921	0	0	0
GHCND:USC00413591	GLEN ROSE 2 W TX US	199.6	32.23333	-97.8	19990922	0	0	0
GHCND:USC00413591	GLEN ROSE 2 W TX US	199.6	32.23333	-97.8	19990923	0	0	0
GHCND:USC00413591	GLEN ROSE 2 W TX US	199.6	32.23333	-97.8	19990924	0	0	0
GHCND:USC00413591	GLEN ROSE 2 W TX US	199.6	32.23333	-97.8	19990925	0	0	0
GHCND:USC00413591	GLEN ROSE 2 W TX US	199.6	32.23333	-97.8	19990926	0	0	0
GHCND:USC00413591	GLEN ROSE 2 W TX US	199.6	32.23333	-97.8	19990927	0	0	0
GHCND:USC00413591	GLEN ROSE 2 W TX US	199.6	32.23333	-97.8	19990928	0	0	0
GHCND:USC00413591	GLEN ROSE 2 W TX US	199.6	32.23333	-97.8	19990929	0	0	0
GHCND:USC00413591	GLEN ROSE 2 W TX US	199.6	32.23333	-97.8	19990930	0	0	0
GHCND:USC00413591	GLEN ROSE 2 W TX US	199.6	32.23333	-97.8	19991001	0	0	0

STATION	STATION_NAME	ELEVATION	LATITUDE	LONGITUDE	DATE	PRCP	SNOW	SNWD
GHCND:USC00413591	GLEN ROSE 2 W TX US	199.6	32.23333	-97.8	19991002	0	0	0
GHCND:USC00413591	GLEN ROSE 2 W TX US	199.6	32.23333	-97.8	19991003	0	0	0
GHCND:USC00413591	GLEN ROSE 2 W TX US	199.6	32.23333	-97.8	19991004	0	0	0
GHCND:USC00413591	GLEN ROSE 2 W TX US	199.6	32.23333	-97.8	19991005	0	0	0
GHCND:USC00413591	GLEN ROSE 2 W TX US	199.6	32.23333	-97.8	19991006	0	0	0
GHCND:USC00413591	GLEN ROSE 2 W TX US	199.6	32.23333	-97.8	19991007	0	0	0
GHCND:USC00413591	GLEN ROSE 2 W TX US	199.6	32.23333	-97.8	19991008	0	0	0
GHCND:USC00413591	GLEN ROSE 2 W TX US	199.6	32.23333	-97.8	19991009	0	0	0
GHCND:USC00413591	GLEN ROSE 2 W TX US	199.6	32.23333	-97.8	19991010	0	0	0
GHCND:USC00413591	GLEN ROSE 2 W TX US	199.6	32.23333	-97.8	19991011	0	0	0
GHCND:USC00413591	GLEN ROSE 2 W TX US	199.6	32.23333	-97.8	19991012	0	0	0
GHCND:USC00413591	GLEN ROSE 2 W TX US	199.6	32.23333	-97.8	19991013	0	0	0
GHCND:USC00413591	GLEN ROSE 2 W TX US	199.6	32.23333	-97.8	19991014	0	0	0
GHCND:USC00413591	GLEN ROSE 2 W TX US	199.6	32.23333	-97.8	19991015	0	0	0
GHCND:USC00413591	GLEN ROSE 2 W TX US	199.6	32.23333	-97.8	19991016	0	0	0
GHCND:USC00413591	GLEN ROSE 2 W TX US	199.6	32.23333	-97.8	19991017	0	0	0
GHCND:USC00413591	GLEN ROSE 2 W TX US	199.6	32.23333	-97.8	19991018	0	0	0
GHCND:USC00413591	GLEN ROSE 2 W TX US	199.6	32.23333	-97.8	19991019	163	0	0
GHCND:USC00413591	GLEN ROSE 2 W TX US	199.6	32.23333	-97.8	19991020	0	0	0
GHCND:USC00413591	GLEN ROSE 2 W TX US	199.6	32.23333	-97.8	19991021	0	0	0
GHCND:USC00413591	GLEN ROSE 2 W TX US	199.6	32.23333	-97.8	19991022	0	0	0
GHCND:USC00413591	GLEN ROSE 2 W TX US	199.6	32.23333	-97.8	19991023	0	0	0
GHCND:USC00413591	GLEN ROSE 2 W TX US	199.6	32.23333	-97.8	19991024	0	0	0
GHCND:USC00413591	GLEN ROSE 2 W TX US	199.6	32.23333	-97.8	19991025	0	0	0
GHCND:USC00413591	GLEN ROSE 2 W TX US	199.6	32.23333	-97.8	19991026	0	0	0
GHCND:USC00413591	GLEN ROSE 2 W TX US	199.6	32.23333	-97.8	19991027	0	0	0
GHCND:USC00413591	GLEN ROSE 2 W TX US	199.6	32.23333	-97.8	19991028	0	0	0
GHCND:USC00413591	GLEN ROSE 2 W TX US	199.6	32.23333	-97.8	19991029	0	0	0
GHCND:USC00413591	GLEN ROSE 2 W TX US	199.6	32.23333	-97.8	19991030	297	0	0
GHCND:USC00413591	GLEN ROSE 2 W TX US	199.6	32.23333	-97.8	19991031	8	0	0
GHCND:USC00413591	GLEN ROSE 2 W TX US	199.6	32.23333	-97.8	19991101	5	0	0
GHCND:USC00413591	GLEN ROSE 2 W TX US	199.6	32.23333	-97.8	19991102	0	0	0
GHCND:USC00413591	GLEN ROSE 2 W TX US	199.6	32.23333	-97.8	19991103	76	0	0
GHCND:USC00413591	GLEN ROSE 2 W TX US	199.6	32.23333	-97.8	19991104	0	0	0
GHCND:USC00413591	GLEN ROSE 2 W TX US	199.6	32.23333	-97.8	19991105	0	0	0
GHCND:USC00413591	GLEN ROSE 2 W TX US	199.6	32.23333	-97.8	19991106	0	0	0
GHCND:USC00413591	GLEN ROSE 2 W TX US	199.6	32.23333	-97.8	19991107	0	0	0



STATION	STATION_NAME	ELEVATION	LATITUDE	LONGITUDE	DATE	PRCP	SNOW	SNWD
GHCND:USC00413591	GLEN ROSE 2 W TX US	199.6	32.23333	-97.8	19991108	0	0	0
GHCND:USC00413591	GLEN ROSE 2 W TX US	199.6	32.23333	-97.8	19991109	0	0	0
GHCND:USC00413591	GLEN ROSE 2 W TX US	199.6	32.23333	-97.8	19991110	0	0	0
GHCND:USC00413591	GLEN ROSE 2 W TX US	199.6	32.23333	-97.8	19991111	0	0	0
GHCND:USC00413591	GLEN ROSE 2 W TX US	199.6	32.23333	-97.8	19991112	0	0	0
GHCND:USC00413591	GLEN ROSE 2 W TX US	199.6	32.23333	-97.8	19991113	0	0	0
GHCND:USC00413591	GLEN ROSE 2 W TX US	199.6	32.23333	-97.8	19991114	0	0	0
GHCND:USC00413591	GLEN ROSE 2 W TX US	199.6	32.23333	-97.8	19991115	0	0	0
GHCND:USC00413591	GLEN ROSE 2 W TX US	199.6	32.23333	-97.8	19991116	0	0	0
GHCND:USC00413591	GLEN ROSE 2 W TX US	199.6	32.23333	-97.8	19991117	0	0	0
GHCND:USC00413591	GLEN ROSE 2 W TX US	199.6	32.23333	-97.8	19991118	0	0	0
GHCND:USC00413591	GLEN ROSE 2 W TX US	199.6	32.23333	-97.8	19991119	0	0	0
GHCND:USC00413591	GLEN ROSE 2 W TX US	199.6	32.23333	-97.8	19991120	0	0	0
GHCND:USC00413591	GLEN ROSE 2 W TX US	199.6	32.23333	-97.8	19991121	0	0	0
GHCND:USC00413591	GLEN ROSE 2 W TX US	199.6	32.23333	-97.8	19991122	0	0	0
GHCND:USC00413591	GLEN ROSE 2 W TX US	199.6	32.23333	-97.8	19991123	0	41	0
GHCND:USC00413591	GLEN ROSE 2 W TX US	199.6	32.23333	-97.8	19991124	0	0	0
GHCND:USC00413591	GLEN ROSE 2 W TX US	199.6	32.23333	-97.8	19991125	0	0	0
GHCND:USC00413591	GLEN ROSE 2 W TX US	199.6	32.23333	-97.8	19991126	0	0	0
GHCND:USC00413591	GLEN ROSE 2 W TX US	199.6	32.23333	-97.8	19991127	0	0	0
GHCND:USC00413591	GLEN ROSE 2 W TX US	199.6	32.23333	-97.8	19991128	0	0	0
GHCND:USC00413591	GLEN ROSE 2 W TX US	199.6	32.23333	-97.8	19991129	0	0	0
GHCND:USC00413591	GLEN ROSE 2 W TX US	199.6	32.23333	-97.8	19991130	0	0	0
GHCND:USC00413591	GLEN ROSE 2 W TX US	199.6	32.23333	-97.8	19991201	0	0	0
GHCND:USC00413591	GLEN ROSE 2 W TX US	199.6	32.23333	-97.8	19991202	0	0	0
GHCND:USC00413591	GLEN ROSE 2 W TX US	199.6	32.23333	-97.8	19991203	0	0	0
GHCND:USC00413591	GLEN ROSE 2 W TX US	199.6	32.23333	-97.8	19991204	0	0	0
GHCND:USC00413591	GLEN ROSE 2 W TX US	199.6	32.23333	-97.8	19991205	0	0	0
GHCND:USC00413591	GLEN ROSE 2 W TX US	199.6	32.23333	-97.8	19991206	0	0	0
GHCND:USC00413591	GLEN ROSE 2 W TX US	199.6	32.23333	-97.8	19991207	0	0	0
GHCND:USC00413591	GLEN ROSE 2 W TX US	199.6	32.23333	-97.8	19991208	0	0	0
GHCND:USC00413591	GLEN ROSE 2 W TX US	199.6	32.23333	-97.8	19991209	0	13	0
GHCND:USC00413591	GLEN ROSE 2 W TX US	199.6	32.23333	-97.8	19991210	0	0	0
GHCND:USC00413591	GLEN ROSE 2 W TX US	199.6	32.23333	-97.8	19991211	0	33	0
GHCND:USC00413591	GLEN ROSE 2 W TX US	199.6	32.23333	-97.8	19991212	0	432	0
GHCND:USC00413591	GLEN ROSE 2 W TX US	199.6	32.23333	-97.8	19991213	0	10	0
GHCND:USC00413591	GLEN ROSE 2 W TX US	199.6	32.23333	-97.8	19991214	0	0	0

STATION	STATION_NAME	ELEVATION	LATITUDE	LONGITUDE	DATE	PRCP	SNOW	SNWD
GHCND:USC00413591	GLEN ROSE 2 W TX US	199.6	32.23333	-97.8	19991215	0	0	0
GHCND:USC00413591	GLEN ROSE 2 W TX US	199.6	32.23333	-97.8	19991216	0	0	0
GHCND:USC00413591	GLEN ROSE 2 W TX US	199.6	32.23333	-97.8	19991217	0	0	0
GHCND:USC00413591	GLEN ROSE 2 W TX US	199.6	32.23333	-97.8	19991218	0	0	0
GHCND:USC00413591	GLEN ROSE 2 W TX US	199.6	32.23333	-97.8	19991219	0	0	0
GHCND:USC00413591	GLEN ROSE 2 W TX US	199.6	32.23333	-97.8	19991220	0	0	0
GHCND:USC00413591	GLEN ROSE 2 W TX US	199.6	32.23333	-97.8	19991221	0	0	0
GHCND:USC00413591	GLEN ROSE 2 W TX US	199.6	32.23333	-97.8	19991222	0	0	0
GHCND:USC00413591	GLEN ROSE 2 W TX US	199.6	32.23333	-97.8	19991223	0	0	0
GHCND:USC00413591	GLEN ROSE 2 W TX US	199.6	32.23333	-97.8	19991224	0	0	0
GHCND:USC00413591	GLEN ROSE 2 W TX US	199.6	32.23333	-97.8	19991225	0	0	0
GHCND:USC00413591	GLEN ROSE 2 W TX US	199.6	32.23333	-97.8	19991226	0	0	0
GHCND:USC00413591	GLEN ROSE 2 W TX US	199.6	32.23333	-97.8	19991227	0	0	0
GHCND:USC00413591	GLEN ROSE 2 W TX US	199.6	32.23333	-97.8	19991228	0	0	0
GHCND:USC00413591	GLEN ROSE 2 W TX US	199.6	32.23333	-97.8	19991229	0	0	0
GHCND:USC00413591	GLEN ROSE 2 W TX US	199.6	32.23333	-97.8	19991230	0	0	0
GHCND:USC00413591	GLEN ROSE 2 W TX US	199.6	32.23333	-97.8	19991231	0	0	0
GHCND:USC00413591	GLEN ROSE 2 W TX US	199.6	32.23333	-97.8	20000101	0	0	0
GHCND:USC00413591	GLEN ROSE 2 W TX US	199.6	32.23333	-97.8	20000102	0	0	0
GHCND:USC00413591	GLEN ROSE 2 W TX US	199.6	32.23333	-97.8	20000103	0	0	0
GHCND:USC00413591	GLEN ROSE 2 W TX US	199.6	32.23333	-97.8	20000104	0	0	0
GHCND:USC00413591	GLEN ROSE 2 W TX US	199.6	32.23333	-97.8	20000105	0	0	0
GHCND:USC00413591	GLEN ROSE 2 W TX US	199.6	32.23333	-97.8	20000106	0	0	0
GHCND:USC00413591	GLEN ROSE 2 W TX US	199.6	32.23333	-97.8	20000107	102	0	0
GHCND:USC00413591	GLEN ROSE 2 W TX US	199.6	32.23333	-97.8	20000108	224	0	0
GHCND:USC00413591	GLEN ROSE 2 W TX US	199.6	32.23333	-97.8	20000109	0	0	0
GHCND:USC00413591	GLEN ROSE 2 W TX US	199.6	32.23333	-97.8	20000110	0	0	0
GHCND:USC00413591	GLEN ROSE 2 W TX US	199.6	32.23333	-97.8	20000111	0	0	0
GHCND:USC00413591	GLEN ROSE 2 W TX US	199.6	32.23333	-97.8	20000112	0	0	0
GHCND:USC00413591	GLEN ROSE 2 W TX US	199.6	32.23333	-97.8	20000113	0	0	0
GHCND:USC00413591	GLEN ROSE 2 W TX US	199.6	32.23333	-97.8	20000114	0	0	0
GHCND:USC00413591	GLEN ROSE 2 W TX US	199.6	32.23333	-97.8	20000115	0	0	0
GHCND:USC00413591	GLEN ROSE 2 W TX US	199.6	32.23333	-97.8	20000116	0	0	0
GHCND:USC00413591	GLEN ROSE 2 W TX US	199.6	32.23333	-97.8	20000117	0	0	0
GHCND:USC00413591	GLEN ROSE 2 W TX US	199.6	32.23333	-97.8	20000118	0	0	0
GHCND:USC00413591	GLEN ROSE 2 W TX US	199.6	32.23333	-97.8	20000119	0	0	0
GHCND:USC00413591	GLEN ROSE 2 W TX US	199.6	32.23333	-97.8	20000120	0	0	0

STATION	STATION_NAME	ELEVATION	LATITUDE	LONGITUDE	DATE	PRCP	SNOW	SNWD
GHCND:USC00413591	GLEN ROSE 2 W TX US	199.6	32.23333	-97.8	20000121	0	0	0
GHCND:USC00413591	GLEN ROSE 2 W TX US	199.6	32.23333	-97.8	20000122	0	0	0
GHCND:USC00413591	GLEN ROSE 2 W TX US	199.6	32.23333	-97.8	20000123	0	0	0
GHCND:USC00413591	GLEN ROSE 2 W TX US	199.6	32.23333	-97.8	20000124	0	0	0
GHCND:USC00413591	GLEN ROSE 2 W TX US	199.6	32.23333	-97.8	20000125	0	0	0
GHCND:USC00413591	GLEN ROSE 2 W TX US	199.6	32.23333	-97.8	20000126	0	0	0
GHCND:USC00413591	GLEN ROSE 2 W TX US	199.6	32.23333	-97.8	20000127	137	9999	9999
GHCND:USC00413591	GLEN ROSE 2 W TX US	199.6	32.23333	-97.8	20000128	0	0	9999
GHCND:USC00413591	GLEN ROSE 2 W TX US	199.6	32.23333	-97.8	20000129	0	0	9999
GHCND:USC00413591	GLEN ROSE 2 W TX US	199.6	32.23333	-97.8	20000130	0	0	9999
GHCND:USC00413591	GLEN ROSE 2 W TX US	199.6	32.23333	-97.8	20000131	0	0	9999
GHCND:USC00413591	GLEN ROSE 2 W TX US	199.6	32.23333	-97.8	20000201	0	0	0
GHCND:USC00413591	GLEN ROSE 2 W TX US	199.6	32.23333	-97.8	20000202	0	0	0
GHCND:USC00413591	GLEN ROSE 2 W TX US	199.6	32.23333	-97.8	20000203	0	0	0
GHCND:USC00413591	GLEN ROSE 2 W TX US	199.6	32.23333	-97.8	20000204	0	0	0
GHCND:USC00413591	GLEN ROSE 2 W TX US	199.6	32.23333	-97.8	20000205	0	0	0
GHCND:USC00413591	GLEN ROSE 2 W TX US	199.6	32.23333	-97.8	20000206	0	0	0
GHCND:USC00413591	GLEN ROSE 2 W TX US	199.6	32.23333	-97.8	20000207	0	0	0
GHCND:USC00413591	GLEN ROSE 2 W TX US	199.6	32.23333	-97.8	20000208	0	0	0
GHCND:USC00413591	GLEN ROSE 2 W TX US	199.6	32.23333	-97.8	20000209	0	0	0
GHCND:USC00413591	GLEN ROSE 2 W TX US	199.6	32.23333	-97.8	20000210	0	0	0
GHCND:USC00413591	GLEN ROSE 2 W TX US	199.6	32.23333	-97.8	20000211	0	0	0
GHCND:USC00413591	GLEN ROSE 2 W TX US	199.6	32.23333	-97.8	20000212	0	0	0
GHCND:USC00413591	GLEN ROSE 2 W TX US	199.6	32.23333	-97.8	20000213	0	0	0
GHCND:USC00413591	GLEN ROSE 2 W TX US	199.6	32.23333	-97.8	20000214	0	0	0
GHCND:USC00413591	GLEN ROSE 2 W TX US	199.6	32.23333	-97.8	20000215	0	0	0
GHCND:USC00413591	GLEN ROSE 2 W TX US	199.6	32.23333	-97.8	20000216	0	0	0
GHCND:USC00413591	GLEN ROSE 2 W TX US	199.6	32.23333	-97.8	20000217	0	0	0
GHCND:USC00413591	GLEN ROSE 2 W TX US	199.6	32.23333	-97.8	20000218	0	0	0
GHCND:USC00413591	GLEN ROSE 2 W TX US	199.6	32.23333	-97.8	20000219	0	0	0
GHCND:USC00413591	GLEN ROSE 2 W TX US	199.6	32.23333	-97.8	20000220	0	0	0
GHCND:USC00413591	GLEN ROSE 2 W TX US	199.6	32.23333	-97.8	20000221	0	0	0
GHCND:USC00413591	GLEN ROSE 2 W TX US	199.6	32.23333	-97.8	20000222	28	0	0
GHCND:USC00413591	GLEN ROSE 2 W TX US	199.6	32.23333	-97.8	20000223	234	0	0
GHCND:USC00413591	GLEN ROSE 2 W TX US	199.6	32.23333	-97.8	20000224	0	0	0
GHCND:USC00413591	GLEN ROSE 2 W TX US	199.6	32.23333	-97.8	20000225	0	0	0
GHCND:USC00413591	GLEN ROSE 2 W TX US	199.6	32.23333	-97.8	20000226	0	0	0

STATION	STATION_NAME	ELEVATION	LATITUDE	LONGITUDE	DATE	PRCP	SNOW	SNWD
GHCND:USC00413591	GLEN ROSE 2 W TX US	199.6	32.23333	-97.8	20000227	0	0	0
GHCND:USC00413591	GLEN ROSE 2 W TX US	199.6	32.23333	-97.8	20000228	0	0	0
GHCND:USC00413591	GLEN ROSE 2 W TX US	199.6	32.23333	-97.8	20000229	0	0	0
GHCND:USC00413591	GLEN ROSE 2 W TX US	199.6	32.23333	-97.8	20000301	0	0	0
GHCND:USC00413591	GLEN ROSE 2 W TX US	199.6	32.23333	-97.8	20000302	0	0	0
GHCND:USC00413591	GLEN ROSE 2 W TX US	199.6	32.23333	-97.8	20000303	0	0	0
GHCND:USC00413591	GLEN ROSE 2 W TX US	199.6	32.23333	-97.8	20000304	0	0	0
GHCND:USC00413591	GLEN ROSE 2 W TX US	199.6	32.23333	-97.8	20000305	0	0	0
GHCND:USC00413591	GLEN ROSE 2 W TX US	199.6	32.23333	-97.8	20000306	0	0	0
GHCND:USC00413591	GLEN ROSE 2 W TX US	199.6	32.23333	-97.8	20000307	0	0	0
GHCND:USC00413591	GLEN ROSE 2 W TX US	199.6	32.23333	-97.8	20000308	46	0	0
GHCND:USC00413591	GLEN ROSE 2 W TX US	199.6	32.23333	-97.8	20000309	0	0	0
GHCND:USC00413591	GLEN ROSE 2 W TX US	199.6	32.23333	-97.8	20000310	152	0	0
GHCND:USC00413591	GLEN ROSE 2 W TX US	199.6	32.23333	-97.8	20000311	0	0	0
GHCND:USC00413591	GLEN ROSE 2 W TX US	199.6	32.23333	-97.8	20000312	0	0	0
GHCND:USC00413591	GLEN ROSE 2 W TX US	199.6	32.23333	-97.8	20000313	0	0	0
GHCND:USC00413591	GLEN ROSE 2 W TX US	199.6	32.23333	-97.8	20000314	15	0	0
GHCND:USC00413591	GLEN ROSE 2 W TX US	199.6	32.23333	-97.8	20000315	0	0	0
GHCND:USC00413591	GLEN ROSE 2 W TX US	199.6	32.23333	-97.8	20000316	0	0	0
GHCND:USC00413591	GLEN ROSE 2 W TX US	199.6	32.23333	-97.8	20000317	0	0	0
GHCND:USC00413591	GLEN ROSE 2 W TX US	199.6	32.23333	-97.8	20000318	0	0	0
GHCND:USC00413591	GLEN ROSE 2 W TX US	199.6	32.23333	-97.8	20000319	0	0	0
GHCND:USC00413591	GLEN ROSE 2 W TX US	199.6	32.23333	-97.8	20000320	0	0	0
GHCND:USC00413591	GLEN ROSE 2 W TX US	199.6	32.23333	-97.8	20000321	18	0	0
GHCND:USC00413591	GLEN ROSE 2 W TX US	199.6	32.23333	-97.8	20000322	15	0	0
GHCND:USC00413591	GLEN ROSE 2 W TX US	199.6	32.23333	-97.8	20000323	381	0	0
GHCND:USC00413591	GLEN ROSE 2 W TX US	199.6	32.23333	-97.8	20000324	0	0	0
GHCND:USC00413591	GLEN ROSE 2 W TX US	199.6	32.23333	-97.8	20000325	0	0	0
GHCND:USC00413591	GLEN ROSE 2 W TX US	199.6	32.23333	-97.8	20000326	152	0	0
GHCND:USC00413591	GLEN ROSE 2 W TX US	199.6	32.23333	-97.8	20000327	0	0	0
GHCND:USC00413591	GLEN ROSE 2 W TX US	199.6	32.23333	-97.8	20000328	13	0	0
GHCND:USC00413591	GLEN ROSE 2 W TX US	199.6	32.23333	-97.8	20000329	0	0	0
GHCND:USC00413591	GLEN ROSE 2 W TX US	199.6	32.23333	-97.8	20000330	0	0	0
GHCND:USC00413591	GLEN ROSE 2 W TX US	199.6	32.23333	-97.8	20000331	0	0	0
GHCND:USC00413591	GLEN ROSE 2 W TX US	199.6	32.23333	-97.8	20000401	0	0	0
GHCND:USC00413591	GLEN ROSE 2 W TX US	199.6	32.23333	-97.8	20000402	5	0	0
GHCND:USC00413591	GLEN ROSE 2 W TX US	199.6	32.23333	-97.8	20000403	0	0	0

STATION	STATION_NAME	ELEVATION	LATITUDE	LONGITUDE	DATE	PRCP	SNOW	SNWD
GHCND:USC00413591	GLEN ROSE 2 W TX US	199.6	32.23333	-97.8	20000404	0	0	0
GHCND:USC00413591	GLEN ROSE 2 W TX US	199.6	32.23333	-97.8	20000405	0	0	0
GHCND:USC00413591	GLEN ROSE 2 W TX US	199.6	32.23333	-97.8	20000406	0	0	0
GHCND:USC00413591	GLEN ROSE 2 W TX US	199.6	32.23333	-97.8	20000407	0	0	0
GHCND:USC00413591	GLEN ROSE 2 W TX US	199.6	32.23333	-97.8	20000408	0	0	0
GHCND:USC00413591	GLEN ROSE 2 W TX US	199.6	32.23333	-97.8	20000409	0	0	0
GHCND:USC00413591	GLEN ROSE 2 W TX US	199.6	32.23333	-97.8	20000410	0	0	0
GHCND:USC00413591	GLEN ROSE 2 W TX US	199.6	32.23333	-97.8	20000411	0	0	0
GHCND:USC00413591	GLEN ROSE 2 W TX US	199.6	32.23333	-97.8	20000412	391	0	0
GHCND:USC00413591	GLEN ROSE 2 W TX US	199.6	32.23333	-97.8	20000413	0	0	0
GHCND:USC00413591	GLEN ROSE 2 W TX US	199.6	32.23333	-97.8	20000414	0	0	0
GHCND:USC00413591	GLEN ROSE 2 W TX US	199.6	32.23333	-97.8	20000415	0	0	0
GHCND:USC00413591	GLEN ROSE 2 W TX US	199.6	32.23333	-97.8	20000416	0	0	0
GHCND:USC00413591	GLEN ROSE 2 W TX US	199.6	32.23333	-97.8	20000417	0	0	0
GHCND:USC00413591	GLEN ROSE 2 W TX US	199.6	32.23333	-97.8	20000418	0	0	0
GHCND:USC00413591	GLEN ROSE 2 W TX US	199.6	32.23333	-97.8	20000419	0	0	0
GHCND:USC00413591	GLEN ROSE 2 W TX US	199.6	32.23333	-97.8	20000420	0	0	0
GHCND:USC00413591	GLEN ROSE 2 W TX US	199.6	32.23333	-97.8	20000421	0	0	0
GHCND:USC00413591	GLEN ROSE 2 W TX US	199.6	32.23333	-97.8	20000422	0	0	0
GHCND:USC00413591	GLEN ROSE 2 W TX US	199.6	32.23333	-97.8	20000423	0	0	0
GHCND:USC00413591	GLEN ROSE 2 W TX US	199.6	32.23333	-97.8	20000424	0	0	0
GHCND:USC00413591	GLEN ROSE 2 W TX US	199.6	32.23333	-97.8	20000425	0	0	0
GHCND:USC00413591	GLEN ROSE 2 W TX US	199.6	32.23333	-97.8	20000426	0	0	0
GHCND:USC00413591	GLEN ROSE 2 W TX US	199.6	32.23333	-97.8	20000427	0	0	0
GHCND:USC00413591	GLEN ROSE 2 W TX US	199.6	32.23333	-97.8	20000428	0	0	0
GHCND:USC00413591	GLEN ROSE 2 W TX US	199.6	32.23333	-97.8	20000429	0	0	0
GHCND:USC00413591	GLEN ROSE 2 W TX US	199.6	32.23333	-97.8	20000430	0	0	0
GHCND:USC00413591	GLEN ROSE 2 W TX US	199.6	32.23333	-97.8	20000501	241	0	0
GHCND:USC00413591	GLEN ROSE 2 W TX US	199.6	32.23333	-97.8	20000502	15	0	0
GHCND:USC00413591	GLEN ROSE 2 W TX US	199.6	32.23333	-97.8	20000503	0	0	0
GHCND:USC00413591	GLEN ROSE 2 W TX US	199.6	32.23333	-97.8	20000504	173	0	0
GHCND:USC00413591	GLEN ROSE 2 W TX US	199.6	32.23333	-97.8	20000505	13	0	0
GHCND:USC00413591	GLEN ROSE 2 W TX US	199.6	32.23333	-97.8	20000506	0	0	0
GHCND:USC00413591	GLEN ROSE 2 W TX US	199.6	32.23333	-97.8	20000507	0	0	0
GHCND:USC00413591	GLEN ROSE 2 W TX US	199.6	32.23333	-97.8	20000508	0	0	0
GHCND:USC00413591	GLEN ROSE 2 W TX US	199.6	32.23333	-97.8	20000509	0	0	0
GHCND:USC00413591	GLEN ROSE 2 W TX US	199.6	32.23333	-97.8	20000510	0	0	0

STATION	STATION_NAME	ELEVATION	LATITUDE	LONGITUDE	DATE	PRCP	SNOW	SNWD
GHCND:USC00413591	GLEN ROSE 2 W TX US	199.6	32.23333	-97.8	20000511	0	0	0
GHCND:USC00413591	GLEN ROSE 2 W TX US	199.6	32.23333	-97.8	20000512	0	0	0
GHCND:USC00413591	GLEN ROSE 2 W TX US	199.6	32.23333	-97.8	20000513	0	0	0
GHCND:USC00413591	GLEN ROSE 2 W TX US	199.6	32.23333	-97.8	20000514	0	0	0
GHCND:USC00413591	GLEN ROSE 2 W TX US	199.6	32.23333	-97.8	20000515	0	0	0
GHCND:USC00413591	GLEN ROSE 2 W TX US	199.6	32.23333	-97.8	20000516	0	0	0
GHCND:USC00413591	GLEN ROSE 2 W TX US	199.6	32.23333	-97.8	20000517	0	0	0
GHCND:USC00413591	GLEN ROSE 2 W TX US	199.6	32.23333	-97.8	20000518	0	0	0
GHCND:USC00413591	GLEN ROSE 2 W TX US	199.6	32.23333	-97.8	20000519	373	0	0
GHCND:USC00413591	GLEN ROSE 2 W TX US	199.6	32.23333	-97.8	20000520	0	0	0
GHCND:USC00413591	GLEN ROSE 2 W TX US	199.6	32.23333	-97.8	20000521	0	0	0
GHCND:USC00413591	GLEN ROSE 2 W TX US	199.6	32.23333	-97.8	20000522	0	0	0
GHCND:USC00413591	GLEN ROSE 2 W TX US	199.6	32.23333	-97.8	20000523	0	0	0
GHCND:USC00413591	GLEN ROSE 2 W TX US	199.6	32.23333	-97.8	20000524	0	0	0
GHCND:USC00413591	GLEN ROSE 2 W TX US	199.6	32.23333	-97.8	20000525	0	0	0
GHCND:USC00413591	GLEN ROSE 2 W TX US	199.6	32.23333	-97.8	20000526	0	0	0
GHCND:USC00413591	GLEN ROSE 2 W TX US	199.6	32.23333	-97.8	20000527	48	0	0
GHCND:USC00413591	GLEN ROSE 2 W TX US	199.6	32.23333	-97.8	20000528	0	0	0
GHCND:USC00413591	GLEN ROSE 2 W TX US	199.6	32.23333	-97.8	20000529	0	0	0
GHCND:USC00413591	GLEN ROSE 2 W TX US	199.6	32.23333	-97.8	20000530	0	0	0
GHCND:USC00413591	GLEN ROSE 2 W TX US	199.6	32.23333	-97.8	20000531	0	0	0
GHCND:USC00413591	GLEN ROSE 2 W TX US	199.6	32.23333	-97.8	20000601	3	0	0
GHCND:USC00413591	GLEN ROSE 2 W TX US	199.6	32.23333	-97.8	20000602	13	0	0
GHCND:USC00413591	GLEN ROSE 2 W TX US	199.6	32.23333	-97.8	20000603	625	0	0
GHCND:USC00413591	GLEN ROSE 2 W TX US	199.6	32.23333	-97.8	20000604	483	0	0
GHCND:USC00413591	GLEN ROSE 2 W TX US	199.6	32.23333	-97.8	20000605	0	0	0
GHCND:USC00413591	GLEN ROSE 2 W TX US	199.6	32.23333	-97.8	20000606	0	0	0
GHCND:USC00413591	GLEN ROSE 2 W TX US	199.6	32.23333	-97.8	20000607	0	0	0
GHCND:USC00413591	GLEN ROSE 2 W TX US	199.6	32.23333	-97.8	20000608	0	0	0
GHCND:USC00413591	GLEN ROSE 2 W TX US	199.6	32.23333	-97.8	20000609	0	0	0
GHCND:USC00413591	GLEN ROSE 2 W TX US	199.6	32.23333	-97.8	20000610	170	0	0
GHCND:USC00413591	GLEN ROSE 2 W TX US	199.6	32.23333	-97.8	20000611	51	0	0
GHCND:USC00413591	GLEN ROSE 2 W TX US	199.6	32.23333	-97.8	20000612	0	0	0
GHCND:USC00413591	GLEN ROSE 2 W TX US	199.6	32.23333	-97.8	20000613	0	0	0
GHCND:USC00413591	GLEN ROSE 2 W TX US	199.6	32.23333	-97.8	20000614	0	0	0
GHCND:USC00413591	GLEN ROSE 2 W TX US	199.6	32.23333	-97.8	20000615	18	0	0
GHCND:USC00413591	GLEN ROSE 2 W TX US	199.6	32.23333	-97.8	20000616	945	0	0

STATION	STATION_NAME	ELEVATION	LATITUDE	LONGITUDE	DATE	PRCP	SNOW	SNWD
GHCND:USC00413591	GLEN ROSE 2 W TX US	199.6	32.23333	-97.8	20000617		53	0
GHCND:USC00413591	GLEN ROSE 2 W TX US	199.6	32.23333	-97.8	20000618		43	0
GHCND:USC00413591	GLEN ROSE 2 W TX US	199.6	32.23333	-97.8	20000619		51	0
GHCND:USC00413591	GLEN ROSE 2 W TX US	199.6	32.23333	-97.8	20000620		0	0
GHCND:USC00413591	GLEN ROSE 2 W TX US	199.6	32.23333	-97.8	20000621		0	0
GHCND:USC00413591	GLEN ROSE 2 W TX US	199.6	32.23333	-97.8	20000622		0	0
GHCND:USC00413591	GLEN ROSE 2 W TX US	199.6	32.23333	-97.8	20000623		0	0
GHCND:USC00413591	GLEN ROSE 2 W TX US	199.6	32.23333	-97.8	20000624		0	0
GHCND:USC00413591	GLEN ROSE 2 W TX US	199.6	32.23333	-97.8	20000625		0	0
GHCND:USC00413591	GLEN ROSE 2 W TX US	199.6	32.23333	-97.8	20000626		0	0
GHCND:USC00413591	GLEN ROSE 2 W TX US	199.6	32.23333	-97.8	20000627		5	0
GHCND:USC00413591	GLEN ROSE 2 W TX US	199.6	32.23333	-97.8	20000628		0	0
GHCND:USC00413591	GLEN ROSE 2 W TX US	199.6	32.23333	-97.8	20000629		0	0
GHCND:USC00413591	GLEN ROSE 2 W TX US	199.6	32.23333	-97.8	20000630		0	0
GHCND:USC00413591	GLEN ROSE 2 W TX US	199.6	32.23417	-97.78528	20000901		0	9999
GHCND:USC00413591	GLEN ROSE 2 W TX US	199.6	32.23417	-97.78528	20000902		0	0
GHCND:USC00413591	GLEN ROSE 2 W TX US	199.6	32.23417	-97.78528	20000903		0	0
GHCND:USC00413591	GLEN ROSE 2 W TX US	199.6	32.23417	-97.78528	20000904		0	0
GHCND:USC00413591	GLEN ROSE 2 W TX US	199.6	32.23417	-97.78528	20000905		0	0
GHCND:USC00413591	GLEN ROSE 2 W TX US	199.6	32.23417	-97.78528	20000906		0	0
GHCND:USC00413591	GLEN ROSE 2 W TX US	199.6	32.23417	-97.78528	20000907		0	0
GHCND:USC00413591	GLEN ROSE 2 W TX US	199.6	32.23417	-97.78528	20000908		0	0
GHCND:USC00413591	GLEN ROSE 2 W TX US	199.6	32.23417	-97.78528	20000909		0	0
GHCND:USC00413591	GLEN ROSE 2 W TX US	199.6	32.23417	-97.78528	20000910		0	0
GHCND:USC00413591	GLEN ROSE 2 W TX US	199.6	32.23417	-97.78528	20000911		0	0
GHCND:USC00413591	GLEN ROSE 2 W TX US	199.6	32.23417	-97.78528	20000912		0	0
GHCND:USC00413591	GLEN ROSE 2 W TX US	199.6	32.23417	-97.78528	20000913		0	0
GHCND:USC00413591	GLEN ROSE 2 W TX US	199.6	32.23417	-97.78528	20000914		0	0
GHCND:USC00413591	GLEN ROSE 2 W TX US	199.6	32.23417	-97.78528	20000915		0	0
GHCND:USC00413591	GLEN ROSE 2 W TX US	199.6	32.23417	-97.78528	20000916		0	0
GHCND:USC00413591	GLEN ROSE 2 W TX US	199.6	32.23417	-97.78528	20000917		0	0
GHCND:USC00413591	GLEN ROSE 2 W TX US	199.6	32.23417	-97.78528	20000918		0	0
GHCND:USC00413591	GLEN ROSE 2 W TX US	199.6	32.23417	-97.78528	20000919		0	0
GHCND:USC00413591	GLEN ROSE 2 W TX US	199.6	32.23417	-97.78528	20000920		0	0
GHCND:USC00413591	GLEN ROSE 2 W TX US	199.6	32.23417	-97.78528	20000921		0	0
GHCND:USC00413591	GLEN ROSE 2 W TX US	199.6	32.23417	-97.78528	20000922		0	0
GHCND:USC00413591	GLEN ROSE 2 W TX US	199.6	32.23417	-97.78528	20000923		0	0

STATION	STATION_NAME	ELEVATION	LATITUDE	LONGITUDE	DATE	PRCP	SNOW	SNWD
GHCND:USC00413591	GLEN ROSE 2 W TX US	199.6	32.23417	-97.78528	20000924		8	0
GHCND:USC00413591	GLEN ROSE 2 W TX US	199.6	32.23417	-97.78528	20000925		391	0
GHCND:USC00413591	GLEN ROSE 2 W TX US	199.6	32.23417	-97.78528	20000926		0	0
GHCND:USC00413591	GLEN ROSE 2 W TX US	199.6	32.23417	-97.78528	20000927		0	0
GHCND:USC00413591	GLEN ROSE 2 W TX US	199.6	32.23417	-97.78528	20000928		0	0
GHCND:USC00413591	GLEN ROSE 2 W TX US	199.6	32.23417	-97.78528	20000929		0	0
GHCND:USC00413591	GLEN ROSE 2 W TX US	199.6	32.23417	-97.78528	20000930		0	0



## Randall Lantz

**From:** NCDC CDO [noreply@noaa.gov]  
**Sent:** Tuesday, November 20, 2012 9:15 AM  
**To:** Randall Lantz  
**Subject:** Climate Data Online request 107208 complete

You are receiving this email because a request was made using this email address at the NCDC Climate Data Online website. This email is automatically created and distributed; please do not reply to this email.  
To ensure you receive emails from NCDC, please add [noreply@noaa.gov](mailto:noreply@noaa.gov) to your address book.

Having issues reading this email?  
[Click here to view in your browser.](#)



**Your data request is complete and ready to download**  
<http://www1.ncdc.noaa.gov/pub/orders/107208.csv>

### Order Summary

**Order Number:** 107208

**Order Status:** Complete

**Requested Format:** Custom GHCN-Daily CSV

**Email Address:** [rlantz@enercon.com](mailto:rlantz@enercon.com)

**Date Submitted:** 2012-11-20 10:6 EST

**Date Completed:** 2012-11-20 10:14 EST

### Period of Request

**Start Date:** 9/1/1977

**End Date:** 10/31/2012

### Documentation

**Link:** [View Documentation for ordered data](#)

### Requested Data

**Custom Options:** Station name, Geographic location

**Stations:** **GHCND:USC00417388** - RAINBOW, TX US

**Data Types:** **DAPR** - Number of days included in the multiday precipitation total (MDPR)  
**SNWD** - Snow depth (mm)  
**MDPR** - Multiday precipitation total (tenths of mm; use with DAPR and DWPR, if available)  
**SNOW** - Snowfall (mm)  
**PRCP** - Precipitation (tenths of mm)

### CERTIFICATION

Certain data sets can be certified for court cases or insurance claims. Certification fees vary based on the amount of data requested. [Learn more about certification.](#)

### HELPFUL LINKS

[Track your request online](#)

[View the documentation for the data you ordered](#)

[Climate Data Online website](#)

[Report a problem](#)

### DID YOU KNOW?

The easiest way to download the files from this email is via right-click (Windows/Linux) or Command-Click (Mac)

Orders only reside on the server for up to 40 days

Data downloads are offered in multiple formats including Adobe PDF, fixed-width ASCII Text (.dat), and comma-separated value (.csv) files.

[NCDC](#) | [Climate Data Online](#) | [Check request status](#) | [CDO Help](#) | [FAQs](#) | [Data samples & documentation](#) | [Contact Us](#)

**Mailing Address:** National Climatic Data Center, Federal Building, 151 Patton Avenue, Asheville NC 28801-5001  
**Phone:** 828-271-4800 **Fax:** 828-271-4876

STATION	STATION_NAME	ELEVATION	LATITUDE	LONGITUDE	DATE	DAPR	MDPR	PRCP	SNOW	SNWD
GHCND:USC00417388	RAINBOW TX US	198.1	32.26667	-97.7	19770901	9999	9999	0	0	0
GHCND:USC00417388	RAINBOW TX US	198.1	32.26667	-97.7	19770902	9999	9999	0	0	0
GHCND:USC00417388	RAINBOW TX US	198.1	32.26667	-97.7	19770903	9999	9999	0	0	0
GHCND:USC00417388	RAINBOW TX US	198.1	32.26667	-97.7	19770904	9999	9999	0	0	0
GHCND:USC00417388	RAINBOW TX US	198.1	32.26667	-97.7	19770905	9999	9999	0	0	0
GHCND:USC00417388	RAINBOW TX US	198.1	32.26667	-97.7	19770906	9999	9999	0	0	0
GHCND:USC00417388	RAINBOW TX US	198.1	32.26667	-97.7	19770907	9999	9999	0	0	0
GHCND:USC00417388	RAINBOW TX US	198.1	32.26667	-97.7	19770908	9999	9999	25	0	0
GHCND:USC00417388	RAINBOW TX US	198.1	32.26667	-97.7	19770909	9999	9999	0	0	0
GHCND:USC00417388	RAINBOW TX US	198.1	32.26667	-97.7	19770910	9999	9999	0	0	0
GHCND:USC00417388	RAINBOW TX US	198.1	32.26667	-97.7	19770911	9999	9999	0	0	0
GHCND:USC00417388	RAINBOW TX US	198.1	32.26667	-97.7	19770912	9999	9999	0	0	0
GHCND:USC00417388	RAINBOW TX US	198.1	32.26667	-97.7	19770913	9999	9999	0	0	0
GHCND:USC00417388	RAINBOW TX US	198.1	32.26667	-97.7	19770914	9999	9999	0	0	0
GHCND:USC00417388	RAINBOW TX US	198.1	32.26667	-97.7	19770915	9999	9999	0	0	0
GHCND:USC00417388	RAINBOW TX US	198.1	32.26667	-97.7	19770916	9999	9999	0	0	0
GHCND:USC00417388	RAINBOW TX US	198.1	32.26667	-97.7	19770917	9999	9999	0	0	0
GHCND:USC00417388	RAINBOW TX US	198.1	32.26667	-97.7	19770918	9999	9999	0	0	0
GHCND:USC00417388	RAINBOW TX US	198.1	32.26667	-97.7	19770919	9999	9999	51	0	0
GHCND:USC00417388	RAINBOW TX US	198.1	32.26667	-97.7	19770920	9999	9999	0	0	0
GHCND:USC00417388	RAINBOW TX US	198.1	32.26667	-97.7	19770921	9999	9999	0	0	0
GHCND:USC00417388	RAINBOW TX US	198.1	32.26667	-97.7	19770922	9999	9999	0	0	0
GHCND:USC00417388	RAINBOW TX US	198.1	32.26667	-97.7	19770923	9999	9999	0	0	0
GHCND:USC00417388	RAINBOW TX US	198.1	32.26667	-97.7	19770924	9999	9999	0	0	0
GHCND:USC00417388	RAINBOW TX US	198.1	32.26667	-97.7	19770925	9999	9999	0	0	0
GHCND:USC00417388	RAINBOW TX US	198.1	32.26667	-97.7	19770926	9999	9999	0	0	0
GHCND:USC00417388	RAINBOW TX US	198.1	32.26667	-97.7	19770927	9999	9999	0	0	0
GHCND:USC00417388	RAINBOW TX US	198.1	32.26667	-97.7	19770928	9999	9999	0	0	0
GHCND:USC00417388	RAINBOW TX US	198.1	32.26667	-97.7	19770929	9999	9999	0	0	0
GHCND:USC00417388	RAINBOW TX US	198.1	32.26667	-97.7	19770930	9999	9999	0	0	0
GHCND:USC00417388	RAINBOW TX US	198.1	32.26667	-97.7	19771001	9999	9999	0	0	0
GHCND:USC00417388	RAINBOW TX US	198.1	32.26667	-97.7	19771002	9999	9999	0	0	0
GHCND:USC00417388	RAINBOW TX US	198.1	32.26667	-97.7	19771003	9999	9999	0	0	0
GHCND:USC00417388	RAINBOW TX US	198.1	32.26667	-97.7	19771004	9999	9999	0	0	0
GHCND:USC00417388	RAINBOW TX US	198.1	32.26667	-97.7	19771005	9999	9999	0	0	0
GHCND:USC00417388	RAINBOW TX US	198.1	32.26667	-97.7	19771006	9999	9999	0	0	0
GHCND:USC00417388	RAINBOW TX US	198.1	32.26667	-97.7	19771007	9999	9999	0	0	0
GHCND:USC00417388	RAINBOW TX US	198.1	32.26667	-97.7	19771008	9999	9999	0	0	0
GHCND:USC00417388	RAINBOW TX US	198.1	32.26667	-97.7	19771009	9999	9999	0	0	0
GHCND:USC00417388	RAINBOW TX US	198.1	32.26667	-97.7	19771010	9999	9999	0	0	0
GHCND:USC00417388	RAINBOW TX US	198.1	32.26667	-97.7	19771011	9999	9999	51	0	0

STATION	STATION_NAME	ELEVATION	LATITUDE	LONGITUDE	DATE	DAPR	MDPR	PRCP	SNOW	SNWD
GHCND:USC00417388	RAINBOW TX US	198.1	32.26667	-97.7	19771012	9999	9999	0	0	0
GHCND:USC00417388	RAINBOW TX US	198.1	32.26667	-97.7	19771013	9999	9999	0	0	0
GHCND:USC00417388	RAINBOW TX US	198.1	32.26667	-97.7	19771014	9999	9999	0	0	0
GHCND:USC00417388	RAINBOW TX US	198.1	32.26667	-97.7	19771015	9999	9999	0	0	0
GHCND:USC00417388	RAINBOW TX US	198.1	32.26667	-97.7	19771016	9999	9999	0	0	0
GHCND:USC00417388	RAINBOW TX US	198.1	32.26667	-97.7	19771017	9999	9999	0	0	0
GHCND:USC00417388	RAINBOW TX US	198.1	32.26667	-97.7	19771018	9999	9999	0	0	0
GHCND:USC00417388	RAINBOW TX US	198.1	32.26667	-97.7	19771019	9999	9999	0	0	0
GHCND:USC00417388	RAINBOW TX US	198.1	32.26667	-97.7	19771020	9999	9999	0	0	0
GHCND:USC00417388	RAINBOW TX US	198.1	32.26667	-97.7	19771021	9999	9999	0	0	0
GHCND:USC00417388	RAINBOW TX US	198.1	32.26667	-97.7	19771022	9999	9999	152	0	0
GHCND:USC00417388	RAINBOW TX US	198.1	32.26667	-97.7	19771023	9999	9999	152	0	0
GHCND:USC00417388	RAINBOW TX US	198.1	32.26667	-97.7	19771024	9999	9999	0	0	0
GHCND:USC00417388	RAINBOW TX US	198.1	32.26667	-97.7	19771025	9999	9999	0	0	0
GHCND:USC00417388	RAINBOW TX US	198.1	32.26667	-97.7	19771026	9999	9999	0	0	0
GHCND:USC00417388	RAINBOW TX US	198.1	32.26667	-97.7	19771027	9999	9999	0	0	0
GHCND:USC00417388	RAINBOW TX US	198.1	32.26667	-97.7	19771028	9999	9999	0	0	0
GHCND:USC00417388	RAINBOW TX US	198.1	32.26667	-97.7	19771029	9999	9999	0	0	0
GHCND:USC00417388	RAINBOW TX US	198.1	32.26667	-97.7	19771030	9999	9999	0	0	0
GHCND:USC00417388	RAINBOW TX US	198.1	32.26667	-97.7	19771031	9999	9999	0	0	0
GHCND:USC00417388	RAINBOW TX US	198.1	32.26667	-97.7	19771101	9999	9999	38	0	0
GHCND:USC00417388	RAINBOW TX US	198.1	32.26667	-97.7	19771102	9999	9999	0	0	0
GHCND:USC00417388	RAINBOW TX US	198.1	32.26667	-97.7	19771103	9999	9999	0	0	0
GHCND:USC00417388	RAINBOW TX US	198.1	32.26667	-97.7	19771104	9999	9999	0	0	0
GHCND:USC00417388	RAINBOW TX US	198.1	32.26667	-97.7	19771105	9999	9999	0	0	0
GHCND:USC00417388	RAINBOW TX US	198.1	32.26667	-97.7	19771106	9999	9999	0	0	0
GHCND:USC00417388	RAINBOW TX US	198.1	32.26667	-97.7	19771107	9999	9999	0	0	0
GHCND:USC00417388	RAINBOW TX US	198.1	32.26667	-97.7	19771108	9999	9999	241	0	0
GHCND:USC00417388	RAINBOW TX US	198.1	32.26667	-97.7	19771109	9999	9999	0	0	0
GHCND:USC00417388	RAINBOW TX US	198.1	32.26667	-97.7	19771110	9999	9999	0	0	0
GHCND:USC00417388	RAINBOW TX US	198.1	32.26667	-97.7	19771111	9999	9999	0	0	0
GHCND:USC00417388	RAINBOW TX US	198.1	32.26667	-97.7	19771112	9999	9999	0	0	0
GHCND:USC00417388	RAINBOW TX US	198.1	32.26667	-97.7	19771113	9999	9999	0	0	0
GHCND:USC00417388	RAINBOW TX US	198.1	32.26667	-97.7	19771114	9999	9999	0	0	0
GHCND:USC00417388	RAINBOW TX US	198.1	32.26667	-97.7	19771115	9999	9999	0	0	0
GHCND:USC00417388	RAINBOW TX US	198.1	32.26667	-97.7	19771116	9999	9999	0	0	0
GHCND:USC00417388	RAINBOW TX US	198.1	32.26667	-97.7	19771117	9999	9999	0	0	0
GHCND:USC00417388	RAINBOW TX US	198.1	32.26667	-97.7	19771118	9999	9999	0	0	0
GHCND:USC00417388	RAINBOW TX US	198.1	32.26667	-97.7	19771119	9999	9999	0	0	0
GHCND:USC00417388	RAINBOW TX US	198.1	32.26667	-97.7	19771120	9999	9999	0	0	0
GHCND:USC00417388	RAINBOW TX US	198.1	32.26667	-97.7	19771121	9999	9999	0	0	0

STATION	STATION_NAME	ELEVATION	LATITUDE	LONGITUDE	DATE	DAPR	MDPR	PRCP	SNOW	SNWD
GHCND:USC00417388	RAINBOW TX US	198.1	32.26667	-97.7	19771122	9999	9999	0	0	0
GHCND:USC00417388	RAINBOW TX US	198.1	32.26667	-97.7	19771123	9999	9999	0	0	0
GHCND:USC00417388	RAINBOW TX US	198.1	32.26667	-97.7	19771124	9999	9999	0	0	0
GHCND:USC00417388	RAINBOW TX US	198.1	32.26667	-97.7	19771125	9999	9999	0	0	0
GHCND:USC00417388	RAINBOW TX US	198.1	32.26667	-97.7	19771126	9999	9999	0	0	0
GHCND:USC00417388	RAINBOW TX US	198.1	32.26667	-97.7	19771127	9999	9999	0	0	0
GHCND:USC00417388	RAINBOW TX US	198.1	32.26667	-97.7	19771128	9999	9999	0	0	0
GHCND:USC00417388	RAINBOW TX US	198.1	32.26667	-97.7	19771129	9999	9999	64	0	0
GHCND:USC00417388	RAINBOW TX US	198.1	32.26667	-97.7	19771130	9999	9999	64	0	0
GHCND:USC00417388	RAINBOW TX US	198.1	32.26667	-97.7	19771201	9999	9999	0	0	0
GHCND:USC00417388	RAINBOW TX US	198.1	32.26667	-97.7	19771202	9999	9999	0	0	0
GHCND:USC00417388	RAINBOW TX US	198.1	32.26667	-97.7	19771203	9999	9999	0	0	0
GHCND:USC00417388	RAINBOW TX US	198.1	32.26667	-97.7	19771204	9999	9999	0	0	0
GHCND:USC00417388	RAINBOW TX US	198.1	32.26667	-97.7	19771205	9999	9999	0	0	0
GHCND:USC00417388	RAINBOW TX US	198.1	32.26667	-97.7	19771206	9999	9999	0	0	0
GHCND:USC00417388	RAINBOW TX US	198.1	32.26667	-97.7	19771207	9999	9999	0	0	0
GHCND:USC00417388	RAINBOW TX US	198.1	32.26667	-97.7	19771208	9999	9999	0	0	0
GHCND:USC00417388	RAINBOW TX US	198.1	32.26667	-97.7	19771209	9999	9999	0	0	0
GHCND:USC00417388	RAINBOW TX US	198.1	32.26667	-97.7	19771210	9999	9999	0	0	0
GHCND:USC00417388	RAINBOW TX US	198.1	32.26667	-97.7	19771211	9999	9999	0	0	0
GHCND:USC00417388	RAINBOW TX US	198.1	32.26667	-97.7	19771212	9999	9999	0	0	0
GHCND:USC00417388	RAINBOW TX US	198.1	32.26667	-97.7	19771213	9999	9999	0	0	0
GHCND:USC00417388	RAINBOW TX US	198.1	32.26667	-97.7	19771214	9999	9999	0	0	0
GHCND:USC00417388	RAINBOW TX US	198.1	32.26667	-97.7	19771215	9999	9999	0	0	0
GHCND:USC00417388	RAINBOW TX US	198.1	32.26667	-97.7	19771216	9999	9999	0	0	0
GHCND:USC00417388	RAINBOW TX US	198.1	32.26667	-97.7	19771217	9999	9999	0	0	0
GHCND:USC00417388	RAINBOW TX US	198.1	32.26667	-97.7	19771218	9999	9999	0	0	0
GHCND:USC00417388	RAINBOW TX US	198.1	32.26667	-97.7	19771219	9999	9999	0	0	0
GHCND:USC00417388	RAINBOW TX US	198.1	32.26667	-97.7	19771220	9999	9999	0	0	0
GHCND:USC00417388	RAINBOW TX US	198.1	32.26667	-97.7	19771221	9999	9999	0	0	0
GHCND:USC00417388	RAINBOW TX US	198.1	32.26667	-97.7	19771222	9999	9999	0	0	0
GHCND:USC00417388	RAINBOW TX US	198.1	32.26667	-97.7	19771223	9999	9999	0	0	0
GHCND:USC00417388	RAINBOW TX US	198.1	32.26667	-97.7	19771224	9999	9999	0	0	0
GHCND:USC00417388	RAINBOW TX US	198.1	32.26667	-97.7	19771225	9999	9999	0	0	0
GHCND:USC00417388	RAINBOW TX US	198.1	32.26667	-97.7	19771226	9999	9999	0	0	0
GHCND:USC00417388	RAINBOW TX US	198.1	32.26667	-97.7	19771227	9999	9999	0	0	0
GHCND:USC00417388	RAINBOW TX US	198.1	32.26667	-97.7	19771228	9999	9999	0	0	0
GHCND:USC00417388	RAINBOW TX US	198.1	32.26667	-97.7	19771229	9999	9999	38	0	0
GHCND:USC00417388	RAINBOW TX US	198.1	32.26667	-97.7	19771230	9999	9999	0	0	0
GHCND:USC00417388	RAINBOW TX US	198.1	32.26667	-97.7	19771231	9999	9999	0	0	0
GHCND:USC00417388	RAINBOW TX US	198.1	32.26667	-97.7	19780101	9999	9999	0	9999	9999



STATION	STATION_NAME	ELEVATION	LATITUDE	LONGITUDE	DATE	DAPR	MDPR	PRCP	SNOW	SNWD
GHCND:USC00417388	RAINBOW TX US	198.1	32.26667	-97.7	19780212	9999	9999	152	9999	9999
GHCND:USC00417388	RAINBOW TX US	198.1	32.26667	-97.7	19780213	9999	9999	178	9999	9999
GHCND:USC00417388	RAINBOW TX US	198.1	32.26667	-97.7	19780214	9999	9999	0	9999	9999
GHCND:USC00417388	RAINBOW TX US	198.1	32.26667	-97.7	19780215	9999	9999	38	9999	9999
GHCND:USC00417388	RAINBOW TX US	198.1	32.26667	-97.7	19780216	9999	9999	0	9999	9999
GHCND:USC00417388	RAINBOW TX US	198.1	32.26667	-97.7	19780217	9999	9999	0	9999	9999
GHCND:USC00417388	RAINBOW TX US	198.1	32.26667	-97.7	19780218	9999	9999	0	9999	9999
GHCND:USC00417388	RAINBOW TX US	198.1	32.26667	-97.7	19780219	9999	9999	0	9999	9999
GHCND:USC00417388	RAINBOW TX US	198.1	32.26667	-97.7	19780220	9999	9999	0	9999	9999
GHCND:USC00417388	RAINBOW TX US	198.1	32.26667	-97.7	19780221	9999	9999	0	9999	9999
GHCND:USC00417388	RAINBOW TX US	198.1	32.26667	-97.7	19780222	9999	9999	0	9999	9999
GHCND:USC00417388	RAINBOW TX US	198.1	32.26667	-97.7	19780223	9999	9999	0	9999	9999
GHCND:USC00417388	RAINBOW TX US	198.1	32.26667	-97.7	19780224	9999	9999	0	9999	9999
GHCND:USC00417388	RAINBOW TX US	198.1	32.26667	-97.7	19780225	9999	9999	0	9999	9999
GHCND:USC00417388	RAINBOW TX US	198.1	32.26667	-97.7	19780226	9999	9999	0	9999	9999
GHCND:USC00417388	RAINBOW TX US	198.1	32.26667	-97.7	19780227	9999	9999	0	9999	9999
GHCND:USC00417388	RAINBOW TX US	198.1	32.26667	-97.7	19780228	9999	9999	0	9999	9999
GHCND:USC00417388	RAINBOW TX US	198.1	32.26667	-97.7	19780301	9999	9999	0	0	0
GHCND:USC00417388	RAINBOW TX US	198.1	32.26667	-97.7	19780302	9999	9999	0	0	0
GHCND:USC00417388	RAINBOW TX US	198.1	32.26667	-97.7	19780303	9999	9999	0	0	0
GHCND:USC00417388	RAINBOW TX US	198.1	32.26667	-97.7	19780304	9999	9999	38	0	0
GHCND:USC00417388	RAINBOW TX US	198.1	32.26667	-97.7	19780305	9999	9999	0	0	0
GHCND:USC00417388	RAINBOW TX US	198.1	32.26667	-97.7	19780306	9999	9999	0	0	0
GHCND:USC00417388	RAINBOW TX US	198.1	32.26667	-97.7	19780307	9999	9999	165	0	0
GHCND:USC00417388	RAINBOW TX US	198.1	32.26667	-97.7	19780308	9999	9999	0	0	0
GHCND:USC00417388	RAINBOW TX US	198.1	32.26667	-97.7	19780309	9999	9999	0	0	0
GHCND:USC00417388	RAINBOW TX US	198.1	32.26667	-97.7	19780310	9999	9999	0	0	0
GHCND:USC00417388	RAINBOW TX US	198.1	32.26667	-97.7	19780311	9999	9999	0	0	0
GHCND:USC00417388	RAINBOW TX US	198.1	32.26667	-97.7	19780312	9999	9999	0	0	0
GHCND:USC00417388	RAINBOW TX US	198.1	32.26667	-97.7	19780313	9999	9999	0	0	0
GHCND:USC00417388	RAINBOW TX US	198.1	32.26667	-97.7	19780314	9999	9999	0	0	0
GHCND:USC00417388	RAINBOW TX US	198.1	32.26667	-97.7	19780315	9999	9999	0	0	0
GHCND:USC00417388	RAINBOW TX US	198.1	32.26667	-97.7	19780316	9999	9999	0	0	0
GHCND:USC00417388	RAINBOW TX US	198.1	32.26667	-97.7	19780317	9999	9999	0	0	0
GHCND:USC00417388	RAINBOW TX US	198.1	32.26667	-97.7	19780318	9999	9999	0	0	0
GHCND:USC00417388	RAINBOW TX US	198.1	32.26667	-97.7	19780319	9999	9999	0	0	0
GHCND:USC00417388	RAINBOW TX US	198.1	32.26667	-97.7	19780320	9999	9999	0	0	0
GHCND:USC00417388	RAINBOW TX US	198.1	32.26667	-97.7	19780321	9999	9999	0	0	0
GHCND:USC00417388	RAINBOW TX US	198.1	32.26667	-97.7	19780322	9999	9999	0	0	0
GHCND:USC00417388	RAINBOW TX US	198.1	32.26667	-97.7	19780323	9999	9999	0	0	0
GHCND:USC00417388	RAINBOW TX US	198.1	32.26667	-97.7	19780324	9999	9999	127	0	0

STATION	STATION_NAME	ELEVATION	LATITUDE	LONGITUDE	DATE	DAPR	MDPR	PRCP	SNOW	SNWD
GHCND:USC00417388	RAINBOW TX US	198.1	32.26667	-97.7	19780325	9999	9999	0	0	0
GHCND:USC00417388	RAINBOW TX US	198.1	32.26667	-97.7	19780326	9999	9999	0	0	0
GHCND:USC00417388	RAINBOW TX US	198.1	32.26667	-97.7	19780327	9999	9999	0	0	0
GHCND:USC00417388	RAINBOW TX US	198.1	32.26667	-97.7	19780328	9999	9999	0	0	0
GHCND:USC00417388	RAINBOW TX US	198.1	32.26667	-97.7	19780329	9999	9999	0	0	0
GHCND:USC00417388	RAINBOW TX US	198.1	32.26667	-97.7	19780330	9999	9999	0	0	0
GHCND:USC00417388	RAINBOW TX US	198.1	32.26667	-97.7	19780331	9999	9999	0	0	0
GHCND:USC00417388	RAINBOW TX US	198.1	32.26667	-97.7	19780401	9999	9999	0	0	0
GHCND:USC00417388	RAINBOW TX US	198.1	32.26667	-97.7	19780402	9999	9999	0	0	0
GHCND:USC00417388	RAINBOW TX US	198.1	32.26667	-97.7	19780403	9999	9999	0	0	0
GHCND:USC00417388	RAINBOW TX US	198.1	32.26667	-97.7	19780404	9999	9999	0	0	0
GHCND:USC00417388	RAINBOW TX US	198.1	32.26667	-97.7	19780405	9999	9999	0	0	0
GHCND:USC00417388	RAINBOW TX US	198.1	32.26667	-97.7	19780406	9999	9999	0	0	0
GHCND:USC00417388	RAINBOW TX US	198.1	32.26667	-97.7	19780407	9999	9999	0	0	0
GHCND:USC00417388	RAINBOW TX US	198.1	32.26667	-97.7	19780408	9999	9999	0	0	0
GHCND:USC00417388	RAINBOW TX US	198.1	32.26667	-97.7	19780409	9999	9999	0	0	0
GHCND:USC00417388	RAINBOW TX US	198.1	32.26667	-97.7	19780410	9999	9999	241	0	0
GHCND:USC00417388	RAINBOW TX US	198.1	32.26667	-97.7	19780411	9999	9999	0	0	0
GHCND:USC00417388	RAINBOW TX US	198.1	32.26667	-97.7	19780412	9999	9999	0	0	0
GHCND:USC00417388	RAINBOW TX US	198.1	32.26667	-97.7	19780413	9999	9999	0	0	0
GHCND:USC00417388	RAINBOW TX US	198.1	32.26667	-97.7	19780414	9999	9999	0	0	0
GHCND:USC00417388	RAINBOW TX US	198.1	32.26667	-97.7	19780415	9999	9999	0	0	0
GHCND:USC00417388	RAINBOW TX US	198.1	32.26667	-97.7	19780416	9999	9999	0	0	0
GHCND:USC00417388	RAINBOW TX US	198.1	32.26667	-97.7	19780417	9999	9999	0	0	0
GHCND:USC00417388	RAINBOW TX US	198.1	32.26667	-97.7	19780418	9999	9999	0	0	0
GHCND:USC00417388	RAINBOW TX US	198.1	32.26667	-97.7	19780419	9999	9999	0	0	0
GHCND:USC00417388	RAINBOW TX US	198.1	32.26667	-97.7	19780420	9999	9999	0	0	0
GHCND:USC00417388	RAINBOW TX US	198.1	32.26667	-97.7	19780421	9999	9999	0	0	0
GHCND:USC00417388	RAINBOW TX US	198.1	32.26667	-97.7	19780422	9999	9999	0	0	0
GHCND:USC00417388	RAINBOW TX US	198.1	32.26667	-97.7	19780423	9999	9999	127	0	0
GHCND:USC00417388	RAINBOW TX US	198.1	32.26667	-97.7	19780424	9999	9999	0	0	0
GHCND:USC00417388	RAINBOW TX US	198.1	32.26667	-97.7	19780425	9999	9999	0	0	0
GHCND:USC00417388	RAINBOW TX US	198.1	32.26667	-97.7	19780426	9999	9999	0	0	0
GHCND:USC00417388	RAINBOW TX US	198.1	32.26667	-97.7	19780427	9999	9999	0	0	0
GHCND:USC00417388	RAINBOW TX US	198.1	32.26667	-97.7	19780428	9999	9999	0	0	0
GHCND:USC00417388	RAINBOW TX US	198.1	32.26667	-97.7	19780429	9999	9999	0	0	0
GHCND:USC00417388	RAINBOW TX US	198.1	32.26667	-97.7	19780430	9999	9999	0	0	0
GHCND:USC00417388	RAINBOW TX US	198.1	32.26667	-97.7	19780501	9999	9999	0	0	0
GHCND:USC00417388	RAINBOW TX US	198.1	32.26667	-97.7	19780502	9999	9999	0	0	0
GHCND:USC00417388	RAINBOW TX US	198.1	32.26667	-97.7	19780503	9999	9999	305	0	0
GHCND:USC00417388	RAINBOW TX US	198.1	32.26667	-97.7	19780504	9999	9999	0	0	0

STATION	STATION_NAME	ELEVATION	LATITUDE	LONGITUDE	DATE	DAPR	MDPR	PRCP	SNOW	SNWD	
GHCND:USC00417388	RAINBOW TX US	198.1	32.26667	-97.7	19780505	9999	9999	0	0	0	
GHCND:USC00417388	RAINBOW TX US	198.1	32.26667	-97.7	19780506	9999	9999	0	0	0	
GHCND:USC00417388	RAINBOW TX US	198.1	32.26667	-97.7	19780507	9999	9999	0	0	0	
GHCND:USC00417388	RAINBOW TX US	198.1	32.26667	-97.7	19780508	9999	9999	0	0	0	
GHCND:USC00417388	RAINBOW TX US	198.1	32.26667	-97.7	19780509	9999	9999	0	0	0	
GHCND:USC00417388	RAINBOW TX US	198.1	32.26667	-97.7	19780510	9999	9999	0	0	0	
GHCND:USC00417388	RAINBOW TX US	198.1	32.26667	-97.7	19780511	9999	9999	0	0	0	
GHCND:USC00417388	RAINBOW TX US	198.1	32.26667	-97.7	19780512	9999	9999	419	0	0	
GHCND:USC00417388	RAINBOW TX US	198.1	32.26667	-97.7	19780513	9999	9999	0	0	0	
GHCND:USC00417388	RAINBOW TX US	198.1	32.26667	-97.7	19780514	9999	9999	0	0	0	
GHCND:USC00417388	RAINBOW TX US	198.1	32.26667	-97.7	19780515	9999	9999	0	0	0	
GHCND:USC00417388	RAINBOW TX US	198.1	32.26667	-97.7	19780516	9999	9999	0	0	0	
GHCND:USC00417388	RAINBOW TX US	198.1	32.26667	-97.7	19780517	9999	9999	0	0	0	
GHCND:USC00417388	RAINBOW TX US	198.1	32.26667	-97.7	19780518	9999	9999	0	0	0	
GHCND:USC00417388	RAINBOW TX US	198.1	32.26667	-97.7	19780519	9999	9999	0	0	0	
GHCND:USC00417388	RAINBOW TX US	198.1	32.26667	-97.7	19780520	9999	9999	0	0	0	
GHCND:USC00417388	RAINBOW TX US	198.1	32.26667	-97.7	19780521	9999	9999	91	0	0	
GHCND:USC00417388	RAINBOW TX US	198.1	32.26667	-97.7	19780522	9999	9999	51	0	0	
GHCND:USC00417388	RAINBOW TX US	198.1	32.26667	-97.7	19780523	9999	9999	0	0	0	
GHCND:USC00417388	RAINBOW TX US	198.1	32.26667	-97.7	19780524	9999	9999	0	0	0	
GHCND:USC00417388	RAINBOW TX US	198.1	32.26667	-97.7	19780525	9999	9999	0	0	0	
GHCND:USC00417388	RAINBOW TX US	198.1	32.26667	-97.7	19780526	9999	9999	0	0	0	
GHCND:USC00417388	RAINBOW TX US	198.1	32.26667	-97.7	19780527	9999	9999	0	0	0	
GHCND:USC00417388	RAINBOW TX US	198.1	32.26667	-97.7	19780528	9999	9999	0	0	0	
GHCND:USC00417388	RAINBOW TX US	198.1	32.26667	-97.7	19780529	9999	9999	381	0	0	
GHCND:USC00417388	RAINBOW TX US	198.1	32.26667	-97.7	19780530	9999	9999	0	0	0	
GHCND:USC00417388	RAINBOW TX US	198.1	32.26667	-97.7	19780531	9999	9999	0	0	0	
GHCND:USC00417388	RAINBOW TX US	198.1	32.26667	-97.7	19780601	9999	9999	0	0	0	
GHCND:USC00417388	RAINBOW TX US	198.1	32.26667	-97.7	19780602	9999	9999	0	0	0	
GHCND:USC00417388	RAINBOW TX US	198.1	32.26667	-97.7	19780603	9999	9999	0	0	0	
GHCND:USC00417388	RAINBOW TX US	198.1	32.26667	-97.7	19780604	9999	9999	0	0	0	
GHCND:USC00417388	RAINBOW TX US	198.1	32.26667	-97.7	19780605	9999	9999	0	0	0	
GHCND:USC00417388	RAINBOW TX US	198.1	32.26667	-97.7	19780606	9999	9999	0	0	0	
GHCND:USC00417388	RAINBOW TX US	198.1	32.26667	-97.7	19780607	9999	9999	51	0	0	
GHCND:USC00417388	RAINBOW TX US	198.1	32.26667	-97.7	19780608	9999	9999	0	0	0	
GHCND:USC00417388	RAINBOW TX US	198.1	32.26667	-97.7	19780609	9999	9999	0	0	0	
GHCND:USC00417388	RAINBOW TX US	198.1	32.26667	-97.7	19780610	9999	9999	0	0	0	
GHCND:USC00417388	RAINBOW TX US	198.1	32.26667	-97.7	19780611	9999	9999	0	0	0	
GHCND:USC00417388	RAINBOW TX US	198.1	32.26667	-97.7	19780612	9999	9999	0	0	0	
GHCND:USC00417388	RAINBOW TX US	198.1	32.26667	-97.7	19780613	9999	9999	0	0	0	
GHCND:USC00417388	RAINBOW TX US	198.1	32.26667	-97.7	19780614	9999	9999	0	0	0	





STATION	STATION_NAME	ELEVATION	LATITUDE	LONGITUDE	DATE	DAPR	MDPR	PRCP	SNOW	SNWD
GHCND:USC00417388	RAINBOW TX US	198.1	32.26667	-97.7	19780726	9999	9999	0	0	0
GHCND:USC00417388	RAINBOW TX US	198.1	32.26667	-97.7	19780727	9999	9999	0	0	0
GHCND:USC00417388	RAINBOW TX US	198.1	32.26667	-97.7	19780728	9999	9999	0	0	0
GHCND:USC00417388	RAINBOW TX US	198.1	32.26667	-97.7	19780729	9999	9999	0	0	0
GHCND:USC00417388	RAINBOW TX US	198.1	32.26667	-97.7	19780730	9999	9999	0	0	0
GHCND:USC00417388	RAINBOW TX US	198.1	32.26667	-97.7	19780731	9999	9999	0	0	0
GHCND:USC00417388	RAINBOW TX US	198.1	32.26667	-97.7	19780801	9999	9999	0	0	0
GHCND:USC00417388	RAINBOW TX US	198.1	32.26667	-97.7	19780802	9999	9999	0	0	0
GHCND:USC00417388	RAINBOW TX US	198.1	32.26667	-97.7	19780803	9999	9999	13	0	0
GHCND:USC00417388	RAINBOW TX US	198.1	32.26667	-97.7	19780804	9999	9999	0	0	0
GHCND:USC00417388	RAINBOW TX US	198.1	32.26667	-97.7	19780805	9999	9999	64	0	0
GHCND:USC00417388	RAINBOW TX US	198.1	32.26667	-97.7	19780806	9999	9999	0	0	0
GHCND:USC00417388	RAINBOW TX US	198.1	32.26667	-97.7	19780807	9999	9999	0	0	0
GHCND:USC00417388	RAINBOW TX US	198.1	32.26667	-97.7	19780808	9999	9999	0	0	0
GHCND:USC00417388	RAINBOW TX US	198.1	32.26667	-97.7	19780809	9999	9999	0	0	0
GHCND:USC00417388	RAINBOW TX US	198.1	32.26667	-97.7	19780810	9999	9999	0	0	0
GHCND:USC00417388	RAINBOW TX US	198.1	32.26667	-97.7	19780811	9999	9999	0	0	0
GHCND:USC00417388	RAINBOW TX US	198.1	32.26667	-97.7	19780812	9999	9999	0	0	0
GHCND:USC00417388	RAINBOW TX US	198.1	32.26667	-97.7	19780813	9999	9999	0	0	0
GHCND:USC00417388	RAINBOW TX US	198.1	32.26667	-97.7	19780814	9999	9999	0	0	0
GHCND:USC00417388	RAINBOW TX US	198.1	32.26667	-97.7	19780815	9999	9999	0	0	0
GHCND:USC00417388	RAINBOW TX US	198.1	32.26667	-97.7	19780816	9999	9999	0	0	0
GHCND:USC00417388	RAINBOW TX US	198.1	32.26667	-97.7	19780817	9999	9999	0	0	0
GHCND:USC00417388	RAINBOW TX US	198.1	32.26667	-97.7	19780818	9999	9999	0	0	0
GHCND:USC00417388	RAINBOW TX US	198.1	32.26667	-97.7	19780819	9999	9999	0	0	0
GHCND:USC00417388	RAINBOW TX US	198.1	32.26667	-97.7	19780820	9999	9999	0	0	0
GHCND:USC00417388	RAINBOW TX US	198.1	32.26667	-97.7	19780821	9999	9999	0	0	0
GHCND:USC00417388	RAINBOW TX US	198.1	32.26667	-97.7	19780822	9999	9999	89	0	0
GHCND:USC00417388	RAINBOW TX US	198.1	32.26667	-97.7	19780823	9999	9999	0	0	0
GHCND:USC00417388	RAINBOW TX US	198.1	32.26667	-97.7	19780824	9999	9999	0	0	0
GHCND:USC00417388	RAINBOW TX US	198.1	32.26667	-97.7	19780825	9999	9999	0	0	0
GHCND:USC00417388	RAINBOW TX US	198.1	32.26667	-97.7	19780826	9999	9999	0	0	0
GHCND:USC00417388	RAINBOW TX US	198.1	32.26667	-97.7	19780827	9999	9999	0	0	0
GHCND:USC00417388	RAINBOW TX US	198.1	32.26667	-97.7	19780828	9999	9999	0	0	0
GHCND:USC00417388	RAINBOW TX US	198.1	32.26667	-97.7	19780829	9999	9999	25	0	0
GHCND:USC00417388	RAINBOW TX US	198.1	32.26667	-97.7	19780830	9999	9999	51	0	0
GHCND:USC00417388	RAINBOW TX US	198.1	32.26667	-97.7	19780831	9999	9999	0	0	0
GHCND:USC00417388	RAINBOW TX US	198.1	32.26667	-97.7	19780901	9999	9999	0	0	0
GHCND:USC00417388	RAINBOW TX US	198.1	32.26667	-97.7	19780902	9999	9999	152	0	0
GHCND:USC00417388	RAINBOW TX US	198.1	32.26667	-97.7	19780903	9999	9999	0	0	0
GHCND:USC00417388	RAINBOW TX US	198.1	32.26667	-97.7	19780904	9999	9999	0	0	0

STATION	STATION_NAME	ELEVATION	LATITUDE	LONGITUDE	DATE	DAPR	MDPR	PRCP	SNOW	SNWD
GHCND:USC00417388	RAINBOW TX US	198.1	32.26667	-97.7	19780905	9999	9999	114	0	0
GHCND:USC00417388	RAINBOW TX US	198.1	32.26667	-97.7	19780906	9999	9999	0	0	0
GHCND:USC00417388	RAINBOW TX US	198.1	32.26667	-97.7	19780907	9999	9999	0	0	0
GHCND:USC00417388	RAINBOW TX US	198.1	32.26667	-97.7	19780908	9999	9999	13	0	0
GHCND:USC00417388	RAINBOW TX US	198.1	32.26667	-97.7	19780909	9999	9999	0	0	0
GHCND:USC00417388	RAINBOW TX US	198.1	32.26667	-97.7	19780910	9999	9999	0	0	0
GHCND:USC00417388	RAINBOW TX US	198.1	32.26667	-97.7	19780911	9999	9999	0	0	0
GHCND:USC00417388	RAINBOW TX US	198.1	32.26667	-97.7	19780912	9999	9999	0	0	0
GHCND:USC00417388	RAINBOW TX US	198.1	32.26667	-97.7	19780913	9999	9999	0	0	0
GHCND:USC00417388	RAINBOW TX US	198.1	32.26667	-97.7	19780914	9999	9999	0	0	0
GHCND:USC00417388	RAINBOW TX US	198.1	32.26667	-97.7	19780915	9999	9999	0	0	0
GHCND:USC00417388	RAINBOW TX US	198.1	32.26667	-97.7	19780916	9999	9999	0	0	0
GHCND:USC00417388	RAINBOW TX US	198.1	32.26667	-97.7	19780917	9999	9999	0	0	0
GHCND:USC00417388	RAINBOW TX US	198.1	32.26667	-97.7	19780918	9999	9999	0	0	0
GHCND:USC00417388	RAINBOW TX US	198.1	32.26667	-97.7	19780919	9999	9999	0	0	0
GHCND:USC00417388	RAINBOW TX US	198.1	32.26667	-97.7	19780920	9999	9999	0	0	0
GHCND:USC00417388	RAINBOW TX US	198.1	32.26667	-97.7	19780921	9999	9999	0	0	0
GHCND:USC00417388	RAINBOW TX US	198.1	32.26667	-97.7	19780922	9999	9999	0	0	0
GHCND:USC00417388	RAINBOW TX US	198.1	32.26667	-97.7	19780923	9999	9999	0	0	0
GHCND:USC00417388	RAINBOW TX US	198.1	32.26667	-97.7	19780924	9999	9999	0	0	0
GHCND:USC00417388	RAINBOW TX US	198.1	32.26667	-97.7	19780925	9999	9999	0	0	0
GHCND:USC00417388	RAINBOW TX US	198.1	32.26667	-97.7	19780926	9999	9999	0	0	0
GHCND:USC00417388	RAINBOW TX US	198.1	32.26667	-97.7	19780927	9999	9999	38	0	0
GHCND:USC00417388	RAINBOW TX US	198.1	32.26667	-97.7	19780928	9999	9999	0	0	0
GHCND:USC00417388	RAINBOW TX US	198.1	32.26667	-97.7	19780929	9999	9999	0	0	0
GHCND:USC00417388	RAINBOW TX US	198.1	32.26667	-97.7	19780930	9999	9999	0	0	0
GHCND:USC00417388	RAINBOW TX US	198.1	32.26667	-97.7	19781001	9999	9999	0	0	0
GHCND:USC00417388	RAINBOW TX US	198.1	32.26667	-97.7	19781002	9999	9999	0	0	0
GHCND:USC00417388	RAINBOW TX US	198.1	32.26667	-97.7	19781003	9999	9999	0	0	0
GHCND:USC00417388	RAINBOW TX US	198.1	32.26667	-97.7	19781004	9999	9999	0	0	0
GHCND:USC00417388	RAINBOW TX US	198.1	32.26667	-97.7	19781005	9999	9999	0	0	0
GHCND:USC00417388	RAINBOW TX US	198.1	32.26667	-97.7	19781006	9999	9999	51	0	0
GHCND:USC00417388	RAINBOW TX US	198.1	32.26667	-97.7	19781007	9999	9999	0	0	0
GHCND:USC00417388	RAINBOW TX US	198.1	32.26667	-97.7	19781008	9999	9999	0	0	0
GHCND:USC00417388	RAINBOW TX US	198.1	32.26667	-97.7	19781009	9999	9999	0	0	0
GHCND:USC00417388	RAINBOW TX US	198.1	32.26667	-97.7	19781010	9999	9999	0	0	0
GHCND:USC00417388	RAINBOW TX US	198.1	32.26667	-97.7	19781011	9999	9999	0	0	0
GHCND:USC00417388	RAINBOW TX US	198.1	32.26667	-97.7	19781012	9999	9999	0	0	0
GHCND:USC00417388	RAINBOW TX US	198.1	32.26667	-97.7	19781013	9999	9999	0	0	0
GHCND:USC00417388	RAINBOW TX US	198.1	32.26667	-97.7	19781014	9999	9999	0	0	0
GHCND:USC00417388	RAINBOW TX US	198.1	32.26667	-97.7	19781015	9999	9999	0	0	0

STATION	STATION_NAME	ELEVATION	LATITUDE	LONGITUDE	DATE	DAPR	MDPR	PRCP	SNOW	SNWD
GHCND:USC00417388	RAINBOW TX US	198.1	32.26667	-97.7	19781016	9999	9999	0	0	0
GHCND:USC00417388	RAINBOW TX US	198.1	32.26667	-97.7	19781017	9999	9999	0	0	0
GHCND:USC00417388	RAINBOW TX US	198.1	32.26667	-97.7	19781018	9999	9999	0	0	0
GHCND:USC00417388	RAINBOW TX US	198.1	32.26667	-97.7	19781019	9999	9999	0	0	0
GHCND:USC00417388	RAINBOW TX US	198.1	32.26667	-97.7	19781020	9999	9999	0	0	0
GHCND:USC00417388	RAINBOW TX US	198.1	32.26667	-97.7	19781021	9999	9999	0	0	0
GHCND:USC00417388	RAINBOW TX US	198.1	32.26667	-97.7	19781022	9999	9999	0	0	0
GHCND:USC00417388	RAINBOW TX US	198.1	32.26667	-97.7	19781023	9999	9999	0	0	0
GHCND:USC00417388	RAINBOW TX US	198.1	32.26667	-97.7	19781024	9999	9999	0	0	0
GHCND:USC00417388	RAINBOW TX US	198.1	32.26667	-97.7	19781025	9999	9999	0	0	0
GHCND:USC00417388	RAINBOW TX US	198.1	32.26667	-97.7	19781026	9999	9999	25	0	0
GHCND:USC00417388	RAINBOW TX US	198.1	32.26667	-97.7	19781027	9999	9999	0	0	0
GHCND:USC00417388	RAINBOW TX US	198.1	32.26667	-97.7	19781028	9999	9999	0	0	0
GHCND:USC00417388	RAINBOW TX US	198.1	32.26667	-97.7	19781029	9999	9999	0	0	0
GHCND:USC00417388	RAINBOW TX US	198.1	32.26667	-97.7	19781030	9999	9999	0	0	0
GHCND:USC00417388	RAINBOW TX US	198.1	32.26667	-97.7	19781031	9999	9999	0	0	0
GHCND:USC00417388	RAINBOW TX US	198.1	32.26667	-97.7	19781101	9999	9999	0	0	0
GHCND:USC00417388	RAINBOW TX US	198.1	32.26667	-97.7	19781102	9999	9999	0	0	0
GHCND:USC00417388	RAINBOW TX US	198.1	32.26667	-97.7	19781103	9999	9999	0	0	0
GHCND:USC00417388	RAINBOW TX US	198.1	32.26667	-97.7	19781104	9999	9999	0	0	0
GHCND:USC00417388	RAINBOW TX US	198.1	32.26667	-97.7	19781105	9999	9999	0	0	0
GHCND:USC00417388	RAINBOW TX US	198.1	32.26667	-97.7	19781106	9999	9999	343	0	0
GHCND:USC00417388	RAINBOW TX US	198.1	32.26667	-97.7	19781107	9999	9999	0	0	0
GHCND:USC00417388	RAINBOW TX US	198.1	32.26667	-97.7	19781108	9999	9999	0	0	0
GHCND:USC00417388	RAINBOW TX US	198.1	32.26667	-97.7	19781109	9999	9999	0	0	0
GHCND:USC00417388	RAINBOW TX US	198.1	32.26667	-97.7	19781110	9999	9999	0	0	0
GHCND:USC00417388	RAINBOW TX US	198.1	32.26667	-97.7	19781111	9999	9999	0	0	0
GHCND:USC00417388	RAINBOW TX US	198.1	32.26667	-97.7	19781112	9999	9999	0	0	0
GHCND:USC00417388	RAINBOW TX US	198.1	32.26667	-97.7	19781113	9999	9999	0	0	0
GHCND:USC00417388	RAINBOW TX US	198.1	32.26667	-97.7	19781114	9999	9999	0	0	0
GHCND:USC00417388	RAINBOW TX US	198.1	32.26667	-97.7	19781115	9999	9999	165	0	0
GHCND:USC00417388	RAINBOW TX US	198.1	32.26667	-97.7	19781116	9999	9999	241	0	0
GHCND:USC00417388	RAINBOW TX US	198.1	32.26667	-97.7	19781117	9999	9999	89	0	0
GHCND:USC00417388	RAINBOW TX US	198.1	32.26667	-97.7	19781118	9999	9999	0	0	0
GHCND:USC00417388	RAINBOW TX US	198.1	32.26667	-97.7	19781119	9999	9999	89	0	0
GHCND:USC00417388	RAINBOW TX US	198.1	32.26667	-97.7	19781120	9999	9999	46	0	0
GHCND:USC00417388	RAINBOW TX US	198.1	32.26667	-97.7	19781121	9999	9999	9999	0	0
GHCND:USC00417388	RAINBOW TX US	198.1	32.26667	-97.7	19781122	9999	9999	9999	0	0
GHCND:USC00417388	RAINBOW TX US	198.1	32.26667	-97.7	19781123	9999	9999	9999	0	0
GHCND:USC00417388	RAINBOW TX US	198.1	32.26667	-97.7	19781124	9999	9999	9999	0	0
GHCND:USC00417388	RAINBOW TX US	198.1	32.26667	-97.7	19781125	9999	9999	9999	0	0



STATION	STATION_NAME	ELEVATION	LATITUDE	LONGITUDE	DATE	DAPR	MDPR	PRCP	SNOW	SNWD
GHCND:USC00417388	RAINBOW TX US	198.1	32.26667	-97.7	19790111	9999	9999	178	9999	9999
GHCND:USC00417388	RAINBOW TX US	198.1	32.26667	-97.7	19790112	9999	9999	0	9999	9999
GHCND:USC00417388	RAINBOW TX US	198.1	32.26667	-97.7	19790113	9999	9999	0	9999	9999
GHCND:USC00417388	RAINBOW TX US	198.1	32.26667	-97.7	19790114	9999	9999	0	9999	9999
GHCND:USC00417388	RAINBOW TX US	198.1	32.26667	-97.7	19790115	9999	9999	0	9999	9999
GHCND:USC00417388	RAINBOW TX US	198.1	32.26667	-97.7	19790116	9999	9999	0	9999	9999
GHCND:USC00417388	RAINBOW TX US	198.1	32.26667	-97.7	19790117	9999	9999	0	9999	9999
GHCND:USC00417388	RAINBOW TX US	198.1	32.26667	-97.7	19790120	3	597	9999	9999	9999
GHCND:USC00417388	RAINBOW TX US	198.1	32.26667	-97.7	19790121	9999	9999	0	9999	9999
GHCND:USC00417388	RAINBOW TX US	198.1	32.26667	-97.7	19790122	9999	9999	0	9999	9999
GHCND:USC00417388	RAINBOW TX US	198.1	32.26667	-97.7	19790123	9999	9999	0	9999	9999
GHCND:USC00417388	RAINBOW TX US	198.1	32.26667	-97.7	19790124	9999	9999	0	9999	9999
GHCND:USC00417388	RAINBOW TX US	198.1	32.26667	-97.7	19790125	9999	9999	0	9999	9999
GHCND:USC00417388	RAINBOW TX US	198.1	32.26667	-97.7	19790126	9999	9999	102	9999	9999
GHCND:USC00417388	RAINBOW TX US	198.1	32.26667	-97.7	19790127	9999	9999	0	9999	9999
GHCND:USC00417388	RAINBOW TX US	198.1	32.26667	-97.7	19790128	9999	9999	0	9999	9999
GHCND:USC00417388	RAINBOW TX US	198.1	32.26667	-97.7	19790129	9999	9999	0	9999	9999
GHCND:USC00417388	RAINBOW TX US	198.1	32.26667	-97.7	19790130	9999	9999	0	9999	9999
GHCND:USC00417388	RAINBOW TX US	198.1	32.26667	-97.7	19790131	9999	9999	0	9999	9999
GHCND:USC00417388	RAINBOW TX US	198.1	32.26667	-97.7	19790201	9999	9999	0	9999	9999
GHCND:USC00417388	RAINBOW TX US	198.1	32.26667	-97.7	19790202	9999	9999	0	9999	9999
GHCND:USC00417388	RAINBOW TX US	198.1	32.26667	-97.7	19790203	9999	9999	0	9999	9999
GHCND:USC00417388	RAINBOW TX US	198.1	32.26667	-97.7	19790204	9999	9999	0	9999	9999
GHCND:USC00417388	RAINBOW TX US	198.1	32.26667	-97.7	19790205	9999	9999	127	9999	9999
GHCND:USC00417388	RAINBOW TX US	198.1	32.26667	-97.7	19790206	9999	9999	140	9999	9999
GHCND:USC00417388	RAINBOW TX US	198.1	32.26667	-97.7	19790207	9999	9999	0	9999	9999
GHCND:USC00417388	RAINBOW TX US	198.1	32.26667	-97.7	19790208	9999	9999	0	9999	9999
GHCND:USC00417388	RAINBOW TX US	198.1	32.26667	-97.7	19790209	9999	9999	0	9999	9999
GHCND:USC00417388	RAINBOW TX US	198.1	32.26667	-97.7	19790210	9999	9999	0	9999	9999
GHCND:USC00417388	RAINBOW TX US	198.1	32.26667	-97.7	19790211	9999	9999	0	9999	9999
GHCND:USC00417388	RAINBOW TX US	198.1	32.26667	-97.7	19790212	9999	9999	0	9999	9999
GHCND:USC00417388	RAINBOW TX US	198.1	32.26667	-97.7	19790213	9999	9999	0	9999	9999
GHCND:USC00417388	RAINBOW TX US	198.1	32.26667	-97.7	19790214	9999	9999	0	9999	9999
GHCND:USC00417388	RAINBOW TX US	198.1	32.26667	-97.7	19790215	9999	9999	0	9999	9999
GHCND:USC00417388	RAINBOW TX US	198.1	32.26667	-97.7	19790216	9999	9999	0	9999	9999
GHCND:USC00417388	RAINBOW TX US	198.1	32.26667	-97.7	19790217	9999	9999	127	9999	9999
GHCND:USC00417388	RAINBOW TX US	198.1	32.26667	-97.7	19790218	9999	9999	0	9999	9999
GHCND:USC00417388	RAINBOW TX US	198.1	32.26667	-97.7	19790219	9999	9999	0	9999	9999
GHCND:USC00417388	RAINBOW TX US	198.1	32.26667	-97.7	19790220	9999	9999	0	9999	9999
GHCND:USC00417388	RAINBOW TX US	198.1	32.26667	-97.7	19790221	9999	9999	0	9999	9999
GHCND:USC00417388	RAINBOW TX US	198.1	32.26667	-97.7	19790222	9999	9999	0	9999	9999

STATION	STATION_NAME	ELEVATION	LATITUDE	LONGITUDE	DATE	DAPR	MDPR	PRCP	SNOW	SNWD
GHCND:USC00417388	RAINBOW TX US	198.1	32.26667	-97.7	19790223	9999	9999	0	9999	9999
GHCND:USC00417388	RAINBOW TX US	198.1	32.26667	-97.7	19790224	9999	9999	102	9999	9999
GHCND:USC00417388	RAINBOW TX US	198.1	32.26667	-97.7	19790225	9999	9999	64	9999	9999
GHCND:USC00417388	RAINBOW TX US	198.1	32.26667	-97.7	19790226	9999	9999	0	9999	9999
GHCND:USC00417388	RAINBOW TX US	198.1	32.26667	-97.7	19790227	9999	9999	0	9999	9999
GHCND:USC00417388	RAINBOW TX US	198.1	32.26667	-97.7	19790228	9999	9999	0	9999	9999
GHCND:USC00417388	RAINBOW TX US	198.1	32.26667	-97.7	19790301	9999	9999	0	0	0
GHCND:USC00417388	RAINBOW TX US	198.1	32.26667	-97.7	19790302	9999	9999	0	0	0
GHCND:USC00417388	RAINBOW TX US	198.1	32.26667	-97.7	19790303	9999	9999	165	0	0
GHCND:USC00417388	RAINBOW TX US	198.1	32.26667	-97.7	19790304	9999	9999	0	0	0
GHCND:USC00417388	RAINBOW TX US	198.1	32.26667	-97.7	19790305	9999	9999	0	0	0
GHCND:USC00417388	RAINBOW TX US	198.1	32.26667	-97.7	19790306	9999	9999	0	0	0
GHCND:USC00417388	RAINBOW TX US	198.1	32.26667	-97.7	19790307	9999	9999	0	0	0
GHCND:USC00417388	RAINBOW TX US	198.1	32.26667	-97.7	19790308	9999	9999	0	0	0
GHCND:USC00417388	RAINBOW TX US	198.1	32.26667	-97.7	19790309	9999	9999	0	0	0
GHCND:USC00417388	RAINBOW TX US	198.1	32.26667	-97.7	19790310	9999	9999	0	0	0
GHCND:USC00417388	RAINBOW TX US	198.1	32.26667	-97.7	19790311	9999	9999	0	0	0
GHCND:USC00417388	RAINBOW TX US	198.1	32.26667	-97.7	19790312	9999	9999	0	0	0
GHCND:USC00417388	RAINBOW TX US	198.1	32.26667	-97.7	19790313	9999	9999	0	0	0
GHCND:USC00417388	RAINBOW TX US	198.1	32.26667	-97.7	19790314	9999	9999	0	0	0
GHCND:USC00417388	RAINBOW TX US	198.1	32.26667	-97.7	19790315	9999	9999	8	0	0
GHCND:USC00417388	RAINBOW TX US	198.1	32.26667	-97.7	19790316	9999	9999	356	0	0
GHCND:USC00417388	RAINBOW TX US	198.1	32.26667	-97.7	19790317	9999	9999	0	0	0
GHCND:USC00417388	RAINBOW TX US	198.1	32.26667	-97.7	19790318	9999	9999	0	0	0
GHCND:USC00417388	RAINBOW TX US	198.1	32.26667	-97.7	19790319	9999	9999	102	0	0
GHCND:USC00417388	RAINBOW TX US	198.1	32.26667	-97.7	19790320	9999	9999	457	0	0
GHCND:USC00417388	RAINBOW TX US	198.1	32.26667	-97.7	19790321	9999	9999	8	0	0
GHCND:USC00417388	RAINBOW TX US	198.1	32.26667	-97.7	19790322	9999	9999	114	0	0
GHCND:USC00417388	RAINBOW TX US	198.1	32.26667	-97.7	19790323	9999	9999	0	0	0
GHCND:USC00417388	RAINBOW TX US	198.1	32.26667	-97.7	19790324	9999	9999	0	0	0
GHCND:USC00417388	RAINBOW TX US	198.1	32.26667	-97.7	19790325	9999	9999	0	0	0
GHCND:USC00417388	RAINBOW TX US	198.1	32.26667	-97.7	19790326	9999	9999	0	0	0
GHCND:USC00417388	RAINBOW TX US	198.1	32.26667	-97.7	19790327	9999	9999	147	0	0
GHCND:USC00417388	RAINBOW TX US	198.1	32.26667	-97.7	19790328	9999	9999	0	0	0
GHCND:USC00417388	RAINBOW TX US	198.1	32.26667	-97.7	19790329	9999	9999	0	0	0
GHCND:USC00417388	RAINBOW TX US	198.1	32.26667	-97.7	19790330	9999	9999	305	0	0
GHCND:USC00417388	RAINBOW TX US	198.1	32.26667	-97.7	19790331	9999	9999	0	0	0
GHCND:USC00417388	RAINBOW TX US	198.1	32.26667	-97.7	19790401	9999	9999	0	0	0
GHCND:USC00417388	RAINBOW TX US	198.1	32.26667	-97.7	19790402	9999	9999	0	0	0
GHCND:USC00417388	RAINBOW TX US	198.1	32.26667	-97.7	19790403	9999	9999	0	0	0
GHCND:USC00417388	RAINBOW TX US	198.1	32.26667	-97.7	19790404	9999	9999	0	0	0

STATION	STATION_NAME	ELEVATION	LATITUDE	LONGITUDE	DATE	DAPR	MDPR	PRCP	SNOW	SNWD	
GHCND:USC00417388	RAINBOW TX US	198.1	32.26667	-97.7	19790405	9999	9999	0	0	0	
GHCND:USC00417388	RAINBOW TX US	198.1	32.26667	-97.7	19790406	9999	9999	0	0	0	
GHCND:USC00417388	RAINBOW TX US	198.1	32.26667	-97.7	19790407	9999	9999	0	0	0	
GHCND:USC00417388	RAINBOW TX US	198.1	32.26667	-97.7	19790408	9999	9999	0	0	0	
GHCND:USC00417388	RAINBOW TX US	198.1	32.26667	-97.7	19790409	9999	9999	0	0	0	
GHCND:USC00417388	RAINBOW TX US	198.1	32.26667	-97.7	19790410	9999	9999	0	0	0	
GHCND:USC00417388	RAINBOW TX US	198.1	32.26667	-97.7	19790411	9999	9999	178	0	0	
GHCND:USC00417388	RAINBOW TX US	198.1	32.26667	-97.7	19790412	9999	9999	0	0	0	
GHCND:USC00417388	RAINBOW TX US	198.1	32.26667	-97.7	19790413	9999	9999	0	0	0	
GHCND:USC00417388	RAINBOW TX US	198.1	32.26667	-97.7	19790414	9999	9999	0	0	0	
GHCND:USC00417388	RAINBOW TX US	198.1	32.26667	-97.7	19790415	9999	9999	0	0	0	
GHCND:USC00417388	RAINBOW TX US	198.1	32.26667	-97.7	19790416	9999	9999	0	0	0	
GHCND:USC00417388	RAINBOW TX US	198.1	32.26667	-97.7	19790417	9999	9999	0	0	0	
GHCND:USC00417388	RAINBOW TX US	198.1	32.26667	-97.7	19790418	9999	9999	432	0	0	
GHCND:USC00417388	RAINBOW TX US	198.1	32.26667	-97.7	19790419	9999	9999	0	0	0	
GHCND:USC00417388	RAINBOW TX US	198.1	32.26667	-97.7	19790420	9999	9999	0	0	0	
GHCND:USC00417388	RAINBOW TX US	198.1	32.26667	-97.7	19790421	9999	9999	0	0	0	
GHCND:USC00417388	RAINBOW TX US	198.1	32.26667	-97.7	19790422	9999	9999	0	0	0	
GHCND:USC00417388	RAINBOW TX US	198.1	32.26667	-97.7	19790423	9999	9999	0	0	0	
GHCND:USC00417388	RAINBOW TX US	198.1	32.26667	-97.7	19790424	9999	9999	0	0	0	
GHCND:USC00417388	RAINBOW TX US	198.1	32.26667	-97.7	19790425	9999	9999	0	0	0	
GHCND:USC00417388	RAINBOW TX US	198.1	32.26667	-97.7	19790426	9999	9999	0	0	0	
GHCND:USC00417388	RAINBOW TX US	198.1	32.26667	-97.7	19790427	9999	9999	38	0	0	
GHCND:USC00417388	RAINBOW TX US	198.1	32.26667	-97.7	19790428	9999	9999	0	0	0	
GHCND:USC00417388	RAINBOW TX US	198.1	32.26667	-97.7	19790429	9999	9999	0	0	0	
GHCND:USC00417388	RAINBOW TX US	198.1	32.26667	-97.7	19790430	9999	9999	0	0	0	
GHCND:USC00417388	RAINBOW TX US	198.1	32.26667	-97.7	19790501	9999	9999	330	0	0	
GHCND:USC00417388	RAINBOW TX US	198.1	32.26667	-97.7	19790502	9999	9999	127	0	0	
GHCND:USC00417388	RAINBOW TX US	198.1	32.26667	-97.7	19790503	9999	9999	0	0	0	
GHCND:USC00417388	RAINBOW TX US	198.1	32.26667	-97.7	19790504	9999	9999	940	0	0	
GHCND:USC00417388	RAINBOW TX US	198.1	32.26667	-97.7	19790505	9999	9999	0	0	0	
GHCND:USC00417388	RAINBOW TX US	198.1	32.26667	-97.7	19790506	9999	9999	0	0	0	
GHCND:USC00417388	RAINBOW TX US	198.1	32.26667	-97.7	19790507	9999	9999	0	0	0	
GHCND:USC00417388	RAINBOW TX US	198.1	32.26667	-97.7	19790508	9999	9999	0	0	0	
GHCND:USC00417388	RAINBOW TX US	198.1	32.26667	-97.7	19790509	9999	9999	0	0	0	
GHCND:USC00417388	RAINBOW TX US	198.1	32.26667	-97.7	19790510	9999	9999	0	0	0	
GHCND:USC00417388	RAINBOW TX US	198.1	32.26667	-97.7	19790511	9999	9999	0	0	0	
GHCND:USC00417388	RAINBOW TX US	198.1	32.26667	-97.7	19790512	9999	9999	0	0	0	
GHCND:USC00417388	RAINBOW TX US	198.1	32.26667	-97.7	19790513	9999	9999	0	0	0	
GHCND:USC00417388	RAINBOW TX US	198.1	32.26667	-97.7	19790514	9999	9999	0	0	0	
GHCND:USC00417388	RAINBOW TX US	198.1	32.26667	-97.7	19790515	9999	9999	0	0	0	



STATION	STATION_NAME	ELEVATION	LATITUDE	LONGITUDE	DATE	DAPR	MDPR	PRCP	SNOW	SNWD	
GHCND:USC00417388	RAINBOW TX US	198.1	32.26667	-97.7	19790516	9999	9999	0	0	0	
GHCND:USC00417388	RAINBOW TX US	198.1	32.26667	-97.7	19790517	9999	9999	0	0	0	
GHCND:USC00417388	RAINBOW TX US	198.1	32.26667	-97.7	19790518	9999	9999	0	0	0	
GHCND:USC00417388	RAINBOW TX US	198.1	32.26667	-97.7	19790519	9999	9999	0	0	0	
GHCND:USC00417388	RAINBOW TX US	198.1	32.26667	-97.7	19790520	9999	9999	0	0	0	
GHCND:USC00417388	RAINBOW TX US	198.1	32.26667	-97.7	19790521	9999	9999	0	0	0	
GHCND:USC00417388	RAINBOW TX US	198.1	32.26667	-97.7	19790522	9999	9999	76	0	0	
GHCND:USC00417388	RAINBOW TX US	198.1	32.26667	-97.7	19790523	9999	9999	0	0	0	
GHCND:USC00417388	RAINBOW TX US	198.1	32.26667	-97.7	19790524	9999	9999	0	0	0	
GHCND:USC00417388	RAINBOW TX US	198.1	32.26667	-97.7	19790525	9999	9999	0	0	0	
GHCND:USC00417388	RAINBOW TX US	198.1	32.26667	-97.7	19790526	9999	9999	0	0	0	
GHCND:USC00417388	RAINBOW TX US	198.1	32.26667	-97.7	19790527	9999	9999	0	0	0	
GHCND:USC00417388	RAINBOW TX US	198.1	32.26667	-97.7	19790528	9999	9999	0	0	0	
GHCND:USC00417388	RAINBOW TX US	198.1	32.26667	-97.7	19790529	9999	9999	394	0	0	
GHCND:USC00417388	RAINBOW TX US	198.1	32.26667	-97.7	19790530	9999	9999	0	0	0	
GHCND:USC00417388	RAINBOW TX US	198.1	32.26667	-97.7	19790531	9999	9999	0	0	0	
GHCND:USC00417388	RAINBOW TX US	198.1	32.26667	-97.7	19790601	9999	9999	0	0	0	
GHCND:USC00417388	RAINBOW TX US	198.1	32.26667	-97.7	19790602	9999	9999	122	0	0	
GHCND:USC00417388	RAINBOW TX US	198.1	32.26667	-97.7	19790603	9999	9999	0	0	0	
GHCND:USC00417388	RAINBOW TX US	198.1	32.26667	-97.7	19790604	9999	9999	0	0	0	
GHCND:USC00417388	RAINBOW TX US	198.1	32.26667	-97.7	19790605	9999	9999	381	0	0	
GHCND:USC00417388	RAINBOW TX US	198.1	32.26667	-97.7	19790606	9999	9999	0	0	0	
GHCND:USC00417388	RAINBOW TX US	198.1	32.26667	-97.7	19790607	9999	9999	0	0	0	
GHCND:USC00417388	RAINBOW TX US	198.1	32.26667	-97.7	19790608	9999	9999	0	0	0	
GHCND:USC00417388	RAINBOW TX US	198.1	32.26667	-97.7	19790609	9999	9999	0	0	0	
GHCND:USC00417388	RAINBOW TX US	198.1	32.26667	-97.7	19790610	9999	9999	0	0	0	
GHCND:USC00417388	RAINBOW TX US	198.1	32.26667	-97.7	19790611	9999	9999	0	0	0	
GHCND:USC00417388	RAINBOW TX US	198.1	32.26667	-97.7	19790612	9999	9999	0	0	0	
GHCND:USC00417388	RAINBOW TX US	198.1	32.26667	-97.7	19790613	9999	9999	0	0	0	
GHCND:USC00417388	RAINBOW TX US	198.1	32.26667	-97.7	19790614	9999	9999	0	0	0	
GHCND:USC00417388	RAINBOW TX US	198.1	32.26667	-97.7	19790615	9999	9999	0	0	0	
GHCND:USC00417388	RAINBOW TX US	198.1	32.26667	-97.7	19790616	9999	9999	0	0	0	
GHCND:USC00417388	RAINBOW TX US	198.1	32.26667	-97.7	19790617	9999	9999	0	0	0	
GHCND:USC00417388	RAINBOW TX US	198.1	32.26667	-97.7	19790618	9999	9999	0	0	0	
GHCND:USC00417388	RAINBOW TX US	198.1	32.26667	-97.7	19790619	9999	9999	0	0	0	
GHCND:USC00417388	RAINBOW TX US	198.1	32.26667	-97.7	19790620	9999	9999	0	0	0	
GHCND:USC00417388	RAINBOW TX US	198.1	32.26667	-97.7	19790621	9999	9999	0	0	0	
GHCND:USC00417388	RAINBOW TX US	198.1	32.26667	-97.7	19790622	9999	9999	0	0	0	
GHCND:USC00417388	RAINBOW TX US	198.1	32.26667	-97.7	19790623	9999	9999	0	0	0	
GHCND:USC00417388	RAINBOW TX US	198.1	32.26667	-97.7	19790624	9999	9999	0	0	0	
GHCND:USC00417388	RAINBOW TX US	198.1	32.26667	-97.7	19790625	9999	9999	0	0	0	

STATION	STATION_NAME	ELEVATION	LATITUDE	LONGITUDE	DATE	DAPR	MDPR	PRCP	SNOW	SNWD
GHCND:USC00417388	RAINBOW TX US	198.1	32.26667	-97.7	19790626	9999	9999	132	0	0
GHCND:USC00417388	RAINBOW TX US	198.1	32.26667	-97.7	19790627	9999	9999	0	0	0
GHCND:USC00417388	RAINBOW TX US	198.1	32.26667	-97.7	19790628	9999	9999	0	0	0
GHCND:USC00417388	RAINBOW TX US	198.1	32.26667	-97.7	19790629	9999	9999	0	0	0
GHCND:USC00417388	RAINBOW TX US	198.1	32.26667	-97.7	19790630	9999	9999	0	0	0
GHCND:USC00417388	RAINBOW TX US	198.1	32.26667	-97.7	19790701	9999	9999	0	0	0
GHCND:USC00417388	RAINBOW TX US	198.1	32.26667	-97.7	19790702	9999	9999	0	0	0
GHCND:USC00417388	RAINBOW TX US	198.1	32.26667	-97.7	19790703	9999	9999	0	0	0
GHCND:USC00417388	RAINBOW TX US	198.1	32.26667	-97.7	19790704	9999	9999	0	0	0
GHCND:USC00417388	RAINBOW TX US	198.1	32.26667	-97.7	19790705	9999	9999	0	0	0
GHCND:USC00417388	RAINBOW TX US	198.1	32.26667	-97.7	19790706	9999	9999	0	0	0
GHCND:USC00417388	RAINBOW TX US	198.1	32.26667	-97.7	19790707	9999	9999	13	0	0
GHCND:USC00417388	RAINBOW TX US	198.1	32.26667	-97.7	19790708	9999	9999	0	0	0
GHCND:USC00417388	RAINBOW TX US	198.1	32.26667	-97.7	19790709	9999	9999	0	0	0
GHCND:USC00417388	RAINBOW TX US	198.1	32.26667	-97.7	19790710	9999	9999	0	0	0
GHCND:USC00417388	RAINBOW TX US	198.1	32.26667	-97.7	19790711	9999	9999	0	0	0
GHCND:USC00417388	RAINBOW TX US	198.1	32.26667	-97.7	19790712	9999	9999	0	0	0
GHCND:USC00417388	RAINBOW TX US	198.1	32.26667	-97.7	19790713	9999	9999	0	0	0
GHCND:USC00417388	RAINBOW TX US	198.1	32.26667	-97.7	19790714	9999	9999	0	0	0
GHCND:USC00417388	RAINBOW TX US	198.1	32.26667	-97.7	19790715	9999	9999	0	0	0
GHCND:USC00417388	RAINBOW TX US	198.1	32.26667	-97.7	19790716	9999	9999	0	0	0
GHCND:USC00417388	RAINBOW TX US	198.1	32.26667	-97.7	19790717	9999	9999	0	0	0
GHCND:USC00417388	RAINBOW TX US	198.1	32.26667	-97.7	19790718	9999	9999	0	0	0
GHCND:USC00417388	RAINBOW TX US	198.1	32.26667	-97.7	19790719	9999	9999	0	0	0
GHCND:USC00417388	RAINBOW TX US	198.1	32.26667	-97.7	19790720	9999	9999	0	0	0
GHCND:USC00417388	RAINBOW TX US	198.1	32.26667	-97.7	19790721	9999	9999	0	0	0
GHCND:USC00417388	RAINBOW TX US	198.1	32.26667	-97.7	19790722	9999	9999	0	0	0
GHCND:USC00417388	RAINBOW TX US	198.1	32.26667	-97.7	19790723	9999	9999	0	0	0
GHCND:USC00417388	RAINBOW TX US	198.1	32.26667	-97.7	19790724	9999	9999	0	0	0
GHCND:USC00417388	RAINBOW TX US	198.1	32.26667	-97.7	19790725	9999	9999	0	0	0
GHCND:USC00417388	RAINBOW TX US	198.1	32.26667	-97.7	19790726	9999	9999	0	0	0
GHCND:USC00417388	RAINBOW TX US	198.1	32.26667	-97.7	19790727	9999	9999	0	0	0
GHCND:USC00417388	RAINBOW TX US	198.1	32.26667	-97.7	19790728	9999	9999	0	0	0
GHCND:USC00417388	RAINBOW TX US	198.1	32.26667	-97.7	19790729	9999	9999	0	0	0
GHCND:USC00417388	RAINBOW TX US	198.1	32.26667	-97.7	19790730	9999	9999	0	0	0
GHCND:USC00417388	RAINBOW TX US	198.1	32.26667	-97.7	19790731	9999	9999	0	0	0
GHCND:USC00417388	RAINBOW TX US	198.1	32.26667	-97.7	19790801	9999	9999	30	0	0
GHCND:USC00417388	RAINBOW TX US	198.1	32.26667	-97.7	19790802	9999	9999	56	0	0
GHCND:USC00417388	RAINBOW TX US	198.1	32.26667	-97.7	19790803	9999	9999	15	0	0
GHCND:USC00417388	RAINBOW TX US	198.1	32.26667	-97.7	19790804	9999	9999	0	0	0
GHCND:USC00417388	RAINBOW TX US	198.1	32.26667	-97.7	19790805	9999	9999	0	0	0

STATION	STATION_NAME	ELEVATION	LATITUDE	LONGITUDE	DATE	DAPR	MDPR	PRCP	SNOW	SNWD
GHCND:USC00417388	RAINBOW TX US	198.1	32.26667	-97.7	19790806	9999	9999	0	0	0
GHCND:USC00417388	RAINBOW TX US	198.1	32.26667	-97.7	19790807	9999	9999	0	0	0
GHCND:USC00417388	RAINBOW TX US	198.1	32.26667	-97.7	19790808	9999	9999	0	0	0
GHCND:USC00417388	RAINBOW TX US	198.1	32.26667	-97.7	19790809	9999	9999	0	0	0
GHCND:USC00417388	RAINBOW TX US	198.1	32.26667	-97.7	19790810	9999	9999	0	0	0
GHCND:USC00417388	RAINBOW TX US	198.1	32.26667	-97.7	19790811	9999	9999	178	0	0
GHCND:USC00417388	RAINBOW TX US	198.1	32.26667	-97.7	19790812	9999	9999	0	0	0
GHCND:USC00417388	RAINBOW TX US	198.1	32.26667	-97.7	19790813	9999	9999	0	0	0
GHCND:USC00417388	RAINBOW TX US	198.1	32.26667	-97.7	19790814	9999	9999	0	0	0
GHCND:USC00417388	RAINBOW TX US	198.1	32.26667	-97.7	19790815	9999	9999	0	0	0
GHCND:USC00417388	RAINBOW TX US	198.1	32.26667	-97.7	19790816	9999	9999	0	0	0
GHCND:USC00417388	RAINBOW TX US	198.1	32.26667	-97.7	19790817	9999	9999	0	0	0
GHCND:USC00417388	RAINBOW TX US	198.1	32.26667	-97.7	19790818	9999	9999	0	0	0
GHCND:USC00417388	RAINBOW TX US	198.1	32.26667	-97.7	19790819	9999	9999	0	0	0
GHCND:USC00417388	RAINBOW TX US	198.1	32.26667	-97.7	19790820	9999	9999	0	0	0
GHCND:USC00417388	RAINBOW TX US	198.1	32.26667	-97.7	19790821	9999	9999	38	0	0
GHCND:USC00417388	RAINBOW TX US	198.1	32.26667	-97.7	19790822	9999	9999	0	0	0
GHCND:USC00417388	RAINBOW TX US	198.1	32.26667	-97.7	19790823	9999	9999	0	0	0
GHCND:USC00417388	RAINBOW TX US	198.1	32.26667	-97.7	19790824	9999	9999	0	0	0
GHCND:USC00417388	RAINBOW TX US	198.1	32.26667	-97.7	19790825	9999	9999	0	0	0
GHCND:USC00417388	RAINBOW TX US	198.1	32.26667	-97.7	19790826	9999	9999	0	0	0
GHCND:USC00417388	RAINBOW TX US	198.1	32.26667	-97.7	19790827	9999	9999	0	0	0
GHCND:USC00417388	RAINBOW TX US	198.1	32.26667	-97.7	19790828	9999	9999	0	0	0
GHCND:USC00417388	RAINBOW TX US	198.1	32.26667	-97.7	19790829	9999	9999	0	0	0
GHCND:USC00417388	RAINBOW TX US	198.1	32.26667	-97.7	19790830	9999	9999	0	0	0
GHCND:USC00417388	RAINBOW TX US	198.1	32.26667	-97.7	19790831	9999	9999	0	0	0
GHCND:USC00417388	RAINBOW TX US	198.1	32.26667	-97.7	19790901	9999	9999	0	0	0
GHCND:USC00417388	RAINBOW TX US	198.1	32.26667	-97.7	19790902	9999	9999	0	0	0
GHCND:USC00417388	RAINBOW TX US	198.1	32.26667	-97.7	19790903	9999	9999	0	0	0
GHCND:USC00417388	RAINBOW TX US	198.1	32.26667	-97.7	19790904	9999	9999	0	0	0
GHCND:USC00417388	RAINBOW TX US	198.1	32.26667	-97.7	19790905	9999	9999	0	0	0
GHCND:USC00417388	RAINBOW TX US	198.1	32.26667	-97.7	19790906	9999	9999	0	0	0
GHCND:USC00417388	RAINBOW TX US	198.1	32.26667	-97.7	19790907	9999	9999	25	0	0
GHCND:USC00417388	RAINBOW TX US	198.1	32.26667	-97.7	19790908	9999	9999	0	0	0
GHCND:USC00417388	RAINBOW TX US	198.1	32.26667	-97.7	19790909	9999	9999	0	0	0
GHCND:USC00417388	RAINBOW TX US	198.1	32.26667	-97.7	19790910	9999	9999	0	0	0
GHCND:USC00417388	RAINBOW TX US	198.1	32.26667	-97.7	19790911	9999	9999	0	0	0
GHCND:USC00417388	RAINBOW TX US	198.1	32.26667	-97.7	19790912	9999	9999	0	0	0
GHCND:USC00417388	RAINBOW TX US	198.1	32.26667	-97.7	19790913	9999	9999	0	0	0
GHCND:USC00417388	RAINBOW TX US	198.1	32.26667	-97.7	19790914	9999	9999	0	0	0
GHCND:USC00417388	RAINBOW TX US	198.1	32.26667	-97.7	19790915	9999	9999	0	0	0

STATION	STATION_NAME	ELEVATION	LATITUDE	LONGITUDE	DATE	DAPR	MDPR	PRCP	SNOW	SNWD
GHCND:USC00417388	RAINBOW TX US	198.1	32.26667	-97.7	19790916	9999	9999	0	0	0
GHCND:USC00417388	RAINBOW TX US	198.1	32.26667	-97.7	19790917	9999	9999	0	0	0
GHCND:USC00417388	RAINBOW TX US	198.1	32.26667	-97.7	19790918	9999	9999	0	0	0
GHCND:USC00417388	RAINBOW TX US	198.1	32.26667	-97.7	19790919	9999	9999	0	0	0
GHCND:USC00417388	RAINBOW TX US	198.1	32.26667	-97.7	19790920	9999	9999	381	0	0
GHCND:USC00417388	RAINBOW TX US	198.1	32.26667	-97.7	19790921	9999	9999	0	0	0
GHCND:USC00417388	RAINBOW TX US	198.1	32.26667	-97.7	19790922	9999	9999	0	0	0
GHCND:USC00417388	RAINBOW TX US	198.1	32.26667	-97.7	19790923	9999	9999	0	0	0
GHCND:USC00417388	RAINBOW TX US	198.1	32.26667	-97.7	19790924	9999	9999	0	0	0
GHCND:USC00417388	RAINBOW TX US	198.1	32.26667	-97.7	19790925	9999	9999	0	0	0
GHCND:USC00417388	RAINBOW TX US	198.1	32.26667	-97.7	19790926	9999	9999	0	0	0
GHCND:USC00417388	RAINBOW TX US	198.1	32.26667	-97.7	19790927	9999	9999	0	0	0
GHCND:USC00417388	RAINBOW TX US	198.1	32.26667	-97.7	19790928	9999	9999	0	0	0
GHCND:USC00417388	RAINBOW TX US	198.1	32.26667	-97.7	19790929	9999	9999	0	0	0
GHCND:USC00417388	RAINBOW TX US	198.1	32.26667	-97.7	19790930	9999	9999	0	0	0
GHCND:USC00417388	RAINBOW TX US	198.1	32.26667	-97.7	19791001	9999	9999	0	0	0
GHCND:USC00417388	RAINBOW TX US	198.1	32.26667	-97.7	19791002	9999	9999	0	0	0
GHCND:USC00417388	RAINBOW TX US	198.1	32.26667	-97.7	19791003	9999	9999	0	0	0
GHCND:USC00417388	RAINBOW TX US	198.1	32.26667	-97.7	19791004	9999	9999	0	0	0
GHCND:USC00417388	RAINBOW TX US	198.1	32.26667	-97.7	19791005	9999	9999	0	0	0
GHCND:USC00417388	RAINBOW TX US	198.1	32.26667	-97.7	19791006	9999	9999	0	0	0
GHCND:USC00417388	RAINBOW TX US	198.1	32.26667	-97.7	19791007	9999	9999	0	0	0
GHCND:USC00417388	RAINBOW TX US	198.1	32.26667	-97.7	19791008	9999	9999	0	0	0
GHCND:USC00417388	RAINBOW TX US	198.1	32.26667	-97.7	19791009	9999	9999	0	0	0
GHCND:USC00417388	RAINBOW TX US	198.1	32.26667	-97.7	19791010	9999	9999	0	0	0
GHCND:USC00417388	RAINBOW TX US	198.1	32.26667	-97.7	19791011	9999	9999	0	0	0
GHCND:USC00417388	RAINBOW TX US	198.1	32.26667	-97.7	19791012	9999	9999	0	0	0
GHCND:USC00417388	RAINBOW TX US	198.1	32.26667	-97.7	19791013	9999	9999	0	0	0
GHCND:USC00417388	RAINBOW TX US	198.1	32.26667	-97.7	19791014	9999	9999	0	0	0
GHCND:USC00417388	RAINBOW TX US	198.1	32.26667	-97.7	19791015	9999	9999	0	0	0
GHCND:USC00417388	RAINBOW TX US	198.1	32.26667	-97.7	19791016	9999	9999	508	0	0
GHCND:USC00417388	RAINBOW TX US	198.1	32.26667	-97.7	19791017	9999	9999	0	0	0
GHCND:USC00417388	RAINBOW TX US	198.1	32.26667	-97.7	19791018	9999	9999	0	0	0
GHCND:USC00417388	RAINBOW TX US	198.1	32.26667	-97.7	19791019	9999	9999	0	0	0
GHCND:USC00417388	RAINBOW TX US	198.1	32.26667	-97.7	19791020	9999	9999	0	0	0
GHCND:USC00417388	RAINBOW TX US	198.1	32.26667	-97.7	19791021	9999	9999	0	0	0
GHCND:USC00417388	RAINBOW TX US	198.1	32.26667	-97.7	19791022	9999	9999	51	0	0
GHCND:USC00417388	RAINBOW TX US	198.1	32.26667	-97.7	19791023	9999	9999	0	0	0
GHCND:USC00417388	RAINBOW TX US	198.1	32.26667	-97.7	19791024	9999	9999	0	0	0
GHCND:USC00417388	RAINBOW TX US	198.1	32.26667	-97.7	19791025	9999	9999	0	0	0
GHCND:USC00417388	RAINBOW TX US	198.1	32.26667	-97.7	19791026	9999	9999	0	0	0



STATION	STATION_NAME	ELEVATION	LATITUDE	LONGITUDE	DATE	DAPR	MDPR	PRCP	SNOW	SNWD	
GHCND:USC00417388	RAINBOW TX US	198.1	32.26667	-97.7	19791207	9999	9999	0	0	0	
GHCND:USC00417388	RAINBOW TX US	198.1	32.26667	-97.7	19791208	9999	9999	0	0	0	
GHCND:USC00417388	RAINBOW TX US	198.1	32.26667	-97.7	19791209	9999	9999	0	0	0	
GHCND:USC00417388	RAINBOW TX US	198.1	32.26667	-97.7	19791210	9999	9999	0	0	0	
GHCND:USC00417388	RAINBOW TX US	198.1	32.26667	-97.7	19791211	9999	9999	0	0	0	
GHCND:USC00417388	RAINBOW TX US	198.1	32.26667	-97.7	19791212	9999	9999	127	0	0	
GHCND:USC00417388	RAINBOW TX US	198.1	32.26667	-97.7	19791213	9999	9999	127	0	0	
GHCND:USC00417388	RAINBOW TX US	198.1	32.26667	-97.7	19791214	9999	9999	0	0	0	
GHCND:USC00417388	RAINBOW TX US	198.1	32.26667	-97.7	19791215	9999	9999	0	0	0	
GHCND:USC00417388	RAINBOW TX US	198.1	32.26667	-97.7	19791216	9999	9999	0	0	0	
GHCND:USC00417388	RAINBOW TX US	198.1	32.26667	-97.7	19791217	9999	9999	0	0	0	
GHCND:USC00417388	RAINBOW TX US	198.1	32.26667	-97.7	19791218	9999	9999	0	0	0	
GHCND:USC00417388	RAINBOW TX US	198.1	32.26667	-97.7	19791219	9999	9999	0	0	0	
GHCND:USC00417388	RAINBOW TX US	198.1	32.26667	-97.7	19791220	9999	9999	0	0	0	
GHCND:USC00417388	RAINBOW TX US	198.1	32.26667	-97.7	19791221	9999	9999	0	0	0	
GHCND:USC00417388	RAINBOW TX US	198.1	32.26667	-97.7	19791222	9999	9999	165	0	0	
GHCND:USC00417388	RAINBOW TX US	198.1	32.26667	-97.7	19791223	9999	9999	0	0	0	
GHCND:USC00417388	RAINBOW TX US	198.1	32.26667	-97.7	19791224	9999	9999	152	0	0	
GHCND:USC00417388	RAINBOW TX US	198.1	32.26667	-97.7	19791225	9999	9999	0	0	0	
GHCND:USC00417388	RAINBOW TX US	198.1	32.26667	-97.7	19791226	9999	9999	0	0	0	
GHCND:USC00417388	RAINBOW TX US	198.1	32.26667	-97.7	19791227	9999	9999	0	0	0	
GHCND:USC00417388	RAINBOW TX US	198.1	32.26667	-97.7	19791228	9999	9999	0	0	0	
GHCND:USC00417388	RAINBOW TX US	198.1	32.26667	-97.7	19791229	9999	9999	279	0	0	
GHCND:USC00417388	RAINBOW TX US	198.1	32.26667	-97.7	19791230	9999	9999	0	0	0	
GHCND:USC00417388	RAINBOW TX US	198.1	32.26667	-97.7	19791231	9999	9999	0	0	0	
GHCND:USC00417388	RAINBOW TX US	198.1	32.26667	-97.7	19800101	9999	9999	0	0	0	
GHCND:USC00417388	RAINBOW TX US	198.1	32.26667	-97.7	19800102	9999	9999	0	0	0	
GHCND:USC00417388	RAINBOW TX US	198.1	32.26667	-97.7	19800103	9999	9999	0	0	0	
GHCND:USC00417388	RAINBOW TX US	198.1	32.26667	-97.7	19800104	9999	9999	0	0	0	
GHCND:USC00417388	RAINBOW TX US	198.1	32.26667	-97.7	19800105	9999	9999	0	0	0	
GHCND:USC00417388	RAINBOW TX US	198.1	32.26667	-97.7	19800106	9999	9999	0	0	0	
GHCND:USC00417388	RAINBOW TX US	198.1	32.26667	-97.7	19800107	9999	9999	0	0	0	
GHCND:USC00417388	RAINBOW TX US	198.1	32.26667	-97.7	19800108	9999	9999	0	0	0	
GHCND:USC00417388	RAINBOW TX US	198.1	32.26667	-97.7	19800109	9999	9999	0	0	0	
GHCND:USC00417388	RAINBOW TX US	198.1	32.26667	-97.7	19800110	9999	9999	0	0	0	
GHCND:USC00417388	RAINBOW TX US	198.1	32.26667	-97.7	19800111	9999	9999	0	0	0	
GHCND:USC00417388	RAINBOW TX US	198.1	32.26667	-97.7	19800112	9999	9999	0	0	0	
GHCND:USC00417388	RAINBOW TX US	198.1	32.26667	-97.7	19800113	9999	9999	0	0	0	
GHCND:USC00417388	RAINBOW TX US	198.1	32.26667	-97.7	19800114	9999	9999	0	0	0	
GHCND:USC00417388	RAINBOW TX US	198.1	32.26667	-97.7	19800115	9999	9999	0	0	0	
GHCND:USC00417388	RAINBOW TX US	198.1	32.26667	-97.7	19800116	9999	9999	0	0	0	



STATION	STATION_NAME	ELEVATION	LATITUDE	LONGITUDE	DATE	DAPR	MDPR	PRCP	SNOW	SNWD
GHCND:USC00417388	RAINBOW TX US	198.1	32.26667	-97.7	19800227	9999	9999	0	9999	9999
GHCND:USC00417388	RAINBOW TX US	198.1	32.26667	-97.7	19800228	9999	9999	0	9999	9999
GHCND:USC00417388	RAINBOW TX US	198.1	32.26667	-97.7	19800229	9999	9999	0	9999	9999
GHCND:USC00417388	RAINBOW TX US	198.1	32.26667	-97.7	19800301	9999	9999	0	0	0
GHCND:USC00417388	RAINBOW TX US	198.1	32.26667	-97.7	19800302	9999	9999	0	0	0
GHCND:USC00417388	RAINBOW TX US	198.1	32.26667	-97.7	19800303	9999	9999	0	0	0
GHCND:USC00417388	RAINBOW TX US	198.1	32.26667	-97.7	19800304	9999	9999	0	0	0
GHCND:USC00417388	RAINBOW TX US	198.1	32.26667	-97.7	19800305	9999	9999	0	0	0
GHCND:USC00417388	RAINBOW TX US	198.1	32.26667	-97.7	19800306	9999	9999	0	0	0
GHCND:USC00417388	RAINBOW TX US	198.1	32.26667	-97.7	19800307	9999	9999	0	0	0
GHCND:USC00417388	RAINBOW TX US	198.1	32.26667	-97.7	19800308	9999	9999	0	0	0
GHCND:USC00417388	RAINBOW TX US	198.1	32.26667	-97.7	19800309	9999	9999	0	0	0
GHCND:USC00417388	RAINBOW TX US	198.1	32.26667	-97.7	19800310	9999	9999	0	0	0
GHCND:USC00417388	RAINBOW TX US	198.1	32.26667	-97.7	19800311	9999	9999	0	0	0
GHCND:USC00417388	RAINBOW TX US	198.1	32.26667	-97.7	19800312	9999	9999	33	0	0
GHCND:USC00417388	RAINBOW TX US	198.1	32.26667	-97.7	19800313	9999	9999	0	0	0
GHCND:USC00417388	RAINBOW TX US	198.1	32.26667	-97.7	19800314	9999	9999	0	0	0
GHCND:USC00417388	RAINBOW TX US	198.1	32.26667	-97.7	19800315	9999	9999	0	0	0
GHCND:USC00417388	RAINBOW TX US	198.1	32.26667	-97.7	19800316	9999	9999	0	0	0
GHCND:USC00417388	RAINBOW TX US	198.1	32.26667	-97.7	19800317	9999	9999	0	0	0
GHCND:USC00417388	RAINBOW TX US	198.1	32.26667	-97.7	19800318	9999	9999	0	0	0
GHCND:USC00417388	RAINBOW TX US	198.1	32.26667	-97.7	19800319	9999	9999	0	0	0
GHCND:USC00417388	RAINBOW TX US	198.1	32.26667	-97.7	19800320	9999	9999	0	0	0
GHCND:USC00417388	RAINBOW TX US	198.1	32.26667	-97.7	19800321	9999	9999	0	0	0
GHCND:USC00417388	RAINBOW TX US	198.1	32.26667	-97.7	19800322	9999	9999	0	0	0
GHCND:USC00417388	RAINBOW TX US	198.1	32.26667	-97.7	19800323	9999	9999	13	0	0
GHCND:USC00417388	RAINBOW TX US	198.1	32.26667	-97.7	19800324	9999	9999	0	0	0
GHCND:USC00417388	RAINBOW TX US	198.1	32.26667	-97.7	19800325	9999	9999	0	0	0
GHCND:USC00417388	RAINBOW TX US	198.1	32.26667	-97.7	19800326	9999	9999	0	0	0
GHCND:USC00417388	RAINBOW TX US	198.1	32.26667	-97.7	19800327	9999	9999	0	0	0
GHCND:USC00417388	RAINBOW TX US	198.1	32.26667	-97.7	19800328	9999	9999	381	0	0
GHCND:USC00417388	RAINBOW TX US	198.1	32.26667	-97.7	19800329	9999	9999	46	0	0
GHCND:USC00417388	RAINBOW TX US	198.1	32.26667	-97.7	19800330	9999	9999	0	0	0
GHCND:USC00417388	RAINBOW TX US	198.1	32.26667	-97.7	19800331	9999	9999	0	0	0
GHCND:USC00417388	RAINBOW TX US	198.1	32.26667	-97.7	19800501	9999	9999	76	0	0
GHCND:USC00417388	RAINBOW TX US	198.1	32.26667	-97.7	19800502	9999	9999	127	0	0
GHCND:USC00417388	RAINBOW TX US	198.1	32.26667	-97.7	19800503	9999	9999	0	0	0
GHCND:USC00417388	RAINBOW TX US	198.1	32.26667	-97.7	19800504	9999	9999	0	0	0
GHCND:USC00417388	RAINBOW TX US	198.1	32.26667	-97.7	19800505	9999	9999	0	0	0
GHCND:USC00417388	RAINBOW TX US	198.1	32.26667	-97.7	19800506	9999	9999	0	0	0
GHCND:USC00417388	RAINBOW TX US	198.1	32.26667	-97.7	19800507	9999	9999	381	0	0



STATION	STATION_NAME	ELEVATION	LATITUDE	LONGITUDE	DATE	DAPR	MDPR	PRCP	SNOW	SNWD
GHCND:USC00417388	RAINBOW TX US	198.1	32.26667	-97.7	19800508	9999	9999	25	0	0
GHCND:USC00417388	RAINBOW TX US	198.1	32.26667	-97.7	19800509	9999	9999	0	0	0
GHCND:USC00417388	RAINBOW TX US	198.1	32.26667	-97.7	19800510	9999	9999	0	0	0
GHCND:USC00417388	RAINBOW TX US	198.1	32.26667	-97.7	19800511	9999	9999	0	0	0
GHCND:USC00417388	RAINBOW TX US	198.1	32.26667	-97.7	19800512	9999	9999	0	0	0
GHCND:USC00417388	RAINBOW TX US	198.1	32.26667	-97.7	19800513	9999	9999	0	0	0
GHCND:USC00417388	RAINBOW TX US	198.1	32.26667	-97.7	19800514	9999	9999	0	0	0
GHCND:USC00417388	RAINBOW TX US	198.1	32.26667	-97.7	19800515	9999	9999	368	0	0
GHCND:USC00417388	RAINBOW TX US	198.1	32.26667	-97.7	19800516	9999	9999	130	0	0
GHCND:USC00417388	RAINBOW TX US	198.1	32.26667	-97.7	19800517	9999	9999	0	0	0
GHCND:USC00417388	RAINBOW TX US	198.1	32.26667	-97.7	19800518	9999	9999	0	0	0
GHCND:USC00417388	RAINBOW TX US	198.1	32.26667	-97.7	19800519	9999	9999	0	0	0
GHCND:USC00417388	RAINBOW TX US	198.1	32.26667	-97.7	19800520	9999	9999	0	0	0
GHCND:USC00417388	RAINBOW TX US	198.1	32.26667	-97.7	19800521	9999	9999	152	0	0
GHCND:USC00417388	RAINBOW TX US	198.1	32.26667	-97.7	19800522	9999	9999	0	0	0
GHCND:USC00417388	RAINBOW TX US	198.1	32.26667	-97.7	19800523	9999	9999	0	0	0
GHCND:USC00417388	RAINBOW TX US	198.1	32.26667	-97.7	19800524	9999	9999	0	0	0
GHCND:USC00417388	RAINBOW TX US	198.1	32.26667	-97.7	19800525	9999	9999	0	0	0
GHCND:USC00417388	RAINBOW TX US	198.1	32.26667	-97.7	19800526	9999	9999	0	0	0
GHCND:USC00417388	RAINBOW TX US	198.1	32.26667	-97.7	19800527	9999	9999	0	0	0
GHCND:USC00417388	RAINBOW TX US	198.1	32.26667	-97.7	19800528	9999	9999	0	0	0
GHCND:USC00417388	RAINBOW TX US	198.1	32.26667	-97.7	19800529	9999	9999	0	0	0
GHCND:USC00417388	RAINBOW TX US	198.1	32.26667	-97.7	19800530	9999	9999	0	0	0
GHCND:USC00417388	RAINBOW TX US	198.1	32.26667	-97.7	19800531	9999	9999	0	0	0
GHCND:USC00417388	RAINBOW TX US	198.1	32.26667	-97.7	19800601	9999	9999	0	0	0
GHCND:USC00417388	RAINBOW TX US	198.1	32.26667	-97.7	19800602	9999	9999	0	0	0
GHCND:USC00417388	RAINBOW TX US	198.1	32.26667	-97.7	19800603	9999	9999	0	0	0
GHCND:USC00417388	RAINBOW TX US	198.1	32.26667	-97.7	19800604	9999	9999	0	0	0
GHCND:USC00417388	RAINBOW TX US	198.1	32.26667	-97.7	19800605	9999	9999	0	0	0
GHCND:USC00417388	RAINBOW TX US	198.1	32.26667	-97.7	19800606	9999	9999	0	0	0
GHCND:USC00417388	RAINBOW TX US	198.1	32.26667	-97.7	19800607	9999	9999	0	0	0
GHCND:USC00417388	RAINBOW TX US	198.1	32.26667	-97.7	19800608	9999	9999	0	0	0
GHCND:USC00417388	RAINBOW TX US	198.1	32.26667	-97.7	19800609	9999	9999	0	0	0
GHCND:USC00417388	RAINBOW TX US	198.1	32.26667	-97.7	19800610	9999	9999	0	0	0
GHCND:USC00417388	RAINBOW TX US	198.1	32.26667	-97.7	19800611	9999	9999	0	0	0
GHCND:USC00417388	RAINBOW TX US	198.1	32.26667	-97.7	19800612	9999	9999	0	0	0
GHCND:USC00417388	RAINBOW TX US	198.1	32.26667	-97.7	19800613	9999	9999	0	0	0
GHCND:USC00417388	RAINBOW TX US	198.1	32.26667	-97.7	19800614	9999	9999	0	0	0
GHCND:USC00417388	RAINBOW TX US	198.1	32.26667	-97.7	19800615	9999	9999	0	0	0
GHCND:USC00417388	RAINBOW TX US	198.1	32.26667	-97.7	19800616	9999	9999	0	0	0
GHCND:USC00417388	RAINBOW TX US	198.1	32.26667	-97.7	19800617	9999	9999	0	0	0





STATION	STATION_NAME	ELEVATION	LATITUDE	LONGITUDE	DATE	DAPR	MDPR	PRCP	SNOW	SNWD
GHCND:USC00417388	RAINBOW TX US	198.1	32.26667	-97.7	19800908	9999	9999	76	0	0
GHCND:USC00417388	RAINBOW TX US	198.1	32.26667	-97.7	19800909	9999	9999	102	0	0
GHCND:USC00417388	RAINBOW TX US	198.1	32.26667	-97.7	19800910	9999	9999	0	0	0
GHCND:USC00417388	RAINBOW TX US	198.1	32.26667	-97.7	19800911	9999	9999	0	0	0
GHCND:USC00417388	RAINBOW TX US	198.1	32.26667	-97.7	19800912	9999	9999	0	0	0
GHCND:USC00417388	RAINBOW TX US	198.1	32.26667	-97.7	19800913	9999	9999	0	0	0
GHCND:USC00417388	RAINBOW TX US	198.1	32.26667	-97.7	19800914	9999	9999	0	0	0
GHCND:USC00417388	RAINBOW TX US	198.1	32.26667	-97.7	19800915	9999	9999	0	0	0
GHCND:USC00417388	RAINBOW TX US	198.1	32.26667	-97.7	19800916	9999	9999	0	0	0
GHCND:USC00417388	RAINBOW TX US	198.1	32.26667	-97.7	19800917	9999	9999	0	0	0
GHCND:USC00417388	RAINBOW TX US	198.1	32.26667	-97.7	19800918	9999	9999	0	0	0
GHCND:USC00417388	RAINBOW TX US	198.1	32.26667	-97.7	19800919	9999	9999	0	0	0
GHCND:USC00417388	RAINBOW TX US	198.1	32.26667	-97.7	19800920	9999	9999	0	0	0
GHCND:USC00417388	RAINBOW TX US	198.1	32.26667	-97.7	19800921	9999	9999	0	0	0
GHCND:USC00417388	RAINBOW TX US	198.1	32.26667	-97.7	19800922	9999	9999	0	0	0
GHCND:USC00417388	RAINBOW TX US	198.1	32.26667	-97.7	19800923	9999	9999	0	0	0
GHCND:USC00417388	RAINBOW TX US	198.1	32.26667	-97.7	19800924	9999	9999	0	0	0
GHCND:USC00417388	RAINBOW TX US	198.1	32.26667	-97.7	19800925	9999	9999	51	0	0
GHCND:USC00417388	RAINBOW TX US	198.1	32.26667	-97.7	19800926	9999	9999	76	0	0
GHCND:USC00417388	RAINBOW TX US	198.1	32.26667	-97.7	19800927	9999	9999	267	0	0
GHCND:USC00417388	RAINBOW TX US	198.1	32.26667	-97.7	19800928	9999	9999	122	0	0
GHCND:USC00417388	RAINBOW TX US	198.1	32.26667	-97.7	19800929	9999	9999	386	0	0
GHCND:USC00417388	RAINBOW TX US	198.1	32.26667	-97.7	19800930	9999	9999	279	0	0
GHCND:USC00417388	RAINBOW TX US	198.1	32.26667	-97.7	19801001	9999	9999	0	0	0
GHCND:USC00417388	RAINBOW TX US	198.1	32.26667	-97.7	19801002	9999	9999	0	0	0
GHCND:USC00417388	RAINBOW TX US	198.1	32.26667	-97.7	19801003	9999	9999	0	0	0
GHCND:USC00417388	RAINBOW TX US	198.1	32.26667	-97.7	19801004	9999	9999	0	0	0
GHCND:USC00417388	RAINBOW TX US	198.1	32.26667	-97.7	19801005	9999	9999	0	0	0
GHCND:USC00417388	RAINBOW TX US	198.1	32.26667	-97.7	19801006	9999	9999	0	0	0
GHCND:USC00417388	RAINBOW TX US	198.1	32.26667	-97.7	19801007	9999	9999	0	0	0
GHCND:USC00417388	RAINBOW TX US	198.1	32.26667	-97.7	19801008	9999	9999	0	0	0
GHCND:USC00417388	RAINBOW TX US	198.1	32.26667	-97.7	19801009	9999	9999	0	0	0
GHCND:USC00417388	RAINBOW TX US	198.1	32.26667	-97.7	19801010	9999	9999	0	0	0
GHCND:USC00417388	RAINBOW TX US	198.1	32.26667	-97.7	19801011	9999	9999	0	0	0
GHCND:USC00417388	RAINBOW TX US	198.1	32.26667	-97.7	19801012	9999	9999	0	0	0
GHCND:USC00417388	RAINBOW TX US	198.1	32.26667	-97.7	19801013	9999	9999	0	0	0
GHCND:USC00417388	RAINBOW TX US	198.1	32.26667	-97.7	19801014	9999	9999	0	0	0
GHCND:USC00417388	RAINBOW TX US	198.1	32.26667	-97.7	19801015	9999	9999	0	0	0
GHCND:USC00417388	RAINBOW TX US	198.1	32.26667	-97.7	19801016	9999	9999	0	0	0
GHCND:USC00417388	RAINBOW TX US	198.1	32.26667	-97.7	19801017	9999	9999	0	0	0
GHCND:USC00417388	RAINBOW TX US	198.1	32.26667	-97.7	19801018	9999	9999	0	0	0

STATION	STATION_NAME	ELEVATION	LATITUDE	LONGITUDE	DATE	DAPR	MDPR	PRCP	SNOW	SNWD
GHCND:USC00417388	RAINBOW TX US	198.1	32.26667	-97.7	19801019	9999	9999	41	0	0
GHCND:USC00417388	RAINBOW TX US	198.1	32.26667	-97.7	19801020	9999	9999	0	0	0
GHCND:USC00417388	RAINBOW TX US	198.1	32.26667	-97.7	19801021	9999	9999	0	0	0
GHCND:USC00417388	RAINBOW TX US	198.1	32.26667	-97.7	19801022	9999	9999	0	0	0
GHCND:USC00417388	RAINBOW TX US	198.1	32.26667	-97.7	19801023	9999	9999	0	0	0
GHCND:USC00417388	RAINBOW TX US	198.1	32.26667	-97.7	19801024	9999	9999	38	0	0
GHCND:USC00417388	RAINBOW TX US	198.1	32.26667	-97.7	19801025	9999	9999	0	0	0
GHCND:USC00417388	RAINBOW TX US	198.1	32.26667	-97.7	19801026	9999	9999	0	0	0
GHCND:USC00417388	RAINBOW TX US	198.1	32.26667	-97.7	19801027	9999	9999	0	0	0
GHCND:USC00417388	RAINBOW TX US	198.1	32.26667	-97.7	19801028	9999	9999	0	0	0
GHCND:USC00417388	RAINBOW TX US	198.1	32.26667	-97.7	19801029	9999	9999	0	0	0
GHCND:USC00417388	RAINBOW TX US	198.1	32.26667	-97.7	19801030	9999	9999	0	0	0
GHCND:USC00417388	RAINBOW TX US	198.1	32.26667	-97.7	19801031	9999	9999	0	0	0
GHCND:USC00417388	RAINBOW TX US	198.1	32.26667	-97.7	19801101	9999	9999	0	0	0
GHCND:USC00417388	RAINBOW TX US	198.1	32.26667	-97.7	19801102	9999	9999	0	0	0
GHCND:USC00417388	RAINBOW TX US	198.1	32.26667	-97.7	19801103	9999	9999	0	0	0
GHCND:USC00417388	RAINBOW TX US	198.1	32.26667	-97.7	19801104	9999	9999	0	0	0
GHCND:USC00417388	RAINBOW TX US	198.1	32.26667	-97.7	19801105	9999	9999	0	0	0
GHCND:USC00417388	RAINBOW TX US	198.1	32.26667	-97.7	19801106	9999	9999	0	0	0
GHCND:USC00417388	RAINBOW TX US	198.1	32.26667	-97.7	19801107	9999	9999	0	0	0
GHCND:USC00417388	RAINBOW TX US	198.1	32.26667	-97.7	19801108	9999	9999	0	0	0
GHCND:USC00417388	RAINBOW TX US	198.1	32.26667	-97.7	19801109	9999	9999	0	0	0
GHCND:USC00417388	RAINBOW TX US	198.1	32.26667	-97.7	19801110	9999	9999	0	0	0
GHCND:USC00417388	RAINBOW TX US	198.1	32.26667	-97.7	19801111	9999	9999	0	0	0
GHCND:USC00417388	RAINBOW TX US	198.1	32.26667	-97.7	19801112	9999	9999	0	0	0
GHCND:USC00417388	RAINBOW TX US	198.1	32.26667	-97.7	19801113	9999	9999	0	0	0
GHCND:USC00417388	RAINBOW TX US	198.1	32.26667	-97.7	19801114	9999	9999	0	0	0
GHCND:USC00417388	RAINBOW TX US	198.1	32.26667	-97.7	19801115	9999	9999	0	0	0
GHCND:USC00417388	RAINBOW TX US	198.1	32.26667	-97.7	19801116	9999	9999	102	0	0
GHCND:USC00417388	RAINBOW TX US	198.1	32.26667	-97.7	19801117	9999	9999	152	0	0
GHCND:USC00417388	RAINBOW TX US	198.1	32.26667	-97.7	19801118	9999	9999	0	0	0
GHCND:USC00417388	RAINBOW TX US	198.1	32.26667	-97.7	19801119	9999	9999	0	0	0
GHCND:USC00417388	RAINBOW TX US	198.1	32.26667	-97.7	19801120	9999	9999	0	0	0
GHCND:USC00417388	RAINBOW TX US	198.1	32.26667	-97.7	19801121	9999	9999	0	0	0
GHCND:USC00417388	RAINBOW TX US	198.1	32.26667	-97.7	19801122	9999	9999	0	0	0
GHCND:USC00417388	RAINBOW TX US	198.1	32.26667	-97.7	19801123	9999	9999	76	0	0
GHCND:USC00417388	RAINBOW TX US	198.1	32.26667	-97.7	19801124	9999	9999	0	0	0
GHCND:USC00417388	RAINBOW TX US	198.1	32.26667	-97.7	19801125	9999	9999	0	0	0
GHCND:USC00417388	RAINBOW TX US	198.1	32.26667	-97.7	19801126	9999	9999	0	0	0
GHCND:USC00417388	RAINBOW TX US	198.1	32.26667	-97.7	19801127	9999	9999	0	0	0
GHCND:USC00417388	RAINBOW TX US	198.1	32.26667	-97.7	19801128	9999	9999	0	0	0

STATION	STATION_NAME	ELEVATION	LATITUDE	LONGITUDE	DATE	DAPR	MDPR	PRCP	SNOW	SNWD
GHCND:USC00417388	RAINBOW TX US	198.1	32.26667	-97.7	19801129	9999	9999	0	0	0
GHCND:USC00417388	RAINBOW TX US	198.1	32.26667	-97.7	19801130	9999	9999	0	0	0
GHCND:USC00417388	RAINBOW TX US	198.1	32.26667	-97.7	19801201	9999	9999	0	0	0
GHCND:USC00417388	RAINBOW TX US	198.1	32.26667	-97.7	19801202	9999	9999	0	0	0
GHCND:USC00417388	RAINBOW TX US	198.1	32.26667	-97.7	19801203	9999	9999	0	0	0
GHCND:USC00417388	RAINBOW TX US	198.1	32.26667	-97.7	19801204	9999	9999	0	0	0
GHCND:USC00417388	RAINBOW TX US	198.1	32.26667	-97.7	19801205	9999	9999	0	0	0
GHCND:USC00417388	RAINBOW TX US	198.1	32.26667	-97.7	19801206	9999	9999	0	0	0
GHCND:USC00417388	RAINBOW TX US	198.1	32.26667	-97.7	19801207	9999	9999	0	0	0
GHCND:USC00417388	RAINBOW TX US	198.1	32.26667	-97.7	19801208	9999	9999	419	0	0
GHCND:USC00417388	RAINBOW TX US	198.1	32.26667	-97.7	19801209	9999	9999	102	0	0
GHCND:USC00417388	RAINBOW TX US	198.1	32.26667	-97.7	19801210	9999	9999	0	0	0
GHCND:USC00417388	RAINBOW TX US	198.1	32.26667	-97.7	19801211	9999	9999	0	0	0
GHCND:USC00417388	RAINBOW TX US	198.1	32.26667	-97.7	19801212	9999	9999	0	0	0
GHCND:USC00417388	RAINBOW TX US	198.1	32.26667	-97.7	19801213	9999	9999	0	0	0
GHCND:USC00417388	RAINBOW TX US	198.1	32.26667	-97.7	19801214	9999	9999	0	0	0
GHCND:USC00417388	RAINBOW TX US	198.1	32.26667	-97.7	19801215	9999	9999	0	0	0
GHCND:USC00417388	RAINBOW TX US	198.1	32.26667	-97.7	19801216	9999	9999	0	0	0
GHCND:USC00417388	RAINBOW TX US	198.1	32.26667	-97.7	19801217	9999	9999	0	0	0
GHCND:USC00417388	RAINBOW TX US	198.1	32.26667	-97.7	19801218	9999	9999	0	0	0
GHCND:USC00417388	RAINBOW TX US	198.1	32.26667	-97.7	19801219	9999	9999	0	0	0
GHCND:USC00417388	RAINBOW TX US	198.1	32.26667	-97.7	19801220	9999	9999	0	0	0
GHCND:USC00417388	RAINBOW TX US	198.1	32.26667	-97.7	19801221	9999	9999	0	0	0
GHCND:USC00417388	RAINBOW TX US	198.1	32.26667	-97.7	19801222	9999	9999	0	0	0
GHCND:USC00417388	RAINBOW TX US	198.1	32.26667	-97.7	19801223	9999	9999	0	0	0
GHCND:USC00417388	RAINBOW TX US	198.1	32.26667	-97.7	19801224	9999	9999	0	0	0
GHCND:USC00417388	RAINBOW TX US	198.1	32.26667	-97.7	19801225	9999	9999	0	0	0
GHCND:USC00417388	RAINBOW TX US	198.1	32.26667	-97.7	19801226	9999	9999	0	0	0
GHCND:USC00417388	RAINBOW TX US	198.1	32.26667	-97.7	19801227	9999	9999	0	0	0
GHCND:USC00417388	RAINBOW TX US	198.1	32.26667	-97.7	19801228	9999	9999	0	0	0
GHCND:USC00417388	RAINBOW TX US	198.1	32.26667	-97.7	19801229	9999	9999	0	0	0
GHCND:USC00417388	RAINBOW TX US	198.1	32.26667	-97.7	19801230	9999	9999	0	0	0
GHCND:USC00417388	RAINBOW TX US	198.1	32.26667	-97.7	19801231	9999	9999	0	0	0
GHCND:USC00417388	RAINBOW TX US	198.1	32.26667	-97.7	19810101	9999	9999	0	0	0
GHCND:USC00417388	RAINBOW TX US	198.1	32.26667	-97.7	19810102	9999	9999	0	0	0
GHCND:USC00417388	RAINBOW TX US	198.1	32.26667	-97.7	19810103	9999	9999	0	0	0
GHCND:USC00417388	RAINBOW TX US	198.1	32.26667	-97.7	19810104	9999	9999	0	0	0
GHCND:USC00417388	RAINBOW TX US	198.1	32.26667	-97.7	19810105	9999	9999	0	0	0
GHCND:USC00417388	RAINBOW TX US	198.1	32.26667	-97.7	19810106	9999	9999	0	0	0
GHCND:USC00417388	RAINBOW TX US	198.1	32.26667	-97.7	19810107	9999	9999	25	0	0
GHCND:USC00417388	RAINBOW TX US	198.1	32.26667	-97.7	19810108	9999	9999	0	0	0



STATION	STATION_NAME	ELEVATION	LATITUDE	LONGITUDE	DATE	DAPR	MDPR	PRCP	SNOW	SNWD
GHCND:USC00417388	RAINBOW TX US	198.1	32.26667	-97.7	19810219	9999	9999	9999	0	0
GHCND:USC00417388	RAINBOW TX US	198.1	32.26667	-97.7	19810220	9999	9999	9999	0	0
GHCND:USC00417388	RAINBOW TX US	198.1	32.26667	-97.7	19810221	9999	9999	9999	0	0
GHCND:USC00417388	RAINBOW TX US	198.1	32.26667	-97.7	19810222	9999	9999	9999	0	0
GHCND:USC00417388	RAINBOW TX US	198.1	32.26667	-97.7	19810223	9999	9999	9999	0	0
GHCND:USC00417388	RAINBOW TX US	198.1	32.26667	-97.7	19810224	9999	9999	9999	0	0
GHCND:USC00417388	RAINBOW TX US	198.1	32.26667	-97.7	19810225	9999	9999	9999	0	0
GHCND:USC00417388	RAINBOW TX US	198.1	32.26667	-97.7	19810226	9999	9999	9999	0	0
GHCND:USC00417388	RAINBOW TX US	198.1	32.26667	-97.7	19810227	9999	9999	9999	0	0
GHCND:USC00417388	RAINBOW TX US	198.1	32.26667	-97.7	19810228	9999	9999	9999	0	0
GHCND:USC00417388	RAINBOW TX US	198.1	32.26667	-97.7	19810301	9999	9999	254	0	0
GHCND:USC00417388	RAINBOW TX US	198.1	32.26667	-97.7	19810302	9999	9999	25	0	0
GHCND:USC00417388	RAINBOW TX US	198.1	32.26667	-97.7	19810303	9999	9999	25	0	0
GHCND:USC00417388	RAINBOW TX US	198.1	32.26667	-97.7	19810304	9999	9999	254	0	0
GHCND:USC00417388	RAINBOW TX US	198.1	32.26667	-97.7	19810305	9999	9999	0	0	0
GHCND:USC00417388	RAINBOW TX US	198.1	32.26667	-97.7	19810306	9999	9999	0	0	0
GHCND:USC00417388	RAINBOW TX US	198.1	32.26667	-97.7	19810307	9999	9999	0	0	0
GHCND:USC00417388	RAINBOW TX US	198.1	32.26667	-97.7	19810308	9999	9999	0	0	0
GHCND:USC00417388	RAINBOW TX US	198.1	32.26667	-97.7	19810309	9999	9999	0	0	0
GHCND:USC00417388	RAINBOW TX US	198.1	32.26667	-97.7	19810310	9999	9999	0	0	0
GHCND:USC00417388	RAINBOW TX US	198.1	32.26667	-97.7	19810311	9999	9999	0	0	0
GHCND:USC00417388	RAINBOW TX US	198.1	32.26667	-97.7	19810312	9999	9999	0	0	0
GHCND:USC00417388	RAINBOW TX US	198.1	32.26667	-97.7	19810313	9999	9999	0	0	0
GHCND:USC00417388	RAINBOW TX US	198.1	32.26667	-97.7	19810314	9999	9999	0	0	0
GHCND:USC00417388	RAINBOW TX US	198.1	32.26667	-97.7	19810315	9999	9999	0	0	0
GHCND:USC00417388	RAINBOW TX US	198.1	32.26667	-97.7	19810316	9999	9999	0	0	0
GHCND:USC00417388	RAINBOW TX US	198.1	32.26667	-97.7	19810317	9999	9999	0	0	0
GHCND:USC00417388	RAINBOW TX US	198.1	32.26667	-97.7	19810318	9999	9999	0	0	0
GHCND:USC00417388	RAINBOW TX US	198.1	32.26667	-97.7	19810319	9999	9999	0	0	0
GHCND:USC00417388	RAINBOW TX US	198.1	32.26667	-97.7	19810320	9999	9999	0	0	0
GHCND:USC00417388	RAINBOW TX US	198.1	32.26667	-97.7	19810321	9999	9999	0	0	0
GHCND:USC00417388	RAINBOW TX US	198.1	32.26667	-97.7	19810322	9999	9999	0	0	0
GHCND:USC00417388	RAINBOW TX US	198.1	32.26667	-97.7	19810323	9999	9999	0	0	0
GHCND:USC00417388	RAINBOW TX US	198.1	32.26667	-97.7	19810324	9999	9999	0	0	0
GHCND:USC00417388	RAINBOW TX US	198.1	32.26667	-97.7	19810325	9999	9999	0	0	0
GHCND:USC00417388	RAINBOW TX US	198.1	32.26667	-97.7	19810326	9999	9999	25	0	0
GHCND:USC00417388	RAINBOW TX US	198.1	32.26667	-97.7	19810327	9999	9999	0	0	0
GHCND:USC00417388	RAINBOW TX US	198.1	32.26667	-97.7	19810328	9999	9999	0	0	0
GHCND:USC00417388	RAINBOW TX US	198.1	32.26667	-97.7	19810329	9999	9999	76	0	0
GHCND:USC00417388	RAINBOW TX US	198.1	32.26667	-97.7	19810330	9999	9999	0	0	0
GHCND:USC00417388	RAINBOW TX US	198.1	32.26667	-97.7	19810331	9999	9999	0	0	0



STATION	STATION_NAME	ELEVATION	LATITUDE	LONGITUDE	DATE	DAPR	MDPR	PRCP	SNOW	SNWD
GHCND:USC00417388	RAINBOW TX US	198.1	32.26667	-97.7	19810401	9999	9999	0	0	0
GHCND:USC00417388	RAINBOW TX US	198.1	32.26667	-97.7	19810402	9999	9999	0	0	0
GHCND:USC00417388	RAINBOW TX US	198.1	32.26667	-97.7	19810403	9999	9999	0	0	0
GHCND:USC00417388	RAINBOW TX US	198.1	32.26667	-97.7	19810404	9999	9999	51	0	0
GHCND:USC00417388	RAINBOW TX US	198.1	32.26667	-97.7	19810405	9999	9999	0	0	0
GHCND:USC00417388	RAINBOW TX US	198.1	32.26667	-97.7	19810406	9999	9999	0	0	0
GHCND:USC00417388	RAINBOW TX US	198.1	32.26667	-97.7	19810407	9999	9999	0	0	0
GHCND:USC00417388	RAINBOW TX US	198.1	32.26667	-97.7	19810408	9999	9999	0	0	0
GHCND:USC00417388	RAINBOW TX US	198.1	32.26667	-97.7	19810409	9999	9999	0	0	0
GHCND:USC00417388	RAINBOW TX US	198.1	32.26667	-97.7	19810410	9999	9999	0	0	0
GHCND:USC00417388	RAINBOW TX US	198.1	32.26667	-97.7	19810411	9999	9999	0	0	0
GHCND:USC00417388	RAINBOW TX US	198.1	32.26667	-97.7	19810412	9999	9999	0	0	0
GHCND:USC00417388	RAINBOW TX US	198.1	32.26667	-97.7	19810413	9999	9999	0	0	0
GHCND:USC00417388	RAINBOW TX US	198.1	32.26667	-97.7	19810414	9999	9999	0	0	0
GHCND:USC00417388	RAINBOW TX US	198.1	32.26667	-97.7	19810415	9999	9999	102	0	0
GHCND:USC00417388	RAINBOW TX US	198.1	32.26667	-97.7	19810416	9999	9999	0	0	0
GHCND:USC00417388	RAINBOW TX US	198.1	32.26667	-97.7	19810417	9999	9999	0	0	0
GHCND:USC00417388	RAINBOW TX US	198.1	32.26667	-97.7	19810418	9999	9999	0	0	0
GHCND:USC00417388	RAINBOW TX US	198.1	32.26667	-97.7	19810419	9999	9999	0	0	0
GHCND:USC00417388	RAINBOW TX US	198.1	32.26667	-97.7	19810420	9999	9999	0	0	0
GHCND:USC00417388	RAINBOW TX US	198.1	32.26667	-97.7	19810421	9999	9999	0	0	0
GHCND:USC00417388	RAINBOW TX US	198.1	32.26667	-97.7	19810422	9999	9999	0	0	0
GHCND:USC00417388	RAINBOW TX US	198.1	32.26667	-97.7	19810423	9999	9999	241	0	0
GHCND:USC00417388	RAINBOW TX US	198.1	32.26667	-97.7	19810424	9999	9999	0	0	0
GHCND:USC00417388	RAINBOW TX US	198.1	32.26667	-97.7	19810425	9999	9999	0	0	0
GHCND:USC00417388	RAINBOW TX US	198.1	32.26667	-97.7	19810426	9999	9999	0	0	0
GHCND:USC00417388	RAINBOW TX US	198.1	32.26667	-97.7	19810427	9999	9999	0	0	0
GHCND:USC00417388	RAINBOW TX US	198.1	32.26667	-97.7	19810428	9999	9999	0	0	0
GHCND:USC00417388	RAINBOW TX US	198.1	32.26667	-97.7	19810429	9999	9999	0	0	0
GHCND:USC00417388	RAINBOW TX US	198.1	32.26667	-97.7	19810430	9999	9999	0	0	0
GHCND:USC00417388	RAINBOW TX US	198.1	32.26667	-97.7	19810501	9999	9999	0	0	0
GHCND:USC00417388	RAINBOW TX US	198.1	32.26667	-97.7	19810502	9999	9999	0	0	0
GHCND:USC00417388	RAINBOW TX US	198.1	32.26667	-97.7	19810503	9999	9999	0	0	0
GHCND:USC00417388	RAINBOW TX US	198.1	32.26667	-97.7	19810504	9999	9999	64	0	0
GHCND:USC00417388	RAINBOW TX US	198.1	32.26667	-97.7	19810505	9999	9999	0	0	0
GHCND:USC00417388	RAINBOW TX US	198.1	32.26667	-97.7	19810506	9999	9999	0	0	0
GHCND:USC00417388	RAINBOW TX US	198.1	32.26667	-97.7	19810507	9999	9999	0	0	0
GHCND:USC00417388	RAINBOW TX US	198.1	32.26667	-97.7	19810508	9999	9999	0	0	0
GHCND:USC00417388	RAINBOW TX US	198.1	32.26667	-97.7	19810509	9999	9999	0	0	0
GHCND:USC00417388	RAINBOW TX US	198.1	32.26667	-97.7	19810510	9999	9999	0	0	0
GHCND:USC00417388	RAINBOW TX US	198.1	32.26667	-97.7	19810511	9999	9999	0	0	0

STATION	STATION_NAME	ELEVATION	LATITUDE	LONGITUDE	DATE	DAPR	MDPR	PRCP	SNOW	SNWD	
GHCND:USC00417388	RAINBOW TX US	198.1	32.26667	-97.7	19810512	9999	9999	0	0	0	
GHCND:USC00417388	RAINBOW TX US	198.1	32.26667	-97.7	19810513	9999	9999	0	0	0	
GHCND:USC00417388	RAINBOW TX US	198.1	32.26667	-97.7	19810514	9999	9999	0	0	0	
GHCND:USC00417388	RAINBOW TX US	198.1	32.26667	-97.7	19810515	9999	9999	0	0	0	
GHCND:USC00417388	RAINBOW TX US	198.1	32.26667	-97.7	19810516	9999	9999	635	0	0	
GHCND:USC00417388	RAINBOW TX US	198.1	32.26667	-97.7	19810517	9999	9999	0	0	0	
GHCND:USC00417388	RAINBOW TX US	198.1	32.26667	-97.7	19810518	9999	9999	0	0	0	
GHCND:USC00417388	RAINBOW TX US	198.1	32.26667	-97.7	19810519	9999	9999	0	0	0	
GHCND:USC00417388	RAINBOW TX US	198.1	32.26667	-97.7	19810520	9999	9999	0	0	0	
GHCND:USC00417388	RAINBOW TX US	198.1	32.26667	-97.7	19810521	9999	9999	0	0	0	
GHCND:USC00417388	RAINBOW TX US	198.1	32.26667	-97.7	19810522	9999	9999	0	0	0	
GHCND:USC00417388	RAINBOW TX US	198.1	32.26667	-97.7	19810523	9999	9999	0	0	0	
GHCND:USC00417388	RAINBOW TX US	198.1	32.26667	-97.7	19810524	9999	9999	36	0	0	
GHCND:USC00417388	RAINBOW TX US	198.1	32.26667	-97.7	19810525	9999	9999	8	0	0	
GHCND:USC00417388	RAINBOW TX US	198.1	32.26667	-97.7	19810526	9999	9999	0	0	0	
GHCND:USC00417388	RAINBOW TX US	198.1	32.26667	-97.7	19810527	9999	9999	0	0	0	
GHCND:USC00417388	RAINBOW TX US	198.1	32.26667	-97.7	19810528	9999	9999	0	0	0	
GHCND:USC00417388	RAINBOW TX US	198.1	32.26667	-97.7	19810529	9999	9999	64	0	0	
GHCND:USC00417388	RAINBOW TX US	198.1	32.26667	-97.7	19810530	9999	9999	0	0	0	
GHCND:USC00417388	RAINBOW TX US	198.1	32.26667	-97.7	19810531	9999	9999	0	0	0	
GHCND:USC00417388	RAINBOW TX US	198.1	32.26667	-97.7	19810601	9999	9999	0	0	0	
GHCND:USC00417388	RAINBOW TX US	198.1	32.26667	-97.7	19810602	9999	9999	165	0	0	
GHCND:USC00417388	RAINBOW TX US	198.1	32.26667	-97.7	19810603	9999	9999	254	0	0	
GHCND:USC00417388	RAINBOW TX US	198.1	32.26667	-97.7	19810604	9999	9999	254	0	0	
GHCND:USC00417388	RAINBOW TX US	198.1	32.26667	-97.7	19810605	9999	9999	102	0	0	
GHCND:USC00417388	RAINBOW TX US	198.1	32.26667	-97.7	19810606	9999	9999	127	0	0	
GHCND:USC00417388	RAINBOW TX US	198.1	32.26667	-97.7	19810607	9999	9999	0	0	0	
GHCND:USC00417388	RAINBOW TX US	198.1	32.26667	-97.7	19810608	9999	9999	0	0	0	
GHCND:USC00417388	RAINBOW TX US	198.1	32.26667	-97.7	19810609	9999	9999	0	0	0	
GHCND:USC00417388	RAINBOW TX US	198.1	32.26667	-97.7	19810610	9999	9999	0	0	0	
GHCND:USC00417388	RAINBOW TX US	198.1	32.26667	-97.7	19810611	9999	9999	0	0	0	
GHCND:USC00417388	RAINBOW TX US	198.1	32.26667	-97.7	19810612	9999	9999	0	0	0	
GHCND:USC00417388	RAINBOW TX US	198.1	32.26667	-97.7	19810613	9999	9999	0	0	0	
GHCND:USC00417388	RAINBOW TX US	198.1	32.26667	-97.7	19810614	9999	9999	0	0	0	
GHCND:USC00417388	RAINBOW TX US	198.1	32.26667	-97.7	19810615	9999	9999	0	0	0	
GHCND:USC00417388	RAINBOW TX US	198.1	32.26667	-97.7	19810616	9999	9999	559	0	0	
GHCND:USC00417388	RAINBOW TX US	198.1	32.26667	-97.7	19810617	9999	9999	0	0	0	
GHCND:USC00417388	RAINBOW TX US	198.1	32.26667	-97.7	19810618	9999	9999	0	0	0	
GHCND:USC00417388	RAINBOW TX US	198.1	32.26667	-97.7	19810619	9999	9999	0	0	0	
GHCND:USC00417388	RAINBOW TX US	198.1	32.26667	-97.7	19810620	9999	9999	0	0	0	
GHCND:USC00417388	RAINBOW TX US	198.1	32.26667	-97.7	19810621	9999	9999	0	0	0	

STATION	STATION_NAME	ELEVATION	LATITUDE	LONGITUDE	DATE	DAPR	MDPR	PRCP	SNOW	SNWD
GHCND:USC00417388	RAINBOW TX US	198.1	32.26667	-97.7	19810622	9999	9999	0	0	0
GHCND:USC00417388	RAINBOW TX US	198.1	32.26667	-97.7	19810623	9999	9999	0	0	0
GHCND:USC00417388	RAINBOW TX US	198.1	32.26667	-97.7	19810624	9999	9999	0	0	0
GHCND:USC00417388	RAINBOW TX US	198.1	32.26667	-97.7	19810625	9999	9999	0	0	0
GHCND:USC00417388	RAINBOW TX US	198.1	32.26667	-97.7	19810626	9999	9999	0	0	0
GHCND:USC00417388	RAINBOW TX US	198.1	32.26667	-97.7	19810627	9999	9999	0	0	0
GHCND:USC00417388	RAINBOW TX US	198.1	32.26667	-97.7	19810628	9999	9999	0	0	0
GHCND:USC00417388	RAINBOW TX US	198.1	32.26667	-97.7	19810629	9999	9999	0	0	0
GHCND:USC00417388	RAINBOW TX US	198.1	32.26667	-97.7	19810630	9999	9999	0	0	0
GHCND:USC00417388	RAINBOW TX US	198.1	32.26667	-97.7	19810701	9999	9999	0	0	0
GHCND:USC00417388	RAINBOW TX US	198.1	32.26667	-97.7	19810702	9999	9999	0	0	0
GHCND:USC00417388	RAINBOW TX US	198.1	32.26667	-97.7	19810703	9999	9999	178	0	0
GHCND:USC00417388	RAINBOW TX US	198.1	32.26667	-97.7	19810704	9999	9999	0	0	0
GHCND:USC00417388	RAINBOW TX US	198.1	32.26667	-97.7	19810705	9999	9999	267	0	0
GHCND:USC00417388	RAINBOW TX US	198.1	32.26667	-97.7	19810706	9999	9999	0	0	0
GHCND:USC00417388	RAINBOW TX US	198.1	32.26667	-97.7	19810707	9999	9999	0	0	0
GHCND:USC00417388	RAINBOW TX US	198.1	32.26667	-97.7	19810708	9999	9999	0	0	0
GHCND:USC00417388	RAINBOW TX US	198.1	32.26667	-97.7	19810709	9999	9999	0	0	0
GHCND:USC00417388	RAINBOW TX US	198.1	32.26667	-97.7	19810710	9999	9999	0	0	0
GHCND:USC00417388	RAINBOW TX US	198.1	32.26667	-97.7	19810711	9999	9999	0	0	0
GHCND:USC00417388	RAINBOW TX US	198.1	32.26667	-97.7	19810712	9999	9999	0	0	0
GHCND:USC00417388	RAINBOW TX US	198.1	32.26667	-97.7	19810713	9999	9999	0	0	0
GHCND:USC00417388	RAINBOW TX US	198.1	32.26667	-97.7	19810714	9999	9999	0	0	0
GHCND:USC00417388	RAINBOW TX US	198.1	32.26667	-97.7	19810715	9999	9999	0	0	0
GHCND:USC00417388	RAINBOW TX US	198.1	32.26667	-97.7	19810716	9999	9999	0	0	0
GHCND:USC00417388	RAINBOW TX US	198.1	32.26667	-97.7	19810717	9999	9999	0	0	0
GHCND:USC00417388	RAINBOW TX US	198.1	32.26667	-97.7	19810718	9999	9999	0	0	0
GHCND:USC00417388	RAINBOW TX US	198.1	32.26667	-97.7	19810719	9999	9999	0	0	0
GHCND:USC00417388	RAINBOW TX US	198.1	32.26667	-97.7	19810720	9999	9999	0	0	0
GHCND:USC00417388	RAINBOW TX US	198.1	32.26667	-97.7	19810721	9999	9999	0	0	0
GHCND:USC00417388	RAINBOW TX US	198.1	32.26667	-97.7	19810722	9999	9999	0	0	0
GHCND:USC00417388	RAINBOW TX US	198.1	32.26667	-97.7	19810723	9999	9999	0	0	0
GHCND:USC00417388	RAINBOW TX US	198.1	32.26667	-97.7	19810724	9999	9999	0	0	0
GHCND:USC00417388	RAINBOW TX US	198.1	32.26667	-97.7	19810725	9999	9999	0	0	0
GHCND:USC00417388	RAINBOW TX US	198.1	32.26667	-97.7	19810726	9999	9999	0	0	0
GHCND:USC00417388	RAINBOW TX US	198.1	32.26667	-97.7	19810727	9999	9999	0	0	0
GHCND:USC00417388	RAINBOW TX US	198.1	32.26667	-97.7	19810728	9999	9999	0	0	0
GHCND:USC00417388	RAINBOW TX US	198.1	32.26667	-97.7	19810729	9999	9999	0	0	0
GHCND:USC00417388	RAINBOW TX US	198.1	32.26667	-97.7	19810730	9999	9999	0	0	0
GHCND:USC00417388	RAINBOW TX US	198.1	32.26667	-97.7	19810731	9999	9999	0	0	0
GHCND:USC00417388	RAINBOW TX US	198.1	32.26667	-97.7	19810801	9999	9999	0	0	0



STATION	STATION_NAME	ELEVATION	LATITUDE	LONGITUDE	DATE	DAPR	MDPR	PRCP	SNOW	SNWD
GHCND:USC00417388	RAINBOW TX US	198.1	32.26667	-97.7	19810912	9999	9999	0	0	0
GHCND:USC00417388	RAINBOW TX US	198.1	32.26667	-97.7	19810913	9999	9999	0	0	0
GHCND:USC00417388	RAINBOW TX US	198.1	32.26667	-97.7	19810914	9999	9999	0	0	0
GHCND:USC00417388	RAINBOW TX US	198.1	32.26667	-97.7	19810915	9999	9999	0	0	0
GHCND:USC00417388	RAINBOW TX US	198.1	32.26667	-97.7	19810916	9999	9999	0	0	0
GHCND:USC00417388	RAINBOW TX US	198.1	32.26667	-97.7	19810917	9999	9999	0	0	0
GHCND:USC00417388	RAINBOW TX US	198.1	32.26667	-97.7	19810918	9999	9999	0	0	0
GHCND:USC00417388	RAINBOW TX US	198.1	32.26667	-97.7	19810919	9999	9999	0	0	0
GHCND:USC00417388	RAINBOW TX US	198.1	32.26667	-97.7	19810920	9999	9999	0	0	0
GHCND:USC00417388	RAINBOW TX US	198.1	32.26667	-97.7	19810921	9999	9999	0	0	0
GHCND:USC00417388	RAINBOW TX US	198.1	32.26667	-97.7	19810922	9999	9999	0	0	0
GHCND:USC00417388	RAINBOW TX US	198.1	32.26667	-97.7	19810923	9999	9999	0	0	0
GHCND:USC00417388	RAINBOW TX US	198.1	32.26667	-97.7	19810924	9999	9999	0	0	0
GHCND:USC00417388	RAINBOW TX US	198.1	32.26667	-97.7	19810925	9999	9999	0	0	0
GHCND:USC00417388	RAINBOW TX US	198.1	32.26667	-97.7	19810926	9999	9999	0	0	0
GHCND:USC00417388	RAINBOW TX US	198.1	32.26667	-97.7	19810927	9999	9999	0	0	0
GHCND:USC00417388	RAINBOW TX US	198.1	32.26667	-97.7	19810928	9999	9999	0	0	0
GHCND:USC00417388	RAINBOW TX US	198.1	32.26667	-97.7	19810929	9999	9999	0	0	0
GHCND:USC00417388	RAINBOW TX US	198.1	32.26667	-97.7	19810930	9999	9999	0	0	0
GHCND:USC00417388	RAINBOW TX US	198.1	32.26667	-97.7	19811001	9999	9999	0	0	0
GHCND:USC00417388	RAINBOW TX US	198.1	32.26667	-97.7	19811002	9999	9999	0	0	0
GHCND:USC00417388	RAINBOW TX US	198.1	32.26667	-97.7	19811003	9999	9999	0	0	0
GHCND:USC00417388	RAINBOW TX US	198.1	32.26667	-97.7	19811004	9999	9999	0	0	0
GHCND:USC00417388	RAINBOW TX US	198.1	32.26667	-97.7	19811005	9999	9999	0	0	0
GHCND:USC00417388	RAINBOW TX US	198.1	32.26667	-97.7	19811006	9999	9999	0	0	0
GHCND:USC00417388	RAINBOW TX US	198.1	32.26667	-97.7	19811007	9999	9999	381	0	0
GHCND:USC00417388	RAINBOW TX US	198.1	32.26667	-97.7	19811008	9999	9999	64	0	0
GHCND:USC00417388	RAINBOW TX US	198.1	32.26667	-97.7	19811009	9999	9999	38	0	0
GHCND:USC00417388	RAINBOW TX US	198.1	32.26667	-97.7	19811010	9999	9999	0	0	0
GHCND:USC00417388	RAINBOW TX US	198.1	32.26667	-97.7	19811011	9999	9999	0	0	0
GHCND:USC00417388	RAINBOW TX US	198.1	32.26667	-97.7	19811012	9999	9999	0	0	0
GHCND:USC00417388	RAINBOW TX US	198.1	32.26667	-97.7	19811013	9999	9999	0	0	0
GHCND:USC00417388	RAINBOW TX US	198.1	32.26667	-97.7	19811014	9999	9999	254	0	0
GHCND:USC00417388	RAINBOW TX US	198.1	32.26667	-97.7	19811015	9999	9999	0	0	0
GHCND:USC00417388	RAINBOW TX US	198.1	32.26667	-97.7	19811016	9999	9999	648	0	0
GHCND:USC00417388	RAINBOW TX US	198.1	32.26667	-97.7	19811017	9999	9999	0	0	0
GHCND:USC00417388	RAINBOW TX US	198.1	32.26667	-97.7	19811018	9999	9999	191	0	0
GHCND:USC00417388	RAINBOW TX US	198.1	32.26667	-97.7	19811019	9999	9999	0	0	0
GHCND:USC00417388	RAINBOW TX US	198.1	32.26667	-97.7	19811020	9999	9999	0	0	0
GHCND:USC00417388	RAINBOW TX US	198.1	32.26667	-97.7	19811021	9999	9999	0	0	0
GHCND:USC00417388	RAINBOW TX US	198.1	32.26667	-97.7	19811022	9999	9999	0	0	0

STATION	STATION_NAME	ELEVATION	LATITUDE	LONGITUDE	DATE	DAPR	MDPR	PRCP	SNOW	SNWD
GHCND:USC00417388	RAINBOW TX US	198.1	32.26667	-97.7	19811023	9999	9999	0	0	0
GHCND:USC00417388	RAINBOW TX US	198.1	32.26667	-97.7	19811024	9999	9999	0	0	0
GHCND:USC00417388	RAINBOW TX US	198.1	32.26667	-97.7	19811025	9999	9999	0	0	0
GHCND:USC00417388	RAINBOW TX US	198.1	32.26667	-97.7	19811026	9999	9999	0	0	0
GHCND:USC00417388	RAINBOW TX US	198.1	32.26667	-97.7	19811027	9999	9999	0	0	0
GHCND:USC00417388	RAINBOW TX US	198.1	32.26667	-97.7	19811028	9999	9999	0	0	0
GHCND:USC00417388	RAINBOW TX US	198.1	32.26667	-97.7	19811029	9999	9999	0	0	0
GHCND:USC00417388	RAINBOW TX US	198.1	32.26667	-97.7	19811030	9999	9999	0	0	0
GHCND:USC00417388	RAINBOW TX US	198.1	32.26667	-97.7	19811031	9999	9999	13	0	0
GHCND:USC00417388	RAINBOW TX US	198.1	32.26667	-97.7	19811101	9999	9999	0	0	0
GHCND:USC00417388	RAINBOW TX US	198.1	32.26667	-97.7	19811102	9999	9999	0	0	0
GHCND:USC00417388	RAINBOW TX US	198.1	32.26667	-97.7	19811103	9999	9999	0	0	0
GHCND:USC00417388	RAINBOW TX US	198.1	32.26667	-97.7	19811104	9999	9999	0	0	0
GHCND:USC00417388	RAINBOW TX US	198.1	32.26667	-97.7	19811105	9999	9999	0	0	0
GHCND:USC00417388	RAINBOW TX US	198.1	32.26667	-97.7	19811106	9999	9999	0	0	0
GHCND:USC00417388	RAINBOW TX US	198.1	32.26667	-97.7	19811107	9999	9999	0	0	0
GHCND:USC00417388	RAINBOW TX US	198.1	32.26667	-97.7	19811108	9999	9999	305	0	0
GHCND:USC00417388	RAINBOW TX US	198.1	32.26667	-97.7	19811109	9999	9999	0	0	0
GHCND:USC00417388	RAINBOW TX US	198.1	32.26667	-97.7	19811110	9999	9999	0	0	0
GHCND:USC00417388	RAINBOW TX US	198.1	32.26667	-97.7	19811111	9999	9999	0	0	0
GHCND:USC00417388	RAINBOW TX US	198.1	32.26667	-97.7	19811112	9999	9999	0	0	0
GHCND:USC00417388	RAINBOW TX US	198.1	32.26667	-97.7	19811113	9999	9999	0	0	0
GHCND:USC00417388	RAINBOW TX US	198.1	32.26667	-97.7	19811114	9999	9999	0	0	0
GHCND:USC00417388	RAINBOW TX US	198.1	32.26667	-97.7	19811115	9999	9999	0	0	0
GHCND:USC00417388	RAINBOW TX US	198.1	32.26667	-97.7	19811116	9999	9999	0	0	0
GHCND:USC00417388	RAINBOW TX US	198.1	32.26667	-97.7	19811117	9999	9999	0	0	0
GHCND:USC00417388	RAINBOW TX US	198.1	32.26667	-97.7	19811118	9999	9999	0	0	0
GHCND:USC00417388	RAINBOW TX US	198.1	32.26667	-97.7	19811119	9999	9999	0	0	0
GHCND:USC00417388	RAINBOW TX US	198.1	32.26667	-97.7	19811120	9999	9999	0	0	0
GHCND:USC00417388	RAINBOW TX US	198.1	32.26667	-97.7	19811121	9999	9999	0	0	0
GHCND:USC00417388	RAINBOW TX US	198.1	32.26667	-97.7	19811122	9999	9999	0	0	0
GHCND:USC00417388	RAINBOW TX US	198.1	32.26667	-97.7	19811123	9999	9999	0	0	0
GHCND:USC00417388	RAINBOW TX US	198.1	32.26667	-97.7	19811124	9999	9999	0	0	0
GHCND:USC00417388	RAINBOW TX US	198.1	32.26667	-97.7	19811125	9999	9999	0	0	0
GHCND:USC00417388	RAINBOW TX US	198.1	32.26667	-97.7	19811126	9999	9999	0	0	0
GHCND:USC00417388	RAINBOW TX US	198.1	32.26667	-97.7	19811127	9999	9999	0	0	0
GHCND:USC00417388	RAINBOW TX US	198.1	32.26667	-97.7	19811128	9999	9999	0	0	0
GHCND:USC00417388	RAINBOW TX US	198.1	32.26667	-97.7	19811129	9999	9999	0	0	0
GHCND:USC00417388	RAINBOW TX US	198.1	32.26667	-97.7	19811130	9999	9999	178	0	0
GHCND:USC00417388	RAINBOW TX US	198.1	32.26667	-97.7	19811201	9999	9999	0	0	0
GHCND:USC00417388	RAINBOW TX US	198.1	32.26667	-97.7	19811202	9999	9999	0	0	0



STATION	STATION_NAME	ELEVATION	LATITUDE	LONGITUDE	DATE	DAPR	MDPR	PRCP	SNOW	SNWD
GHCND:USC00417388	RAINBOW TX US	198.1	32.26667	-97.7	19820113	9999	9999	0	0	0
GHCND:USC00417388	RAINBOW TX US	198.1	32.26667	-97.7	19820114	9999	9999	178	0	0
GHCND:USC00417388	RAINBOW TX US	198.1	32.26667	-97.7	19820115	9999	9999	0	0	0
GHCND:USC00417388	RAINBOW TX US	198.1	32.26667	-97.7	19820116	9999	9999	0	0	0
GHCND:USC00417388	RAINBOW TX US	198.1	32.26667	-97.7	19820117	9999	9999	0	0	0
GHCND:USC00417388	RAINBOW TX US	198.1	32.26667	-97.7	19820118	9999	9999	0	0	0
GHCND:USC00417388	RAINBOW TX US	198.1	32.26667	-97.7	19820119	9999	9999	0	0	0
GHCND:USC00417388	RAINBOW TX US	198.1	32.26667	-97.7	19820120	9999	9999	0	0	0
GHCND:USC00417388	RAINBOW TX US	198.1	32.26667	-97.7	19820121	9999	9999	0	0	0
GHCND:USC00417388	RAINBOW TX US	198.1	32.26667	-97.7	19820122	9999	9999	76	0	0
GHCND:USC00417388	RAINBOW TX US	198.1	32.26667	-97.7	19820123	9999	9999	0	0	0
GHCND:USC00417388	RAINBOW TX US	198.1	32.26667	-97.7	19820124	9999	9999	0	0	0
GHCND:USC00417388	RAINBOW TX US	198.1	32.26667	-97.7	19820125	9999	9999	0	0	0
GHCND:USC00417388	RAINBOW TX US	198.1	32.26667	-97.7	19820126	9999	9999	0	0	0
GHCND:USC00417388	RAINBOW TX US	198.1	32.26667	-97.7	19820127	9999	9999	0	0	0
GHCND:USC00417388	RAINBOW TX US	198.1	32.26667	-97.7	19820128	9999	9999	0	0	0
GHCND:USC00417388	RAINBOW TX US	198.1	32.26667	-97.7	19820129	9999	9999	0	0	0
GHCND:USC00417388	RAINBOW TX US	198.1	32.26667	-97.7	19820130	9999	9999	107	0	0
GHCND:USC00417388	RAINBOW TX US	198.1	32.26667	-97.7	19820131	9999	9999	97	0	0
GHCND:USC00417388	RAINBOW TX US	198.1	32.26667	-97.7	19820201	9999	9999	0	0	0
GHCND:USC00417388	RAINBOW TX US	198.1	32.26667	-97.7	19820202	9999	9999	51	0	0
GHCND:USC00417388	RAINBOW TX US	198.1	32.26667	-97.7	19820203	9999	9999	0	0	0
GHCND:USC00417388	RAINBOW TX US	198.1	32.26667	-97.7	19820204	9999	9999	0	0	0
GHCND:USC00417388	RAINBOW TX US	198.1	32.26667	-97.7	19820205	9999	9999	0	0	0
GHCND:USC00417388	RAINBOW TX US	198.1	32.26667	-97.7	19820206	9999	9999	0	0	0
GHCND:USC00417388	RAINBOW TX US	198.1	32.26667	-97.7	19820207	9999	9999	0	0	0
GHCND:USC00417388	RAINBOW TX US	198.1	32.26667	-97.7	19820208	9999	9999	0	0	0
GHCND:USC00417388	RAINBOW TX US	198.1	32.26667	-97.7	19820209	9999	9999	0	0	0
GHCND:USC00417388	RAINBOW TX US	198.1	32.26667	-97.7	19820210	9999	9999	0	0	0
GHCND:USC00417388	RAINBOW TX US	198.1	32.26667	-97.7	19820211	9999	9999	0	0	0
GHCND:USC00417388	RAINBOW TX US	198.1	32.26667	-97.7	19820212	9999	9999	0	0	0
GHCND:USC00417388	RAINBOW TX US	198.1	32.26667	-97.7	19820213	9999	9999	0	0	0
GHCND:USC00417388	RAINBOW TX US	198.1	32.26667	-97.7	19820214	9999	9999	0	0	0
GHCND:USC00417388	RAINBOW TX US	198.1	32.26667	-97.7	19820215	9999	9999	0	0	0
GHCND:USC00417388	RAINBOW TX US	198.1	32.26667	-97.7	19820216	9999	9999	0	0	0
GHCND:USC00417388	RAINBOW TX US	198.1	32.26667	-97.7	19820217	9999	9999	0	0	0
GHCND:USC00417388	RAINBOW TX US	198.1	32.26667	-97.7	19820218	9999	9999	0	0	0
GHCND:USC00417388	RAINBOW TX US	198.1	32.26667	-97.7	19820219	9999	9999	0	0	0
GHCND:USC00417388	RAINBOW TX US	198.1	32.26667	-97.7	19820220	9999	9999	0	0	0
GHCND:USC00417388	RAINBOW TX US	198.1	32.26667	-97.7	19820221	9999	9999	0	0	0
GHCND:USC00417388	RAINBOW TX US	198.1	32.26667	-97.7	19820222	9999	9999	0	0	0



STATION	STATION_NAME	ELEVATION	LATITUDE	LONGITUDE	DATE	DAPR	MDPR	PRCP	SNOW	SNWD	
GHCND:USC00417388	RAINBOW TX US	198.1	32.26667	-97.7	19820223	9999	9999	0	0	0	
GHCND:USC00417388	RAINBOW TX US	198.1	32.26667	-97.7	19820224	9999	9999	0	0	0	
GHCND:USC00417388	RAINBOW TX US	198.1	32.26667	-97.7	19820225	9999	9999	254	0	0	
GHCND:USC00417388	RAINBOW TX US	198.1	32.26667	-97.7	19820226	9999	9999	13	0	0	
GHCND:USC00417388	RAINBOW TX US	198.1	32.26667	-97.7	19820227	9999	9999	0	0	0	
GHCND:USC00417388	RAINBOW TX US	198.1	32.26667	-97.7	19820228	9999	9999	0	0	0	
GHCND:USC00417388	RAINBOW TX US	198.1	32.26667	-97.7	19820301	9999	9999	0	0	0	
GHCND:USC00417388	RAINBOW TX US	198.1	32.26667	-97.7	19820302	9999	9999	0	0	0	
GHCND:USC00417388	RAINBOW TX US	198.1	32.26667	-97.7	19820303	9999	9999	0	0	0	
GHCND:USC00417388	RAINBOW TX US	198.1	32.26667	-97.7	19820304	9999	9999	0	0	0	
GHCND:USC00417388	RAINBOW TX US	198.1	32.26667	-97.7	19820305	9999	9999	0	0	0	
GHCND:USC00417388	RAINBOW TX US	198.1	32.26667	-97.7	19820306	9999	9999	0	0	0	
GHCND:USC00417388	RAINBOW TX US	198.1	32.26667	-97.7	19820307	9999	9999	0	0	0	
GHCND:USC00417388	RAINBOW TX US	198.1	32.26667	-97.7	19820308	9999	9999	0	0	0	
GHCND:USC00417388	RAINBOW TX US	198.1	32.26667	-97.7	19820309	9999	9999	0	0	0	
GHCND:USC00417388	RAINBOW TX US	198.1	32.26667	-97.7	19820310	9999	9999	0	0	0	
GHCND:USC00417388	RAINBOW TX US	198.1	32.26667	-97.7	19820311	9999	9999	0	0	0	
GHCND:USC00417388	RAINBOW TX US	198.1	32.26667	-97.7	19820312	9999	9999	0	0	0	
GHCND:USC00417388	RAINBOW TX US	198.1	32.26667	-97.7	19820313	9999	9999	0	0	0	
GHCND:USC00417388	RAINBOW TX US	198.1	32.26667	-97.7	19820314	9999	9999	241	0	0	
GHCND:USC00417388	RAINBOW TX US	198.1	32.26667	-97.7	19820315	9999	9999	0	0	0	
GHCND:USC00417388	RAINBOW TX US	198.1	32.26667	-97.7	19820316	9999	9999	0	0	0	
GHCND:USC00417388	RAINBOW TX US	198.1	32.26667	-97.7	19820317	9999	9999	0	0	0	
GHCND:USC00417388	RAINBOW TX US	198.1	32.26667	-97.7	19820318	9999	9999	0	0	0	
GHCND:USC00417388	RAINBOW TX US	198.1	32.26667	-97.7	19820319	9999	9999	0	0	0	
GHCND:USC00417388	RAINBOW TX US	198.1	32.26667	-97.7	19820320	9999	9999	38	0	0	
GHCND:USC00417388	RAINBOW TX US	198.1	32.26667	-97.7	19820321	9999	9999	152	0	0	
GHCND:USC00417388	RAINBOW TX US	198.1	32.26667	-97.7	19820322	9999	9999	0	0	0	
GHCND:USC00417388	RAINBOW TX US	198.1	32.26667	-97.7	19820323	9999	9999	0	0	0	
GHCND:USC00417388	RAINBOW TX US	198.1	32.26667	-97.7	19820324	9999	9999	0	0	0	
GHCND:USC00417388	RAINBOW TX US	198.1	32.26667	-97.7	19820325	9999	9999	0	0	0	
GHCND:USC00417388	RAINBOW TX US	198.1	32.26667	-97.7	19820326	9999	9999	0	0	0	
GHCND:USC00417388	RAINBOW TX US	198.1	32.26667	-97.7	19820327	9999	9999	0	0	0	
GHCND:USC00417388	RAINBOW TX US	198.1	32.26667	-97.7	19820328	9999	9999	203	0	0	
GHCND:USC00417388	RAINBOW TX US	198.1	32.26667	-97.7	19820329	9999	9999	0	0	0	
GHCND:USC00417388	RAINBOW TX US	198.1	32.26667	-97.7	19820330	9999	9999	0	0	0	
GHCND:USC00417388	RAINBOW TX US	198.1	32.26667	-97.7	19820331	9999	9999	0	0	0	
GHCND:USC00417388	RAINBOW TX US	198.1	32.26667	-97.7	19820401	9999	9999	0	0	0	
GHCND:USC00417388	RAINBOW TX US	198.1	32.26667	-97.7	19820402	9999	9999	0	0	0	
GHCND:USC00417388	RAINBOW TX US	198.1	32.26667	-97.7	19820403	9999	9999	0	0	0	
GHCND:USC00417388	RAINBOW TX US	198.1	32.26667	-97.7	19820404	9999	9999	0	0	0	

STATION	STATION_NAME	ELEVATION	LATITUDE	LONGITUDE	DATE	DAPR	MDPR	PRCP	SNOW	SNWD
GHCND:USC00417388	RAINBOW TX US	198.1	32.26667	-97.7	19820405	9999	9999	0	0	0
GHCND:USC00417388	RAINBOW TX US	198.1	32.26667	-97.7	19820406	9999	9999	0	0	0
GHCND:USC00417388	RAINBOW TX US	198.1	32.26667	-97.7	19820407	9999	9999	0	0	0
GHCND:USC00417388	RAINBOW TX US	198.1	32.26667	-97.7	19820408	9999	9999	0	0	0
GHCND:USC00417388	RAINBOW TX US	198.1	32.26667	-97.7	19820409	9999	9999	0	0	0
GHCND:USC00417388	RAINBOW TX US	198.1	32.26667	-97.7	19820410	9999	9999	0	0	0
GHCND:USC00417388	RAINBOW TX US	198.1	32.26667	-97.7	19820411	9999	9999	152	0	0
GHCND:USC00417388	RAINBOW TX US	198.1	32.26667	-97.7	19820412	9999	9999	0	0	0
GHCND:USC00417388	RAINBOW TX US	198.1	32.26667	-97.7	19820413	9999	9999	0	0	0
GHCND:USC00417388	RAINBOW TX US	198.1	32.26667	-97.7	19820414	9999	9999	0	0	0
GHCND:USC00417388	RAINBOW TX US	198.1	32.26667	-97.7	19820415	9999	9999	0	0	0
GHCND:USC00417388	RAINBOW TX US	198.1	32.26667	-97.7	19820416	9999	9999	0	0	0
GHCND:USC00417388	RAINBOW TX US	198.1	32.26667	-97.7	19820417	9999	9999	0	0	0
GHCND:USC00417388	RAINBOW TX US	198.1	32.26667	-97.7	19820418	9999	9999	0	0	0
GHCND:USC00417388	RAINBOW TX US	198.1	32.26667	-97.7	19820419	9999	9999	0	0	0
GHCND:USC00417388	RAINBOW TX US	198.1	32.26667	-97.7	19820420	9999	9999	0	0	0
GHCND:USC00417388	RAINBOW TX US	198.1	32.26667	-97.7	19820421	9999	9999	0	0	0
GHCND:USC00417388	RAINBOW TX US	198.1	32.26667	-97.7	19820422	9999	9999	152	0	0
GHCND:USC00417388	RAINBOW TX US	198.1	32.26667	-97.7	19820423	9999	9999	102	0	0
GHCND:USC00417388	RAINBOW TX US	198.1	32.26667	-97.7	19820424	9999	9999	76	0	0
GHCND:USC00417388	RAINBOW TX US	198.1	32.26667	-97.7	19820425	9999	9999	0	0	0
GHCND:USC00417388	RAINBOW TX US	198.1	32.26667	-97.7	19820426	9999	9999	0	0	0
GHCND:USC00417388	RAINBOW TX US	198.1	32.26667	-97.7	19820427	9999	9999	0	0	0
GHCND:USC00417388	RAINBOW TX US	198.1	32.26667	-97.7	19820428	9999	9999	0	0	0
GHCND:USC00417388	RAINBOW TX US	198.1	32.26667	-97.7	19820429	9999	9999	89	0	0
GHCND:USC00417388	RAINBOW TX US	198.1	32.26667	-97.7	19820430	9999	9999	0	0	0
GHCND:USC00417388	RAINBOW TX US	198.1	32.26667	-97.7	19820501	9999	9999	470	0	0
GHCND:USC00417388	RAINBOW TX US	198.1	32.26667	-97.7	19820502	9999	9999	0	0	0
GHCND:USC00417388	RAINBOW TX US	198.1	32.26667	-97.7	19820503	9999	9999	0	0	0
GHCND:USC00417388	RAINBOW TX US	198.1	32.26667	-97.7	19820504	9999	9999	0	0	0
GHCND:USC00417388	RAINBOW TX US	198.1	32.26667	-97.7	19820505	9999	9999	0	0	0
GHCND:USC00417388	RAINBOW TX US	198.1	32.26667	-97.7	19820506	9999	9999	635	0	0
GHCND:USC00417388	RAINBOW TX US	198.1	32.26667	-97.7	19820507	9999	9999	0	0	0
GHCND:USC00417388	RAINBOW TX US	198.1	32.26667	-97.7	19820508	9999	9999	0	0	0
GHCND:USC00417388	RAINBOW TX US	198.1	32.26667	-97.7	19820509	9999	9999	0	0	0
GHCND:USC00417388	RAINBOW TX US	198.1	32.26667	-97.7	19820510	9999	9999	0	0	0
GHCND:USC00417388	RAINBOW TX US	198.1	32.26667	-97.7	19820511	9999	9999	0	0	0
GHCND:USC00417388	RAINBOW TX US	198.1	32.26667	-97.7	19820512	9999	9999	0	0	0
GHCND:USC00417388	RAINBOW TX US	198.1	32.26667	-97.7	19820513	9999	9999	254	0	0
GHCND:USC00417388	RAINBOW TX US	198.1	32.26667	-97.7	19820514	9999	9999	0	0	0
GHCND:USC00417388	RAINBOW TX US	198.1	32.26667	-97.7	19820515	9999	9999	0	0	0

STATION	STATION_NAME	ELEVATION	LATITUDE	LONGITUDE	DATE	DAPR	MDPR	PRCP	SNOW	SNWD
GHCND:USC00417388	RAINBOW TX US	198.1	32.26667	-97.7	19820516	9999	9999	64	0	0
GHCND:USC00417388	RAINBOW TX US	198.1	32.26667	-97.7	19820517	9999	9999	0	0	0
GHCND:USC00417388	RAINBOW TX US	198.1	32.26667	-97.7	19820518	9999	9999	381	0	0
GHCND:USC00417388	RAINBOW TX US	198.1	32.26667	-97.7	19820519	9999	9999	76	0	0
GHCND:USC00417388	RAINBOW TX US	198.1	32.26667	-97.7	19820520	9999	9999	0	0	0
GHCND:USC00417388	RAINBOW TX US	198.1	32.26667	-97.7	19820521	9999	9999	76	0	0
GHCND:USC00417388	RAINBOW TX US	198.1	32.26667	-97.7	19820522	9999	9999	0	0	0
GHCND:USC00417388	RAINBOW TX US	198.1	32.26667	-97.7	19820523	9999	9999	18	0	0
GHCND:USC00417388	RAINBOW TX US	198.1	32.26667	-97.7	19820524	9999	9999	140	0	0
GHCND:USC00417388	RAINBOW TX US	198.1	32.26667	-97.7	19820525	9999	9999	41	0	0
GHCND:USC00417388	RAINBOW TX US	198.1	32.26667	-97.7	19820526	9999	9999	229	0	0
GHCND:USC00417388	RAINBOW TX US	198.1	32.26667	-97.7	19820527	9999	9999	0	0	0
GHCND:USC00417388	RAINBOW TX US	198.1	32.26667	-97.7	19820528	9999	9999	89	0	0
GHCND:USC00417388	RAINBOW TX US	198.1	32.26667	-97.7	19820529	9999	9999	0	0	0
GHCND:USC00417388	RAINBOW TX US	198.1	32.26667	-97.7	19820530	9999	9999	0	0	0
GHCND:USC00417388	RAINBOW TX US	198.1	32.26667	-97.7	19820531	9999	9999	0	0	0
GHCND:USC00417388	RAINBOW TX US	198.1	32.26667	-97.7	19820601	9999	9999	0	0	0
GHCND:USC00417388	RAINBOW TX US	198.1	32.26667	-97.7	19820602	9999	9999	0	0	0
GHCND:USC00417388	RAINBOW TX US	198.1	32.26667	-97.7	19820603	9999	9999	0	0	0
GHCND:USC00417388	RAINBOW TX US	198.1	32.26667	-97.7	19820604	9999	9999	0	0	0
GHCND:USC00417388	RAINBOW TX US	198.1	32.26667	-97.7	19820605	9999	9999	0	0	0
GHCND:USC00417388	RAINBOW TX US	198.1	32.26667	-97.7	19820606	9999	9999	0	0	0
GHCND:USC00417388	RAINBOW TX US	198.1	32.26667	-97.7	19820607	9999	9999	0	0	0
GHCND:USC00417388	RAINBOW TX US	198.1	32.26667	-97.7	19820608	9999	9999	0	0	0
GHCND:USC00417388	RAINBOW TX US	198.1	32.26667	-97.7	19820609	9999	9999	0	0	0
GHCND:USC00417388	RAINBOW TX US	198.1	32.26667	-97.7	19820610	9999	9999	0	0	0
GHCND:USC00417388	RAINBOW TX US	198.1	32.26667	-97.7	19820611	9999	9999	0	0	0
GHCND:USC00417388	RAINBOW TX US	198.1	32.26667	-97.7	19820612	9999	9999	38	0	0
GHCND:USC00417388	RAINBOW TX US	198.1	32.26667	-97.7	19820613	9999	9999	0	0	0
GHCND:USC00417388	RAINBOW TX US	198.1	32.26667	-97.7	19820614	9999	9999	0	0	0
GHCND:USC00417388	RAINBOW TX US	198.1	32.26667	-97.7	19820615	9999	9999	0	0	0
GHCND:USC00417388	RAINBOW TX US	198.1	32.26667	-97.7	19820616	9999	9999	89	0	0
GHCND:USC00417388	RAINBOW TX US	198.1	32.26667	-97.7	19820617	9999	9999	0	0	0
GHCND:USC00417388	RAINBOW TX US	198.1	32.26667	-97.7	19820618	9999	9999	191	0	0
GHCND:USC00417388	RAINBOW TX US	198.1	32.26667	-97.7	19820619	9999	9999	0	0	0
GHCND:USC00417388	RAINBOW TX US	198.1	32.26667	-97.7	19820620	9999	9999	51	0	0
GHCND:USC00417388	RAINBOW TX US	198.1	32.26667	-97.7	19820621	9999	9999	0	0	0
GHCND:USC00417388	RAINBOW TX US	198.1	32.26667	-97.7	19820622	9999	9999	0	0	0
GHCND:USC00417388	RAINBOW TX US	198.1	32.26667	-97.7	19820623	9999	9999	0	0	0
GHCND:USC00417388	RAINBOW TX US	198.1	32.26667	-97.7	19820624	9999	9999	127	0	0
GHCND:USC00417388	RAINBOW TX US	198.1	32.26667	-97.7	19820625	9999	9999	89	0	0

STATION	STATION_NAME	ELEVATION	LATITUDE	LONGITUDE	DATE	DAPR	MDPR	PRCP	SNOW	SNWD
GHCND:USC00417388	RAINBOW TX US	198.1	32.26667	-97.7	19820626	9999	9999	0	0	0
GHCND:USC00417388	RAINBOW TX US	198.1	32.26667	-97.7	19820627	9999	9999	0	0	0
GHCND:USC00417388	RAINBOW TX US	198.1	32.26667	-97.7	19820628	9999	9999	0	0	0
GHCND:USC00417388	RAINBOW TX US	198.1	32.26667	-97.7	19820629	9999	9999	51	0	0
GHCND:USC00417388	RAINBOW TX US	198.1	32.26667	-97.7	19820630	9999	9999	0	0	0
GHCND:USC00417388	RAINBOW TX US	198.1	32.26667	-97.7	19820701	9999	9999	0	0	0
GHCND:USC00417388	RAINBOW TX US	198.1	32.26667	-97.7	19820702	9999	9999	0	0	0
GHCND:USC00417388	RAINBOW TX US	198.1	32.26667	-97.7	19820703	9999	9999	0	0	0
GHCND:USC00417388	RAINBOW TX US	198.1	32.26667	-97.7	19820704	9999	9999	0	0	0
GHCND:USC00417388	RAINBOW TX US	198.1	32.26667	-97.7	19820705	9999	9999	0	0	0
GHCND:USC00417388	RAINBOW TX US	198.1	32.26667	-97.7	19820706	9999	9999	38	0	0
GHCND:USC00417388	RAINBOW TX US	198.1	32.26667	-97.7	19820707	9999	9999	0	0	0
GHCND:USC00417388	RAINBOW TX US	198.1	32.26667	-97.7	19820708	9999	9999	0	0	0
GHCND:USC00417388	RAINBOW TX US	198.1	32.26667	-97.7	19820709	9999	9999	0	0	0
GHCND:USC00417388	RAINBOW TX US	198.1	32.26667	-97.7	19820710	9999	9999	0	0	0
GHCND:USC00417388	RAINBOW TX US	198.1	32.26667	-97.7	19820711	9999	9999	0	0	0
GHCND:USC00417388	RAINBOW TX US	198.1	32.26667	-97.7	19820712	9999	9999	0	0	0
GHCND:USC00417388	RAINBOW TX US	198.1	32.26667	-97.7	19820713	9999	9999	89	0	0
GHCND:USC00417388	RAINBOW TX US	198.1	32.26667	-97.7	19820714	9999	9999	0	0	0
GHCND:USC00417388	RAINBOW TX US	198.1	32.26667	-97.7	19820715	9999	9999	0	0	0
GHCND:USC00417388	RAINBOW TX US	198.1	32.26667	-97.7	19820716	9999	9999	0	0	0
GHCND:USC00417388	RAINBOW TX US	198.1	32.26667	-97.7	19820717	9999	9999	0	0	0
GHCND:USC00417388	RAINBOW TX US	198.1	32.26667	-97.7	19820718	9999	9999	0	0	0
GHCND:USC00417388	RAINBOW TX US	198.1	32.26667	-97.7	19820719	9999	9999	0	0	0
GHCND:USC00417388	RAINBOW TX US	198.1	32.26667	-97.7	19820720	9999	9999	0	0	0
GHCND:USC00417388	RAINBOW TX US	198.1	32.26667	-97.7	19820721	9999	9999	0	0	0
GHCND:USC00417388	RAINBOW TX US	198.1	32.26667	-97.7	19820722	9999	9999	0	0	0
GHCND:USC00417388	RAINBOW TX US	198.1	32.26667	-97.7	19820723	9999	9999	0	0	0
GHCND:USC00417388	RAINBOW TX US	198.1	32.26667	-97.7	19820724	9999	9999	0	0	0
GHCND:USC00417388	RAINBOW TX US	198.1	32.26667	-97.7	19820725	9999	9999	0	0	0
GHCND:USC00417388	RAINBOW TX US	198.1	32.26667	-97.7	19820726	9999	9999	69	0	0
GHCND:USC00417388	RAINBOW TX US	198.1	32.26667	-97.7	19820727	9999	9999	0	0	0
GHCND:USC00417388	RAINBOW TX US	198.1	32.26667	-97.7	19820728	9999	9999	0	0	0
GHCND:USC00417388	RAINBOW TX US	198.1	32.26667	-97.7	19820729	9999	9999	102	0	0
GHCND:USC00417388	RAINBOW TX US	198.1	32.26667	-97.7	19820730	9999	9999	0	0	0
GHCND:USC00417388	RAINBOW TX US	198.1	32.26667	-97.7	19820731	9999	9999	0	0	0
GHCND:USC00417388	RAINBOW TX US	198.1	32.26667	-97.7	19820801	9999	9999	0	0	0
GHCND:USC00417388	RAINBOW TX US	198.1	32.26667	-97.7	19820802	9999	9999	102	0	0
GHCND:USC00417388	RAINBOW TX US	198.1	32.26667	-97.7	19820803	9999	9999	0	0	0
GHCND:USC00417388	RAINBOW TX US	198.1	32.26667	-97.7	19820804	9999	9999	0	0	0
GHCND:USC00417388	RAINBOW TX US	198.1	32.26667	-97.7	19820805	9999	9999	0	0	0

STATION	STATION_NAME	ELEVATION	LATITUDE	LONGITUDE	DATE	DAPR	MDPR	PRCP	SNOW	SNWD
GHCND:USC00417388	RAINBOW TX US	198.1	32.26667	-97.7	19820806	9999	9999	0	0	0
GHCND:USC00417388	RAINBOW TX US	198.1	32.26667	-97.7	19820807	9999	9999	0	0	0
GHCND:USC00417388	RAINBOW TX US	198.1	32.26667	-97.7	19820808	9999	9999	0	0	0
GHCND:USC00417388	RAINBOW TX US	198.1	32.26667	-97.7	19820809	9999	9999	114	0	0
GHCND:USC00417388	RAINBOW TX US	198.1	32.26667	-97.7	19820810	9999	9999	0	0	0
GHCND:USC00417388	RAINBOW TX US	198.1	32.26667	-97.7	19820811	9999	9999	0	0	0
GHCND:USC00417388	RAINBOW TX US	198.1	32.26667	-97.7	19820812	9999	9999	0	0	0
GHCND:USC00417388	RAINBOW TX US	198.1	32.26667	-97.7	19820813	9999	9999	0	0	0
GHCND:USC00417388	RAINBOW TX US	198.1	32.26667	-97.7	19820814	9999	9999	0	0	0
GHCND:USC00417388	RAINBOW TX US	198.1	32.26667	-97.7	19820815	9999	9999	0	0	0
GHCND:USC00417388	RAINBOW TX US	198.1	32.26667	-97.7	19820816	9999	9999	0	0	0
GHCND:USC00417388	RAINBOW TX US	198.1	32.26667	-97.7	19820817	9999	9999	0	0	0
GHCND:USC00417388	RAINBOW TX US	198.1	32.26667	-97.7	19820818	9999	9999	0	0	0
GHCND:USC00417388	RAINBOW TX US	198.1	32.26667	-97.7	19820819	9999	9999	0	0	0
GHCND:USC00417388	RAINBOW TX US	198.1	32.26667	-97.7	19820820	9999	9999	0	0	0
GHCND:USC00417388	RAINBOW TX US	198.1	32.26667	-97.7	19820821	9999	9999	0	0	0
GHCND:USC00417388	RAINBOW TX US	198.1	32.26667	-97.7	19820822	9999	9999	0	0	0
GHCND:USC00417388	RAINBOW TX US	198.1	32.26667	-97.7	19820823	9999	9999	0	0	0
GHCND:USC00417388	RAINBOW TX US	198.1	32.26667	-97.7	19820824	9999	9999	0	0	0
GHCND:USC00417388	RAINBOW TX US	198.1	32.26667	-97.7	19820825	9999	9999	0	0	0
GHCND:USC00417388	RAINBOW TX US	198.1	32.26667	-97.7	19820826	9999	9999	0	0	0
GHCND:USC00417388	RAINBOW TX US	198.1	32.26667	-97.7	19820827	9999	9999	0	0	0
GHCND:USC00417388	RAINBOW TX US	198.1	32.26667	-97.7	19820828	9999	9999	0	0	0
GHCND:USC00417388	RAINBOW TX US	198.1	32.26667	-97.7	19820829	9999	9999	76	0	0
GHCND:USC00417388	RAINBOW TX US	198.1	32.26667	-97.7	19820830	9999	9999	0	0	0
GHCND:USC00417388	RAINBOW TX US	198.1	32.26667	-97.7	19820831	9999	9999	0	0	0
GHCND:USC00417388	RAINBOW TX US	198.1	32.26667	-97.7	19820901	9999	9999	0	0	0
GHCND:USC00417388	RAINBOW TX US	198.1	32.26667	-97.7	19820902	9999	9999	0	0	0
GHCND:USC00417388	RAINBOW TX US	198.1	32.26667	-97.7	19820903	9999	9999	0	0	0
GHCND:USC00417388	RAINBOW TX US	198.1	32.26667	-97.7	19820904	9999	9999	0	0	0
GHCND:USC00417388	RAINBOW TX US	198.1	32.26667	-97.7	19820905	9999	9999	0	0	0
GHCND:USC00417388	RAINBOW TX US	198.1	32.26667	-97.7	19820906	9999	9999	0	0	0
GHCND:USC00417388	RAINBOW TX US	198.1	32.26667	-97.7	19820907	9999	9999	0	0	0
GHCND:USC00417388	RAINBOW TX US	198.1	32.26667	-97.7	19820908	9999	9999	0	0	0
GHCND:USC00417388	RAINBOW TX US	198.1	32.26667	-97.7	19820909	9999	9999	0	0	0
GHCND:USC00417388	RAINBOW TX US	198.1	32.26667	-97.7	19820910	9999	9999	0	0	0
GHCND:USC00417388	RAINBOW TX US	198.1	32.26667	-97.7	19820911	9999	9999	0	0	0
GHCND:USC00417388	RAINBOW TX US	198.1	32.26667	-97.7	19820912	9999	9999	0	0	0
GHCND:USC00417388	RAINBOW TX US	198.1	32.26667	-97.7	19820913	9999	9999	0	0	0
GHCND:USC00417388	RAINBOW TX US	198.1	32.26667	-97.7	19820914	9999	9999	0	0	0
GHCND:USC00417388	RAINBOW TX US	198.1	32.26667	-97.7	19820915	9999	9999	0	0	0

STATION	STATION_NAME	ELEVATION	LATITUDE	LONGITUDE	DATE	DAPR	MDPR	PRCP	SNOW	SNWD
GHCND:USC00417388	RAINBOW TX US	198.1	32.26667	-97.7	19820916	9999	9999	5	0	0
GHCND:USC00417388	RAINBOW TX US	198.1	32.26667	-97.7	19820917	9999	9999	0	0	0
GHCND:USC00417388	RAINBOW TX US	198.1	32.26667	-97.7	19820918	9999	9999	0	0	0
GHCND:USC00417388	RAINBOW TX US	198.1	32.26667	-97.7	19820919	9999	9999	0	0	0
GHCND:USC00417388	RAINBOW TX US	198.1	32.26667	-97.7	19820920	9999	9999	0	0	0
GHCND:USC00417388	RAINBOW TX US	198.1	32.26667	-97.7	19820921	9999	9999	0	0	0
GHCND:USC00417388	RAINBOW TX US	198.1	32.26667	-97.7	19820922	9999	9999	0	0	0
GHCND:USC00417388	RAINBOW TX US	198.1	32.26667	-97.7	19820923	9999	9999	0	0	0
GHCND:USC00417388	RAINBOW TX US	198.1	32.26667	-97.7	19820924	9999	9999	0	0	0
GHCND:USC00417388	RAINBOW TX US	198.1	32.26667	-97.7	19820925	9999	9999	0	0	0
GHCND:USC00417388	RAINBOW TX US	198.1	32.26667	-97.7	19820926	9999	9999	0	0	0
GHCND:USC00417388	RAINBOW TX US	198.1	32.26667	-97.7	19820927	9999	9999	0	0	0
GHCND:USC00417388	RAINBOW TX US	198.1	32.26667	-97.7	19820928	9999	9999	0	0	0
GHCND:USC00417388	RAINBOW TX US	198.1	32.26667	-97.7	19820929	9999	9999	0	0	0
GHCND:USC00417388	RAINBOW TX US	198.1	32.26667	-97.7	19820930	9999	9999	0	0	0
GHCND:USC00417388	RAINBOW TX US	198.1	32.26667	-97.7	19821001	9999	9999	0	0	0
GHCND:USC00417388	RAINBOW TX US	198.1	32.26667	-97.7	19821002	9999	9999	0	0	0
GHCND:USC00417388	RAINBOW TX US	198.1	32.26667	-97.7	19821003	9999	9999	0	0	0
GHCND:USC00417388	RAINBOW TX US	198.1	32.26667	-97.7	19821004	9999	9999	0	0	0
GHCND:USC00417388	RAINBOW TX US	198.1	32.26667	-97.7	19821005	9999	9999	0	0	0
GHCND:USC00417388	RAINBOW TX US	198.1	32.26667	-97.7	19821006	9999	9999	0	0	0
GHCND:USC00417388	RAINBOW TX US	198.1	32.26667	-97.7	19821007	9999	9999	0	0	0
GHCND:USC00417388	RAINBOW TX US	198.1	32.26667	-97.7	19821008	9999	9999	0	0	0
GHCND:USC00417388	RAINBOW TX US	198.1	32.26667	-97.7	19821009	9999	9999	229	0	0
GHCND:USC00417388	RAINBOW TX US	198.1	32.26667	-97.7	19821010	9999	9999	0	0	0
GHCND:USC00417388	RAINBOW TX US	198.1	32.26667	-97.7	19821011	9999	9999	0	0	0
GHCND:USC00417388	RAINBOW TX US	198.1	32.26667	-97.7	19821012	9999	9999	102	0	0
GHCND:USC00417388	RAINBOW TX US	198.1	32.26667	-97.7	19821013	9999	9999	0	0	0
GHCND:USC00417388	RAINBOW TX US	198.1	32.26667	-97.7	19821014	9999	9999	0	0	0
GHCND:USC00417388	RAINBOW TX US	198.1	32.26667	-97.7	19821015	9999	9999	0	0	0
GHCND:USC00417388	RAINBOW TX US	198.1	32.26667	-97.7	19821016	9999	9999	0	0	0
GHCND:USC00417388	RAINBOW TX US	198.1	32.26667	-97.7	19821017	9999	9999	0	0	0
GHCND:USC00417388	RAINBOW TX US	198.1	32.26667	-97.7	19821018	9999	9999	0	0	0
GHCND:USC00417388	RAINBOW TX US	198.1	32.26667	-97.7	19821019	9999	9999	0	0	0
GHCND:USC00417388	RAINBOW TX US	198.1	32.26667	-97.7	19821020	9999	9999	0	0	0
GHCND:USC00417388	RAINBOW TX US	198.1	32.26667	-97.7	19821021	9999	9999	0	0	0
GHCND:USC00417388	RAINBOW TX US	198.1	32.26667	-97.7	19821022	9999	9999	152	0	0
GHCND:USC00417388	RAINBOW TX US	198.1	32.26667	-97.7	19821024	9999	9999	0	0	9999
GHCND:USC00417388	RAINBOW TX US	198.1	32.26667	-97.7	19821025	9999	9999	0	0	9999
GHCND:USC00417388	RAINBOW TX US	198.1	32.26667	-97.7	19821026	9999	9999	0	0	9999
GHCND:USC00417388	RAINBOW TX US	198.1	32.26667	-97.7	19821027	9999	9999	0	0	9999

STATION	STATION_NAME	ELEVATION	LATITUDE	LONGITUDE	DATE	DAPR	MDPR	PRCP	SNOW	SNWD
GHCND:USC00417388	RAINBOW TX US	198.1	32.26667	-97.7	19821028	9999	9999	0	0	9999
GHCND:USC00417388	RAINBOW TX US	198.1	32.26667	-97.7	19821029	9999	9999	0	0	9999
GHCND:USC00417388	RAINBOW TX US	198.1	32.26667	-97.7	19821030	9999	9999	0	0	9999
GHCND:USC00417388	RAINBOW TX US	198.1	32.26667	-97.7	19821031	9999	9999	0	0	9999
GHCND:USC00417388	RAINBOW TX US	198.1	32.26667	-97.7	19821101	9999	9999	0	0	0
GHCND:USC00417388	RAINBOW TX US	198.1	32.26667	-97.7	19821102	9999	9999	470	0	0
GHCND:USC00417388	RAINBOW TX US	198.1	32.26667	-97.7	19821103	9999	9999	0	0	0
GHCND:USC00417388	RAINBOW TX US	198.1	32.26667	-97.7	19821104	9999	9999	0	0	0
GHCND:USC00417388	RAINBOW TX US	198.1	32.26667	-97.7	19821105	9999	9999	0	0	0
GHCND:USC00417388	RAINBOW TX US	198.1	32.26667	-97.7	19821106	9999	9999	0	0	0
GHCND:USC00417388	RAINBOW TX US	198.1	32.26667	-97.7	19821107	9999	9999	0	0	0
GHCND:USC00417388	RAINBOW TX US	198.1	32.26667	-97.7	19821108	9999	9999	0	0	0
GHCND:USC00417388	RAINBOW TX US	198.1	32.26667	-97.7	19821109	9999	9999	0	0	0
GHCND:USC00417388	RAINBOW TX US	198.1	32.26667	-97.7	19821110	9999	9999	0	0	0
GHCND:USC00417388	RAINBOW TX US	198.1	32.26667	-97.7	19821111	9999	9999	127	0	0
GHCND:USC00417388	RAINBOW TX US	198.1	32.26667	-97.7	19821112	9999	9999	0	0	0
GHCND:USC00417388	RAINBOW TX US	198.1	32.26667	-97.7	19821113	9999	9999	0	0	0
GHCND:USC00417388	RAINBOW TX US	198.1	32.26667	-97.7	19821114	9999	9999	0	0	0
GHCND:USC00417388	RAINBOW TX US	198.1	32.26667	-97.7	19821115	9999	9999	0	0	0
GHCND:USC00417388	RAINBOW TX US	198.1	32.26667	-97.7	19821116	9999	9999	0	0	0
GHCND:USC00417388	RAINBOW TX US	198.1	32.26667	-97.7	19821117	9999	9999	0	0	0
GHCND:USC00417388	RAINBOW TX US	198.1	32.26667	-97.7	19821118	9999	9999	0	0	0
GHCND:USC00417388	RAINBOW TX US	198.1	32.26667	-97.7	19821119	9999	9999	0	0	0
GHCND:USC00417388	RAINBOW TX US	198.1	32.26667	-97.7	19821120	9999	9999	0	0	0
GHCND:USC00417388	RAINBOW TX US	198.1	32.26667	-97.7	19821121	9999	9999	0	0	0
GHCND:USC00417388	RAINBOW TX US	198.1	32.26667	-97.7	19821122	9999	9999	0	0	0
GHCND:USC00417388	RAINBOW TX US	198.1	32.26667	-97.7	19821123	9999	9999	0	0	0
GHCND:USC00417388	RAINBOW TX US	198.1	32.26667	-97.7	19821124	9999	9999	0	0	0
GHCND:USC00417388	RAINBOW TX US	198.1	32.26667	-97.7	19821125	9999	9999	330	0	0
GHCND:USC00417388	RAINBOW TX US	198.1	32.26667	-97.7	19821126	9999	9999	312	0	0
GHCND:USC00417388	RAINBOW TX US	198.1	32.26667	-97.7	19821127	9999	9999	0	0	0
GHCND:USC00417388	RAINBOW TX US	198.1	32.26667	-97.7	19821128	9999	9999	0	0	0
GHCND:USC00417388	RAINBOW TX US	198.1	32.26667	-97.7	19821129	9999	9999	0	0	0
GHCND:USC00417388	RAINBOW TX US	198.1	32.26667	-97.7	19821130	9999	9999	0	0	0
GHCND:USC00417388	RAINBOW TX US	198.1	32.26667	-97.7	19830101	9999	9999	51	0	9999
GHCND:USC00417388	RAINBOW TX US	198.1	32.26667	-97.7	19830102	9999	9999	0	0	9999
GHCND:USC00417388	RAINBOW TX US	198.1	32.26667	-97.7	19830103	9999	9999	0	0	9999
GHCND:USC00417388	RAINBOW TX US	198.1	32.26667	-97.7	19830104	9999	9999	0	0	9999
GHCND:USC00417388	RAINBOW TX US	198.1	32.26667	-97.7	19830105	9999	9999	0	0	9999
GHCND:USC00417388	RAINBOW TX US	198.1	32.26667	-97.7	19830106	9999	9999	0	0	9999
GHCND:USC00417388	RAINBOW TX US	198.1	32.26667	-97.7	19830107	9999	9999	0	0	9999





STATION	STATION_NAME	ELEVATION	LATITUDE	LONGITUDE	DATE	DAPR	MDPR	PRCP	SNOW	SNWD
GHCND:USC00417388	RAINBOW TX US	198.1	32.26667	-97.7	19830219	9999	9999	0	0	9999
GHCND:USC00417388	RAINBOW TX US	198.1	32.26667	-97.7	19830220	9999	9999	51	0	9999
GHCND:USC00417388	RAINBOW TX US	198.1	32.26667	-97.7	19830221	9999	9999	0	0	9999
GHCND:USC00417388	RAINBOW TX US	198.1	32.26667	-97.7	19830222	9999	9999	0	0	9999
GHCND:USC00417388	RAINBOW TX US	198.1	32.26667	-97.7	19830223	9999	9999	0	0	9999
GHCND:USC00417388	RAINBOW TX US	198.1	32.26667	-97.7	19830224	9999	9999	0	0	9999
GHCND:USC00417388	RAINBOW TX US	198.1	32.26667	-97.7	19830225	9999	9999	0	0	9999
GHCND:USC00417388	RAINBOW TX US	198.1	32.26667	-97.7	19830226	9999	9999	0	0	9999
GHCND:USC00417388	RAINBOW TX US	198.1	32.26667	-97.7	19830227	9999	9999	0	0	9999
GHCND:USC00417388	RAINBOW TX US	198.1	32.26667	-97.7	19830228	9999	9999	0	0	9999
GHCND:USC00417388	RAINBOW TX US	198.1	32.26667	-97.7	19830301	9999	9999	0	0	0
GHCND:USC00417388	RAINBOW TX US	198.1	32.26667	-97.7	19830302	9999	9999	0	0	0
GHCND:USC00417388	RAINBOW TX US	198.1	32.26667	-97.7	19830303	9999	9999	0	0	0
GHCND:USC00417388	RAINBOW TX US	198.1	32.26667	-97.7	19830304	9999	9999	102	0	0
GHCND:USC00417388	RAINBOW TX US	198.1	32.26667	-97.7	19830305	9999	9999	124	0	0
GHCND:USC00417388	RAINBOW TX US	198.1	32.26667	-97.7	19830306	9999	9999	0	0	0
GHCND:USC00417388	RAINBOW TX US	198.1	32.26667	-97.7	19830307	9999	9999	0	0	0
GHCND:USC00417388	RAINBOW TX US	198.1	32.26667	-97.7	19830308	9999	9999	0	0	0
GHCND:USC00417388	RAINBOW TX US	198.1	32.26667	-97.7	19830309	9999	9999	0	0	0
GHCND:USC00417388	RAINBOW TX US	198.1	32.26667	-97.7	19830310	9999	9999	0	0	0
GHCND:USC00417388	RAINBOW TX US	198.1	32.26667	-97.7	19830311	9999	9999	0	0	0
GHCND:USC00417388	RAINBOW TX US	198.1	32.26667	-97.7	19830312	9999	9999	0	0	0
GHCND:USC00417388	RAINBOW TX US	198.1	32.26667	-97.7	19830313	9999	9999	0	0	0
GHCND:USC00417388	RAINBOW TX US	198.1	32.26667	-97.7	19830314	9999	9999	0	0	0
GHCND:USC00417388	RAINBOW TX US	198.1	32.26667	-97.7	19830316	9999	9999	71	0	9999
GHCND:USC00417388	RAINBOW TX US	198.1	32.26667	-97.7	19830317	9999	9999	0	0	9999
GHCND:USC00417388	RAINBOW TX US	198.1	32.26667	-97.7	19830318	9999	9999	0	0	9999
GHCND:USC00417388	RAINBOW TX US	198.1	32.26667	-97.7	19830319	9999	9999	0	0	9999
GHCND:USC00417388	RAINBOW TX US	198.1	32.26667	-97.7	19830320	9999	9999	0	0	9999
GHCND:USC00417388	RAINBOW TX US	198.1	32.26667	-97.7	19830321	9999	9999	0	0	9999
GHCND:USC00417388	RAINBOW TX US	198.1	32.26667	-97.7	19830322	9999	9999	0	0	9999
GHCND:USC00417388	RAINBOW TX US	198.1	32.26667	-97.7	19830323	9999	9999	0	0	9999
GHCND:USC00417388	RAINBOW TX US	198.1	32.26667	-97.7	19830324	9999	9999	0	0	9999
GHCND:USC00417388	RAINBOW TX US	198.1	32.26667	-97.7	19830325	9999	9999	0	0	9999
GHCND:USC00417388	RAINBOW TX US	198.1	32.26667	-97.7	19830326	9999	9999	241	0	9999
GHCND:USC00417388	RAINBOW TX US	198.1	32.26667	-97.7	19830327	9999	9999	0	0	9999
GHCND:USC00417388	RAINBOW TX US	198.1	32.26667	-97.7	19830328	9999	9999	0	0	9999
GHCND:USC00417388	RAINBOW TX US	198.1	32.26667	-97.7	19830329	9999	9999	0	0	9999
GHCND:USC00417388	RAINBOW TX US	198.1	32.26667	-97.7	19830330	9999	9999	0	0	9999
GHCND:USC00417388	RAINBOW TX US	198.1	32.26667	-97.7	19830331	9999	9999	0	0	9999
GHCND:USC00417388	RAINBOW TX US	198.1	32.26667	-97.7	19830401	9999	9999	0	0	0



STATION	STATION_NAME	ELEVATION	LATITUDE	LONGITUDE	DATE	DAPR	MDPR	PRCP	SNOW	SNWD
GHCND:USC00417388	RAINBOW TX US	198.1	32.26667	-97.7	19830513	9999	9999	0	0	0
GHCND:USC00417388	RAINBOW TX US	198.1	32.26667	-97.7	19830514	9999	9999	0	0	0
GHCND:USC00417388	RAINBOW TX US	198.1	32.26667	-97.7	19830515	9999	9999	343	0	0
GHCND:USC00417388	RAINBOW TX US	198.1	32.26667	-97.7	19830516	9999	9999	0	0	0
GHCND:USC00417388	RAINBOW TX US	198.1	32.26667	-97.7	19830517	9999	9999	0	0	0
GHCND:USC00417388	RAINBOW TX US	198.1	32.26667	-97.7	19830518	9999	9999	0	0	0
GHCND:USC00417388	RAINBOW TX US	198.1	32.26667	-97.7	19830519	9999	9999	25	0	0
GHCND:USC00417388	RAINBOW TX US	198.1	32.26667	-97.7	19830520	9999	9999	13	0	0
GHCND:USC00417388	RAINBOW TX US	198.1	32.26667	-97.7	19830521	9999	9999	191	0	0
GHCND:USC00417388	RAINBOW TX US	198.1	32.26667	-97.7	19830522	9999	9999	0	0	0
GHCND:USC00417388	RAINBOW TX US	198.1	32.26667	-97.7	19830523	9999	9999	572	0	0
GHCND:USC00417388	RAINBOW TX US	198.1	32.26667	-97.7	19830524	9999	9999	0	0	0
GHCND:USC00417388	RAINBOW TX US	198.1	32.26667	-97.7	19830525	9999	9999	0	0	0
GHCND:USC00417388	RAINBOW TX US	198.1	32.26667	-97.7	19830526	9999	9999	0	0	0
GHCND:USC00417388	RAINBOW TX US	198.1	32.26667	-97.7	19830527	9999	9999	0	0	0
GHCND:USC00417388	RAINBOW TX US	198.1	32.26667	-97.7	19830528	9999	9999	0	0	0
GHCND:USC00417388	RAINBOW TX US	198.1	32.26667	-97.7	19830529	9999	9999	0	0	0
GHCND:USC00417388	RAINBOW TX US	198.1	32.26667	-97.7	19830530	9999	9999	0	0	0
GHCND:USC00417388	RAINBOW TX US	198.1	32.26667	-97.7	19830531	9999	9999	241	0	0
GHCND:USC00417388	RAINBOW TX US	198.1	32.26667	-97.7	19830601	9999	9999	0	0	0
GHCND:USC00417388	RAINBOW TX US	198.1	32.26667	-97.7	19830602	9999	9999	0	0	0
GHCND:USC00417388	RAINBOW TX US	198.1	32.26667	-97.7	19830603	9999	9999	0	0	0
GHCND:USC00417388	RAINBOW TX US	198.1	32.26667	-97.7	19830604	9999	9999	0	0	0
GHCND:USC00417388	RAINBOW TX US	198.1	32.26667	-97.7	19830605	9999	9999	0	0	0
GHCND:USC00417388	RAINBOW TX US	198.1	32.26667	-97.7	19830606	9999	9999	508	0	0
GHCND:USC00417388	RAINBOW TX US	198.1	32.26667	-97.7	19830607	9999	9999	0	0	0
GHCND:USC00417388	RAINBOW TX US	198.1	32.26667	-97.7	19830608	9999	9999	0	0	0
GHCND:USC00417388	RAINBOW TX US	198.1	32.26667	-97.7	19830609	9999	9999	0	0	0
GHCND:USC00417388	RAINBOW TX US	198.1	32.26667	-97.7	19830610	9999	9999	0	0	0
GHCND:USC00417388	RAINBOW TX US	198.1	32.26667	-97.7	19830611	9999	9999	0	0	0
GHCND:USC00417388	RAINBOW TX US	198.1	32.26667	-97.7	19830612	9999	9999	0	0	0
GHCND:USC00417388	RAINBOW TX US	198.1	32.26667	-97.7	19830613	9999	9999	0	0	0
GHCND:USC00417388	RAINBOW TX US	198.1	32.26667	-97.7	19830614	9999	9999	0	0	0
GHCND:USC00417388	RAINBOW TX US	198.1	32.26667	-97.7	19830615	9999	9999	0	0	0
GHCND:USC00417388	RAINBOW TX US	198.1	32.26667	-97.7	19830616	9999	9999	0	0	0
GHCND:USC00417388	RAINBOW TX US	198.1	32.26667	-97.7	19830617	9999	9999	0	0	0
GHCND:USC00417388	RAINBOW TX US	198.1	32.26667	-97.7	19830618	9999	9999	0	0	0
GHCND:USC00417388	RAINBOW TX US	198.1	32.26667	-97.7	19830619	9999	9999	0	0	0
GHCND:USC00417388	RAINBOW TX US	198.1	32.26667	-97.7	19830620	9999	9999	0	0	0
GHCND:USC00417388	RAINBOW TX US	198.1	32.26667	-97.7	19830621	9999	9999	0	0	0
GHCND:USC00417388	RAINBOW TX US	198.1	32.26667	-97.7	19830622	9999	9999	0	0	0





STATION	STATION_NAME	ELEVATION	LATITUDE	LONGITUDE	DATE	DAPR	MDPR	PRCP	SNOW	SNWD
GHCND:USC00417388	RAINBOW TX US	198.1	32.26667	-97.7	19830913	9999	9999	0	0	0
GHCND:USC00417388	RAINBOW TX US	198.1	32.26667	-97.7	19830914	9999	9999	0	0	0
GHCND:USC00417388	RAINBOW TX US	198.1	32.26667	-97.7	19830915	9999	9999	0	0	0
GHCND:USC00417388	RAINBOW TX US	198.1	32.26667	-97.7	19830916	9999	9999	0	0	0
GHCND:USC00417388	RAINBOW TX US	198.1	32.26667	-97.7	19830917	9999	9999	406	0	0
GHCND:USC00417388	RAINBOW TX US	198.1	32.26667	-97.7	19830918	9999	9999	0	0	0
GHCND:USC00417388	RAINBOW TX US	198.1	32.26667	-97.7	19830919	9999	9999	0	0	0
GHCND:USC00417388	RAINBOW TX US	198.1	32.26667	-97.7	19830920	9999	9999	0	0	0
GHCND:USC00417388	RAINBOW TX US	198.1	32.26667	-97.7	19830921	9999	9999	0	0	0
GHCND:USC00417388	RAINBOW TX US	198.1	32.26667	-97.7	19830922	9999	9999	0	0	0
GHCND:USC00417388	RAINBOW TX US	198.1	32.26667	-97.7	19830923	9999	9999	0	0	0
GHCND:USC00417388	RAINBOW TX US	198.1	32.26667	-97.7	19830924	9999	9999	0	0	0
GHCND:USC00417388	RAINBOW TX US	198.1	32.26667	-97.7	19830925	9999	9999	0	0	0
GHCND:USC00417388	RAINBOW TX US	198.1	32.26667	-97.7	19830926	9999	9999	0	0	0
GHCND:USC00417388	RAINBOW TX US	198.1	32.26667	-97.7	19830927	9999	9999	0	0	0
GHCND:USC00417388	RAINBOW TX US	198.1	32.26667	-97.7	19830928	9999	9999	0	0	0
GHCND:USC00417388	RAINBOW TX US	198.1	32.26667	-97.7	19830929	9999	9999	0	0	0
GHCND:USC00417388	RAINBOW TX US	198.1	32.26667	-97.7	19830930	9999	9999	0	0	0
GHCND:USC00417388	RAINBOW TX US	198.1	32.26667	-97.7	19831001	9999	9999	0	0	0
GHCND:USC00417388	RAINBOW TX US	198.1	32.26667	-97.7	19831002	9999	9999	0	0	0
GHCND:USC00417388	RAINBOW TX US	198.1	32.26667	-97.7	19831003	9999	9999	0	0	0
GHCND:USC00417388	RAINBOW TX US	198.1	32.26667	-97.7	19831004	9999	9999	0	0	0
GHCND:USC00417388	RAINBOW TX US	198.1	32.26667	-97.7	19831005	9999	9999	0	0	0
GHCND:USC00417388	RAINBOW TX US	198.1	32.26667	-97.7	19831006	9999	9999	107	0	0
GHCND:USC00417388	RAINBOW TX US	198.1	32.26667	-97.7	19831007	9999	9999	76	0	0
GHCND:USC00417388	RAINBOW TX US	198.1	32.26667	-97.7	19831008	9999	9999	102	0	0
GHCND:USC00417388	RAINBOW TX US	198.1	32.26667	-97.7	19831009	9999	9999	0	0	0
GHCND:USC00417388	RAINBOW TX US	198.1	32.26667	-97.7	19831010	9999	9999	0	0	0
GHCND:USC00417388	RAINBOW TX US	198.1	32.26667	-97.7	19831011	9999	9999	0	0	0
GHCND:USC00417388	RAINBOW TX US	198.1	32.26667	-97.7	19831012	9999	9999	0	0	0
GHCND:USC00417388	RAINBOW TX US	198.1	32.26667	-97.7	19831013	9999	9999	0	0	0
GHCND:USC00417388	RAINBOW TX US	198.1	32.26667	-97.7	19831014	9999	9999	0	0	0
GHCND:USC00417388	RAINBOW TX US	198.1	32.26667	-97.7	19831015	9999	9999	0	0	0
GHCND:USC00417388	RAINBOW TX US	198.1	32.26667	-97.7	19831016	9999	9999	0	0	0
GHCND:USC00417388	RAINBOW TX US	198.1	32.26667	-97.7	19831017	9999	9999	0	0	0
GHCND:USC00417388	RAINBOW TX US	198.1	32.26667	-97.7	19831018	9999	9999	0	0	0
GHCND:USC00417388	RAINBOW TX US	198.1	32.26667	-97.7	19831019	9999	9999	0	0	0
GHCND:USC00417388	RAINBOW TX US	198.1	32.26667	-97.7	19831020	9999	9999	25	0	0
GHCND:USC00417388	RAINBOW TX US	198.1	32.26667	-97.7	19831021	9999	9999	25	0	0
GHCND:USC00417388	RAINBOW TX US	198.1	32.26667	-97.7	19831022	9999	9999	0	0	0
GHCND:USC00417388	RAINBOW TX US	198.1	32.26667	-97.7	19831023	9999	9999	0	0	0

STATION	STATION_NAME	ELEVATION	LATITUDE	LONGITUDE	DATE	DAPR	MDPR	PRCP	SNOW	SNWD	
GHCND:USC00417388	RAINBOW TX US	198.1	32.26667	-97.7	19831024	9999	9999	0	0	0	
GHCND:USC00417388	RAINBOW TX US	198.1	32.26667	-97.7	19831025	9999	9999	0	0	0	
GHCND:USC00417388	RAINBOW TX US	198.1	32.26667	-97.7	19831026	9999	9999	0	0	0	
GHCND:USC00417388	RAINBOW TX US	198.1	32.26667	-97.7	19831027	9999	9999	0	0	0	
GHCND:USC00417388	RAINBOW TX US	198.1	32.26667	-97.7	19831028	9999	9999	0	0	0	
GHCND:USC00417388	RAINBOW TX US	198.1	32.26667	-97.7	19831029	9999	9999	0	0	0	
GHCND:USC00417388	RAINBOW TX US	198.1	32.26667	-97.7	19831030	9999	9999	0	0	0	
GHCND:USC00417388	RAINBOW TX US	198.1	32.26667	-97.7	19831031	9999	9999	0	0	0	
GHCND:USC00417388	RAINBOW TX US	198.1	32.26667	-97.7	19831101	9999	9999	0	0	0	
GHCND:USC00417388	RAINBOW TX US	198.1	32.26667	-97.7	19831102	9999	9999	0	0	0	
GHCND:USC00417388	RAINBOW TX US	198.1	32.26667	-97.7	19831103	9999	9999	0	0	0	
GHCND:USC00417388	RAINBOW TX US	198.1	32.26667	-97.7	19831104	9999	9999	76	0	0	
GHCND:USC00417388	RAINBOW TX US	198.1	32.26667	-97.7	19831105	9999	9999	0	0	0	
GHCND:USC00417388	RAINBOW TX US	198.1	32.26667	-97.7	19831106	9999	9999	13	0	0	
GHCND:USC00417388	RAINBOW TX US	198.1	32.26667	-97.7	19831107	9999	9999	0	0	0	
GHCND:USC00417388	RAINBOW TX US	198.1	32.26667	-97.7	19831108	9999	9999	0	0	0	
GHCND:USC00417388	RAINBOW TX US	198.1	32.26667	-97.7	19831109	9999	9999	0	0	0	
GHCND:USC00417388	RAINBOW TX US	198.1	32.26667	-97.7	19831110	9999	9999	0	0	0	
GHCND:USC00417388	RAINBOW TX US	198.1	32.26667	-97.7	19831111	9999	9999	0	0	0	
GHCND:USC00417388	RAINBOW TX US	198.1	32.26667	-97.7	19831112	9999	9999	0	0	0	
GHCND:USC00417388	RAINBOW TX US	198.1	32.26667	-97.7	19831113	9999	9999	0	0	0	
GHCND:USC00417388	RAINBOW TX US	198.1	32.26667	-97.7	19831114	9999	9999	0	0	0	
GHCND:USC00417388	RAINBOW TX US	198.1	32.26667	-97.7	19831115	9999	9999	0	0	0	
GHCND:USC00417388	RAINBOW TX US	198.1	32.26667	-97.7	19831116	9999	9999	0	0	0	
GHCND:USC00417388	RAINBOW TX US	198.1	32.26667	-97.7	19831117	9999	9999	0	0	0	
GHCND:USC00417388	RAINBOW TX US	198.1	32.26667	-97.7	19831118	9999	9999	0	0	0	
GHCND:USC00417388	RAINBOW TX US	198.1	32.26667	-97.7	19831119	9999	9999	0	0	0	
GHCND:USC00417388	RAINBOW TX US	198.1	32.26667	-97.7	19831120	9999	9999	0	0	0	
GHCND:USC00417388	RAINBOW TX US	198.1	32.26667	-97.7	19831121	9999	9999	0	0	0	
GHCND:USC00417388	RAINBOW TX US	198.1	32.26667	-97.7	19831122	9999	9999	0	0	0	
GHCND:USC00417388	RAINBOW TX US	198.1	32.26667	-97.7	19831123	9999	9999	0	0	0	
GHCND:USC00417388	RAINBOW TX US	198.1	32.26667	-97.7	19831124	9999	9999	102	0	0	
GHCND:USC00417388	RAINBOW TX US	198.1	32.26667	-97.7	19831125	9999	9999	0	0	0	
GHCND:USC00417388	RAINBOW TX US	198.1	32.26667	-97.7	19831126	9999	9999	0	0	0	
GHCND:USC00417388	RAINBOW TX US	198.1	32.26667	-97.7	19831127	9999	9999	102	0	0	
GHCND:USC00417388	RAINBOW TX US	198.1	32.26667	-97.7	19831128	9999	9999	0	0	0	
GHCND:USC00417388	RAINBOW TX US	198.1	32.26667	-97.7	19831129	9999	9999	0	0	0	
GHCND:USC00417388	RAINBOW TX US	198.1	32.26667	-97.7	19831130	9999	9999	0	0	0	
GHCND:USC00417388	RAINBOW TX US	198.1	32.26667	-97.7	19831201	9999	9999	0	0	0	
GHCND:USC00417388	RAINBOW TX US	198.1	32.26667	-97.7	19831202	9999	9999	0	0	0	
GHCND:USC00417388	RAINBOW TX US	198.1	32.26667	-97.7	19831203	9999	9999	0	0	0	

STATION	STATION_NAME	ELEVATION	LATITUDE	LONGITUDE	DATE	DAPR	MDPR	PRCP	SNOW	SNWD
GHCND:USC00417388	RAINBOW TX US	198.1	32.26667	-97.7	19831204	9999	9999	0	0	0
GHCND:USC00417388	RAINBOW TX US	198.1	32.26667	-97.7	19831205	9999	9999	0	0	0
GHCND:USC00417388	RAINBOW TX US	198.1	32.26667	-97.7	19831206	9999	9999	0	0	0
GHCND:USC00417388	RAINBOW TX US	198.1	32.26667	-97.7	19831207	9999	9999	0	0	0
GHCND:USC00417388	RAINBOW TX US	198.1	32.26667	-97.7	19831208	9999	9999	0	0	0
GHCND:USC00417388	RAINBOW TX US	198.1	32.26667	-97.7	19831209	9999	9999	0	0	0
GHCND:USC00417388	RAINBOW TX US	198.1	32.26667	-97.7	19831210	9999	9999	0	0	0
GHCND:USC00417388	RAINBOW TX US	198.1	32.26667	-97.7	19831211	9999	9999	0	0	0
GHCND:USC00417388	RAINBOW TX US	198.1	32.26667	-97.7	19831212	9999	9999	0	0	0
GHCND:USC00417388	RAINBOW TX US	198.1	32.26667	-97.7	19831213	9999	9999	0	0	0
GHCND:USC00417388	RAINBOW TX US	198.1	32.26667	-97.7	19831214	9999	9999	0	0	0
GHCND:USC00417388	RAINBOW TX US	198.1	32.26667	-97.7	19831215	9999	9999	0	0	0
GHCND:USC00417388	RAINBOW TX US	198.1	32.26667	-97.7	19831216	9999	9999	89	9999	9999
GHCND:USC00417388	RAINBOW TX US	198.1	32.26667	-97.7	19831217	9999	9999	0	0	9999
GHCND:USC00417388	RAINBOW TX US	198.1	32.26667	-97.7	19831218	9999	9999	0	0	9999
GHCND:USC00417388	RAINBOW TX US	198.1	32.26667	-97.7	19831219	9999	9999	0	0	9999
GHCND:USC00417388	RAINBOW TX US	198.1	32.26667	-97.7	19831220	9999	9999	0	0	9999
GHCND:USC00417388	RAINBOW TX US	198.1	32.26667	-97.7	19831221	9999	9999	0	0	9999
GHCND:USC00417388	RAINBOW TX US	198.1	32.26667	-97.7	19831222	9999	9999	0	0	9999
GHCND:USC00417388	RAINBOW TX US	198.1	32.26667	-97.7	19831223	9999	9999	0	0	9999
GHCND:USC00417388	RAINBOW TX US	198.1	32.26667	-97.7	19831224	9999	9999	0	0	9999
GHCND:USC00417388	RAINBOW TX US	198.1	32.26667	-97.7	19831225	9999	9999	0	0	9999
GHCND:USC00417388	RAINBOW TX US	198.1	32.26667	-97.7	19831226	9999	9999	0	0	9999
GHCND:USC00417388	RAINBOW TX US	198.1	32.26667	-97.7	19831227	9999	9999	0	0	9999
GHCND:USC00417388	RAINBOW TX US	198.1	32.26667	-97.7	19831228	9999	9999	0	0	9999
GHCND:USC00417388	RAINBOW TX US	198.1	32.26667	-97.7	19831229	9999	9999	0	0	9999
GHCND:USC00417388	RAINBOW TX US	198.1	32.26667	-97.7	19831230	9999	9999	0	0	9999
GHCND:USC00417388	RAINBOW TX US	198.1	32.26667	-97.7	19831231	9999	9999	0	0	9999
GHCND:USC00417388	RAINBOW TX US	198.1	32.26667	-97.7	19840101	9999	9999	0	0	9999
GHCND:USC00417388	RAINBOW TX US	198.1	32.26667	-97.7	19840102	9999	9999	0	0	9999
GHCND:USC00417388	RAINBOW TX US	198.1	32.26667	-97.7	19840103	9999	9999	0	0	9999
GHCND:USC00417388	RAINBOW TX US	198.1	32.26667	-97.7	19840104	9999	9999	0	0	9999
GHCND:USC00417388	RAINBOW TX US	198.1	32.26667	-97.7	19840105	9999	9999	0	0	9999
GHCND:USC00417388	RAINBOW TX US	198.1	32.26667	-97.7	19840106	9999	9999	0	0	9999
GHCND:USC00417388	RAINBOW TX US	198.1	32.26667	-97.7	19840107	9999	9999	0	0	9999
GHCND:USC00417388	RAINBOW TX US	198.1	32.26667	-97.7	19840108	9999	9999	0	0	9999
GHCND:USC00417388	RAINBOW TX US	198.1	32.26667	-97.7	19840109	9999	9999	203	0	9999
GHCND:USC00417388	RAINBOW TX US	198.1	32.26667	-97.7	19840110	9999	9999	51	0	9999
GHCND:USC00417388	RAINBOW TX US	198.1	32.26667	-97.7	19840111	9999	9999	0	0	9999
GHCND:USC00417388	RAINBOW TX US	198.1	32.26667	-97.7	19840112	9999	9999	0	0	9999
GHCND:USC00417388	RAINBOW TX US	198.1	32.26667	-97.7	19840113	9999	9999	0	0	9999





STATION	STATION_NAME	ELEVATION	LATITUDE	LONGITUDE	DATE	DAPR	MDPR	PRCP	SNOW	SNWD
GHCND:USC00417388	RAINBOW TX US	198.1	32.26667	-97.7	19840224	9999	9999	0	0	9999
GHCND:USC00417388	RAINBOW TX US	198.1	32.26667	-97.7	19840225	9999	9999	0	0	9999
GHCND:USC00417388	RAINBOW TX US	198.1	32.26667	-97.7	19840226	9999	9999	165	0	9999
GHCND:USC00417388	RAINBOW TX US	198.1	32.26667	-97.7	19840227	9999	9999	0	0	9999
GHCND:USC00417388	RAINBOW TX US	198.1	32.26667	-97.7	19840228	9999	9999	0	0	9999
GHCND:USC00417388	RAINBOW TX US	198.1	32.26667	-97.7	19840229	9999	9999	0	0	9999
GHCND:USC00417388	RAINBOW TX US	198.1	32.26667	-97.7	19840301	9999	9999	0	0	9999
GHCND:USC00417388	RAINBOW TX US	198.1	32.26667	-97.7	19840302	9999	9999	0	0	9999
GHCND:USC00417388	RAINBOW TX US	198.1	32.26667	-97.7	19840303	9999	9999	0	0	9999
GHCND:USC00417388	RAINBOW TX US	198.1	32.26667	-97.7	19840304	9999	9999	0	0	9999
GHCND:USC00417388	RAINBOW TX US	198.1	32.26667	-97.7	19840305	9999	9999	0	0	9999
GHCND:USC00417388	RAINBOW TX US	198.1	32.26667	-97.7	19840306	9999	9999	0	0	9999
GHCND:USC00417388	RAINBOW TX US	198.1	32.26667	-97.7	19840307	9999	9999	0	0	9999
GHCND:USC00417388	RAINBOW TX US	198.1	32.26667	-97.7	19840308	9999	9999	0	0	9999
GHCND:USC00417388	RAINBOW TX US	198.1	32.26667	-97.7	19840309	9999	9999	0	0	9999
GHCND:USC00417388	RAINBOW TX US	198.1	32.26667	-97.7	19840310	9999	9999	64	0	9999
GHCND:USC00417388	RAINBOW TX US	198.1	32.26667	-97.7	19840311	9999	9999	0	0	9999
GHCND:USC00417388	RAINBOW TX US	198.1	32.26667	-97.7	19840312	9999	9999	559	0	9999
GHCND:USC00417388	RAINBOW TX US	198.1	32.26667	-97.7	19840313	9999	9999	0	0	9999
GHCND:USC00417388	RAINBOW TX US	198.1	32.26667	-97.7	19840314	9999	9999	0	0	9999
GHCND:USC00417388	RAINBOW TX US	198.1	32.26667	-97.7	19840315	9999	9999	0	0	9999
GHCND:USC00417388	RAINBOW TX US	198.1	32.26667	-97.7	19840316	9999	9999	0	0	9999
GHCND:USC00417388	RAINBOW TX US	198.1	32.26667	-97.7	19840317	9999	9999	0	0	9999
GHCND:USC00417388	RAINBOW TX US	198.1	32.26667	-97.7	19840318	9999	9999	0	0	9999
GHCND:USC00417388	RAINBOW TX US	198.1	32.26667	-97.7	19840319	9999	9999	0	0	9999
GHCND:USC00417388	RAINBOW TX US	198.1	32.26667	-97.7	19840320	9999	9999	0	0	9999
GHCND:USC00417388	RAINBOW TX US	198.1	32.26667	-97.7	19840321	9999	9999	0	0	9999
GHCND:USC00417388	RAINBOW TX US	198.1	32.26667	-97.7	19840322	9999	9999	0	0	9999
GHCND:USC00417388	RAINBOW TX US	198.1	32.26667	-97.7	19840323	9999	9999	635	0	9999
GHCND:USC00417388	RAINBOW TX US	198.1	32.26667	-97.7	19840324	9999	9999	0	0	9999
GHCND:USC00417388	RAINBOW TX US	198.1	32.26667	-97.7	19840325	9999	9999	0	0	9999
GHCND:USC00417388	RAINBOW TX US	198.1	32.26667	-97.7	19840326	9999	9999	0	0	9999
GHCND:USC00417388	RAINBOW TX US	198.1	32.26667	-97.7	19840327	9999	9999	0	0	9999
GHCND:USC00417388	RAINBOW TX US	198.1	32.26667	-97.7	19840328	9999	9999	0	0	9999
GHCND:USC00417388	RAINBOW TX US	198.1	32.26667	-97.7	19840329	9999	9999	0	0	9999
GHCND:USC00417388	RAINBOW TX US	198.1	32.26667	-97.7	19840330	9999	9999	0	0	9999
GHCND:USC00417388	RAINBOW TX US	198.1	32.26667	-97.7	19840331	9999	9999	0	0	9999
GHCND:USC00417388	RAINBOW TX US	198.1	32.26667	-97.7	19840401	9999	9999	0	0	0
GHCND:USC00417388	RAINBOW TX US	198.1	32.26667	-97.7	19840402	9999	9999	0	0	0
GHCND:USC00417388	RAINBOW TX US	198.1	32.26667	-97.7	19840403	9999	9999	0	0	0
GHCND:USC00417388	RAINBOW TX US	198.1	32.26667	-97.7	19840404	9999	9999	0	0	0



STATION	STATION_NAME	ELEVATION	LATITUDE	LONGITUDE	DATE	DAPR	MDPR	PRCP	SNOW	SNWD	
GHCND:USC00417388	RAINBOW TX US	198.1	32.26667	-97.7	19840516	9999	9999	0	0	0	
GHCND:USC00417388	RAINBOW TX US	198.1	32.26667	-97.7	19840517	9999	9999	0	0	0	
GHCND:USC00417388	RAINBOW TX US	198.1	32.26667	-97.7	19840518	9999	9999	0	0	0	
GHCND:USC00417388	RAINBOW TX US	198.1	32.26667	-97.7	19840519	9999	9999	0	0	0	
GHCND:USC00417388	RAINBOW TX US	198.1	32.26667	-97.7	19840520	9999	9999	114	0	0	
GHCND:USC00417388	RAINBOW TX US	198.1	32.26667	-97.7	19840521	9999	9999	0	0	0	
GHCND:USC00417388	RAINBOW TX US	198.1	32.26667	-97.7	19840522	9999	9999	0	0	0	
GHCND:USC00417388	RAINBOW TX US	198.1	32.26667	-97.7	19840523	9999	9999	0	0	0	
GHCND:USC00417388	RAINBOW TX US	198.1	32.26667	-97.7	19840524	9999	9999	0	0	0	
GHCND:USC00417388	RAINBOW TX US	198.1	32.26667	-97.7	19840525	9999	9999	0	0	0	
GHCND:USC00417388	RAINBOW TX US	198.1	32.26667	-97.7	19840526	9999	9999	0	0	0	
GHCND:USC00417388	RAINBOW TX US	198.1	32.26667	-97.7	19840527	9999	9999	0	0	0	
GHCND:USC00417388	RAINBOW TX US	198.1	32.26667	-97.7	19840528	9999	9999	0	0	0	
GHCND:USC00417388	RAINBOW TX US	198.1	32.26667	-97.7	19840529	9999	9999	0	0	0	
GHCND:USC00417388	RAINBOW TX US	198.1	32.26667	-97.7	19840530	9999	9999	0	0	0	
GHCND:USC00417388	RAINBOW TX US	198.1	32.26667	-97.7	19840531	9999	9999	0	0	0	
GHCND:USC00417388	RAINBOW TX US	198.1	32.26667	-97.7	19840601	9999	9999	0	0	0	
GHCND:USC00417388	RAINBOW TX US	198.1	32.26667	-97.7	19840602	9999	9999	0	0	0	
GHCND:USC00417388	RAINBOW TX US	198.1	32.26667	-97.7	19840603	9999	9999	0	0	0	
GHCND:USC00417388	RAINBOW TX US	198.1	32.26667	-97.7	19840604	9999	9999	0	0	0	
GHCND:USC00417388	RAINBOW TX US	198.1	32.26667	-97.7	19840605	9999	9999	0	0	0	
GHCND:USC00417388	RAINBOW TX US	198.1	32.26667	-97.7	19840606	9999	9999	318	0	0	
GHCND:USC00417388	RAINBOW TX US	198.1	32.26667	-97.7	19840607	9999	9999	0	0	0	
GHCND:USC00417388	RAINBOW TX US	198.1	32.26667	-97.7	19840608	9999	9999	0	0	0	
GHCND:USC00417388	RAINBOW TX US	198.1	32.26667	-97.7	19840609	9999	9999	0	0	0	
GHCND:USC00417388	RAINBOW TX US	198.1	32.26667	-97.7	19840610	9999	9999	0	0	0	
GHCND:USC00417388	RAINBOW TX US	198.1	32.26667	-97.7	19840611	9999	9999	0	0	0	
GHCND:USC00417388	RAINBOW TX US	198.1	32.26667	-97.7	19840612	9999	9999	0	0	0	
GHCND:USC00417388	RAINBOW TX US	198.1	32.26667	-97.7	19840613	9999	9999	0	0	0	
GHCND:USC00417388	RAINBOW TX US	198.1	32.26667	-97.7	19840614	9999	9999	0	0	0	
GHCND:USC00417388	RAINBOW TX US	198.1	32.26667	-97.7	19840615	9999	9999	0	0	0	
GHCND:USC00417388	RAINBOW TX US	198.1	32.26667	-97.7	19840616	9999	9999	0	0	0	
GHCND:USC00417388	RAINBOW TX US	198.1	32.26667	-97.7	19840617	9999	9999	0	0	0	
GHCND:USC00417388	RAINBOW TX US	198.1	32.26667	-97.7	19840618	9999	9999	0	0	0	
GHCND:USC00417388	RAINBOW TX US	198.1	32.26667	-97.7	19840619	9999	9999	0	0	0	
GHCND:USC00417388	RAINBOW TX US	198.1	32.26667	-97.7	19840620	9999	9999	0	0	0	
GHCND:USC00417388	RAINBOW TX US	198.1	32.26667	-97.7	19840621	9999	9999	0	0	0	
GHCND:USC00417388	RAINBOW TX US	198.1	32.26667	-97.7	19840622	9999	9999	0	0	0	
GHCND:USC00417388	RAINBOW TX US	198.1	32.26667	-97.7	19840623	9999	9999	0	0	0	
GHCND:USC00417388	RAINBOW TX US	198.1	32.26667	-97.7	19840624	9999	9999	0	0	0	
GHCND:USC00417388	RAINBOW TX US	198.1	32.26667	-97.7	19840625	9999	9999	0	0	0	

STATION	STATION_NAME	ELEVATION	LATITUDE	LONGITUDE	DATE	DAPR	MDPR	PRCP	SNOW	SNWD
GHCND:USC00417388	RAINBOW TX US	198.1	32.26667	-97.7	19840626	9999	9999	0	0	0
GHCND:USC00417388	RAINBOW TX US	198.1	32.26667	-97.7	19840627	9999	9999	0	0	0
GHCND:USC00417388	RAINBOW TX US	198.1	32.26667	-97.7	19840628	9999	9999	0	0	0
GHCND:USC00417388	RAINBOW TX US	198.1	32.26667	-97.7	19840629	9999	9999	0	0	0
GHCND:USC00417388	RAINBOW TX US	198.1	32.26667	-97.7	19840630	9999	9999	0	0	0
GHCND:USC00417388	RAINBOW TX US	198.1	32.26667	-97.7	19840701	9999	9999	0	0	0
GHCND:USC00417388	RAINBOW TX US	198.1	32.26667	-97.7	19840702	9999	9999	0	0	0
GHCND:USC00417388	RAINBOW TX US	198.1	32.26667	-97.7	19840703	9999	9999	0	0	0
GHCND:USC00417388	RAINBOW TX US	198.1	32.26667	-97.7	19840704	9999	9999	0	0	0
GHCND:USC00417388	RAINBOW TX US	198.1	32.26667	-97.7	19840705	9999	9999	0	0	0
GHCND:USC00417388	RAINBOW TX US	198.1	32.26667	-97.7	19840706	9999	9999	0	0	0
GHCND:USC00417388	RAINBOW TX US	198.1	32.26667	-97.7	19840707	9999	9999	0	0	0
GHCND:USC00417388	RAINBOW TX US	198.1	32.26667	-97.7	19840708	9999	9999	0	0	0
GHCND:USC00417388	RAINBOW TX US	198.1	32.26667	-97.7	19840709	9999	9999	0	0	0
GHCND:USC00417388	RAINBOW TX US	198.1	32.26667	-97.7	19840710	9999	9999	0	0	0
GHCND:USC00417388	RAINBOW TX US	198.1	32.26667	-97.7	19840711	9999	9999	0	0	0
GHCND:USC00417388	RAINBOW TX US	198.1	32.26667	-97.7	19840712	9999	9999	0	0	0
GHCND:USC00417388	RAINBOW TX US	198.1	32.26667	-97.7	19840713	9999	9999	0	0	0
GHCND:USC00417388	RAINBOW TX US	198.1	32.26667	-97.7	19840714	9999	9999	0	0	0
GHCND:USC00417388	RAINBOW TX US	198.1	32.26667	-97.7	19840715	9999	9999	0	0	0
GHCND:USC00417388	RAINBOW TX US	198.1	32.26667	-97.7	19840716	9999	9999	0	0	0
GHCND:USC00417388	RAINBOW TX US	198.1	32.26667	-97.7	19840717	9999	9999	114	0	0
GHCND:USC00417388	RAINBOW TX US	198.1	32.26667	-97.7	19840718	9999	9999	0	0	0
GHCND:USC00417388	RAINBOW TX US	198.1	32.26667	-97.7	19840719	9999	9999	0	0	0
GHCND:USC00417388	RAINBOW TX US	198.1	32.26667	-97.7	19840720	9999	9999	0	0	0
GHCND:USC00417388	RAINBOW TX US	198.1	32.26667	-97.7	19840721	9999	9999	0	0	0
GHCND:USC00417388	RAINBOW TX US	198.1	32.26667	-97.7	19840722	9999	9999	0	0	0
GHCND:USC00417388	RAINBOW TX US	198.1	32.26667	-97.7	19840723	9999	9999	0	0	0
GHCND:USC00417388	RAINBOW TX US	198.1	32.26667	-97.7	19840724	9999	9999	51	0	0
GHCND:USC00417388	RAINBOW TX US	198.1	32.26667	-97.7	19840725	9999	9999	0	0	0
GHCND:USC00417388	RAINBOW TX US	198.1	32.26667	-97.7	19840726	9999	9999	0	0	0
GHCND:USC00417388	RAINBOW TX US	198.1	32.26667	-97.7	19840727	9999	9999	0	0	0
GHCND:USC00417388	RAINBOW TX US	198.1	32.26667	-97.7	19840728	9999	9999	254	0	0
GHCND:USC00417388	RAINBOW TX US	198.1	32.26667	-97.7	19840729	9999	9999	0	0	0
GHCND:USC00417388	RAINBOW TX US	198.1	32.26667	-97.7	19840730	9999	9999	0	0	0
GHCND:USC00417388	RAINBOW TX US	198.1	32.26667	-97.7	19840731	9999	9999	0	0	0
GHCND:USC00417388	RAINBOW TX US	198.1	32.26667	-97.7	19840801	9999	9999	0	0	0
GHCND:USC00417388	RAINBOW TX US	198.1	32.26667	-97.7	19840802	9999	9999	0	0	0
GHCND:USC00417388	RAINBOW TX US	198.1	32.26667	-97.7	19840803	9999	9999	0	0	0
GHCND:USC00417388	RAINBOW TX US	198.1	32.26667	-97.7	19840804	9999	9999	0	0	0
GHCND:USC00417388	RAINBOW TX US	198.1	32.26667	-97.7	19840805	9999	9999	0	0	0

STATION	STATION_NAME	ELEVATION	LATITUDE	LONGITUDE	DATE	DAPR	MDPR	PRCP	SNOW	SNWD
GHCND:USC00417388	RAINBOW TX US	198.1	32.26667	-97.7	19840806	9999	9999	0	0	0
GHCND:USC00417388	RAINBOW TX US	198.1	32.26667	-97.7	19840807	9999	9999	0	0	0
GHCND:USC00417388	RAINBOW TX US	198.1	32.26667	-97.7	19840808	9999	9999	0	0	0
GHCND:USC00417388	RAINBOW TX US	198.1	32.26667	-97.7	19840809	9999	9999	0	0	0
GHCND:USC00417388	RAINBOW TX US	198.1	32.26667	-97.7	19840810	9999	9999	0	0	0
GHCND:USC00417388	RAINBOW TX US	198.1	32.26667	-97.7	19840811	9999	9999	0	0	0
GHCND:USC00417388	RAINBOW TX US	198.1	32.26667	-97.7	19840812	9999	9999	0	0	0
GHCND:USC00417388	RAINBOW TX US	198.1	32.26667	-97.7	19840813	9999	9999	229	0	0
GHCND:USC00417388	RAINBOW TX US	198.1	32.26667	-97.7	19840814	9999	9999	0	0	0
GHCND:USC00417388	RAINBOW TX US	198.1	32.26667	-97.7	19840815	9999	9999	0	0	0
GHCND:USC00417388	RAINBOW TX US	198.1	32.26667	-97.7	19840816	9999	9999	0	0	0
GHCND:USC00417388	RAINBOW TX US	198.1	32.26667	-97.7	19840817	9999	9999	0	0	0
GHCND:USC00417388	RAINBOW TX US	198.1	32.26667	-97.7	19840818	9999	9999	0	0	0
GHCND:USC00417388	RAINBOW TX US	198.1	32.26667	-97.7	19840819	9999	9999	0	0	0
GHCND:USC00417388	RAINBOW TX US	198.1	32.26667	-97.7	19840820	9999	9999	0	0	0
GHCND:USC00417388	RAINBOW TX US	198.1	32.26667	-97.7	19840821	9999	9999	0	0	0
GHCND:USC00417388	RAINBOW TX US	198.1	32.26667	-97.7	19840822	9999	9999	0	0	0
GHCND:USC00417388	RAINBOW TX US	198.1	32.26667	-97.7	19840823	9999	9999	0	0	0
GHCND:USC00417388	RAINBOW TX US	198.1	32.26667	-97.7	19840824	9999	9999	0	0	0
GHCND:USC00417388	RAINBOW TX US	198.1	32.26667	-97.7	19840825	9999	9999	38	0	0
GHCND:USC00417388	RAINBOW TX US	198.1	32.26667	-97.7	19840826	9999	9999	0	0	0
GHCND:USC00417388	RAINBOW TX US	198.1	32.26667	-97.7	19840827	9999	9999	0	0	0
GHCND:USC00417388	RAINBOW TX US	198.1	32.26667	-97.7	19840828	9999	9999	0	0	0
GHCND:USC00417388	RAINBOW TX US	198.1	32.26667	-97.7	19840829	9999	9999	0	0	0
GHCND:USC00417388	RAINBOW TX US	198.1	32.26667	-97.7	19840830	9999	9999	0	0	0
GHCND:USC00417388	RAINBOW TX US	198.1	32.26667	-97.7	19840831	9999	9999	0	0	0
GHCND:USC00417388	RAINBOW TX US	198.1	32.26667	-97.7	19840901	9999	9999	0	0	0
GHCND:USC00417388	RAINBOW TX US	198.1	32.26667	-97.7	19840902	9999	9999	0	0	0
GHCND:USC00417388	RAINBOW TX US	198.1	32.26667	-97.7	19840903	9999	9999	203	0	0
GHCND:USC00417388	RAINBOW TX US	198.1	32.26667	-97.7	19840904	9999	9999	0	0	0
GHCND:USC00417388	RAINBOW TX US	198.1	32.26667	-97.7	19840905	9999	9999	0	0	0
GHCND:USC00417388	RAINBOW TX US	198.1	32.26667	-97.7	19840906	9999	9999	0	0	0
GHCND:USC00417388	RAINBOW TX US	198.1	32.26667	-97.7	19840907	9999	9999	0	0	0
GHCND:USC00417388	RAINBOW TX US	198.1	32.26667	-97.7	19840908	9999	9999	0	0	0
GHCND:USC00417388	RAINBOW TX US	198.1	32.26667	-97.7	19840909	9999	9999	0	0	0
GHCND:USC00417388	RAINBOW TX US	198.1	32.26667	-97.7	19840910	9999	9999	0	0	0
GHCND:USC00417388	RAINBOW TX US	198.1	32.26667	-97.7	19840911	9999	9999	0	0	0
GHCND:USC00417388	RAINBOW TX US	198.1	32.26667	-97.7	19840912	9999	9999	0	0	0
GHCND:USC00417388	RAINBOW TX US	198.1	32.26667	-97.7	19840913	9999	9999	0	0	0
GHCND:USC00417388	RAINBOW TX US	198.1	32.26667	-97.7	19840914	9999	9999	0	0	0
GHCND:USC00417388	RAINBOW TX US	198.1	32.26667	-97.7	19840915	9999	9999	0	0	0

STATION	STATION_NAME	ELEVATION	LATITUDE	LONGITUDE	DATE	DAPR	MDPR	PRCP	SNOW	SNWD	
GHCND:USC00417388	RAINBOW TX US	198.1	32.26667	-97.7	19840916	9999	9999	0	0	0	
GHCND:USC00417388	RAINBOW TX US	198.1	32.26667	-97.7	19840917	9999	9999	0	0	0	
GHCND:USC00417388	RAINBOW TX US	198.1	32.26667	-97.7	19840918	9999	9999	0	0	0	
GHCND:USC00417388	RAINBOW TX US	198.1	32.26667	-97.7	19840919	9999	9999	0	0	0	
GHCND:USC00417388	RAINBOW TX US	198.1	32.26667	-97.7	19840920	9999	9999	0	0	0	
GHCND:USC00417388	RAINBOW TX US	198.1	32.26667	-97.7	19840921	9999	9999	0	0	0	
GHCND:USC00417388	RAINBOW TX US	198.1	32.26667	-97.7	19840922	9999	9999	0	0	0	
GHCND:USC00417388	RAINBOW TX US	198.1	32.26667	-97.7	19840923	9999	9999	0	0	0	
GHCND:USC00417388	RAINBOW TX US	198.1	32.26667	-97.7	19840924	9999	9999	0	0	0	
GHCND:USC00417388	RAINBOW TX US	198.1	32.26667	-97.7	19840925	9999	9999	0	0	0	
GHCND:USC00417388	RAINBOW TX US	198.1	32.26667	-97.7	19840926	9999	9999	0	0	0	
GHCND:USC00417388	RAINBOW TX US	198.1	32.26667	-97.7	19840927	9999	9999	0	0	0	
GHCND:USC00417388	RAINBOW TX US	198.1	32.26667	-97.7	19840928	9999	9999	127	0	0	
GHCND:USC00417388	RAINBOW TX US	198.1	32.26667	-97.7	19840929	9999	9999	0	0	0	
GHCND:USC00417388	RAINBOW TX US	198.1	32.26667	-97.7	19840930	9999	9999	0	0	0	
GHCND:USC00417388	RAINBOW TX US	198.1	32.26667	-97.7	19841001	9999	9999	0	0	0	
GHCND:USC00417388	RAINBOW TX US	198.1	32.26667	-97.7	19841002	9999	9999	0	0	0	
GHCND:USC00417388	RAINBOW TX US	198.1	32.26667	-97.7	19841003	9999	9999	0	0	0	
GHCND:USC00417388	RAINBOW TX US	198.1	32.26667	-97.7	19841004	9999	9999	0	0	0	
GHCND:USC00417388	RAINBOW TX US	198.1	32.26667	-97.7	19841005	9999	9999	0	0	0	
GHCND:USC00417388	RAINBOW TX US	198.1	32.26667	-97.7	19841006	9999	9999	0	0	0	
GHCND:USC00417388	RAINBOW TX US	198.1	32.26667	-97.7	19841007	9999	9999	318	0	0	
GHCND:USC00417388	RAINBOW TX US	198.1	32.26667	-97.7	19841008	9999	9999	0	0	0	
GHCND:USC00417388	RAINBOW TX US	198.1	32.26667	-97.7	19841009	9999	9999	0	0	0	
GHCND:USC00417388	RAINBOW TX US	198.1	32.26667	-97.7	19841010	9999	9999	0	0	0	
GHCND:USC00417388	RAINBOW TX US	198.1	32.26667	-97.7	19841011	9999	9999	0	0	0	
GHCND:USC00417388	RAINBOW TX US	198.1	32.26667	-97.7	19841012	9999	9999	140	0	0	
GHCND:USC00417388	RAINBOW TX US	198.1	32.26667	-97.7	19841013	9999	9999	178	0	0	
GHCND:USC00417388	RAINBOW TX US	198.1	32.26667	-97.7	19841014	9999	9999	127	0	0	
GHCND:USC00417388	RAINBOW TX US	198.1	32.26667	-97.7	19841015	9999	9999	0	0	0	
GHCND:USC00417388	RAINBOW TX US	198.1	32.26667	-97.7	19841016	9999	9999	0	0	0	
GHCND:USC00417388	RAINBOW TX US	198.1	32.26667	-97.7	19841017	9999	9999	0	0	0	
GHCND:USC00417388	RAINBOW TX US	198.1	32.26667	-97.7	19841018	9999	9999	0	0	0	
GHCND:USC00417388	RAINBOW TX US	198.1	32.26667	-97.7	19841019	9999	9999	0	0	0	
GHCND:USC00417388	RAINBOW TX US	198.1	32.26667	-97.7	19841020	9999	9999	0	0	0	
GHCND:USC00417388	RAINBOW TX US	198.1	32.26667	-97.7	19841021	9999	9999	318	0	0	
GHCND:USC00417388	RAINBOW TX US	198.1	32.26667	-97.7	19841022	9999	9999	114	0	0	
GHCND:USC00417388	RAINBOW TX US	198.1	32.26667	-97.7	19841023	9999	9999	76	0	0	
GHCND:USC00417388	RAINBOW TX US	198.1	32.26667	-97.7	19841024	9999	9999	0	0	0	
GHCND:USC00417388	RAINBOW TX US	198.1	32.26667	-97.7	19841025	9999	9999	127	0	0	
GHCND:USC00417388	RAINBOW TX US	198.1	32.26667	-97.7	19841026	9999	9999	97	0	0	

STATION	STATION_NAME	ELEVATION	LATITUDE	LONGITUDE	DATE	DAPR	MDPR	PRCP	SNOW	SNWD
GHCND:USC00417388	RAINBOW TX US	198.1	32.26667	-97.7	19841027	9999	9999	114	0	0
GHCND:USC00417388	RAINBOW TX US	198.1	32.26667	-97.7	19841028	9999	9999	0	0	0
GHCND:USC00417388	RAINBOW TX US	198.1	32.26667	-97.7	19841029	9999	9999	38	0	0
GHCND:USC00417388	RAINBOW TX US	198.1	32.26667	-97.7	19841030	9999	9999	0	0	0
GHCND:USC00417388	RAINBOW TX US	198.1	32.26667	-97.7	19841031	9999	9999	38	0	0
GHCND:USC00417388	RAINBOW TX US	198.1	32.26667	-97.7	19841101	9999	9999	0	0	0
GHCND:USC00417388	RAINBOW TX US	198.1	32.26667	-97.7	19841102	9999	9999	102	0	0
GHCND:USC00417388	RAINBOW TX US	198.1	32.26667	-97.7	19841103	9999	9999	0	0	0
GHCND:USC00417388	RAINBOW TX US	198.1	32.26667	-97.7	19841104	9999	9999	0	0	0
GHCND:USC00417388	RAINBOW TX US	198.1	32.26667	-97.7	19841105	9999	9999	0	0	0
GHCND:USC00417388	RAINBOW TX US	198.1	32.26667	-97.7	19841106	9999	9999	0	0	0
GHCND:USC00417388	RAINBOW TX US	198.1	32.26667	-97.7	19841107	9999	9999	0	0	0
GHCND:USC00417388	RAINBOW TX US	198.1	32.26667	-97.7	19841108	9999	9999	0	0	0
GHCND:USC00417388	RAINBOW TX US	198.1	32.26667	-97.7	19841109	9999	9999	0	0	0
GHCND:USC00417388	RAINBOW TX US	198.1	32.26667	-97.7	19841110	9999	9999	0	0	0
GHCND:USC00417388	RAINBOW TX US	198.1	32.26667	-97.7	19841111	9999	9999	0	0	0
GHCND:USC00417388	RAINBOW TX US	198.1	32.26667	-97.7	19841112	9999	9999	0	0	0
GHCND:USC00417388	RAINBOW TX US	198.1	32.26667	-97.7	19841113	9999	9999	0	0	0
GHCND:USC00417388	RAINBOW TX US	198.1	32.26667	-97.7	19841114	9999	9999	0	0	0
GHCND:USC00417388	RAINBOW TX US	198.1	32.26667	-97.7	19841115	9999	9999	0	0	0
GHCND:USC00417388	RAINBOW TX US	198.1	32.26667	-97.7	19841116	9999	9999	0	0	0
GHCND:USC00417388	RAINBOW TX US	198.1	32.26667	-97.7	19841117	9999	9999	124	0	0
GHCND:USC00417388	RAINBOW TX US	198.1	32.26667	-97.7	19841118	9999	9999	0	0	0
GHCND:USC00417388	RAINBOW TX US	198.1	32.26667	-97.7	19841119	9999	9999	0	0	0
GHCND:USC00417388	RAINBOW TX US	198.1	32.26667	-97.7	19841120	9999	9999	0	0	0
GHCND:USC00417388	RAINBOW TX US	198.1	32.26667	-97.7	19841121	9999	9999	0	0	0
GHCND:USC00417388	RAINBOW TX US	198.1	32.26667	-97.7	19841122	9999	9999	0	0	0
GHCND:USC00417388	RAINBOW TX US	198.1	32.26667	-97.7	19841123	9999	9999	0	0	0
GHCND:USC00417388	RAINBOW TX US	198.1	32.26667	-97.7	19841124	9999	9999	0	0	0
GHCND:USC00417388	RAINBOW TX US	198.1	32.26667	-97.7	19841125	9999	9999	114	0	0
GHCND:USC00417388	RAINBOW TX US	198.1	32.26667	-97.7	19841126	9999	9999	0	0	0
GHCND:USC00417388	RAINBOW TX US	198.1	32.26667	-97.7	19841127	9999	9999	0	0	0
GHCND:USC00417388	RAINBOW TX US	198.1	32.26667	-97.7	19841128	9999	9999	0	0	0
GHCND:USC00417388	RAINBOW TX US	198.1	32.26667	-97.7	19841129	9999	9999	0	0	0
GHCND:USC00417388	RAINBOW TX US	198.1	32.26667	-97.7	19841130	9999	9999	0	0	0
GHCND:USC00417388	RAINBOW TX US	198.1	32.26667	-97.7	19841201	9999	9999	0	0	0
GHCND:USC00417388	RAINBOW TX US	198.1	32.26667	-97.7	19841202	9999	9999	0	0	0
GHCND:USC00417388	RAINBOW TX US	198.1	32.26667	-97.7	19841203	9999	9999	0	0	0
GHCND:USC00417388	RAINBOW TX US	198.1	32.26667	-97.7	19841204	9999	9999	38	0	0
GHCND:USC00417388	RAINBOW TX US	198.1	32.26667	-97.7	19841205	9999	9999	114	0	0
GHCND:USC00417388	RAINBOW TX US	198.1	32.26667	-97.7	19841206	9999	9999	0	0	0



STATION	STATION_NAME	ELEVATION	LATITUDE	LONGITUDE	DATE	DAPR	MDPR	PRCP	SNOW	SNWD	
GHCND:USC00417388	RAINBOW TX US	198.1	32.26667	-97.7	19841207	9999	9999	0	0	0	
GHCND:USC00417388	RAINBOW TX US	198.1	32.26667	-97.7	19841208	9999	9999	0	0	0	
GHCND:USC00417388	RAINBOW TX US	198.1	32.26667	-97.7	19841209	9999	9999	0	0	0	
GHCND:USC00417388	RAINBOW TX US	198.1	32.26667	-97.7	19841210	9999	9999	0	0	0	
GHCND:USC00417388	RAINBOW TX US	198.1	32.26667	-97.7	19841211	9999	9999	0	0	0	
GHCND:USC00417388	RAINBOW TX US	198.1	32.26667	-97.7	19841212	9999	9999	0	0	0	
GHCND:USC00417388	RAINBOW TX US	198.1	32.26667	-97.7	19841213	9999	9999	51	0	0	
GHCND:USC00417388	RAINBOW TX US	198.1	32.26667	-97.7	19841214	9999	9999	0	0	0	
GHCND:USC00417388	RAINBOW TX US	198.1	32.26667	-97.7	19841215	9999	9999	13	0	0	
GHCND:USC00417388	RAINBOW TX US	198.1	32.26667	-97.7	19841216	9999	9999	178	0	0	
GHCND:USC00417388	RAINBOW TX US	198.1	32.26667	-97.7	19841217	9999	9999	0	0	0	
GHCND:USC00417388	RAINBOW TX US	198.1	32.26667	-97.7	19841218	9999	9999	140	0	0	
GHCND:USC00417388	RAINBOW TX US	198.1	32.26667	-97.7	19841219	9999	9999	0	0	0	
GHCND:USC00417388	RAINBOW TX US	198.1	32.26667	-97.7	19841220	9999	9999	0	0	0	
GHCND:USC00417388	RAINBOW TX US	198.1	32.26667	-97.7	19841221	9999	9999	0	0	0	
GHCND:USC00417388	RAINBOW TX US	198.1	32.26667	-97.7	19841222	9999	9999	0	0	0	
GHCND:USC00417388	RAINBOW TX US	198.1	32.26667	-97.7	19841223	9999	9999	0	0	0	
GHCND:USC00417388	RAINBOW TX US	198.1	32.26667	-97.7	19841224	9999	9999	0	0	0	
GHCND:USC00417388	RAINBOW TX US	198.1	32.26667	-97.7	19841225	9999	9999	0	0	0	
GHCND:USC00417388	RAINBOW TX US	198.1	32.26667	-97.7	19841226	9999	9999	0	0	0	
GHCND:USC00417388	RAINBOW TX US	198.1	32.26667	-97.7	19841227	9999	9999	0	0	0	
GHCND:USC00417388	RAINBOW TX US	198.1	32.26667	-97.7	19841228	9999	9999	0	0	0	
GHCND:USC00417388	RAINBOW TX US	198.1	32.26667	-97.7	19841229	9999	9999	0	0	0	
GHCND:USC00417388	RAINBOW TX US	198.1	32.26667	-97.7	19841230	9999	9999	178	0	0	
GHCND:USC00417388	RAINBOW TX US	198.1	32.26667	-97.7	19841231	9999	9999	178	0	0	
GHCND:USC00417388	RAINBOW TX US	198.1	32.26667	-97.7	19850101	9999	9999	0	0	0	
GHCND:USC00417388	RAINBOW TX US	198.1	32.26667	-97.7	19850102	9999	9999	76	0	0	
GHCND:USC00417388	RAINBOW TX US	198.1	32.26667	-97.7	19850103	9999	9999	0	0	0	
GHCND:USC00417388	RAINBOW TX US	198.1	32.26667	-97.7	19850104	9999	9999	0	0	0	
GHCND:USC00417388	RAINBOW TX US	198.1	32.26667	-97.7	19850105	9999	9999	0	0	0	
GHCND:USC00417388	RAINBOW TX US	198.1	32.26667	-97.7	19850106	9999	9999	0	0	0	
GHCND:USC00417388	RAINBOW TX US	198.1	32.26667	-97.7	19850107	9999	9999	0	0	0	
GHCND:USC00417388	RAINBOW TX US	198.1	32.26667	-97.7	19850108	9999	9999	0	0	0	
GHCND:USC00417388	RAINBOW TX US	198.1	32.26667	-97.7	19850109	9999	9999	0	0	0	
GHCND:USC00417388	RAINBOW TX US	198.1	32.26667	-97.7	19850110	9999	9999	0	0	0	
GHCND:USC00417388	RAINBOW TX US	198.1	32.26667	-97.7	19850111	9999	9999	0	0	0	
GHCND:USC00417388	RAINBOW TX US	198.1	32.26667	-97.7	19850112	9999	9999	0	0	0	
GHCND:USC00417388	RAINBOW TX US	198.1	32.26667	-97.7	19850113	9999	9999	0	0	0	
GHCND:USC00417388	RAINBOW TX US	198.1	32.26667	-97.7	19850114	9999	9999	0	0	0	
GHCND:USC00417388	RAINBOW TX US	198.1	32.26667	-97.7	19850115	9999	9999	0	0	0	
GHCND:USC00417388	RAINBOW TX US	198.1	32.26667	-97.7	19850116	9999	9999	114	0	0	



STATION	STATION_NAME	ELEVATION	LATITUDE	LONGITUDE	DATE	DAPR	MDPR	PRCP	SNOW	SNWD
GHCND:USC00417388	RAINBOW TX US	198.1	32.26667	-97.7	19850227	9999	9999	0	9999	9999
GHCND:USC00417388	RAINBOW TX US	198.1	32.26667	-97.7	19850228	9999	9999	0	9999	0
GHCND:USC00417388	RAINBOW TX US	198.1	32.26667	-97.7	19850301	9999	9999	0	0	0
GHCND:USC00417388	RAINBOW TX US	198.1	32.26667	-97.7	19850302	9999	9999	0	0	0
GHCND:USC00417388	RAINBOW TX US	198.1	32.26667	-97.7	19850303	9999	9999	0	0	0
GHCND:USC00417388	RAINBOW TX US	198.1	32.26667	-97.7	19850304	9999	9999	76	0	0
GHCND:USC00417388	RAINBOW TX US	198.1	32.26667	-97.7	19850305	9999	9999	0	0	0
GHCND:USC00417388	RAINBOW TX US	198.1	32.26667	-97.7	19850306	9999	9999	0	0	0
GHCND:USC00417388	RAINBOW TX US	198.1	32.26667	-97.7	19850307	9999	9999	0	0	0
GHCND:USC00417388	RAINBOW TX US	198.1	32.26667	-97.7	19850308	9999	9999	0	0	0
GHCND:USC00417388	RAINBOW TX US	198.1	32.26667	-97.7	19850309	9999	9999	0	0	0
GHCND:USC00417388	RAINBOW TX US	198.1	32.26667	-97.7	19850310	9999	9999	0	0	0
GHCND:USC00417388	RAINBOW TX US	198.1	32.26667	-97.7	19850311	9999	9999	0	0	0
GHCND:USC00417388	RAINBOW TX US	198.1	32.26667	-97.7	19850312	9999	9999	0	0	0
GHCND:USC00417388	RAINBOW TX US	198.1	32.26667	-97.7	19850313	9999	9999	0	0	0
GHCND:USC00417388	RAINBOW TX US	198.1	32.26667	-97.7	19850314	9999	9999	241	0	0
GHCND:USC00417388	RAINBOW TX US	198.1	32.26667	-97.7	19850315	9999	9999	0	0	0
GHCND:USC00417388	RAINBOW TX US	198.1	32.26667	-97.7	19850316	9999	9999	0	0	0
GHCND:USC00417388	RAINBOW TX US	198.1	32.26667	-97.7	19850317	9999	9999	0	0	0
GHCND:USC00417388	RAINBOW TX US	198.1	32.26667	-97.7	19850318	9999	9999	0	0	0
GHCND:USC00417388	RAINBOW TX US	198.1	32.26667	-97.7	19850319	9999	9999	0	0	0
GHCND:USC00417388	RAINBOW TX US	198.1	32.26667	-97.7	19850320	9999	9999	241	0	0
GHCND:USC00417388	RAINBOW TX US	198.1	32.26667	-97.7	19850321	9999	9999	0	0	0
GHCND:USC00417388	RAINBOW TX US	198.1	32.26667	-97.7	19850322	9999	9999	0	0	0
GHCND:USC00417388	RAINBOW TX US	198.1	32.26667	-97.7	19850323	9999	9999	0	0	0
GHCND:USC00417388	RAINBOW TX US	198.1	32.26667	-97.7	19850324	9999	9999	0	0	0
GHCND:USC00417388	RAINBOW TX US	198.1	32.26667	-97.7	19850325	9999	9999	0	0	0
GHCND:USC00417388	RAINBOW TX US	198.1	32.26667	-97.7	19850326	9999	9999	0	0	0
GHCND:USC00417388	RAINBOW TX US	198.1	32.26667	-97.7	19850327	9999	9999	0	0	0
GHCND:USC00417388	RAINBOW TX US	198.1	32.26667	-97.7	19850328	9999	9999	0	0	0
GHCND:USC00417388	RAINBOW TX US	198.1	32.26667	-97.7	19850329	9999	9999	0	0	0
GHCND:USC00417388	RAINBOW TX US	198.1	32.26667	-97.7	19850330	9999	9999	13	0	0
GHCND:USC00417388	RAINBOW TX US	198.1	32.26667	-97.7	19850331	9999	9999	0	0	0
GHCND:USC00417388	RAINBOW TX US	198.1	32.26667	-97.7	19850401	9999	9999	0	0	0
GHCND:USC00417388	RAINBOW TX US	198.1	32.26667	-97.7	19850402	9999	9999	0	0	0
GHCND:USC00417388	RAINBOW TX US	198.1	32.26667	-97.7	19850403	9999	9999	0	0	0
GHCND:USC00417388	RAINBOW TX US	198.1	32.26667	-97.7	19850404	9999	9999	0	0	0
GHCND:USC00417388	RAINBOW TX US	198.1	32.26667	-97.7	19850405	9999	9999	0	0	0
GHCND:USC00417388	RAINBOW TX US	198.1	32.26667	-97.7	19850406	9999	9999	0	0	0
GHCND:USC00417388	RAINBOW TX US	198.1	32.26667	-97.7	19850407	9999	9999	0	0	0
GHCND:USC00417388	RAINBOW TX US	198.1	32.26667	-97.7	19850408	9999	9999	0	0	0

STATION	STATION_NAME	ELEVATION	LATITUDE	LONGITUDE	DATE	DAPR	MDPR	PRCP	SNOW	SNWD
GHCND:USC00417388	RAINBOW TX US	198.1	32.26667	-97.7	19850409	9999	9999	0	0	0
GHCND:USC00417388	RAINBOW TX US	198.1	32.26667	-97.7	19850410	9999	9999	0	0	0
GHCND:USC00417388	RAINBOW TX US	198.1	32.26667	-97.7	19850411	9999	9999	0	0	0
GHCND:USC00417388	RAINBOW TX US	198.1	32.26667	-97.7	19850412	9999	9999	0	0	0
GHCND:USC00417388	RAINBOW TX US	198.1	32.26667	-97.7	19850413	9999	9999	0	0	0
GHCND:USC00417388	RAINBOW TX US	198.1	32.26667	-97.7	19850414	9999	9999	64	0	0
GHCND:USC00417388	RAINBOW TX US	198.1	32.26667	-97.7	19850415	9999	9999	0	0	0
GHCND:USC00417388	RAINBOW TX US	198.1	32.26667	-97.7	19850416	9999	9999	0	0	0
GHCND:USC00417388	RAINBOW TX US	198.1	32.26667	-97.7	19850417	9999	9999	0	0	0
GHCND:USC00417388	RAINBOW TX US	198.1	32.26667	-97.7	19850418	9999	9999	0	0	0
GHCND:USC00417388	RAINBOW TX US	198.1	32.26667	-97.7	19850419	9999	9999	0	0	0
GHCND:USC00417388	RAINBOW TX US	198.1	32.26667	-97.7	19850420	9999	9999	0	0	0
GHCND:USC00417388	RAINBOW TX US	198.1	32.26667	-97.7	19850421	9999	9999	0	0	0
GHCND:USC00417388	RAINBOW TX US	198.1	32.26667	-97.7	19850422	9999	9999	0	0	0
GHCND:USC00417388	RAINBOW TX US	198.1	32.26667	-97.7	19850423	9999	9999	114	0	0
GHCND:USC00417388	RAINBOW TX US	198.1	32.26667	-97.7	19850424	9999	9999	0	0	0
GHCND:USC00417388	RAINBOW TX US	198.1	32.26667	-97.7	19850425	9999	9999	0	0	0
GHCND:USC00417388	RAINBOW TX US	198.1	32.26667	-97.7	19850426	9999	9999	0	0	0
GHCND:USC00417388	RAINBOW TX US	198.1	32.26667	-97.7	19850427	9999	9999	0	0	0
GHCND:USC00417388	RAINBOW TX US	198.1	32.26667	-97.7	19850428	9999	9999	1016	0	0
GHCND:USC00417388	RAINBOW TX US	198.1	32.26667	-97.7	19850429	9999	9999	0	0	0
GHCND:USC00417388	RAINBOW TX US	198.1	32.26667	-97.7	19850430	9999	9999	13	0	0
GHCND:USC00417388	RAINBOW TX US	198.1	32.26667	-97.7	19850501	9999	9999	0	0	0
GHCND:USC00417388	RAINBOW TX US	198.1	32.26667	-97.7	19850502	9999	9999	0	0	0
GHCND:USC00417388	RAINBOW TX US	198.1	32.26667	-97.7	19850503	9999	9999	0	0	0
GHCND:USC00417388	RAINBOW TX US	198.1	32.26667	-97.7	19850504	9999	9999	0	0	0
GHCND:USC00417388	RAINBOW TX US	198.1	32.26667	-97.7	19850505	9999	9999	0	0	0
GHCND:USC00417388	RAINBOW TX US	198.1	32.26667	-97.7	19850506	9999	9999	0	0	0
GHCND:USC00417388	RAINBOW TX US	198.1	32.26667	-97.7	19850507	9999	9999	0	0	0
GHCND:USC00417388	RAINBOW TX US	198.1	32.26667	-97.7	19850508	9999	9999	0	0	0
GHCND:USC00417388	RAINBOW TX US	198.1	32.26667	-97.7	19850509	9999	9999	76	0	0
GHCND:USC00417388	RAINBOW TX US	198.1	32.26667	-97.7	19850510	9999	9999	0	0	0
GHCND:USC00417388	RAINBOW TX US	198.1	32.26667	-97.7	19850511	9999	9999	0	0	0
GHCND:USC00417388	RAINBOW TX US	198.1	32.26667	-97.7	19850512	9999	9999	0	0	0
GHCND:USC00417388	RAINBOW TX US	198.1	32.26667	-97.7	19850513	9999	9999	64	0	0
GHCND:USC00417388	RAINBOW TX US	198.1	32.26667	-97.7	19850514	9999	9999	51	0	0
GHCND:USC00417388	RAINBOW TX US	198.1	32.26667	-97.7	19850515	9999	9999	0	0	0
GHCND:USC00417388	RAINBOW TX US	198.1	32.26667	-97.7	19850516	9999	9999	0	0	0
GHCND:USC00417388	RAINBOW TX US	198.1	32.26667	-97.7	19850517	9999	9999	0	0	0
GHCND:USC00417388	RAINBOW TX US	198.1	32.26667	-97.7	19850518	9999	9999	0	0	0
GHCND:USC00417388	RAINBOW TX US	198.1	32.26667	-97.7	19850519	9999	9999	0	0	0

STATION	STATION_NAME	ELEVATION	LATITUDE	LONGITUDE	DATE	DAPR	MDPR	PRCP	SNOW	SNWD
GHCND:USC00417388	RAINBOW TX US	198.1	32.26667	-97.7	19850520	9999	9999	0	0	0
GHCND:USC00417388	RAINBOW TX US	198.1	32.26667	-97.7	19850521	9999	9999	0	0	0
GHCND:USC00417388	RAINBOW TX US	198.1	32.26667	-97.7	19850522	9999	9999	483	0	0
GHCND:USC00417388	RAINBOW TX US	198.1	32.26667	-97.7	19850523	9999	9999	0	0	0
GHCND:USC00417388	RAINBOW TX US	198.1	32.26667	-97.7	19850524	9999	9999	0	0	0
GHCND:USC00417388	RAINBOW TX US	198.1	32.26667	-97.7	19850525	9999	9999	0	0	0
GHCND:USC00417388	RAINBOW TX US	198.1	32.26667	-97.7	19850526	9999	9999	0	0	0
GHCND:USC00417388	RAINBOW TX US	198.1	32.26667	-97.7	19850527	9999	9999	0	0	0
GHCND:USC00417388	RAINBOW TX US	198.1	32.26667	-97.7	19850528	9999	9999	0	0	0
GHCND:USC00417388	RAINBOW TX US	198.1	32.26667	-97.7	19850529	9999	9999	0	0	0
GHCND:USC00417388	RAINBOW TX US	198.1	32.26667	-97.7	19850530	9999	9999	0	0	0
GHCND:USC00417388	RAINBOW TX US	198.1	32.26667	-97.7	19850531	9999	9999	0	0	0
GHCND:USC00417388	RAINBOW TX US	198.1	32.26667	-97.7	19850601	9999	9999	0	0	0
GHCND:USC00417388	RAINBOW TX US	198.1	32.26667	-97.7	19850602	9999	9999	0	0	0
GHCND:USC00417388	RAINBOW TX US	198.1	32.26667	-97.7	19850603	9999	9999	0	0	0
GHCND:USC00417388	RAINBOW TX US	198.1	32.26667	-97.7	19850604	9999	9999	0	0	0
GHCND:USC00417388	RAINBOW TX US	198.1	32.26667	-97.7	19850605	9999	9999	0	0	0
GHCND:USC00417388	RAINBOW TX US	198.1	32.26667	-97.7	19850606	9999	9999	127	0	0
GHCND:USC00417388	RAINBOW TX US	198.1	32.26667	-97.7	19850607	9999	9999	0	0	0
GHCND:USC00417388	RAINBOW TX US	198.1	32.26667	-97.7	19850608	9999	9999	0	0	0
GHCND:USC00417388	RAINBOW TX US	198.1	32.26667	-97.7	19850609	9999	9999	0	0	0
GHCND:USC00417388	RAINBOW TX US	198.1	32.26667	-97.7	19850610	9999	9999	0	0	0
GHCND:USC00417388	RAINBOW TX US	198.1	32.26667	-97.7	19850611	9999	9999	0	0	0
GHCND:USC00417388	RAINBOW TX US	198.1	32.26667	-97.7	19850612	9999	9999	279	0	0
GHCND:USC00417388	RAINBOW TX US	198.1	32.26667	-97.7	19850613	9999	9999	0	0	0
GHCND:USC00417388	RAINBOW TX US	198.1	32.26667	-97.7	19850614	9999	9999	0	0	0
GHCND:USC00417388	RAINBOW TX US	198.1	32.26667	-97.7	19850615	9999	9999	0	0	0
GHCND:USC00417388	RAINBOW TX US	198.1	32.26667	-97.7	19850616	9999	9999	0	0	0
GHCND:USC00417388	RAINBOW TX US	198.1	32.26667	-97.7	19850617	9999	9999	0	0	0
GHCND:USC00417388	RAINBOW TX US	198.1	32.26667	-97.7	19850618	9999	9999	0	0	0
GHCND:USC00417388	RAINBOW TX US	198.1	32.26667	-97.7	19850619	9999	9999	0	0	0
GHCND:USC00417388	RAINBOW TX US	198.1	32.26667	-97.7	19850620	9999	9999	0	0	0
GHCND:USC00417388	RAINBOW TX US	198.1	32.26667	-97.7	19850621	9999	9999	0	0	0
GHCND:USC00417388	RAINBOW TX US	198.1	32.26667	-97.7	19850622	9999	9999	0	0	0
GHCND:USC00417388	RAINBOW TX US	198.1	32.26667	-97.7	19850623	9999	9999	38	0	0
GHCND:USC00417388	RAINBOW TX US	198.1	32.26667	-97.7	19850624	9999	9999	25	0	0
GHCND:USC00417388	RAINBOW TX US	198.1	32.26667	-97.7	19850625	9999	9999	0	0	0
GHCND:USC00417388	RAINBOW TX US	198.1	32.26667	-97.7	19850626	9999	9999	0	0	0
GHCND:USC00417388	RAINBOW TX US	198.1	32.26667	-97.7	19850627	9999	9999	38	0	0
GHCND:USC00417388	RAINBOW TX US	198.1	32.26667	-97.7	19850628	9999	9999	0	0	0
GHCND:USC00417388	RAINBOW TX US	198.1	32.26667	-97.7	19850629	9999	9999	0	0	0





STATION	STATION_NAME	ELEVATION	LATITUDE	LONGITUDE	DATE	DAPR	MDPR	PRCP	SNOW	SNWD	
GHCND:USC00417388	RAINBOW TX US	198.1	32.26667	-97.7	19850920	9999	9999	0	0	0	
GHCND:USC00417388	RAINBOW TX US	198.1	32.26667	-97.7	19850921	9999	9999	0	0	0	
GHCND:USC00417388	RAINBOW TX US	198.1	32.26667	-97.7	19850922	9999	9999	0	0	0	
GHCND:USC00417388	RAINBOW TX US	198.1	32.26667	-97.7	19850923	9999	9999	0	0	0	
GHCND:USC00417388	RAINBOW TX US	198.1	32.26667	-97.7	19850924	9999	9999	0	0	0	
GHCND:USC00417388	RAINBOW TX US	198.1	32.26667	-97.7	19850925	9999	9999	0	0	0	
GHCND:USC00417388	RAINBOW TX US	198.1	32.26667	-97.7	19850926	9999	9999	0	0	0	
GHCND:USC00417388	RAINBOW TX US	198.1	32.26667	-97.7	19850927	9999	9999	0	0	0	
GHCND:USC00417388	RAINBOW TX US	198.1	32.26667	-97.7	19850928	9999	9999	0	0	0	
GHCND:USC00417388	RAINBOW TX US	198.1	32.26667	-97.7	19850929	9999	9999	89	0	0	
GHCND:USC00417388	RAINBOW TX US	198.1	32.26667	-97.7	19850930	9999	9999	0	0	0	
GHCND:USC00417388	RAINBOW TX US	198.1	32.26667	-97.7	19851001	9999	9999	0	0	0	
GHCND:USC00417388	RAINBOW TX US	198.1	32.26667	-97.7	19851002	9999	9999	0	0	0	
GHCND:USC00417388	RAINBOW TX US	198.1	32.26667	-97.7	19851003	9999	9999	0	0	0	
GHCND:USC00417388	RAINBOW TX US	198.1	32.26667	-97.7	19851004	9999	9999	0	0	0	
GHCND:USC00417388	RAINBOW TX US	198.1	32.26667	-97.7	19851005	9999	9999	0	0	0	
GHCND:USC00417388	RAINBOW TX US	198.1	32.26667	-97.7	19851006	9999	9999	0	0	0	
GHCND:USC00417388	RAINBOW TX US	198.1	32.26667	-97.7	19851007	9999	9999	0	0	0	
GHCND:USC00417388	RAINBOW TX US	198.1	32.26667	-97.7	19851008	9999	9999	0	0	0	
GHCND:USC00417388	RAINBOW TX US	198.1	32.26667	-97.7	19851009	9999	9999	0	0	0	
GHCND:USC00417388	RAINBOW TX US	198.1	32.26667	-97.7	19851010	9999	9999	0	0	0	
GHCND:USC00417388	RAINBOW TX US	198.1	32.26667	-97.7	19851011	9999	9999	127	0	0	
GHCND:USC00417388	RAINBOW TX US	198.1	32.26667	-97.7	19851012	9999	9999	0	0	0	
GHCND:USC00417388	RAINBOW TX US	198.1	32.26667	-97.7	19851013	9999	9999	0	0	0	
GHCND:USC00417388	RAINBOW TX US	198.1	32.26667	-97.7	19851014	9999	9999	0	0	0	
GHCND:USC00417388	RAINBOW TX US	198.1	32.26667	-97.7	19851015	9999	9999	0	0	0	
GHCND:USC00417388	RAINBOW TX US	198.1	32.26667	-97.7	19851016	9999	9999	0	0	0	
GHCND:USC00417388	RAINBOW TX US	198.1	32.26667	-97.7	19851017	9999	9999	0	0	0	
GHCND:USC00417388	RAINBOW TX US	198.1	32.26667	-97.7	19851018	9999	9999	0	0	0	
GHCND:USC00417388	RAINBOW TX US	198.1	32.26667	-97.7	19851019	9999	9999	241	0	0	
GHCND:USC00417388	RAINBOW TX US	198.1	32.26667	-97.7	19851020	9999	9999	0	0	0	
GHCND:USC00417388	RAINBOW TX US	198.1	32.26667	-97.7	19851021	9999	9999	0	0	0	
GHCND:USC00417388	RAINBOW TX US	198.1	32.26667	-97.7	19851022	9999	9999	0	0	0	
GHCND:USC00417388	RAINBOW TX US	198.1	32.26667	-97.7	19851023	9999	9999	0	0	0	
GHCND:USC00417388	RAINBOW TX US	198.1	32.26667	-97.7	19851024	9999	9999	0	0	0	
GHCND:USC00417388	RAINBOW TX US	198.1	32.26667	-97.7	19851025	9999	9999	0	0	0	
GHCND:USC00417388	RAINBOW TX US	198.1	32.26667	-97.7	19851026	9999	9999	0	0	0	
GHCND:USC00417388	RAINBOW TX US	198.1	32.26667	-97.7	19851027	9999	9999	0	0	0	
GHCND:USC00417388	RAINBOW TX US	198.1	32.26667	-97.7	19851028	9999	9999	0	0	0	
GHCND:USC00417388	RAINBOW TX US	198.1	32.26667	-97.7	19851029	9999	9999	0	0	0	
GHCND:USC00417388	RAINBOW TX US	198.1	32.26667	-97.7	19851030	9999	9999	0	0	0	







STATION	STATION_NAME	ELEVATION	LATITUDE	LONGITUDE	DATE	DAPR	MDPR	PRCP	SNOW	SNWD	
GHCND:USC00417388	RAINBOW TX US	198.1	32.26667	-97.7	19860121	9999	9999	0	0	0	
GHCND:USC00417388	RAINBOW TX US	198.1	32.26667	-97.7	19860122	9999	9999	0	0	0	
GHCND:USC00417388	RAINBOW TX US	198.1	32.26667	-97.7	19860123	9999	9999	0	0	0	
GHCND:USC00417388	RAINBOW TX US	198.1	32.26667	-97.7	19860124	9999	9999	0	0	0	
GHCND:USC00417388	RAINBOW TX US	198.1	32.26667	-97.7	19860125	9999	9999	0	0	0	
GHCND:USC00417388	RAINBOW TX US	198.1	32.26667	-97.7	19860126	9999	9999	0	0	0	
GHCND:USC00417388	RAINBOW TX US	198.1	32.26667	-97.7	19860127	9999	9999	0	0	0	
GHCND:USC00417388	RAINBOW TX US	198.1	32.26667	-97.7	19860128	9999	9999	0	0	0	
GHCND:USC00417388	RAINBOW TX US	198.1	32.26667	-97.7	19860129	9999	9999	0	0	0	
GHCND:USC00417388	RAINBOW TX US	198.1	32.26667	-97.7	19860130	9999	9999	0	0	0	
GHCND:USC00417388	RAINBOW TX US	198.1	32.26667	-97.7	19860131	9999	9999	0	0	0	
GHCND:USC00417388	RAINBOW TX US	198.1	32.26667	-97.7	19860201	9999	9999	0	0	0	
GHCND:USC00417388	RAINBOW TX US	198.1	32.26667	-97.7	19860202	9999	9999	0	0	0	
GHCND:USC00417388	RAINBOW TX US	198.1	32.26667	-97.7	19860203	9999	9999	216	0	0	
GHCND:USC00417388	RAINBOW TX US	198.1	32.26667	-97.7	19860204	9999	9999	102	0	0	
GHCND:USC00417388	RAINBOW TX US	198.1	32.26667	-97.7	19860205	9999	9999	0	0	0	
GHCND:USC00417388	RAINBOW TX US	198.1	32.26667	-97.7	19860206	9999	9999	76	0	0	
GHCND:USC00417388	RAINBOW TX US	198.1	32.26667	-97.7	19860207	9999	9999	51	0	0	
GHCND:USC00417388	RAINBOW TX US	198.1	32.26667	-97.7	19860208	9999	9999	0	0	0	
GHCND:USC00417388	RAINBOW TX US	198.1	32.26667	-97.7	19860209	9999	9999	0	0	0	
GHCND:USC00417388	RAINBOW TX US	198.1	32.26667	-97.7	19860210	9999	9999	0	0	0	
GHCND:USC00417388	RAINBOW TX US	198.1	32.26667	-97.7	19860211	9999	9999	0	0	0	
GHCND:USC00417388	RAINBOW TX US	198.1	32.26667	-97.7	19860212	9999	9999	0	0	0	
GHCND:USC00417388	RAINBOW TX US	198.1	32.26667	-97.7	19860213	9999	9999	0	0	0	
GHCND:USC00417388	RAINBOW TX US	198.1	32.26667	-97.7	19860214	9999	9999	0	0	0	
GHCND:USC00417388	RAINBOW TX US	198.1	32.26667	-97.7	19860215	9999	9999	0	0	0	
GHCND:USC00417388	RAINBOW TX US	198.1	32.26667	-97.7	19860216	9999	9999	0	0	0	
GHCND:USC00417388	RAINBOW TX US	198.1	32.26667	-97.7	19860217	9999	9999	0	0	0	
GHCND:USC00417388	RAINBOW TX US	198.1	32.26667	-97.7	19860218	9999	9999	0	0	0	
GHCND:USC00417388	RAINBOW TX US	198.1	32.26667	-97.7	19860219	9999	9999	0	0	0	
GHCND:USC00417388	RAINBOW TX US	198.1	32.26667	-97.7	19860220	9999	9999	0	0	0	
GHCND:USC00417388	RAINBOW TX US	198.1	32.26667	-97.7	19860221	9999	9999	0	0	0	
GHCND:USC00417388	RAINBOW TX US	198.1	32.26667	-97.7	19860222	9999	9999	0	0	0	
GHCND:USC00417388	RAINBOW TX US	198.1	32.26667	-97.7	19860223	9999	9999	0	0	0	
GHCND:USC00417388	RAINBOW TX US	198.1	32.26667	-97.7	19860224	9999	9999	0	0	0	
GHCND:USC00417388	RAINBOW TX US	198.1	32.26667	-97.7	19860225	9999	9999	0	0	0	
GHCND:USC00417388	RAINBOW TX US	198.1	32.26667	-97.7	19860226	9999	9999	0	0	0	
GHCND:USC00417388	RAINBOW TX US	198.1	32.26667	-97.7	19860227	9999	9999	0	0	0	
GHCND:USC00417388	RAINBOW TX US	198.1	32.26667	-97.7	19860228	9999	9999	0	0	0	
GHCND:USC00417388	RAINBOW TX US	198.1	32.26667	-97.7	19860301	9999	9999	0	0	0	
GHCND:USC00417388	RAINBOW TX US	198.1	32.26667	-97.7	19860302	9999	9999	0	0	0	

STATION	STATION_NAME	ELEVATION	LATITUDE	LONGITUDE	DATE	DAPR	MDPR	PRCP	SNOW	SNWD	
GHCND:USC00417388	RAINBOW TX US	198.1	32.26667	-97.7	19860303	9999	9999	0	0	0	
GHCND:USC00417388	RAINBOW TX US	198.1	32.26667	-97.7	19860304	9999	9999	102	0	0	
GHCND:USC00417388	RAINBOW TX US	198.1	32.26667	-97.7	19860305	9999	9999	0	0	0	
GHCND:USC00417388	RAINBOW TX US	198.1	32.26667	-97.7	19860306	9999	9999	0	0	0	
GHCND:USC00417388	RAINBOW TX US	198.1	32.26667	-97.7	19860307	9999	9999	0	0	0	
GHCND:USC00417388	RAINBOW TX US	198.1	32.26667	-97.7	19860308	9999	9999	0	0	0	
GHCND:USC00417388	RAINBOW TX US	198.1	32.26667	-97.7	19860309	9999	9999	0	0	0	
GHCND:USC00417388	RAINBOW TX US	198.1	32.26667	-97.7	19860310	9999	9999	0	0	0	
GHCND:USC00417388	RAINBOW TX US	198.1	32.26667	-97.7	19860311	9999	9999	0	0	0	
GHCND:USC00417388	RAINBOW TX US	198.1	32.26667	-97.7	19860312	9999	9999	25	0	0	
GHCND:USC00417388	RAINBOW TX US	198.1	32.26667	-97.7	19860313	9999	9999	0	0	0	
GHCND:USC00417388	RAINBOW TX US	198.1	32.26667	-97.7	19860314	9999	9999	0	0	0	
GHCND:USC00417388	RAINBOW TX US	198.1	32.26667	-97.7	19860315	9999	9999	0	0	0	
GHCND:USC00417388	RAINBOW TX US	198.1	32.26667	-97.7	19860316	9999	9999	0	0	0	
GHCND:USC00417388	RAINBOW TX US	198.1	32.26667	-97.7	19860317	9999	9999	0	0	0	
GHCND:USC00417388	RAINBOW TX US	198.1	32.26667	-97.7	19860318	9999	9999	0	0	0	
GHCND:USC00417388	RAINBOW TX US	198.1	32.26667	-97.7	19860319	9999	9999	0	0	0	
GHCND:USC00417388	RAINBOW TX US	198.1	32.26667	-97.7	19860320	9999	9999	0	0	0	
GHCND:USC00417388	RAINBOW TX US	198.1	32.26667	-97.7	19860321	9999	9999	0	0	0	
GHCND:USC00417388	RAINBOW TX US	198.1	32.26667	-97.7	19860322	9999	9999	0	0	0	
GHCND:USC00417388	RAINBOW TX US	198.1	32.26667	-97.7	19860323	9999	9999	0	0	0	
GHCND:USC00417388	RAINBOW TX US	198.1	32.26667	-97.7	19860324	9999	9999	0	0	0	
GHCND:USC00417388	RAINBOW TX US	198.1	32.26667	-97.7	19860325	9999	9999	0	0	0	
GHCND:USC00417388	RAINBOW TX US	198.1	32.26667	-97.7	19860326	9999	9999	0	0	0	
GHCND:USC00417388	RAINBOW TX US	198.1	32.26667	-97.7	19860327	9999	9999	0	0	0	
GHCND:USC00417388	RAINBOW TX US	198.1	32.26667	-97.7	19860328	9999	9999	0	0	0	
GHCND:USC00417388	RAINBOW TX US	198.1	32.26667	-97.7	19860329	9999	9999	0	0	0	
GHCND:USC00417388	RAINBOW TX US	198.1	32.26667	-97.7	19860330	9999	9999	0	0	0	
GHCND:USC00417388	RAINBOW TX US	198.1	32.26667	-97.7	19860331	9999	9999	0	0	0	
GHCND:USC00417388	RAINBOW TX US	198.1	32.26667	-97.7	19860401	9999	9999	0	0	0	
GHCND:USC00417388	RAINBOW TX US	198.1	32.26667	-97.7	19860402	9999	9999	0	0	0	
GHCND:USC00417388	RAINBOW TX US	198.1	32.26667	-97.7	19860403	9999	9999	0	0	0	
GHCND:USC00417388	RAINBOW TX US	198.1	32.26667	-97.7	19860404	9999	9999	0	0	0	
GHCND:USC00417388	RAINBOW TX US	198.1	32.26667	-97.7	19860405	9999	9999	0	0	0	
GHCND:USC00417388	RAINBOW TX US	198.1	32.26667	-97.7	19860406	9999	9999	0	0	0	
GHCND:USC00417388	RAINBOW TX US	198.1	32.26667	-97.7	19860407	9999	9999	0	0	0	
GHCND:USC00417388	RAINBOW TX US	198.1	32.26667	-97.7	19860408	9999	9999	0	0	0	
GHCND:USC00417388	RAINBOW TX US	198.1	32.26667	-97.7	19860409	9999	9999	0	0	0	
GHCND:USC00417388	RAINBOW TX US	198.1	32.26667	-97.7	19860410	9999	9999	178	0	0	
GHCND:USC00417388	RAINBOW TX US	198.1	32.26667	-97.7	19860411	9999	9999	0	0	0	
GHCND:USC00417388	RAINBOW TX US	198.1	32.26667	-97.7	19860412	9999	9999	0	0	0	

STATION	STATION_NAME	ELEVATION	LATITUDE	LONGITUDE	DATE	DAPR	MDPR	PRCP	SNOW	SNWD
GHCND:USC00417388	RAINBOW TX US	198.1	32.26667	-97.7	19860413	9999	9999	0	0	0
GHCND:USC00417388	RAINBOW TX US	198.1	32.26667	-97.7	19860414	9999	9999	0	0	0
GHCND:USC00417388	RAINBOW TX US	198.1	32.26667	-97.7	19860415	9999	9999	0	0	0
GHCND:USC00417388	RAINBOW TX US	198.1	32.26667	-97.7	19860416	9999	9999	0	0	0
GHCND:USC00417388	RAINBOW TX US	198.1	32.26667	-97.7	19860417	9999	9999	0	0	0
GHCND:USC00417388	RAINBOW TX US	198.1	32.26667	-97.7	19860418	9999	9999	0	0	0
GHCND:USC00417388	RAINBOW TX US	198.1	32.26667	-97.7	19860419	9999	9999	0	0	0
GHCND:USC00417388	RAINBOW TX US	198.1	32.26667	-97.7	19860420	9999	9999	0	0	0
GHCND:USC00417388	RAINBOW TX US	198.1	32.26667	-97.7	19860421	9999	9999	0	0	0
GHCND:USC00417388	RAINBOW TX US	198.1	32.26667	-97.7	19860422	9999	9999	0	0	0
GHCND:USC00417388	RAINBOW TX US	198.1	32.26667	-97.7	19860423	9999	9999	0	0	0
GHCND:USC00417388	RAINBOW TX US	198.1	32.26667	-97.7	19860424	9999	9999	0	0	0
GHCND:USC00417388	RAINBOW TX US	198.1	32.26667	-97.7	19860425	9999	9999	0	0	0
GHCND:USC00417388	RAINBOW TX US	198.1	32.26667	-97.7	19860426	9999	9999	0	0	0
GHCND:USC00417388	RAINBOW TX US	198.1	32.26667	-97.7	19860427	9999	9999	0	0	0
GHCND:USC00417388	RAINBOW TX US	198.1	32.26667	-97.7	19860428	9999	9999	0	0	0
GHCND:USC00417388	RAINBOW TX US	198.1	32.26667	-97.7	19860429	9999	9999	0	0	0
GHCND:USC00417388	RAINBOW TX US	198.1	32.26667	-97.7	19860430	9999	9999	152	0	0
GHCND:USC00417388	RAINBOW TX US	198.1	32.26667	-97.7	19860501	9999	9999	0	0	0
GHCND:USC00417388	RAINBOW TX US	198.1	32.26667	-97.7	19860502	9999	9999	0	0	0
GHCND:USC00417388	RAINBOW TX US	198.1	32.26667	-97.7	19860503	9999	9999	0	0	0
GHCND:USC00417388	RAINBOW TX US	198.1	32.26667	-97.7	19860504	9999	9999	0	0	0
GHCND:USC00417388	RAINBOW TX US	198.1	32.26667	-97.7	19860505	9999	9999	0	0	0
GHCND:USC00417388	RAINBOW TX US	198.1	32.26667	-97.7	19860506	9999	9999	152	0	0
GHCND:USC00417388	RAINBOW TX US	198.1	32.26667	-97.7	19860507	9999	9999	0	0	0
GHCND:USC00417388	RAINBOW TX US	198.1	32.26667	-97.7	19860508	9999	9999	826	0	0
GHCND:USC00417388	RAINBOW TX US	198.1	32.26667	-97.7	19860509	9999	9999	432	0	0
GHCND:USC00417388	RAINBOW TX US	198.1	32.26667	-97.7	19860510	9999	9999	0	0	0
GHCND:USC00417388	RAINBOW TX US	198.1	32.26667	-97.7	19860511	9999	9999	0	0	0
GHCND:USC00417388	RAINBOW TX US	198.1	32.26667	-97.7	19860512	9999	9999	0	0	0
GHCND:USC00417388	RAINBOW TX US	198.1	32.26667	-97.7	19860513	9999	9999	0	0	0
GHCND:USC00417388	RAINBOW TX US	198.1	32.26667	-97.7	19860514	9999	9999	0	0	0
GHCND:USC00417388	RAINBOW TX US	198.1	32.26667	-97.7	19860515	9999	9999	0	0	0
GHCND:USC00417388	RAINBOW TX US	198.1	32.26667	-97.7	19860516	9999	9999	0	0	0
GHCND:USC00417388	RAINBOW TX US	198.1	32.26667	-97.7	19860517	9999	9999	0	0	0
GHCND:USC00417388	RAINBOW TX US	198.1	32.26667	-97.7	19860518	9999	9999	0	0	0
GHCND:USC00417388	RAINBOW TX US	198.1	32.26667	-97.7	19860519	9999	9999	0	0	0
GHCND:USC00417388	RAINBOW TX US	198.1	32.26667	-97.7	19860520	9999	9999	0	0	0
GHCND:USC00417388	RAINBOW TX US	198.1	32.26667	-97.7	19860521	9999	9999	0	0	0
GHCND:USC00417388	RAINBOW TX US	198.1	32.26667	-97.7	19860522	9999	9999	0	0	0
GHCND:USC00417388	RAINBOW TX US	198.1	32.26667	-97.7	19860523	9999	9999	0	0	0

STATION	STATION_NAME	ELEVATION	LATITUDE	LONGITUDE	DATE	DAPR	MDPR	PRCP	SNOW	SNWD
GHCND:USC00417388	RAINBOW TX US	198.1	32.26667	-97.7	19860524	9999	9999	0	0	0
GHCND:USC00417388	RAINBOW TX US	198.1	32.26667	-97.7	19860525	9999	9999	0	0	0
GHCND:USC00417388	RAINBOW TX US	198.1	32.26667	-97.7	19860526	9999	9999	0	0	0
GHCND:USC00417388	RAINBOW TX US	198.1	32.26667	-97.7	19860527	9999	9999	0	0	0
GHCND:USC00417388	RAINBOW TX US	198.1	32.26667	-97.7	19860528	9999	9999	0	0	0
GHCND:USC00417388	RAINBOW TX US	198.1	32.26667	-97.7	19860529	9999	9999	0	0	0
GHCND:USC00417388	RAINBOW TX US	198.1	32.26667	-97.7	19860530	9999	9999	76	0	0
GHCND:USC00417388	RAINBOW TX US	198.1	32.26667	-97.7	19860531	9999	9999	0	0	0
GHCND:USC00417388	RAINBOW TX US	198.1	32.26667	-97.7	19860601	9999	9999	76	0	0
GHCND:USC00417388	RAINBOW TX US	198.1	32.26667	-97.7	19860602	9999	9999	559	0	0
GHCND:USC00417388	RAINBOW TX US	198.1	32.26667	-97.7	19860603	9999	9999	305	0	0
GHCND:USC00417388	RAINBOW TX US	198.1	32.26667	-97.7	19860604	9999	9999	279	0	0
GHCND:USC00417388	RAINBOW TX US	198.1	32.26667	-97.7	19860605	9999	9999	457	0	0
GHCND:USC00417388	RAINBOW TX US	198.1	32.26667	-97.7	19860606	9999	9999	51	0	0
GHCND:USC00417388	RAINBOW TX US	198.1	32.26667	-97.7	19860607	9999	9999	419	0	0
GHCND:USC00417388	RAINBOW TX US	198.1	32.26667	-97.7	19860608	9999	9999	0	0	0
GHCND:USC00417388	RAINBOW TX US	198.1	32.26667	-97.7	19860609	9999	9999	1524	0	0
GHCND:USC00417388	RAINBOW TX US	198.1	32.26667	-97.7	19860610	9999	9999	0	0	0
GHCND:USC00417388	RAINBOW TX US	198.1	32.26667	-97.7	19860611	9999	9999	0	0	0
GHCND:USC00417388	RAINBOW TX US	198.1	32.26667	-97.7	19860612	9999	9999	0	0	0
GHCND:USC00417388	RAINBOW TX US	198.1	32.26667	-97.7	19860613	9999	9999	0	0	0
GHCND:USC00417388	RAINBOW TX US	198.1	32.26667	-97.7	19860614	9999	9999	0	0	0
GHCND:USC00417388	RAINBOW TX US	198.1	32.26667	-97.7	19860615	9999	9999	0	0	0
GHCND:USC00417388	RAINBOW TX US	198.1	32.26667	-97.7	19860616	9999	9999	0	0	0
GHCND:USC00417388	RAINBOW TX US	198.1	32.26667	-97.7	19860617	9999	9999	0	0	0
GHCND:USC00417388	RAINBOW TX US	198.1	32.26667	-97.7	19860618	9999	9999	114	0	0
GHCND:USC00417388	RAINBOW TX US	198.1	32.26667	-97.7	19860619	9999	9999	0	0	0
GHCND:USC00417388	RAINBOW TX US	198.1	32.26667	-97.7	19860620	9999	9999	0	0	0
GHCND:USC00417388	RAINBOW TX US	198.1	32.26667	-97.7	19860621	9999	9999	0	0	0
GHCND:USC00417388	RAINBOW TX US	198.1	32.26667	-97.7	19860622	9999	9999	0	0	0
GHCND:USC00417388	RAINBOW TX US	198.1	32.26667	-97.7	19860623	9999	9999	0	0	0
GHCND:USC00417388	RAINBOW TX US	198.1	32.26667	-97.7	19860624	9999	9999	0	0	0
GHCND:USC00417388	RAINBOW TX US	198.1	32.26667	-97.7	19860625	9999	9999	0	0	0
GHCND:USC00417388	RAINBOW TX US	198.1	32.26667	-97.7	19860626	9999	9999	0	0	0
GHCND:USC00417388	RAINBOW TX US	198.1	32.26667	-97.7	19860627	9999	9999	0	0	0
GHCND:USC00417388	RAINBOW TX US	198.1	32.26667	-97.7	19860628	9999	9999	0	0	0
GHCND:USC00417388	RAINBOW TX US	198.1	32.26667	-97.7	19860629	9999	9999	0	0	0
GHCND:USC00417388	RAINBOW TX US	198.1	32.26667	-97.7	19860630	9999	9999	0	0	0
GHCND:USC00417388	RAINBOW TX US	198.1	32.26667	-97.7	19860701	9999	9999	0	0	0
GHCND:USC00417388	RAINBOW TX US	198.1	32.26667	-97.7	19860702	9999	9999	0	0	0
GHCND:USC00417388	RAINBOW TX US	198.1	32.26667	-97.7	19860703	9999	9999	0	0	0

STATION	STATION_NAME	ELEVATION	LATITUDE	LONGITUDE	DATE	DAPR	MDPR	PRCP	SNOW	SNWD
GHCND:USC00417388	RAINBOW TX US	198.1	32.26667	-97.7	19860704	9999	9999	0	0	0
GHCND:USC00417388	RAINBOW TX US	198.1	32.26667	-97.7	19860705	9999	9999	0	0	0
GHCND:USC00417388	RAINBOW TX US	198.1	32.26667	-97.7	19860706	9999	9999	0	0	0
GHCND:USC00417388	RAINBOW TX US	198.1	32.26667	-97.7	19860707	9999	9999	0	0	0
GHCND:USC00417388	RAINBOW TX US	198.1	32.26667	-97.7	19860708	9999	9999	0	0	0
GHCND:USC00417388	RAINBOW TX US	198.1	32.26667	-97.7	19860709	9999	9999	0	0	0
GHCND:USC00417388	RAINBOW TX US	198.1	32.26667	-97.7	19860710	9999	9999	0	0	0
GHCND:USC00417388	RAINBOW TX US	198.1	32.26667	-97.7	19860711	9999	9999	0	0	0
GHCND:USC00417388	RAINBOW TX US	198.1	32.26667	-97.7	19860712	9999	9999	0	0	0
GHCND:USC00417388	RAINBOW TX US	198.1	32.26667	-97.7	19860713	9999	9999	0	0	0
GHCND:USC00417388	RAINBOW TX US	198.1	32.26667	-97.7	19860714	9999	9999	0	0	0
GHCND:USC00417388	RAINBOW TX US	198.1	32.26667	-97.7	19860715	9999	9999	0	0	0
GHCND:USC00417388	RAINBOW TX US	198.1	32.26667	-97.7	19860716	9999	9999	0	0	0
GHCND:USC00417388	RAINBOW TX US	198.1	32.26667	-97.7	19860717	9999	9999	0	0	0
GHCND:USC00417388	RAINBOW TX US	198.1	32.26667	-97.7	19860718	9999	9999	0	0	0
GHCND:USC00417388	RAINBOW TX US	198.1	32.26667	-97.7	19860719	9999	9999	0	0	0
GHCND:USC00417388	RAINBOW TX US	198.1	32.26667	-97.7	19860720	9999	9999	0	0	0
GHCND:USC00417388	RAINBOW TX US	198.1	32.26667	-97.7	19860721	9999	9999	254	0	0
GHCND:USC00417388	RAINBOW TX US	198.1	32.26667	-97.7	19860722	9999	9999	254	0	0
GHCND:USC00417388	RAINBOW TX US	198.1	32.26667	-97.7	19860723	9999	9999	0	0	0
GHCND:USC00417388	RAINBOW TX US	198.1	32.26667	-97.7	19860724	9999	9999	0	0	0
GHCND:USC00417388	RAINBOW TX US	198.1	32.26667	-97.7	19860725	9999	9999	0	0	0
GHCND:USC00417388	RAINBOW TX US	198.1	32.26667	-97.7	19860726	9999	9999	0	0	0
GHCND:USC00417388	RAINBOW TX US	198.1	32.26667	-97.7	19860727	9999	9999	0	0	0
GHCND:USC00417388	RAINBOW TX US	198.1	32.26667	-97.7	19860728	9999	9999	0	0	0
GHCND:USC00417388	RAINBOW TX US	198.1	32.26667	-97.7	19860729	9999	9999	0	0	0
GHCND:USC00417388	RAINBOW TX US	198.1	32.26667	-97.7	19860730	9999	9999	0	0	0
GHCND:USC00417388	RAINBOW TX US	198.1	32.26667	-97.7	19860731	9999	9999	0	0	0
GHCND:USC00417388	RAINBOW TX US	198.1	32.26667	-97.7	19860801	9999	9999	0	0	0
GHCND:USC00417388	RAINBOW TX US	198.1	32.26667	-97.7	19860802	9999	9999	0	0	0
GHCND:USC00417388	RAINBOW TX US	198.1	32.26667	-97.7	19860803	9999	9999	229	0	0
GHCND:USC00417388	RAINBOW TX US	198.1	32.26667	-97.7	19860804	9999	9999	0	0	0
GHCND:USC00417388	RAINBOW TX US	198.1	32.26667	-97.7	19860805	9999	9999	0	0	0
GHCND:USC00417388	RAINBOW TX US	198.1	32.26667	-97.7	19860806	9999	9999	0	0	0
GHCND:USC00417388	RAINBOW TX US	198.1	32.26667	-97.7	19860807	9999	9999	0	0	0
GHCND:USC00417388	RAINBOW TX US	198.1	32.26667	-97.7	19860808	9999	9999	0	0	0
GHCND:USC00417388	RAINBOW TX US	198.1	32.26667	-97.7	19860809	9999	9999	0	0	0
GHCND:USC00417388	RAINBOW TX US	198.1	32.26667	-97.7	19860810	9999	9999	0	0	0
GHCND:USC00417388	RAINBOW TX US	198.1	32.26667	-97.7	19860811	9999	9999	76	0	0
GHCND:USC00417388	RAINBOW TX US	198.1	32.26667	-97.7	19860812	9999	9999	0	0	0
GHCND:USC00417388	RAINBOW TX US	198.1	32.26667	-97.7	19860813	9999	9999	0	0	0

STATION	STATION_NAME	ELEVATION	LATITUDE	LONGITUDE	DATE	DAPR	MDPR	PRCP	SNOW	SNWD
GHCND:USC00417388	RAINBOW TX US	198.1	32.26667	-97.7	19860814	9999	9999	0	0	0
GHCND:USC00417388	RAINBOW TX US	198.1	32.26667	-97.7	19860815	9999	9999	0	0	0
GHCND:USC00417388	RAINBOW TX US	198.1	32.26667	-97.7	19860816	9999	9999	0	0	0
GHCND:USC00417388	RAINBOW TX US	198.1	32.26667	-97.7	19860817	9999	9999	0	0	0
GHCND:USC00417388	RAINBOW TX US	198.1	32.26667	-97.7	19860818	9999	9999	0	0	0
GHCND:USC00417388	RAINBOW TX US	198.1	32.26667	-97.7	19860819	9999	9999	0	0	0
GHCND:USC00417388	RAINBOW TX US	198.1	32.26667	-97.7	19860820	9999	9999	0	0	0
GHCND:USC00417388	RAINBOW TX US	198.1	32.26667	-97.7	19860821	9999	9999	0	0	0
GHCND:USC00417388	RAINBOW TX US	198.1	32.26667	-97.7	19860822	9999	9999	0	0	0
GHCND:USC00417388	RAINBOW TX US	198.1	32.26667	-97.7	19860823	9999	9999	0	0	0
GHCND:USC00417388	RAINBOW TX US	198.1	32.26667	-97.7	19860824	9999	9999	0	0	0
GHCND:USC00417388	RAINBOW TX US	198.1	32.26667	-97.7	19860825	9999	9999	0	0	0
GHCND:USC00417388	RAINBOW TX US	198.1	32.26667	-97.7	19860826	9999	9999	0	0	0
GHCND:USC00417388	RAINBOW TX US	198.1	32.26667	-97.7	19860827	9999	9999	0	0	0
GHCND:USC00417388	RAINBOW TX US	198.1	32.26667	-97.7	19860828	9999	9999	0	0	0
GHCND:USC00417388	RAINBOW TX US	198.1	32.26667	-97.7	19860829	9999	9999	0	0	0
GHCND:USC00417388	RAINBOW TX US	198.1	32.26667	-97.7	19860830	9999	9999	0	0	0
GHCND:USC00417388	RAINBOW TX US	198.1	32.26667	-97.7	19860831	9999	9999	0	0	0
GHCND:USC00417388	RAINBOW TX US	198.1	32.26667	-97.7	19860901	9999	9999	165	0	0
GHCND:USC00417388	RAINBOW TX US	198.1	32.26667	-97.7	19860902	9999	9999	1334	0	0
GHCND:USC00417388	RAINBOW TX US	198.1	32.26667	-97.7	19860903	9999	9999	241	0	0
GHCND:USC00417388	RAINBOW TX US	198.1	32.26667	-97.7	19860904	9999	9999	0	0	0
GHCND:USC00417388	RAINBOW TX US	198.1	32.26667	-97.7	19860905	9999	9999	0	0	0
GHCND:USC00417388	RAINBOW TX US	198.1	32.26667	-97.7	19860906	9999	9999	737	0	0
GHCND:USC00417388	RAINBOW TX US	198.1	32.26667	-97.7	19860907	9999	9999	229	0	0
GHCND:USC00417388	RAINBOW TX US	198.1	32.26667	-97.7	19860908	9999	9999	38	0	0
GHCND:USC00417388	RAINBOW TX US	198.1	32.26667	-97.7	19860909	9999	9999	0	0	0
GHCND:USC00417388	RAINBOW TX US	198.1	32.26667	-97.7	19860910	9999	9999	0	0	0
GHCND:USC00417388	RAINBOW TX US	198.1	32.26667	-97.7	19860911	9999	9999	0	0	0
GHCND:USC00417388	RAINBOW TX US	198.1	32.26667	-97.7	19860912	9999	9999	0	0	0
GHCND:USC00417388	RAINBOW TX US	198.1	32.26667	-97.7	19860913	9999	9999	0	0	0
GHCND:USC00417388	RAINBOW TX US	198.1	32.26667	-97.7	19860914	9999	9999	0	0	0
GHCND:USC00417388	RAINBOW TX US	198.1	32.26667	-97.7	19860915	9999	9999	0	0	0
GHCND:USC00417388	RAINBOW TX US	198.1	32.26667	-97.7	19860916	9999	9999	0	0	0
GHCND:USC00417388	RAINBOW TX US	198.1	32.26667	-97.7	19860917	9999	9999	0	0	0
GHCND:USC00417388	RAINBOW TX US	198.1	32.26667	-97.7	19860918	9999	9999	0	0	0
GHCND:USC00417388	RAINBOW TX US	198.1	32.26667	-97.7	19860919	9999	9999	0	0	0
GHCND:USC00417388	RAINBOW TX US	198.1	32.26667	-97.7	19860920	9999	9999	0	0	0
GHCND:USC00417388	RAINBOW TX US	198.1	32.26667	-97.7	19860921	9999	9999	0	0	0
GHCND:USC00417388	RAINBOW TX US	198.1	32.26667	-97.7	19860922	9999	9999	0	0	0
GHCND:USC00417388	RAINBOW TX US	198.1	32.26667	-97.7	19860923	9999	9999	0	0	0



STATION	STATION_NAME	ELEVATION	LATITUDE	LONGITUDE	DATE	DAPR	MDPR	PRCP	SNOW	SNWD	
GHCND:USC00417388	RAINBOW TX US	198.1	32.26667	-97.7	19860924	9999	9999	0	0	0	
GHCND:USC00417388	RAINBOW TX US	198.1	32.26667	-97.7	19860925	9999	9999	0	0	0	
GHCND:USC00417388	RAINBOW TX US	198.1	32.26667	-97.7	19860926	9999	9999	0	0	0	
GHCND:USC00417388	RAINBOW TX US	198.1	32.26667	-97.7	19860927	9999	9999	0	0	0	
GHCND:USC00417388	RAINBOW TX US	198.1	32.26667	-97.7	19860928	9999	9999	0	0	0	
GHCND:USC00417388	RAINBOW TX US	198.1	32.26667	-97.7	19860929	9999	9999	51	0	0	
GHCND:USC00417388	RAINBOW TX US	198.1	32.26667	-97.7	19860930	9999	9999	0	0	0	
GHCND:USC00417388	RAINBOW TX US	198.1	32.26667	-97.7	19861001	9999	9999	0	0	0	
GHCND:USC00417388	RAINBOW TX US	198.1	32.26667	-97.7	19861002	9999	9999	0	0	0	
GHCND:USC00417388	RAINBOW TX US	198.1	32.26667	-97.7	19861003	9999	9999	0	0	0	
GHCND:USC00417388	RAINBOW TX US	198.1	32.26667	-97.7	19861004	9999	9999	25	0	0	
GHCND:USC00417388	RAINBOW TX US	198.1	32.26667	-97.7	19861005	9999	9999	76	0	0	
GHCND:USC00417388	RAINBOW TX US	198.1	32.26667	-97.7	19861006	9999	9999	406	0	0	
GHCND:USC00417388	RAINBOW TX US	198.1	32.26667	-97.7	19861007	9999	9999	127	0	0	
GHCND:USC00417388	RAINBOW TX US	198.1	32.26667	-97.7	19861008	9999	9999	25	0	0	
GHCND:USC00417388	RAINBOW TX US	198.1	32.26667	-97.7	19861009	9999	9999	0	0	0	
GHCND:USC00417388	RAINBOW TX US	198.1	32.26667	-97.7	19861010	9999	9999	0	0	0	
GHCND:USC00417388	RAINBOW TX US	198.1	32.26667	-97.7	19861011	9999	9999	0	0	0	
GHCND:USC00417388	RAINBOW TX US	198.1	32.26667	-97.7	19861012	9999	9999	0	0	0	
GHCND:USC00417388	RAINBOW TX US	198.1	32.26667	-97.7	19861013	9999	9999	0	0	0	
GHCND:USC00417388	RAINBOW TX US	198.1	32.26667	-97.7	19861014	9999	9999	0	0	0	
GHCND:USC00417388	RAINBOW TX US	198.1	32.26667	-97.7	19861015	9999	9999	0	0	0	
GHCND:USC00417388	RAINBOW TX US	198.1	32.26667	-97.7	19861016	9999	9999	0	0	0	
GHCND:USC00417388	RAINBOW TX US	198.1	32.26667	-97.7	19861017	9999	9999	0	0	0	
GHCND:USC00417388	RAINBOW TX US	198.1	32.26667	-97.7	19861018	9999	9999	0	0	0	
GHCND:USC00417388	RAINBOW TX US	198.1	32.26667	-97.7	19861019	9999	9999	0	0	0	
GHCND:USC00417388	RAINBOW TX US	198.1	32.26667	-97.7	19861020	9999	9999	0	0	0	
GHCND:USC00417388	RAINBOW TX US	198.1	32.26667	-97.7	19861021	9999	9999	0	0	0	
GHCND:USC00417388	RAINBOW TX US	198.1	32.26667	-97.7	19861022	9999	9999	0	0	0	
GHCND:USC00417388	RAINBOW TX US	198.1	32.26667	-97.7	19861023	9999	9999	0	0	0	
GHCND:USC00417388	RAINBOW TX US	198.1	32.26667	-97.7	19861024	9999	9999	89	0	0	
GHCND:USC00417388	RAINBOW TX US	198.1	32.26667	-97.7	19861025	9999	9999	0	0	0	
GHCND:USC00417388	RAINBOW TX US	198.1	32.26667	-97.7	19861026	9999	9999	0	0	0	
GHCND:USC00417388	RAINBOW TX US	198.1	32.26667	-97.7	19861027	9999	9999	0	0	0	
GHCND:USC00417388	RAINBOW TX US	198.1	32.26667	-97.7	19861028	9999	9999	0	0	0	
GHCND:USC00417388	RAINBOW TX US	198.1	32.26667	-97.7	19861029	9999	9999	0	0	0	
GHCND:USC00417388	RAINBOW TX US	198.1	32.26667	-97.7	19861030	9999	9999	0	0	0	
GHCND:USC00417388	RAINBOW TX US	198.1	32.26667	-97.7	19861031	9999	9999	0	0	0	
GHCND:USC00417388	RAINBOW TX US	198.1	32.26667	-97.7	19861101	9999	9999	0	0	0	
GHCND:USC00417388	RAINBOW TX US	198.1	32.26667	-97.7	19861102	9999	9999	0	0	0	
GHCND:USC00417388	RAINBOW TX US	198.1	32.26667	-97.7	19861103	9999	9999	0	0	0	

STATION	STATION_NAME	ELEVATION	LATITUDE	LONGITUDE	DATE	DAPR	MDPR	PRCP	SNOW	SNWD
GHCND:USC00417388	RAINBOW TX US	198.1	32.26667	-97.7	19861104	9999	9999	0	0	0
GHCND:USC00417388	RAINBOW TX US	198.1	32.26667	-97.7	19861105	9999	9999	0	0	0
GHCND:USC00417388	RAINBOW TX US	198.1	32.26667	-97.7	19861106	9999	9999	0	0	0
GHCND:USC00417388	RAINBOW TX US	198.1	32.26667	-97.7	19861107	9999	9999	0	0	0
GHCND:USC00417388	RAINBOW TX US	198.1	32.26667	-97.7	19861108	9999	9999	0	0	0
GHCND:USC00417388	RAINBOW TX US	198.1	32.26667	-97.7	19861109	9999	9999	0	0	0
GHCND:USC00417388	RAINBOW TX US	198.1	32.26667	-97.7	19861110	9999	9999	0	0	0
GHCND:USC00417388	RAINBOW TX US	198.1	32.26667	-97.7	19861111	9999	9999	114	0	0
GHCND:USC00417388	RAINBOW TX US	198.1	32.26667	-97.7	19861112	9999	9999	0	0	0
GHCND:USC00417388	RAINBOW TX US	198.1	32.26667	-97.7	19861113	9999	9999	0	0	0
GHCND:USC00417388	RAINBOW TX US	198.1	32.26667	-97.7	19861114	9999	9999	0	0	0
GHCND:USC00417388	RAINBOW TX US	198.1	32.26667	-97.7	19861115	9999	9999	0	0	0
GHCND:USC00417388	RAINBOW TX US	198.1	32.26667	-97.7	19861116	9999	9999	0	0	0
GHCND:USC00417388	RAINBOW TX US	198.1	32.26667	-97.7	19861117	9999	9999	0	0	0
GHCND:USC00417388	RAINBOW TX US	198.1	32.26667	-97.7	19861118	9999	9999	0	0	0
GHCND:USC00417388	RAINBOW TX US	198.1	32.26667	-97.7	19861119	9999	9999	0	0	0
GHCND:USC00417388	RAINBOW TX US	198.1	32.26667	-97.7	19861120	9999	9999	0	0	0
GHCND:USC00417388	RAINBOW TX US	198.1	32.26667	-97.7	19861121	9999	9999	0	0	0
GHCND:USC00417388	RAINBOW TX US	198.1	32.26667	-97.7	19861122	9999	9999	0	0	0
GHCND:USC00417388	RAINBOW TX US	198.1	32.26667	-97.7	19861123	9999	9999	0	0	0
GHCND:USC00417388	RAINBOW TX US	198.1	32.26667	-97.7	19861124	9999	9999	0	0	0
GHCND:USC00417388	RAINBOW TX US	198.1	32.26667	-97.7	19861125	9999	9999	254	0	0
GHCND:USC00417388	RAINBOW TX US	198.1	32.26667	-97.7	19861126	9999	9999	0	0	0
GHCND:USC00417388	RAINBOW TX US	198.1	32.26667	-97.7	19861127	9999	9999	0	0	0
GHCND:USC00417388	RAINBOW TX US	198.1	32.26667	-97.7	19861128	9999	9999	0	0	0
GHCND:USC00417388	RAINBOW TX US	198.1	32.26667	-97.7	19861129	9999	9999	0	0	0
GHCND:USC00417388	RAINBOW TX US	198.1	32.26667	-97.7	19861130	9999	9999	0	0	0
GHCND:USC00417388	RAINBOW TX US	198.1	32.26667	-97.7	19861201	9999	9999	0	9999	9999
GHCND:USC00417388	RAINBOW TX US	198.1	32.26667	-97.7	19861202	9999	9999	0	9999	9999
GHCND:USC00417388	RAINBOW TX US	198.1	32.26667	-97.7	19861203	9999	9999	0	9999	9999
GHCND:USC00417388	RAINBOW TX US	198.1	32.26667	-97.7	19861204	9999	9999	0	9999	9999
GHCND:USC00417388	RAINBOW TX US	198.1	32.26667	-97.7	19861205	9999	9999	0	9999	9999
GHCND:USC00417388	RAINBOW TX US	198.1	32.26667	-97.7	19861206	9999	9999	0	9999	9999
GHCND:USC00417388	RAINBOW TX US	198.1	32.26667	-97.7	19861207	9999	9999	102	9999	9999
GHCND:USC00417388	RAINBOW TX US	198.1	32.26667	-97.7	19861208	9999	9999	0	9999	9999
GHCND:USC00417388	RAINBOW TX US	198.1	32.26667	-97.7	19861209	9999	9999	0	9999	9999
GHCND:USC00417388	RAINBOW TX US	198.1	32.26667	-97.7	19861210	9999	9999	0	9999	9999
GHCND:USC00417388	RAINBOW TX US	198.1	32.26667	-97.7	19861211	9999	9999	0	9999	9999
GHCND:USC00417388	RAINBOW TX US	198.1	32.26667	-97.7	19861212	9999	9999	102	9999	9999
GHCND:USC00417388	RAINBOW TX US	198.1	32.26667	-97.7	19861213	9999	9999	0	9999	9999
GHCND:USC00417388	RAINBOW TX US	198.1	32.26667	-97.7	19861214	9999	9999	0	9999	9999

STATION	STATION_NAME	ELEVATION	LATITUDE	LONGITUDE	DATE	DAPR	MDPR	PRCP	SNOW	SNWD
GHCND:USC00417388	RAINBOW TX US	198.1	32.26667	-97.7	19861215	9999	9999	102	9999	9999
GHCND:USC00417388	RAINBOW TX US	198.1	32.26667	-97.7	19861216	9999	9999	51	9999	9999
GHCND:USC00417388	RAINBOW TX US	198.1	32.26667	-97.7	19861217	9999	9999	0	9999	9999
GHCND:USC00417388	RAINBOW TX US	198.1	32.26667	-97.7	19861218	9999	9999	127	9999	9999
GHCND:USC00417388	RAINBOW TX US	198.1	32.26667	-97.7	19861219	9999	9999	0	9999	9999
GHCND:USC00417388	RAINBOW TX US	198.1	32.26667	-97.7	19861220	9999	9999	0	9999	9999
GHCND:USC00417388	RAINBOW TX US	198.1	32.26667	-97.7	19861221	9999	9999	0	9999	9999
GHCND:USC00417388	RAINBOW TX US	198.1	32.26667	-97.7	19861222	9999	9999	51	9999	9999
GHCND:USC00417388	RAINBOW TX US	198.1	32.26667	-97.7	19861223	9999	9999	102	9999	9999
GHCND:USC00417388	RAINBOW TX US	198.1	32.26667	-97.7	19861224	9999	9999	0	9999	9999
GHCND:USC00417388	RAINBOW TX US	198.1	32.26667	-97.7	19861225	9999	9999	0	9999	9999
GHCND:USC00417388	RAINBOW TX US	198.1	32.26667	-97.7	19861226	9999	9999	0	9999	9999
GHCND:USC00417388	RAINBOW TX US	198.1	32.26667	-97.7	19861227	9999	9999	0	9999	9999
GHCND:USC00417388	RAINBOW TX US	198.1	32.26667	-97.7	19861228	9999	9999	0	9999	9999
GHCND:USC00417388	RAINBOW TX US	198.1	32.26667	-97.7	19861229	9999	9999	0	9999	9999
GHCND:USC00417388	RAINBOW TX US	198.1	32.26667	-97.7	19861230	9999	9999	0	9999	9999
GHCND:USC00417388	RAINBOW TX US	198.1	32.26667	-97.7	19870101	9999	9999	0	0	0
GHCND:USC00417388	RAINBOW TX US	198.1	32.26667	-97.7	19870102	9999	9999	0	0	0
GHCND:USC00417388	RAINBOW TX US	198.1	32.26667	-97.7	19870103	9999	9999	0	0	0
GHCND:USC00417388	RAINBOW TX US	198.1	32.26667	-97.7	19870104	9999	9999	0	0	0
GHCND:USC00417388	RAINBOW TX US	198.1	32.26667	-97.7	19870105	9999	9999	0	0	0
GHCND:USC00417388	RAINBOW TX US	198.1	32.26667	-97.7	19870106	9999	9999	0	0	0
GHCND:USC00417388	RAINBOW TX US	198.1	32.26667	-97.7	19870107	9999	9999	0	0	0
GHCND:USC00417388	RAINBOW TX US	198.1	32.26667	-97.7	19870108	9999	9999	203	0	0
GHCND:USC00417388	RAINBOW TX US	198.1	32.26667	-97.7	19870109	9999	9999	0	0	0
GHCND:USC00417388	RAINBOW TX US	198.1	32.26667	-97.7	19870110	9999	9999	0	0	0
GHCND:USC00417388	RAINBOW TX US	198.1	32.26667	-97.7	19870111	9999	9999	0	0	0
GHCND:USC00417388	RAINBOW TX US	198.1	32.26667	-97.7	19870112	9999	9999	0	0	0
GHCND:USC00417388	RAINBOW TX US	198.1	32.26667	-97.7	19870113	9999	9999	0	0	0
GHCND:USC00417388	RAINBOW TX US	198.1	32.26667	-97.7	19870114	9999	9999	0	0	0
GHCND:USC00417388	RAINBOW TX US	198.1	32.26667	-97.7	19870115	9999	9999	0	0	0
GHCND:USC00417388	RAINBOW TX US	198.1	32.26667	-97.7	19870116	9999	9999	0	0	0
GHCND:USC00417388	RAINBOW TX US	198.1	32.26667	-97.7	19870117	9999	9999	0	0	0
GHCND:USC00417388	RAINBOW TX US	198.1	32.26667	-97.7	19870118	9999	9999	51	0	0
GHCND:USC00417388	RAINBOW TX US	198.1	32.26667	-97.7	19870119	9999	9999	114	0	0
GHCND:USC00417388	RAINBOW TX US	198.1	32.26667	-97.7	19870120	9999	9999	0	0	0
GHCND:USC00417388	RAINBOW TX US	198.1	32.26667	-97.7	19870121	9999	9999	0	0	0
GHCND:USC00417388	RAINBOW TX US	198.1	32.26667	-97.7	19870122	9999	9999	0	0	0
GHCND:USC00417388	RAINBOW TX US	198.1	32.26667	-97.7	19870123	9999	9999	0	0	0
GHCND:USC00417388	RAINBOW TX US	198.1	32.26667	-97.7	19870124	9999	9999	0	0	0
GHCND:USC00417388	RAINBOW TX US	198.1	32.26667	-97.7	19870125	9999	9999	0	0	0

STATION	STATION_NAME	ELEVATION	LATITUDE	LONGITUDE	DATE	DAPR	MDPR	PRCP	SNOW	SNWD	
GHCND:USC00417388	RAINBOW TX US	198.1	32.26667	-97.7	19870126	9999	9999	0	0	0	
GHCND:USC00417388	RAINBOW TX US	198.1	32.26667	-97.7	19870127	9999	9999	0	0	0	
GHCND:USC00417388	RAINBOW TX US	198.1	32.26667	-97.7	19870128	9999	9999	0	0	0	
GHCND:USC00417388	RAINBOW TX US	198.1	32.26667	-97.7	19870129	9999	9999	0	0	0	
GHCND:USC00417388	RAINBOW TX US	198.1	32.26667	-97.7	19870130	9999	9999	0	0	0	
GHCND:USC00417388	RAINBOW TX US	198.1	32.26667	-97.7	19870131	9999	9999	0	0	0	
GHCND:USC00417388	RAINBOW TX US	198.1	32.26667	-97.7	19870201	9999	9999	76	0	0	
GHCND:USC00417388	RAINBOW TX US	198.1	32.26667	-97.7	19870202	9999	9999	0	0	0	
GHCND:USC00417388	RAINBOW TX US	198.1	32.26667	-97.7	19870203	9999	9999	0	0	0	
GHCND:USC00417388	RAINBOW TX US	198.1	32.26667	-97.7	19870204	9999	9999	0	0	0	
GHCND:USC00417388	RAINBOW TX US	198.1	32.26667	-97.7	19870205	9999	9999	0	0	0	
GHCND:USC00417388	RAINBOW TX US	198.1	32.26667	-97.7	19870206	9999	9999	89	0	0	
GHCND:USC00417388	RAINBOW TX US	198.1	32.26667	-97.7	19870207	9999	9999	0	0	0	
GHCND:USC00417388	RAINBOW TX US	198.1	32.26667	-97.7	19870208	9999	9999	0	0	0	
GHCND:USC00417388	RAINBOW TX US	198.1	32.26667	-97.7	19870209	9999	9999	0	0	0	
GHCND:USC00417388	RAINBOW TX US	198.1	32.26667	-97.7	19870210	9999	9999	0	0	0	
GHCND:USC00417388	RAINBOW TX US	198.1	32.26667	-97.7	19870211	9999	9999	0	0	0	
GHCND:USC00417388	RAINBOW TX US	198.1	32.26667	-97.7	19870212	9999	9999	0	0	0	
GHCND:USC00417388	RAINBOW TX US	198.1	32.26667	-97.7	19870213	9999	9999	0	0	0	
GHCND:USC00417388	RAINBOW TX US	198.1	32.26667	-97.7	19870214	9999	9999	0	0	0	
GHCND:USC00417388	RAINBOW TX US	198.1	32.26667	-97.7	19870215	9999	9999	64	0	0	
GHCND:USC00417388	RAINBOW TX US	198.1	32.26667	-97.7	19870216	9999	9999	0	0	0	
GHCND:USC00417388	RAINBOW TX US	198.1	32.26667	-97.7	19870217	9999	9999	0	0	0	
GHCND:USC00417388	RAINBOW TX US	198.1	32.26667	-97.7	19870218	9999	9999	0	0	0	
GHCND:USC00417388	RAINBOW TX US	198.1	32.26667	-97.7	19870219	9999	9999	0	0	0	
GHCND:USC00417388	RAINBOW TX US	198.1	32.26667	-97.7	19870220	9999	9999	330	0	0	
GHCND:USC00417388	RAINBOW TX US	198.1	32.26667	-97.7	19870221	9999	9999	0	0	0	
GHCND:USC00417388	RAINBOW TX US	198.1	32.26667	-97.7	19870222	9999	9999	0	0	0	
GHCND:USC00417388	RAINBOW TX US	198.1	32.26667	-97.7	19870223	9999	9999	0	0	0	
GHCND:USC00417388	RAINBOW TX US	198.1	32.26667	-97.7	19870224	9999	9999	114	0	0	
GHCND:USC00417388	RAINBOW TX US	198.1	32.26667	-97.7	19870225	9999	9999	0	0	0	
GHCND:USC00417388	RAINBOW TX US	198.1	32.26667	-97.7	19870226	9999	9999	124	0	0	
GHCND:USC00417388	RAINBOW TX US	198.1	32.26667	-97.7	19870227	9999	9999	38	0	0	
GHCND:USC00417388	RAINBOW TX US	198.1	32.26667	-97.7	19870228	9999	9999	203	0	0	
GHCND:USC00417388	RAINBOW TX US	198.1	32.26667	-97.7	19870301	9999	9999	0	0	0	
GHCND:USC00417388	RAINBOW TX US	198.1	32.26667	-97.7	19870302	9999	9999	0	0	0	
GHCND:USC00417388	RAINBOW TX US	198.1	32.26667	-97.7	19870303	9999	9999	0	0	0	
GHCND:USC00417388	RAINBOW TX US	198.1	32.26667	-97.7	19870304	9999	9999	0	0	0	
GHCND:USC00417388	RAINBOW TX US	198.1	32.26667	-97.7	19870305	9999	9999	0	0	0	
GHCND:USC00417388	RAINBOW TX US	198.1	32.26667	-97.7	19870306	9999	9999	0	0	0	
GHCND:USC00417388	RAINBOW TX US	198.1	32.26667	-97.7	19870307	9999	9999	0	0	0	

STATION	STATION_NAME	ELEVATION	LATITUDE	LONGITUDE	DATE	DAPR	MDPR	PRCP	SNOW	SNWD	
GHCND:USC00417388	RAINBOW TX US	198.1	32.26667	-97.7	19870308	9999	9999	0	0	0	
GHCND:USC00417388	RAINBOW TX US	198.1	32.26667	-97.7	19870309	9999	9999	0	0	0	
GHCND:USC00417388	RAINBOW TX US	198.1	32.26667	-97.7	19870310	9999	9999	0	0	0	
GHCND:USC00417388	RAINBOW TX US	198.1	32.26667	-97.7	19870311	9999	9999	0	0	0	
GHCND:USC00417388	RAINBOW TX US	198.1	32.26667	-97.7	19870312	9999	9999	0	0	0	
GHCND:USC00417388	RAINBOW TX US	198.1	32.26667	-97.7	19870313	9999	9999	0	0	0	
GHCND:USC00417388	RAINBOW TX US	198.1	32.26667	-97.7	19870314	9999	9999	0	0	0	
GHCND:USC00417388	RAINBOW TX US	198.1	32.26667	-97.7	19870315	9999	9999	0	0	0	
GHCND:USC00417388	RAINBOW TX US	198.1	32.26667	-97.7	19870316	9999	9999	0	0	0	
GHCND:USC00417388	RAINBOW TX US	198.1	32.26667	-97.7	19870317	9999	9999	119	0	0	
GHCND:USC00417388	RAINBOW TX US	198.1	32.26667	-97.7	19870318	9999	9999	0	0	0	
GHCND:USC00417388	RAINBOW TX US	198.1	32.26667	-97.7	19870319	9999	9999	0	0	0	
GHCND:USC00417388	RAINBOW TX US	198.1	32.26667	-97.7	19870320	9999	9999	0	0	0	
GHCND:USC00417388	RAINBOW TX US	198.1	32.26667	-97.7	19870321	9999	9999	0	0	0	
GHCND:USC00417388	RAINBOW TX US	198.1	32.26667	-97.7	19870322	9999	9999	0	0	0	
GHCND:USC00417388	RAINBOW TX US	198.1	32.26667	-97.7	19870323	9999	9999	51	0	0	
GHCND:USC00417388	RAINBOW TX US	198.1	32.26667	-97.7	19870324	9999	9999	0	0	0	
GHCND:USC00417388	RAINBOW TX US	198.1	32.26667	-97.7	19870325	9999	9999	0	0	0	
GHCND:USC00417388	RAINBOW TX US	198.1	32.26667	-97.7	19870326	9999	9999	0	0	0	
GHCND:USC00417388	RAINBOW TX US	198.1	32.26667	-97.7	19870327	9999	9999	0	0	0	
GHCND:USC00417388	RAINBOW TX US	198.1	32.26667	-97.7	19870328	9999	9999	0	0	0	
GHCND:USC00417388	RAINBOW TX US	198.1	32.26667	-97.7	19870329	9999	9999	51	0	0	
GHCND:USC00417388	RAINBOW TX US	198.1	32.26667	-97.7	19870330	9999	9999	0	0	0	
GHCND:USC00417388	RAINBOW TX US	198.1	32.26667	-97.7	19870331	9999	9999	0	0	0	
GHCND:USC00417388	RAINBOW TX US	198.1	32.26667	-97.7	19870401	9999	9999	0	0	0	
GHCND:USC00417388	RAINBOW TX US	198.1	32.26667	-97.7	19870402	9999	9999	0	0	0	
GHCND:USC00417388	RAINBOW TX US	198.1	32.26667	-97.7	19870403	9999	9999	0	0	0	
GHCND:USC00417388	RAINBOW TX US	198.1	32.26667	-97.7	19870404	9999	9999	0	0	0	
GHCND:USC00417388	RAINBOW TX US	198.1	32.26667	-97.7	19870405	9999	9999	0	0	0	
GHCND:USC00417388	RAINBOW TX US	198.1	32.26667	-97.7	19870406	9999	9999	51	0	0	
GHCND:USC00417388	RAINBOW TX US	198.1	32.26667	-97.7	19870407	9999	9999	0	0	0	
GHCND:USC00417388	RAINBOW TX US	198.1	32.26667	-97.7	19870408	9999	9999	0	0	0	
GHCND:USC00417388	RAINBOW TX US	198.1	32.26667	-97.7	19870409	9999	9999	0	0	0	
GHCND:USC00417388	RAINBOW TX US	198.1	32.26667	-97.7	19870410	9999	9999	0	0	0	
GHCND:USC00417388	RAINBOW TX US	198.1	32.26667	-97.7	19870411	9999	9999	0	0	0	
GHCND:USC00417388	RAINBOW TX US	198.1	32.26667	-97.7	19870412	9999	9999	0	0	0	
GHCND:USC00417388	RAINBOW TX US	198.1	32.26667	-97.7	19870413	9999	9999	0	0	0	
GHCND:USC00417388	RAINBOW TX US	198.1	32.26667	-97.7	19870414	9999	9999	0	0	0	
GHCND:USC00417388	RAINBOW TX US	198.1	32.26667	-97.7	19870415	9999	9999	0	0	0	
GHCND:USC00417388	RAINBOW TX US	198.1	32.26667	-97.7	19870416	9999	9999	0	0	0	
GHCND:USC00417388	RAINBOW TX US	198.1	32.26667	-97.7	19870417	9999	9999	0	0	0	

STATION	STATION_NAME	ELEVATION	LATITUDE	LONGITUDE	DATE	DAPR	MDPR	PRCP	SNOW	SNWD
GHCND:USC00417388	RAINBOW TX US	198.1	32.26667	-97.7	19870418	9999	9999	0	0	0
GHCND:USC00417388	RAINBOW TX US	198.1	32.26667	-97.7	19870419	9999	9999	0	0	0
GHCND:USC00417388	RAINBOW TX US	198.1	32.26667	-97.7	19870420	9999	9999	0	0	0
GHCND:USC00417388	RAINBOW TX US	198.1	32.26667	-97.7	19870421	9999	9999	0	0	0
GHCND:USC00417388	RAINBOW TX US	198.1	32.26667	-97.7	19870422	9999	9999	0	0	0
GHCND:USC00417388	RAINBOW TX US	198.1	32.26667	-97.7	19870423	9999	9999	0	0	0
GHCND:USC00417388	RAINBOW TX US	198.1	32.26667	-97.7	19870424	9999	9999	0	0	0
GHCND:USC00417388	RAINBOW TX US	198.1	32.26667	-97.7	19870425	9999	9999	0	0	0
GHCND:USC00417388	RAINBOW TX US	198.1	32.26667	-97.7	19870426	9999	9999	0	0	0
GHCND:USC00417388	RAINBOW TX US	198.1	32.26667	-97.7	19870427	9999	9999	0	0	0
GHCND:USC00417388	RAINBOW TX US	198.1	32.26667	-97.7	19870428	9999	9999	0	0	0
GHCND:USC00417388	RAINBOW TX US	198.1	32.26667	-97.7	19870429	9999	9999	0	0	0
GHCND:USC00417388	RAINBOW TX US	198.1	32.26667	-97.7	19870430	9999	9999	0	0	0
GHCND:USC00417388	RAINBOW TX US	198.1	32.26667	-97.7	19870501	9999	9999	0	0	0
GHCND:USC00417388	RAINBOW TX US	198.1	32.26667	-97.7	19870502	9999	9999	76	0	0
GHCND:USC00417388	RAINBOW TX US	198.1	32.26667	-97.7	19870503	9999	9999	0	0	0
GHCND:USC00417388	RAINBOW TX US	198.1	32.26667	-97.7	19870504	9999	9999	330	0	0
GHCND:USC00417388	RAINBOW TX US	198.1	32.26667	-97.7	19870505	9999	9999	0	0	0
GHCND:USC00417388	RAINBOW TX US	198.1	32.26667	-97.7	19870506	9999	9999	0	0	0
GHCND:USC00417388	RAINBOW TX US	198.1	32.26667	-97.7	19870507	9999	9999	0	0	0
GHCND:USC00417388	RAINBOW TX US	198.1	32.26667	-97.7	19870508	9999	9999	0	0	0
GHCND:USC00417388	RAINBOW TX US	198.1	32.26667	-97.7	19870509	9999	9999	114	0	0
GHCND:USC00417388	RAINBOW TX US	198.1	32.26667	-97.7	19870510	9999	9999	0	0	0
GHCND:USC00417388	RAINBOW TX US	198.1	32.26667	-97.7	19870511	9999	9999	0	0	0
GHCND:USC00417388	RAINBOW TX US	198.1	32.26667	-97.7	19870512	9999	9999	0	0	0
GHCND:USC00417388	RAINBOW TX US	198.1	32.26667	-97.7	19870513	9999	9999	0	0	0
GHCND:USC00417388	RAINBOW TX US	198.1	32.26667	-97.7	19870514	9999	9999	51	0	0
GHCND:USC00417388	RAINBOW TX US	198.1	32.26667	-97.7	19870515	9999	9999	0	0	0
GHCND:USC00417388	RAINBOW TX US	198.1	32.26667	-97.7	19870516	9999	9999	0	0	0
GHCND:USC00417388	RAINBOW TX US	198.1	32.26667	-97.7	19870517	9999	9999	0	0	0
GHCND:USC00417388	RAINBOW TX US	198.1	32.26667	-97.7	19870518	9999	9999	0	0	0
GHCND:USC00417388	RAINBOW TX US	198.1	32.26667	-97.7	19870519	9999	9999	0	0	0
GHCND:USC00417388	RAINBOW TX US	198.1	32.26667	-97.7	19870520	9999	9999	432	0	0
GHCND:USC00417388	RAINBOW TX US	198.1	32.26667	-97.7	19870521	9999	9999	0	0	0
GHCND:USC00417388	RAINBOW TX US	198.1	32.26667	-97.7	19870522	9999	9999	0	0	0
GHCND:USC00417388	RAINBOW TX US	198.1	32.26667	-97.7	19870523	9999	9999	330	0	0
GHCND:USC00417388	RAINBOW TX US	198.1	32.26667	-97.7	19870524	9999	9999	0	0	0
GHCND:USC00417388	RAINBOW TX US	198.1	32.26667	-97.7	19870525	9999	9999	0	0	0
GHCND:USC00417388	RAINBOW TX US	198.1	32.26667	-97.7	19870526	9999	9999	0	0	0
GHCND:USC00417388	RAINBOW TX US	198.1	32.26667	-97.7	19870527	9999	9999	0	0	0
GHCND:USC00417388	RAINBOW TX US	198.1	32.26667	-97.7	19870528	9999	9999	25	0	0

STATION	STATION_NAME	ELEVATION	LATITUDE	LONGITUDE	DATE	DAPR	MDPR	PRCP	SNOW	SNWD
GHCND:USC00417388	RAINBOW TX US	198.1	32.26667	-97.7	19870529	9999	9999	559	0	0
GHCND:USC00417388	RAINBOW TX US	198.1	32.26667	-97.7	19870530	9999	9999	0	0	0
GHCND:USC00417388	RAINBOW TX US	198.1	32.26667	-97.7	19870531	9999	9999	0	0	0
GHCND:USC00417388	RAINBOW TX US	198.1	32.26667	-97.7	19870601	9999	9999	0	0	0
GHCND:USC00417388	RAINBOW TX US	198.1	32.26667	-97.7	19870602	9999	9999	0	0	0
GHCND:USC00417388	RAINBOW TX US	198.1	32.26667	-97.7	19870603	9999	9999	38	0	0
GHCND:USC00417388	RAINBOW TX US	198.1	32.26667	-97.7	19870604	9999	9999	38	0	0
GHCND:USC00417388	RAINBOW TX US	198.1	32.26667	-97.7	19870605	9999	9999	0	0	0
GHCND:USC00417388	RAINBOW TX US	198.1	32.26667	-97.7	19870606	9999	9999	0	0	0
GHCND:USC00417388	RAINBOW TX US	198.1	32.26667	-97.7	19870607	9999	9999	0	0	0
GHCND:USC00417388	RAINBOW TX US	198.1	32.26667	-97.7	19870608	9999	9999	0	0	0
GHCND:USC00417388	RAINBOW TX US	198.1	32.26667	-97.7	19870609	9999	9999	38	0	0
GHCND:USC00417388	RAINBOW TX US	198.1	32.26667	-97.7	19870610	9999	9999	178	0	0
GHCND:USC00417388	RAINBOW TX US	198.1	32.26667	-97.7	19870611	9999	9999	406	0	0
GHCND:USC00417388	RAINBOW TX US	198.1	32.26667	-97.7	19870612	9999	9999	114	0	0
GHCND:USC00417388	RAINBOW TX US	198.1	32.26667	-97.7	19870613	9999	9999	229	0	0
GHCND:USC00417388	RAINBOW TX US	198.1	32.26667	-97.7	19870614	9999	9999	152	0	0
GHCND:USC00417388	RAINBOW TX US	198.1	32.26667	-97.7	19870615	9999	9999	0	0	0
GHCND:USC00417388	RAINBOW TX US	198.1	32.26667	-97.7	19870616	9999	9999	0	0	0
GHCND:USC00417388	RAINBOW TX US	198.1	32.26667	-97.7	19870617	9999	9999	0	0	0
GHCND:USC00417388	RAINBOW TX US	198.1	32.26667	-97.7	19870618	9999	9999	165	0	0
GHCND:USC00417388	RAINBOW TX US	198.1	32.26667	-97.7	19870619	9999	9999	0	0	0
GHCND:USC00417388	RAINBOW TX US	198.1	32.26667	-97.7	19870620	9999	9999	76	0	0
GHCND:USC00417388	RAINBOW TX US	198.1	32.26667	-97.7	19870621	9999	9999	0	0	0
GHCND:USC00417388	RAINBOW TX US	198.1	32.26667	-97.7	19870622	9999	9999	0	0	0
GHCND:USC00417388	RAINBOW TX US	198.1	32.26667	-97.7	19870623	9999	9999	0	0	0
GHCND:USC00417388	RAINBOW TX US	198.1	32.26667	-97.7	19870624	9999	9999	0	0	0
GHCND:USC00417388	RAINBOW TX US	198.1	32.26667	-97.7	19870625	9999	9999	0	0	0
GHCND:USC00417388	RAINBOW TX US	198.1	32.26667	-97.7	19870626	9999	9999	0	0	0
GHCND:USC00417388	RAINBOW TX US	198.1	32.26667	-97.7	19870627	9999	9999	0	0	0
GHCND:USC00417388	RAINBOW TX US	198.1	32.26667	-97.7	19870628	9999	9999	0	0	0
GHCND:USC00417388	RAINBOW TX US	198.1	32.26667	-97.7	19870629	9999	9999	0	0	0
GHCND:USC00417388	RAINBOW TX US	198.1	32.26667	-97.7	19870630	9999	9999	203	0	0
GHCND:USC00417388	RAINBOW TX US	198.1	32.26667	-97.7	19870701	9999	9999	0	0	0
GHCND:USC00417388	RAINBOW TX US	198.1	32.26667	-97.7	19870702	9999	9999	0	0	0
GHCND:USC00417388	RAINBOW TX US	198.1	32.26667	-97.7	19870703	9999	9999	0	0	0
GHCND:USC00417388	RAINBOW TX US	198.1	32.26667	-97.7	19870704	9999	9999	0	0	0
GHCND:USC00417388	RAINBOW TX US	198.1	32.26667	-97.7	19870705	9999	9999	0	0	0
GHCND:USC00417388	RAINBOW TX US	198.1	32.26667	-97.7	19870706	9999	9999	0	0	0
GHCND:USC00417388	RAINBOW TX US	198.1	32.26667	-97.7	19870707	9999	9999	0	0	0
GHCND:USC00417388	RAINBOW TX US	198.1	32.26667	-97.7	19870708	9999	9999	0	0	0





STATION	STATION_NAME	ELEVATION	LATITUDE	LONGITUDE	DATE	DAPR	MDPR	PRCP	SNOW	SNWD	
GHCND:USC00417388	RAINBOW TX US	198.1	32.26667	-97.7	19870819	9999	9999	0	0	0	
GHCND:USC00417388	RAINBOW TX US	198.1	32.26667	-97.7	19870820	9999	9999	0	0	0	
GHCND:USC00417388	RAINBOW TX US	198.1	32.26667	-97.7	19870821	9999	9999	0	0	0	
GHCND:USC00417388	RAINBOW TX US	198.1	32.26667	-97.7	19870822	9999	9999	0	0	0	
GHCND:USC00417388	RAINBOW TX US	198.1	32.26667	-97.7	19870823	9999	9999	0	0	0	
GHCND:USC00417388	RAINBOW TX US	198.1	32.26667	-97.7	19870824	9999	9999	102	0	0	
GHCND:USC00417388	RAINBOW TX US	198.1	32.26667	-97.7	19870825	9999	9999	64	0	0	
GHCND:USC00417388	RAINBOW TX US	198.1	32.26667	-97.7	19870826	9999	9999	0	0	0	
GHCND:USC00417388	RAINBOW TX US	198.1	32.26667	-97.7	19870827	9999	9999	0	0	0	
GHCND:USC00417388	RAINBOW TX US	198.1	32.26667	-97.7	19870828	9999	9999	0	0	0	
GHCND:USC00417388	RAINBOW TX US	198.1	32.26667	-97.7	19870829	9999	9999	0	0	0	
GHCND:USC00417388	RAINBOW TX US	198.1	32.26667	-97.7	19870830	9999	9999	0	0	0	
GHCND:USC00417388	RAINBOW TX US	198.1	32.26667	-97.7	19870831	9999	9999	0	0	0	
GHCND:USC00417388	RAINBOW TX US	198.1	32.26667	-97.7	19870901	9999	9999	0	0	0	
GHCND:USC00417388	RAINBOW TX US	198.1	32.26667	-97.7	19870902	9999	9999	0	0	0	
GHCND:USC00417388	RAINBOW TX US	198.1	32.26667	-97.7	19870903	9999	9999	0	0	0	
GHCND:USC00417388	RAINBOW TX US	198.1	32.26667	-97.7	19870904	9999	9999	0	0	0	
GHCND:USC00417388	RAINBOW TX US	198.1	32.26667	-97.7	19870905	9999	9999	0	0	0	
GHCND:USC00417388	RAINBOW TX US	198.1	32.26667	-97.7	19870906	9999	9999	0	0	0	
GHCND:USC00417388	RAINBOW TX US	198.1	32.26667	-97.7	19870907	9999	9999	0	0	0	
GHCND:USC00417388	RAINBOW TX US	198.1	32.26667	-97.7	19870908	9999	9999	0	0	0	
GHCND:USC00417388	RAINBOW TX US	198.1	32.26667	-97.7	19870909	9999	9999	0	0	0	
GHCND:USC00417388	RAINBOW TX US	198.1	32.26667	-97.7	19870910	9999	9999	0	0	0	
GHCND:USC00417388	RAINBOW TX US	198.1	32.26667	-97.7	19870911	9999	9999	0	0	0	
GHCND:USC00417388	RAINBOW TX US	198.1	32.26667	-97.7	19870912	9999	9999	0	0	0	
GHCND:USC00417388	RAINBOW TX US	198.1	32.26667	-97.7	19870913	9999	9999	279	0	0	
GHCND:USC00417388	RAINBOW TX US	198.1	32.26667	-97.7	19870914	9999	9999	0	0	0	
GHCND:USC00417388	RAINBOW TX US	198.1	32.26667	-97.7	19870915	9999	9999	0	0	0	
GHCND:USC00417388	RAINBOW TX US	198.1	32.26667	-97.7	19870916	9999	9999	0	0	0	
GHCND:USC00417388	RAINBOW TX US	198.1	32.26667	-97.7	19870917	9999	9999	0	0	0	
GHCND:USC00417388	RAINBOW TX US	198.1	32.26667	-97.7	19870918	9999	9999	38	0	0	
GHCND:USC00417388	RAINBOW TX US	198.1	32.26667	-97.7	19870919	9999	9999	0	0	0	
GHCND:USC00417388	RAINBOW TX US	198.1	32.26667	-97.7	19870920	9999	9999	0	0	0	
GHCND:USC00417388	RAINBOW TX US	198.1	32.26667	-97.7	19870921	9999	9999	0	0	0	
GHCND:USC00417388	RAINBOW TX US	198.1	32.26667	-97.7	19870922	9999	9999	0	0	0	
GHCND:USC00417388	RAINBOW TX US	198.1	32.26667	-97.7	19870923	9999	9999	0	0	0	
GHCND:USC00417388	RAINBOW TX US	198.1	32.26667	-97.7	19870924	9999	9999	0	0	0	
GHCND:USC00417388	RAINBOW TX US	198.1	32.26667	-97.7	19870925	9999	9999	0	0	0	
GHCND:USC00417388	RAINBOW TX US	198.1	32.26667	-97.7	19870926	9999	9999	0	0	0	
GHCND:USC00417388	RAINBOW TX US	198.1	32.26667	-97.7	19870927	9999	9999	0	0	0	
GHCND:USC00417388	RAINBOW TX US	198.1	32.26667	-97.7	19870928	9999	9999	0	0	0	



STATION	STATION_NAME	ELEVATION	LATITUDE	LONGITUDE	DATE	DAPR	MDPR	PRCP	SNOW	SNWD
GHCND:USC00417388	RAINBOW TX US	198.1	32.26667	-97.7	19871109	9999	9999	51	0	0
GHCND:USC00417388	RAINBOW TX US	198.1	32.26667	-97.7	19871110	9999	9999	0	0	0
GHCND:USC00417388	RAINBOW TX US	198.1	32.26667	-97.7	19871111	9999	9999	0	0	0
GHCND:USC00417388	RAINBOW TX US	198.1	32.26667	-97.7	19871112	9999	9999	0	0	0
GHCND:USC00417388	RAINBOW TX US	198.1	32.26667	-97.7	19871113	9999	9999	0	0	0
GHCND:USC00417388	RAINBOW TX US	198.1	32.26667	-97.7	19871114	9999	9999	0	0	0
GHCND:USC00417388	RAINBOW TX US	198.1	32.26667	-97.7	19871115	9999	9999	0	0	0
GHCND:USC00417388	RAINBOW TX US	198.1	32.26667	-97.7	19871116	9999	9999	229	0	0
GHCND:USC00417388	RAINBOW TX US	198.1	32.26667	-97.7	19871117	9999	9999	0	0	0
GHCND:USC00417388	RAINBOW TX US	198.1	32.26667	-97.7	19871118	9999	9999	0	0	0
GHCND:USC00417388	RAINBOW TX US	198.1	32.26667	-97.7	19871119	9999	9999	0	0	0
GHCND:USC00417388	RAINBOW TX US	198.1	32.26667	-97.7	19871120	9999	9999	0	0	0
GHCND:USC00417388	RAINBOW TX US	198.1	32.26667	-97.7	19871121	9999	9999	0	0	0
GHCND:USC00417388	RAINBOW TX US	198.1	32.26667	-97.7	19871122	9999	9999	0	0	0
GHCND:USC00417388	RAINBOW TX US	198.1	32.26667	-97.7	19871123	9999	9999	0	0	0
GHCND:USC00417388	RAINBOW TX US	198.1	32.26667	-97.7	19871124	9999	9999	0	0	0
GHCND:USC00417388	RAINBOW TX US	198.1	32.26667	-97.7	19871125	9999	9999	0	0	0
GHCND:USC00417388	RAINBOW TX US	198.1	32.26667	-97.7	19871126	9999	9999	0	0	0
GHCND:USC00417388	RAINBOW TX US	198.1	32.26667	-97.7	19871127	9999	9999	0	0	0
GHCND:USC00417388	RAINBOW TX US	198.1	32.26667	-97.7	19871128	9999	9999	0	0	0
GHCND:USC00417388	RAINBOW TX US	198.1	32.26667	-97.7	19871129	9999	9999	0	0	0
GHCND:USC00417388	RAINBOW TX US	198.1	32.26667	-97.7	19871130	9999	9999	0	0	0
GHCND:USC00417388	RAINBOW TX US	198.1	32.26667	-97.7	19871201	9999	9999	0	0	0
GHCND:USC00417388	RAINBOW TX US	198.1	32.26667	-97.7	19871202	9999	9999	0	0	0
GHCND:USC00417388	RAINBOW TX US	198.1	32.26667	-97.7	19871203	9999	9999	0	0	0
GHCND:USC00417388	RAINBOW TX US	198.1	32.26667	-97.7	19871204	9999	9999	0	0	0
GHCND:USC00417388	RAINBOW TX US	198.1	32.26667	-97.7	19871205	9999	9999	0	0	0
GHCND:USC00417388	RAINBOW TX US	198.1	32.26667	-97.7	19871206	9999	9999	0	0	0
GHCND:USC00417388	RAINBOW TX US	198.1	32.26667	-97.7	19871207	9999	9999	0	0	0
GHCND:USC00417388	RAINBOW TX US	198.1	32.26667	-97.7	19871208	9999	9999	0	0	0
GHCND:USC00417388	RAINBOW TX US	198.1	32.26667	-97.7	19871209	9999	9999	0	0	0
GHCND:USC00417388	RAINBOW TX US	198.1	32.26667	-97.7	19871210	9999	9999	0	0	0
GHCND:USC00417388	RAINBOW TX US	198.1	32.26667	-97.7	19871211	9999	9999	0	0	0
GHCND:USC00417388	RAINBOW TX US	198.1	32.26667	-97.7	19871212	9999	9999	0	0	0
GHCND:USC00417388	RAINBOW TX US	198.1	32.26667	-97.7	19871213	9999	9999	0	0	0
GHCND:USC00417388	RAINBOW TX US	198.1	32.26667	-97.7	19871214	9999	9999	0	0	0
GHCND:USC00417388	RAINBOW TX US	198.1	32.26667	-97.7	19871215	9999	9999	0	0	0
GHCND:USC00417388	RAINBOW TX US	198.1	32.26667	-97.7	19871216	9999	9999	0	0	0
GHCND:USC00417388	RAINBOW TX US	198.1	32.26667	-97.7	19871217	9999	9999	0	0	0
GHCND:USC00417388	RAINBOW TX US	198.1	32.26667	-97.7	19871218	9999	9999	0	0	0
GHCND:USC00417388	RAINBOW TX US	198.1	32.26667	-97.7	19871219	9999	9999	178	0	0

STATION	STATION_NAME	ELEVATION	LATITUDE	LONGITUDE	DATE	DAPR	MDPR	PRCP	SNOW	SNWD
GHCND:USC00417388	RAINBOW TX US	198.1	32.26667	-97.7	19871220	9999	9999	0	0	0
GHCND:USC00417388	RAINBOW TX US	198.1	32.26667	-97.7	19871221	9999	9999	0	0	0
GHCND:USC00417388	RAINBOW TX US	198.1	32.26667	-97.7	19871222	9999	9999	0	0	0
GHCND:USC00417388	RAINBOW TX US	198.1	32.26667	-97.7	19871223	9999	9999	0	0	0
GHCND:USC00417388	RAINBOW TX US	198.1	32.26667	-97.7	19871224	9999	9999	0	0	0
GHCND:USC00417388	RAINBOW TX US	198.1	32.26667	-97.7	19871225	9999	9999	25	0	0
GHCND:USC00417388	RAINBOW TX US	198.1	32.26667	-97.7	19871226	9999	9999	152	0	0
GHCND:USC00417388	RAINBOW TX US	198.1	32.26667	-97.7	19871227	9999	9999	0	0	0
GHCND:USC00417388	RAINBOW TX US	198.1	32.26667	-97.7	19871228	9999	9999	0	0	0
GHCND:USC00417388	RAINBOW TX US	198.1	32.26667	-97.7	19871229	9999	9999	0	0	0
GHCND:USC00417388	RAINBOW TX US	198.1	32.26667	-97.7	19871230	9999	9999	0	0	0
GHCND:USC00417388	RAINBOW TX US	198.1	32.26667	-97.7	19871231	9999	9999	0	0	0
GHCND:USC00417388	RAINBOW TX US	198.1	32.26667	-97.7	19880101	9999	9999	0	0	0
GHCND:USC00417388	RAINBOW TX US	198.1	32.26667	-97.7	19880102	9999	9999	0	0	0
GHCND:USC00417388	RAINBOW TX US	198.1	32.26667	-97.7	19880103	9999	9999	0	0	0
GHCND:USC00417388	RAINBOW TX US	198.1	32.26667	-97.7	19880104	9999	9999	0	0	0
GHCND:USC00417388	RAINBOW TX US	198.1	32.26667	-97.7	19880105	9999	9999	0	0	0
GHCND:USC00417388	RAINBOW TX US	198.1	32.26667	-97.7	19880106	9999	9999	0	0	0
GHCND:USC00417388	RAINBOW TX US	198.1	32.26667	-97.7	19880107	9999	9999	0	0	0
GHCND:USC00417388	RAINBOW TX US	198.1	32.26667	-97.7	19880108	9999	9999	0	0	0
GHCND:USC00417388	RAINBOW TX US	198.1	32.26667	-97.7	19880109	9999	9999	0	0	0
GHCND:USC00417388	RAINBOW TX US	198.1	32.26667	-97.7	19880110	9999	9999	0	0	0
GHCND:USC00417388	RAINBOW TX US	198.1	32.26667	-97.7	19880111	9999	9999	0	0	0
GHCND:USC00417388	RAINBOW TX US	198.1	32.26667	-97.7	19880112	9999	9999	0	0	0
GHCND:USC00417388	RAINBOW TX US	198.1	32.26667	-97.7	19880113	9999	9999	0	0	0
GHCND:USC00417388	RAINBOW TX US	198.1	32.26667	-97.7	19880114	9999	9999	0	0	0
GHCND:USC00417388	RAINBOW TX US	198.1	32.26667	-97.7	19880115	9999	9999	0	0	0
GHCND:USC00417388	RAINBOW TX US	198.1	32.26667	-97.7	19880116	9999	9999	0	0	0
GHCND:USC00417388	RAINBOW TX US	198.1	32.26667	-97.7	19880117	9999	9999	0	0	0
GHCND:USC00417388	RAINBOW TX US	198.1	32.26667	-97.7	19880118	9999	9999	0	0	0
GHCND:USC00417388	RAINBOW TX US	198.1	32.26667	-97.7	19880119	9999	9999	0	0	0
GHCND:USC00417388	RAINBOW TX US	198.1	32.26667	-97.7	19880120	9999	9999	0	0	0
GHCND:USC00417388	RAINBOW TX US	198.1	32.26667	-97.7	19880121	9999	9999	0	0	0
GHCND:USC00417388	RAINBOW TX US	198.1	32.26667	-97.7	19880122	9999	9999	0	0	0
GHCND:USC00417388	RAINBOW TX US	198.1	32.26667	-97.7	19880123	9999	9999	0	0	0
GHCND:USC00417388	RAINBOW TX US	198.1	32.26667	-97.7	19880124	9999	9999	0	0	0
GHCND:USC00417388	RAINBOW TX US	198.1	32.26667	-97.7	19880125	9999	9999	0	0	0
GHCND:USC00417388	RAINBOW TX US	198.1	32.26667	-97.7	19880126	9999	9999	0	0	0
GHCND:USC00417388	RAINBOW TX US	198.1	32.26667	-97.7	19880127	9999	9999	0	0	0
GHCND:USC00417388	RAINBOW TX US	198.1	32.26667	-97.7	19880128	9999	9999	0	0	0
GHCND:USC00417388	RAINBOW TX US	198.1	32.26667	-97.7	19880129	9999	9999	0	0	0



STATION	STATION_NAME	ELEVATION	LATITUDE	LONGITUDE	DATE	DAPR	MDPR	PRCP	SNOW	SNWD
GHCND:USC00417388	RAINBOW TX US	198.1	32.26667	-97.7	19880311	9999	9999	0	0	0
GHCND:USC00417388	RAINBOW TX US	198.1	32.26667	-97.7	19880312	9999	9999	0	0	0
GHCND:USC00417388	RAINBOW TX US	198.1	32.26667	-97.7	19880313	9999	9999	0	0	0
GHCND:USC00417388	RAINBOW TX US	198.1	32.26667	-97.7	19880314	9999	9999	0	0	0
GHCND:USC00417388	RAINBOW TX US	198.1	32.26667	-97.7	19880315	9999	9999	0	0	0
GHCND:USC00417388	RAINBOW TX US	198.1	32.26667	-97.7	19880316	9999	9999	0	0	0
GHCND:USC00417388	RAINBOW TX US	198.1	32.26667	-97.7	19880317	9999	9999	0	0	0
GHCND:USC00417388	RAINBOW TX US	198.1	32.26667	-97.7	19880318	9999	9999	97	0	0
GHCND:USC00417388	RAINBOW TX US	198.1	32.26667	-97.7	19880319	9999	9999	0	0	0
GHCND:USC00417388	RAINBOW TX US	198.1	32.26667	-97.7	19880320	9999	9999	0	0	0
GHCND:USC00417388	RAINBOW TX US	198.1	32.26667	-97.7	19880321	9999	9999	0	0	0
GHCND:USC00417388	RAINBOW TX US	198.1	32.26667	-97.7	19880322	9999	9999	0	0	0
GHCND:USC00417388	RAINBOW TX US	198.1	32.26667	-97.7	19880323	9999	9999	0	0	0
GHCND:USC00417388	RAINBOW TX US	198.1	32.26667	-97.7	19880324	9999	9999	0	0	0
GHCND:USC00417388	RAINBOW TX US	198.1	32.26667	-97.7	19880325	9999	9999	0	0	0
GHCND:USC00417388	RAINBOW TX US	198.1	32.26667	-97.7	19880326	9999	9999	0	0	0
GHCND:USC00417388	RAINBOW TX US	198.1	32.26667	-97.7	19880327	9999	9999	0	0	0
GHCND:USC00417388	RAINBOW TX US	198.1	32.26667	-97.7	19880328	9999	9999	0	0	0
GHCND:USC00417388	RAINBOW TX US	198.1	32.26667	-97.7	19880329	9999	9999	64	0	0
GHCND:USC00417388	RAINBOW TX US	198.1	32.26667	-97.7	19880330	9999	9999	0	0	0
GHCND:USC00417388	RAINBOW TX US	198.1	32.26667	-97.7	19880331	9999	9999	0	0	0
GHCND:USC00417388	RAINBOW TX US	198.1	32.26667	-97.7	19880401	9999	9999	38	0	0
GHCND:USC00417388	RAINBOW TX US	198.1	32.26667	-97.7	19880402	9999	9999	76	0	0
GHCND:USC00417388	RAINBOW TX US	198.1	32.26667	-97.7	19880403	9999	9999	0	0	0
GHCND:USC00417388	RAINBOW TX US	198.1	32.26667	-97.7	19880404	9999	9999	0	0	0
GHCND:USC00417388	RAINBOW TX US	198.1	32.26667	-97.7	19880405	9999	9999	0	0	0
GHCND:USC00417388	RAINBOW TX US	198.1	32.26667	-97.7	19880406	9999	9999	0	0	0
GHCND:USC00417388	RAINBOW TX US	198.1	32.26667	-97.7	19880407	9999	9999	0	0	0
GHCND:USC00417388	RAINBOW TX US	198.1	32.26667	-97.7	19880408	9999	9999	0	0	0
GHCND:USC00417388	RAINBOW TX US	198.1	32.26667	-97.7	19880409	9999	9999	0	0	0
GHCND:USC00417388	RAINBOW TX US	198.1	32.26667	-97.7	19880410	9999	9999	0	0	0
GHCND:USC00417388	RAINBOW TX US	198.1	32.26667	-97.7	19880411	9999	9999	0	0	0
GHCND:USC00417388	RAINBOW TX US	198.1	32.26667	-97.7	19880412	9999	9999	0	0	0
GHCND:USC00417388	RAINBOW TX US	198.1	32.26667	-97.7	19880413	9999	9999	0	0	0
GHCND:USC00417388	RAINBOW TX US	198.1	32.26667	-97.7	19880414	9999	9999	0	0	0
GHCND:USC00417388	RAINBOW TX US	198.1	32.26667	-97.7	19880415	9999	9999	0	0	0
GHCND:USC00417388	RAINBOW TX US	198.1	32.26667	-97.7	19880416	9999	9999	0	0	0
GHCND:USC00417388	RAINBOW TX US	198.1	32.26667	-97.7	19880417	9999	9999	152	0	0
GHCND:USC00417388	RAINBOW TX US	198.1	32.26667	-97.7	19880418	9999	9999	0	0	0
GHCND:USC00417388	RAINBOW TX US	198.1	32.26667	-97.7	19880419	9999	9999	0	0	0
GHCND:USC00417388	RAINBOW TX US	198.1	32.26667	-97.7	19880420	9999	9999	25	0	0

STATION	STATION_NAME	ELEVATION	LATITUDE	LONGITUDE	DATE	DAPR	MDPR	PRCP	SNOW	SNWD
GHCND:USC00417388	RAINBOW TX US	198.1	32.26667	-97.7	19880421	9999	9999	0	0	0
GHCND:USC00417388	RAINBOW TX US	198.1	32.26667	-97.7	19880422	9999	9999	0	0	0
GHCND:USC00417388	RAINBOW TX US	198.1	32.26667	-97.7	19880423	9999	9999	0	0	0
GHCND:USC00417388	RAINBOW TX US	198.1	32.26667	-97.7	19880424	9999	9999	0	0	0
GHCND:USC00417388	RAINBOW TX US	198.1	32.26667	-97.7	19880425	9999	9999	25	0	0
GHCND:USC00417388	RAINBOW TX US	198.1	32.26667	-97.7	19880426	9999	9999	0	0	0
GHCND:USC00417388	RAINBOW TX US	198.1	32.26667	-97.7	19880427	9999	9999	0	0	0
GHCND:USC00417388	RAINBOW TX US	198.1	32.26667	-97.7	19880428	9999	9999	0	0	0
GHCND:USC00417388	RAINBOW TX US	198.1	32.26667	-97.7	19880429	9999	9999	305	0	0
GHCND:USC00417388	RAINBOW TX US	198.1	32.26667	-97.7	19880430	9999	9999	0	0	0
GHCND:USC00417388	RAINBOW TX US	198.1	32.26667	-97.7	19880501	9999	9999	51	0	0
GHCND:USC00417388	RAINBOW TX US	198.1	32.26667	-97.7	19880502	9999	9999	0	0	0
GHCND:USC00417388	RAINBOW TX US	198.1	32.26667	-97.7	19880503	9999	9999	0	0	0
GHCND:USC00417388	RAINBOW TX US	198.1	32.26667	-97.7	19880504	9999	9999	0	0	0
GHCND:USC00417388	RAINBOW TX US	198.1	32.26667	-97.7	19880505	9999	9999	0	0	0
GHCND:USC00417388	RAINBOW TX US	198.1	32.26667	-97.7	19880506	9999	9999	0	0	0
GHCND:USC00417388	RAINBOW TX US	198.1	32.26667	-97.7	19880507	9999	9999	0	0	0
GHCND:USC00417388	RAINBOW TX US	198.1	32.26667	-97.7	19880508	9999	9999	152	0	0
GHCND:USC00417388	RAINBOW TX US	198.1	32.26667	-97.7	19880509	9999	9999	0	0	0
GHCND:USC00417388	RAINBOW TX US	198.1	32.26667	-97.7	19880510	9999	9999	0	0	0
GHCND:USC00417388	RAINBOW TX US	198.1	32.26667	-97.7	19880511	9999	9999	0	0	0
GHCND:USC00417388	RAINBOW TX US	198.1	32.26667	-97.7	19880512	9999	9999	0	0	0
GHCND:USC00417388	RAINBOW TX US	198.1	32.26667	-97.7	19880513	9999	9999	0	0	0
GHCND:USC00417388	RAINBOW TX US	198.1	32.26667	-97.7	19880514	9999	9999	0	0	0
GHCND:USC00417388	RAINBOW TX US	198.1	32.26667	-97.7	19880515	9999	9999	89	0	0
GHCND:USC00417388	RAINBOW TX US	198.1	32.26667	-97.7	19880516	9999	9999	0	0	0
GHCND:USC00417388	RAINBOW TX US	198.1	32.26667	-97.7	19880517	9999	9999	0	0	0
GHCND:USC00417388	RAINBOW TX US	198.1	32.26667	-97.7	19880518	9999	9999	0	0	0
GHCND:USC00417388	RAINBOW TX US	198.1	32.26667	-97.7	19880519	9999	9999	0	0	0
GHCND:USC00417388	RAINBOW TX US	198.1	32.26667	-97.7	19880520	9999	9999	0	0	0
GHCND:USC00417388	RAINBOW TX US	198.1	32.26667	-97.7	19880521	9999	9999	0	0	0
GHCND:USC00417388	RAINBOW TX US	198.1	32.26667	-97.7	19880522	9999	9999	124	0	0
GHCND:USC00417388	RAINBOW TX US	198.1	32.26667	-97.7	19880523	9999	9999	0	0	0
GHCND:USC00417388	RAINBOW TX US	198.1	32.26667	-97.7	19880524	9999	9999	0	0	0
GHCND:USC00417388	RAINBOW TX US	198.1	32.26667	-97.7	19880525	9999	9999	0	0	0
GHCND:USC00417388	RAINBOW TX US	198.1	32.26667	-97.7	19880526	9999	9999	0	0	0
GHCND:USC00417388	RAINBOW TX US	198.1	32.26667	-97.7	19880527	9999	9999	0	0	0
GHCND:USC00417388	RAINBOW TX US	198.1	32.26667	-97.7	19880528	9999	9999	0	0	0
GHCND:USC00417388	RAINBOW TX US	198.1	32.26667	-97.7	19880529	9999	9999	0	0	0
GHCND:USC00417388	RAINBOW TX US	198.1	32.26667	-97.7	19880530	9999	9999	254	0	0
GHCND:USC00417388	RAINBOW TX US	198.1	32.26667	-97.7	19880531	9999	9999	0	0	0

STATION	STATION_NAME	ELEVATION	LATITUDE	LONGITUDE	DATE	DAPR	MDPR	PRCP	SNOW	SNWD
GHCND:USC00417388	RAINBOW TX US	198.1	32.26667	-97.7	19880601	9999	9999	762	0	0
GHCND:USC00417388	RAINBOW TX US	198.1	32.26667	-97.7	19880602	9999	9999	305	0	0
GHCND:USC00417388	RAINBOW TX US	198.1	32.26667	-97.7	19880603	9999	9999	330	0	0
GHCND:USC00417388	RAINBOW TX US	198.1	32.26667	-97.7	19880604	9999	9999	102	0	0
GHCND:USC00417388	RAINBOW TX US	198.1	32.26667	-97.7	19880605	9999	9999	0	0	0
GHCND:USC00417388	RAINBOW TX US	198.1	32.26667	-97.7	19880606	9999	9999	0	0	0
GHCND:USC00417388	RAINBOW TX US	198.1	32.26667	-97.7	19880607	9999	9999	0	0	0
GHCND:USC00417388	RAINBOW TX US	198.1	32.26667	-97.7	19880608	9999	9999	0	0	0
GHCND:USC00417388	RAINBOW TX US	198.1	32.26667	-97.7	19880609	9999	9999	0	0	0
GHCND:USC00417388	RAINBOW TX US	198.1	32.26667	-97.7	19880610	9999	9999	0	0	0
GHCND:USC00417388	RAINBOW TX US	198.1	32.26667	-97.7	19880611	9999	9999	0	0	0
GHCND:USC00417388	RAINBOW TX US	198.1	32.26667	-97.7	19880612	9999	9999	0	0	0
GHCND:USC00417388	RAINBOW TX US	198.1	32.26667	-97.7	19880613	9999	9999	0	0	0
GHCND:USC00417388	RAINBOW TX US	198.1	32.26667	-97.7	19880614	9999	9999	0	0	0
GHCND:USC00417388	RAINBOW TX US	198.1	32.26667	-97.7	19880615	9999	9999	0	0	0
GHCND:USC00417388	RAINBOW TX US	198.1	32.26667	-97.7	19880616	9999	9999	0	0	0
GHCND:USC00417388	RAINBOW TX US	198.1	32.26667	-97.7	19880617	9999	9999	0	0	0
GHCND:USC00417388	RAINBOW TX US	198.1	32.26667	-97.7	19880618	9999	9999	0	0	0
GHCND:USC00417388	RAINBOW TX US	198.1	32.26667	-97.7	19880619	9999	9999	0	0	0
GHCND:USC00417388	RAINBOW TX US	198.1	32.26667	-97.7	19880620	9999	9999	0	0	0
GHCND:USC00417388	RAINBOW TX US	198.1	32.26667	-97.7	19880621	9999	9999	0	0	0
GHCND:USC00417388	RAINBOW TX US	198.1	32.26667	-97.7	19880622	9999	9999	0	0	0
GHCND:USC00417388	RAINBOW TX US	198.1	32.26667	-97.7	19880623	9999	9999	0	0	0
GHCND:USC00417388	RAINBOW TX US	198.1	32.26667	-97.7	19880624	9999	9999	0	0	0
GHCND:USC00417388	RAINBOW TX US	198.1	32.26667	-97.7	19880625	9999	9999	0	0	0
GHCND:USC00417388	RAINBOW TX US	198.1	32.26667	-97.7	19880626	9999	9999	38	0	0
GHCND:USC00417388	RAINBOW TX US	198.1	32.26667	-97.7	19880627	9999	9999	0	0	0
GHCND:USC00417388	RAINBOW TX US	198.1	32.26667	-97.7	19880628	9999	9999	114	0	0
GHCND:USC00417388	RAINBOW TX US	198.1	32.26667	-97.7	19880629	9999	9999	0	0	0
GHCND:USC00417388	RAINBOW TX US	198.1	32.26667	-97.7	19880630	9999	9999	0	0	0
GHCND:USC00417388	RAINBOW TX US	198.1	32.26667	-97.7	19880701	9999	9999	254	0	0
GHCND:USC00417388	RAINBOW TX US	198.1	32.26667	-97.7	19880702	9999	9999	381	0	0
GHCND:USC00417388	RAINBOW TX US	198.1	32.26667	-97.7	19880703	9999	9999	152	0	0
GHCND:USC00417388	RAINBOW TX US	198.1	32.26667	-97.7	19880704	9999	9999	0	0	0
GHCND:USC00417388	RAINBOW TX US	198.1	32.26667	-97.7	19880705	9999	9999	0	0	0
GHCND:USC00417388	RAINBOW TX US	198.1	32.26667	-97.7	19880706	9999	9999	0	0	0
GHCND:USC00417388	RAINBOW TX US	198.1	32.26667	-97.7	19880707	9999	9999	0	0	0
GHCND:USC00417388	RAINBOW TX US	198.1	32.26667	-97.7	19880708	9999	9999	0	0	0
GHCND:USC00417388	RAINBOW TX US	198.1	32.26667	-97.7	19880709	9999	9999	0	0	0
GHCND:USC00417388	RAINBOW TX US	198.1	32.26667	-97.7	19880710	9999	9999	0	0	0
GHCND:USC00417388	RAINBOW TX US	198.1	32.26667	-97.7	19880711	9999	9999	0	0	0



STATION	STATION_NAME	ELEVATION	LATITUDE	LONGITUDE	DATE	DAPR	MDPR	PRCP	SNOW	SNWD
GHCND:USC00417388	RAINBOW TX US	198.1	32.26667	-97.7	19880712	9999	9999	127	0	0
GHCND:USC00417388	RAINBOW TX US	198.1	32.26667	-97.7	19880713	9999	9999	0	0	0
GHCND:USC00417388	RAINBOW TX US	198.1	32.26667	-97.7	19880714	9999	9999	0	0	0
GHCND:USC00417388	RAINBOW TX US	198.1	32.26667	-97.7	19880715	9999	9999	114	0	0
GHCND:USC00417388	RAINBOW TX US	198.1	32.26667	-97.7	19880716	9999	9999	0	0	0
GHCND:USC00417388	RAINBOW TX US	198.1	32.26667	-97.7	19880717	9999	9999	0	0	0
GHCND:USC00417388	RAINBOW TX US	198.1	32.26667	-97.7	19880718	9999	9999	0	0	0
GHCND:USC00417388	RAINBOW TX US	198.1	32.26667	-97.7	19880719	9999	9999	0	0	0
GHCND:USC00417388	RAINBOW TX US	198.1	32.26667	-97.7	19880720	9999	9999	0	0	0
GHCND:USC00417388	RAINBOW TX US	198.1	32.26667	-97.7	19880721	9999	9999	0	0	0
GHCND:USC00417388	RAINBOW TX US	198.1	32.26667	-97.7	19880722	9999	9999	0	0	0
GHCND:USC00417388	RAINBOW TX US	198.1	32.26667	-97.7	19880723	9999	9999	0	0	0
GHCND:USC00417388	RAINBOW TX US	198.1	32.26667	-97.7	19880724	9999	9999	0	0	0
GHCND:USC00417388	RAINBOW TX US	198.1	32.26667	-97.7	19880725	9999	9999	0	0	0
GHCND:USC00417388	RAINBOW TX US	198.1	32.26667	-97.7	19880726	9999	9999	0	0	0
GHCND:USC00417388	RAINBOW TX US	198.1	32.26667	-97.7	19880727	9999	9999	0	0	0
GHCND:USC00417388	RAINBOW TX US	198.1	32.26667	-97.7	19880728	9999	9999	0	0	0
GHCND:USC00417388	RAINBOW TX US	198.1	32.26667	-97.7	19880729	9999	9999	0	0	0
GHCND:USC00417388	RAINBOW TX US	198.1	32.26667	-97.7	19880730	9999	9999	0	0	0
GHCND:USC00417388	RAINBOW TX US	198.1	32.26667	-97.7	19880731	9999	9999	0	0	0
GHCND:USC00417388	RAINBOW TX US	198.1	32.26667	-97.7	19880801	9999	9999	0	0	0
GHCND:USC00417388	RAINBOW TX US	198.1	32.26667	-97.7	19880802	9999	9999	0	0	0
GHCND:USC00417388	RAINBOW TX US	198.1	32.26667	-97.7	19880803	9999	9999	102	0	0
GHCND:USC00417388	RAINBOW TX US	198.1	32.26667	-97.7	19880804	9999	9999	0	0	0
GHCND:USC00417388	RAINBOW TX US	198.1	32.26667	-97.7	19880805	9999	9999	0	0	0
GHCND:USC00417388	RAINBOW TX US	198.1	32.26667	-97.7	19880806	9999	9999	0	0	0
GHCND:USC00417388	RAINBOW TX US	198.1	32.26667	-97.7	19880807	9999	9999	0	0	0
GHCND:USC00417388	RAINBOW TX US	198.1	32.26667	-97.7	19880808	9999	9999	0	0	0
GHCND:USC00417388	RAINBOW TX US	198.1	32.26667	-97.7	19880809	9999	9999	0	0	0
GHCND:USC00417388	RAINBOW TX US	198.1	32.26667	-97.7	19880810	9999	9999	0	0	0
GHCND:USC00417388	RAINBOW TX US	198.1	32.26667	-97.7	19880811	9999	9999	0	0	0
GHCND:USC00417388	RAINBOW TX US	198.1	32.26667	-97.7	19880812	9999	9999	318	0	0
GHCND:USC00417388	RAINBOW TX US	198.1	32.26667	-97.7	19880813	9999	9999	0	0	0
GHCND:USC00417388	RAINBOW TX US	198.1	32.26667	-97.7	19880814	9999	9999	0	0	0
GHCND:USC00417388	RAINBOW TX US	198.1	32.26667	-97.7	19880815	9999	9999	0	0	0
GHCND:USC00417388	RAINBOW TX US	198.1	32.26667	-97.7	19880816	9999	9999	0	0	0
GHCND:USC00417388	RAINBOW TX US	198.1	32.26667	-97.7	19880817	9999	9999	0	0	0
GHCND:USC00417388	RAINBOW TX US	198.1	32.26667	-97.7	19880818	9999	9999	0	0	0
GHCND:USC00417388	RAINBOW TX US	198.1	32.26667	-97.7	19880819	9999	9999	0	0	0
GHCND:USC00417388	RAINBOW TX US	198.1	32.26667	-97.7	19880820	9999	9999	0	0	0
GHCND:USC00417388	RAINBOW TX US	198.1	32.26667	-97.7	19880821	9999	9999	0	0	0

STATION	STATION_NAME	ELEVATION	LATITUDE	LONGITUDE	DATE	DAPR	MDPR	PRCP	SNOW	SNWD	
GHCND:USC00417388	RAINBOW TX US	198.1	32.26667	-97.7	19880822	9999	9999	0	0	0	
GHCND:USC00417388	RAINBOW TX US	198.1	32.26667	-97.7	19880823	9999	9999	0	0	0	
GHCND:USC00417388	RAINBOW TX US	198.1	32.26667	-97.7	19880824	9999	9999	0	0	0	
GHCND:USC00417388	RAINBOW TX US	198.1	32.26667	-97.7	19880825	9999	9999	0	0	0	
GHCND:USC00417388	RAINBOW TX US	198.1	32.26667	-97.7	19880826	9999	9999	0	0	0	
GHCND:USC00417388	RAINBOW TX US	198.1	32.26667	-97.7	19880827	9999	9999	0	0	0	
GHCND:USC00417388	RAINBOW TX US	198.1	32.26667	-97.7	19880828	9999	9999	0	0	0	
GHCND:USC00417388	RAINBOW TX US	198.1	32.26667	-97.7	19880829	9999	9999	0	0	0	
GHCND:USC00417388	RAINBOW TX US	198.1	32.26667	-97.7	19880830	9999	9999	0	0	0	
GHCND:USC00417388	RAINBOW TX US	198.1	32.26667	-97.7	19880831	9999	9999	0	0	0	
GHCND:USC00417388	RAINBOW TX US	198.1	32.26667	-97.7	19880901	9999	9999	0	0	0	
GHCND:USC00417388	RAINBOW TX US	198.1	32.26667	-97.7	19880902	9999	9999	0	0	0	
GHCND:USC00417388	RAINBOW TX US	198.1	32.26667	-97.7	19880903	9999	9999	0	0	0	
GHCND:USC00417388	RAINBOW TX US	198.1	32.26667	-97.7	19880904	9999	9999	51	0	0	
GHCND:USC00417388	RAINBOW TX US	198.1	32.26667	-97.7	19880905	9999	9999	0	0	0	
GHCND:USC00417388	RAINBOW TX US	198.1	32.26667	-97.7	19880906	9999	9999	0	0	0	
GHCND:USC00417388	RAINBOW TX US	198.1	32.26667	-97.7	19880907	9999	9999	0	0	0	
GHCND:USC00417388	RAINBOW TX US	198.1	32.26667	-97.7	19880908	9999	9999	0	0	0	
GHCND:USC00417388	RAINBOW TX US	198.1	32.26667	-97.7	19880909	9999	9999	0	0	0	
GHCND:USC00417388	RAINBOW TX US	198.1	32.26667	-97.7	19880910	9999	9999	0	0	0	
GHCND:USC00417388	RAINBOW TX US	198.1	32.26667	-97.7	19880911	9999	9999	0	0	0	
GHCND:USC00417388	RAINBOW TX US	198.1	32.26667	-97.7	19880912	9999	9999	0	0	0	
GHCND:USC00417388	RAINBOW TX US	198.1	32.26667	-97.7	19880913	9999	9999	0	0	0	
GHCND:USC00417388	RAINBOW TX US	198.1	32.26667	-97.7	19880914	9999	9999	0	0	0	
GHCND:USC00417388	RAINBOW TX US	198.1	32.26667	-97.7	19880915	9999	9999	64	0	0	
GHCND:USC00417388	RAINBOW TX US	198.1	32.26667	-97.7	19880916	9999	9999	0	0	0	
GHCND:USC00417388	RAINBOW TX US	198.1	32.26667	-97.7	19880917	9999	9999	0	0	0	
GHCND:USC00417388	RAINBOW TX US	198.1	32.26667	-97.7	19880918	9999	9999	0	0	0	
GHCND:USC00417388	RAINBOW TX US	198.1	32.26667	-97.7	19880919	9999	9999	0	0	0	
GHCND:USC00417388	RAINBOW TX US	198.1	32.26667	-97.7	19880920	9999	9999	0	0	0	
GHCND:USC00417388	RAINBOW TX US	198.1	32.26667	-97.7	19880921	9999	9999	0	0	0	
GHCND:USC00417388	RAINBOW TX US	198.1	32.26667	-97.7	19880922	9999	9999	0	0	0	
GHCND:USC00417388	RAINBOW TX US	198.1	32.26667	-97.7	19880923	9999	9999	0	0	0	
GHCND:USC00417388	RAINBOW TX US	198.1	32.26667	-97.7	19880924	9999	9999	0	0	0	
GHCND:USC00417388	RAINBOW TX US	198.1	32.26667	-97.7	19880925	9999	9999	0	0	0	
GHCND:USC00417388	RAINBOW TX US	198.1	32.26667	-97.7	19880926	9999	9999	0	0	0	
GHCND:USC00417388	RAINBOW TX US	198.1	32.26667	-97.7	19880927	9999	9999	0	0	0	
GHCND:USC00417388	RAINBOW TX US	198.1	32.26667	-97.7	19880928	9999	9999	0	0	0	
GHCND:USC00417388	RAINBOW TX US	198.1	32.26667	-97.7	19880929	9999	9999	635	0	0	
GHCND:USC00417388	RAINBOW TX US	198.1	32.26667	-97.7	19880930	9999	9999	533	0	0	
GHCND:USC00417388	RAINBOW TX US	198.1	32.26667	-97.7	19881001	9999	9999	0	0	0	



STATION	STATION_NAME	ELEVATION	LATITUDE	LONGITUDE	DATE	DAPR	MDPR	PRCP	SNOW	SNWD	
GHCND:USC00417388	RAINBOW TX US	198.1	32.26667	-97.7	19881112	9999	9999	0	0	0	
GHCND:USC00417388	RAINBOW TX US	198.1	32.26667	-97.7	19881113	9999	9999	0	0	0	
GHCND:USC00417388	RAINBOW TX US	198.1	32.26667	-97.7	19881114	9999	9999	0	0	0	
GHCND:USC00417388	RAINBOW TX US	198.1	32.26667	-97.7	19881115	9999	9999	0	0	0	
GHCND:USC00417388	RAINBOW TX US	198.1	32.26667	-97.7	19881116	9999	9999	0	0	0	
GHCND:USC00417388	RAINBOW TX US	198.1	32.26667	-97.7	19881117	9999	9999	0	0	0	
GHCND:USC00417388	RAINBOW TX US	198.1	32.26667	-97.7	19881118	9999	9999	0	0	0	
GHCND:USC00417388	RAINBOW TX US	198.1	32.26667	-97.7	19881119	9999	9999	0	0	0	
GHCND:USC00417388	RAINBOW TX US	198.1	32.26667	-97.7	19881120	9999	9999	330	0	0	
GHCND:USC00417388	RAINBOW TX US	198.1	32.26667	-97.7	19881121	9999	9999	0	0	0	
GHCND:USC00417388	RAINBOW TX US	198.1	32.26667	-97.7	19881122	9999	9999	0	0	0	
GHCND:USC00417388	RAINBOW TX US	198.1	32.26667	-97.7	19881123	9999	9999	0	0	0	
GHCND:USC00417388	RAINBOW TX US	198.1	32.26667	-97.7	19881124	9999	9999	0	0	0	
GHCND:USC00417388	RAINBOW TX US	198.1	32.26667	-97.7	19881125	9999	9999	0	0	0	
GHCND:USC00417388	RAINBOW TX US	198.1	32.26667	-97.7	19881126	9999	9999	46	0	0	
GHCND:USC00417388	RAINBOW TX US	198.1	32.26667	-97.7	19881127	9999	9999	0	0	0	
GHCND:USC00417388	RAINBOW TX US	198.1	32.26667	-97.7	19881128	9999	9999	0	0	0	
GHCND:USC00417388	RAINBOW TX US	198.1	32.26667	-97.7	19881129	9999	9999	0	0	0	
GHCND:USC00417388	RAINBOW TX US	198.1	32.26667	-97.7	19881130	9999	9999	0	0	0	
GHCND:USC00417388	RAINBOW TX US	198.1	32.26667	-97.7	19881201	9999	9999	0	0	0	
GHCND:USC00417388	RAINBOW TX US	198.1	32.26667	-97.7	19881202	9999	9999	0	0	0	
GHCND:USC00417388	RAINBOW TX US	198.1	32.26667	-97.7	19881203	9999	9999	0	0	0	
GHCND:USC00417388	RAINBOW TX US	198.1	32.26667	-97.7	19881204	9999	9999	8	0	0	
GHCND:USC00417388	RAINBOW TX US	198.1	32.26667	-97.7	19881205	9999	9999	0	0	0	
GHCND:USC00417388	RAINBOW TX US	198.1	32.26667	-97.7	19881206	9999	9999	0	0	0	
GHCND:USC00417388	RAINBOW TX US	198.1	32.26667	-97.7	19881207	9999	9999	0	0	0	
GHCND:USC00417388	RAINBOW TX US	198.1	32.26667	-97.7	19881208	9999	9999	0	0	0	
GHCND:USC00417388	RAINBOW TX US	198.1	32.26667	-97.7	19881209	9999	9999	0	0	0	
GHCND:USC00417388	RAINBOW TX US	198.1	32.26667	-97.7	19881210	9999	9999	8	0	0	
GHCND:USC00417388	RAINBOW TX US	198.1	32.26667	-97.7	19881211	9999	9999	254	0	0	
GHCND:USC00417388	RAINBOW TX US	198.1	32.26667	-97.7	19881212	9999	9999	0	0	0	
GHCND:USC00417388	RAINBOW TX US	198.1	32.26667	-97.7	19881213	9999	9999	0	0	0	
GHCND:USC00417388	RAINBOW TX US	198.1	32.26667	-97.7	19881214	9999	9999	0	0	0	
GHCND:USC00417388	RAINBOW TX US	198.1	32.26667	-97.7	19881215	9999	9999	0	0	0	
GHCND:USC00417388	RAINBOW TX US	198.1	32.26667	-97.7	19881216	9999	9999	0	0	0	
GHCND:USC00417388	RAINBOW TX US	198.1	32.26667	-97.7	19881217	9999	9999	0	0	0	
GHCND:USC00417388	RAINBOW TX US	198.1	32.26667	-97.7	19881218	9999	9999	0	0	0	
GHCND:USC00417388	RAINBOW TX US	198.1	32.26667	-97.7	19881219	9999	9999	0	0	0	
GHCND:USC00417388	RAINBOW TX US	198.1	32.26667	-97.7	19881220	9999	9999	0	0	0	
GHCND:USC00417388	RAINBOW TX US	198.1	32.26667	-97.7	19881221	9999	9999	0	0	0	
GHCND:USC00417388	RAINBOW TX US	198.1	32.26667	-97.7	19881222	9999	9999	102	0	0	

STATION	STATION_NAME	ELEVATION	LATITUDE	LONGITUDE	DATE	DAPR	MDPR	PRCP	SNOW	SNWD	
GHCND:USC00417388	RAINBOW TX US	198.1	32.26667	-97.7	19881223	9999	9999	0	0	0	
GHCND:USC00417388	RAINBOW TX US	198.1	32.26667	-97.7	19881224	9999	9999	0	0	0	
GHCND:USC00417388	RAINBOW TX US	198.1	32.26667	-97.7	19881225	9999	9999	0	0	0	
GHCND:USC00417388	RAINBOW TX US	198.1	32.26667	-97.7	19881226	9999	9999	0	0	0	
GHCND:USC00417388	RAINBOW TX US	198.1	32.26667	-97.7	19881227	9999	9999	51	0	0	
GHCND:USC00417388	RAINBOW TX US	198.1	32.26667	-97.7	19881228	9999	9999	0	0	0	
GHCND:USC00417388	RAINBOW TX US	198.1	32.26667	-97.7	19881229	9999	9999	51	0	0	
GHCND:USC00417388	RAINBOW TX US	198.1	32.26667	-97.7	19881230	9999	9999	0	0	0	
GHCND:USC00417388	RAINBOW TX US	198.1	32.26667	-97.7	19881231	9999	9999	51	0	0	
GHCND:USC00417388	RAINBOW TX US	198.1	32.26667	-97.7	19890101	9999	9999	0	0	0	
GHCND:USC00417388	RAINBOW TX US	198.1	32.26667	-97.7	19890102	9999	9999	0	0	0	
GHCND:USC00417388	RAINBOW TX US	198.1	32.26667	-97.7	19890103	9999	9999	0	0	0	
GHCND:USC00417388	RAINBOW TX US	198.1	32.26667	-97.7	19890104	9999	9999	0	0	0	
GHCND:USC00417388	RAINBOW TX US	198.1	32.26667	-97.7	19890105	9999	9999	0	0	0	
GHCND:USC00417388	RAINBOW TX US	198.1	32.26667	-97.7	19890106	9999	9999	0	0	0	
GHCND:USC00417388	RAINBOW TX US	198.1	32.26667	-97.7	19890107	9999	9999	0	0	0	
GHCND:USC00417388	RAINBOW TX US	198.1	32.26667	-97.7	19890108	9999	9999	0	0	0	
GHCND:USC00417388	RAINBOW TX US	198.1	32.26667	-97.7	19890109	9999	9999	0	0	0	
GHCND:USC00417388	RAINBOW TX US	198.1	32.26667	-97.7	19890110	9999	9999	0	0	0	
GHCND:USC00417388	RAINBOW TX US	198.1	32.26667	-97.7	19890111	9999	9999	0	0	0	
GHCND:USC00417388	RAINBOW TX US	198.1	32.26667	-97.7	19890112	9999	9999	0	0	0	
GHCND:USC00417388	RAINBOW TX US	198.1	32.26667	-97.7	19890113	9999	9999	9999	0	0	
GHCND:USC00417388	RAINBOW TX US	198.1	32.26667	-97.7	19890114	9999	9999	9999	0	0	
GHCND:USC00417388	RAINBOW TX US	198.1	32.26667	-97.7	19890115	9999	9999	0	0	0	
GHCND:USC00417388	RAINBOW TX US	198.1	32.26667	-97.7	19890116	9999	9999	0	0	0	
GHCND:USC00417388	RAINBOW TX US	198.1	32.26667	-97.7	19890117	9999	9999	0	0	0	
GHCND:USC00417388	RAINBOW TX US	198.1	32.26667	-97.7	19890118	9999	9999	0	0	0	
GHCND:USC00417388	RAINBOW TX US	198.1	32.26667	-97.7	19890119	9999	9999	0	0	0	
GHCND:USC00417388	RAINBOW TX US	198.1	32.26667	-97.7	19890120	9999	9999	0	0	0	
GHCND:USC00417388	RAINBOW TX US	198.1	32.26667	-97.7	19890121	9999	9999	0	0	0	
GHCND:USC00417388	RAINBOW TX US	198.1	32.26667	-97.7	19890122	9999	9999	0	0	0	
GHCND:USC00417388	RAINBOW TX US	198.1	32.26667	-97.7	19890123	9999	9999	0	0	0	
GHCND:USC00417388	RAINBOW TX US	198.1	32.26667	-97.7	19890124	9999	9999	0	0	0	
GHCND:USC00417388	RAINBOW TX US	198.1	32.26667	-97.7	19890125	9999	9999	76	0	0	
GHCND:USC00417388	RAINBOW TX US	198.1	32.26667	-97.7	19890126	9999	9999	51	0	0	
GHCND:USC00417388	RAINBOW TX US	198.1	32.26667	-97.7	19890127	9999	9999	0	0	0	
GHCND:USC00417388	RAINBOW TX US	198.1	32.26667	-97.7	19890128	9999	9999	381	0	0	
GHCND:USC00417388	RAINBOW TX US	198.1	32.26667	-97.7	19890129	9999	9999	0	0	0	
GHCND:USC00417388	RAINBOW TX US	198.1	32.26667	-97.7	19890130	9999	9999	0	0	0	
GHCND:USC00417388	RAINBOW TX US	198.1	32.26667	-97.7	19890131	9999	9999	0	0	0	
GHCND:USC00417388	RAINBOW TX US	197.5	32.26667	-97.7	19890201	9999	9999	0	0	0	

STATION	STATION_NAME	ELEVATION	LATITUDE	LONGITUDE	DATE	DAPR	MDPR	PRCP	SNOW	SNWD
GHCND:USC00417388	RAINBOW TX US	197.5	32.26667	-97.7	19890202	9999	9999	0	0	0
GHCND:USC00417388	RAINBOW TX US	197.5	32.26667	-97.7	19890203	9999	9999	152	9999	9999
GHCND:USC00417388	RAINBOW TX US	197.5	32.26667	-97.7	19890204	9999	9999	0	0	9999
GHCND:USC00417388	RAINBOW TX US	197.5	32.26667	-97.7	19890205	9999	9999	0	0	9999
GHCND:USC00417388	RAINBOW TX US	197.5	32.26667	-97.7	19890206	9999	9999	0	0	0
GHCND:USC00417388	RAINBOW TX US	197.5	32.26667	-97.7	19890207	9999	9999	0	0	0
GHCND:USC00417388	RAINBOW TX US	197.5	32.26667	-97.7	19890208	9999	9999	0	0	0
GHCND:USC00417388	RAINBOW TX US	197.5	32.26667	-97.7	19890209	9999	9999	0	0	0
GHCND:USC00417388	RAINBOW TX US	197.5	32.26667	-97.7	19890210	9999	9999	0	0	0
GHCND:USC00417388	RAINBOW TX US	197.5	32.26667	-97.7	19890211	9999	9999	0	0	0
GHCND:USC00417388	RAINBOW TX US	197.5	32.26667	-97.7	19890212	9999	9999	5	0	0
GHCND:USC00417388	RAINBOW TX US	197.5	32.26667	-97.7	19890213	9999	9999	25	0	0
GHCND:USC00417388	RAINBOW TX US	197.5	32.26667	-97.7	19890214	9999	9999	0	0	0
GHCND:USC00417388	RAINBOW TX US	197.5	32.26667	-97.7	19890215	9999	9999	0	0	0
GHCND:USC00417388	RAINBOW TX US	197.5	32.26667	-97.7	19890216	9999	9999	51	0	0
GHCND:USC00417388	RAINBOW TX US	197.5	32.26667	-97.7	19890217	9999	9999	279	0	0
GHCND:USC00417388	RAINBOW TX US	197.5	32.26667	-97.7	19890218	9999	9999	254	0	0
GHCND:USC00417388	RAINBOW TX US	197.5	32.26667	-97.7	19890219	9999	9999	0	0	0
GHCND:USC00417388	RAINBOW TX US	197.5	32.26667	-97.7	19890220	9999	9999	0	0	0
GHCND:USC00417388	RAINBOW TX US	197.5	32.26667	-97.7	19890221	9999	9999	0	0	0
GHCND:USC00417388	RAINBOW TX US	197.5	32.26667	-97.7	19890222	9999	9999	0	0	0
GHCND:USC00417388	RAINBOW TX US	197.5	32.26667	-97.7	19890223	9999	9999	0	0	0
GHCND:USC00417388	RAINBOW TX US	197.5	32.26667	-97.7	19890224	9999	9999	0	0	0
GHCND:USC00417388	RAINBOW TX US	197.5	32.26667	-97.7	19890225	9999	9999	0	0	0
GHCND:USC00417388	RAINBOW TX US	197.5	32.26667	-97.7	19890226	9999	9999	0	0	0
GHCND:USC00417388	RAINBOW TX US	197.5	32.26667	-97.7	19890227	9999	9999	0	0	0
GHCND:USC00417388	RAINBOW TX US	197.5	32.26667	-97.7	19890228	9999	9999	0	0	0
GHCND:USC00417388	RAINBOW TX US	197.5	32.26667	-97.7	19890301	9999	9999	0	0	0
GHCND:USC00417388	RAINBOW TX US	197.5	32.26667	-97.7	19890302	9999	9999	0	0	0
GHCND:USC00417388	RAINBOW TX US	197.5	32.26667	-97.7	19890303	9999	9999	0	0	0
GHCND:USC00417388	RAINBOW TX US	197.5	32.26667	-97.7	19890304	9999	9999	0	0	0
GHCND:USC00417388	RAINBOW TX US	197.5	32.26667	-97.7	19890305	9999	9999	102	0	0
GHCND:USC00417388	RAINBOW TX US	197.5	32.26667	-97.7	19890306	9999	9999	0	0	0
GHCND:USC00417388	RAINBOW TX US	197.5	32.26667	-97.7	19890307	9999	9999	0	0	0
GHCND:USC00417388	RAINBOW TX US	197.5	32.26667	-97.7	19890308	9999	9999	0	0	0
GHCND:USC00417388	RAINBOW TX US	197.5	32.26667	-97.7	19890309	9999	9999	0	0	0
GHCND:USC00417388	RAINBOW TX US	197.5	32.26667	-97.7	19890310	9999	9999	0	0	0
GHCND:USC00417388	RAINBOW TX US	197.5	32.26667	-97.7	19890311	9999	9999	0	0	0
GHCND:USC00417388	RAINBOW TX US	197.5	32.26667	-97.7	19890312	9999	9999	0	0	0
GHCND:USC00417388	RAINBOW TX US	197.5	32.26667	-97.7	19890313	9999	9999	0	0	0
GHCND:USC00417388	RAINBOW TX US	197.5	32.26667	-97.7	19890314	9999	9999	0	0	0

STATION	STATION_NAME	ELEVATION	LATITUDE	LONGITUDE	DATE	DAPR	MDPR	PRCP	SNOW	SNWD	
GHCND:USC00417388	RAINBOW TX US	197.5	32.26667	-97.7	19890315	9999	9999	0	0	0	
GHCND:USC00417388	RAINBOW TX US	197.5	32.26667	-97.7	19890316	9999	9999	0	0	0	
GHCND:USC00417388	RAINBOW TX US	197.5	32.26667	-97.7	19890317	9999	9999	0	0	0	
GHCND:USC00417388	RAINBOW TX US	197.5	32.26667	-97.7	19890318	9999	9999	0	0	0	
GHCND:USC00417388	RAINBOW TX US	197.5	32.26667	-97.7	19890319	9999	9999	0	0	0	
GHCND:USC00417388	RAINBOW TX US	197.5	32.26667	-97.7	19890320	9999	9999	0	0	0	
GHCND:USC00417388	RAINBOW TX US	197.5	32.26667	-97.7	19890321	9999	9999	135	0	0	
GHCND:USC00417388	RAINBOW TX US	197.5	32.26667	-97.7	19890322	9999	9999	0	0	0	
GHCND:USC00417388	RAINBOW TX US	197.5	32.26667	-97.7	19890323	9999	9999	0	0	0	
GHCND:USC00417388	RAINBOW TX US	197.5	32.26667	-97.7	19890324	9999	9999	0	0	0	
GHCND:USC00417388	RAINBOW TX US	197.5	32.26667	-97.7	19890325	9999	9999	0	0	0	
GHCND:USC00417388	RAINBOW TX US	197.5	32.26667	-97.7	19890326	9999	9999	0	0	0	
GHCND:USC00417388	RAINBOW TX US	197.5	32.26667	-97.7	19890327	9999	9999	0	0	0	
GHCND:USC00417388	RAINBOW TX US	197.5	32.26667	-97.7	19890328	9999	9999	787	0	0	
GHCND:USC00417388	RAINBOW TX US	197.5	32.26667	-97.7	19890329	9999	9999	127	0	0	
GHCND:USC00417388	RAINBOW TX US	197.5	32.26667	-97.7	19890330	9999	9999	0	0	0	
GHCND:USC00417388	RAINBOW TX US	197.5	32.26667	-97.7	19890331	9999	9999	0	0	0	
GHCND:USC00417388	RAINBOW TX US	197.5	32.26667	-97.7	19890401	9999	9999	0	0	0	
GHCND:USC00417388	RAINBOW TX US	197.5	32.26667	-97.7	19890402	9999	9999	0	0	0	
GHCND:USC00417388	RAINBOW TX US	197.5	32.26667	-97.7	19890403	9999	9999	0	0	0	
GHCND:USC00417388	RAINBOW TX US	197.5	32.26667	-97.7	19890404	9999	9999	0	0	0	
GHCND:USC00417388	RAINBOW TX US	197.5	32.26667	-97.7	19890405	9999	9999	0	0	0	
GHCND:USC00417388	RAINBOW TX US	197.5	32.26667	-97.7	19890406	9999	9999	0	0	0	
GHCND:USC00417388	RAINBOW TX US	197.5	32.26667	-97.7	19890407	9999	9999	0	0	0	
GHCND:USC00417388	RAINBOW TX US	197.5	32.26667	-97.7	19890408	9999	9999	0	0	0	
GHCND:USC00417388	RAINBOW TX US	197.5	32.26667	-97.7	19890409	9999	9999	0	0	0	
GHCND:USC00417388	RAINBOW TX US	197.5	32.26667	-97.7	19890410	9999	9999	0	0	0	
GHCND:USC00417388	RAINBOW TX US	197.5	32.26667	-97.7	19890411	9999	9999	0	0	0	
GHCND:USC00417388	RAINBOW TX US	197.5	32.26667	-97.7	19890412	9999	9999	0	0	0	
GHCND:USC00417388	RAINBOW TX US	197.5	32.26667	-97.7	19890413	9999	9999	584	0	0	
GHCND:USC00417388	RAINBOW TX US	197.5	32.26667	-97.7	19890414	9999	9999	0	0	0	
GHCND:USC00417388	RAINBOW TX US	197.5	32.26667	-97.7	19890415	9999	9999	0	0	0	
GHCND:USC00417388	RAINBOW TX US	197.5	32.26667	-97.7	19890416	9999	9999	0	0	0	
GHCND:USC00417388	RAINBOW TX US	197.5	32.26667	-97.7	19890417	9999	9999	0	0	0	
GHCND:USC00417388	RAINBOW TX US	197.5	32.26667	-97.7	19890418	9999	9999	0	0	0	
GHCND:USC00417388	RAINBOW TX US	197.5	32.26667	-97.7	19890419	9999	9999	0	0	0	
GHCND:USC00417388	RAINBOW TX US	197.5	32.26667	-97.7	19890420	9999	9999	0	0	0	
GHCND:USC00417388	RAINBOW TX US	197.5	32.26667	-97.7	19890421	9999	9999	0	0	0	
GHCND:USC00417388	RAINBOW TX US	197.5	32.26667	-97.7	19890422	9999	9999	0	0	0	
GHCND:USC00417388	RAINBOW TX US	197.5	32.26667	-97.7	19890423	9999	9999	0	0	0	
GHCND:USC00417388	RAINBOW TX US	197.5	32.26667	-97.7	19890424	9999	9999	0	0	0	

STATION	STATION_NAME	ELEVATION	LATITUDE	LONGITUDE	DATE	DAPR	MDPR	PRCP	SNOW	SNWD	
GHCND:USC00417388	RAINBOW TX US	197.5	32.26667	-97.7	19890425	9999	9999	0	0	0	
GHCND:USC00417388	RAINBOW TX US	197.5	32.26667	-97.7	19890426	9999	9999	0	0	0	
GHCND:USC00417388	RAINBOW TX US	197.5	32.26667	-97.7	19890427	9999	9999	0	0	0	
GHCND:USC00417388	RAINBOW TX US	197.5	32.26667	-97.7	19890428	9999	9999	0	0	0	
GHCND:USC00417388	RAINBOW TX US	197.5	32.26667	-97.7	19890429	9999	9999	0	0	0	
GHCND:USC00417388	RAINBOW TX US	197.5	32.26667	-97.7	19890430	9999	9999	0	0	0	
GHCND:USC00417388	RAINBOW TX US	197.5	32.26667	-97.7	19890501	9999	9999	64	0	0	
GHCND:USC00417388	RAINBOW TX US	197.5	32.26667	-97.7	19890502	9999	9999	0	0	0	
GHCND:USC00417388	RAINBOW TX US	197.5	32.26667	-97.7	19890503	9999	9999	165	0	0	
GHCND:USC00417388	RAINBOW TX US	197.5	32.26667	-97.7	19890504	9999	9999	0	0	0	
GHCND:USC00417388	RAINBOW TX US	197.5	32.26667	-97.7	19890505	9999	9999	254	0	0	
GHCND:USC00417388	RAINBOW TX US	197.5	32.26667	-97.7	19890506	9999	9999	165	0	0	
GHCND:USC00417388	RAINBOW TX US	197.5	32.26667	-97.7	19890507	9999	9999	191	0	0	
GHCND:USC00417388	RAINBOW TX US	197.5	32.26667	-97.7	19890508	9999	9999	0	0	0	
GHCND:USC00417388	RAINBOW TX US	197.5	32.26667	-97.7	19890509	9999	9999	0	0	0	
GHCND:USC00417388	RAINBOW TX US	197.5	32.26667	-97.7	19890510	9999	9999	0	0	0	
GHCND:USC00417388	RAINBOW TX US	197.5	32.26667	-97.7	19890511	9999	9999	0	0	0	
GHCND:USC00417388	RAINBOW TX US	197.5	32.26667	-97.7	19890512	9999	9999	0	0	0	
GHCND:USC00417388	RAINBOW TX US	197.5	32.26667	-97.7	19890513	9999	9999	152	0	0	
GHCND:USC00417388	RAINBOW TX US	197.5	32.26667	-97.7	19890514	9999	9999	0	0	0	
GHCND:USC00417388	RAINBOW TX US	197.5	32.26667	-97.7	19890515	9999	9999	0	0	0	
GHCND:USC00417388	RAINBOW TX US	197.5	32.26667	-97.7	19890516	9999	9999	0	0	0	
GHCND:USC00417388	RAINBOW TX US	197.5	32.26667	-97.7	19890517	9999	9999	38	0	0	
GHCND:USC00417388	RAINBOW TX US	197.5	32.26667	-97.7	19890518	9999	9999	0	0	0	
GHCND:USC00417388	RAINBOW TX US	197.5	32.26667	-97.7	19890519	9999	9999	1461	0	0	
GHCND:USC00417388	RAINBOW TX US	197.5	32.26667	-97.7	19890520	9999	9999	0	0	0	
GHCND:USC00417388	RAINBOW TX US	197.5	32.26667	-97.7	19890521	9999	9999	0	0	0	
GHCND:USC00417388	RAINBOW TX US	197.5	32.26667	-97.7	19890522	9999	9999	0	0	0	
GHCND:USC00417388	RAINBOW TX US	197.5	32.26667	-97.7	19890523	9999	9999	0	0	0	
GHCND:USC00417388	RAINBOW TX US	197.5	32.26667	-97.7	19890524	9999	9999	0	0	0	
GHCND:USC00417388	RAINBOW TX US	197.5	32.26667	-97.7	19890525	9999	9999	0	0	0	
GHCND:USC00417388	RAINBOW TX US	197.5	32.26667	-97.7	19890526	9999	9999	0	0	0	
GHCND:USC00417388	RAINBOW TX US	197.5	32.26667	-97.7	19890527	9999	9999	0	0	0	
GHCND:USC00417388	RAINBOW TX US	197.5	32.26667	-97.7	19890528	9999	9999	0	0	0	
GHCND:USC00417388	RAINBOW TX US	197.5	32.26667	-97.7	19890529	9999	9999	0	0	0	
GHCND:USC00417388	RAINBOW TX US	197.5	32.26667	-97.7	19890530	9999	9999	0	0	0	
GHCND:USC00417388	RAINBOW TX US	197.5	32.26667	-97.7	19890531	9999	9999	0	0	0	
GHCND:USC00417388	RAINBOW TX US	197.5	32.26667	-97.7	19890601	9999	9999	0	0	0	
GHCND:USC00417388	RAINBOW TX US	197.5	32.26667	-97.7	19890602	9999	9999	0	0	0	
GHCND:USC00417388	RAINBOW TX US	197.5	32.26667	-97.7	19890603	9999	9999	127	0	0	
GHCND:USC00417388	RAINBOW TX US	197.5	32.26667	-97.7	19890604	9999	9999	0	0	0	



STATION	STATION_NAME	ELEVATION	LATITUDE	LONGITUDE	DATE	DAPR	MDPR	PRCP	SNOW	SNWD
GHCND:USC00417388	RAINBOW TX US	197.5	32.26667	-97.7	19890605	9999	9999	114	0	0
GHCND:USC00417388	RAINBOW TX US	197.5	32.26667	-97.7	19890606	9999	9999	0	0	0
GHCND:USC00417388	RAINBOW TX US	197.5	32.26667	-97.7	19890607	9999	9999	279	0	0
GHCND:USC00417388	RAINBOW TX US	197.5	32.26667	-97.7	19890608	9999	9999	0	0	0
GHCND:USC00417388	RAINBOW TX US	197.5	32.26667	-97.7	19890609	9999	9999	0	0	0
GHCND:USC00417388	RAINBOW TX US	197.5	32.26667	-97.7	19890610	9999	9999	0	0	0
GHCND:USC00417388	RAINBOW TX US	197.5	32.26667	-97.7	19890611	9999	9999	330	0	0
GHCND:USC00417388	RAINBOW TX US	197.5	32.26667	-97.7	19890612	9999	9999	0	0	0
GHCND:USC00417388	RAINBOW TX US	197.5	32.26667	-97.7	19890613	9999	9999	381	0	0
GHCND:USC00417388	RAINBOW TX US	197.5	32.26667	-97.7	19890614	9999	9999	699	0	0
GHCND:USC00417388	RAINBOW TX US	197.5	32.26667	-97.7	19890615	9999	9999	0	0	0
GHCND:USC00417388	RAINBOW TX US	197.5	32.26667	-97.7	19890616	9999	9999	0	0	0
GHCND:USC00417388	RAINBOW TX US	197.5	32.26667	-97.7	19890617	9999	9999	0	0	0
GHCND:USC00417388	RAINBOW TX US	197.5	32.26667	-97.7	19890618	9999	9999	0	0	0
GHCND:USC00417388	RAINBOW TX US	197.5	32.26667	-97.7	19890619	9999	9999	0	0	0
GHCND:USC00417388	RAINBOW TX US	197.5	32.26667	-97.7	19890620	9999	9999	0	0	0
GHCND:USC00417388	RAINBOW TX US	197.5	32.26667	-97.7	19890621	9999	9999	0	0	0
GHCND:USC00417388	RAINBOW TX US	197.5	32.26667	-97.7	19890622	9999	9999	0	0	0
GHCND:USC00417388	RAINBOW TX US	197.5	32.26667	-97.7	19890623	9999	9999	0	0	0
GHCND:USC00417388	RAINBOW TX US	197.5	32.26667	-97.7	19890624	9999	9999	0	0	0
GHCND:USC00417388	RAINBOW TX US	197.5	32.26667	-97.7	19890625	9999	9999	0	0	0
GHCND:USC00417388	RAINBOW TX US	197.5	32.26667	-97.7	19890626	9999	9999	0	0	0
GHCND:USC00417388	RAINBOW TX US	197.5	32.26667	-97.7	19890627	9999	9999	0	0	0
GHCND:USC00417388	RAINBOW TX US	197.5	32.26667	-97.7	19890628	9999	9999	0	0	0
GHCND:USC00417388	RAINBOW TX US	197.5	32.26667	-97.7	19890629	9999	9999	0	0	0
GHCND:USC00417388	RAINBOW TX US	197.5	32.26667	-97.7	19890630	9999	9999	0	0	0
GHCND:USC00417388	RAINBOW TX US	197.5	32.26667	-97.7	19890701	9999	9999	0	0	0
GHCND:USC00417388	RAINBOW TX US	197.5	32.26667	-97.7	19890702	9999	9999	0	0	0
GHCND:USC00417388	RAINBOW TX US	197.5	32.26667	-97.7	19890703	9999	9999	0	0	0
GHCND:USC00417388	RAINBOW TX US	197.5	32.26667	-97.7	19890704	9999	9999	0	0	0
GHCND:USC00417388	RAINBOW TX US	197.5	32.26667	-97.7	19890705	9999	9999	0	0	0
GHCND:USC00417388	RAINBOW TX US	197.5	32.26667	-97.7	19890706	9999	9999	0	0	0
GHCND:USC00417388	RAINBOW TX US	197.5	32.26667	-97.7	19890707	9999	9999	0	0	0
GHCND:USC00417388	RAINBOW TX US	197.5	32.26667	-97.7	19890708	9999	9999	0	0	0
GHCND:USC00417388	RAINBOW TX US	197.5	32.26667	-97.7	19890709	9999	9999	0	0	0
GHCND:USC00417388	RAINBOW TX US	197.5	32.26667	-97.7	19890710	9999	9999	0	0	0
GHCND:USC00417388	RAINBOW TX US	197.5	32.26667	-97.7	19890711	9999	9999	0	0	0
GHCND:USC00417388	RAINBOW TX US	197.5	32.26667	-97.7	19890712	9999	9999	0	0	0
GHCND:USC00417388	RAINBOW TX US	197.5	32.26667	-97.7	19890713	9999	9999	0	0	0
GHCND:USC00417388	RAINBOW TX US	197.5	32.26667	-97.7	19890714	9999	9999	0	0	0
GHCND:USC00417388	RAINBOW TX US	197.5	32.26667	-97.7	19890715	9999	9999	0	0	0

STATION	STATION_NAME	ELEVATION	LATITUDE	LONGITUDE	DATE	DAPR	MDPR	PRCP	SNOW	SNWD
GHCND:USC00417388	RAINBOW TX US	197.5	32.26667	-97.7	19890716	9999	9999	0	0	0
GHCND:USC00417388	RAINBOW TX US	197.5	32.26667	-97.7	19890717	9999	9999	0	0	0
GHCND:USC00417388	RAINBOW TX US	197.5	32.26667	-97.7	19890718	9999	9999	0	0	0
GHCND:USC00417388	RAINBOW TX US	197.5	32.26667	-97.7	19890719	9999	9999	0	0	0
GHCND:USC00417388	RAINBOW TX US	197.5	32.26667	-97.7	19890720	9999	9999	0	0	0
GHCND:USC00417388	RAINBOW TX US	197.5	32.26667	-97.7	19890721	9999	9999	0	0	0
GHCND:USC00417388	RAINBOW TX US	197.5	32.26667	-97.7	19890722	9999	9999	0	0	0
GHCND:USC00417388	RAINBOW TX US	197.5	32.26667	-97.7	19890723	9999	9999	0	0	0
GHCND:USC00417388	RAINBOW TX US	197.5	32.26667	-97.7	19890724	9999	9999	9999	0	0
GHCND:USC00417388	RAINBOW TX US	197.5	32.26667	-97.7	19890725	9999	9999	0	0	0
GHCND:USC00417388	RAINBOW TX US	197.5	32.26667	-97.7	19890726	9999	9999	0	0	0
GHCND:USC00417388	RAINBOW TX US	197.5	32.26667	-97.7	19890727	9999	9999	9999	0	0
GHCND:USC00417388	RAINBOW TX US	197.5	32.26667	-97.7	19890728	9999	9999	0	0	0
GHCND:USC00417388	RAINBOW TX US	197.5	32.26667	-97.7	19890729	9999	9999	0	0	0
GHCND:USC00417388	RAINBOW TX US	197.5	32.26667	-97.7	19890730	9999	9999	0	0	0
GHCND:USC00417388	RAINBOW TX US	197.5	32.26667	-97.7	19890801	9999	9999	0	0	0
GHCND:USC00417388	RAINBOW TX US	197.5	32.26667	-97.7	19890802	9999	9999	191	0	0
GHCND:USC00417388	RAINBOW TX US	197.5	32.26667	-97.7	19890803	9999	9999	0	0	0
GHCND:USC00417388	RAINBOW TX US	197.5	32.26667	-97.7	19890804	9999	9999	0	0	0
GHCND:USC00417388	RAINBOW TX US	197.5	32.26667	-97.7	19890805	9999	9999	0	0	0
GHCND:USC00417388	RAINBOW TX US	197.5	32.26667	-97.7	19890806	9999	9999	0	0	0
GHCND:USC00417388	RAINBOW TX US	197.5	32.26667	-97.7	19890807	9999	9999	699	0	0
GHCND:USC00417388	RAINBOW TX US	197.5	32.26667	-97.7	19890808	9999	9999	0	0	0
GHCND:USC00417388	RAINBOW TX US	197.5	32.26667	-97.7	19890809	9999	9999	0	0	0
GHCND:USC00417388	RAINBOW TX US	197.5	32.26667	-97.7	19890810	9999	9999	0	0	0
GHCND:USC00417388	RAINBOW TX US	197.5	32.26667	-97.7	19890811	9999	9999	0	0	0
GHCND:USC00417388	RAINBOW TX US	197.5	32.26667	-97.7	19890812	9999	9999	0	0	0
GHCND:USC00417388	RAINBOW TX US	197.5	32.26667	-97.7	19890813	9999	9999	0	0	0
GHCND:USC00417388	RAINBOW TX US	197.5	32.26667	-97.7	19890814	9999	9999	0	0	0
GHCND:USC00417388	RAINBOW TX US	197.5	32.26667	-97.7	19890815	9999	9999	38	0	0
GHCND:USC00417388	RAINBOW TX US	197.5	32.26667	-97.7	19890816	9999	9999	38	0	0
GHCND:USC00417388	RAINBOW TX US	197.5	32.26667	-97.7	19890817	9999	9999	203	0	0
GHCND:USC00417388	RAINBOW TX US	197.5	32.26667	-97.7	19890818	9999	9999	0	0	0
GHCND:USC00417388	RAINBOW TX US	197.5	32.26667	-97.7	19890819	9999	9999	0	0	0
GHCND:USC00417388	RAINBOW TX US	197.5	32.26667	-97.7	19890820	9999	9999	0	0	0
GHCND:USC00417388	RAINBOW TX US	197.5	32.26667	-97.7	19890821	9999	9999	0	0	0
GHCND:USC00417388	RAINBOW TX US	197.5	32.26667	-97.7	19890822	9999	9999	0	0	0
GHCND:USC00417388	RAINBOW TX US	197.5	32.26667	-97.7	19890823	9999	9999	0	0	0
GHCND:USC00417388	RAINBOW TX US	197.5	32.26667	-97.7	19890824	9999	9999	0	0	0
GHCND:USC00417388	RAINBOW TX US	197.5	32.26667	-97.7	19890825	9999	9999	0	0	0
GHCND:USC00417388	RAINBOW TX US	197.5	32.26667	-97.7	19890826	9999	9999	0	0	0

STATION	STATION_NAME	ELEVATION	LATITUDE	LONGITUDE	DATE	DAPR	MDPR	PRCP	SNOW	SNWD
GHCND:USC00417388	RAINBOW TX US	197.5	32.26667	-97.7	19890827	9999	9999	0	0	0
GHCND:USC00417388	RAINBOW TX US	197.5	32.26667	-97.7	19890828	9999	9999	0	0	0
GHCND:USC00417388	RAINBOW TX US	197.5	32.26667	-97.7	19890829	9999	9999	0	0	0
GHCND:USC00417388	RAINBOW TX US	197.5	32.26667	-97.7	19890830	9999	9999	0	0	0
GHCND:USC00417388	RAINBOW TX US	197.5	32.26667	-97.7	19890831	9999	9999	0	0	0
GHCND:USC00417388	RAINBOW TX US	197.5	32.26667	-97.7	19890901	9999	9999	0	0	0
GHCND:USC00417388	RAINBOW TX US	197.5	32.26667	-97.7	19890902	9999	9999	0	0	0
GHCND:USC00417388	RAINBOW TX US	197.5	32.26667	-97.7	19890903	9999	9999	0	0	0
GHCND:USC00417388	RAINBOW TX US	197.5	32.26667	-97.7	19890904	9999	9999	0	0	0
GHCND:USC00417388	RAINBOW TX US	197.5	32.26667	-97.7	19890905	9999	9999	0	0	0
GHCND:USC00417388	RAINBOW TX US	197.5	32.26667	-97.7	19890906	9999	9999	0	0	0
GHCND:USC00417388	RAINBOW TX US	197.5	32.26667	-97.7	19890907	9999	9999	0	0	0
GHCND:USC00417388	RAINBOW TX US	197.5	32.26667	-97.7	19890908	9999	9999	0	0	0
GHCND:USC00417388	RAINBOW TX US	197.5	32.26667	-97.7	19890909	9999	9999	0	0	0
GHCND:USC00417388	RAINBOW TX US	197.5	32.26667	-97.7	19890910	9999	9999	318	0	0
GHCND:USC00417388	RAINBOW TX US	197.5	32.26667	-97.7	19890911	9999	9999	0	0	0
GHCND:USC00417388	RAINBOW TX US	197.5	32.26667	-97.7	19890912	9999	9999	229	0	0
GHCND:USC00417388	RAINBOW TX US	197.5	32.26667	-97.7	19890913	9999	9999	178	0	0
GHCND:USC00417388	RAINBOW TX US	197.5	32.26667	-97.7	19890914	9999	9999	0	0	0
GHCND:USC00417388	RAINBOW TX US	197.5	32.26667	-97.7	19890915	9999	9999	0	0	0
GHCND:USC00417388	RAINBOW TX US	197.5	32.26667	-97.7	19890916	9999	9999	0	0	0
GHCND:USC00417388	RAINBOW TX US	197.5	32.26667	-97.7	19890917	9999	9999	0	0	0
GHCND:USC00417388	RAINBOW TX US	197.5	32.26667	-97.7	19890918	9999	9999	0	0	0
GHCND:USC00417388	RAINBOW TX US	197.5	32.26667	-97.7	19890919	9999	9999	0	0	0
GHCND:USC00417388	RAINBOW TX US	197.5	32.26667	-97.7	19890920	9999	9999	0	0	0
GHCND:USC00417388	RAINBOW TX US	197.5	32.26667	-97.7	19890921	9999	9999	0	0	0
GHCND:USC00417388	RAINBOW TX US	197.5	32.26667	-97.7	19890922	9999	9999	0	0	0
GHCND:USC00417388	RAINBOW TX US	197.5	32.26667	-97.7	19890923	9999	9999	0	0	0
GHCND:USC00417388	RAINBOW TX US	197.5	32.26667	-97.7	19890924	9999	9999	0	0	0
GHCND:USC00417388	RAINBOW TX US	197.5	32.26667	-97.7	19890925	9999	9999	0	0	0
GHCND:USC00417388	RAINBOW TX US	197.5	32.26667	-97.7	19890926	9999	9999	0	0	0
GHCND:USC00417388	RAINBOW TX US	197.5	32.26667	-97.7	19890927	9999	9999	0	0	0
GHCND:USC00417388	RAINBOW TX US	197.5	32.26667	-97.7	19890928	9999	9999	0	0	0
GHCND:USC00417388	RAINBOW TX US	197.5	32.26667	-97.7	19890929	9999	9999	0	0	0
GHCND:USC00417388	RAINBOW TX US	197.5	32.26667	-97.7	19890930	9999	9999	0	0	0
GHCND:USC00417388	RAINBOW TX US	197.5	32.26667	-97.7	19891001	9999	9999	0	0	0
GHCND:USC00417388	RAINBOW TX US	197.5	32.26667	-97.7	19891002	9999	9999	0	0	0
GHCND:USC00417388	RAINBOW TX US	197.5	32.26667	-97.7	19891003	9999	9999	0	0	0
GHCND:USC00417388	RAINBOW TX US	197.5	32.26667	-97.7	19891004	9999	9999	0	0	0
GHCND:USC00417388	RAINBOW TX US	197.5	32.26667	-97.7	19891005	9999	9999	0	0	0
GHCND:USC00417388	RAINBOW TX US	197.5	32.26667	-97.7	19891006	9999	9999	0	0	0





STATION	STATION_NAME	ELEVATION	LATITUDE	LONGITUDE	DATE	DAPR	MDPR	PRCP	SNOW	SNWD	
GHCND:USC00417388	RAINBOW TX US	197.5	32.26667	-97.7	19891228	9999	9999	0	0	0	
GHCND:USC00417388	RAINBOW TX US	197.5	32.26667	-97.7	19891229	9999	9999	0	0	0	
GHCND:USC00417388	RAINBOW TX US	197.5	32.26667	-97.7	19891230	9999	9999	0	0	0	
GHCND:USC00417388	RAINBOW TX US	197.5	32.26667	-97.7	19891231	9999	9999	102	0	0	
GHCND:USC00417388	RAINBOW TX US	197.5	32.26667	-97.7	19900101	9999	9999	0	0	0	
GHCND:USC00417388	RAINBOW TX US	197.5	32.26667	-97.7	19900102	9999	9999	0	0	0	
GHCND:USC00417388	RAINBOW TX US	197.5	32.26667	-97.7	19900103	9999	9999	0	0	0	
GHCND:USC00417388	RAINBOW TX US	197.5	32.26667	-97.7	19900104	9999	9999	0	0	0	
GHCND:USC00417388	RAINBOW TX US	197.5	32.26667	-97.7	19900105	9999	9999	0	0	0	
GHCND:USC00417388	RAINBOW TX US	197.5	32.26667	-97.7	19900106	9999	9999	0	0	0	
GHCND:USC00417388	RAINBOW TX US	197.5	32.26667	-97.7	19900107	9999	9999	0	0	0	
GHCND:USC00417388	RAINBOW TX US	197.5	32.26667	-97.7	19900108	9999	9999	0	0	0	
GHCND:USC00417388	RAINBOW TX US	197.5	32.26667	-97.7	19900109	9999	9999	0	0	0	
GHCND:USC00417388	RAINBOW TX US	197.5	32.26667	-97.7	19900110	9999	9999	0	0	0	
GHCND:USC00417388	RAINBOW TX US	197.5	32.26667	-97.7	19900111	9999	9999	0	0	0	
GHCND:USC00417388	RAINBOW TX US	197.5	32.26667	-97.7	19900112	9999	9999	0	0	0	
GHCND:USC00417388	RAINBOW TX US	197.5	32.26667	-97.7	19900113	9999	9999	0	0	0	
GHCND:USC00417388	RAINBOW TX US	197.5	32.26667	-97.7	19900114	9999	9999	0	0	0	
GHCND:USC00417388	RAINBOW TX US	197.5	32.26667	-97.7	19900115	9999	9999	0	0	0	
GHCND:USC00417388	RAINBOW TX US	197.5	32.26667	-97.7	19900116	9999	9999	0	0	0	
GHCND:USC00417388	RAINBOW TX US	197.5	32.26667	-97.7	19900117	9999	9999	89	0	0	
GHCND:USC00417388	RAINBOW TX US	197.5	32.26667	-97.7	19900118	9999	9999	76	0	0	
GHCND:USC00417388	RAINBOW TX US	197.5	32.26667	-97.7	19900119	9999	9999	343	0	0	
GHCND:USC00417388	RAINBOW TX US	197.5	32.26667	-97.7	19900120	9999	9999	0	0	0	
GHCND:USC00417388	RAINBOW TX US	197.5	32.26667	-97.7	19900121	9999	9999	0	0	0	
GHCND:USC00417388	RAINBOW TX US	197.5	32.26667	-97.7	19900122	9999	9999	0	0	0	
GHCND:USC00417388	RAINBOW TX US	197.5	32.26667	-97.7	19900123	9999	9999	0	0	0	
GHCND:USC00417388	RAINBOW TX US	197.5	32.26667	-97.7	19900124	9999	9999	0	0	0	
GHCND:USC00417388	RAINBOW TX US	197.5	32.26667	-97.7	19900125	9999	9999	0	0	0	
GHCND:USC00417388	RAINBOW TX US	197.5	32.26667	-97.7	19900126	9999	9999	0	0	0	
GHCND:USC00417388	RAINBOW TX US	197.5	32.26667	-97.7	19900127	9999	9999	0	0	0	
GHCND:USC00417388	RAINBOW TX US	197.5	32.26667	-97.7	19900128	9999	9999	0	0	0	
GHCND:USC00417388	RAINBOW TX US	197.5	32.26667	-97.7	19900129	9999	9999	0	0	0	
GHCND:USC00417388	RAINBOW TX US	197.5	32.26667	-97.7	19900130	9999	9999	0	0	0	
GHCND:USC00417388	RAINBOW TX US	197.5	32.26667	-97.7	19900131	9999	9999	457	0	0	
GHCND:USC00417388	RAINBOW TX US	197.5	32.26667	-97.7	19900201	9999	9999	457	0	0	
GHCND:USC00417388	RAINBOW TX US	197.5	32.26667	-97.7	19900202	9999	9999	38	0	0	
GHCND:USC00417388	RAINBOW TX US	197.5	32.26667	-97.7	19900203	9999	9999	0	0	0	
GHCND:USC00417388	RAINBOW TX US	197.5	32.26667	-97.7	19900204	9999	9999	0	0	0	
GHCND:USC00417388	RAINBOW TX US	197.5	32.26667	-97.7	19900205	9999	9999	0	0	0	
GHCND:USC00417388	RAINBOW TX US	197.5	32.26667	-97.7	19900206	9999	9999	0	0	0	

STATION	STATION_NAME	ELEVATION	LATITUDE	LONGITUDE	DATE	DAPR	MDPR	PRCP	SNOW	SNWD	
GHCND:USC00417388	RAINBOW TX US	197.5	32.26667	-97.7	19900207	9999	9999	0	0	0	
GHCND:USC00417388	RAINBOW TX US	197.5	32.26667	-97.7	19900208	9999	9999	0	0	0	
GHCND:USC00417388	RAINBOW TX US	197.5	32.26667	-97.7	19900209	9999	9999	0	0	0	
GHCND:USC00417388	RAINBOW TX US	197.5	32.26667	-97.7	19900210	9999	9999	0	0	0	
GHCND:USC00417388	RAINBOW TX US	197.5	32.26667	-97.7	19900211	9999	9999	127	0	0	
GHCND:USC00417388	RAINBOW TX US	197.5	32.26667	-97.7	19900212	9999	9999	0	0	0	
GHCND:USC00417388	RAINBOW TX US	197.5	32.26667	-97.7	19900213	9999	9999	0	0	0	
GHCND:USC00417388	RAINBOW TX US	197.5	32.26667	-97.7	19900214	9999	9999	0	0	0	
GHCND:USC00417388	RAINBOW TX US	197.5	32.26667	-97.7	19900215	9999	9999	0	0	0	
GHCND:USC00417388	RAINBOW TX US	197.5	32.26667	-97.7	19900216	9999	9999	0	0	0	
GHCND:USC00417388	RAINBOW TX US	197.5	32.26667	-97.7	19900217	9999	9999	0	0	0	
GHCND:USC00417388	RAINBOW TX US	197.5	32.26667	-97.7	19900218	9999	9999	0	0	0	
GHCND:USC00417388	RAINBOW TX US	197.5	32.26667	-97.7	19900219	9999	9999	0	0	0	
GHCND:USC00417388	RAINBOW TX US	197.5	32.26667	-97.7	19900220	9999	9999	0	0	0	
GHCND:USC00417388	RAINBOW TX US	197.5	32.26667	-97.7	19900221	9999	9999	76	0	0	
GHCND:USC00417388	RAINBOW TX US	197.5	32.26667	-97.7	19900222	9999	9999	191	0	0	
GHCND:USC00417388	RAINBOW TX US	197.5	32.26667	-97.7	19900223	9999	9999	0	0	0	
GHCND:USC00417388	RAINBOW TX US	197.5	32.26667	-97.7	19900224	9999	9999	0	0	0	
GHCND:USC00417388	RAINBOW TX US	197.5	32.26667	-97.7	19900225	9999	9999	0	0	0	
GHCND:USC00417388	RAINBOW TX US	197.5	32.26667	-97.7	19900226	9999	9999	0	0	0	
GHCND:USC00417388	RAINBOW TX US	197.5	32.26667	-97.7	19900227	9999	9999	0	0	0	
GHCND:USC00417388	RAINBOW TX US	197.5	32.26667	-97.7	19900228	9999	9999	51	0	0	
GHCND:USC00417388	RAINBOW TX US	197.5	32.26667	-97.7	19900301	9999	9999	0	0	0	
GHCND:USC00417388	RAINBOW TX US	197.5	32.26667	-97.7	19900302	9999	9999	0	0	0	
GHCND:USC00417388	RAINBOW TX US	197.5	32.26667	-97.7	19900303	9999	9999	0	0	0	
GHCND:USC00417388	RAINBOW TX US	197.5	32.26667	-97.7	19900304	9999	9999	0	0	0	
GHCND:USC00417388	RAINBOW TX US	197.5	32.26667	-97.7	19900305	9999	9999	0	0	0	
GHCND:USC00417388	RAINBOW TX US	197.5	32.26667	-97.7	19900306	9999	9999	0	0	0	
GHCND:USC00417388	RAINBOW TX US	197.5	32.26667	-97.7	19900307	9999	9999	76	0	0	
GHCND:USC00417388	RAINBOW TX US	197.5	32.26667	-97.7	19900308	9999	9999	0	0	0	
GHCND:USC00417388	RAINBOW TX US	197.5	32.26667	-97.7	19900309	9999	9999	0	0	0	
GHCND:USC00417388	RAINBOW TX US	197.5	32.26667	-97.7	19900310	9999	9999	0	0	0	
GHCND:USC00417388	RAINBOW TX US	197.5	32.26667	-97.7	19900311	9999	9999	0	0	0	
GHCND:USC00417388	RAINBOW TX US	197.5	32.26667	-97.7	19900312	9999	9999	508	0	0	
GHCND:USC00417388	RAINBOW TX US	197.5	32.26667	-97.7	19900313	9999	9999	0	0	0	
GHCND:USC00417388	RAINBOW TX US	197.5	32.26667	-97.7	19900314	9999	9999	0	0	0	
GHCND:USC00417388	RAINBOW TX US	197.5	32.26667	-97.7	19900315	9999	9999	102	0	0	
GHCND:USC00417388	RAINBOW TX US	197.5	32.26667	-97.7	19900316	9999	9999	0	0	0	
GHCND:USC00417388	RAINBOW TX US	197.5	32.26667	-97.7	19900317	9999	9999	0	0	0	
GHCND:USC00417388	RAINBOW TX US	197.5	32.26667	-97.7	19900318	9999	9999	0	0	0	
GHCND:USC00417388	RAINBOW TX US	197.5	32.26667	-97.7	19900319	9999	9999	0	0	0	

STATION	STATION_NAME	ELEVATION	LATITUDE	LONGITUDE	DATE	DAPR	MDPR	PRCP	SNOW	SNWD	
GHCND:USC00417388	RAINBOW TX US	197.5	32.26667	-97.7	19900320	9999	9999	0	0	0	
GHCND:USC00417388	RAINBOW TX US	197.5	32.26667	-97.7	19900321	9999	9999	0	0	0	
GHCND:USC00417388	RAINBOW TX US	197.5	32.26667	-97.7	19900322	9999	9999	0	0	0	
GHCND:USC00417388	RAINBOW TX US	197.5	32.26667	-97.7	19900323	9999	9999	0	0	0	
GHCND:USC00417388	RAINBOW TX US	197.5	32.26667	-97.7	19900324	9999	9999	0	0	0	
GHCND:USC00417388	RAINBOW TX US	197.5	32.26667	-97.7	19900325	9999	9999	25	0	0	
GHCND:USC00417388	RAINBOW TX US	197.5	32.26667	-97.7	19900326	9999	9999	0	0	0	
GHCND:USC00417388	RAINBOW TX US	197.5	32.26667	-97.7	19900327	9999	9999	25	0	0	
GHCND:USC00417388	RAINBOW TX US	197.5	32.26667	-97.7	19900328	9999	9999	102	0	0	
GHCND:USC00417388	RAINBOW TX US	197.5	32.26667	-97.7	19900329	9999	9999	25	0	0	
GHCND:USC00417388	RAINBOW TX US	197.5	32.26667	-97.7	19900330	9999	9999	38	0	0	
GHCND:USC00417388	RAINBOW TX US	197.5	32.26667	-97.7	19900331	9999	9999	0	0	0	
GHCND:USC00417388	RAINBOW TX US	197.5	32.26667	-97.7	19900401	9999	9999	0	0	0	
GHCND:USC00417388	RAINBOW TX US	197.5	32.26667	-97.7	19900402	9999	9999	0	0	0	
GHCND:USC00417388	RAINBOW TX US	197.5	32.26667	-97.7	19900403	9999	9999	0	0	0	
GHCND:USC00417388	RAINBOW TX US	197.5	32.26667	-97.7	19900404	9999	9999	0	0	0	
GHCND:USC00417388	RAINBOW TX US	197.5	32.26667	-97.7	19900405	9999	9999	0	0	0	
GHCND:USC00417388	RAINBOW TX US	197.5	32.26667	-97.7	19900406	9999	9999	102	0	0	
GHCND:USC00417388	RAINBOW TX US	197.5	32.26667	-97.7	19900407	9999	9999	0	0	0	
GHCND:USC00417388	RAINBOW TX US	197.5	32.26667	-97.7	19900408	9999	9999	0	0	0	
GHCND:USC00417388	RAINBOW TX US	197.5	32.26667	-97.7	19900409	9999	9999	0	0	0	
GHCND:USC00417388	RAINBOW TX US	197.5	32.26667	-97.7	19900410	9999	9999	0	0	0	
GHCND:USC00417388	RAINBOW TX US	197.5	32.26667	-97.7	19900411	9999	9999	0	0	0	
GHCND:USC00417388	RAINBOW TX US	197.5	32.26667	-97.7	19900412	9999	9999	0	0	0	
GHCND:USC00417388	RAINBOW TX US	197.5	32.26667	-97.7	19900413	9999	9999	0	0	0	
GHCND:USC00417388	RAINBOW TX US	197.5	32.26667	-97.7	19900414	9999	9999	0	0	0	
GHCND:USC00417388	RAINBOW TX US	197.5	32.26667	-97.7	19900415	9999	9999	0	0	0	
GHCND:USC00417388	RAINBOW TX US	197.5	32.26667	-97.7	19900416	9999	9999	178	0	0	
GHCND:USC00417388	RAINBOW TX US	197.5	32.26667	-97.7	19900417	9999	9999	165	0	0	
GHCND:USC00417388	RAINBOW TX US	197.5	32.26667	-97.7	19900418	9999	9999	0	0	0	
GHCND:USC00417388	RAINBOW TX US	197.5	32.26667	-97.7	19900419	9999	9999	51	0	0	
GHCND:USC00417388	RAINBOW TX US	197.5	32.26667	-97.7	19900420	9999	9999	0	0	0	
GHCND:USC00417388	RAINBOW TX US	197.5	32.26667	-97.7	19900421	9999	9999	0	0	0	
GHCND:USC00417388	RAINBOW TX US	197.5	32.26667	-97.7	19900422	9999	9999	0	0	0	
GHCND:USC00417388	RAINBOW TX US	197.5	32.26667	-97.7	19900423	9999	9999	0	0	0	
GHCND:USC00417388	RAINBOW TX US	197.5	32.26667	-97.7	19900424	9999	9999	0	0	0	
GHCND:USC00417388	RAINBOW TX US	197.5	32.26667	-97.7	19900425	9999	9999	0	0	0	
GHCND:USC00417388	RAINBOW TX US	197.5	32.26667	-97.7	19900426	9999	9999	965	0	0	
GHCND:USC00417388	RAINBOW TX US	197.5	32.26667	-97.7	19900427	9999	9999	279	0	0	
GHCND:USC00417388	RAINBOW TX US	197.5	32.26667	-97.7	19900428	9999	9999	0	0	0	
GHCND:USC00417388	RAINBOW TX US	197.5	32.26667	-97.7	19900429	9999	9999	0	0	0	



STATION	STATION_NAME	ELEVATION	LATITUDE	LONGITUDE	DATE	DAPR	MDPR	PRCP	SNOW	SNWD
GHCND:USC00417388	RAINBOW TX US	197.5	32.26667	-97.7	19900430	9999	9999	0	0	0
GHCND:USC00417388	RAINBOW TX US	197.5	32.26667	-97.7	19900501	9999	9999	0	0	0
GHCND:USC00417388	RAINBOW TX US	197.5	32.26667	-97.7	19900502	9999	9999	635	0	0
GHCND:USC00417388	RAINBOW TX US	197.5	32.26667	-97.7	19900503	9999	9999	0	0	0
GHCND:USC00417388	RAINBOW TX US	197.5	32.26667	-97.7	19900504	9999	9999	0	0	0
GHCND:USC00417388	RAINBOW TX US	197.5	32.26667	-97.7	19900505	9999	9999	0	0	0
GHCND:USC00417388	RAINBOW TX US	197.5	32.26667	-97.7	19900506	9999	9999	0	0	0
GHCND:USC00417388	RAINBOW TX US	197.5	32.26667	-97.7	19900507	9999	9999	0	0	0
GHCND:USC00417388	RAINBOW TX US	197.5	32.26667	-97.7	19900508	9999	9999	0	0	0
GHCND:USC00417388	RAINBOW TX US	197.5	32.26667	-97.7	19900509	9999	9999	0	0	0
GHCND:USC00417388	RAINBOW TX US	197.5	32.26667	-97.7	19900510	9999	9999	0	0	0
GHCND:USC00417388	RAINBOW TX US	197.5	32.26667	-97.7	19900511	9999	9999	25	0	0
GHCND:USC00417388	RAINBOW TX US	197.5	32.26667	-97.7	19900512	9999	9999	102	0	0
GHCND:USC00417388	RAINBOW TX US	197.5	32.26667	-97.7	19900513	9999	9999	0	0	0
GHCND:USC00417388	RAINBOW TX US	197.5	32.26667	-97.7	19900514	9999	9999	0	0	0
GHCND:USC00417388	RAINBOW TX US	197.5	32.26667	-97.7	19900515	9999	9999	0	0	0
GHCND:USC00417388	RAINBOW TX US	197.5	32.26667	-97.7	19900516	9999	9999	0	0	0
GHCND:USC00417388	RAINBOW TX US	197.5	32.26667	-97.7	19900517	9999	9999	0	0	0
GHCND:USC00417388	RAINBOW TX US	197.5	32.26667	-97.7	19900518	9999	9999	0	0	0
GHCND:USC00417388	RAINBOW TX US	197.5	32.26667	-97.7	19900519	9999	9999	0	0	0
GHCND:USC00417388	RAINBOW TX US	197.5	32.26667	-97.7	19900520	9999	9999	0	0	0
GHCND:USC00417388	RAINBOW TX US	197.5	32.26667	-97.7	19900521	9999	9999	0	0	0
GHCND:USC00417388	RAINBOW TX US	197.5	32.26667	-97.7	19900522	9999	9999	0	0	0
GHCND:USC00417388	RAINBOW TX US	197.5	32.26667	-97.7	19900523	9999	9999	0	0	0
GHCND:USC00417388	RAINBOW TX US	197.5	32.26667	-97.7	19900524	9999	9999	0	0	0
GHCND:USC00417388	RAINBOW TX US	197.5	32.26667	-97.7	19900525	9999	9999	0	0	0
GHCND:USC00417388	RAINBOW TX US	197.5	32.26667	-97.7	19900526	9999	9999	0	0	0
GHCND:USC00417388	RAINBOW TX US	197.5	32.26667	-97.7	19900527	9999	9999	102	0	0
GHCND:USC00417388	RAINBOW TX US	197.5	32.26667	-97.7	19900528	9999	9999	76	0	0
GHCND:USC00417388	RAINBOW TX US	197.5	32.26667	-97.7	19900529	9999	9999	0	0	0
GHCND:USC00417388	RAINBOW TX US	197.5	32.26667	-97.7	19900530	9999	9999	533	0	0
GHCND:USC00417388	RAINBOW TX US	197.5	32.26667	-97.7	19900531	9999	9999	64	0	0
GHCND:USC00417388	RAINBOW TX US	197.5	32.26667	-97.7	19900601	9999	9999	0	0	0
GHCND:USC00417388	RAINBOW TX US	197.5	32.26667	-97.7	19900602	9999	9999	0	0	0
GHCND:USC00417388	RAINBOW TX US	197.5	32.26667	-97.7	19900603	9999	9999	0	0	0
GHCND:USC00417388	RAINBOW TX US	197.5	32.26667	-97.7	19900604	9999	9999	432	0	0
GHCND:USC00417388	RAINBOW TX US	197.5	32.26667	-97.7	19900605	9999	9999	0	0	0
GHCND:USC00417388	RAINBOW TX US	197.5	32.26667	-97.7	19900606	9999	9999	0	0	0
GHCND:USC00417388	RAINBOW TX US	197.5	32.26667	-97.7	19900607	9999	9999	0	0	0
GHCND:USC00417388	RAINBOW TX US	197.5	32.26667	-97.7	19900608	9999	9999	0	0	0
GHCND:USC00417388	RAINBOW TX US	197.5	32.26667	-97.7	19900609	9999	9999	0	0	0

STATION	STATION_NAME	ELEVATION	LATITUDE	LONGITUDE	DATE	DAPR	MDPR	PRCP	SNOW	SNWD
GHCND:USC00417388	RAINBOW TX US	197.5	32.26667	-97.7	19900610	9999	9999	0	0	0
GHCND:USC00417388	RAINBOW TX US	197.5	32.26667	-97.7	19900611	9999	9999	0	0	0
GHCND:USC00417388	RAINBOW TX US	197.5	32.26667	-97.7	19900612	9999	9999	0	0	0
GHCND:USC00417388	RAINBOW TX US	197.5	32.26667	-97.7	19900613	9999	9999	0	0	0
GHCND:USC00417388	RAINBOW TX US	197.5	32.26667	-97.7	19900614	9999	9999	0	0	0
GHCND:USC00417388	RAINBOW TX US	197.5	32.26667	-97.7	19900615	9999	9999	0	0	0
GHCND:USC00417388	RAINBOW TX US	197.5	32.26667	-97.7	19900616	9999	9999	0	0	0
GHCND:USC00417388	RAINBOW TX US	197.5	32.26667	-97.7	19900617	9999	9999	0	0	0
GHCND:USC00417388	RAINBOW TX US	197.5	32.26667	-97.7	19900618	9999	9999	0	0	0
GHCND:USC00417388	RAINBOW TX US	197.5	32.26667	-97.7	19900619	9999	9999	0	0	0
GHCND:USC00417388	RAINBOW TX US	197.5	32.26667	-97.7	19900620	9999	9999	0	0	0
GHCND:USC00417388	RAINBOW TX US	197.5	32.26667	-97.7	19900621	9999	9999	0	0	0
GHCND:USC00417388	RAINBOW TX US	197.5	32.26667	-97.7	19900622	9999	9999	0	0	0
GHCND:USC00417388	RAINBOW TX US	197.5	32.26667	-97.7	19900623	9999	9999	0	0	0
GHCND:USC00417388	RAINBOW TX US	197.5	32.26667	-97.7	19900624	9999	9999	254	0	0
GHCND:USC00417388	RAINBOW TX US	197.5	32.26667	-97.7	19900625	9999	9999	165	0	0
GHCND:USC00417388	RAINBOW TX US	197.5	32.26667	-97.7	19900626	9999	9999	0	0	0
GHCND:USC00417388	RAINBOW TX US	197.5	32.26667	-97.7	19900627	9999	9999	0	0	0
GHCND:USC00417388	RAINBOW TX US	197.5	32.26667	-97.7	19900628	9999	9999	0	0	0
GHCND:USC00417388	RAINBOW TX US	197.5	32.26667	-97.7	19900629	9999	9999	0	0	0
GHCND:USC00417388	RAINBOW TX US	197.5	32.26667	-97.7	19900630	9999	9999	0	0	0
GHCND:USC00417388	RAINBOW TX US	197.5	32.26667	-97.7	19900701	9999	9999	0	0	0
GHCND:USC00417388	RAINBOW TX US	197.5	32.26667	-97.7	19900702	9999	9999	0	0	0
GHCND:USC00417388	RAINBOW TX US	197.5	32.26667	-97.7	19900703	9999	9999	0	0	0
GHCND:USC00417388	RAINBOW TX US	197.5	32.26667	-97.7	19900704	9999	9999	0	0	0
GHCND:USC00417388	RAINBOW TX US	197.5	32.26667	-97.7	19900705	9999	9999	0	0	0
GHCND:USC00417388	RAINBOW TX US	197.5	32.26667	-97.7	19900706	9999	9999	0	0	0
GHCND:USC00417388	RAINBOW TX US	197.5	32.26667	-97.7	19900707	9999	9999	0	0	0
GHCND:USC00417388	RAINBOW TX US	197.5	32.26667	-97.7	19900708	9999	9999	0	0	0
GHCND:USC00417388	RAINBOW TX US	197.5	32.26667	-97.7	19900709	9999	9999	0	0	0
GHCND:USC00417388	RAINBOW TX US	197.5	32.26667	-97.7	19900710	9999	9999	0	0	0
GHCND:USC00417388	RAINBOW TX US	197.5	32.26667	-97.7	19900711	9999	9999	0	0	0
GHCND:USC00417388	RAINBOW TX US	197.5	32.26667	-97.7	19900712	9999	9999	0	0	0
GHCND:USC00417388	RAINBOW TX US	197.5	32.26667	-97.7	19900713	9999	9999	0	0	0
GHCND:USC00417388	RAINBOW TX US	197.5	32.26667	-97.7	19900714	9999	9999	0	0	0
GHCND:USC00417388	RAINBOW TX US	197.5	32.26667	-97.7	19900715	9999	9999	0	0	0
GHCND:USC00417388	RAINBOW TX US	197.5	32.26667	-97.7	19900716	9999	9999	0	0	0
GHCND:USC00417388	RAINBOW TX US	197.5	32.26667	-97.7	19900717	9999	9999	25	0	0
GHCND:USC00417388	RAINBOW TX US	197.5	32.26667	-97.7	19900718	9999	9999	38	0	0
GHCND:USC00417388	RAINBOW TX US	197.5	32.26667	-97.7	19900719	9999	9999	178	0	0
GHCND:USC00417388	RAINBOW TX US	197.5	32.26667	-97.7	19900720	9999	9999	0	0	0

STATION	STATION_NAME	ELEVATION	LATITUDE	LONGITUDE	DATE	DAPR	MDPR	PRCP	SNOW	SNWD
GHCND:USC00417388	RAINBOW TX US	197.5	32.26667	-97.7	19900721	9999	9999	0	0	0
GHCND:USC00417388	RAINBOW TX US	197.5	32.26667	-97.7	19900722	9999	9999	0	0	0
GHCND:USC00417388	RAINBOW TX US	197.5	32.26667	-97.7	19900723	9999	9999	0	0	0
GHCND:USC00417388	RAINBOW TX US	197.5	32.26667	-97.7	19900724	9999	9999	0	0	0
GHCND:USC00417388	RAINBOW TX US	197.5	32.26667	-97.7	19900725	9999	9999	0	0	0
GHCND:USC00417388	RAINBOW TX US	197.5	32.26667	-97.7	19900726	9999	9999	0	0	0
GHCND:USC00417388	RAINBOW TX US	197.5	32.26667	-97.7	19900727	9999	9999	0	0	0
GHCND:USC00417388	RAINBOW TX US	197.5	32.26667	-97.7	19900728	9999	9999	0	0	0
GHCND:USC00417388	RAINBOW TX US	197.5	32.26667	-97.7	19900729	9999	9999	0	0	0
GHCND:USC00417388	RAINBOW TX US	197.5	32.26667	-97.7	19900730	9999	9999	0	0	0
GHCND:USC00417388	RAINBOW TX US	197.5	32.26667	-97.7	19900731	9999	9999	0	0	0
GHCND:USC00417388	RAINBOW TX US	197.5	32.26667	-97.7	19900801	9999	9999	0	0	0
GHCND:USC00417388	RAINBOW TX US	197.5	32.26667	-97.7	19900802	9999	9999	0	0	0
GHCND:USC00417388	RAINBOW TX US	197.5	32.26667	-97.7	19900803	9999	9999	0	0	0
GHCND:USC00417388	RAINBOW TX US	197.5	32.26667	-97.7	19900804	9999	9999	965	0	0
GHCND:USC00417388	RAINBOW TX US	197.5	32.26667	-97.7	19900805	9999	9999	38	0	0
GHCND:USC00417388	RAINBOW TX US	197.5	32.26667	-97.7	19900806	9999	9999	152	0	0
GHCND:USC00417388	RAINBOW TX US	197.5	32.26667	-97.7	19900807	9999	9999	0	0	0
GHCND:USC00417388	RAINBOW TX US	197.5	32.26667	-97.7	19900808	9999	9999	0	0	0
GHCND:USC00417388	RAINBOW TX US	197.5	32.26667	-97.7	19900809	9999	9999	0	0	0
GHCND:USC00417388	RAINBOW TX US	197.5	32.26667	-97.7	19900810	9999	9999	0	0	0
GHCND:USC00417388	RAINBOW TX US	197.5	32.26667	-97.7	19900811	9999	9999	0	0	0
GHCND:USC00417388	RAINBOW TX US	197.5	32.26667	-97.7	19900812	9999	9999	0	0	0
GHCND:USC00417388	RAINBOW TX US	197.5	32.26667	-97.7	19900813	9999	9999	0	0	0
GHCND:USC00417388	RAINBOW TX US	197.5	32.26667	-97.7	19900814	9999	9999	0	0	0
GHCND:USC00417388	RAINBOW TX US	197.5	32.26667	-97.7	19900815	9999	9999	0	0	0
GHCND:USC00417388	RAINBOW TX US	197.5	32.26667	-97.7	19900816	9999	9999	0	0	0
GHCND:USC00417388	RAINBOW TX US	197.5	32.26667	-97.7	19900817	9999	9999	0	0	0
GHCND:USC00417388	RAINBOW TX US	197.5	32.26667	-97.7	19900818	9999	9999	0	0	0
GHCND:USC00417388	RAINBOW TX US	197.5	32.26667	-97.7	19900819	9999	9999	0	0	0
GHCND:USC00417388	RAINBOW TX US	197.5	32.26667	-97.7	19900820	9999	9999	0	0	0
GHCND:USC00417388	RAINBOW TX US	197.5	32.26667	-97.7	19900821	9999	9999	0	0	0
GHCND:USC00417388	RAINBOW TX US	197.5	32.26667	-97.7	19900822	9999	9999	0	0	0
GHCND:USC00417388	RAINBOW TX US	197.5	32.26667	-97.7	19900823	9999	9999	0	0	0
GHCND:USC00417388	RAINBOW TX US	197.5	32.26667	-97.7	19900824	9999	9999	0	0	0
GHCND:USC00417388	RAINBOW TX US	197.5	32.26667	-97.7	19900825	9999	9999	0	0	0
GHCND:USC00417388	RAINBOW TX US	197.5	32.26667	-97.7	19900826	9999	9999	0	0	0
GHCND:USC00417388	RAINBOW TX US	197.5	32.26667	-97.7	19900827	9999	9999	0	0	0
GHCND:USC00417388	RAINBOW TX US	197.5	32.26667	-97.7	19900828	9999	9999	0	0	0
GHCND:USC00417388	RAINBOW TX US	197.5	32.26667	-97.7	19900829	9999	9999	0	0	0
GHCND:USC00417388	RAINBOW TX US	197.5	32.26667	-97.7	19900830	9999	9999	0	0	0

STATION	STATION_NAME	ELEVATION	LATITUDE	LONGITUDE	DATE	DAPR	MDPR	PRCP	SNOW	SNWD
GHCND:USC00417388	RAINBOW TX US	197.5	32.26667	-97.7	19900831	9999	9999	0	0	0
GHCND:USC00417388	RAINBOW TX US	197.5	32.26667	-97.7	19900901	9999	9999	0	0	0
GHCND:USC00417388	RAINBOW TX US	197.5	32.26667	-97.7	19900902	9999	9999	102	0	0
GHCND:USC00417388	RAINBOW TX US	197.5	32.26667	-97.7	19900903	9999	9999	0	0	0
GHCND:USC00417388	RAINBOW TX US	197.5	32.26667	-97.7	19900904	9999	9999	0	0	0
GHCND:USC00417388	RAINBOW TX US	197.5	32.26667	-97.7	19900905	9999	9999	0	0	0
GHCND:USC00417388	RAINBOW TX US	197.5	32.26667	-97.7	19900906	9999	9999	0	0	0
GHCND:USC00417388	RAINBOW TX US	197.5	32.26667	-97.7	19900907	9999	9999	0	0	0
GHCND:USC00417388	RAINBOW TX US	197.5	32.26667	-97.7	19900908	9999	9999	0	0	0
GHCND:USC00417388	RAINBOW TX US	197.5	32.26667	-97.7	19900909	9999	9999	114	0	0
GHCND:USC00417388	RAINBOW TX US	197.5	32.26667	-97.7	19900910	9999	9999	0	0	0
GHCND:USC00417388	RAINBOW TX US	197.5	32.26667	-97.7	19900911	9999	9999	0	0	0
GHCND:USC00417388	RAINBOW TX US	197.5	32.26667	-97.7	19900912	9999	9999	0	0	0
GHCND:USC00417388	RAINBOW TX US	197.5	32.26667	-97.7	19900913	9999	9999	0	0	0
GHCND:USC00417388	RAINBOW TX US	197.5	32.26667	-97.7	19900914	9999	9999	0	0	0
GHCND:USC00417388	RAINBOW TX US	197.5	32.26667	-97.7	19900915	9999	9999	0	0	0
GHCND:USC00417388	RAINBOW TX US	197.5	32.26667	-97.7	19900916	9999	9999	0	0	0
GHCND:USC00417388	RAINBOW TX US	197.5	32.26667	-97.7	19900917	9999	9999	0	0	0
GHCND:USC00417388	RAINBOW TX US	197.5	32.26667	-97.7	19900918	9999	9999	0	0	0
GHCND:USC00417388	RAINBOW TX US	197.5	32.26667	-97.7	19900919	9999	9999	0	0	0
GHCND:USC00417388	RAINBOW TX US	197.5	32.26667	-97.7	19900920	9999	9999	0	0	0
GHCND:USC00417388	RAINBOW TX US	197.5	32.26667	-97.7	19900921	9999	9999	152	0	0
GHCND:USC00417388	RAINBOW TX US	197.5	32.26667	-97.7	19900922	9999	9999	102	0	0
GHCND:USC00417388	RAINBOW TX US	197.5	32.26667	-97.7	19900923	9999	9999	0	0	0
GHCND:USC00417388	RAINBOW TX US	197.5	32.26667	-97.7	19900924	9999	9999	0	0	0
GHCND:USC00417388	RAINBOW TX US	197.5	32.26667	-97.7	19900925	9999	9999	0	0	0
GHCND:USC00417388	RAINBOW TX US	197.5	32.26667	-97.7	19900926	9999	9999	0	0	0
GHCND:USC00417388	RAINBOW TX US	197.5	32.26667	-97.7	19900927	9999	9999	0	0	0
GHCND:USC00417388	RAINBOW TX US	197.5	32.26667	-97.7	19900928	9999	9999	0	0	0
GHCND:USC00417388	RAINBOW TX US	197.5	32.26667	-97.7	19900929	9999	9999	0	0	0
GHCND:USC00417388	RAINBOW TX US	197.5	32.26667	-97.7	19900930	9999	9999	0	0	0
GHCND:USC00417388	RAINBOW TX US	197.5	32.26667	-97.7	19901001	9999	9999	0	0	0
GHCND:USC00417388	RAINBOW TX US	197.5	32.26667	-97.7	19901002	9999	9999	0	0	0
GHCND:USC00417388	RAINBOW TX US	197.5	32.26667	-97.7	19901003	9999	9999	13	0	0
GHCND:USC00417388	RAINBOW TX US	197.5	32.26667	-97.7	19901004	9999	9999	76	0	0
GHCND:USC00417388	RAINBOW TX US	197.5	32.26667	-97.7	19901005	9999	9999	0	0	0
GHCND:USC00417388	RAINBOW TX US	197.5	32.26667	-97.7	19901006	9999	9999	0	0	0
GHCND:USC00417388	RAINBOW TX US	197.5	32.26667	-97.7	19901007	9999	9999	0	0	0
GHCND:USC00417388	RAINBOW TX US	197.5	32.26667	-97.7	19901008	9999	9999	0	0	0
GHCND:USC00417388	RAINBOW TX US	197.5	32.26667	-97.7	19901009	9999	9999	343	0	0
GHCND:USC00417388	RAINBOW TX US	197.5	32.26667	-97.7	19901010	9999	9999	0	0	0

STATION	STATION_NAME	ELEVATION	LATITUDE	LONGITUDE	DATE	DAPR	MDPR	PRCP	SNOW	SNWD
GHCND:USC00417388	RAINBOW TX US	197.5	32.26667	-97.7	19901011	9999	9999	0	0	0
GHCND:USC00417388	RAINBOW TX US	197.5	32.26667	-97.7	19901012	9999	9999	0	0	0
GHCND:USC00417388	RAINBOW TX US	197.5	32.26667	-97.7	19901013	9999	9999	0	0	0
GHCND:USC00417388	RAINBOW TX US	197.5	32.26667	-97.7	19901014	9999	9999	0	0	0
GHCND:USC00417388	RAINBOW TX US	197.5	32.26667	-97.7	19901015	9999	9999	0	0	0
GHCND:USC00417388	RAINBOW TX US	197.5	32.26667	-97.7	19901016	9999	9999	0	0	0
GHCND:USC00417388	RAINBOW TX US	197.5	32.26667	-97.7	19901017	9999	9999	0	0	0
GHCND:USC00417388	RAINBOW TX US	197.5	32.26667	-97.7	19901018	9999	9999	0	0	0
GHCND:USC00417388	RAINBOW TX US	197.5	32.26667	-97.7	19901019	9999	9999	0	0	0
GHCND:USC00417388	RAINBOW TX US	197.5	32.26667	-97.7	19901020	9999	9999	0	0	0
GHCND:USC00417388	RAINBOW TX US	197.5	32.26667	-97.7	19901021	9999	9999	0	0	0
GHCND:USC00417388	RAINBOW TX US	197.5	32.26667	-97.7	19901022	9999	9999	0	0	0
GHCND:USC00417388	RAINBOW TX US	197.5	32.26667	-97.7	19901023	9999	9999	0	0	0
GHCND:USC00417388	RAINBOW TX US	197.5	32.26667	-97.7	19901024	9999	9999	0	0	0
GHCND:USC00417388	RAINBOW TX US	197.5	32.26667	-97.7	19901025	9999	9999	0	0	0
GHCND:USC00417388	RAINBOW TX US	197.5	32.26667	-97.7	19901026	9999	9999	0	0	0
GHCND:USC00417388	RAINBOW TX US	197.5	32.26667	-97.7	19901027	9999	9999	0	0	0
GHCND:USC00417388	RAINBOW TX US	197.5	32.26667	-97.7	19901028	9999	9999	0	0	0
GHCND:USC00417388	RAINBOW TX US	197.5	32.26667	-97.7	19901029	9999	9999	0	0	0
GHCND:USC00417388	RAINBOW TX US	197.5	32.26667	-97.7	19901030	9999	9999	0	0	0
GHCND:USC00417388	RAINBOW TX US	197.5	32.26667	-97.7	19901031	9999	9999	0	0	0
GHCND:USC00417388	RAINBOW TX US	197.5	32.26667	-97.7	19901101	9999	9999	0	0	0
GHCND:USC00417388	RAINBOW TX US	197.5	32.26667	-97.7	19901102	9999	9999	0	0	0
GHCND:USC00417388	RAINBOW TX US	197.5	32.26667	-97.7	19901103	9999	9999	0	0	0
GHCND:USC00417388	RAINBOW TX US	197.5	32.26667	-97.7	19901104	9999	9999	127	0	0
GHCND:USC00417388	RAINBOW TX US	197.5	32.26667	-97.7	19901105	9999	9999	0	0	0
GHCND:USC00417388	RAINBOW TX US	197.5	32.26667	-97.7	19901106	9999	9999	0	0	0
GHCND:USC00417388	RAINBOW TX US	197.5	32.26667	-97.7	19901107	9999	9999	191	0	0
GHCND:USC00417388	RAINBOW TX US	197.5	32.26667	-97.7	19901108	9999	9999	0	0	0
GHCND:USC00417388	RAINBOW TX US	197.5	32.26667	-97.7	19901109	9999	9999	203	0	0
GHCND:USC00417388	RAINBOW TX US	197.5	32.26667	-97.7	19901110	9999	9999	0	0	0
GHCND:USC00417388	RAINBOW TX US	197.5	32.26667	-97.7	19901111	9999	9999	0	0	0
GHCND:USC00417388	RAINBOW TX US	197.5	32.26667	-97.7	19901112	9999	9999	0	0	0
GHCND:USC00417388	RAINBOW TX US	197.5	32.26667	-97.7	19901113	9999	9999	0	0	0
GHCND:USC00417388	RAINBOW TX US	197.5	32.26667	-97.7	19901114	9999	9999	0	0	0
GHCND:USC00417388	RAINBOW TX US	197.5	32.26667	-97.7	19901115	9999	9999	0	0	0
GHCND:USC00417388	RAINBOW TX US	197.5	32.26667	-97.7	19901116	9999	9999	0	0	0
GHCND:USC00417388	RAINBOW TX US	197.5	32.26667	-97.7	19901117	9999	9999	0	0	0
GHCND:USC00417388	RAINBOW TX US	197.5	32.26667	-97.7	19901118	9999	9999	0	0	0
GHCND:USC00417388	RAINBOW TX US	197.5	32.26667	-97.7	19901119	9999	9999	0	0	0
GHCND:USC00417388	RAINBOW TX US	197.5	32.26667	-97.7	19901120	9999	9999	0	0	0

STATION	STATION_NAME	ELEVATION	LATITUDE	LONGITUDE	DATE	DAPR	MDPR	PRCP	SNOW	SNWD
GHCND:USC00417388	RAINBOW TX US	197.5	32.26667	-97.7	19901121	9999	9999	0	0	0
GHCND:USC00417388	RAINBOW TX US	197.5	32.26667	-97.7	19901122	9999	9999	89	0	0
GHCND:USC00417388	RAINBOW TX US	197.5	32.26667	-97.7	19901123	9999	9999	0	0	0
GHCND:USC00417388	RAINBOW TX US	197.5	32.26667	-97.7	19901124	9999	9999	0	0	0
GHCND:USC00417388	RAINBOW TX US	197.5	32.26667	-97.7	19901125	9999	9999	0	0	0
GHCND:USC00417388	RAINBOW TX US	197.5	32.26667	-97.7	19901126	9999	9999	0	0	0
GHCND:USC00417388	RAINBOW TX US	197.5	32.26667	-97.7	19901127	9999	9999	0	0	0
GHCND:USC00417388	RAINBOW TX US	197.5	32.26667	-97.7	19901128	9999	9999	0	0	0
GHCND:USC00417388	RAINBOW TX US	197.5	32.26667	-97.7	19901129	9999	9999	0	0	0
GHCND:USC00417388	RAINBOW TX US	197.5	32.26667	-97.7	19901130	9999	9999	0	0	0
GHCND:USC00417388	RAINBOW TX US	197.5	32.26667	-97.7	19901201	9999	9999	0	0	0
GHCND:USC00417388	RAINBOW TX US	197.5	32.26667	-97.7	19901202	9999	9999	0	0	0
GHCND:USC00417388	RAINBOW TX US	197.5	32.26667	-97.7	19901203	9999	9999	102	0	0
GHCND:USC00417388	RAINBOW TX US	197.5	32.26667	-97.7	19901204	9999	9999	0	0	0
GHCND:USC00417388	RAINBOW TX US	197.5	32.26667	-97.7	19901205	9999	9999	0	0	0
GHCND:USC00417388	RAINBOW TX US	197.5	32.26667	-97.7	19901206	9999	9999	0	0	0
GHCND:USC00417388	RAINBOW TX US	197.5	32.26667	-97.7	19901207	9999	9999	0	0	0
GHCND:USC00417388	RAINBOW TX US	197.5	32.26667	-97.7	19901208	9999	9999	0	0	0
GHCND:USC00417388	RAINBOW TX US	197.5	32.26667	-97.7	19901209	9999	9999	0	0	0
GHCND:USC00417388	RAINBOW TX US	197.5	32.26667	-97.7	19901210	9999	9999	0	0	0
GHCND:USC00417388	RAINBOW TX US	197.5	32.26667	-97.7	19901211	9999	9999	0	0	0
GHCND:USC00417388	RAINBOW TX US	197.5	32.26667	-97.7	19901212	9999	9999	0	0	0
GHCND:USC00417388	RAINBOW TX US	197.5	32.26667	-97.7	19901213	9999	9999	0	0	0
GHCND:USC00417388	RAINBOW TX US	197.5	32.26667	-97.7	19901214	9999	9999	0	0	0
GHCND:USC00417388	RAINBOW TX US	197.5	32.26667	-97.7	19901215	9999	9999	0	0	0
GHCND:USC00417388	RAINBOW TX US	197.5	32.26667	-97.7	19901216	9999	9999	0	0	0
GHCND:USC00417388	RAINBOW TX US	197.5	32.26667	-97.7	19901217	9999	9999	0	0	0
GHCND:USC00417388	RAINBOW TX US	197.5	32.26667	-97.7	19901218	9999	9999	0	0	0
GHCND:USC00417388	RAINBOW TX US	197.5	32.26667	-97.7	19901219	9999	9999	0	0	0
GHCND:USC00417388	RAINBOW TX US	197.5	32.26667	-97.7	19901220	9999	9999	0	0	0
GHCND:USC00417388	RAINBOW TX US	197.5	32.26667	-97.7	19901221	9999	9999	0	0	0
GHCND:USC00417388	RAINBOW TX US	197.5	32.26667	-97.7	19901222	9999	9999	0	0	0
GHCND:USC00417388	RAINBOW TX US	197.5	32.26667	-97.7	19901223	9999	9999	0	0	0
GHCND:USC00417388	RAINBOW TX US	197.5	32.26667	-97.7	19901224	9999	9999	0	0	0
GHCND:USC00417388	RAINBOW TX US	197.5	32.26667	-97.7	19901225	9999	9999	0	0	0
GHCND:USC00417388	RAINBOW TX US	197.5	32.26667	-97.7	19901226	9999	9999	0	0	0
GHCND:USC00417388	RAINBOW TX US	197.5	32.26667	-97.7	19901227	9999	9999	76	0	0
GHCND:USC00417388	RAINBOW TX US	197.5	32.26667	-97.7	19901228	9999	9999	0	0	0
GHCND:USC00417388	RAINBOW TX US	197.5	32.26667	-97.7	19901229	9999	9999	38	0	0
GHCND:USC00417388	RAINBOW TX US	197.5	32.26667	-97.7	19901230	9999	9999	0	0	0
GHCND:USC00417388	RAINBOW TX US	197.5	32.26667	-97.7	19901231	9999	9999	0	0	0

STATION	STATION_NAME	ELEVATION	LATITUDE	LONGITUDE	DATE	DAPR	MDPR	PRCP	SNOW	SNWD	
GHCND:USC00417388	RAINBOW TX US	197.5	32.26667	-97.7	19910101	9999	9999	0	0	0	
GHCND:USC00417388	RAINBOW TX US	197.5	32.26667	-97.7	19910102	9999	9999	0	0	0	
GHCND:USC00417388	RAINBOW TX US	197.5	32.26667	-97.7	19910103	9999	9999	0	0	0	
GHCND:USC00417388	RAINBOW TX US	197.5	32.26667	-97.7	19910104	9999	9999	0	0	0	
GHCND:USC00417388	RAINBOW TX US	197.5	32.26667	-97.7	19910105	9999	9999	25	0	0	
GHCND:USC00417388	RAINBOW TX US	197.5	32.26667	-97.7	19910106	9999	9999	51	0	0	
GHCND:USC00417388	RAINBOW TX US	197.5	32.26667	-97.7	19910107	9999	9999	0	0	0	
GHCND:USC00417388	RAINBOW TX US	197.5	32.26667	-97.7	19910108	9999	9999	0	0	0	
GHCND:USC00417388	RAINBOW TX US	197.5	32.26667	-97.7	19910109	9999	9999	0	0	0	
GHCND:USC00417388	RAINBOW TX US	197.5	32.26667	-97.7	19910110	9999	9999	279	0	0	
GHCND:USC00417388	RAINBOW TX US	197.5	32.26667	-97.7	19910111	9999	9999	0	0	0	
GHCND:USC00417388	RAINBOW TX US	197.5	32.26667	-97.7	19910112	9999	9999	0	0	0	
GHCND:USC00417388	RAINBOW TX US	197.5	32.26667	-97.7	19910113	9999	9999	0	0	0	
GHCND:USC00417388	RAINBOW TX US	197.5	32.26667	-97.7	19910114	9999	9999	0	0	0	
GHCND:USC00417388	RAINBOW TX US	197.5	32.26667	-97.7	19910115	9999	9999	0	0	0	
GHCND:USC00417388	RAINBOW TX US	197.5	32.26667	-97.7	19910116	9999	9999	0	0	0	
GHCND:USC00417388	RAINBOW TX US	197.5	32.26667	-97.7	19910117	9999	9999	0	0	0	
GHCND:USC00417388	RAINBOW TX US	197.5	32.26667	-97.7	19910118	9999	9999	203	0	0	
GHCND:USC00417388	RAINBOW TX US	197.5	32.26667	-97.7	19910119	9999	9999	0	0	0	
GHCND:USC00417388	RAINBOW TX US	197.5	32.26667	-97.7	19910120	9999	9999	0	0	0	
GHCND:USC00417388	RAINBOW TX US	197.5	32.26667	-97.7	19910121	9999	9999	0	0	0	
GHCND:USC00417388	RAINBOW TX US	197.5	32.26667	-97.7	19910122	9999	9999	0	0	0	
GHCND:USC00417388	RAINBOW TX US	197.5	32.26667	-97.7	19910123	9999	9999	0	0	0	
GHCND:USC00417388	RAINBOW TX US	197.5	32.26667	-97.7	19910124	9999	9999	51	0	0	
GHCND:USC00417388	RAINBOW TX US	197.5	32.26667	-97.7	19910125	9999	9999	0	0	0	
GHCND:USC00417388	RAINBOW TX US	197.5	32.26667	-97.7	19910126	9999	9999	0	0	0	
GHCND:USC00417388	RAINBOW TX US	197.5	32.26667	-97.7	19910127	9999	9999	0	0	0	
GHCND:USC00417388	RAINBOW TX US	197.5	32.26667	-97.7	19910128	9999	9999	0	0	0	
GHCND:USC00417388	RAINBOW TX US	197.5	32.26667	-97.7	19910129	9999	9999	0	0	0	
GHCND:USC00417388	RAINBOW TX US	197.5	32.26667	-97.7	19910130	9999	9999	0	0	0	
GHCND:USC00417388	RAINBOW TX US	197.5	32.26667	-97.7	19910131	9999	9999	0	0	0	
GHCND:USC00417388	RAINBOW TX US	197.5	32.26667	-97.7	19910201	9999	9999	0	0	0	
GHCND:USC00417388	RAINBOW TX US	197.5	32.26667	-97.7	19910202	9999	9999	0	0	0	
GHCND:USC00417388	RAINBOW TX US	197.5	32.26667	-97.7	19910203	9999	9999	0	0	0	
GHCND:USC00417388	RAINBOW TX US	197.5	32.26667	-97.7	19910204	9999	9999	76	0	0	
GHCND:USC00417388	RAINBOW TX US	197.5	32.26667	-97.7	19910205	9999	9999	0	0	0	
GHCND:USC00417388	RAINBOW TX US	197.5	32.26667	-97.7	19910206	9999	9999	0	0	0	
GHCND:USC00417388	RAINBOW TX US	197.5	32.26667	-97.7	19910207	9999	9999	0	0	0	
GHCND:USC00417388	RAINBOW TX US	197.5	32.26667	-97.7	19910208	9999	9999	0	0	0	
GHCND:USC00417388	RAINBOW TX US	197.5	32.26667	-97.7	19910209	9999	9999	0	0	0	
GHCND:USC00417388	RAINBOW TX US	197.5	32.26667	-97.7	19910210	9999	9999	0	0	0	

STATION	STATION_NAME	ELEVATION	LATITUDE	LONGITUDE	DATE	DAPR	MDPR	PRCP	SNOW	SNWD	
GHCND:USC00417388	RAINBOW TX US	197.5	32.26667	-97.7	19910211	9999	9999	0	0	0	
GHCND:USC00417388	RAINBOW TX US	197.5	32.26667	-97.7	19910212	9999	9999	13	0	0	
GHCND:USC00417388	RAINBOW TX US	197.5	32.26667	-97.7	19910213	9999	9999	0	0	0	
GHCND:USC00417388	RAINBOW TX US	197.5	32.26667	-97.7	19910214	9999	9999	0	0	0	
GHCND:USC00417388	RAINBOW TX US	197.5	32.26667	-97.7	19910215	9999	9999	0	0	0	
GHCND:USC00417388	RAINBOW TX US	197.5	32.26667	-97.7	19910216	9999	9999	0	0	0	
GHCND:USC00417388	RAINBOW TX US	197.5	32.26667	-97.7	19910217	9999	9999	0	0	0	
GHCND:USC00417388	RAINBOW TX US	197.5	32.26667	-97.7	19910218	9999	9999	0	0	0	
GHCND:USC00417388	RAINBOW TX US	197.5	32.26667	-97.7	19910219	9999	9999	0	0	0	
GHCND:USC00417388	RAINBOW TX US	197.5	32.26667	-97.7	19910220	9999	9999	0	0	0	
GHCND:USC00417388	RAINBOW TX US	197.5	32.26667	-97.7	19910221	9999	9999	0	0	0	
GHCND:USC00417388	RAINBOW TX US	197.5	32.26667	-97.7	19910222	9999	9999	102	0	0	
GHCND:USC00417388	RAINBOW TX US	197.5	32.26667	-97.7	19910223	9999	9999	0	0	0	
GHCND:USC00417388	RAINBOW TX US	197.5	32.26667	-97.7	19910224	9999	9999	0	0	0	
GHCND:USC00417388	RAINBOW TX US	197.5	32.26667	-97.7	19910225	9999	9999	0	0	0	
GHCND:USC00417388	RAINBOW TX US	197.5	32.26667	-97.7	19910226	9999	9999	0	0	0	
GHCND:USC00417388	RAINBOW TX US	197.5	32.26667	-97.7	19910227	9999	9999	0	0	0	
GHCND:USC00417388	RAINBOW TX US	197.5	32.26667	-97.7	19910228	9999	9999	0	0	0	
GHCND:USC00417388	RAINBOW TX US	197.5	32.26667	-97.7	19910301	9999	9999	25	0	0	
GHCND:USC00417388	RAINBOW TX US	197.5	32.26667	-97.7	19910302	9999	9999	0	0	0	
GHCND:USC00417388	RAINBOW TX US	197.5	32.26667	-97.7	19910303	9999	9999	0	0	0	
GHCND:USC00417388	RAINBOW TX US	197.5	32.26667	-97.7	19910304	9999	9999	0	0	0	
GHCND:USC00417388	RAINBOW TX US	197.5	32.26667	-97.7	19910305	9999	9999	0	0	0	
GHCND:USC00417388	RAINBOW TX US	197.5	32.26667	-97.7	19910306	9999	9999	0	0	0	
GHCND:USC00417388	RAINBOW TX US	197.5	32.26667	-97.7	19910307	9999	9999	0	0	0	
GHCND:USC00417388	RAINBOW TX US	197.5	32.26667	-97.7	19910308	9999	9999	0	0	0	
GHCND:USC00417388	RAINBOW TX US	197.5	32.26667	-97.7	19910309	9999	9999	0	0	0	
GHCND:USC00417388	RAINBOW TX US	197.5	32.26667	-97.7	19910310	9999	9999	0	0	0	
GHCND:USC00417388	RAINBOW TX US	197.5	32.26667	-97.7	19910311	9999	9999	0	0	0	
GHCND:USC00417388	RAINBOW TX US	197.5	32.26667	-97.7	19910312	9999	9999	0	0	0	
GHCND:USC00417388	RAINBOW TX US	197.5	32.26667	-97.7	19910313	9999	9999	0	0	0	
GHCND:USC00417388	RAINBOW TX US	197.5	32.26667	-97.7	19910314	9999	9999	0	0	0	
GHCND:USC00417388	RAINBOW TX US	197.5	32.26667	-97.7	19910315	9999	9999	0	0	0	
GHCND:USC00417388	RAINBOW TX US	197.5	32.26667	-97.7	19910316	9999	9999	0	0	0	
GHCND:USC00417388	RAINBOW TX US	197.5	32.26667	-97.7	19910317	9999	9999	0	0	0	
GHCND:USC00417388	RAINBOW TX US	197.5	32.26667	-97.7	19910318	9999	9999	0	0	0	
GHCND:USC00417388	RAINBOW TX US	197.5	32.26667	-97.7	19910319	9999	9999	0	0	0	
GHCND:USC00417388	RAINBOW TX US	197.5	32.26667	-97.7	19910320	9999	9999	0	0	0	
GHCND:USC00417388	RAINBOW TX US	197.5	32.26667	-97.7	19910321	9999	9999	0	0	0	
GHCND:USC00417388	RAINBOW TX US	197.5	32.26667	-97.7	19910322	9999	9999	0	0	0	
GHCND:USC00417388	RAINBOW TX US	197.5	32.26667	-97.7	19910323	9999	9999	0	0	0	



STATION	STATION_NAME	ELEVATION	LATITUDE	LONGITUDE	DATE	DAPR	MDPR	PRCP	SNOW	SNWD	
GHCND:USC00417388	RAINBOW TX US	197.5	32.26667	-97.7	19910324	9999	9999	0	0	0	
GHCND:USC00417388	RAINBOW TX US	197.5	32.26667	-97.7	19910325	9999	9999	0	0	0	
GHCND:USC00417388	RAINBOW TX US	197.5	32.26667	-97.7	19910326	9999	9999	0	0	0	
GHCND:USC00417388	RAINBOW TX US	197.5	32.26667	-97.7	19910327	9999	9999	64	0	0	
GHCND:USC00417388	RAINBOW TX US	197.5	32.26667	-97.7	19910328	9999	9999	0	0	0	
GHCND:USC00417388	RAINBOW TX US	197.5	32.26667	-97.7	19910329	9999	9999	0	0	0	
GHCND:USC00417388	RAINBOW TX US	197.5	32.26667	-97.7	19910330	9999	9999	0	0	0	
GHCND:USC00417388	RAINBOW TX US	197.5	32.26667	-97.7	19910331	9999	9999	0	0	0	
GHCND:USC00417388	RAINBOW TX US	197.5	32.26667	-97.7	19910401	9999	9999	0	0	0	
GHCND:USC00417388	RAINBOW TX US	197.5	32.26667	-97.7	19910402	9999	9999	0	0	0	
GHCND:USC00417388	RAINBOW TX US	197.5	32.26667	-97.7	19910403	9999	9999	0	0	0	
GHCND:USC00417388	RAINBOW TX US	197.5	32.26667	-97.7	19910404	9999	9999	0	0	0	
GHCND:USC00417388	RAINBOW TX US	197.5	32.26667	-97.7	19910405	9999	9999	0	0	0	
GHCND:USC00417388	RAINBOW TX US	197.5	32.26667	-97.7	19910406	9999	9999	0	0	0	
GHCND:USC00417388	RAINBOW TX US	197.5	32.26667	-97.7	19910407	9999	9999	0	0	0	
GHCND:USC00417388	RAINBOW TX US	197.5	32.26667	-97.7	19910408	9999	9999	0	0	0	
GHCND:USC00417388	RAINBOW TX US	197.5	32.26667	-97.7	19910409	9999	9999	0	0	0	
GHCND:USC00417388	RAINBOW TX US	197.5	32.26667	-97.7	19910410	9999	9999	0	0	0	
GHCND:USC00417388	RAINBOW TX US	197.5	32.26667	-97.7	19910411	9999	9999	64	0	0	
GHCND:USC00417388	RAINBOW TX US	197.5	32.26667	-97.7	19910412	9999	9999	0	0	0	
GHCND:USC00417388	RAINBOW TX US	197.5	32.26667	-97.7	19910413	9999	9999	152	0	0	
GHCND:USC00417388	RAINBOW TX US	197.5	32.26667	-97.7	19910414	9999	9999	432	0	0	
GHCND:USC00417388	RAINBOW TX US	197.5	32.26667	-97.7	19910415	9999	9999	0	0	0	
GHCND:USC00417388	RAINBOW TX US	197.5	32.26667	-97.7	19910416	9999	9999	0	0	0	
GHCND:USC00417388	RAINBOW TX US	197.5	32.26667	-97.7	19910417	9999	9999	0	0	0	
GHCND:USC00417388	RAINBOW TX US	197.5	32.26667	-97.7	19910418	9999	9999	102	0	0	
GHCND:USC00417388	RAINBOW TX US	197.5	32.26667	-97.7	19910419	9999	9999	0	0	0	
GHCND:USC00417388	RAINBOW TX US	197.5	32.26667	-97.7	19910420	9999	9999	0	0	0	
GHCND:USC00417388	RAINBOW TX US	197.5	32.26667	-97.7	19910421	9999	9999	0	0	0	
GHCND:USC00417388	RAINBOW TX US	197.5	32.26667	-97.7	19910422	9999	9999	0	0	0	
GHCND:USC00417388	RAINBOW TX US	197.5	32.26667	-97.7	19910423	9999	9999	0	0	0	
GHCND:USC00417388	RAINBOW TX US	197.5	32.26667	-97.7	19910424	9999	9999	0	0	0	
GHCND:USC00417388	RAINBOW TX US	197.5	32.26667	-97.7	19910425	9999	9999	89	0	0	
GHCND:USC00417388	RAINBOW TX US	197.5	32.26667	-97.7	19910426	9999	9999	0	0	0	
GHCND:USC00417388	RAINBOW TX US	197.5	32.26667	-97.7	19910427	9999	9999	0	0	0	
GHCND:USC00417388	RAINBOW TX US	197.5	32.26667	-97.7	19910428	9999	9999	0	0	0	
GHCND:USC00417388	RAINBOW TX US	197.5	32.26667	-97.7	19910429	9999	9999	102	0	0	
GHCND:USC00417388	RAINBOW TX US	197.5	32.26667	-97.7	19910430	9999	9999	0	0	0	
GHCND:USC00417388	RAINBOW TX US	197.5	32.26667	-97.7	19910501	9999	9999	0	0	0	
GHCND:USC00417388	RAINBOW TX US	197.5	32.26667	-97.7	19910502	9999	9999	0	0	0	
GHCND:USC00417388	RAINBOW TX US	197.5	32.26667	-97.7	19910503	9999	9999	0	0	0	

STATION	STATION_NAME	ELEVATION	LATITUDE	LONGITUDE	DATE	DAPR	MDPR	PRCP	SNOW	SNWD
GHCND:USC00417388	RAINBOW TX US	197.5	32.26667	-97.7	19910504	9999	9999	51	0	0
GHCND:USC00417388	RAINBOW TX US	197.5	32.26667	-97.7	19910505	9999	9999	76	0	0
GHCND:USC00417388	RAINBOW TX US	197.5	32.26667	-97.7	19910506	9999	9999	0	0	0
GHCND:USC00417388	RAINBOW TX US	197.5	32.26667	-97.7	19910507	9999	9999	0	0	0
GHCND:USC00417388	RAINBOW TX US	197.5	32.26667	-97.7	19910508	9999	9999	419	0	0
GHCND:USC00417388	RAINBOW TX US	197.5	32.26667	-97.7	19910509	9999	9999	0	0	0
GHCND:USC00417388	RAINBOW TX US	197.5	32.26667	-97.7	19910510	9999	9999	0	0	0
GHCND:USC00417388	RAINBOW TX US	197.5	32.26667	-97.7	19910511	9999	9999	0	0	0
GHCND:USC00417388	RAINBOW TX US	197.5	32.26667	-97.7	19910512	9999	9999	0	0	0
GHCND:USC00417388	RAINBOW TX US	197.5	32.26667	-97.7	19910513	9999	9999	0	0	0
GHCND:USC00417388	RAINBOW TX US	197.5	32.26667	-97.7	19910514	9999	9999	0	0	0
GHCND:USC00417388	RAINBOW TX US	197.5	32.26667	-97.7	19910515	9999	9999	114	0	0
GHCND:USC00417388	RAINBOW TX US	197.5	32.26667	-97.7	19910516	9999	9999	0	0	0
GHCND:USC00417388	RAINBOW TX US	197.5	32.26667	-97.7	19910517	9999	9999	0	0	0
GHCND:USC00417388	RAINBOW TX US	197.5	32.26667	-97.7	19910518	9999	9999	0	0	0
GHCND:USC00417388	RAINBOW TX US	197.5	32.26667	-97.7	19910519	9999	9999	0	0	0
GHCND:USC00417388	RAINBOW TX US	197.5	32.26667	-97.7	19910520	9999	9999	0	0	0
GHCND:USC00417388	RAINBOW TX US	197.5	32.26667	-97.7	19910521	9999	9999	0	0	0
GHCND:USC00417388	RAINBOW TX US	197.5	32.26667	-97.7	19910522	9999	9999	0	0	0
GHCND:USC00417388	RAINBOW TX US	197.5	32.26667	-97.7	19910523	9999	9999	114	0	0
GHCND:USC00417388	RAINBOW TX US	197.5	32.26667	-97.7	19910524	9999	9999	0	0	0
GHCND:USC00417388	RAINBOW TX US	197.5	32.26667	-97.7	19910525	9999	9999	318	0	0
GHCND:USC00417388	RAINBOW TX US	197.5	32.26667	-97.7	19910526	9999	9999	0	0	0
GHCND:USC00417388	RAINBOW TX US	197.5	32.26667	-97.7	19910527	9999	9999	0	0	0
GHCND:USC00417388	RAINBOW TX US	197.5	32.26667	-97.7	19910528	9999	9999	0	0	0
GHCND:USC00417388	RAINBOW TX US	197.5	32.26667	-97.7	19910529	9999	9999	0	0	0
GHCND:USC00417388	RAINBOW TX US	197.5	32.26667	-97.7	19910530	9999	9999	0	0	0
GHCND:USC00417388	RAINBOW TX US	197.5	32.26667	-97.7	19910531	9999	9999	0	0	0
GHCND:USC00417388	RAINBOW TX US	197.5	32.26667	-97.7	19910601	9999	9999	0	0	0
GHCND:USC00417388	RAINBOW TX US	197.5	32.26667	-97.7	19910602	9999	9999	0	0	0
GHCND:USC00417388	RAINBOW TX US	197.5	32.26667	-97.7	19910603	9999	9999	546	0	0
GHCND:USC00417388	RAINBOW TX US	197.5	32.26667	-97.7	19910604	9999	9999	127	0	0
GHCND:USC00417388	RAINBOW TX US	197.5	32.26667	-97.7	19910605	9999	9999	0	0	0
GHCND:USC00417388	RAINBOW TX US	197.5	32.26667	-97.7	19910606	9999	9999	114	0	0
GHCND:USC00417388	RAINBOW TX US	197.5	32.26667	-97.7	19910607	9999	9999	76	0	0
GHCND:USC00417388	RAINBOW TX US	197.5	32.26667	-97.7	19910608	9999	9999	0	0	0
GHCND:USC00417388	RAINBOW TX US	197.5	32.26667	-97.7	19910609	9999	9999	0	0	0
GHCND:USC00417388	RAINBOW TX US	197.5	32.26667	-97.7	19910610	9999	9999	0	0	0
GHCND:USC00417388	RAINBOW TX US	197.5	32.26667	-97.7	19910611	9999	9999	0	0	0
GHCND:USC00417388	RAINBOW TX US	197.5	32.26667	-97.7	19910612	9999	9999	0	0	0
GHCND:USC00417388	RAINBOW TX US	197.5	32.26667	-97.7	19910613	9999	9999	0	0	0

STATION	STATION_NAME	ELEVATION	LATITUDE	LONGITUDE	DATE	DAPR	MDPR	PRCP	SNOW	SNWD	
GHCND:USC00417388	RAINBOW TX US	197.5	32.26667	-97.7	19910614	9999	9999	0	0	0	
GHCND:USC00417388	RAINBOW TX US	197.5	32.26667	-97.7	19910615	9999	9999	127	0	0	
GHCND:USC00417388	RAINBOW TX US	197.5	32.26667	-97.7	19910616	9999	9999	0	0	0	
GHCND:USC00417388	RAINBOW TX US	197.5	32.26667	-97.7	19910617	9999	9999	0	0	0	
GHCND:USC00417388	RAINBOW TX US	197.5	32.26667	-97.7	19910618	9999	9999	0	0	0	
GHCND:USC00417388	RAINBOW TX US	197.5	32.26667	-97.7	19910619	9999	9999	0	0	0	
GHCND:USC00417388	RAINBOW TX US	197.5	32.26667	-97.7	19910620	9999	9999	0	0	0	
GHCND:USC00417388	RAINBOW TX US	197.5	32.26667	-97.7	19910621	9999	9999	0	0	0	
GHCND:USC00417388	RAINBOW TX US	197.5	32.26667	-97.7	19910622	9999	9999	0	0	0	
GHCND:USC00417388	RAINBOW TX US	197.5	32.26667	-97.7	19910623	9999	9999	0	0	0	
GHCND:USC00417388	RAINBOW TX US	197.5	32.26667	-97.7	19910624	9999	9999	0	0	0	
GHCND:USC00417388	RAINBOW TX US	197.5	32.26667	-97.7	19910625	9999	9999	0	0	0	
GHCND:USC00417388	RAINBOW TX US	197.5	32.26667	-97.7	19910626	9999	9999	0	0	0	
GHCND:USC00417388	RAINBOW TX US	197.5	32.26667	-97.7	19910627	9999	9999	0	0	0	
GHCND:USC00417388	RAINBOW TX US	197.5	32.26667	-97.7	19910628	9999	9999	0	0	0	
GHCND:USC00417388	RAINBOW TX US	197.5	32.26667	-97.7	19910629	9999	9999	0	0	0	
GHCND:USC00417388	RAINBOW TX US	197.5	32.26667	-97.7	19910630	9999	9999	0	0	0	
GHCND:USC00417388	RAINBOW TX US	197.5	32.26667	-97.7	19910701	9999	9999	0	0	0	
GHCND:USC00417388	RAINBOW TX US	197.5	32.26667	-97.7	19910702	9999	9999	0	0	0	
GHCND:USC00417388	RAINBOW TX US	197.5	32.26667	-97.7	19910703	9999	9999	114	0	0	
GHCND:USC00417388	RAINBOW TX US	197.5	32.26667	-97.7	19910704	9999	9999	0	0	0	
GHCND:USC00417388	RAINBOW TX US	197.5	32.26667	-97.7	19910705	9999	9999	0	0	0	
GHCND:USC00417388	RAINBOW TX US	197.5	32.26667	-97.7	19910706	9999	9999	0	0	0	
GHCND:USC00417388	RAINBOW TX US	197.5	32.26667	-97.7	19910707	9999	9999	0	0	0	
GHCND:USC00417388	RAINBOW TX US	197.5	32.26667	-97.7	19910708	9999	9999	0	0	0	
GHCND:USC00417388	RAINBOW TX US	197.5	32.26667	-97.7	19910709	9999	9999	0	0	0	
GHCND:USC00417388	RAINBOW TX US	197.5	32.26667	-97.7	19910710	9999	9999	0	0	0	
GHCND:USC00417388	RAINBOW TX US	197.5	32.26667	-97.7	19910711	9999	9999	0	0	0	
GHCND:USC00417388	RAINBOW TX US	197.5	32.26667	-97.7	19910712	9999	9999	0	0	0	
GHCND:USC00417388	RAINBOW TX US	197.5	32.26667	-97.7	19910713	9999	9999	0	0	0	
GHCND:USC00417388	RAINBOW TX US	197.5	32.26667	-97.7	19910714	9999	9999	0	0	0	
GHCND:USC00417388	RAINBOW TX US	197.5	32.26667	-97.7	19910715	9999	9999	0	0	0	
GHCND:USC00417388	RAINBOW TX US	197.5	32.26667	-97.7	19910716	9999	9999	0	0	0	
GHCND:USC00417388	RAINBOW TX US	197.5	32.26667	-97.7	19910717	9999	9999	0	0	0	
GHCND:USC00417388	RAINBOW TX US	197.5	32.26667	-97.7	19910718	9999	9999	0	0	0	
GHCND:USC00417388	RAINBOW TX US	197.5	32.26667	-97.7	19910719	9999	9999	0	0	0	
GHCND:USC00417388	RAINBOW TX US	197.5	32.26667	-97.7	19910720	9999	9999	0	0	0	
GHCND:USC00417388	RAINBOW TX US	197.5	32.26667	-97.7	19910721	9999	9999	0	0	0	
GHCND:USC00417388	RAINBOW TX US	197.5	32.26667	-97.7	19910722	9999	9999	0	0	0	
GHCND:USC00417388	RAINBOW TX US	197.5	32.26667	-97.7	19910723	9999	9999	0	0	0	
GHCND:USC00417388	RAINBOW TX US	197.5	32.26667	-97.7	19910724	9999	9999	0	0	0	

STATION	STATION_NAME	ELEVATION	LATITUDE	LONGITUDE	DATE	DAPR	MDPR	PRCP	SNOW	SNWD	
GHCND:USC00417388	RAINBOW TX US	197.5	32.26667	-97.7	19910725	9999	9999	0	0	0	
GHCND:USC00417388	RAINBOW TX US	197.5	32.26667	-97.7	19910726	9999	9999	25	0	0	
GHCND:USC00417388	RAINBOW TX US	197.5	32.26667	-97.7	19910727	9999	9999	0	0	0	
GHCND:USC00417388	RAINBOW TX US	197.5	32.26667	-97.7	19910728	9999	9999	0	0	0	
GHCND:USC00417388	RAINBOW TX US	197.5	32.26667	-97.7	19910729	9999	9999	0	0	0	
GHCND:USC00417388	RAINBOW TX US	197.5	32.26667	-97.7	19910730	9999	9999	0	0	0	
GHCND:USC00417388	RAINBOW TX US	197.5	32.26667	-97.7	19910731	9999	9999	0	0	0	
GHCND:USC00417388	RAINBOW TX US	197.5	32.26667	-97.7	19910801	9999	9999	0	0	0	
GHCND:USC00417388	RAINBOW TX US	197.5	32.26667	-97.7	19910802	9999	9999	0	0	0	
GHCND:USC00417388	RAINBOW TX US	197.5	32.26667	-97.7	19910803	9999	9999	0	0	0	
GHCND:USC00417388	RAINBOW TX US	197.5	32.26667	-97.7	19910804	9999	9999	0	0	0	
GHCND:USC00417388	RAINBOW TX US	197.5	32.26667	-97.7	19910805	9999	9999	0	0	0	
GHCND:USC00417388	RAINBOW TX US	197.5	32.26667	-97.7	19910806	9999	9999	0	0	0	
GHCND:USC00417388	RAINBOW TX US	197.5	32.26667	-97.7	19910807	9999	9999	0	0	0	
GHCND:USC00417388	RAINBOW TX US	197.5	32.26667	-97.7	19910808	9999	9999	0	0	0	
GHCND:USC00417388	RAINBOW TX US	197.5	32.26667	-97.7	19910809	9999	9999	0	0	0	
GHCND:USC00417388	RAINBOW TX US	197.5	32.26667	-97.7	19910810	9999	9999	0	0	0	
GHCND:USC00417388	RAINBOW TX US	197.5	32.26667	-97.7	19910811	9999	9999	254	0	0	
GHCND:USC00417388	RAINBOW TX US	197.5	32.26667	-97.7	19910812	9999	9999	254	0	0	
GHCND:USC00417388	RAINBOW TX US	197.5	32.26667	-97.7	19910813	9999	9999	762	0	0	
GHCND:USC00417388	RAINBOW TX US	197.5	32.26667	-97.7	19910814	9999	9999	0	0	0	
GHCND:USC00417388	RAINBOW TX US	197.5	32.26667	-97.7	19910815	9999	9999	0	0	0	
GHCND:USC00417388	RAINBOW TX US	197.5	32.26667	-97.7	19910816	9999	9999	0	0	0	
GHCND:USC00417388	RAINBOW TX US	197.5	32.26667	-97.7	19910817	9999	9999	0	0	0	
GHCND:USC00417388	RAINBOW TX US	197.5	32.26667	-97.7	19910818	9999	9999	0	0	0	
GHCND:USC00417388	RAINBOW TX US	197.5	32.26667	-97.7	19910819	9999	9999	0	0	0	
GHCND:USC00417388	RAINBOW TX US	197.5	32.26667	-97.7	19910820	9999	9999	0	0	0	
GHCND:USC00417388	RAINBOW TX US	197.5	32.26667	-97.7	19910821	9999	9999	0	0	0	
GHCND:USC00417388	RAINBOW TX US	197.5	32.26667	-97.7	19910822	9999	9999	0	0	0	
GHCND:USC00417388	RAINBOW TX US	197.5	32.26667	-97.7	19910823	9999	9999	0	0	0	
GHCND:USC00417388	RAINBOW TX US	197.5	32.26667	-97.7	19910824	9999	9999	0	0	0	
GHCND:USC00417388	RAINBOW TX US	197.5	32.26667	-97.7	19910825	9999	9999	0	0	0	
GHCND:USC00417388	RAINBOW TX US	197.5	32.26667	-97.7	19910826	9999	9999	0	0	0	
GHCND:USC00417388	RAINBOW TX US	197.5	32.26667	-97.7	19910827	9999	9999	0	0	0	
GHCND:USC00417388	RAINBOW TX US	197.5	32.26667	-97.7	19910828	9999	9999	0	0	0	
GHCND:USC00417388	RAINBOW TX US	197.5	32.26667	-97.7	19910829	9999	9999	89	0	0	
GHCND:USC00417388	RAINBOW TX US	197.5	32.26667	-97.7	19910830	9999	9999	51	0	0	
GHCND:USC00417388	RAINBOW TX US	197.5	32.26667	-97.7	19910831	9999	9999	267	0	0	
GHCND:USC00417388	RAINBOW TX US	197.5	32.26667	-97.7	19910901	9999	9999	51	0	0	
GHCND:USC00417388	RAINBOW TX US	197.5	32.26667	-97.7	19910902	9999	9999	0	0	0	
GHCND:USC00417388	RAINBOW TX US	197.5	32.26667	-97.7	19910903	9999	9999	0	0	0	

STATION	STATION_NAME	ELEVATION	LATITUDE	LONGITUDE	DATE	DAPR	MDPR	PRCP	SNOW	SNWD
GHCND:USC00417388	RAINBOW TX US	197.5	32.26667	-97.7	19910904	9999	9999	51	0	0
GHCND:USC00417388	RAINBOW TX US	197.5	32.26667	-97.7	19910905	9999	9999	114	0	0
GHCND:USC00417388	RAINBOW TX US	197.5	32.26667	-97.7	19910906	9999	9999	0	0	0
GHCND:USC00417388	RAINBOW TX US	197.5	32.26667	-97.7	19910907	9999	9999	0	0	0
GHCND:USC00417388	RAINBOW TX US	197.5	32.26667	-97.7	19910908	9999	9999	0	0	0
GHCND:USC00417388	RAINBOW TX US	197.5	32.26667	-97.7	19910909	9999	9999	0	0	0
GHCND:USC00417388	RAINBOW TX US	197.5	32.26667	-97.7	19910910	9999	9999	0	0	0
GHCND:USC00417388	RAINBOW TX US	197.5	32.26667	-97.7	19910911	9999	9999	0	0	0
GHCND:USC00417388	RAINBOW TX US	197.5	32.26667	-97.7	19910912	9999	9999	0	0	0
GHCND:USC00417388	RAINBOW TX US	197.5	32.26667	-97.7	19910913	9999	9999	0	0	0
GHCND:USC00417388	RAINBOW TX US	197.5	32.26667	-97.7	19910914	9999	9999	0	0	0
GHCND:USC00417388	RAINBOW TX US	197.5	32.26667	-97.7	19910915	9999	9999	0	0	0
GHCND:USC00417388	RAINBOW TX US	197.5	32.26667	-97.7	19910916	9999	9999	51	0	0
GHCND:USC00417388	RAINBOW TX US	197.5	32.26667	-97.7	19910917	9999	9999	114	0	0
GHCND:USC00417388	RAINBOW TX US	197.5	32.26667	-97.7	19910918	9999	9999	0	0	0
GHCND:USC00417388	RAINBOW TX US	197.5	32.26667	-97.7	19910919	9999	9999	419	0	0
GHCND:USC00417388	RAINBOW TX US	197.5	32.26667	-97.7	19910920	9999	9999	0	0	0
GHCND:USC00417388	RAINBOW TX US	197.5	32.26667	-97.7	19910921	9999	9999	0	0	0
GHCND:USC00417388	RAINBOW TX US	197.5	32.26667	-97.7	19910922	9999	9999	0	0	0
GHCND:USC00417388	RAINBOW TX US	197.5	32.26667	-97.7	19910923	9999	9999	0	0	0
GHCND:USC00417388	RAINBOW TX US	197.5	32.26667	-97.7	19910924	9999	9999	0	0	0
GHCND:USC00417388	RAINBOW TX US	197.5	32.26667	-97.7	19910925	9999	9999	0	0	0
GHCND:USC00417388	RAINBOW TX US	197.5	32.26667	-97.7	19910926	9999	9999	0	0	0
GHCND:USC00417388	RAINBOW TX US	197.5	32.26667	-97.7	19910927	9999	9999	0	0	0
GHCND:USC00417388	RAINBOW TX US	197.5	32.26667	-97.7	19910928	9999	9999	0	0	0
GHCND:USC00417388	RAINBOW TX US	197.5	32.26667	-97.7	19910929	9999	9999	0	0	0
GHCND:USC00417388	RAINBOW TX US	197.5	32.26667	-97.7	19910930	9999	9999	0	0	0
GHCND:USC00417388	RAINBOW TX US	197.5	32.26667	-97.7	19911001	9999	9999	0	0	0
GHCND:USC00417388	RAINBOW TX US	197.5	32.26667	-97.7	19911002	9999	9999	0	0	0
GHCND:USC00417388	RAINBOW TX US	197.5	32.26667	-97.7	19911003	9999	9999	0	0	0
GHCND:USC00417388	RAINBOW TX US	197.5	32.26667	-97.7	19911004	9999	9999	0	0	0
GHCND:USC00417388	RAINBOW TX US	197.5	32.26667	-97.7	19911005	9999	9999	0	0	0
GHCND:USC00417388	RAINBOW TX US	197.5	32.26667	-97.7	19911006	9999	9999	0	0	0
GHCND:USC00417388	RAINBOW TX US	197.5	32.26667	-97.7	19911007	9999	9999	0	0	0
GHCND:USC00417388	RAINBOW TX US	197.5	32.26667	-97.7	19911008	9999	9999	0	0	0
GHCND:USC00417388	RAINBOW TX US	197.5	32.26667	-97.7	19911009	9999	9999	0	0	0
GHCND:USC00417388	RAINBOW TX US	197.5	32.26667	-97.7	19911010	9999	9999	0	0	0
GHCND:USC00417388	RAINBOW TX US	197.5	32.26667	-97.7	19911011	9999	9999	0	0	0
GHCND:USC00417388	RAINBOW TX US	197.5	32.26667	-97.7	19911012	9999	9999	0	0	0
GHCND:USC00417388	RAINBOW TX US	197.5	32.26667	-97.7	19911013	9999	9999	0	0	0
GHCND:USC00417388	RAINBOW TX US	197.5	32.26667	-97.7	19911014	9999	9999	0	0	0

STATION	STATION_NAME	ELEVATION	LATITUDE	LONGITUDE	DATE	DAPR	MDPR	PRCP	SNOW	SNWD	
GHCND:USC00417388	RAINBOW TX US	197.5	32.26667	-97.7	19911015	9999	9999	0	0	0	
GHCND:USC00417388	RAINBOW TX US	197.5	32.26667	-97.7	19911016	9999	9999	0	0	0	
GHCND:USC00417388	RAINBOW TX US	197.5	32.26667	-97.7	19911017	9999	9999	0	0	0	
GHCND:USC00417388	RAINBOW TX US	197.5	32.26667	-97.7	19911018	9999	9999	0	0	0	
GHCND:USC00417388	RAINBOW TX US	197.5	32.26667	-97.7	19911019	9999	9999	0	0	0	
GHCND:USC00417388	RAINBOW TX US	197.5	32.26667	-97.7	19911020	9999	9999	0	0	0	
GHCND:USC00417388	RAINBOW TX US	197.5	32.26667	-97.7	19911021	9999	9999	0	0	0	
GHCND:USC00417388	RAINBOW TX US	197.5	32.26667	-97.7	19911022	9999	9999	0	0	0	
GHCND:USC00417388	RAINBOW TX US	197.5	32.26667	-97.7	19911023	9999	9999	0	0	0	
GHCND:USC00417388	RAINBOW TX US	197.5	32.26667	-97.7	19911024	9999	9999	0	0	0	
GHCND:USC00417388	RAINBOW TX US	197.5	32.26667	-97.7	19911025	9999	9999	0	0	0	
GHCND:USC00417388	RAINBOW TX US	197.5	32.26667	-97.7	19911026	9999	9999	0	0	0	
GHCND:USC00417388	RAINBOW TX US	197.5	32.26667	-97.7	19911027	9999	9999	1270	0	0	
GHCND:USC00417388	RAINBOW TX US	197.5	32.26667	-97.7	19911028	9999	9999	254	0	0	
GHCND:USC00417388	RAINBOW TX US	197.5	32.26667	-97.7	19911029	9999	9999	318	0	0	
GHCND:USC00417388	RAINBOW TX US	197.5	32.26667	-97.7	19911030	9999	9999	165	0	0	
GHCND:USC00417388	RAINBOW TX US	197.5	32.26667	-97.7	19911031	9999	9999	127	0	0	
GHCND:USC00417388	RAINBOW TX US	197.5	32.26667	-97.7	19911101	9999	9999	51	0	0	
GHCND:USC00417388	RAINBOW TX US	197.5	32.26667	-97.7	19911102	9999	9999	0	0	0	
GHCND:USC00417388	RAINBOW TX US	197.5	32.26667	-97.7	19911103	9999	9999	0	0	0	
GHCND:USC00417388	RAINBOW TX US	197.5	32.26667	-97.7	19911104	9999	9999	0	0	0	
GHCND:USC00417388	RAINBOW TX US	197.5	32.26667	-97.7	19911105	9999	9999	0	0	0	
GHCND:USC00417388	RAINBOW TX US	197.5	32.26667	-97.7	19911106	9999	9999	0	0	0	
GHCND:USC00417388	RAINBOW TX US	197.5	32.26667	-97.7	19911107	9999	9999	0	0	0	
GHCND:USC00417388	RAINBOW TX US	197.5	32.26667	-97.7	19911108	9999	9999	0	0	0	
GHCND:USC00417388	RAINBOW TX US	197.5	32.26667	-97.7	19911109	9999	9999	0	0	0	
GHCND:USC00417388	RAINBOW TX US	197.5	32.26667	-97.7	19911110	9999	9999	0	0	0	
GHCND:USC00417388	RAINBOW TX US	197.5	32.26667	-97.7	19911111	9999	9999	0	0	0	
GHCND:USC00417388	RAINBOW TX US	197.5	32.26667	-97.7	19911112	9999	9999	0	0	0	
GHCND:USC00417388	RAINBOW TX US	197.5	32.26667	-97.7	19911113	9999	9999	0	0	0	
GHCND:USC00417388	RAINBOW TX US	197.5	32.26667	-97.7	19911114	9999	9999	0	0	0	
GHCND:USC00417388	RAINBOW TX US	197.5	32.26667	-97.7	19911115	9999	9999	0	0	0	
GHCND:USC00417388	RAINBOW TX US	197.5	32.26667	-97.7	19911116	9999	9999	0	0	0	
GHCND:USC00417388	RAINBOW TX US	197.5	32.26667	-97.7	19911117	9999	9999	165	0	0	
GHCND:USC00417388	RAINBOW TX US	197.5	32.26667	-97.7	19911118	9999	9999	0	0	0	
GHCND:USC00417388	RAINBOW TX US	197.5	32.26667	-97.7	19911119	9999	9999	25	0	0	
GHCND:USC00417388	RAINBOW TX US	197.5	32.26667	-97.7	19911120	9999	9999	0	0	0	
GHCND:USC00417388	RAINBOW TX US	197.5	32.26667	-97.7	19911121	9999	9999	0	0	0	
GHCND:USC00417388	RAINBOW TX US	197.5	32.26667	-97.7	19911122	9999	9999	0	0	0	
GHCND:USC00417388	RAINBOW TX US	197.5	32.26667	-97.7	19911123	9999	9999	0	0	0	
GHCND:USC00417388	RAINBOW TX US	197.5	32.26667	-97.7	19911124	9999	9999	0	0	0	

STATION	STATION_NAME	ELEVATION	LATITUDE	LONGITUDE	DATE	DAPR	MDPR	PRCP	SNOW	SNWD
GHCND:USC00417388	RAINBOW TX US	197.5	32.26667	-97.7	19911125	9999	9999	0	0	0
GHCND:USC00417388	RAINBOW TX US	197.5	32.26667	-97.7	19911126	9999	9999	0	0	0
GHCND:USC00417388	RAINBOW TX US	197.5	32.26667	-97.7	19911127	9999	9999	0	0	0
GHCND:USC00417388	RAINBOW TX US	197.5	32.26667	-97.7	19911128	9999	9999	0	0	0
GHCND:USC00417388	RAINBOW TX US	197.5	32.26667	-97.7	19911129	9999	9999	0	0	0
GHCND:USC00417388	RAINBOW TX US	197.5	32.26667	-97.7	19911130	9999	9999	102	0	0
GHCND:USC00417388	RAINBOW TX US	197.5	32.26667	-97.7	19911201	9999	9999	76	0	0
GHCND:USC00417388	RAINBOW TX US	197.5	32.26667	-97.7	19911202	9999	9999	51	0	0
GHCND:USC00417388	RAINBOW TX US	197.5	32.26667	-97.7	19911203	9999	9999	0	0	0
GHCND:USC00417388	RAINBOW TX US	197.5	32.26667	-97.7	19911204	9999	9999	0	0	0
GHCND:USC00417388	RAINBOW TX US	197.5	32.26667	-97.7	19911205	9999	9999	0	0	0
GHCND:USC00417388	RAINBOW TX US	197.5	32.26667	-97.7	19911206	9999	9999	0	0	0
GHCND:USC00417388	RAINBOW TX US	197.5	32.26667	-97.7	19911207	9999	9999	0	0	0
GHCND:USC00417388	RAINBOW TX US	197.5	32.26667	-97.7	19911208	9999	9999	0	0	0
GHCND:USC00417388	RAINBOW TX US	197.5	32.26667	-97.7	19911209	9999	9999	76	0	0
GHCND:USC00417388	RAINBOW TX US	197.5	32.26667	-97.7	19911210	9999	9999	0	0	0
GHCND:USC00417388	RAINBOW TX US	197.5	32.26667	-97.7	19911211	9999	9999	0	0	0
GHCND:USC00417388	RAINBOW TX US	197.5	32.26667	-97.7	19911212	9999	9999	114	0	0
GHCND:USC00417388	RAINBOW TX US	197.5	32.26667	-97.7	19911213	9999	9999	0	0	0
GHCND:USC00417388	RAINBOW TX US	197.5	32.26667	-97.7	19911214	9999	9999	0	0	0
GHCND:USC00417388	RAINBOW TX US	197.5	32.26667	-97.7	19911215	9999	9999	0	0	0
GHCND:USC00417388	RAINBOW TX US	197.5	32.26667	-97.7	19911216	9999	9999	0	0	0
GHCND:USC00417388	RAINBOW TX US	197.5	32.26667	-97.7	19911217	9999	9999	0	0	0
GHCND:USC00417388	RAINBOW TX US	197.5	32.26667	-97.7	19911218	9999	9999	25	0	0
GHCND:USC00417388	RAINBOW TX US	197.5	32.26667	-97.7	19911219	9999	9999	193	0	0
GHCND:USC00417388	RAINBOW TX US	197.5	32.26667	-97.7	19911220	9999	9999	457	0	0
GHCND:USC00417388	RAINBOW TX US	197.5	32.26667	-97.7	19911221	9999	9999	1219	0	0
GHCND:USC00417388	RAINBOW TX US	197.5	32.26667	-97.7	19911222	9999	9999	51	0	0
GHCND:USC00417388	RAINBOW TX US	197.5	32.26667	-97.7	19911223	9999	9999	51	0	0
GHCND:USC00417388	RAINBOW TX US	197.5	32.26667	-97.7	19911224	9999	9999	0	0	0
GHCND:USC00417388	RAINBOW TX US	197.5	32.26667	-97.7	19911225	9999	9999	0	0	0
GHCND:USC00417388	RAINBOW TX US	197.5	32.26667	-97.7	19911226	9999	9999	51	0	0
GHCND:USC00417388	RAINBOW TX US	197.5	32.26667	-97.7	19911227	9999	9999	25	0	0
GHCND:USC00417388	RAINBOW TX US	197.5	32.26667	-97.7	19911228	9999	9999	0	0	0
GHCND:USC00417388	RAINBOW TX US	197.5	32.26667	-97.7	19911229	9999	9999	0	0	0
GHCND:USC00417388	RAINBOW TX US	197.5	32.26667	-97.7	19911230	9999	9999	0	0	0
GHCND:USC00417388	RAINBOW TX US	197.5	32.26667	-97.7	19911231	9999	9999	0	0	0
GHCND:USC00417388	RAINBOW TX US	197.5	32.26667	-97.7	19920101	9999	9999	25	0	0
GHCND:USC00417388	RAINBOW TX US	197.5	32.26667	-97.7	19920102	9999	9999	0	0	0
GHCND:USC00417388	RAINBOW TX US	197.5	32.26667	-97.7	19920103	9999	9999	0	0	0
GHCND:USC00417388	RAINBOW TX US	197.5	32.26667	-97.7	19920104	9999	9999	0	0	0

STATION	STATION_NAME	ELEVATION	LATITUDE	LONGITUDE	DATE	DAPR	MDPR	PRCP	SNOW	SNWD	
GHCND:USC00417388	RAINBOW TX US	197.5	32.26667	-97.7	19920105	9999	9999	0	0	0	
GHCND:USC00417388	RAINBOW TX US	197.5	32.26667	-97.7	19920106	9999	9999	0	0	0	
GHCND:USC00417388	RAINBOW TX US	197.5	32.26667	-97.7	19920107	9999	9999	0	0	0	
GHCND:USC00417388	RAINBOW TX US	197.5	32.26667	-97.7	19920108	9999	9999	0	0	0	
GHCND:USC00417388	RAINBOW TX US	197.5	32.26667	-97.7	19920109	9999	9999	0	0	0	
GHCND:USC00417388	RAINBOW TX US	197.5	32.26667	-97.7	19920110	9999	9999	0	0	0	
GHCND:USC00417388	RAINBOW TX US	197.5	32.26667	-97.7	19920111	9999	9999	0	0	0	
GHCND:USC00417388	RAINBOW TX US	197.5	32.26667	-97.7	19920112	9999	9999	0	0	0	
GHCND:USC00417388	RAINBOW TX US	197.5	32.26667	-97.7	19920113	9999	9999	0	0	0	
GHCND:USC00417388	RAINBOW TX US	197.5	32.26667	-97.7	19920114	9999	9999	0	0	0	
GHCND:USC00417388	RAINBOW TX US	197.5	32.26667	-97.7	19920115	9999	9999	0	0	0	
GHCND:USC00417388	RAINBOW TX US	197.5	32.26667	-97.7	19920116	9999	9999	0	0	0	
GHCND:USC00417388	RAINBOW TX US	197.5	32.26667	-97.7	19920117	9999	9999	0	0	0	
GHCND:USC00417388	RAINBOW TX US	197.5	32.26667	-97.7	19920118	9999	9999	229	0	0	
GHCND:USC00417388	RAINBOW TX US	197.5	32.26667	-97.7	19920119	9999	9999	0	0	0	
GHCND:USC00417388	RAINBOW TX US	197.5	32.26667	-97.7	19920120	9999	9999	0	0	0	
GHCND:USC00417388	RAINBOW TX US	197.5	32.26667	-97.7	19920121	9999	9999	0	0	0	
GHCND:USC00417388	RAINBOW TX US	197.5	32.26667	-97.7	19920122	9999	9999	76	0	0	
GHCND:USC00417388	RAINBOW TX US	197.5	32.26667	-97.7	19920123	9999	9999	0	0	0	
GHCND:USC00417388	RAINBOW TX US	197.5	32.26667	-97.7	19920124	9999	9999	0	0	0	
GHCND:USC00417388	RAINBOW TX US	197.5	32.26667	-97.7	19920125	9999	9999	0	0	0	
GHCND:USC00417388	RAINBOW TX US	197.5	32.26667	-97.7	19920126	9999	9999	0	0	0	
GHCND:USC00417388	RAINBOW TX US	197.5	32.26667	-97.7	19920127	9999	9999	229	0	0	
GHCND:USC00417388	RAINBOW TX US	197.5	32.26667	-97.7	19920128	9999	9999	25	0	0	
GHCND:USC00417388	RAINBOW TX US	197.5	32.26667	-97.7	19920129	9999	9999	25	0	0	
GHCND:USC00417388	RAINBOW TX US	197.5	32.26667	-97.7	19920130	9999	9999	0	0	0	
GHCND:USC00417388	RAINBOW TX US	197.5	32.26667	-97.7	19920131	9999	9999	0	0	0	
GHCND:USC00417388	RAINBOW TX US	197.5	32.26667	-97.7	19920201	9999	9999	0	0	0	
GHCND:USC00417388	RAINBOW TX US	197.5	32.26667	-97.7	19920202	9999	9999	0	0	0	
GHCND:USC00417388	RAINBOW TX US	197.5	32.26667	-97.7	19920203	9999	9999	76	0	0	
GHCND:USC00417388	RAINBOW TX US	197.5	32.26667	-97.7	19920204	9999	9999	381	0	0	
GHCND:USC00417388	RAINBOW TX US	197.5	32.26667	-97.7	19920205	9999	9999	25	0	0	
GHCND:USC00417388	RAINBOW TX US	197.5	32.26667	-97.7	19920206	9999	9999	0	0	0	
GHCND:USC00417388	RAINBOW TX US	197.5	32.26667	-97.7	19920207	9999	9999	0	0	0	
GHCND:USC00417388	RAINBOW TX US	197.5	32.26667	-97.7	19920208	9999	9999	0	0	0	
GHCND:USC00417388	RAINBOW TX US	197.5	32.26667	-97.7	19920209	9999	9999	0	0	0	
GHCND:USC00417388	RAINBOW TX US	197.5	32.26667	-97.7	19920210	9999	9999	0	0	0	
GHCND:USC00417388	RAINBOW TX US	197.5	32.26667	-97.7	19920211	9999	9999	0	0	0	
GHCND:USC00417388	RAINBOW TX US	197.5	32.26667	-97.7	19920212	9999	9999	0	0	0	
GHCND:USC00417388	RAINBOW TX US	197.5	32.26667	-97.7	19920213	9999	9999	0	0	0	
GHCND:USC00417388	RAINBOW TX US	197.5	32.26667	-97.7	19920214	9999	9999	25	0	0	



STATION	STATION_NAME	ELEVATION	LATITUDE	LONGITUDE	DATE	DAPR	MDPR	PRCP	SNOW	SNWD	
GHCND:USC00417388	RAINBOW TX US	197.5	32.26667	-97.7	19920215	9999	9999	0	0	0	
GHCND:USC00417388	RAINBOW TX US	197.5	32.26667	-97.7	19920216	9999	9999	0	0	0	
GHCND:USC00417388	RAINBOW TX US	197.5	32.26667	-97.7	19920217	9999	9999	0	0	0	
GHCND:USC00417388	RAINBOW TX US	197.5	32.26667	-97.7	19920218	9999	9999	0	0	0	
GHCND:USC00417388	RAINBOW TX US	197.5	32.26667	-97.7	19920219	9999	9999	0	0	0	
GHCND:USC00417388	RAINBOW TX US	197.5	32.26667	-97.7	19920220	9999	9999	0	0	0	
GHCND:USC00417388	RAINBOW TX US	197.5	32.26667	-97.7	19920221	9999	9999	0	0	0	
GHCND:USC00417388	RAINBOW TX US	197.5	32.26667	-97.7	19920222	9999	9999	0	0	0	
GHCND:USC00417388	RAINBOW TX US	197.5	32.26667	-97.7	19920223	9999	9999	0	0	0	
GHCND:USC00417388	RAINBOW TX US	197.5	32.26667	-97.7	19920224	9999	9999	51	0	0	
GHCND:USC00417388	RAINBOW TX US	197.5	32.26667	-97.7	19920225	9999	9999	635	0	0	
GHCND:USC00417388	RAINBOW TX US	197.5	32.26667	-97.7	19920226	9999	9999	0	0	0	
GHCND:USC00417388	RAINBOW TX US	197.5	32.26667	-97.7	19920227	9999	9999	0	0	0	
GHCND:USC00417388	RAINBOW TX US	197.5	32.26667	-97.7	19920228	9999	9999	0	0	0	
GHCND:USC00417388	RAINBOW TX US	197.5	32.26667	-97.7	19920229	9999	9999	0	0	0	
GHCND:USC00417388	RAINBOW TX US	197.5	32.26667	-97.7	19920301	9999	9999	0	0	0	
GHCND:USC00417388	RAINBOW TX US	197.5	32.26667	-97.7	19920302	9999	9999	0	0	0	
GHCND:USC00417388	RAINBOW TX US	197.5	32.26667	-97.7	19920303	9999	9999	25	0	0	
GHCND:USC00417388	RAINBOW TX US	197.5	32.26667	-97.7	19920304	9999	9999	254	0	0	
GHCND:USC00417388	RAINBOW TX US	197.5	32.26667	-97.7	19920305	9999	9999	25	0	0	
GHCND:USC00417388	RAINBOW TX US	197.5	32.26667	-97.7	19920306	9999	9999	0	0	0	
GHCND:USC00417388	RAINBOW TX US	197.5	32.26667	-97.7	19920307	9999	9999	0	0	0	
GHCND:USC00417388	RAINBOW TX US	197.5	32.26667	-97.7	19920308	9999	9999	0	0	0	
GHCND:USC00417388	RAINBOW TX US	197.5	32.26667	-97.7	19920309	9999	9999	0	0	0	
GHCND:USC00417388	RAINBOW TX US	197.5	32.26667	-97.7	19920310	9999	9999	0	0	0	
GHCND:USC00417388	RAINBOW TX US	197.5	32.26667	-97.7	19920311	9999	9999	0	0	0	
GHCND:USC00417388	RAINBOW TX US	197.5	32.26667	-97.7	19920312	9999	9999	0	0	0	
GHCND:USC00417388	RAINBOW TX US	197.5	32.26667	-97.7	19920313	9999	9999	0	0	0	
GHCND:USC00417388	RAINBOW TX US	197.5	32.26667	-97.7	19920314	9999	9999	0	0	0	
GHCND:USC00417388	RAINBOW TX US	197.5	32.26667	-97.7	19920315	9999	9999	0	0	0	
GHCND:USC00417388	RAINBOW TX US	197.5	32.26667	-97.7	19920316	9999	9999	0	0	0	
GHCND:USC00417388	RAINBOW TX US	197.5	32.26667	-97.7	19920317	9999	9999	0	0	0	
GHCND:USC00417388	RAINBOW TX US	197.5	32.26667	-97.7	19920318	9999	9999	127	0	0	
GHCND:USC00417388	RAINBOW TX US	197.5	32.26667	-97.7	19920319	9999	9999	0	0	0	
GHCND:USC00417388	RAINBOW TX US	197.5	32.26667	-97.7	19920320	9999	9999	0	0	0	
GHCND:USC00417388	RAINBOW TX US	197.5	32.26667	-97.7	19920321	9999	9999	0	0	0	
GHCND:USC00417388	RAINBOW TX US	197.5	32.26667	-97.7	19920322	9999	9999	0	0	0	
GHCND:USC00417388	RAINBOW TX US	197.5	32.26667	-97.7	19920323	9999	9999	0	0	0	
GHCND:USC00417388	RAINBOW TX US	197.5	32.26667	-97.7	19920324	9999	9999	0	0	0	
GHCND:USC00417388	RAINBOW TX US	197.5	32.26667	-97.7	19920325	9999	9999	0	0	0	
GHCND:USC00417388	RAINBOW TX US	197.5	32.26667	-97.7	19920326	9999	9999	0	0	0	

STATION	STATION_NAME	ELEVATION	LATITUDE	LONGITUDE	DATE	DAPR	MDPR	PRCP	SNOW	SNWD
GHCND:USC00417388	RAINBOW TX US	197.5	32.26667	-97.7	19920327	9999	9999	0	0	0
GHCND:USC00417388	RAINBOW TX US	197.5	32.26667	-97.7	19920328	9999	9999	0	0	0
GHCND:USC00417388	RAINBOW TX US	197.5	32.26667	-97.7	19920329	9999	9999	0	0	0
GHCND:USC00417388	RAINBOW TX US	197.5	32.26667	-97.7	19920330	9999	9999	0	0	0
GHCND:USC00417388	RAINBOW TX US	197.5	32.26667	-97.7	19920331	9999	9999	0	0	0
GHCND:USC00417388	RAINBOW TX US	197.5	32.26667	-97.7	19920401	9999	9999	0	0	0
GHCND:USC00417388	RAINBOW TX US	197.5	32.26667	-97.7	19920402	9999	9999	0	0	0
GHCND:USC00417388	RAINBOW TX US	197.5	32.26667	-97.7	19920403	9999	9999	76	0	0
GHCND:USC00417388	RAINBOW TX US	197.5	32.26667	-97.7	19920404	9999	9999	0	0	0
GHCND:USC00417388	RAINBOW TX US	197.5	32.26667	-97.7	19920405	9999	9999	0	0	0
GHCND:USC00417388	RAINBOW TX US	197.5	32.26667	-97.7	19920406	9999	9999	114	0	0
GHCND:USC00417388	RAINBOW TX US	197.5	32.26667	-97.7	19920407	9999	9999	0	0	0
GHCND:USC00417388	RAINBOW TX US	197.5	32.26667	-97.7	19920408	9999	9999	0	0	0
GHCND:USC00417388	RAINBOW TX US	197.5	32.26667	-97.7	19920409	9999	9999	0	0	0
GHCND:USC00417388	RAINBOW TX US	197.5	32.26667	-97.7	19920410	9999	9999	0	0	0
GHCND:USC00417388	RAINBOW TX US	197.5	32.26667	-97.7	19920411	9999	9999	0	0	0
GHCND:USC00417388	RAINBOW TX US	197.5	32.26667	-97.7	19920412	9999	9999	0	0	0
GHCND:USC00417388	RAINBOW TX US	197.5	32.26667	-97.7	19920413	9999	9999	0	0	0
GHCND:USC00417388	RAINBOW TX US	197.5	32.26667	-97.7	19920414	9999	9999	0	0	0
GHCND:USC00417388	RAINBOW TX US	197.5	32.26667	-97.7	19920415	9999	9999	0	0	0
GHCND:USC00417388	RAINBOW TX US	197.5	32.26667	-97.7	19920416	9999	9999	0	0	0
GHCND:USC00417388	RAINBOW TX US	197.5	32.26667	-97.7	19920417	9999	9999	89	0	0
GHCND:USC00417388	RAINBOW TX US	197.5	32.26667	-97.7	19920418	9999	9999	0	0	0
GHCND:USC00417388	RAINBOW TX US	197.5	32.26667	-97.7	19920419	9999	9999	76	0	0
GHCND:USC00417388	RAINBOW TX US	197.5	32.26667	-97.7	19920420	9999	9999	0	0	0
GHCND:USC00417388	RAINBOW TX US	197.5	32.26667	-97.7	19920421	9999	9999	0	0	0
GHCND:USC00417388	RAINBOW TX US	197.5	32.26667	-97.7	19920422	9999	9999	0	0	0
GHCND:USC00417388	RAINBOW TX US	197.5	32.26667	-97.7	19920423	9999	9999	0	0	0
GHCND:USC00417388	RAINBOW TX US	197.5	32.26667	-97.7	19920424	9999	9999	0	0	0
GHCND:USC00417388	RAINBOW TX US	197.5	32.26667	-97.7	19920425	9999	9999	0	0	0
GHCND:USC00417388	RAINBOW TX US	197.5	32.26667	-97.7	19920426	9999	9999	0	0	0
GHCND:USC00417388	RAINBOW TX US	197.5	32.26667	-97.7	19920427	9999	9999	0	0	0
GHCND:USC00417388	RAINBOW TX US	197.5	32.26667	-97.7	19920428	9999	9999	0	0	0
GHCND:USC00417388	RAINBOW TX US	197.5	32.26667	-97.7	19920429	9999	9999	0	0	0
GHCND:USC00417388	RAINBOW TX US	197.5	32.26667	-97.7	19920430	9999	9999	0	0	0
GHCND:USC00417388	RAINBOW TX US	197.5	32.26667	-97.7	19920501	9999	9999	0	0	0
GHCND:USC00417388	RAINBOW TX US	197.5	32.26667	-97.7	19920502	9999	9999	0	0	0
GHCND:USC00417388	RAINBOW TX US	197.5	32.26667	-97.7	19920503	9999	9999	0	0	0
GHCND:USC00417388	RAINBOW TX US	197.5	32.26667	-97.7	19920504	9999	9999	0	0	0
GHCND:USC00417388	RAINBOW TX US	197.5	32.26667	-97.7	19920505	9999	9999	0	0	0
GHCND:USC00417388	RAINBOW TX US	197.5	32.26667	-97.7	19920506	9999	9999	0	0	0

STATION	STATION_NAME	ELEVATION	LATITUDE	LONGITUDE	DATE	DAPR	MDPR	PRCP	SNOW	SNWD	
GHCND:USC00417388	RAINBOW TX US	197.5	32.26667	-97.7	19920507	9999	9999	0	0	0	
GHCND:USC00417388	RAINBOW TX US	197.5	32.26667	-97.7	19920508	9999	9999	0	0	0	
GHCND:USC00417388	RAINBOW TX US	197.5	32.26667	-97.7	19920509	9999	9999	0	0	0	
GHCND:USC00417388	RAINBOW TX US	197.5	32.26667	-97.7	19920510	9999	9999	0	0	0	
GHCND:USC00417388	RAINBOW TX US	197.5	32.26667	-97.7	19920511	9999	9999	0	0	0	
GHCND:USC00417388	RAINBOW TX US	197.5	32.26667	-97.7	19920512	9999	9999	0	0	0	
GHCND:USC00417388	RAINBOW TX US	197.5	32.26667	-97.7	19920513	9999	9999	0	0	0	
GHCND:USC00417388	RAINBOW TX US	197.5	32.26667	-97.7	19920514	9999	9999	0	0	0	
GHCND:USC00417388	RAINBOW TX US	197.5	32.26667	-97.7	19920515	9999	9999	0	0	0	
GHCND:USC00417388	RAINBOW TX US	197.5	32.26667	-97.7	19920516	9999	9999	0	0	0	
GHCND:USC00417388	RAINBOW TX US	197.5	32.26667	-97.7	19920517	9999	9999	356	0	0	
GHCND:USC00417388	RAINBOW TX US	197.5	32.26667	-97.7	19920518	9999	9999	64	0	0	
GHCND:USC00417388	RAINBOW TX US	197.5	32.26667	-97.7	19920519	9999	9999	229	0	0	
GHCND:USC00417388	RAINBOW TX US	197.5	32.26667	-97.7	19920520	9999	9999	127	0	0	
GHCND:USC00417388	RAINBOW TX US	197.5	32.26667	-97.7	19920521	9999	9999	64	0	0	
GHCND:USC00417388	RAINBOW TX US	197.5	32.26667	-97.7	19920522	9999	9999	508	0	0	
GHCND:USC00417388	RAINBOW TX US	197.5	32.26667	-97.7	19920523	9999	9999	51	0	0	
GHCND:USC00417388	RAINBOW TX US	197.5	32.26667	-97.7	19920524	9999	9999	64	0	0	
GHCND:USC00417388	RAINBOW TX US	197.5	32.26667	-97.7	19920525	9999	9999	76	0	0	
GHCND:USC00417388	RAINBOW TX US	197.5	32.26667	-97.7	19920526	9999	9999	76	0	0	
GHCND:USC00417388	RAINBOW TX US	197.5	32.26667	-97.7	19920527	9999	9999	0	0	0	
GHCND:USC00417388	RAINBOW TX US	197.5	32.26667	-97.7	19920528	9999	9999	165	0	0	
GHCND:USC00417388	RAINBOW TX US	197.5	32.26667	-97.7	19920529	9999	9999	25	0	0	
GHCND:USC00417388	RAINBOW TX US	197.5	32.26667	-97.7	19920530	9999	9999	51	0	0	
GHCND:USC00417388	RAINBOW TX US	197.5	32.26667	-97.7	19920531	9999	9999	0	0	0	
GHCND:USC00417388	RAINBOW TX US	197.5	32.26667	-97.7	19920601	9999	9999	25	0	0	
GHCND:USC00417388	RAINBOW TX US	197.5	32.26667	-97.7	19920602	9999	9999	0	0	0	
GHCND:USC00417388	RAINBOW TX US	197.5	32.26667	-97.7	19920603	9999	9999	0	0	0	
GHCND:USC00417388	RAINBOW TX US	197.5	32.26667	-97.7	19920604	9999	9999	0	0	0	
GHCND:USC00417388	RAINBOW TX US	197.5	32.26667	-97.7	19920605	9999	9999	0	0	0	
GHCND:USC00417388	RAINBOW TX US	197.5	32.26667	-97.7	19920606	9999	9999	152	0	0	
GHCND:USC00417388	RAINBOW TX US	197.5	32.26667	-97.7	19920607	9999	9999	0	0	0	
GHCND:USC00417388	RAINBOW TX US	197.5	32.26667	-97.7	19920608	9999	9999	0	0	0	
GHCND:USC00417388	RAINBOW TX US	197.5	32.26667	-97.7	19920609	9999	9999	0	0	0	
GHCND:USC00417388	RAINBOW TX US	197.5	32.26667	-97.7	19920610	9999	9999	0	0	0	
GHCND:USC00417388	RAINBOW TX US	197.5	32.26667	-97.7	19920611	9999	9999	51	0	0	
GHCND:USC00417388	RAINBOW TX US	197.5	32.26667	-97.7	19920612	9999	9999	0	0	0	
GHCND:USC00417388	RAINBOW TX US	197.5	32.26667	-97.7	19920613	9999	9999	0	0	0	
GHCND:USC00417388	RAINBOW TX US	197.5	32.26667	-97.7	19920614	9999	9999	0	0	0	
GHCND:USC00417388	RAINBOW TX US	197.5	32.26667	-97.7	19920615	9999	9999	0	0	0	
GHCND:USC00417388	RAINBOW TX US	197.5	32.26667	-97.7	19920616	9999	9999	0	0	0	

STATION	STATION_NAME	ELEVATION	LATITUDE	LONGITUDE	DATE	DAPR	MDPR	PRCP	SNOW	SNWD
GHCND:USC00417388	RAINBOW TX US	197.5	32.26667	-97.7	19920617	9999	9999	0	0	0
GHCND:USC00417388	RAINBOW TX US	197.5	32.26667	-97.7	19920618	9999	9999	0	0	0
GHCND:USC00417388	RAINBOW TX US	197.5	32.26667	-97.7	19920619	9999	9999	0	0	0
GHCND:USC00417388	RAINBOW TX US	197.5	32.26667	-97.7	19920620	9999	9999	0	0	0
GHCND:USC00417388	RAINBOW TX US	197.5	32.26667	-97.7	19920621	9999	9999	0	0	0
GHCND:USC00417388	RAINBOW TX US	197.5	32.26667	-97.7	19920622	9999	9999	0	0	0
GHCND:USC00417388	RAINBOW TX US	197.5	32.26667	-97.7	19920623	9999	9999	0	0	0
GHCND:USC00417388	RAINBOW TX US	197.5	32.26667	-97.7	19920624	9999	9999	89	0	0
GHCND:USC00417388	RAINBOW TX US	197.5	32.26667	-97.7	19920625	9999	9999	0	0	0
GHCND:USC00417388	RAINBOW TX US	197.5	32.26667	-97.7	19920626	9999	9999	178	0	0
GHCND:USC00417388	RAINBOW TX US	197.5	32.26667	-97.7	19920627	9999	9999	0	0	0
GHCND:USC00417388	RAINBOW TX US	197.5	32.26667	-97.7	19920628	9999	9999	64	0	0
GHCND:USC00417388	RAINBOW TX US	197.5	32.26667	-97.7	19920629	9999	9999	64	0	0
GHCND:USC00417388	RAINBOW TX US	197.5	32.26667	-97.7	19920630	9999	9999	0	0	0
GHCND:USC00417388	RAINBOW TX US	197.5	32.26667	-97.7	19920701	9999	9999	0	0	0
GHCND:USC00417388	RAINBOW TX US	197.5	32.26667	-97.7	19920702	9999	9999	0	0	0
GHCND:USC00417388	RAINBOW TX US	197.5	32.26667	-97.7	19920703	9999	9999	0	0	0
GHCND:USC00417388	RAINBOW TX US	197.5	32.26667	-97.7	19920704	9999	9999	0	0	0
GHCND:USC00417388	RAINBOW TX US	197.5	32.26667	-97.7	19920705	9999	9999	0	0	0
GHCND:USC00417388	RAINBOW TX US	197.5	32.26667	-97.7	19920706	9999	9999	0	0	0
GHCND:USC00417388	RAINBOW TX US	197.5	32.26667	-97.7	19920707	9999	9999	0	0	0
GHCND:USC00417388	RAINBOW TX US	197.5	32.26667	-97.7	19920708	9999	9999	0	0	0
GHCND:USC00417388	RAINBOW TX US	197.5	32.26667	-97.7	19920709	9999	9999	0	0	0
GHCND:USC00417388	RAINBOW TX US	197.5	32.26667	-97.7	19920710	9999	9999	0	0	0
GHCND:USC00417388	RAINBOW TX US	197.5	32.26667	-97.7	19920711	9999	9999	0	0	0
GHCND:USC00417388	RAINBOW TX US	197.5	32.26667	-97.7	19920712	9999	9999	0	0	0
GHCND:USC00417388	RAINBOW TX US	197.5	32.26667	-97.7	19920713	9999	9999	0	0	0
GHCND:USC00417388	RAINBOW TX US	197.5	32.26667	-97.7	19920714	9999	9999	0	0	0
GHCND:USC00417388	RAINBOW TX US	197.5	32.26667	-97.7	19920715	9999	9999	114	0	0
GHCND:USC00417388	RAINBOW TX US	197.5	32.26667	-97.7	19920716	9999	9999	0	0	0
GHCND:USC00417388	RAINBOW TX US	197.5	32.26667	-97.7	19920717	9999	9999	0	0	0
GHCND:USC00417388	RAINBOW TX US	197.5	32.26667	-97.7	19920718	9999	9999	0	0	0
GHCND:USC00417388	RAINBOW TX US	197.5	32.26667	-97.7	19920719	9999	9999	178	0	0
GHCND:USC00417388	RAINBOW TX US	197.5	32.26667	-97.7	19920720	9999	9999	0	0	0
GHCND:USC00417388	RAINBOW TX US	197.5	32.26667	-97.7	19920721	9999	9999	0	0	0
GHCND:USC00417388	RAINBOW TX US	197.5	32.26667	-97.7	19920722	9999	9999	0	0	0
GHCND:USC00417388	RAINBOW TX US	197.5	32.26667	-97.7	19920723	9999	9999	0	0	0
GHCND:USC00417388	RAINBOW TX US	197.5	32.26667	-97.7	19920724	9999	9999	0	0	0
GHCND:USC00417388	RAINBOW TX US	197.5	32.26667	-97.7	19920725	9999	9999	0	0	0
GHCND:USC00417388	RAINBOW TX US	197.5	32.26667	-97.7	19920726	9999	9999	0	0	0
GHCND:USC00417388	RAINBOW TX US	197.5	32.26667	-97.7	19920727	9999	9999	0	0	0

STATION	STATION_NAME	ELEVATION	LATITUDE	LONGITUDE	DATE	DAPR	MDPR	PRCP	SNOW	SNWD	
GHCND:USC00417388	RAINBOW TX US	197.5	32.26667	-97.7	19920728	9999	9999	0	0	0	
GHCND:USC00417388	RAINBOW TX US	197.5	32.26667	-97.7	19920729	9999	9999	368	0	0	
GHCND:USC00417388	RAINBOW TX US	197.5	32.26667	-97.7	19920730	9999	9999	0	0	0	
GHCND:USC00417388	RAINBOW TX US	197.5	32.26667	-97.7	19920731	9999	9999	0	0	0	
GHCND:USC00417388	RAINBOW TX US	197.5	32.26667	-97.7	19920801	9999	9999	0	0	0	
GHCND:USC00417388	RAINBOW TX US	197.5	32.26667	-97.7	19920802	9999	9999	0	0	0	
GHCND:USC00417388	RAINBOW TX US	197.5	32.26667	-97.7	19920803	9999	9999	0	0	0	
GHCND:USC00417388	RAINBOW TX US	197.5	32.26667	-97.7	19920804	9999	9999	0	0	0	
GHCND:USC00417388	RAINBOW TX US	197.5	32.26667	-97.7	19920805	9999	9999	0	0	0	
GHCND:USC00417388	RAINBOW TX US	197.5	32.26667	-97.7	19920806	9999	9999	0	0	0	
GHCND:USC00417388	RAINBOW TX US	197.5	32.26667	-97.7	19920807	9999	9999	0	0	0	
GHCND:USC00417388	RAINBOW TX US	197.5	32.26667	-97.7	19920808	9999	9999	0	0	0	
GHCND:USC00417388	RAINBOW TX US	197.5	32.26667	-97.7	19920809	9999	9999	0	0	0	
GHCND:USC00417388	RAINBOW TX US	197.5	32.26667	-97.7	19920810	9999	9999	0	0	0	
GHCND:USC00417388	RAINBOW TX US	197.5	32.26667	-97.7	19920811	9999	9999	0	0	0	
GHCND:USC00417388	RAINBOW TX US	197.5	32.26667	-97.7	19920812	9999	9999	89	0	0	
GHCND:USC00417388	RAINBOW TX US	197.5	32.26667	-97.7	19920813	9999	9999	0	0	0	
GHCND:USC00417388	RAINBOW TX US	197.5	32.26667	-97.7	19920814	9999	9999	0	0	0	
GHCND:USC00417388	RAINBOW TX US	197.5	32.26667	-97.7	19920815	9999	9999	0	0	0	
GHCND:USC00417388	RAINBOW TX US	197.5	32.26667	-97.7	19920816	9999	9999	0	0	0	
GHCND:USC00417388	RAINBOW TX US	197.5	32.26667	-97.7	19920817	9999	9999	0	0	0	
GHCND:USC00417388	RAINBOW TX US	197.5	32.26667	-97.7	19920818	9999	9999	0	0	0	
GHCND:USC00417388	RAINBOW TX US	197.5	32.26667	-97.7	19920819	9999	9999	254	0	0	
GHCND:USC00417388	RAINBOW TX US	197.5	32.26667	-97.7	19920820	9999	9999	0	0	0	
GHCND:USC00417388	RAINBOW TX US	197.5	32.26667	-97.7	19920821	9999	9999	0	0	0	
GHCND:USC00417388	RAINBOW TX US	197.5	32.26667	-97.7	19920822	9999	9999	0	0	0	
GHCND:USC00417388	RAINBOW TX US	197.5	32.26667	-97.7	19920823	9999	9999	0	0	0	
GHCND:USC00417388	RAINBOW TX US	197.5	32.26667	-97.7	19920824	9999	9999	0	0	0	
GHCND:USC00417388	RAINBOW TX US	197.5	32.26667	-97.7	19920825	9999	9999	0	0	0	
GHCND:USC00417388	RAINBOW TX US	197.5	32.26667	-97.7	19920826	9999	9999	0	0	0	
GHCND:USC00417388	RAINBOW TX US	197.5	32.26667	-97.7	19920827	9999	9999	0	0	0	
GHCND:USC00417388	RAINBOW TX US	197.5	32.26667	-97.7	19920828	9999	9999	0	0	0	
GHCND:USC00417388	RAINBOW TX US	197.5	32.26667	-97.7	19920829	9999	9999	0	0	0	
GHCND:USC00417388	RAINBOW TX US	197.5	32.26667	-97.7	19920830	9999	9999	0	0	0	
GHCND:USC00417388	RAINBOW TX US	197.5	32.26667	-97.7	19920831	9999	9999	0	0	0	
GHCND:USC00417388	RAINBOW TX US	197.5	32.26667	-97.7	19920901	9999	9999	152	0	0	
GHCND:USC00417388	RAINBOW TX US	197.5	32.26667	-97.7	19920902	9999	9999	0	0	0	
GHCND:USC00417388	RAINBOW TX US	197.5	32.26667	-97.7	19920903	9999	9999	0	0	0	
GHCND:USC00417388	RAINBOW TX US	197.5	32.26667	-97.7	19920904	9999	9999	0	0	0	
GHCND:USC00417388	RAINBOW TX US	197.5	32.26667	-97.7	19920905	9999	9999	0	0	0	
GHCND:USC00417388	RAINBOW TX US	197.5	32.26667	-97.7	19920906	9999	9999	0	0	0	



STATION	STATION_NAME	ELEVATION	LATITUDE	LONGITUDE	DATE	DAPR	MDPR	PRCP	SNOW	SNWD	
GHCND:USC00417388	RAINBOW TX US	197.5	32.26667	-97.7	19921018	9999	9999	0	0	0	
GHCND:USC00417388	RAINBOW TX US	197.5	32.26667	-97.7	19921019	9999	9999	0	0	0	
GHCND:USC00417388	RAINBOW TX US	197.5	32.26667	-97.7	19921020	9999	9999	0	0	0	
GHCND:USC00417388	RAINBOW TX US	197.5	32.26667	-97.7	19921021	9999	9999	0	0	0	
GHCND:USC00417388	RAINBOW TX US	197.5	32.26667	-97.7	19921022	9999	9999	0	0	0	
GHCND:USC00417388	RAINBOW TX US	197.5	32.26667	-97.7	19921023	9999	9999	0	0	0	
GHCND:USC00417388	RAINBOW TX US	197.5	32.26667	-97.7	19921024	9999	9999	0	0	0	
GHCND:USC00417388	RAINBOW TX US	197.5	32.26667	-97.7	19921025	9999	9999	0	0	0	
GHCND:USC00417388	RAINBOW TX US	197.5	32.26667	-97.7	19921026	9999	9999	0	0	0	
GHCND:USC00417388	RAINBOW TX US	197.5	32.26667	-97.7	19921027	9999	9999	0	0	0	
GHCND:USC00417388	RAINBOW TX US	197.5	32.26667	-97.7	19921028	9999	9999	0	0	0	
GHCND:USC00417388	RAINBOW TX US	197.5	32.26667	-97.7	19921029	9999	9999	0	0	0	
GHCND:USC00417388	RAINBOW TX US	197.5	32.26667	-97.7	19921030	9999	9999	178	0	0	
GHCND:USC00417388	RAINBOW TX US	197.5	32.26667	-97.7	19921031	9999	9999	0	0	0	
GHCND:USC00417388	RAINBOW TX US	197.5	32.26667	-97.7	19921101	9999	9999	254	0	0	
GHCND:USC00417388	RAINBOW TX US	197.5	32.26667	-97.7	19921102	9999	9999	0	0	0	
GHCND:USC00417388	RAINBOW TX US	197.5	32.26667	-97.7	19921103	9999	9999	0	0	0	
GHCND:USC00417388	RAINBOW TX US	197.5	32.26667	-97.7	19921104	9999	9999	0	0	0	
GHCND:USC00417388	RAINBOW TX US	197.5	32.26667	-97.7	19921105	9999	9999	0	0	0	
GHCND:USC00417388	RAINBOW TX US	197.5	32.26667	-97.7	19921106	9999	9999	0	0	0	
GHCND:USC00417388	RAINBOW TX US	197.5	32.26667	-97.7	19921107	9999	9999	0	0	0	
GHCND:USC00417388	RAINBOW TX US	197.5	32.26667	-97.7	19921108	9999	9999	0	0	0	
GHCND:USC00417388	RAINBOW TX US	197.5	32.26667	-97.7	19921109	9999	9999	0	0	0	
GHCND:USC00417388	RAINBOW TX US	197.5	32.26667	-97.7	19921110	9999	9999	13	0	0	
GHCND:USC00417388	RAINBOW TX US	197.5	32.26667	-97.7	19921111	9999	9999	0	0	0	
GHCND:USC00417388	RAINBOW TX US	197.5	32.26667	-97.7	19921112	9999	9999	25	0	0	
GHCND:USC00417388	RAINBOW TX US	197.5	32.26667	-97.7	19921113	9999	9999	13	0	0	
GHCND:USC00417388	RAINBOW TX US	197.5	32.26667	-97.7	19921114	9999	9999	0	0	0	
GHCND:USC00417388	RAINBOW TX US	197.5	32.26667	-97.7	19921115	9999	9999	0	0	0	
GHCND:USC00417388	RAINBOW TX US	197.5	32.26667	-97.7	19921116	9999	9999	0	0	0	
GHCND:USC00417388	RAINBOW TX US	197.5	32.26667	-97.7	19921117	9999	9999	0	0	0	
GHCND:USC00417388	RAINBOW TX US	197.5	32.26667	-97.7	19921118	9999	9999	0	0	0	
GHCND:USC00417388	RAINBOW TX US	197.5	32.26667	-97.7	19921119	9999	9999	0	0	0	
GHCND:USC00417388	RAINBOW TX US	197.5	32.26667	-97.7	19921120	9999	9999	254	0	0	
GHCND:USC00417388	RAINBOW TX US	197.5	32.26667	-97.7	19921121	9999	9999	0	0	0	
GHCND:USC00417388	RAINBOW TX US	197.5	32.26667	-97.7	19921122	9999	9999	114	0	0	
GHCND:USC00417388	RAINBOW TX US	197.5	32.26667	-97.7	19921123	9999	9999	0	0	0	
GHCND:USC00417388	RAINBOW TX US	197.5	32.26667	-97.7	19921124	9999	9999	0	0	0	
GHCND:USC00417388	RAINBOW TX US	197.5	32.26667	-97.7	19921125	9999	9999	0	0	0	
GHCND:USC00417388	RAINBOW TX US	197.5	32.26667	-97.7	19921126	9999	9999	0	0	0	
GHCND:USC00417388	RAINBOW TX US	197.5	32.26667	-97.7	19921127	9999	9999	0	0	0	

STATION	STATION_NAME	ELEVATION	LATITUDE	LONGITUDE	DATE	DAPR	MDPR	PRCP	SNOW	SNWD
GHCND:USC00417388	RAINBOW TX US	197.5	32.26667	-97.7	19921128	9999	9999	0	0	0
GHCND:USC00417388	RAINBOW TX US	197.5	32.26667	-97.7	19921129	9999	9999	0	0	0
GHCND:USC00417388	RAINBOW TX US	197.5	32.26667	-97.7	19921130	9999	9999	0	0	0
GHCND:USC00417388	RAINBOW TX US	197.5	32.26667	-97.7	19921201	9999	9999	0	0	0
GHCND:USC00417388	RAINBOW TX US	197.5	32.26667	-97.7	19921202	9999	9999	0	0	0
GHCND:USC00417388	RAINBOW TX US	197.5	32.26667	-97.7	19921203	9999	9999	0	0	0
GHCND:USC00417388	RAINBOW TX US	197.5	32.26667	-97.7	19921204	9999	9999	0	0	0
GHCND:USC00417388	RAINBOW TX US	197.5	32.26667	-97.7	19921205	9999	9999	0	0	0
GHCND:USC00417388	RAINBOW TX US	197.5	32.26667	-97.7	19921206	9999	9999	0	0	0
GHCND:USC00417388	RAINBOW TX US	197.5	32.26667	-97.7	19921207	9999	9999	0	0	0
GHCND:USC00417388	RAINBOW TX US	197.5	32.26667	-97.7	19921208	9999	9999	0	0	0
GHCND:USC00417388	RAINBOW TX US	197.5	32.26667	-97.7	19921209	9999	9999	114	0	0
GHCND:USC00417388	RAINBOW TX US	197.5	32.26667	-97.7	19921210	9999	9999	0	0	0
GHCND:USC00417388	RAINBOW TX US	197.5	32.26667	-97.7	19921211	9999	9999	0	0	0
GHCND:USC00417388	RAINBOW TX US	197.5	32.26667	-97.7	19921212	9999	9999	0	0	0
GHCND:USC00417388	RAINBOW TX US	197.5	32.26667	-97.7	19921213	9999	9999	0	0	0
GHCND:USC00417388	RAINBOW TX US	197.5	32.26667	-97.7	19921214	9999	9999	356	0	0
GHCND:USC00417388	RAINBOW TX US	197.5	32.26667	-97.7	19921215	9999	9999	178	0	0
GHCND:USC00417388	RAINBOW TX US	197.5	32.26667	-97.7	19921216	9999	9999	0	0	0
GHCND:USC00417388	RAINBOW TX US	197.5	32.26667	-97.7	19921217	9999	9999	51	0	0
GHCND:USC00417388	RAINBOW TX US	197.5	32.26667	-97.7	19921218	9999	9999	0	0	0
GHCND:USC00417388	RAINBOW TX US	197.5	32.26667	-97.7	19921219	9999	9999	0	0	0
GHCND:USC00417388	RAINBOW TX US	197.5	32.26667	-97.7	19921220	9999	9999	0	0	0
GHCND:USC00417388	RAINBOW TX US	197.5	32.26667	-97.7	19921221	9999	9999	0	0	0
GHCND:USC00417388	RAINBOW TX US	197.5	32.26667	-97.7	19921222	9999	9999	0	0	0
GHCND:USC00417388	RAINBOW TX US	197.5	32.26667	-97.7	19921223	9999	9999	0	0	0
GHCND:USC00417388	RAINBOW TX US	197.5	32.26667	-97.7	19921224	9999	9999	0	0	0
GHCND:USC00417388	RAINBOW TX US	197.5	32.26667	-97.7	19921225	9999	9999	0	0	0
GHCND:USC00417388	RAINBOW TX US	197.5	32.26667	-97.7	19921226	9999	9999	0	0	0
GHCND:USC00417388	RAINBOW TX US	197.5	32.26667	-97.7	19921227	9999	9999	0	0	0
GHCND:USC00417388	RAINBOW TX US	197.5	32.26667	-97.7	19921228	9999	9999	0	0	0
GHCND:USC00417388	RAINBOW TX US	197.5	32.26667	-97.7	19921229	9999	9999	0	0	0
GHCND:USC00417388	RAINBOW TX US	197.5	32.26667	-97.7	19921230	9999	9999	0	0	0
GHCND:USC00417388	RAINBOW TX US	197.5	32.26667	-97.7	19921231	9999	9999	0	0	0
GHCND:USC00417388	RAINBOW TX US	197.5	32.26667	-97.7	19930101	9999	9999	64	0	0
GHCND:USC00417388	RAINBOW TX US	197.5	32.26667	-97.7	19930102	9999	9999	0	0	0
GHCND:USC00417388	RAINBOW TX US	197.5	32.26667	-97.7	19930103	9999	9999	3	0	0
GHCND:USC00417388	RAINBOW TX US	197.5	32.26667	-97.7	19930104	9999	9999	5	0	0
GHCND:USC00417388	RAINBOW TX US	197.5	32.26667	-97.7	19930105	9999	9999	0	0	0
GHCND:USC00417388	RAINBOW TX US	197.5	32.26667	-97.7	19930106	9999	9999	0	0	0
GHCND:USC00417388	RAINBOW TX US	197.5	32.26667	-97.7	19930107	9999	9999	38	0	0



STATION	STATION_NAME	ELEVATION	LATITUDE	LONGITUDE	DATE	DAPR	MDPR	PRCP	SNOW	SNWD
GHCND:USC00417388	RAINBOW TX US	197.5	32.26667	-97.7	19930108	9999	9999	5	0	0
GHCND:USC00417388	RAINBOW TX US	197.5	32.26667	-97.7	19930109	9999	9999	124	0	0
GHCND:USC00417388	RAINBOW TX US	197.5	32.26667	-97.7	19930110	9999	9999	3	0	0
GHCND:USC00417388	RAINBOW TX US	197.5	32.26667	-97.7	19930111	9999	9999	30	0	0
GHCND:USC00417388	RAINBOW TX US	197.5	32.26667	-97.7	19930112	9999	9999	13	0	0
GHCND:USC00417388	RAINBOW TX US	197.5	32.26667	-97.7	19930113	9999	9999	0	0	0
GHCND:USC00417388	RAINBOW TX US	197.5	32.26667	-97.7	19930114	9999	9999	0	0	0
GHCND:USC00417388	RAINBOW TX US	197.5	32.26667	-97.7	19930115	9999	9999	3	0	0
GHCND:USC00417388	RAINBOW TX US	197.5	32.26667	-97.7	19930116	9999	9999	0	0	0
GHCND:USC00417388	RAINBOW TX US	197.5	32.26667	-97.7	19930117	9999	9999	0	0	0
GHCND:USC00417388	RAINBOW TX US	197.5	32.26667	-97.7	19930118	9999	9999	3	0	0
GHCND:USC00417388	RAINBOW TX US	197.5	32.26667	-97.7	19930119	9999	9999	58	0	0
GHCND:USC00417388	RAINBOW TX US	197.5	32.26667	-97.7	19930120	9999	9999	147	0	0
GHCND:USC00417388	RAINBOW TX US	197.5	32.26667	-97.7	19930121	9999	9999	3	0	0
GHCND:USC00417388	RAINBOW TX US	197.5	32.26667	-97.7	19930122	9999	9999	0	0	0
GHCND:USC00417388	RAINBOW TX US	197.5	32.26667	-97.7	19930123	9999	9999	0	0	0
GHCND:USC00417388	RAINBOW TX US	197.5	32.26667	-97.7	19930124	9999	9999	0	0	0
GHCND:USC00417388	RAINBOW TX US	197.5	32.26667	-97.7	19930125	9999	9999	0	0	0
GHCND:USC00417388	RAINBOW TX US	197.5	32.26667	-97.7	19930126	9999	9999	0	0	0
GHCND:USC00417388	RAINBOW TX US	197.5	32.26667	-97.7	19930127	9999	9999	0	0	0
GHCND:USC00417388	RAINBOW TX US	197.5	32.26667	-97.7	19930128	9999	9999	0	0	0
GHCND:USC00417388	RAINBOW TX US	197.5	32.26667	-97.7	19930129	9999	9999	119	0	0
GHCND:USC00417388	RAINBOW TX US	197.5	32.26667	-97.7	19930130	9999	9999	8	0	0
GHCND:USC00417388	RAINBOW TX US	197.5	32.26667	-97.7	19930131	9999	9999	0	0	0
GHCND:USC00417388	RAINBOW TX US	197.5	32.26667	-97.7	19930201	9999	9999	0	0	0
GHCND:USC00417388	RAINBOW TX US	197.5	32.26667	-97.7	19930202	9999	9999	0	0	0
GHCND:USC00417388	RAINBOW TX US	197.5	32.26667	-97.7	19930203	9999	9999	0	0	0
GHCND:USC00417388	RAINBOW TX US	197.5	32.26667	-97.7	19930204	9999	9999	234	0	0
GHCND:USC00417388	RAINBOW TX US	197.5	32.26667	-97.7	19930205	9999	9999	3	0	0
GHCND:USC00417388	RAINBOW TX US	197.5	32.26667	-97.7	19930206	9999	9999	0	0	0
GHCND:USC00417388	RAINBOW TX US	197.5	32.26667	-97.7	19930207	9999	9999	0	0	0
GHCND:USC00417388	RAINBOW TX US	197.5	32.26667	-97.7	19930208	9999	9999	0	0	0
GHCND:USC00417388	RAINBOW TX US	197.5	32.26667	-97.7	19930209	9999	9999	0	0	0
GHCND:USC00417388	RAINBOW TX US	197.5	32.26667	-97.7	19930210	9999	9999	114	0	0
GHCND:USC00417388	RAINBOW TX US	197.5	32.26667	-97.7	19930211	9999	9999	0	0	0
GHCND:USC00417388	RAINBOW TX US	197.5	32.26667	-97.7	19930212	9999	9999	0	0	0
GHCND:USC00417388	RAINBOW TX US	197.5	32.26667	-97.7	19930213	9999	9999	0	0	0
GHCND:USC00417388	RAINBOW TX US	197.5	32.26667	-97.7	19930214	9999	9999	0	0	0
GHCND:USC00417388	RAINBOW TX US	197.5	32.26667	-97.7	19930215	9999	9999	76	0	0
GHCND:USC00417388	RAINBOW TX US	197.5	32.26667	-97.7	19930216	9999	9999	5	0	0
GHCND:USC00417388	RAINBOW TX US	197.5	32.26667	-97.7	19930217	9999	9999	0	0	0

STATION	STATION_NAME	ELEVATION	LATITUDE	LONGITUDE	DATE	DAPR	MDPR	PRCP	SNOW	SNWD
GHCND:USC00417388	RAINBOW TX US	197.5	32.26667	-97.7	19930218	9999	9999	0	0	0
GHCND:USC00417388	RAINBOW TX US	197.5	32.26667	-97.7	19930219	9999	9999	0	0	0
GHCND:USC00417388	RAINBOW TX US	197.5	32.26667	-97.7	19930220	9999	9999	0	0	0
GHCND:USC00417388	RAINBOW TX US	197.5	32.26667	-97.7	19930221	9999	9999	0	0	0
GHCND:USC00417388	RAINBOW TX US	197.5	32.26667	-97.7	19930222	9999	9999	0	0	0
GHCND:USC00417388	RAINBOW TX US	197.5	32.26667	-97.7	19930223	9999	9999	0	0	0
GHCND:USC00417388	RAINBOW TX US	197.5	32.26667	-97.7	19930224	9999	9999	0	0	0
GHCND:USC00417388	RAINBOW TX US	197.5	32.26667	-97.7	19930225	9999	9999	290	0	0
GHCND:USC00417388	RAINBOW TX US	197.5	32.26667	-97.7	19930226	9999	9999	5	0	0
GHCND:USC00417388	RAINBOW TX US	197.5	32.26667	-97.7	19930227	9999	9999	0	0	0
GHCND:USC00417388	RAINBOW TX US	197.5	32.26667	-97.7	19930228	9999	9999	8	0	0
GHCND:USC00417388	RAINBOW TX US	197.5	32.26667	-97.7	19930301	9999	9999	51	0	0
GHCND:USC00417388	RAINBOW TX US	197.5	32.26667	-97.7	19930302	9999	9999	38	0	0
GHCND:USC00417388	RAINBOW TX US	197.5	32.26667	-97.7	19930303	9999	9999	0	0	0
GHCND:USC00417388	RAINBOW TX US	197.5	32.26667	-97.7	19930304	9999	9999	0	0	0
GHCND:USC00417388	RAINBOW TX US	197.5	32.26667	-97.7	19930305	9999	9999	0	0	0
GHCND:USC00417388	RAINBOW TX US	197.5	32.26667	-97.7	19930306	9999	9999	0	0	0
GHCND:USC00417388	RAINBOW TX US	197.5	32.26667	-97.7	19930307	9999	9999	0	0	0
GHCND:USC00417388	RAINBOW TX US	197.5	32.26667	-97.7	19930308	9999	9999	0	0	0
GHCND:USC00417388	RAINBOW TX US	197.5	32.26667	-97.7	19930309	9999	9999	0	0	0
GHCND:USC00417388	RAINBOW TX US	197.5	32.26667	-97.7	19930310	9999	9999	0	0	0
GHCND:USC00417388	RAINBOW TX US	197.5	32.26667	-97.7	19930311	9999	9999	0	0	0
GHCND:USC00417388	RAINBOW TX US	197.5	32.26667	-97.7	19930312	9999	9999	175	0	0
GHCND:USC00417388	RAINBOW TX US	197.5	32.26667	-97.7	19930313	9999	9999	0	0	0
GHCND:USC00417388	RAINBOW TX US	197.5	32.26667	-97.7	19930314	9999	9999	0	0	0
GHCND:USC00417388	RAINBOW TX US	197.5	32.26667	-97.7	19930315	9999	9999	0	0	0
GHCND:USC00417388	RAINBOW TX US	197.5	32.26667	-97.7	19930316	9999	9999	10	0	0
GHCND:USC00417388	RAINBOW TX US	197.5	32.26667	-97.7	19930317	9999	9999	0	0	0
GHCND:USC00417388	RAINBOW TX US	197.5	32.26667	-97.7	19930318	9999	9999	0	0	0
GHCND:USC00417388	RAINBOW TX US	197.5	32.26667	-97.7	19930319	9999	9999	8	0	0
GHCND:USC00417388	RAINBOW TX US	197.5	32.26667	-97.7	19930320	9999	9999	137	0	0
GHCND:USC00417388	RAINBOW TX US	197.5	32.26667	-97.7	19930321	9999	9999	0	0	0
GHCND:USC00417388	RAINBOW TX US	197.5	32.26667	-97.7	19930322	9999	9999	64	0	0
GHCND:USC00417388	RAINBOW TX US	197.5	32.26667	-97.7	19930323	9999	9999	33	0	0
GHCND:USC00417388	RAINBOW TX US	197.5	32.26667	-97.7	19930324	9999	9999	0	0	0
GHCND:USC00417388	RAINBOW TX US	197.5	32.26667	-97.7	19930325	9999	9999	0	0	0
GHCND:USC00417388	RAINBOW TX US	197.5	32.26667	-97.7	19930326	9999	9999	0	0	0
GHCND:USC00417388	RAINBOW TX US	197.5	32.26667	-97.7	19930327	9999	9999	0	0	0
GHCND:USC00417388	RAINBOW TX US	197.5	32.26667	-97.7	19930328	9999	9999	89	0	0
GHCND:USC00417388	RAINBOW TX US	197.5	32.26667	-97.7	19930329	9999	9999	76	0	0
GHCND:USC00417388	RAINBOW TX US	197.5	32.26667	-97.7	19930330	9999	9999	3	0	0

STATION	STATION_NAME	ELEVATION	LATITUDE	LONGITUDE	DATE	DAPR	MDPR	PRCP	SNOW	SNWD
GHCND:USC00417388	RAINBOW TX US	197.5	32.26667	-97.7	19930331	9999	9999	0	0	0
GHCND:USC00417388	RAINBOW TX US	197.5	32.26667	-97.7	19930401	9999	9999	0	0	0
GHCND:USC00417388	RAINBOW TX US	197.5	32.26667	-97.7	19930402	9999	9999	0	0	0
GHCND:USC00417388	RAINBOW TX US	197.5	32.26667	-97.7	19930403	9999	9999	0	0	0
GHCND:USC00417388	RAINBOW TX US	197.5	32.26667	-97.7	19930404	9999	9999	41	0	0
GHCND:USC00417388	RAINBOW TX US	197.5	32.26667	-97.7	19930405	9999	9999	0	0	0
GHCND:USC00417388	RAINBOW TX US	197.5	32.26667	-97.7	19930406	9999	9999	0	0	0
GHCND:USC00417388	RAINBOW TX US	197.5	32.26667	-97.7	19930407	9999	9999	132	0	0
GHCND:USC00417388	RAINBOW TX US	197.5	32.26667	-97.7	19930408	9999	9999	23	0	0
GHCND:USC00417388	RAINBOW TX US	197.5	32.26667	-97.7	19930409	9999	9999	0	0	0
GHCND:USC00417388	RAINBOW TX US	197.5	32.26667	-97.7	19930410	9999	9999	0	0	0
GHCND:USC00417388	RAINBOW TX US	197.5	32.26667	-97.7	19930411	9999	9999	0	0	0
GHCND:USC00417388	RAINBOW TX US	197.5	32.26667	-97.7	19930412	9999	9999	0	0	0
GHCND:USC00417388	RAINBOW TX US	197.5	32.26667	-97.7	19930413	9999	9999	0	0	0
GHCND:USC00417388	RAINBOW TX US	197.5	32.26667	-97.7	19930414	9999	9999	117	0	0
GHCND:USC00417388	RAINBOW TX US	197.5	32.26667	-97.7	19930415	9999	9999	13	0	0
GHCND:USC00417388	RAINBOW TX US	197.5	32.26667	-97.7	19930416	9999	9999	0	0	0
GHCND:USC00417388	RAINBOW TX US	197.5	32.26667	-97.7	19930417	9999	9999	0	0	0
GHCND:USC00417388	RAINBOW TX US	197.5	32.26667	-97.7	19930418	9999	9999	8	0	0
GHCND:USC00417388	RAINBOW TX US	197.5	32.26667	-97.7	19930419	9999	9999	0	0	0
GHCND:USC00417388	RAINBOW TX US	197.5	32.26667	-97.7	19930420	9999	9999	0	0	0
GHCND:USC00417388	RAINBOW TX US	197.5	32.26667	-97.7	19930421	9999	9999	0	0	0
GHCND:USC00417388	RAINBOW TX US	197.5	32.26667	-97.7	19930422	9999	9999	0	0	0
GHCND:USC00417388	RAINBOW TX US	197.5	32.26667	-97.7	19930423	9999	9999	0	0	0
GHCND:USC00417388	RAINBOW TX US	197.5	32.26667	-97.7	19930424	9999	9999	0	0	0
GHCND:USC00417388	RAINBOW TX US	197.5	32.26667	-97.7	19930425	9999	9999	0	0	0
GHCND:USC00417388	RAINBOW TX US	197.5	32.26667	-97.7	19930426	9999	9999	0	0	0
GHCND:USC00417388	RAINBOW TX US	197.5	32.26667	-97.7	19930427	9999	9999	0	0	0
GHCND:USC00417388	RAINBOW TX US	197.5	32.26667	-97.7	19930428	9999	9999	0	0	0
GHCND:USC00417388	RAINBOW TX US	197.5	32.26667	-97.7	19930429	9999	9999	305	0	0
GHCND:USC00417388	RAINBOW TX US	197.5	32.26667	-97.7	19930430	9999	9999	0	0	0
GHCND:USC00417388	RAINBOW TX US	197.5	32.26667	-97.7	19930501	9999	9999	0	0	0
GHCND:USC00417388	RAINBOW TX US	197.5	32.26667	-97.7	19930502	9999	9999	211	0	0
GHCND:USC00417388	RAINBOW TX US	197.5	32.26667	-97.7	19930503	9999	9999	0	0	0
GHCND:USC00417388	RAINBOW TX US	197.5	32.26667	-97.7	19930504	9999	9999	0	0	0
GHCND:USC00417388	RAINBOW TX US	197.5	32.26667	-97.7	19930505	9999	9999	0	0	0
GHCND:USC00417388	RAINBOW TX US	197.5	32.26667	-97.7	19930506	9999	9999	109	0	0
GHCND:USC00417388	RAINBOW TX US	197.5	32.26667	-97.7	19930507	9999	9999	0	0	0
GHCND:USC00417388	RAINBOW TX US	197.5	32.26667	-97.7	19930508	9999	9999	0	0	0
GHCND:USC00417388	RAINBOW TX US	197.5	32.26667	-97.7	19930509	9999	9999	5	0	0
GHCND:USC00417388	RAINBOW TX US	197.5	32.26667	-97.7	19930510	9999	9999	175	0	0

STATION	STATION_NAME	ELEVATION	LATITUDE	LONGITUDE	DATE	DAPR	MDPR	PRCP	SNOW	SNWD	
GHCND:USC00417388	RAINBOW TX US	197.5	32.26667	-97.7	19930511	9999	9999	0	0	0	
GHCND:USC00417388	RAINBOW TX US	197.5	32.26667	-97.7	19930512	9999	9999	0	0	0	
GHCND:USC00417388	RAINBOW TX US	197.5	32.26667	-97.7	19930513	9999	9999	0	0	0	
GHCND:USC00417388	RAINBOW TX US	197.5	32.26667	-97.7	19930514	9999	9999	0	0	0	
GHCND:USC00417388	RAINBOW TX US	197.5	32.26667	-97.7	19930515	9999	9999	0	0	0	
GHCND:USC00417388	RAINBOW TX US	197.5	32.26667	-97.7	19930516	9999	9999	0	0	0	
GHCND:USC00417388	RAINBOW TX US	197.5	32.26667	-97.7	19930517	9999	9999	0	0	0	
GHCND:USC00417388	RAINBOW TX US	197.5	32.26667	-97.7	19930518	9999	9999	0	0	0	
GHCND:USC00417388	RAINBOW TX US	197.5	32.26667	-97.7	19930519	9999	9999	0	0	0	
GHCND:USC00417388	RAINBOW TX US	197.5	32.26667	-97.7	19930520	9999	9999	0	0	0	
GHCND:USC00417388	RAINBOW TX US	197.5	32.26667	-97.7	19930521	9999	9999	0	0	0	
GHCND:USC00417388	RAINBOW TX US	197.5	32.26667	-97.7	19930522	9999	9999	0	0	0	
GHCND:USC00417388	RAINBOW TX US	197.5	32.26667	-97.7	19930523	9999	9999	0	0	0	
GHCND:USC00417388	RAINBOW TX US	197.5	32.26667	-97.7	19930524	9999	9999	23	0	0	
GHCND:USC00417388	RAINBOW TX US	197.5	32.26667	-97.7	19930525	9999	9999	0	0	0	
GHCND:USC00417388	RAINBOW TX US	197.5	32.26667	-97.7	19930526	9999	9999	0	0	0	
GHCND:USC00417388	RAINBOW TX US	197.5	32.26667	-97.7	19930527	9999	9999	0	0	0	
GHCND:USC00417388	RAINBOW TX US	197.5	32.26667	-97.7	19930528	9999	9999	0	0	0	
GHCND:USC00417388	RAINBOW TX US	197.5	32.26667	-97.7	19930529	9999	9999	25	0	0	
GHCND:USC00417388	RAINBOW TX US	197.5	32.26667	-97.7	19930530	9999	9999	0	0	0	
GHCND:USC00417388	RAINBOW TX US	197.5	32.26667	-97.7	19930531	9999	9999	0	0	0	
GHCND:USC00417388	RAINBOW TX US	197.5	32.26667	-97.7	19930601	9999	9999	0	0	0	
GHCND:USC00417388	RAINBOW TX US	197.5	32.26667	-97.7	19930602	9999	9999	0	0	0	
GHCND:USC00417388	RAINBOW TX US	197.5	32.26667	-97.7	19930603	9999	9999	0	0	0	
GHCND:USC00417388	RAINBOW TX US	197.5	32.26667	-97.7	19930604	9999	9999	0	0	0	
GHCND:USC00417388	RAINBOW TX US	197.5	32.26667	-97.7	19930605	9999	9999	0	0	0	
GHCND:USC00417388	RAINBOW TX US	197.5	32.26667	-97.7	19930606	9999	9999	0	0	0	
GHCND:USC00417388	RAINBOW TX US	197.5	32.26667	-97.7	19930607	9999	9999	0	0	0	
GHCND:USC00417388	RAINBOW TX US	197.5	32.26667	-97.7	19930608	9999	9999	0	0	0	
GHCND:USC00417388	RAINBOW TX US	197.5	32.26667	-97.7	19930609	9999	9999	0	0	0	
GHCND:USC00417388	RAINBOW TX US	197.5	32.26667	-97.7	19930610	9999	9999	203	0	0	
GHCND:USC00417388	RAINBOW TX US	197.5	32.26667	-97.7	19930611	9999	9999	0	0	0	
GHCND:USC00417388	RAINBOW TX US	197.5	32.26667	-97.7	19930612	9999	9999	13	0	0	
GHCND:USC00417388	RAINBOW TX US	197.5	32.26667	-97.7	19930613	9999	9999	0	0	0	
GHCND:USC00417388	RAINBOW TX US	197.5	32.26667	-97.7	19930614	9999	9999	0	0	0	
GHCND:USC00417388	RAINBOW TX US	197.5	32.26667	-97.7	19930615	9999	9999	0	0	0	
GHCND:USC00417388	RAINBOW TX US	197.5	32.26667	-97.7	19930616	9999	9999	0	0	0	
GHCND:USC00417388	RAINBOW TX US	197.5	32.26667	-97.7	19930617	9999	9999	13	0	0	
GHCND:USC00417388	RAINBOW TX US	197.5	32.26667	-97.7	19930618	9999	9999	0	0	0	
GHCND:USC00417388	RAINBOW TX US	197.5	32.26667	-97.7	19930619	9999	9999	0	0	0	
GHCND:USC00417388	RAINBOW TX US	197.5	32.26667	-97.7	19930620	9999	9999	0	0	0	

STATION	STATION_NAME	ELEVATION	LATITUDE	LONGITUDE	DATE	DAPR	MDPR	PRCP	SNOW	SNWD
GHCND:USC00417388	RAINBOW TX US	197.5	32.26667	-97.7	19930621	9999	9999	0	0	0
GHCND:USC00417388	RAINBOW TX US	197.5	32.26667	-97.7	19930622	9999	9999	0	0	0
GHCND:USC00417388	RAINBOW TX US	197.5	32.26667	-97.7	19930623	9999	9999	28	0	0
GHCND:USC00417388	RAINBOW TX US	197.5	32.26667	-97.7	19930624	9999	9999	0	0	0
GHCND:USC00417388	RAINBOW TX US	197.5	32.26667	-97.7	19930625	9999	9999	51	0	0
GHCND:USC00417388	RAINBOW TX US	197.5	32.26667	-97.7	19930626	9999	9999	559	0	0
GHCND:USC00417388	RAINBOW TX US	197.5	32.26667	-97.7	19930627	9999	9999	0	0	0
GHCND:USC00417388	RAINBOW TX US	197.5	32.26667	-97.7	19930628	9999	9999	0	0	0
GHCND:USC00417388	RAINBOW TX US	197.5	32.26667	-97.7	19930629	9999	9999	0	0	0
GHCND:USC00417388	RAINBOW TX US	197.5	32.26667	-97.7	19930630	9999	9999	0	0	0
GHCND:USC00417388	RAINBOW TX US	197.5	32.26667	-97.7	19930701	9999	9999	0	0	0
GHCND:USC00417388	RAINBOW TX US	197.5	32.26667	-97.7	19930702	9999	9999	0	0	0
GHCND:USC00417388	RAINBOW TX US	197.5	32.26667	-97.7	19930703	9999	9999	0	0	0
GHCND:USC00417388	RAINBOW TX US	197.5	32.26667	-97.7	19930704	9999	9999	0	0	0
GHCND:USC00417388	RAINBOW TX US	197.5	32.26667	-97.7	19930705	9999	9999	0	0	0
GHCND:USC00417388	RAINBOW TX US	197.5	32.26667	-97.7	19930706	9999	9999	0	0	0
GHCND:USC00417388	RAINBOW TX US	197.5	32.26667	-97.7	19930707	9999	9999	0	0	0
GHCND:USC00417388	RAINBOW TX US	197.5	32.26667	-97.7	19930708	9999	9999	0	0	0
GHCND:USC00417388	RAINBOW TX US	197.5	32.26667	-97.7	19930709	9999	9999	0	0	0
GHCND:USC00417388	RAINBOW TX US	197.5	32.26667	-97.7	19930710	9999	9999	0	0	0
GHCND:USC00417388	RAINBOW TX US	197.5	32.26667	-97.7	19930711	9999	9999	0	0	0
GHCND:USC00417388	RAINBOW TX US	197.5	32.26667	-97.7	19930712	9999	9999	0	0	0
GHCND:USC00417388	RAINBOW TX US	197.5	32.26667	-97.7	19930713	9999	9999	0	0	0
GHCND:USC00417388	RAINBOW TX US	197.5	32.26667	-97.7	19930714	9999	9999	0	0	0
GHCND:USC00417388	RAINBOW TX US	197.5	32.26667	-97.7	19930715	9999	9999	0	0	0
GHCND:USC00417388	RAINBOW TX US	197.5	32.26667	-97.7	19930716	9999	9999	0	0	0
GHCND:USC00417388	RAINBOW TX US	197.5	32.26667	-97.7	19930717	9999	9999	0	0	0
GHCND:USC00417388	RAINBOW TX US	197.5	32.26667	-97.7	19930718	9999	9999	0	0	0
GHCND:USC00417388	RAINBOW TX US	197.5	32.26667	-97.7	19930719	9999	9999	0	0	0
GHCND:USC00417388	RAINBOW TX US	197.5	32.26667	-97.7	19930720	9999	9999	0	0	0
GHCND:USC00417388	RAINBOW TX US	197.5	32.26667	-97.7	19930721	9999	9999	0	0	0
GHCND:USC00417388	RAINBOW TX US	197.5	32.26667	-97.7	19930722	9999	9999	0	0	0
GHCND:USC00417388	RAINBOW TX US	197.5	32.26667	-97.7	19930723	9999	9999	0	0	0
GHCND:USC00417388	RAINBOW TX US	197.5	32.26667	-97.7	19930724	9999	9999	0	0	0
GHCND:USC00417388	RAINBOW TX US	197.5	32.26667	-97.7	19930725	9999	9999	0	0	0
GHCND:USC00417388	RAINBOW TX US	197.5	32.26667	-97.7	19930726	9999	9999	0	0	0
GHCND:USC00417388	RAINBOW TX US	197.5	32.26667	-97.7	19930727	9999	9999	0	0	0
GHCND:USC00417388	RAINBOW TX US	197.5	32.26667	-97.7	19930728	9999	9999	0	0	0
GHCND:USC00417388	RAINBOW TX US	197.5	32.26667	-97.7	19930729	9999	9999	0	0	0
GHCND:USC00417388	RAINBOW TX US	197.5	32.26667	-97.7	19930730	9999	9999	0	0	0
GHCND:USC00417388	RAINBOW TX US	197.5	32.26667	-97.7	19930731	9999	9999	0	0	0

STATION	STATION_NAME	ELEVATION	LATITUDE	LONGITUDE	DATE	DAPR	MDPR	PRCP	SNOW	SNWD	
GHCND:USC00417388	RAINBOW TX US	197.5	32.26667	-97.7	19930801	9999	9999	0	0	0	
GHCND:USC00417388	RAINBOW TX US	197.5	32.26667	-97.7	19930802	9999	9999	38	0	0	
GHCND:USC00417388	RAINBOW TX US	197.5	32.26667	-97.7	19930803	9999	9999	0	0	0	
GHCND:USC00417388	RAINBOW TX US	197.5	32.26667	-97.7	19930804	9999	9999	0	0	0	
GHCND:USC00417388	RAINBOW TX US	197.5	32.26667	-97.7	19930805	9999	9999	0	0	0	
GHCND:USC00417388	RAINBOW TX US	197.5	32.26667	-97.7	19930806	9999	9999	0	0	0	
GHCND:USC00417388	RAINBOW TX US	197.5	32.26667	-97.7	19930807	9999	9999	0	0	0	
GHCND:USC00417388	RAINBOW TX US	197.5	32.26667	-97.7	19930808	9999	9999	0	0	0	
GHCND:USC00417388	RAINBOW TX US	197.5	32.26667	-97.7	19930809	9999	9999	0	0	0	
GHCND:USC00417388	RAINBOW TX US	197.5	32.26667	-97.7	19930810	9999	9999	0	0	0	
GHCND:USC00417388	RAINBOW TX US	197.5	32.26667	-97.7	19930811	9999	9999	0	0	0	
GHCND:USC00417388	RAINBOW TX US	197.5	32.26667	-97.7	19930812	9999	9999	0	0	0	
GHCND:USC00417388	RAINBOW TX US	197.5	32.26667	-97.7	19930813	9999	9999	0	0	0	
GHCND:USC00417388	RAINBOW TX US	197.5	32.26667	-97.7	19930814	9999	9999	0	0	0	
GHCND:USC00417388	RAINBOW TX US	197.5	32.26667	-97.7	19930815	9999	9999	0	0	0	
GHCND:USC00417388	RAINBOW TX US	197.5	32.26667	-97.7	19930816	9999	9999	0	0	0	
GHCND:USC00417388	RAINBOW TX US	197.5	32.26667	-97.7	19930817	9999	9999	0	0	0	
GHCND:USC00417388	RAINBOW TX US	197.5	32.26667	-97.7	19930818	9999	9999	0	0	0	
GHCND:USC00417388	RAINBOW TX US	197.5	32.26667	-97.7	19930819	9999	9999	0	0	0	
GHCND:USC00417388	RAINBOW TX US	197.5	32.26667	-97.7	19930820	9999	9999	0	0	0	
GHCND:USC00417388	RAINBOW TX US	197.5	32.26667	-97.7	19930821	9999	9999	0	0	0	
GHCND:USC00417388	RAINBOW TX US	197.5	32.26667	-97.7	19930822	9999	9999	0	0	0	
GHCND:USC00417388	RAINBOW TX US	197.5	32.26667	-97.7	19930823	9999	9999	0	0	0	
GHCND:USC00417388	RAINBOW TX US	197.5	32.26667	-97.7	19930824	9999	9999	0	0	0	
GHCND:USC00417388	RAINBOW TX US	197.5	32.26667	-97.7	19930825	9999	9999	102	0	0	
GHCND:USC00417388	RAINBOW TX US	197.5	32.26667	-97.7	19930826	9999	9999	0	0	0	
GHCND:USC00417388	RAINBOW TX US	197.5	32.26667	-97.7	19930827	9999	9999	0	0	0	
GHCND:USC00417388	RAINBOW TX US	197.5	32.26667	-97.7	19930828	9999	9999	0	0	0	
GHCND:USC00417388	RAINBOW TX US	197.5	32.26667	-97.7	19930829	9999	9999	0	0	0	
GHCND:USC00417388	RAINBOW TX US	197.5	32.26667	-97.7	19930830	9999	9999	0	0	0	
GHCND:USC00417388	RAINBOW TX US	197.5	32.26667	-97.7	19930831	9999	9999	30	0	0	
GHCND:USC00417388	RAINBOW TX US	197.5	32.26667	-97.7	19930901	9999	9999	0	0	0	
GHCND:USC00417388	RAINBOW TX US	197.5	32.26667	-97.7	19930902	9999	9999	0	0	0	
GHCND:USC00417388	RAINBOW TX US	197.5	32.26667	-97.7	19930903	9999	9999	0	0	0	
GHCND:USC00417388	RAINBOW TX US	197.5	32.26667	-97.7	19930904	9999	9999	0	0	0	
GHCND:USC00417388	RAINBOW TX US	197.5	32.26667	-97.7	19930905	9999	9999	0	0	0	
GHCND:USC00417388	RAINBOW TX US	197.5	32.26667	-97.7	19930906	9999	9999	0	0	0	
GHCND:USC00417388	RAINBOW TX US	197.5	32.26667	-97.7	19930907	9999	9999	0	0	0	
GHCND:USC00417388	RAINBOW TX US	197.5	32.26667	-97.7	19930908	9999	9999	0	0	0	
GHCND:USC00417388	RAINBOW TX US	197.5	32.26667	-97.7	19930909	9999	9999	0	0	0	
GHCND:USC00417388	RAINBOW TX US	197.5	32.26667	-97.7	19930910	9999	9999	0	0	0	

STATION	STATION_NAME	ELEVATION	LATITUDE	LONGITUDE	DATE	DAPR	MDPR	PRCP	SNOW	SNWD	
GHCND:USC00417388	RAINBOW TX US	197.5	32.26667	-97.7	19930911	9999	9999	0	0	0	
GHCND:USC00417388	RAINBOW TX US	197.5	32.26667	-97.7	19930912	9999	9999	0	0	0	
GHCND:USC00417388	RAINBOW TX US	197.5	32.26667	-97.7	19930913	9999	9999	30	0	0	
GHCND:USC00417388	RAINBOW TX US	197.5	32.26667	-97.7	19930914	9999	9999	307	0	0	
GHCND:USC00417388	RAINBOW TX US	197.5	32.26667	-97.7	19930915	9999	9999	0	0	0	
GHCND:USC00417388	RAINBOW TX US	197.5	32.26667	-97.7	19930916	9999	9999	0	0	0	
GHCND:USC00417388	RAINBOW TX US	197.5	32.26667	-97.7	19930917	9999	9999	0	0	0	
GHCND:USC00417388	RAINBOW TX US	197.5	32.26667	-97.7	19930918	9999	9999	0	0	0	
GHCND:USC00417388	RAINBOW TX US	197.5	32.26667	-97.7	19930919	9999	9999	0	0	0	
GHCND:USC00417388	RAINBOW TX US	197.5	32.26667	-97.7	19930920	9999	9999	0	0	0	
GHCND:USC00417388	RAINBOW TX US	197.5	32.26667	-97.7	19930921	9999	9999	0	0	0	
GHCND:USC00417388	RAINBOW TX US	197.5	32.26667	-97.7	19930922	9999	9999	0	0	0	
GHCND:USC00417388	RAINBOW TX US	197.5	32.26667	-97.7	19930923	9999	9999	0	0	0	
GHCND:USC00417388	RAINBOW TX US	197.5	32.26667	-97.7	19930924	9999	9999	0	0	0	
GHCND:USC00417388	RAINBOW TX US	197.5	32.26667	-97.7	19930925	9999	9999	0	0	0	
GHCND:USC00417388	RAINBOW TX US	197.5	32.26667	-97.7	19930926	9999	9999	203	0	0	
GHCND:USC00417388	RAINBOW TX US	197.5	32.26667	-97.7	19930927	9999	9999	0	0	0	
GHCND:USC00417388	RAINBOW TX US	197.5	32.26667	-97.7	19930928	9999	9999	0	0	0	
GHCND:USC00417388	RAINBOW TX US	197.5	32.26667	-97.7	19930929	9999	9999	0	0	0	
GHCND:USC00417388	RAINBOW TX US	197.5	32.26667	-97.7	19930930	9999	9999	0	0	0	
GHCND:USC00417388	RAINBOW TX US	197.5	32.26667	-97.7	19931001	9999	9999	0	0	0	
GHCND:USC00417388	RAINBOW TX US	197.5	32.26667	-97.7	19931002	9999	9999	0	0	0	
GHCND:USC00417388	RAINBOW TX US	197.5	32.26667	-97.7	19931003	9999	9999	94	0	0	
GHCND:USC00417388	RAINBOW TX US	197.5	32.26667	-97.7	19931004	9999	9999	0	0	0	
GHCND:USC00417388	RAINBOW TX US	197.5	32.26667	-97.7	19931005	9999	9999	0	0	0	
GHCND:USC00417388	RAINBOW TX US	197.5	32.26667	-97.7	19931006	9999	9999	0	0	0	
GHCND:USC00417388	RAINBOW TX US	197.5	32.26667	-97.7	19931007	9999	9999	0	0	0	
GHCND:USC00417388	RAINBOW TX US	197.5	32.26667	-97.7	19931008	9999	9999	0	0	0	
GHCND:USC00417388	RAINBOW TX US	197.5	32.26667	-97.7	19931009	9999	9999	0	0	0	
GHCND:USC00417388	RAINBOW TX US	197.5	32.26667	-97.7	19931010	9999	9999	0	0	0	
GHCND:USC00417388	RAINBOW TX US	197.5	32.26667	-97.7	19931011	9999	9999	0	0	0	
GHCND:USC00417388	RAINBOW TX US	197.5	32.26667	-97.7	19931012	9999	9999	0	0	0	
GHCND:USC00417388	RAINBOW TX US	197.5	32.26667	-97.7	19931013	9999	9999	335	0	0	
GHCND:USC00417388	RAINBOW TX US	197.5	32.26667	-97.7	19931014	9999	9999	0	0	0	
GHCND:USC00417388	RAINBOW TX US	197.5	32.26667	-97.7	19931015	9999	9999	0	0	0	
GHCND:USC00417388	RAINBOW TX US	197.5	32.26667	-97.7	19931016	9999	9999	0	0	0	
GHCND:USC00417388	RAINBOW TX US	197.5	32.26667	-97.7	19931017	9999	9999	0	0	0	
GHCND:USC00417388	RAINBOW TX US	197.5	32.26667	-97.7	19931018	9999	9999	284	0	0	
GHCND:USC00417388	RAINBOW TX US	197.5	32.26667	-97.7	19931019	9999	9999	51	0	0	
GHCND:USC00417388	RAINBOW TX US	197.5	32.26667	-97.7	19931020	9999	9999	287	0	0	
GHCND:USC00417388	RAINBOW TX US	197.5	32.26667	-97.7	19931021	9999	9999	0	0	0	

STATION	STATION_NAME	ELEVATION	LATITUDE	LONGITUDE	DATE	DAPR	MDPR	PRCP	SNOW	SNWD
GHCND:USC00417388	RAINBOW TX US	197.5	32.26667	-97.7	19931022	9999	9999	0	0	0
GHCND:USC00417388	RAINBOW TX US	197.5	32.26667	-97.7	19931023	9999	9999	0	0	0
GHCND:USC00417388	RAINBOW TX US	197.5	32.26667	-97.7	19931024	9999	9999	0	0	0
GHCND:USC00417388	RAINBOW TX US	197.5	32.26667	-97.7	19931025	9999	9999	0	0	0
GHCND:USC00417388	RAINBOW TX US	197.5	32.26667	-97.7	19931026	9999	9999	0	0	0
GHCND:USC00417388	RAINBOW TX US	197.5	32.26667	-97.7	19931027	9999	9999	0	0	0
GHCND:USC00417388	RAINBOW TX US	197.5	32.26667	-97.7	19931028	9999	9999	0	0	0
GHCND:USC00417388	RAINBOW TX US	197.5	32.26667	-97.7	19931029	9999	9999	0	0	0
GHCND:USC00417388	RAINBOW TX US	197.5	32.26667	-97.7	19931030	9999	9999	0	0	0
GHCND:USC00417388	RAINBOW TX US	197.5	32.26667	-97.7	19931031	9999	9999	0	0	0
GHCND:USC00417388	RAINBOW TX US	197.5	32.26667	-97.7	19931101	9999	9999	0	0	0
GHCND:USC00417388	RAINBOW TX US	197.5	32.26667	-97.7	19931102	9999	9999	20	0	0
GHCND:USC00417388	RAINBOW TX US	197.5	32.26667	-97.7	19931103	9999	9999	0	0	0
GHCND:USC00417388	RAINBOW TX US	197.5	32.26667	-97.7	19931104	9999	9999	0	0	0
GHCND:USC00417388	RAINBOW TX US	197.5	32.26667	-97.7	19931105	9999	9999	0	0	0
GHCND:USC00417388	RAINBOW TX US	197.5	32.26667	-97.7	19931106	9999	9999	0	0	0
GHCND:USC00417388	RAINBOW TX US	197.5	32.26667	-97.7	19931107	9999	9999	0	0	0
GHCND:USC00417388	RAINBOW TX US	197.5	32.26667	-97.7	19931108	9999	9999	0	0	0
GHCND:USC00417388	RAINBOW TX US	197.5	32.26667	-97.7	19931109	9999	9999	0	0	0
GHCND:USC00417388	RAINBOW TX US	197.5	32.26667	-97.7	19931110	9999	9999	0	0	0
GHCND:USC00417388	RAINBOW TX US	197.5	32.26667	-97.7	19931111	9999	9999	0	0	0
GHCND:USC00417388	RAINBOW TX US	197.5	32.26667	-97.7	19931112	9999	9999	0	0	0
GHCND:USC00417388	RAINBOW TX US	197.5	32.26667	-97.7	19931113	9999	9999	0	0	0
GHCND:USC00417388	RAINBOW TX US	197.5	32.26667	-97.7	19931114	9999	9999	81	0	0
GHCND:USC00417388	RAINBOW TX US	197.5	32.26667	-97.7	19931115	9999	9999	0	0	0
GHCND:USC00417388	RAINBOW TX US	197.5	32.26667	-97.7	19931116	9999	9999	30	0	0
GHCND:USC00417388	RAINBOW TX US	197.5	32.26667	-97.7	19931117	9999	9999	0	0	0
GHCND:USC00417388	RAINBOW TX US	197.5	32.26667	-97.7	19931118	9999	9999	0	0	0
GHCND:USC00417388	RAINBOW TX US	197.5	32.26667	-97.7	19931119	9999	9999	0	0	0
GHCND:USC00417388	RAINBOW TX US	197.5	32.26667	-97.7	19931120	9999	9999	0	0	0
GHCND:USC00417388	RAINBOW TX US	197.5	32.26667	-97.7	19931121	9999	9999	0	0	0
GHCND:USC00417388	RAINBOW TX US	197.5	32.26667	-97.7	19931122	9999	9999	0	0	0
GHCND:USC00417388	RAINBOW TX US	197.5	32.26667	-97.7	19931123	9999	9999	0	0	0
GHCND:USC00417388	RAINBOW TX US	197.5	32.26667	-97.7	19931124	9999	9999	0	0	0
GHCND:USC00417388	RAINBOW TX US	197.5	32.26667	-97.7	19931125	9999	9999	0	0	0
GHCND:USC00417388	RAINBOW TX US	197.5	32.26667	-97.7	19931126	9999	9999	71	0	0
GHCND:USC00417388	RAINBOW TX US	197.5	32.26667	-97.7	19931127	9999	9999	0	0	0
GHCND:USC00417388	RAINBOW TX US	197.5	32.26667	-97.7	19931128	9999	9999	0	0	0
GHCND:USC00417388	RAINBOW TX US	197.5	32.26667	-97.7	19931129	9999	9999	0	0	0
GHCND:USC00417388	RAINBOW TX US	197.5	32.26667	-97.7	19931130	9999	9999	0	0	0
GHCND:USC00417388	RAINBOW TX US	197.5	32.26667	-97.7	19931201	9999	9999	0	0	0



STATION	STATION_NAME	ELEVATION	LATITUDE	LONGITUDE	DATE	DAPR	MDPR	PRCP	SNOW	SNWD	
GHCND:USC00417388	RAINBOW TX US	197.5	32.26667	-97.7	19931202	9999	9999	0	0	0	
GHCND:USC00417388	RAINBOW TX US	197.5	32.26667	-97.7	19931203	9999	9999	297	0	0	
GHCND:USC00417388	RAINBOW TX US	197.5	32.26667	-97.7	19931204	9999	9999	0	0	0	
GHCND:USC00417388	RAINBOW TX US	197.5	32.26667	-97.7	19931205	9999	9999	0	0	0	
GHCND:USC00417388	RAINBOW TX US	197.5	32.26667	-97.7	19931206	9999	9999	0	0	0	
GHCND:USC00417388	RAINBOW TX US	197.5	32.26667	-97.7	19931207	9999	9999	0	0	0	
GHCND:USC00417388	RAINBOW TX US	197.5	32.26667	-97.7	19931208	9999	9999	0	0	0	
GHCND:USC00417388	RAINBOW TX US	197.5	32.26667	-97.7	19931209	9999	9999	25	0	0	
GHCND:USC00417388	RAINBOW TX US	197.5	32.26667	-97.7	19931210	9999	9999	0	0	0	
GHCND:USC00417388	RAINBOW TX US	197.5	32.26667	-97.7	19931211	9999	9999	0	0	0	
GHCND:USC00417388	RAINBOW TX US	197.5	32.26667	-97.7	19931212	9999	9999	0	0	0	
GHCND:USC00417388	RAINBOW TX US	197.5	32.26667	-97.7	19931213	9999	9999	203	0	0	
GHCND:USC00417388	RAINBOW TX US	197.5	32.26667	-97.7	19931214	9999	9999	0	0	0	
GHCND:USC00417388	RAINBOW TX US	197.5	32.26667	-97.7	19931215	9999	9999	0	0	0	
GHCND:USC00417388	RAINBOW TX US	197.5	32.26667	-97.7	19931216	9999	9999	0	0	0	
GHCND:USC00417388	RAINBOW TX US	197.5	32.26667	-97.7	19931217	9999	9999	0	0	0	
GHCND:USC00417388	RAINBOW TX US	197.5	32.26667	-97.7	19931218	9999	9999	0	0	0	
GHCND:USC00417388	RAINBOW TX US	197.5	32.26667	-97.7	19931219	9999	9999	0	0	0	
GHCND:USC00417388	RAINBOW TX US	197.5	32.26667	-97.7	19931220	9999	9999	0	0	0	
GHCND:USC00417388	RAINBOW TX US	197.5	32.26667	-97.7	19931221	9999	9999	0	0	0	
GHCND:USC00417388	RAINBOW TX US	197.5	32.26667	-97.7	19931222	9999	9999	165	0	0	
GHCND:USC00417388	RAINBOW TX US	197.5	32.26667	-97.7	19931223	9999	9999	25	0	0	
GHCND:USC00417388	RAINBOW TX US	197.5	32.26667	-97.7	19931224	9999	9999	0	0	0	
GHCND:USC00417388	RAINBOW TX US	197.5	32.26667	-97.7	19931225	9999	9999	0	0	0	
GHCND:USC00417388	RAINBOW TX US	197.5	32.26667	-97.7	19931226	9999	9999	0	0	0	
GHCND:USC00417388	RAINBOW TX US	197.5	32.26667	-97.7	19931227	9999	9999	0	0	0	
GHCND:USC00417388	RAINBOW TX US	197.5	32.26667	-97.7	19931228	9999	9999	0	0	0	
GHCND:USC00417388	RAINBOW TX US	197.5	32.26667	-97.7	19931229	9999	9999	0	0	0	
GHCND:USC00417388	RAINBOW TX US	197.5	32.26667	-97.7	19931230	9999	9999	0	0	0	
GHCND:USC00417388	RAINBOW TX US	197.5	32.26667	-97.7	19931231	9999	9999	0	0	0	
GHCND:USC00417388	RAINBOW TX US	197.5	32.26667	-97.7	19940101	9999	9999	0	0	0	
GHCND:USC00417388	RAINBOW TX US	197.5	32.26667	-97.7	19940102	9999	9999	0	0	0	
GHCND:USC00417388	RAINBOW TX US	197.5	32.26667	-97.7	19940103	9999	9999	0	0	0	
GHCND:USC00417388	RAINBOW TX US	197.5	32.26667	-97.7	19940104	9999	9999	0	0	0	
GHCND:USC00417388	RAINBOW TX US	197.5	32.26667	-97.7	19940105	9999	9999	0	0	0	
GHCND:USC00417388	RAINBOW TX US	197.5	32.26667	-97.7	19940106	9999	9999	0	0	0	
GHCND:USC00417388	RAINBOW TX US	197.5	32.26667	-97.7	19940107	9999	9999	0	0	0	
GHCND:USC00417388	RAINBOW TX US	197.5	32.26667	-97.7	19940108	9999	9999	0	0	0	
GHCND:USC00417388	RAINBOW TX US	197.5	32.26667	-97.7	19940109	9999	9999	0	0	0	
GHCND:USC00417388	RAINBOW TX US	197.5	32.26667	-97.7	19940110	9999	9999	0	0	0	
GHCND:USC00417388	RAINBOW TX US	197.5	32.26667	-97.7	19940111	9999	9999	8	0	0	

STATION	STATION_NAME	ELEVATION	LATITUDE	LONGITUDE	DATE	DAPR	MDPR	PRCP	SNOW	SNWD	
GHCND:USC00417388	RAINBOW TX US	197.5	32.26667	-97.7	19940112	9999	9999	0	0	0	
GHCND:USC00417388	RAINBOW TX US	197.5	32.26667	-97.7	19940113	9999	9999	0	0	0	
GHCND:USC00417388	RAINBOW TX US	197.5	32.26667	-97.7	19940114	9999	9999	0	0	0	
GHCND:USC00417388	RAINBOW TX US	197.5	32.26667	-97.7	19940115	9999	9999	0	0	0	
GHCND:USC00417388	RAINBOW TX US	197.5	32.26667	-97.7	19940116	9999	9999	0	0	0	
GHCND:USC00417388	RAINBOW TX US	197.5	32.26667	-97.7	19940117	9999	9999	10	0	0	
GHCND:USC00417388	RAINBOW TX US	197.5	32.26667	-97.7	19940118	9999	9999	0	0	0	
GHCND:USC00417388	RAINBOW TX US	197.5	32.26667	-97.7	19940119	9999	9999	0	0	0	
GHCND:USC00417388	RAINBOW TX US	197.5	32.26667	-97.7	19940120	9999	9999	0	0	0	
GHCND:USC00417388	RAINBOW TX US	197.5	32.26667	-97.7	19940121	9999	9999	104	0	0	
GHCND:USC00417388	RAINBOW TX US	197.5	32.26667	-97.7	19940122	9999	9999	0	0	0	
GHCND:USC00417388	RAINBOW TX US	197.5	32.26667	-97.7	19940123	9999	9999	178	0	0	
GHCND:USC00417388	RAINBOW TX US	197.5	32.26667	-97.7	19940124	9999	9999	0	0	0	
GHCND:USC00417388	RAINBOW TX US	197.5	32.26667	-97.7	19940125	9999	9999	10	0	0	
GHCND:USC00417388	RAINBOW TX US	197.5	32.26667	-97.7	19940126	9999	9999	0	0	0	
GHCND:USC00417388	RAINBOW TX US	197.5	32.26667	-97.7	19940127	9999	9999	0	0	0	
GHCND:USC00417388	RAINBOW TX US	197.5	32.26667	-97.7	19940128	9999	9999	0	0	0	
GHCND:USC00417388	RAINBOW TX US	197.5	32.26667	-97.7	19940129	9999	9999	0	0	0	
GHCND:USC00417388	RAINBOW TX US	197.5	32.26667	-97.7	19940130	9999	9999	0	0	0	
GHCND:USC00417388	RAINBOW TX US	197.5	32.26667	-97.7	19940131	9999	9999	0	0	0	
GHCND:USC00417388	RAINBOW TX US	197.5	32.26667	-97.7	19940201	9999	9999	0	0	0	
GHCND:USC00417388	RAINBOW TX US	197.5	32.26667	-97.7	19940202	9999	9999	0	0	0	
GHCND:USC00417388	RAINBOW TX US	197.5	32.26667	-97.7	19940203	9999	9999	0	0	0	
GHCND:USC00417388	RAINBOW TX US	197.5	32.26667	-97.7	19940204	9999	9999	0	0	0	
GHCND:USC00417388	RAINBOW TX US	197.5	32.26667	-97.7	19940205	9999	9999	0	0	0	
GHCND:USC00417388	RAINBOW TX US	197.5	32.26667	-97.7	19940206	9999	9999	0	0	0	
GHCND:USC00417388	RAINBOW TX US	197.5	32.26667	-97.7	19940207	9999	9999	0	0	0	
GHCND:USC00417388	RAINBOW TX US	197.5	32.26667	-97.7	19940208	9999	9999	0	0	0	
GHCND:USC00417388	RAINBOW TX US	197.5	32.26667	-97.7	19940209	9999	9999	20	0	0	
GHCND:USC00417388	RAINBOW TX US	197.5	32.26667	-97.7	19940210	9999	9999	38	0	0	
GHCND:USC00417388	RAINBOW TX US	197.5	32.26667	-97.7	19940211	9999	9999	0	0	0	
GHCND:USC00417388	RAINBOW TX US	197.5	32.26667	-97.7	19940212	9999	9999	0	0	0	
GHCND:USC00417388	RAINBOW TX US	197.5	32.26667	-97.7	19940213	9999	9999	0	0	0	
GHCND:USC00417388	RAINBOW TX US	197.5	32.26667	-97.7	19940214	9999	9999	0	0	0	
GHCND:USC00417388	RAINBOW TX US	197.5	32.26667	-97.7	19940215	9999	9999	0	0	0	
GHCND:USC00417388	RAINBOW TX US	197.5	32.26667	-97.7	19940216	9999	9999	0	0	0	
GHCND:USC00417388	RAINBOW TX US	197.5	32.26667	-97.7	19940217	9999	9999	0	0	0	
GHCND:USC00417388	RAINBOW TX US	197.5	32.26667	-97.7	19940218	9999	9999	0	0	0	
GHCND:USC00417388	RAINBOW TX US	197.5	32.26667	-97.7	19940219	9999	9999	0	0	0	
GHCND:USC00417388	RAINBOW TX US	197.5	32.26667	-97.7	19940220	9999	9999	18	0	0	
GHCND:USC00417388	RAINBOW TX US	197.5	32.26667	-97.7	19940221	9999	9999	0	0	0	

STATION	STATION_NAME	ELEVATION	LATITUDE	LONGITUDE	DATE	DAPR	MDPR	PRCP	SNOW	SNWD
GHCND:USC00417388	RAINBOW TX US	197.5	32.26667	-97.7	19940222	9999	9999	234	0	0
GHCND:USC00417388	RAINBOW TX US	197.5	32.26667	-97.7	19940223	9999	9999	0	0	0
GHCND:USC00417388	RAINBOW TX US	197.5	32.26667	-97.7	19940224	9999	9999	0	0	0
GHCND:USC00417388	RAINBOW TX US	197.5	32.26667	-97.7	19940225	9999	9999	0	0	0
GHCND:USC00417388	RAINBOW TX US	197.5	32.26667	-97.7	19940226	9999	9999	0	0	0
GHCND:USC00417388	RAINBOW TX US	197.5	32.26667	-97.7	19940227	9999	9999	0	0	0
GHCND:USC00417388	RAINBOW TX US	197.5	32.26667	-97.7	19940228	9999	9999	0	0	0
GHCND:USC00417388	RAINBOW TX US	197.5	32.26667	-97.7	19940301	9999	9999	170	0	0
GHCND:USC00417388	RAINBOW TX US	197.5	32.26667	-97.7	19940302	9999	9999	0	0	0
GHCND:USC00417388	RAINBOW TX US	197.5	32.26667	-97.7	19940303	9999	9999	0	0	0
GHCND:USC00417388	RAINBOW TX US	197.5	32.26667	-97.7	19940304	9999	9999	0	0	0
GHCND:USC00417388	RAINBOW TX US	197.5	32.26667	-97.7	19940305	9999	9999	0	0	0
GHCND:USC00417388	RAINBOW TX US	197.5	32.26667	-97.7	19940306	9999	9999	0	0	0
GHCND:USC00417388	RAINBOW TX US	197.5	32.26667	-97.7	19940307	9999	9999	0	0	0
GHCND:USC00417388	RAINBOW TX US	197.5	32.26667	-97.7	19940308	9999	9999	0	0	0
GHCND:USC00417388	RAINBOW TX US	197.5	32.26667	-97.7	19940309	9999	9999	41	0	0
GHCND:USC00417388	RAINBOW TX US	197.5	32.26667	-97.7	19940310	9999	9999	0	0	0
GHCND:USC00417388	RAINBOW TX US	197.5	32.26667	-97.7	19940311	9999	9999	0	0	0
GHCND:USC00417388	RAINBOW TX US	197.5	32.26667	-97.7	19940312	9999	9999	0	0	0
GHCND:USC00417388	RAINBOW TX US	197.5	32.26667	-97.7	19940313	9999	9999	53	0	0
GHCND:USC00417388	RAINBOW TX US	197.5	32.26667	-97.7	19940314	9999	9999	0	0	0
GHCND:USC00417388	RAINBOW TX US	197.5	32.26667	-97.7	19940315	9999	9999	0	0	0
GHCND:USC00417388	RAINBOW TX US	197.5	32.26667	-97.7	19940316	9999	9999	0	0	0
GHCND:USC00417388	RAINBOW TX US	197.5	32.26667	-97.7	19940317	9999	9999	0	0	0
GHCND:USC00417388	RAINBOW TX US	197.5	32.26667	-97.7	19940318	9999	9999	0	0	0
GHCND:USC00417388	RAINBOW TX US	197.5	32.26667	-97.7	19940319	9999	9999	0	0	0
GHCND:USC00417388	RAINBOW TX US	197.5	32.26667	-97.7	19940320	9999	9999	0	0	0
GHCND:USC00417388	RAINBOW TX US	197.5	32.26667	-97.7	19940321	9999	9999	0	0	0
GHCND:USC00417388	RAINBOW TX US	197.5	32.26667	-97.7	19940322	9999	9999	0	0	0
GHCND:USC00417388	RAINBOW TX US	197.5	32.26667	-97.7	19940323	9999	9999	0	0	0
GHCND:USC00417388	RAINBOW TX US	197.5	32.26667	-97.7	19940324	9999	9999	0	0	0
GHCND:USC00417388	RAINBOW TX US	197.5	32.26667	-97.7	19940325	9999	9999	0	0	0
GHCND:USC00417388	RAINBOW TX US	197.5	32.26667	-97.7	19940326	9999	9999	0	0	0
GHCND:USC00417388	RAINBOW TX US	197.5	32.26667	-97.7	19940327	9999	9999	330	0	0
GHCND:USC00417388	RAINBOW TX US	197.5	32.26667	-97.7	19940328	9999	9999	0	0	0
GHCND:USC00417388	RAINBOW TX US	197.5	32.26667	-97.7	19940329	9999	9999	0	0	0
GHCND:USC00417388	RAINBOW TX US	197.5	32.26667	-97.7	19940330	9999	9999	0	0	0
GHCND:USC00417388	RAINBOW TX US	197.5	32.26667	-97.7	19940331	9999	9999	0	0	0
GHCND:USC00417388	RAINBOW TX US	197.5	32.26667	-97.7	19940401	9999	9999	0	0	0
GHCND:USC00417388	RAINBOW TX US	197.5	32.26667	-97.7	19940402	9999	9999	0	0	0
GHCND:USC00417388	RAINBOW TX US	197.5	32.26667	-97.7	19940403	9999	9999	0	0	0

STATION	STATION_NAME	ELEVATION	LATITUDE	LONGITUDE	DATE	DAPR	MDPR	PRCP	SNOW	SNWD
GHCND:USC00417388	RAINBOW TX US	197.5	32.26667	-97.7	19940404	9999	9999	0	0	0
GHCND:USC00417388	RAINBOW TX US	197.5	32.26667	-97.7	19940405	9999	9999	0	0	0
GHCND:USC00417388	RAINBOW TX US	197.5	32.26667	-97.7	19940406	9999	9999	0	0	0
GHCND:USC00417388	RAINBOW TX US	197.5	32.26667	-97.7	19940407	9999	9999	0	0	0
GHCND:USC00417388	RAINBOW TX US	197.5	32.26667	-97.7	19940408	9999	9999	0	0	0
GHCND:USC00417388	RAINBOW TX US	197.5	32.26667	-97.7	19940409	9999	9999	0	0	0
GHCND:USC00417388	RAINBOW TX US	197.5	32.26667	-97.7	19940410	9999	9999	0	0	0
GHCND:USC00417388	RAINBOW TX US	197.5	32.26667	-97.7	19940411	9999	9999	0	0	0
GHCND:USC00417388	RAINBOW TX US	197.5	32.26667	-97.7	19940412	9999	9999	0	0	0
GHCND:USC00417388	RAINBOW TX US	197.5	32.26667	-97.7	19940413	9999	9999	0	0	0
GHCND:USC00417388	RAINBOW TX US	197.5	32.26667	-97.7	19940414	9999	9999	0	0	0
GHCND:USC00417388	RAINBOW TX US	197.5	32.26667	-97.7	19940415	9999	9999	0	0	0
GHCND:USC00417388	RAINBOW TX US	197.5	32.26667	-97.7	19940416	9999	9999	0	0	0
GHCND:USC00417388	RAINBOW TX US	197.5	32.26667	-97.7	19940417	9999	9999	0	0	0
GHCND:USC00417388	RAINBOW TX US	197.5	32.26667	-97.7	19940418	9999	9999	0	0	0
GHCND:USC00417388	RAINBOW TX US	197.5	32.26667	-97.7	19940419	9999	9999	0	0	0
GHCND:USC00417388	RAINBOW TX US	197.5	32.26667	-97.7	19940420	9999	9999	0	0	0
GHCND:USC00417388	RAINBOW TX US	197.5	32.26667	-97.7	19940421	9999	9999	175	0	0
GHCND:USC00417388	RAINBOW TX US	197.5	32.26667	-97.7	19940422	9999	9999	0	0	0
GHCND:USC00417388	RAINBOW TX US	197.5	32.26667	-97.7	19940423	9999	9999	0	0	0
GHCND:USC00417388	RAINBOW TX US	197.5	32.26667	-97.7	19940424	9999	9999	0	0	0
GHCND:USC00417388	RAINBOW TX US	197.5	32.26667	-97.7	19940425	9999	9999	0	0	0
GHCND:USC00417388	RAINBOW TX US	197.5	32.26667	-97.7	19940426	9999	9999	0	0	0
GHCND:USC00417388	RAINBOW TX US	197.5	32.26667	-97.7	19940427	9999	9999	521	0	0
GHCND:USC00417388	RAINBOW TX US	197.5	32.26667	-97.7	19940428	9999	9999	36	0	0
GHCND:USC00417388	RAINBOW TX US	197.5	32.26667	-97.7	19940429	9999	9999	183	0	0
GHCND:USC00417388	RAINBOW TX US	197.5	32.26667	-97.7	19940430	9999	9999	107	0	0
GHCND:USC00417388	RAINBOW TX US	197.5	32.26667	-97.7	19940501	9999	9999	0	0	0
GHCND:USC00417388	RAINBOW TX US	197.5	32.26667	-97.7	19940502	9999	9999	0	0	0
GHCND:USC00417388	RAINBOW TX US	197.5	32.26667	-97.7	19940503	9999	9999	33	0	0
GHCND:USC00417388	RAINBOW TX US	197.5	32.26667	-97.7	19940504	9999	9999	0	0	0
GHCND:USC00417388	RAINBOW TX US	197.5	32.26667	-97.7	19940505	9999	9999	0	0	0
GHCND:USC00417388	RAINBOW TX US	197.5	32.26667	-97.7	19940506	9999	9999	0	0	0
GHCND:USC00417388	RAINBOW TX US	197.5	32.26667	-97.7	19940507	9999	9999	0	0	0
GHCND:USC00417388	RAINBOW TX US	197.5	32.26667	-97.7	19940508	9999	9999	0	0	0
GHCND:USC00417388	RAINBOW TX US	197.5	32.26667	-97.7	19940509	9999	9999	23	0	0
GHCND:USC00417388	RAINBOW TX US	197.5	32.26667	-97.7	19940510	9999	9999	201	0	0
GHCND:USC00417388	RAINBOW TX US	197.5	32.26667	-97.7	19940511	9999	9999	236	0	0
GHCND:USC00417388	RAINBOW TX US	197.5	32.26667	-97.7	19940512	9999	9999	254	0	0
GHCND:USC00417388	RAINBOW TX US	197.5	32.26667	-97.7	19940513	9999	9999	150	0	0
GHCND:USC00417388	RAINBOW TX US	197.5	32.26667	-97.7	19940514	9999	9999	56	0	0

STATION	STATION_NAME	ELEVATION	LATITUDE	LONGITUDE	DATE	DAPR	MDPR	PRCP	SNOW	SNWD	
GHCND:USC00417388	RAINBOW TX US	197.5	32.26667	-97.7	19940515	9999	9999	0	0	0	
GHCND:USC00417388	RAINBOW TX US	197.5	32.26667	-97.7	19940516	9999	9999	0	0	0	
GHCND:USC00417388	RAINBOW TX US	197.5	32.26667	-97.7	19940517	9999	9999	15	0	0	
GHCND:USC00417388	RAINBOW TX US	197.5	32.26667	-97.7	19940518	9999	9999	0	0	0	
GHCND:USC00417388	RAINBOW TX US	197.5	32.26667	-97.7	19940519	9999	9999	0	0	0	
GHCND:USC00417388	RAINBOW TX US	197.5	32.26667	-97.7	19940520	9999	9999	0	0	0	
GHCND:USC00417388	RAINBOW TX US	197.5	32.26667	-97.7	19940521	9999	9999	0	0	0	
GHCND:USC00417388	RAINBOW TX US	197.5	32.26667	-97.7	19940522	9999	9999	0	0	0	
GHCND:USC00417388	RAINBOW TX US	197.5	32.26667	-97.7	19940523	9999	9999	0	0	0	
GHCND:USC00417388	RAINBOW TX US	197.5	32.26667	-97.7	19940524	9999	9999	0	0	0	
GHCND:USC00417388	RAINBOW TX US	197.5	32.26667	-97.7	19940525	9999	9999	0	0	0	
GHCND:USC00417388	RAINBOW TX US	197.5	32.26667	-97.7	19940526	9999	9999	51	0	0	
GHCND:USC00417388	RAINBOW TX US	197.5	32.26667	-97.7	19940527	9999	9999	127	0	0	
GHCND:USC00417388	RAINBOW TX US	197.5	32.26667	-97.7	19940528	9999	9999	0	0	0	
GHCND:USC00417388	RAINBOW TX US	197.5	32.26667	-97.7	19940529	9999	9999	0	0	0	
GHCND:USC00417388	RAINBOW TX US	197.5	32.26667	-97.7	19940530	9999	9999	0	0	0	
GHCND:USC00417388	RAINBOW TX US	197.5	32.26667	-97.7	19940531	9999	9999	0	0	0	
GHCND:USC00417388	RAINBOW TX US	197.5	32.26667	-97.7	19940601	9999	9999	0	0	0	
GHCND:USC00417388	RAINBOW TX US	197.5	32.26667	-97.7	19940602	9999	9999	0	0	0	
GHCND:USC00417388	RAINBOW TX US	197.5	32.26667	-97.7	19940603	9999	9999	0	0	0	
GHCND:USC00417388	RAINBOW TX US	197.5	32.26667	-97.7	19940604	9999	9999	0	0	0	
GHCND:USC00417388	RAINBOW TX US	197.5	32.26667	-97.7	19940605	9999	9999	0	0	0	
GHCND:USC00417388	RAINBOW TX US	197.5	32.26667	-97.7	19940606	9999	9999	0	0	0	
GHCND:USC00417388	RAINBOW TX US	197.5	32.26667	-97.7	19940607	9999	9999	0	0	0	
GHCND:USC00417388	RAINBOW TX US	197.5	32.26667	-97.7	19940608	9999	9999	0	0	0	
GHCND:USC00417388	RAINBOW TX US	197.5	32.26667	-97.7	19940609	9999	9999	0	0	0	
GHCND:USC00417388	RAINBOW TX US	197.5	32.26667	-97.7	19940610	9999	9999	10	0	0	
GHCND:USC00417388	RAINBOW TX US	197.5	32.26667	-97.7	19940611	9999	9999	0	0	0	
GHCND:USC00417388	RAINBOW TX US	197.5	32.26667	-97.7	19940612	9999	9999	277	0	0	
GHCND:USC00417388	RAINBOW TX US	197.5	32.26667	-97.7	19940613	9999	9999	0	0	0	
GHCND:USC00417388	RAINBOW TX US	197.5	32.26667	-97.7	19940614	9999	9999	0	0	0	
GHCND:USC00417388	RAINBOW TX US	197.5	32.26667	-97.7	19940615	9999	9999	0	0	0	
GHCND:USC00417388	RAINBOW TX US	197.5	32.26667	-97.7	19940616	9999	9999	0	0	0	
GHCND:USC00417388	RAINBOW TX US	197.5	32.26667	-97.7	19940617	9999	9999	0	0	0	
GHCND:USC00417388	RAINBOW TX US	197.5	32.26667	-97.7	19940618	9999	9999	0	0	0	
GHCND:USC00417388	RAINBOW TX US	197.5	32.26667	-97.7	19940619	9999	9999	15	0	0	
GHCND:USC00417388	RAINBOW TX US	197.5	32.26667	-97.7	19940620	9999	9999	0	0	0	
GHCND:USC00417388	RAINBOW TX US	197.5	32.26667	-97.7	19940621	9999	9999	0	0	0	
GHCND:USC00417388	RAINBOW TX US	197.5	32.26667	-97.7	19940622	9999	9999	0	0	0	
GHCND:USC00417388	RAINBOW TX US	197.5	32.26667	-97.7	19940623	9999	9999	0	0	0	
GHCND:USC00417388	RAINBOW TX US	197.5	32.26667	-97.7	19940624	9999	9999	0	0	0	

STATION	STATION_NAME	ELEVATION	LATITUDE	LONGITUDE	DATE	DAPR	MDPR	PRCP	SNOW	SNWD
GHCND:USC00417388	RAINBOW TX US	197.5	32.26667	-97.7	19940625	9999	9999	0	0	0
GHCND:USC00417388	RAINBOW TX US	197.5	32.26667	-97.7	19940626	9999	9999	0	0	0
GHCND:USC00417388	RAINBOW TX US	197.5	32.26667	-97.7	19940627	9999	9999	0	0	0
GHCND:USC00417388	RAINBOW TX US	197.5	32.26667	-97.7	19940628	9999	9999	0	0	0
GHCND:USC00417388	RAINBOW TX US	197.5	32.26667	-97.7	19940629	9999	9999	0	0	0
GHCND:USC00417388	RAINBOW TX US	197.5	32.26667	-97.7	19940630	9999	9999	0	0	0
GHCND:USC00417388	RAINBOW TX US	197.5	32.26667	-97.7	19940701	9999	9999	0	0	0
GHCND:USC00417388	RAINBOW TX US	197.5	32.26667	-97.7	19940702	9999	9999	0	0	0
GHCND:USC00417388	RAINBOW TX US	197.5	32.26667	-97.7	19940703	9999	9999	0	0	0
GHCND:USC00417388	RAINBOW TX US	197.5	32.26667	-97.7	19940704	9999	9999	0	0	0
GHCND:USC00417388	RAINBOW TX US	197.5	32.26667	-97.7	19940705	9999	9999	0	0	0
GHCND:USC00417388	RAINBOW TX US	197.5	32.26667	-97.7	19940706	9999	9999	224	0	0
GHCND:USC00417388	RAINBOW TX US	197.5	32.26667	-97.7	19940707	9999	9999	183	0	0
GHCND:USC00417388	RAINBOW TX US	197.5	32.26667	-97.7	19940708	9999	9999	0	0	0
GHCND:USC00417388	RAINBOW TX US	197.5	32.26667	-97.7	19940709	9999	9999	0	0	0
GHCND:USC00417388	RAINBOW TX US	197.5	32.26667	-97.7	19940710	9999	9999	13	0	0
GHCND:USC00417388	RAINBOW TX US	197.5	32.26667	-97.7	19940711	9999	9999	0	0	0
GHCND:USC00417388	RAINBOW TX US	197.5	32.26667	-97.7	19940712	9999	9999	0	0	0
GHCND:USC00417388	RAINBOW TX US	197.5	32.26667	-97.7	19940713	9999	9999	18	0	0
GHCND:USC00417388	RAINBOW TX US	197.5	32.26667	-97.7	19940714	9999	9999	0	0	0
GHCND:USC00417388	RAINBOW TX US	197.5	32.26667	-97.7	19940715	9999	9999	51	0	0
GHCND:USC00417388	RAINBOW TX US	197.5	32.26667	-97.7	19940716	9999	9999	0	0	0
GHCND:USC00417388	RAINBOW TX US	197.5	32.26667	-97.7	19940717	9999	9999	0	0	0
GHCND:USC00417388	RAINBOW TX US	197.5	32.26667	-97.7	19940718	9999	9999	0	0	0
GHCND:USC00417388	RAINBOW TX US	197.5	32.26667	-97.7	19940719	9999	9999	0	0	0
GHCND:USC00417388	RAINBOW TX US	197.5	32.26667	-97.7	19940720	9999	9999	0	0	0
GHCND:USC00417388	RAINBOW TX US	197.5	32.26667	-97.7	19940721	9999	9999	0	0	0
GHCND:USC00417388	RAINBOW TX US	197.5	32.26667	-97.7	19940722	9999	9999	0	0	0
GHCND:USC00417388	RAINBOW TX US	197.5	32.26667	-97.7	19940723	9999	9999	0	0	0
GHCND:USC00417388	RAINBOW TX US	197.5	32.26667	-97.7	19940724	9999	9999	0	0	0
GHCND:USC00417388	RAINBOW TX US	197.5	32.26667	-97.7	19940725	9999	9999	0	0	0
GHCND:USC00417388	RAINBOW TX US	197.5	32.26667	-97.7	19940726	9999	9999	0	0	0
GHCND:USC00417388	RAINBOW TX US	197.5	32.26667	-97.7	19940727	9999	9999	0	0	0
GHCND:USC00417388	RAINBOW TX US	197.5	32.26667	-97.7	19940728	9999	9999	0	0	0
GHCND:USC00417388	RAINBOW TX US	197.5	32.26667	-97.7	19940729	9999	9999	0	0	0
GHCND:USC00417388	RAINBOW TX US	197.5	32.26667	-97.7	19940730	9999	9999	0	0	0
GHCND:USC00417388	RAINBOW TX US	197.5	32.26667	-97.7	19940731	9999	9999	0	0	0
GHCND:USC00417388	RAINBOW TX US	197.5	32.26667	-97.7	19940801	9999	9999	0	0	0
GHCND:USC00417388	RAINBOW TX US	197.5	32.26667	-97.7	19940802	9999	9999	0	0	0
GHCND:USC00417388	RAINBOW TX US	197.5	32.26667	-97.7	19940803	9999	9999	0	0	0
GHCND:USC00417388	RAINBOW TX US	197.5	32.26667	-97.7	19940804	9999	9999	0	0	0

STATION	STATION_NAME	ELEVATION	LATITUDE	LONGITUDE	DATE	DAPR	MDPR	PRCP	SNOW	SNWD	
GHCND:USC00417388	RAINBOW TX US	197.5	32.26667	-97.7	19940805	9999	9999	0	0	0	
GHCND:USC00417388	RAINBOW TX US	197.5	32.26667	-97.7	19940806	9999	9999	0	0	0	
GHCND:USC00417388	RAINBOW TX US	197.5	32.26667	-97.7	19940807	9999	9999	0	0	0	
GHCND:USC00417388	RAINBOW TX US	197.5	32.26667	-97.7	19940808	9999	9999	0	0	0	
GHCND:USC00417388	RAINBOW TX US	197.5	32.26667	-97.7	19940809	9999	9999	0	0	0	
GHCND:USC00417388	RAINBOW TX US	197.5	32.26667	-97.7	19940810	9999	9999	0	0	0	
GHCND:USC00417388	RAINBOW TX US	197.5	32.26667	-97.7	19940811	9999	9999	0	0	0	
GHCND:USC00417388	RAINBOW TX US	197.5	32.26667	-97.7	19940812	9999	9999	0	0	0	
GHCND:USC00417388	RAINBOW TX US	197.5	32.26667	-97.7	19940813	9999	9999	0	0	0	
GHCND:USC00417388	RAINBOW TX US	197.5	32.26667	-97.7	19940814	9999	9999	0	0	0	
GHCND:USC00417388	RAINBOW TX US	197.5	32.26667	-97.7	19940815	9999	9999	0	0	0	
GHCND:USC00417388	RAINBOW TX US	197.5	32.26667	-97.7	19940816	9999	9999	0	0	0	
GHCND:USC00417388	RAINBOW TX US	197.5	32.26667	-97.7	19940817	9999	9999	0	0	0	
GHCND:USC00417388	RAINBOW TX US	197.5	32.26667	-97.7	19940818	9999	9999	191	0	0	
GHCND:USC00417388	RAINBOW TX US	197.5	32.26667	-97.7	19940819	9999	9999	0	0	0	
GHCND:USC00417388	RAINBOW TX US	197.5	32.26667	-97.7	19940820	9999	9999	0	0	0	
GHCND:USC00417388	RAINBOW TX US	197.5	32.26667	-97.7	19940821	9999	9999	203	0	0	
GHCND:USC00417388	RAINBOW TX US	197.5	32.26667	-97.7	19940822	9999	9999	0	0	0	
GHCND:USC00417388	RAINBOW TX US	197.5	32.26667	-97.7	19940823	9999	9999	0	0	0	
GHCND:USC00417388	RAINBOW TX US	197.5	32.26667	-97.7	19940824	9999	9999	0	0	0	
GHCND:USC00417388	RAINBOW TX US	197.5	32.26667	-97.7	19940825	9999	9999	0	0	0	
GHCND:USC00417388	RAINBOW TX US	197.5	32.26667	-97.7	19940826	9999	9999	0	0	0	
GHCND:USC00417388	RAINBOW TX US	197.5	32.26667	-97.7	19940827	9999	9999	0	0	0	
GHCND:USC00417388	RAINBOW TX US	197.5	32.26667	-97.7	19940828	9999	9999	0	0	0	
GHCND:USC00417388	RAINBOW TX US	197.5	32.26667	-97.7	19940829	9999	9999	0	0	0	
GHCND:USC00417388	RAINBOW TX US	197.5	32.26667	-97.7	19940830	9999	9999	0	0	0	
GHCND:USC00417388	RAINBOW TX US	197.5	32.26667	-97.7	19940831	9999	9999	0	0	0	
GHCND:USC00417388	RAINBOW TX US	197.5	32.26667	-97.7	19940901	9999	9999	513	0	0	
GHCND:USC00417388	RAINBOW TX US	197.5	32.26667	-97.7	19940902	9999	9999	58	0	0	
GHCND:USC00417388	RAINBOW TX US	197.5	32.26667	-97.7	19940903	9999	9999	48	0	0	
GHCND:USC00417388	RAINBOW TX US	197.5	32.26667	-97.7	19940904	9999	9999	0	0	0	
GHCND:USC00417388	RAINBOW TX US	197.5	32.26667	-97.7	19940905	9999	9999	0	0	0	
GHCND:USC00417388	RAINBOW TX US	197.5	32.26667	-97.7	19940906	9999	9999	0	0	0	
GHCND:USC00417388	RAINBOW TX US	197.5	32.26667	-97.7	19940907	9999	9999	13	0	0	
GHCND:USC00417388	RAINBOW TX US	197.5	32.26667	-97.7	19940908	9999	9999	58	0	0	
GHCND:USC00417388	RAINBOW TX US	197.5	32.26667	-97.7	19940909	9999	9999	157	0	0	
GHCND:USC00417388	RAINBOW TX US	197.5	32.26667	-97.7	19940910	9999	9999	157	0	0	
GHCND:USC00417388	RAINBOW TX US	197.5	32.26667	-97.7	19940911	9999	9999	0	0	0	
GHCND:USC00417388	RAINBOW TX US	197.5	32.26667	-97.7	19940912	9999	9999	0	0	0	
GHCND:USC00417388	RAINBOW TX US	197.5	32.26667	-97.7	19940913	9999	9999	0	0	0	
GHCND:USC00417388	RAINBOW TX US	197.5	32.26667	-97.7	19940914	9999	9999	0	0	0	

STATION	STATION_NAME	ELEVATION	LATITUDE	LONGITUDE	DATE	DAPR	MDPR	PRCP	SNOW	SNWD
GHCND:USC00417388	RAINBOW TX US	197.5	32.26667	-97.7	19940915	9999	9999	145	0	0
GHCND:USC00417388	RAINBOW TX US	197.5	32.26667	-97.7	19940916	9999	9999	0	0	0
GHCND:USC00417388	RAINBOW TX US	197.5	32.26667	-97.7	19940917	9999	9999	0	0	0
GHCND:USC00417388	RAINBOW TX US	197.5	32.26667	-97.7	19940918	9999	9999	0	0	0
GHCND:USC00417388	RAINBOW TX US	197.5	32.26667	-97.7	19940919	9999	9999	0	0	0
GHCND:USC00417388	RAINBOW TX US	197.5	32.26667	-97.7	19940920	9999	9999	0	0	0
GHCND:USC00417388	RAINBOW TX US	197.5	32.26667	-97.7	19940921	9999	9999	0	0	0
GHCND:USC00417388	RAINBOW TX US	197.5	32.26667	-97.7	19940922	9999	9999	0	0	0
GHCND:USC00417388	RAINBOW TX US	197.5	32.26667	-97.7	19940923	9999	9999	51	0	0
GHCND:USC00417388	RAINBOW TX US	197.5	32.26667	-97.7	19940924	9999	9999	0	0	0
GHCND:USC00417388	RAINBOW TX US	197.5	32.26667	-97.7	19940925	9999	9999	0	0	0
GHCND:USC00417388	RAINBOW TX US	197.5	32.26667	-97.7	19940926	9999	9999	0	0	0
GHCND:USC00417388	RAINBOW TX US	197.5	32.26667	-97.7	19940927	9999	9999	0	0	0
GHCND:USC00417388	RAINBOW TX US	197.5	32.26667	-97.7	19940928	9999	9999	0	0	0
GHCND:USC00417388	RAINBOW TX US	197.5	32.26667	-97.7	19940929	9999	9999	0	0	0
GHCND:USC00417388	RAINBOW TX US	197.5	32.26667	-97.7	19940930	9999	9999	0	0	0
GHCND:USC00417388	RAINBOW TX US	197.5	32.26667	-97.7	19941001	9999	9999	0	0	0
GHCND:USC00417388	RAINBOW TX US	197.5	32.26667	-97.7	19941002	9999	9999	0	0	0
GHCND:USC00417388	RAINBOW TX US	197.5	32.26667	-97.7	19941003	9999	9999	0	0	0
GHCND:USC00417388	RAINBOW TX US	197.5	32.26667	-97.7	19941004	9999	9999	165	0	0
GHCND:USC00417388	RAINBOW TX US	197.5	32.26667	-97.7	19941005	9999	9999	0	0	0
GHCND:USC00417388	RAINBOW TX US	197.5	32.26667	-97.7	19941006	9999	9999	0	0	0
GHCND:USC00417388	RAINBOW TX US	197.5	32.26667	-97.7	19941007	9999	9999	0	0	0
GHCND:USC00417388	RAINBOW TX US	197.5	32.26667	-97.7	19941008	9999	9999	76	0	0
GHCND:USC00417388	RAINBOW TX US	197.5	32.26667	-97.7	19941009	9999	9999	0	0	0
GHCND:USC00417388	RAINBOW TX US	197.5	32.26667	-97.7	19941010	9999	9999	0	0	0
GHCND:USC00417388	RAINBOW TX US	197.5	32.26667	-97.7	19941011	9999	9999	0	0	0
GHCND:USC00417388	RAINBOW TX US	197.5	32.26667	-97.7	19941012	9999	9999	0	0	0
GHCND:USC00417388	RAINBOW TX US	197.5	32.26667	-97.7	19941013	9999	9999	0	0	0
GHCND:USC00417388	RAINBOW TX US	197.5	32.26667	-97.7	19941014	9999	9999	0	0	0
GHCND:USC00417388	RAINBOW TX US	197.5	32.26667	-97.7	19941015	9999	9999	64	0	0
GHCND:USC00417388	RAINBOW TX US	197.5	32.26667	-97.7	19941016	9999	9999	5	0	0
GHCND:USC00417388	RAINBOW TX US	197.5	32.26667	-97.7	19941017	9999	9999	0	0	0
GHCND:USC00417388	RAINBOW TX US	197.5	32.26667	-97.7	19941018	9999	9999	99	0	0
GHCND:USC00417388	RAINBOW TX US	197.5	32.26667	-97.7	19941019	9999	9999	157	0	0
GHCND:USC00417388	RAINBOW TX US	197.5	32.26667	-97.7	19941020	9999	9999	0	0	0
GHCND:USC00417388	RAINBOW TX US	197.5	32.26667	-97.7	19941021	9999	9999	584	0	0
GHCND:USC00417388	RAINBOW TX US	197.5	32.26667	-97.7	19941022	9999	9999	0	0	0
GHCND:USC00417388	RAINBOW TX US	197.5	32.26667	-97.7	19941023	9999	9999	0	0	0
GHCND:USC00417388	RAINBOW TX US	197.5	32.26667	-97.7	19941024	9999	9999	0	0	0
GHCND:USC00417388	RAINBOW TX US	197.5	32.26667	-97.7	19941025	9999	9999	91	0	0



STATION	STATION_NAME	ELEVATION	LATITUDE	LONGITUDE	DATE	DAPR	MDPR	PRCP	SNOW	SNWD	
GHCND:USC00417388	RAINBOW TX US	197.5	32.26667	-97.7	19941026	9999	9999	0	0	0	
GHCND:USC00417388	RAINBOW TX US	197.5	32.26667	-97.7	19941027	9999	9999	0	0	0	
GHCND:USC00417388	RAINBOW TX US	197.5	32.26667	-97.7	19941028	9999	9999	0	0	0	
GHCND:USC00417388	RAINBOW TX US	197.5	32.26667	-97.7	19941029	9999	9999	0	0	0	
GHCND:USC00417388	RAINBOW TX US	197.5	32.26667	-97.7	19941030	9999	9999	0	0	0	
GHCND:USC00417388	RAINBOW TX US	197.5	32.26667	-97.7	19941031	9999	9999	0	0	0	
GHCND:USC00417388	RAINBOW TX US	197.5	32.26667	-97.7	19941101	9999	9999	0	0	0	
GHCND:USC00417388	RAINBOW TX US	197.5	32.26667	-97.7	19941102	9999	9999	56	0	0	
GHCND:USC00417388	RAINBOW TX US	197.5	32.26667	-97.7	19941103	9999	9999	0	0	0	
GHCND:USC00417388	RAINBOW TX US	197.5	32.26667	-97.7	19941104	9999	9999	0	0	0	
GHCND:USC00417388	RAINBOW TX US	197.5	32.26667	-97.7	19941105	9999	9999	272	0	0	
GHCND:USC00417388	RAINBOW TX US	197.5	32.26667	-97.7	19941106	9999	9999	0	0	0	
GHCND:USC00417388	RAINBOW TX US	197.5	32.26667	-97.7	19941107	9999	9999	0	0	0	
GHCND:USC00417388	RAINBOW TX US	197.5	32.26667	-97.7	19941108	9999	9999	0	0	0	
GHCND:USC00417388	RAINBOW TX US	197.5	32.26667	-97.7	19941109	9999	9999	0	0	0	
GHCND:USC00417388	RAINBOW TX US	197.5	32.26667	-97.7	19941110	9999	9999	0	0	0	
GHCND:USC00417388	RAINBOW TX US	197.5	32.26667	-97.7	19941111	9999	9999	0	0	0	
GHCND:USC00417388	RAINBOW TX US	197.5	32.26667	-97.7	19941112	9999	9999	0	0	0	
GHCND:USC00417388	RAINBOW TX US	197.5	32.26667	-97.7	19941113	9999	9999	0	0	0	
GHCND:USC00417388	RAINBOW TX US	197.5	32.26667	-97.7	19941114	9999	9999	0	0	0	
GHCND:USC00417388	RAINBOW TX US	197.5	32.26667	-97.7	19941115	9999	9999	152	0	0	
GHCND:USC00417388	RAINBOW TX US	197.5	32.26667	-97.7	19941116	9999	9999	0	0	0	
GHCND:USC00417388	RAINBOW TX US	197.5	32.26667	-97.7	19941117	9999	9999	0	0	0	
GHCND:USC00417388	RAINBOW TX US	197.5	32.26667	-97.7	19941118	9999	9999	0	0	0	
GHCND:USC00417388	RAINBOW TX US	197.5	32.26667	-97.7	19941119	9999	9999	0	0	0	
GHCND:USC00417388	RAINBOW TX US	197.5	32.26667	-97.7	19941120	9999	9999	203	0	0	
GHCND:USC00417388	RAINBOW TX US	197.5	32.26667	-97.7	19941121	9999	9999	0	0	0	
GHCND:USC00417388	RAINBOW TX US	197.5	32.26667	-97.7	19941122	9999	9999	0	0	0	
GHCND:USC00417388	RAINBOW TX US	197.5	32.26667	-97.7	19941123	9999	9999	0	0	0	
GHCND:USC00417388	RAINBOW TX US	197.5	32.26667	-97.7	19941124	9999	9999	58	0	0	
GHCND:USC00417388	RAINBOW TX US	197.5	32.26667	-97.7	19941125	9999	9999	0	0	0	
GHCND:USC00417388	RAINBOW TX US	197.5	32.26667	-97.7	19941126	9999	9999	0	0	0	
GHCND:USC00417388	RAINBOW TX US	197.5	32.26667	-97.7	19941127	9999	9999	0	0	0	
GHCND:USC00417388	RAINBOW TX US	197.5	32.26667	-97.7	19941128	9999	9999	0	0	0	
GHCND:USC00417388	RAINBOW TX US	197.5	32.26667	-97.7	19941129	9999	9999	0	0	0	
GHCND:USC00417388	RAINBOW TX US	197.5	32.26667	-97.7	19941130	9999	9999	0	0	0	
GHCND:USC00417388	RAINBOW TX US	197.5	32.26667	-97.7	19941201	9999	9999	0	0	0	
GHCND:USC00417388	RAINBOW TX US	197.5	32.26667	-97.7	19941202	9999	9999	0	0	0	
GHCND:USC00417388	RAINBOW TX US	197.5	32.26667	-97.7	19941203	9999	9999	0	0	0	
GHCND:USC00417388	RAINBOW TX US	197.5	32.26667	-97.7	19941204	9999	9999	0	0	0	
GHCND:USC00417388	RAINBOW TX US	197.5	32.26667	-97.7	19941205	9999	9999	0	0	0	

STATION	STATION_NAME	ELEVATION	LATITUDE	LONGITUDE	DATE	DAPR	MDPR	PRCP	SNOW	SNWD	
GHCND:USC00417388	RAINBOW TX US	197.5	32.26667	-97.7	19941206	9999	9999	0	0	0	
GHCND:USC00417388	RAINBOW TX US	197.5	32.26667	-97.7	19941207	9999	9999	0	0	0	
GHCND:USC00417388	RAINBOW TX US	197.5	32.26667	-97.7	19941208	9999	9999	56	0	0	
GHCND:USC00417388	RAINBOW TX US	197.5	32.26667	-97.7	19941209	9999	9999	69	0	0	
GHCND:USC00417388	RAINBOW TX US	197.5	32.26667	-97.7	19941210	9999	9999	264	0	0	
GHCND:USC00417388	RAINBOW TX US	197.5	32.26667	-97.7	19941211	9999	9999	0	0	0	
GHCND:USC00417388	RAINBOW TX US	197.5	32.26667	-97.7	19941212	9999	9999	0	0	0	
GHCND:USC00417388	RAINBOW TX US	197.5	32.26667	-97.7	19941213	9999	9999	0	0	0	
GHCND:USC00417388	RAINBOW TX US	197.5	32.26667	-97.7	19941214	9999	9999	20	0	0	
GHCND:USC00417388	RAINBOW TX US	197.5	32.26667	-97.7	19941215	9999	9999	38	0	0	
GHCND:USC00417388	RAINBOW TX US	197.5	32.26667	-97.7	19941216	9999	9999	0	0	0	
GHCND:USC00417388	RAINBOW TX US	197.5	32.26667	-97.7	19941217	9999	9999	0	0	0	
GHCND:USC00417388	RAINBOW TX US	197.5	32.26667	-97.7	19941218	9999	9999	0	0	0	
GHCND:USC00417388	RAINBOW TX US	197.5	32.26667	-97.7	19941219	9999	9999	0	0	0	
GHCND:USC00417388	RAINBOW TX US	197.5	32.26667	-97.7	19941220	9999	9999	0	0	0	
GHCND:USC00417388	RAINBOW TX US	197.5	32.26667	-97.7	19941221	9999	9999	0	0	0	
GHCND:USC00417388	RAINBOW TX US	197.5	32.26667	-97.7	19941222	9999	9999	0	0	0	
GHCND:USC00417388	RAINBOW TX US	197.5	32.26667	-97.7	19941223	9999	9999	0	0	0	
GHCND:USC00417388	RAINBOW TX US	197.5	32.26667	-97.7	19941224	9999	9999	0	0	0	
GHCND:USC00417388	RAINBOW TX US	197.5	32.26667	-97.7	19941225	9999	9999	0	0	0	
GHCND:USC00417388	RAINBOW TX US	197.5	32.26667	-97.7	19941226	9999	9999	0	0	0	
GHCND:USC00417388	RAINBOW TX US	197.5	32.26667	-97.7	19941227	9999	9999	0	0	0	
GHCND:USC00417388	RAINBOW TX US	197.5	32.26667	-97.7	19941228	9999	9999	132	0	0	
GHCND:USC00417388	RAINBOW TX US	197.5	32.26667	-97.7	19941229	9999	9999	89	0	0	
GHCND:USC00417388	RAINBOW TX US	197.5	32.26667	-97.7	19941230	9999	9999	0	0	0	
GHCND:USC00417388	RAINBOW TX US	197.5	32.26667	-97.7	19941231	9999	9999	0	0	0	
GHCND:USC00417388	RAINBOW TX US	197.5	32.26667	-97.7	19950101	9999	9999	51	0	0	
GHCND:USC00417388	RAINBOW TX US	197.5	32.26667	-97.7	19950102	9999	9999	0	0	0	
GHCND:USC00417388	RAINBOW TX US	197.5	32.26667	-97.7	19950103	9999	9999	25	0	0	
GHCND:USC00417388	RAINBOW TX US	197.5	32.26667	-97.7	19950104	9999	9999	0	0	0	
GHCND:USC00417388	RAINBOW TX US	197.5	32.26667	-97.7	19950105	9999	9999	0	0	0	
GHCND:USC00417388	RAINBOW TX US	197.5	32.26667	-97.7	19950106	9999	9999	0	0	0	
GHCND:USC00417388	RAINBOW TX US	197.5	32.26667	-97.7	19950107	9999	9999	0	0	0	
GHCND:USC00417388	RAINBOW TX US	197.5	32.26667	-97.7	19950108	9999	9999	0	0	0	
GHCND:USC00417388	RAINBOW TX US	197.5	32.26667	-97.7	19950109	9999	9999	0	0	0	
GHCND:USC00417388	RAINBOW TX US	197.5	32.26667	-97.7	19950110	9999	9999	0	0	0	
GHCND:USC00417388	RAINBOW TX US	197.5	32.26667	-97.7	19950111	9999	9999	0	0	0	
GHCND:USC00417388	RAINBOW TX US	197.5	32.26667	-97.7	19950112	9999	9999	0	0	0	
GHCND:USC00417388	RAINBOW TX US	197.5	32.26667	-97.7	19950113	9999	9999	0	0	0	
GHCND:USC00417388	RAINBOW TX US	197.5	32.26667	-97.7	19950114	9999	9999	0	0	0	
GHCND:USC00417388	RAINBOW TX US	197.5	32.26667	-97.7	19950115	9999	9999	0	0	0	

STATION	STATION_NAME	ELEVATION	LATITUDE	LONGITUDE	DATE	DAPR	MDPR	PRCP	SNOW	SNWD	
GHCND:USC00417388	RAINBOW TX US	197.5	32.26667	-97.7	19950116	9999	9999	0	0	0	
GHCND:USC00417388	RAINBOW TX US	197.5	32.26667	-97.7	19950117	9999	9999	36	0	0	
GHCND:USC00417388	RAINBOW TX US	197.5	32.26667	-97.7	19950118	9999	9999	89	0	0	
GHCND:USC00417388	RAINBOW TX US	197.5	32.26667	-97.7	19950119	9999	9999	0	0	0	
GHCND:USC00417388	RAINBOW TX US	197.5	32.26667	-97.7	19950120	9999	9999	0	0	0	
GHCND:USC00417388	RAINBOW TX US	197.5	32.26667	-97.7	19950121	9999	9999	0	0	0	
GHCND:USC00417388	RAINBOW TX US	197.5	32.26667	-97.7	19950122	9999	9999	0	0	0	
GHCND:USC00417388	RAINBOW TX US	197.5	32.26667	-97.7	19950123	9999	9999	0	0	0	
GHCND:USC00417388	RAINBOW TX US	197.5	32.26667	-97.7	19950124	9999	9999	0	0	0	
GHCND:USC00417388	RAINBOW TX US	197.5	32.26667	-97.7	19950125	9999	9999	0	0	0	
GHCND:USC00417388	RAINBOW TX US	197.5	32.26667	-97.7	19950126	9999	9999	0	0	0	
GHCND:USC00417388	RAINBOW TX US	197.5	32.26667	-97.7	19950127	9999	9999	0	0	0	
GHCND:USC00417388	RAINBOW TX US	197.5	32.26667	-97.7	19950128	9999	9999	0	0	0	
GHCND:USC00417388	RAINBOW TX US	197.5	32.26667	-97.7	19950129	9999	9999	0	0	0	
GHCND:USC00417388	RAINBOW TX US	197.5	32.26667	-97.7	19950130	9999	9999	0	0	0	
GHCND:USC00417388	RAINBOW TX US	197.5	32.26667	-97.7	19950131	9999	9999	0	0	0	
GHCND:USC00417388	RAINBOW TX US	197.5	32.26667	-97.7	19950201	9999	9999	0	0	0	
GHCND:USC00417388	RAINBOW TX US	197.5	32.26667	-97.7	19950202	9999	9999	0	0	0	
GHCND:USC00417388	RAINBOW TX US	197.5	32.26667	-97.7	19950203	9999	9999	0	0	0	
GHCND:USC00417388	RAINBOW TX US	197.5	32.26667	-97.7	19950204	9999	9999	0	0	0	
GHCND:USC00417388	RAINBOW TX US	197.5	32.26667	-97.7	19950205	9999	9999	0	0	0	
GHCND:USC00417388	RAINBOW TX US	197.5	32.26667	-97.7	19950206	9999	9999	0	0	0	
GHCND:USC00417388	RAINBOW TX US	197.5	32.26667	-97.7	19950207	9999	9999	0	0	0	
GHCND:USC00417388	RAINBOW TX US	197.5	32.26667	-97.7	19950208	9999	9999	0	0	0	
GHCND:USC00417388	RAINBOW TX US	197.5	32.26667	-97.7	19950209	9999	9999	0	0	0	
GHCND:USC00417388	RAINBOW TX US	197.5	32.26667	-97.7	19950210	9999	9999	0	0	0	
GHCND:USC00417388	RAINBOW TX US	197.5	32.26667	-97.7	19950211	9999	9999	0	0	0	
GHCND:USC00417388	RAINBOW TX US	197.5	32.26667	-97.7	19950212	9999	9999	107	0	0	
GHCND:USC00417388	RAINBOW TX US	197.5	32.26667	-97.7	19950213	9999	9999	0	0	0	
GHCND:USC00417388	RAINBOW TX US	197.5	32.26667	-97.7	19950214	9999	9999	13	0	0	
GHCND:USC00417388	RAINBOW TX US	197.5	32.26667	-97.7	19950215	9999	9999	0	0	0	
GHCND:USC00417388	RAINBOW TX US	197.5	32.26667	-97.7	19950216	9999	9999	25	0	0	
GHCND:USC00417388	RAINBOW TX US	197.5	32.26667	-97.7	19950217	9999	9999	0	0	0	
GHCND:USC00417388	RAINBOW TX US	197.5	32.26667	-97.7	19950218	9999	9999	0	0	0	
GHCND:USC00417388	RAINBOW TX US	197.5	32.26667	-97.7	19950219	9999	9999	0	0	0	
GHCND:USC00417388	RAINBOW TX US	197.5	32.26667	-97.7	19950220	9999	9999	0	0	0	
GHCND:USC00417388	RAINBOW TX US	197.5	32.26667	-97.7	19950221	9999	9999	0	0	0	
GHCND:USC00417388	RAINBOW TX US	197.5	32.26667	-97.7	19950222	9999	9999	0	0	0	
GHCND:USC00417388	RAINBOW TX US	197.5	32.26667	-97.7	19950223	9999	9999	0	0	0	
GHCND:USC00417388	RAINBOW TX US	197.5	32.26667	-97.7	19950224	9999	9999	0	0	0	
GHCND:USC00417388	RAINBOW TX US	197.5	32.26667	-97.7	19950225	9999	9999	0	0	0	

STATION	STATION_NAME	ELEVATION	LATITUDE	LONGITUDE	DATE	DAPR	MDPR	PRCP	SNOW	SNWD
GHCND:USC00417388	RAINBOW TX US	197.5	32.26667	-97.7	19950226	9999	9999	64	0	0
GHCND:USC00417388	RAINBOW TX US	197.5	32.26667	-97.7	19950227	9999	9999	0	0	0
GHCND:USC00417388	RAINBOW TX US	197.5	32.26667	-97.7	19950228	9999	9999	0	0	0
GHCND:USC00417388	RAINBOW TX US	197.5	32.26667	-97.7	19950301	9999	9999	0	0	0
GHCND:USC00417388	RAINBOW TX US	197.5	32.26667	-97.7	19950302	9999	9999	0	0	0
GHCND:USC00417388	RAINBOW TX US	197.5	32.26667	-97.7	19950303	9999	9999	0	0	0
GHCND:USC00417388	RAINBOW TX US	197.5	32.26667	-97.7	19950304	9999	9999	0	0	0
GHCND:USC00417388	RAINBOW TX US	197.5	32.26667	-97.7	19950305	9999	9999	0	0	0
GHCND:USC00417388	RAINBOW TX US	197.5	32.26667	-97.7	19950306	9999	9999	0	0	0
GHCND:USC00417388	RAINBOW TX US	197.5	32.26667	-97.7	19950307	9999	9999	119	0	0
GHCND:USC00417388	RAINBOW TX US	197.5	32.26667	-97.7	19950308	9999	9999	0	0	0
GHCND:USC00417388	RAINBOW TX US	197.5	32.26667	-97.7	19950309	9999	9999	0	0	0
GHCND:USC00417388	RAINBOW TX US	197.5	32.26667	-97.7	19950310	9999	9999	0	0	0
GHCND:USC00417388	RAINBOW TX US	197.5	32.26667	-97.7	19950311	9999	9999	0	0	0
GHCND:USC00417388	RAINBOW TX US	197.5	32.26667	-97.7	19950312	9999	9999	0	0	0
GHCND:USC00417388	RAINBOW TX US	197.5	32.26667	-97.7	19950313	9999	9999	414	0	0
GHCND:USC00417388	RAINBOW TX US	197.5	32.26667	-97.7	19950314	9999	9999	71	0	0
GHCND:USC00417388	RAINBOW TX US	197.5	32.26667	-97.7	19950315	9999	9999	81	0	0
GHCND:USC00417388	RAINBOW TX US	197.5	32.26667	-97.7	19950316	9999	9999	18	0	0
GHCND:USC00417388	RAINBOW TX US	197.5	32.26667	-97.7	19950317	9999	9999	0	0	0
GHCND:USC00417388	RAINBOW TX US	197.5	32.26667	-97.7	19950318	9999	9999	0	0	0
GHCND:USC00417388	RAINBOW TX US	197.5	32.26667	-97.7	19950319	9999	9999	0	0	0
GHCND:USC00417388	RAINBOW TX US	197.5	32.26667	-97.7	19950320	9999	9999	0	0	0
GHCND:USC00417388	RAINBOW TX US	197.5	32.26667	-97.7	19950321	9999	9999	0	0	0
GHCND:USC00417388	RAINBOW TX US	197.5	32.26667	-97.7	19950322	9999	9999	0	0	0
GHCND:USC00417388	RAINBOW TX US	197.5	32.26667	-97.7	19950323	9999	9999	0	0	0
GHCND:USC00417388	RAINBOW TX US	197.5	32.26667	-97.7	19950324	9999	9999	0	0	0
GHCND:USC00417388	RAINBOW TX US	197.5	32.26667	-97.7	19950325	9999	9999	0	0	0
GHCND:USC00417388	RAINBOW TX US	197.5	32.26667	-97.7	19950326	9999	9999	229	0	0
GHCND:USC00417388	RAINBOW TX US	197.5	32.26667	-97.7	19950327	9999	9999	0	0	0
GHCND:USC00417388	RAINBOW TX US	197.5	32.26667	-97.7	19950328	9999	9999	0	0	0
GHCND:USC00417388	RAINBOW TX US	197.5	32.26667	-97.7	19950329	9999	9999	124	0	0
GHCND:USC00417388	RAINBOW TX US	197.5	32.26667	-97.7	19950330	9999	9999	0	0	0
GHCND:USC00417388	RAINBOW TX US	197.5	32.26667	-97.7	19950331	9999	9999	0	0	0
GHCND:USC00417388	RAINBOW TX US	197.5	32.26667	-97.7	19950401	9999	9999	0	0	0
GHCND:USC00417388	RAINBOW TX US	197.5	32.26667	-97.7	19950402	9999	9999	0	0	0
GHCND:USC00417388	RAINBOW TX US	197.5	32.26667	-97.7	19950403	9999	9999	0	0	0
GHCND:USC00417388	RAINBOW TX US	197.5	32.26667	-97.7	19950404	9999	9999	124	0	0
GHCND:USC00417388	RAINBOW TX US	197.5	32.26667	-97.7	19950405	9999	9999	102	0	0
GHCND:USC00417388	RAINBOW TX US	197.5	32.26667	-97.7	19950406	9999	9999	0	0	0
GHCND:USC00417388	RAINBOW TX US	197.5	32.26667	-97.7	19950407	9999	9999	0	0	0

STATION	STATION_NAME	ELEVATION	LATITUDE	LONGITUDE	DATE	DAPR	MDPR	PRCP	SNOW	SNWD	
GHCND:USC00417388	RAINBOW TX US	197.5	32.26667	-97.7	19950408	9999	9999	0	0	0	
GHCND:USC00417388	RAINBOW TX US	197.5	32.26667	-97.7	19950409	9999	9999	0	0	0	
GHCND:USC00417388	RAINBOW TX US	197.5	32.26667	-97.7	19950410	9999	9999	0	0	0	
GHCND:USC00417388	RAINBOW TX US	197.5	32.26667	-97.7	19950411	9999	9999	76	0	0	
GHCND:USC00417388	RAINBOW TX US	197.5	32.26667	-97.7	19950412	9999	9999	0	0	0	
GHCND:USC00417388	RAINBOW TX US	197.5	32.26667	-97.7	19950413	9999	9999	0	0	0	
GHCND:USC00417388	RAINBOW TX US	197.5	32.26667	-97.7	19950414	9999	9999	0	0	0	
GHCND:USC00417388	RAINBOW TX US	197.5	32.26667	-97.7	19950415	9999	9999	0	0	0	
GHCND:USC00417388	RAINBOW TX US	197.5	32.26667	-97.7	19950416	9999	9999	0	0	0	
GHCND:USC00417388	RAINBOW TX US	197.5	32.26667	-97.7	19950417	9999	9999	13	0	0	
GHCND:USC00417388	RAINBOW TX US	197.5	32.26667	-97.7	19950418	9999	9999	84	0	0	
GHCND:USC00417388	RAINBOW TX US	197.5	32.26667	-97.7	19950419	9999	9999	0	0	0	
GHCND:USC00417388	RAINBOW TX US	197.5	32.26667	-97.7	19950420	9999	9999	178	0	0	
GHCND:USC00417388	RAINBOW TX US	197.5	32.26667	-97.7	19950421	9999	9999	0	0	0	
GHCND:USC00417388	RAINBOW TX US	197.5	32.26667	-97.7	19950422	9999	9999	0	0	0	
GHCND:USC00417388	RAINBOW TX US	197.5	32.26667	-97.7	19950423	9999	9999	0	0	0	
GHCND:USC00417388	RAINBOW TX US	197.5	32.26667	-97.7	19950424	9999	9999	0	0	0	
GHCND:USC00417388	RAINBOW TX US	197.5	32.26667	-97.7	19950425	9999	9999	0	0	0	
GHCND:USC00417388	RAINBOW TX US	197.5	32.26667	-97.7	19950426	9999	9999	0	0	0	
GHCND:USC00417388	RAINBOW TX US	197.5	32.26667	-97.7	19950427	9999	9999	33	0	0	
GHCND:USC00417388	RAINBOW TX US	197.5	32.26667	-97.7	19950428	9999	9999	0	0	0	
GHCND:USC00417388	RAINBOW TX US	197.5	32.26667	-97.7	19950429	9999	9999	38	0	0	
GHCND:USC00417388	RAINBOW TX US	197.5	32.26667	-97.7	19950430	9999	9999	0	0	0	
GHCND:USC00417388	RAINBOW TX US	197.5	32.26667	-97.7	19950501	9999	9999	0	0	0	
GHCND:USC00417388	RAINBOW TX US	197.5	32.26667	-97.7	19950502	9999	9999	0	0	0	
GHCND:USC00417388	RAINBOW TX US	197.5	32.26667	-97.7	19950503	9999	9999	86	0	0	
GHCND:USC00417388	RAINBOW TX US	197.5	32.26667	-97.7	19950504	9999	9999	0	0	0	
GHCND:USC00417388	RAINBOW TX US	197.5	32.26667	-97.7	19950505	9999	9999	0	0	0	
GHCND:USC00417388	RAINBOW TX US	197.5	32.26667	-97.7	19950506	9999	9999	305	0	0	
GHCND:USC00417388	RAINBOW TX US	197.5	32.26667	-97.7	19950507	9999	9999	0	0	0	
GHCND:USC00417388	RAINBOW TX US	197.5	32.26667	-97.7	19950508	9999	9999	432	0	0	
GHCND:USC00417388	RAINBOW TX US	197.5	32.26667	-97.7	19950509	9999	9999	0	0	0	
GHCND:USC00417388	RAINBOW TX US	197.5	32.26667	-97.7	19950510	9999	9999	0	0	0	
GHCND:USC00417388	RAINBOW TX US	197.5	32.26667	-97.7	19950511	9999	9999	0	0	0	
GHCND:USC00417388	RAINBOW TX US	197.5	32.26667	-97.7	19950512	9999	9999	0	0	0	
GHCND:USC00417388	RAINBOW TX US	197.5	32.26667	-97.7	19950513	9999	9999	0	0	0	
GHCND:USC00417388	RAINBOW TX US	197.5	32.26667	-97.7	19950514	9999	9999	0	0	0	
GHCND:USC00417388	RAINBOW TX US	197.5	32.26667	-97.7	19950515	9999	9999	0	0	0	
GHCND:USC00417388	RAINBOW TX US	197.5	32.26667	-97.7	19950516	9999	9999	0	0	0	
GHCND:USC00417388	RAINBOW TX US	197.5	32.26667	-97.7	19950517	9999	9999	0	0	0	
GHCND:USC00417388	RAINBOW TX US	197.5	32.26667	-97.7	19950518	9999	9999	0	0	0	

STATION	STATION_NAME	ELEVATION	LATITUDE	LONGITUDE	DATE	DAPR	MDPR	PRCP	SNOW	SNWD
GHCND:USC00417388	RAINBOW TX US	197.5	32.26667	-97.7	19950519	9999	9999	0	0	0
GHCND:USC00417388	RAINBOW TX US	197.5	32.26667	-97.7	19950520	9999	9999	0	0	0
GHCND:USC00417388	RAINBOW TX US	197.5	32.26667	-97.7	19950521	9999	9999	0	0	0
GHCND:USC00417388	RAINBOW TX US	197.5	32.26667	-97.7	19950522	9999	9999	0	0	0
GHCND:USC00417388	RAINBOW TX US	197.5	32.26667	-97.7	19950523	9999	9999	0	0	0
GHCND:USC00417388	RAINBOW TX US	197.5	32.26667	-97.7	19950524	9999	9999	109	0	0
GHCND:USC00417388	RAINBOW TX US	197.5	32.26667	-97.7	19950525	9999	9999	64	0	0
GHCND:USC00417388	RAINBOW TX US	197.5	32.26667	-97.7	19950526	9999	9999	0	0	0
GHCND:USC00417388	RAINBOW TX US	197.5	32.26667	-97.7	19950527	9999	9999	0	0	0
GHCND:USC00417388	RAINBOW TX US	197.5	32.26667	-97.7	19950528	9999	9999	0	0	0
GHCND:USC00417388	RAINBOW TX US	197.5	32.26667	-97.7	19950529	9999	9999	0	0	0
GHCND:USC00417388	RAINBOW TX US	197.5	32.26667	-97.7	19950530	9999	9999	305	0	0
GHCND:USC00417388	RAINBOW TX US	197.5	32.26667	-97.7	19950531	9999	9999	0	0	0
GHCND:USC00417388	RAINBOW TX US	197.5	32.26667	-97.7	19950601	9999	9999	406	0	0
GHCND:USC00417388	RAINBOW TX US	197.5	32.26667	-97.7	19950602	9999	9999	0	0	0
GHCND:USC00417388	RAINBOW TX US	197.5	32.26667	-97.7	19950603	9999	9999	0	0	0
GHCND:USC00417388	RAINBOW TX US	197.5	32.26667	-97.7	19950604	9999	9999	0	0	0
GHCND:USC00417388	RAINBOW TX US	197.5	32.26667	-97.7	19950605	9999	9999	0	0	0
GHCND:USC00417388	RAINBOW TX US	197.5	32.26667	-97.7	19950606	9999	9999	152	0	0
GHCND:USC00417388	RAINBOW TX US	197.5	32.26667	-97.7	19950607	9999	9999	0	0	0
GHCND:USC00417388	RAINBOW TX US	197.5	32.26667	-97.7	19950608	9999	9999	0	0	0
GHCND:USC00417388	RAINBOW TX US	197.5	32.26667	-97.7	19950609	9999	9999	0	0	0
GHCND:USC00417388	RAINBOW TX US	197.5	32.26667	-97.7	19950610	9999	9999	0	0	0
GHCND:USC00417388	RAINBOW TX US	197.5	32.26667	-97.7	19950611	9999	9999	470	0	0
GHCND:USC00417388	RAINBOW TX US	197.5	32.26667	-97.7	19950612	9999	9999	0	0	0
GHCND:USC00417388	RAINBOW TX US	197.5	32.26667	-97.7	19950613	9999	9999	0	0	0
GHCND:USC00417388	RAINBOW TX US	197.5	32.26667	-97.7	19950614	9999	9999	0	0	0
GHCND:USC00417388	RAINBOW TX US	197.5	32.26667	-97.7	19950615	9999	9999	0	0	0
GHCND:USC00417388	RAINBOW TX US	197.5	32.26667	-97.7	19950616	9999	9999	0	0	0
GHCND:USC00417388	RAINBOW TX US	197.5	32.26667	-97.7	19950617	9999	9999	0	0	0
GHCND:USC00417388	RAINBOW TX US	197.5	32.26667	-97.7	19950618	9999	9999	0	0	0
GHCND:USC00417388	RAINBOW TX US	197.5	32.26667	-97.7	19950619	9999	9999	0	0	0
GHCND:USC00417388	RAINBOW TX US	197.5	32.26667	-97.7	19950620	9999	9999	0	0	0
GHCND:USC00417388	RAINBOW TX US	197.5	32.26667	-97.7	19950621	9999	9999	0	0	0
GHCND:USC00417388	RAINBOW TX US	197.5	32.26667	-97.7	19950622	9999	9999	0	0	0
GHCND:USC00417388	RAINBOW TX US	197.5	32.26667	-97.7	19950623	9999	9999	0	0	0
GHCND:USC00417388	RAINBOW TX US	197.5	32.26667	-97.7	19950624	9999	9999	0	0	0
GHCND:USC00417388	RAINBOW TX US	197.5	32.26667	-97.7	19950625	9999	9999	0	0	0
GHCND:USC00417388	RAINBOW TX US	197.5	32.26667	-97.7	19950626	9999	9999	0	0	0
GHCND:USC00417388	RAINBOW TX US	197.5	32.26667	-97.7	19950627	9999	9999	0	0	0
GHCND:USC00417388	RAINBOW TX US	197.5	32.26667	-97.7	19950628	9999	9999	124	0	0

STATION	STATION_NAME	ELEVATION	LATITUDE	LONGITUDE	DATE	DAPR	MDPR	PRCP	SNOW	SNWD
GHCND:USC00417388	RAINBOW TX US	197.5	32.26667	-97.7	19950629	9999	9999	0	0	0
GHCND:USC00417388	RAINBOW TX US	197.5	32.26667	-97.7	19950630	9999	9999	0	0	0
GHCND:USC00417388	RAINBOW TX US	197.5	32.26667	-97.7	19950701	9999	9999	0	0	0
GHCND:USC00417388	RAINBOW TX US	197.5	32.26667	-97.7	19950702	9999	9999	0	0	0
GHCND:USC00417388	RAINBOW TX US	197.5	32.26667	-97.7	19950703	9999	9999	25	0	0
GHCND:USC00417388	RAINBOW TX US	197.5	32.26667	-97.7	19950704	9999	9999	0	0	0
GHCND:USC00417388	RAINBOW TX US	197.5	32.26667	-97.7	19950705	9999	9999	38	0	0
GHCND:USC00417388	RAINBOW TX US	197.5	32.26667	-97.7	19950706	9999	9999	109	0	0
GHCND:USC00417388	RAINBOW TX US	197.5	32.26667	-97.7	19950707	9999	9999	0	0	0
GHCND:USC00417388	RAINBOW TX US	197.5	32.26667	-97.7	19950708	9999	9999	0	0	0
GHCND:USC00417388	RAINBOW TX US	197.5	32.26667	-97.7	19950709	9999	9999	0	0	0
GHCND:USC00417388	RAINBOW TX US	197.5	32.26667	-97.7	19950710	9999	9999	0	0	0
GHCND:USC00417388	RAINBOW TX US	197.5	32.26667	-97.7	19950711	9999	9999	0	0	0
GHCND:USC00417388	RAINBOW TX US	197.5	32.26667	-97.7	19950712	9999	9999	0	0	0
GHCND:USC00417388	RAINBOW TX US	197.5	32.26667	-97.7	19950713	9999	9999	0	0	0
GHCND:USC00417388	RAINBOW TX US	197.5	32.26667	-97.7	19950714	9999	9999	0	0	0
GHCND:USC00417388	RAINBOW TX US	197.5	32.26667	-97.7	19950715	9999	9999	0	0	0
GHCND:USC00417388	RAINBOW TX US	197.5	32.26667	-97.7	19950716	9999	9999	0	0	0
GHCND:USC00417388	RAINBOW TX US	197.5	32.26667	-97.7	19950717	9999	9999	0	0	0
GHCND:USC00417388	RAINBOW TX US	197.5	32.26667	-97.7	19950718	9999	9999	0	0	0
GHCND:USC00417388	RAINBOW TX US	197.5	32.26667	-97.7	19950719	9999	9999	0	0	0
GHCND:USC00417388	RAINBOW TX US	197.5	32.26667	-97.7	19950720	9999	9999	0	0	0
GHCND:USC00417388	RAINBOW TX US	197.5	32.26667	-97.7	19950721	9999	9999	0	0	0
GHCND:USC00417388	RAINBOW TX US	197.5	32.26667	-97.7	19950722	9999	9999	0	0	0
GHCND:USC00417388	RAINBOW TX US	197.5	32.26667	-97.7	19950723	9999	9999	76	0	0
GHCND:USC00417388	RAINBOW TX US	197.5	32.26667	-97.7	19950724	9999	9999	0	0	0
GHCND:USC00417388	RAINBOW TX US	197.5	32.26667	-97.7	19950725	9999	9999	33	0	0
GHCND:USC00417388	RAINBOW TX US	197.5	32.26667	-97.7	19950726	9999	9999	0	0	0
GHCND:USC00417388	RAINBOW TX US	197.5	32.26667	-97.7	19950727	9999	9999	0	0	0
GHCND:USC00417388	RAINBOW TX US	197.5	32.26667	-97.7	19950728	9999	9999	0	0	0
GHCND:USC00417388	RAINBOW TX US	197.5	32.26667	-97.7	19950729	9999	9999	0	0	0
GHCND:USC00417388	RAINBOW TX US	197.5	32.26667	-97.7	19950730	9999	9999	0	0	0
GHCND:USC00417388	RAINBOW TX US	197.5	32.26667	-97.7	19950731	9999	9999	81	0	0
GHCND:USC00417388	RAINBOW TX US	197.5	32.26667	-97.7	19950801	9999	9999	1346	0	0
GHCND:USC00417388	RAINBOW TX US	197.5	32.26667	-97.7	19950802	9999	9999	89	0	0
GHCND:USC00417388	RAINBOW TX US	197.5	32.26667	-97.7	19950803	9999	9999	343	0	0
GHCND:USC00417388	RAINBOW TX US	197.5	32.26667	-97.7	19950804	9999	9999	41	0	0
GHCND:USC00417388	RAINBOW TX US	197.5	32.26667	-97.7	19950805	9999	9999	0	0	0
GHCND:USC00417388	RAINBOW TX US	197.5	32.26667	-97.7	19950806	9999	9999	5	0	0
GHCND:USC00417388	RAINBOW TX US	197.5	32.26667	-97.7	19950807	9999	9999	0	0	0
GHCND:USC00417388	RAINBOW TX US	197.5	32.26667	-97.7	19950808	9999	9999	0	0	0

STATION	STATION_NAME	ELEVATION	LATITUDE	LONGITUDE	DATE	DAPR	MDPR	PRCP	SNOW	SNWD
GHCND:USC00417388	RAINBOW TX US	197.5	32.26667	-97.7	19950809	9999	9999	0	0	0
GHCND:USC00417388	RAINBOW TX US	197.5	32.26667	-97.7	19950810	9999	9999	0	0	0
GHCND:USC00417388	RAINBOW TX US	197.5	32.26667	-97.7	19950811	9999	9999	0	0	0
GHCND:USC00417388	RAINBOW TX US	197.5	32.26667	-97.7	19950812	9999	9999	0	0	0
GHCND:USC00417388	RAINBOW TX US	197.5	32.26667	-97.7	19950813	9999	9999	0	0	0
GHCND:USC00417388	RAINBOW TX US	197.5	32.26667	-97.7	19950814	9999	9999	0	0	0
GHCND:USC00417388	RAINBOW TX US	197.5	32.26667	-97.7	19950815	9999	9999	0	0	0
GHCND:USC00417388	RAINBOW TX US	197.5	32.26667	-97.7	19950816	9999	9999	0	0	0
GHCND:USC00417388	RAINBOW TX US	197.5	32.26667	-97.7	19950817	9999	9999	0	0	0
GHCND:USC00417388	RAINBOW TX US	197.5	32.26667	-97.7	19950818	9999	9999	0	0	0
GHCND:USC00417388	RAINBOW TX US	197.5	32.26667	-97.7	19950819	9999	9999	0	0	0
GHCND:USC00417388	RAINBOW TX US	197.5	32.26667	-97.7	19950820	9999	9999	38	0	0
GHCND:USC00417388	RAINBOW TX US	197.5	32.26667	-97.7	19950821	9999	9999	0	0	0
GHCND:USC00417388	RAINBOW TX US	197.5	32.26667	-97.7	19950822	9999	9999	0	0	0
GHCND:USC00417388	RAINBOW TX US	197.5	32.26667	-97.7	19950823	9999	9999	0	0	0
GHCND:USC00417388	RAINBOW TX US	197.5	32.26667	-97.7	19950824	9999	9999	0	0	0
GHCND:USC00417388	RAINBOW TX US	197.5	32.26667	-97.7	19950825	9999	9999	0	0	0
GHCND:USC00417388	RAINBOW TX US	197.5	32.26667	-97.7	19950826	9999	9999	0	0	0
GHCND:USC00417388	RAINBOW TX US	197.5	32.26667	-97.7	19950827	9999	9999	0	0	0
GHCND:USC00417388	RAINBOW TX US	197.5	32.26667	-97.7	19950828	9999	9999	0	0	0
GHCND:USC00417388	RAINBOW TX US	197.5	32.26667	-97.7	19950829	9999	9999	0	0	0
GHCND:USC00417388	RAINBOW TX US	197.5	32.26667	-97.7	19950830	9999	9999	0	0	0
GHCND:USC00417388	RAINBOW TX US	197.5	32.26667	-97.7	19950831	9999	9999	122	0	0
GHCND:USC00417388	RAINBOW TX US	197.5	32.26667	-97.7	19950901	9999	9999	0	0	0
GHCND:USC00417388	RAINBOW TX US	197.5	32.26667	-97.7	19950902	9999	9999	0	0	0
GHCND:USC00417388	RAINBOW TX US	197.5	32.26667	-97.7	19950903	9999	9999	0	0	0
GHCND:USC00417388	RAINBOW TX US	197.5	32.26667	-97.7	19950904	9999	9999	0	0	0
GHCND:USC00417388	RAINBOW TX US	197.5	32.26667	-97.7	19950905	9999	9999	0	0	0
GHCND:USC00417388	RAINBOW TX US	197.5	32.26667	-97.7	19950906	9999	9999	0	0	0
GHCND:USC00417388	RAINBOW TX US	197.5	32.26667	-97.7	19950907	9999	9999	0	0	0
GHCND:USC00417388	RAINBOW TX US	197.5	32.26667	-97.7	19950908	9999	9999	0	0	0
GHCND:USC00417388	RAINBOW TX US	197.5	32.26667	-97.7	19950909	9999	9999	0	0	0
GHCND:USC00417388	RAINBOW TX US	197.5	32.26667	-97.7	19950910	9999	9999	0	0	0
GHCND:USC00417388	RAINBOW TX US	197.5	32.26667	-97.7	19950911	9999	9999	0	0	0
GHCND:USC00417388	RAINBOW TX US	197.5	32.26667	-97.7	19950912	9999	9999	0	0	0
GHCND:USC00417388	RAINBOW TX US	197.5	32.26667	-97.7	19950913	9999	9999	163	0	0
GHCND:USC00417388	RAINBOW TX US	197.5	32.26667	-97.7	19950914	9999	9999	5	0	0
GHCND:USC00417388	RAINBOW TX US	197.5	32.26667	-97.7	19950915	9999	9999	25	0	0
GHCND:USC00417388	RAINBOW TX US	197.5	32.26667	-97.7	19950916	9999	9999	0	0	0
GHCND:USC00417388	RAINBOW TX US	197.5	32.26667	-97.7	19950917	9999	9999	0	0	0
GHCND:USC00417388	RAINBOW TX US	197.5	32.26667	-97.7	19950918	9999	9999	152	0	0



STATION	STATION_NAME	ELEVATION	LATITUDE	LONGITUDE	DATE	DAPR	MDPR	PRCP	SNOW	SNWD
GHCND:USC00417388	RAINBOW TX US	197.5	32.26667	-97.7	19950919	9999	9999	160	0	0
GHCND:USC00417388	RAINBOW TX US	197.5	32.26667	-97.7	19950920	9999	9999	13	0	0
GHCND:USC00417388	RAINBOW TX US	197.5	32.26667	-97.7	19950921	9999	9999	0	0	0
GHCND:USC00417388	RAINBOW TX US	197.5	32.26667	-97.7	19950922	9999	9999	191	0	0
GHCND:USC00417388	RAINBOW TX US	197.5	32.26667	-97.7	19950923	9999	9999	0	0	0
GHCND:USC00417388	RAINBOW TX US	197.5	32.26667	-97.7	19950924	9999	9999	0	0	0
GHCND:USC00417388	RAINBOW TX US	197.5	32.26667	-97.7	19950925	9999	9999	0	0	0
GHCND:USC00417388	RAINBOW TX US	197.5	32.26667	-97.7	19950926	9999	9999	0	0	0
GHCND:USC00417388	RAINBOW TX US	197.5	32.26667	-97.7	19950927	9999	9999	0	0	0
GHCND:USC00417388	RAINBOW TX US	197.5	32.26667	-97.7	19950928	9999	9999	0	0	0
GHCND:USC00417388	RAINBOW TX US	197.5	32.26667	-97.7	19950929	9999	9999	0	0	0
GHCND:USC00417388	RAINBOW TX US	197.5	32.26667	-97.7	19950930	9999	9999	0	0	0
GHCND:USC00417388	RAINBOW TX US	197.5	32.26667	-97.7	19951001	9999	9999	0	0	0
GHCND:USC00417388	RAINBOW TX US	197.5	32.26667	-97.7	19951002	9999	9999	0	0	0
GHCND:USC00417388	RAINBOW TX US	197.5	32.26667	-97.7	19951003	9999	9999	51	0	0
GHCND:USC00417388	RAINBOW TX US	197.5	32.26667	-97.7	19951004	9999	9999	0	0	0
GHCND:USC00417388	RAINBOW TX US	197.5	32.26667	-97.7	19951005	9999	9999	0	0	0
GHCND:USC00417388	RAINBOW TX US	197.5	32.26667	-97.7	19951006	9999	9999	0	0	0
GHCND:USC00417388	RAINBOW TX US	197.5	32.26667	-97.7	19951007	9999	9999	0	0	0
GHCND:USC00417388	RAINBOW TX US	197.5	32.26667	-97.7	19951008	9999	9999	0	0	0
GHCND:USC00417388	RAINBOW TX US	197.5	32.26667	-97.7	19951009	9999	9999	0	0	0
GHCND:USC00417388	RAINBOW TX US	197.5	32.26667	-97.7	19951010	9999	9999	0	0	0
GHCND:USC00417388	RAINBOW TX US	197.5	32.26667	-97.7	19951011	9999	9999	0	0	0
GHCND:USC00417388	RAINBOW TX US	197.5	32.26667	-97.7	19951012	9999	9999	0	0	0
GHCND:USC00417388	RAINBOW TX US	197.5	32.26667	-97.7	19951013	9999	9999	0	0	0
GHCND:USC00417388	RAINBOW TX US	197.5	32.26667	-97.7	19951014	9999	9999	0	0	0
GHCND:USC00417388	RAINBOW TX US	197.5	32.26667	-97.7	19951015	9999	9999	0	0	0
GHCND:USC00417388	RAINBOW TX US	197.5	32.26667	-97.7	19951016	9999	9999	0	0	0
GHCND:USC00417388	RAINBOW TX US	197.5	32.26667	-97.7	19951017	9999	9999	0	0	0
GHCND:USC00417388	RAINBOW TX US	197.5	32.26667	-97.7	19951018	9999	9999	0	0	0
GHCND:USC00417388	RAINBOW TX US	197.5	32.26667	-97.7	19951019	9999	9999	0	0	0
GHCND:USC00417388	RAINBOW TX US	197.5	32.26667	-97.7	19951020	9999	9999	0	0	0
GHCND:USC00417388	RAINBOW TX US	197.5	32.26667	-97.7	19951021	9999	9999	0	0	0
GHCND:USC00417388	RAINBOW TX US	197.5	32.26667	-97.7	19951022	9999	9999	0	0	0
GHCND:USC00417388	RAINBOW TX US	197.5	32.26667	-97.7	19951023	9999	9999	0	0	0
GHCND:USC00417388	RAINBOW TX US	197.5	32.26667	-97.7	19951024	9999	9999	0	0	0
GHCND:USC00417388	RAINBOW TX US	197.5	32.26667	-97.7	19951025	9999	9999	0	0	0
GHCND:USC00417388	RAINBOW TX US	197.5	32.26667	-97.7	19951026	9999	9999	0	0	0
GHCND:USC00417388	RAINBOW TX US	197.5	32.26667	-97.7	19951027	9999	9999	0	0	0
GHCND:USC00417388	RAINBOW TX US	197.5	32.26667	-97.7	19951028	9999	9999	0	0	0
GHCND:USC00417388	RAINBOW TX US	197.5	32.26667	-97.7	19951029	9999	9999	0	0	0

STATION	STATION_NAME	ELEVATION	LATITUDE	LONGITUDE	DATE	DAPR	MDPR	PRCP	SNOW	SNWD
GHCND:USC00417388	RAINBOW TX US	197.5	32.26667	-97.7	19951030	9999	9999	13	0	0
GHCND:USC00417388	RAINBOW TX US	197.5	32.26667	-97.7	19951031	9999	9999	33	0	0
GHCND:USC00417388	RAINBOW TX US	197.5	32.26667	-97.7	19951101	9999	9999	150	0	0
GHCND:USC00417388	RAINBOW TX US	197.5	32.26667	-97.7	19951102	9999	9999	0	0	0
GHCND:USC00417388	RAINBOW TX US	197.5	32.26667	-97.7	19951103	9999	9999	0	0	0
GHCND:USC00417388	RAINBOW TX US	197.5	32.26667	-97.7	19951104	9999	9999	0	0	0
GHCND:USC00417388	RAINBOW TX US	197.5	32.26667	-97.7	19951105	9999	9999	30	0	0
GHCND:USC00417388	RAINBOW TX US	197.5	32.26667	-97.7	19951106	9999	9999	0	0	0
GHCND:USC00417388	RAINBOW TX US	197.5	32.26667	-97.7	19951107	9999	9999	0	0	0
GHCND:USC00417388	RAINBOW TX US	197.5	32.26667	-97.7	19951108	9999	9999	0	0	0
GHCND:USC00417388	RAINBOW TX US	197.5	32.26667	-97.7	19951109	9999	9999	0	0	0
GHCND:USC00417388	RAINBOW TX US	197.5	32.26667	-97.7	19951110	9999	9999	0	0	0
GHCND:USC00417388	RAINBOW TX US	197.5	32.26667	-97.7	19951111	9999	9999	0	0	0
GHCND:USC00417388	RAINBOW TX US	197.5	32.26667	-97.7	19951112	9999	9999	0	0	0
GHCND:USC00417388	RAINBOW TX US	197.5	32.26667	-97.7	19951113	9999	9999	0	0	0
GHCND:USC00417388	RAINBOW TX US	197.5	32.26667	-97.7	19951114	9999	9999	0	0	0
GHCND:USC00417388	RAINBOW TX US	197.5	32.26667	-97.7	19951115	9999	9999	0	0	0
GHCND:USC00417388	RAINBOW TX US	197.5	32.26667	-97.7	19951116	9999	9999	0	0	0
GHCND:USC00417388	RAINBOW TX US	197.5	32.26667	-97.7	19951117	9999	9999	0	0	0
GHCND:USC00417388	RAINBOW TX US	197.5	32.26667	-97.7	19951118	9999	9999	41	0	0
GHCND:USC00417388	RAINBOW TX US	197.5	32.26667	-97.7	19951119	9999	9999	0	0	0
GHCND:USC00417388	RAINBOW TX US	197.5	32.26667	-97.7	19951120	9999	9999	0	0	0
GHCND:USC00417388	RAINBOW TX US	197.5	32.26667	-97.7	19951121	9999	9999	0	0	0
GHCND:USC00417388	RAINBOW TX US	197.5	32.26667	-97.7	19951122	9999	9999	0	0	0
GHCND:USC00417388	RAINBOW TX US	197.5	32.26667	-97.7	19951123	9999	9999	0	0	0
GHCND:USC00417388	RAINBOW TX US	197.5	32.26667	-97.7	19951124	9999	9999	0	0	0
GHCND:USC00417388	RAINBOW TX US	197.5	32.26667	-97.7	19951125	9999	9999	0	0	0
GHCND:USC00417388	RAINBOW TX US	197.5	32.26667	-97.7	19951126	9999	9999	0	0	0
GHCND:USC00417388	RAINBOW TX US	197.5	32.26667	-97.7	19951127	9999	9999	0	0	0
GHCND:USC00417388	RAINBOW TX US	197.5	32.26667	-97.7	19951128	9999	9999	0	0	0
GHCND:USC00417388	RAINBOW TX US	197.5	32.26667	-97.7	19951129	9999	9999	0	0	0
GHCND:USC00417388	RAINBOW TX US	197.5	32.26667	-97.7	19951130	9999	9999	0	0	0
GHCND:USC00417388	RAINBOW TX US	197.5	32.26667	-97.7	19951201	9999	9999	0	0	0
GHCND:USC00417388	RAINBOW TX US	197.5	32.26667	-97.7	19951202	9999	9999	0	0	0
GHCND:USC00417388	RAINBOW TX US	197.5	32.26667	-97.7	19951203	9999	9999	0	0	0
GHCND:USC00417388	RAINBOW TX US	197.5	32.26667	-97.7	19951204	9999	9999	0	0	0
GHCND:USC00417388	RAINBOW TX US	197.5	32.26667	-97.7	19951205	9999	9999	0	0	0
GHCND:USC00417388	RAINBOW TX US	197.5	32.26667	-97.7	19951206	9999	9999	0	0	0
GHCND:USC00417388	RAINBOW TX US	197.5	32.26667	-97.7	19951207	9999	9999	0	0	0
GHCND:USC00417388	RAINBOW TX US	197.5	32.26667	-97.7	19951208	9999	9999	33	0	0
GHCND:USC00417388	RAINBOW TX US	197.5	32.26667	-97.7	19951209	9999	9999	0	0	0

STATION	STATION_NAME	ELEVATION	LATITUDE	LONGITUDE	DATE	DAPR	MDPR	PRCP	SNOW	SNWD	
GHCND:USC00417388	RAINBOW TX US	197.5	32.26667	-97.7	19951210	9999	9999	0	0	0	
GHCND:USC00417388	RAINBOW TX US	197.5	32.26667	-97.7	19951211	9999	9999	0	0	0	
GHCND:USC00417388	RAINBOW TX US	197.5	32.26667	-97.7	19951212	9999	9999	0	0	0	
GHCND:USC00417388	RAINBOW TX US	197.5	32.26667	-97.7	19951213	9999	9999	0	0	0	
GHCND:USC00417388	RAINBOW TX US	197.5	32.26667	-97.7	19951214	9999	9999	0	0	0	
GHCND:USC00417388	RAINBOW TX US	197.5	32.26667	-97.7	19951215	9999	9999	0	0	0	
GHCND:USC00417388	RAINBOW TX US	197.5	32.26667	-97.7	19951216	9999	9999	0	0	0	
GHCND:USC00417388	RAINBOW TX US	197.5	32.26667	-97.7	19951217	9999	9999	38	0	0	
GHCND:USC00417388	RAINBOW TX US	197.5	32.26667	-97.7	19951218	9999	9999	178	0	0	
GHCND:USC00417388	RAINBOW TX US	197.5	32.26667	-97.7	19951219	9999	9999	8	0	0	
GHCND:USC00417388	RAINBOW TX US	197.5	32.26667	-97.7	19951220	9999	9999	0	0	0	
GHCND:USC00417388	RAINBOW TX US	197.5	32.26667	-97.7	19951221	9999	9999	0	0	0	
GHCND:USC00417388	RAINBOW TX US	197.5	32.26667	-97.7	19951222	9999	9999	0	0	0	
GHCND:USC00417388	RAINBOW TX US	197.5	32.26667	-97.7	19951223	9999	9999	0	0	0	
GHCND:USC00417388	RAINBOW TX US	197.5	32.26667	-97.7	19951224	9999	9999	0	0	0	
GHCND:USC00417388	RAINBOW TX US	197.5	32.26667	-97.7	19951225	9999	9999	0	0	0	
GHCND:USC00417388	RAINBOW TX US	197.5	32.26667	-97.7	19951226	9999	9999	0	0	0	
GHCND:USC00417388	RAINBOW TX US	197.5	32.26667	-97.7	19951227	9999	9999	0	0	0	
GHCND:USC00417388	RAINBOW TX US	197.5	32.26667	-97.7	19951228	9999	9999	0	0	0	
GHCND:USC00417388	RAINBOW TX US	197.5	32.26667	-97.7	19951229	9999	9999	0	0	0	
GHCND:USC00417388	RAINBOW TX US	197.5	32.26667	-97.7	19951230	9999	9999	10	0	0	
GHCND:USC00417388	RAINBOW TX US	197.5	32.26667	-97.7	19951231	9999	9999	0	0	0	
GHCND:USC00417388	RAINBOW TX US	197.5	32.26667	-97.7	19960101	9999	9999	0	0	0	
GHCND:USC00417388	RAINBOW TX US	197.5	32.26667	-97.7	19960102	9999	9999	15	0	0	
GHCND:USC00417388	RAINBOW TX US	197.5	32.26667	-97.7	19960103	9999	9999	0	0	0	
GHCND:USC00417388	RAINBOW TX US	197.5	32.26667	-97.7	19960104	9999	9999	0	0	0	
GHCND:USC00417388	RAINBOW TX US	197.5	32.26667	-97.7	19960105	9999	9999	0	0	0	
GHCND:USC00417388	RAINBOW TX US	197.5	32.26667	-97.7	19960106	9999	9999	0	0	0	
GHCND:USC00417388	RAINBOW TX US	197.5	32.26667	-97.7	19960107	9999	9999	0	0	0	
GHCND:USC00417388	RAINBOW TX US	197.5	32.26667	-97.7	19960108	9999	9999	0	0	0	
GHCND:USC00417388	RAINBOW TX US	197.5	32.26667	-97.7	19960109	9999	9999	0	0	0	
GHCND:USC00417388	RAINBOW TX US	197.5	32.26667	-97.7	19960110	9999	9999	0	0	0	
GHCND:USC00417388	RAINBOW TX US	197.5	32.26667	-97.7	19960111	9999	9999	0	0	0	
GHCND:USC00417388	RAINBOW TX US	197.5	32.26667	-97.7	19960112	9999	9999	0	0	0	
GHCND:USC00417388	RAINBOW TX US	197.5	32.26667	-97.7	19960113	9999	9999	0	0	0	
GHCND:USC00417388	RAINBOW TX US	197.5	32.26667	-97.7	19960114	9999	9999	0	0	0	
GHCND:USC00417388	RAINBOW TX US	197.5	32.26667	-97.7	19960115	9999	9999	0	0	0	
GHCND:USC00417388	RAINBOW TX US	197.5	32.26667	-97.7	19960116	9999	9999	0	0	0	
GHCND:USC00417388	RAINBOW TX US	197.5	32.26667	-97.7	19960117	9999	9999	0	0	0	
GHCND:USC00417388	RAINBOW TX US	197.5	32.26667	-97.7	19960118	9999	9999	140	0	0	
GHCND:USC00417388	RAINBOW TX US	197.5	32.26667	-97.7	19960119	9999	9999	0	0	0	

STATION	STATION_NAME	ELEVATION	LATITUDE	LONGITUDE	DATE	DAPR	MDPR	PRCP	SNOW	SNWD
GHCND:USC00417388	RAINBOW TX US	197.5	32.26667	-97.7	19960120	9999	9999	0	0	0
GHCND:USC00417388	RAINBOW TX US	197.5	32.26667	-97.7	19960121	9999	9999	0	0	0
GHCND:USC00417388	RAINBOW TX US	197.5	32.26667	-97.7	19960122	9999	9999	0	0	0
GHCND:USC00417388	RAINBOW TX US	197.5	32.26667	-97.7	19960123	9999	9999	0	0	0
GHCND:USC00417388	RAINBOW TX US	197.5	32.26667	-97.7	19960124	9999	9999	0	0	0
GHCND:USC00417388	RAINBOW TX US	197.5	32.26667	-97.7	19960125	9999	9999	0	0	0
GHCND:USC00417388	RAINBOW TX US	197.5	32.26667	-97.7	19960126	9999	9999	0	0	0
GHCND:USC00417388	RAINBOW TX US	197.5	32.26667	-97.7	19960127	9999	9999	0	0	0
GHCND:USC00417388	RAINBOW TX US	197.5	32.26667	-97.7	19960128	9999	9999	0	0	0
GHCND:USC00417388	RAINBOW TX US	197.5	32.26667	-97.7	19960129	9999	9999	0	0	0
GHCND:USC00417388	RAINBOW TX US	197.5	32.26667	-97.7	19960130	9999	9999	0	0	0
GHCND:USC00417388	RAINBOW TX US	197.5	32.26667	-97.7	19960131	9999	9999	0	0	0
GHCND:USC00417388	RAINBOW TX US	197.5	32.26667	-97.7	19960201	9999	9999	0	0	0
GHCND:USC00417388	RAINBOW TX US	197.5	32.26667	-97.7	19960202	9999	9999	0	0	0
GHCND:USC00417388	RAINBOW TX US	197.5	32.26667	-97.7	19960203	9999	9999	0	0	0
GHCND:USC00417388	RAINBOW TX US	197.5	32.26667	-97.7	19960204	9999	9999	76	0	0
GHCND:USC00417388	RAINBOW TX US	197.5	32.26667	-97.7	19960205	9999	9999	0	0	0
GHCND:USC00417388	RAINBOW TX US	197.5	32.26667	-97.7	19960206	9999	9999	0	0	0
GHCND:USC00417388	RAINBOW TX US	197.5	32.26667	-97.7	19960207	9999	9999	0	0	0
GHCND:USC00417388	RAINBOW TX US	197.5	32.26667	-97.7	19960208	9999	9999	0	0	0
GHCND:USC00417388	RAINBOW TX US	197.5	32.26667	-97.7	19960209	9999	9999	0	0	0
GHCND:USC00417388	RAINBOW TX US	197.5	32.26667	-97.7	19960210	9999	9999	0	0	0
GHCND:USC00417388	RAINBOW TX US	197.5	32.26667	-97.7	19960211	9999	9999	0	0	0
GHCND:USC00417388	RAINBOW TX US	197.5	32.26667	-97.7	19960212	9999	9999	0	0	0
GHCND:USC00417388	RAINBOW TX US	197.5	32.26667	-97.7	19960213	9999	9999	0	0	0
GHCND:USC00417388	RAINBOW TX US	197.5	32.26667	-97.7	19960214	9999	9999	0	0	0
GHCND:USC00417388	RAINBOW TX US	197.5	32.26667	-97.7	19960215	9999	9999	0	0	0
GHCND:USC00417388	RAINBOW TX US	197.5	32.26667	-97.7	19960216	9999	9999	0	0	0
GHCND:USC00417388	RAINBOW TX US	197.5	32.26667	-97.7	19960217	9999	9999	0	0	0
GHCND:USC00417388	RAINBOW TX US	197.5	32.26667	-97.7	19960218	9999	9999	0	0	0
GHCND:USC00417388	RAINBOW TX US	197.5	32.26667	-97.7	19960219	9999	9999	0	0	0
GHCND:USC00417388	RAINBOW TX US	197.5	32.26667	-97.7	19960220	9999	9999	0	0	0
GHCND:USC00417388	RAINBOW TX US	197.5	32.26667	-97.7	19960221	9999	9999	0	0	0
GHCND:USC00417388	RAINBOW TX US	197.5	32.26667	-97.7	19960222	9999	9999	0	0	0
GHCND:USC00417388	RAINBOW TX US	197.5	32.26667	-97.7	19960223	9999	9999	0	0	0
GHCND:USC00417388	RAINBOW TX US	197.5	32.26667	-97.7	19960224	9999	9999	0	0	0
GHCND:USC00417388	RAINBOW TX US	197.5	32.26667	-97.7	19960225	9999	9999	0	0	0
GHCND:USC00417388	RAINBOW TX US	197.5	32.26667	-97.7	19960226	9999	9999	0	0	0
GHCND:USC00417388	RAINBOW TX US	197.5	32.26667	-97.7	19960227	9999	9999	8	0	0
GHCND:USC00417388	RAINBOW TX US	197.5	32.26667	-97.7	19960228	9999	9999	0	0	0
GHCND:USC00417388	RAINBOW TX US	197.5	32.26667	-97.7	19960229	9999	9999	13	0	0

STATION	STATION_NAME	ELEVATION	LATITUDE	LONGITUDE	DATE	DAPR	MDPR	PRCP	SNOW	SNWD
GHCND:USC00417388	RAINBOW TX US	197.5	32.26667	-97.7	19960301	9999	9999	0	0	0
GHCND:USC00417388	RAINBOW TX US	197.5	32.26667	-97.7	19960302	9999	9999	0	0	0
GHCND:USC00417388	RAINBOW TX US	197.5	32.26667	-97.7	19960303	9999	9999	0	0	0
GHCND:USC00417388	RAINBOW TX US	197.5	32.26667	-97.7	19960304	9999	9999	0	0	0
GHCND:USC00417388	RAINBOW TX US	197.5	32.26667	-97.7	19960305	9999	9999	0	0	0
GHCND:USC00417388	RAINBOW TX US	197.5	32.26667	-97.7	19960306	9999	9999	0	0	0
GHCND:USC00417388	RAINBOW TX US	197.5	32.26667	-97.7	19960307	9999	9999	0	0	0
GHCND:USC00417388	RAINBOW TX US	197.5	32.26667	-97.7	19960308	9999	9999	0	0	0
GHCND:USC00417388	RAINBOW TX US	197.5	32.26667	-97.7	19960309	9999	9999	0	0	0
GHCND:USC00417388	RAINBOW TX US	197.5	32.26667	-97.7	19960310	9999	9999	0	0	0
GHCND:USC00417388	RAINBOW TX US	197.5	32.26667	-97.7	19960311	9999	9999	0	0	0
GHCND:USC00417388	RAINBOW TX US	197.5	32.26667	-97.7	19960312	9999	9999	0	0	0
GHCND:USC00417388	RAINBOW TX US	197.5	32.26667	-97.7	19960313	9999	9999	0	0	0
GHCND:USC00417388	RAINBOW TX US	197.5	32.26667	-97.7	19960314	9999	9999	0	0	0
GHCND:USC00417388	RAINBOW TX US	197.5	32.26667	-97.7	19960315	9999	9999	0	0	0
GHCND:USC00417388	RAINBOW TX US	197.5	32.26667	-97.7	19960316	9999	9999	0	0	0
GHCND:USC00417388	RAINBOW TX US	197.5	32.26667	-97.7	19960317	9999	9999	0	0	0
GHCND:USC00417388	RAINBOW TX US	197.5	32.26667	-97.7	19960318	9999	9999	13	0	0
GHCND:USC00417388	RAINBOW TX US	197.5	32.26667	-97.7	19960319	9999	9999	0	0	0
GHCND:USC00417388	RAINBOW TX US	197.5	32.26667	-97.7	19960320	9999	9999	0	0	0
GHCND:USC00417388	RAINBOW TX US	197.5	32.26667	-97.7	19960321	9999	9999	0	0	0
GHCND:USC00417388	RAINBOW TX US	197.5	32.26667	-97.7	19960322	9999	9999	0	0	0
GHCND:USC00417388	RAINBOW TX US	197.5	32.26667	-97.7	19960323	9999	9999	0	0	0
GHCND:USC00417388	RAINBOW TX US	197.5	32.26667	-97.7	19960324	9999	9999	0	0	0
GHCND:USC00417388	RAINBOW TX US	197.5	32.26667	-97.7	19960325	9999	9999	0	0	0
GHCND:USC00417388	RAINBOW TX US	197.5	32.26667	-97.7	19960326	9999	9999	0	0	0
GHCND:USC00417388	RAINBOW TX US	197.5	32.26667	-97.7	19960327	9999	9999	56	0	0
GHCND:USC00417388	RAINBOW TX US	197.5	32.26667	-97.7	19960328	9999	9999	203	0	0
GHCND:USC00417388	RAINBOW TX US	197.5	32.26667	-97.7	19960329	9999	9999	0	0	0
GHCND:USC00417388	RAINBOW TX US	197.5	32.26667	-97.7	19960330	9999	9999	0	0	0
GHCND:USC00417388	RAINBOW TX US	197.5	32.26667	-97.7	19960331	9999	9999	0	0	0
GHCND:USC00417388	RAINBOW TX US	197.5	32.26667	-97.7	19960401	9999	9999	0	0	0
GHCND:USC00417388	RAINBOW TX US	197.5	32.26667	-97.7	19960402	9999	9999	0	0	0
GHCND:USC00417388	RAINBOW TX US	197.5	32.26667	-97.7	19960403	9999	9999	0	0	0
GHCND:USC00417388	RAINBOW TX US	197.5	32.26667	-97.7	19960404	9999	9999	0	0	0
GHCND:USC00417388	RAINBOW TX US	197.5	32.26667	-97.7	19960405	9999	9999	284	0	0
GHCND:USC00417388	RAINBOW TX US	197.5	32.26667	-97.7	19960406	9999	9999	132	0	0
GHCND:USC00417388	RAINBOW TX US	197.5	32.26667	-97.7	19960407	9999	9999	0	0	0
GHCND:USC00417388	RAINBOW TX US	197.5	32.26667	-97.7	19960408	9999	9999	0	0	0
GHCND:USC00417388	RAINBOW TX US	197.5	32.26667	-97.7	19960409	9999	9999	0	0	0
GHCND:USC00417388	RAINBOW TX US	197.5	32.26667	-97.7	19960410	9999	9999	0	0	0

STATION	STATION_NAME	ELEVATION	LATITUDE	LONGITUDE	DATE	DAPR	MDPR	PRCP	SNOW	SNWD
GHCND:USC00417388	RAINBOW TX US	197.5	32.26667	-97.7	19960411	9999	9999	0	0	0
GHCND:USC00417388	RAINBOW TX US	197.5	32.26667	-97.7	19960412	9999	9999	0	0	0
GHCND:USC00417388	RAINBOW TX US	197.5	32.26667	-97.7	19960413	9999	9999	13	0	0
GHCND:USC00417388	RAINBOW TX US	197.5	32.26667	-97.7	19960414	9999	9999	5	0	0
GHCND:USC00417388	RAINBOW TX US	197.5	32.26667	-97.7	19960415	9999	9999	0	0	0
GHCND:USC00417388	RAINBOW TX US	197.5	32.26667	-97.7	19960416	9999	9999	0	0	0
GHCND:USC00417388	RAINBOW TX US	197.5	32.26667	-97.7	19960417	9999	9999	0	0	0
GHCND:USC00417388	RAINBOW TX US	197.5	32.26667	-97.7	19960418	9999	9999	0	0	0
GHCND:USC00417388	RAINBOW TX US	197.5	32.26667	-97.7	19960419	9999	9999	0	0	0
GHCND:USC00417388	RAINBOW TX US	197.5	32.26667	-97.7	19960420	9999	9999	0	0	0
GHCND:USC00417388	RAINBOW TX US	197.5	32.26667	-97.7	19960421	9999	9999	0	0	0
GHCND:USC00417388	RAINBOW TX US	197.5	32.26667	-97.7	19960422	9999	9999	122	0	0
GHCND:USC00417388	RAINBOW TX US	197.5	32.26667	-97.7	19960423	9999	9999	58	0	0
GHCND:USC00417388	RAINBOW TX US	197.5	32.26667	-97.7	19960424	9999	9999	0	0	0
GHCND:USC00417388	RAINBOW TX US	197.5	32.26667	-97.7	19960425	9999	9999	0	0	0
GHCND:USC00417388	RAINBOW TX US	197.5	32.26667	-97.7	19960426	9999	9999	0	0	0
GHCND:USC00417388	RAINBOW TX US	197.5	32.26667	-97.7	19960427	9999	9999	0	0	0
GHCND:USC00417388	RAINBOW TX US	197.5	32.26667	-97.7	19960428	9999	9999	0	0	0
GHCND:USC00417388	RAINBOW TX US	197.5	32.26667	-97.7	19960429	9999	9999	0	0	0
GHCND:USC00417388	RAINBOW TX US	197.5	32.26667	-97.7	19960430	9999	9999	0	0	0
GHCND:USC00417388	RAINBOW TX US	197.5	32.26667	-97.7	19960501	9999	9999	0	0	0
GHCND:USC00417388	RAINBOW TX US	197.5	32.26667	-97.7	19960502	9999	9999	0	0	0
GHCND:USC00417388	RAINBOW TX US	197.5	32.26667	-97.7	19960503	9999	9999	0	0	0
GHCND:USC00417388	RAINBOW TX US	197.5	32.26667	-97.7	19960504	9999	9999	0	0	0
GHCND:USC00417388	RAINBOW TX US	197.5	32.26667	-97.7	19960505	9999	9999	0	0	0
GHCND:USC00417388	RAINBOW TX US	197.5	32.26667	-97.7	19960506	9999	9999	15	0	0
GHCND:USC00417388	RAINBOW TX US	197.5	32.26667	-97.7	19960507	9999	9999	0	0	0
GHCND:USC00417388	RAINBOW TX US	197.5	32.26667	-97.7	19960508	9999	9999	0	0	0
GHCND:USC00417388	RAINBOW TX US	197.5	32.26667	-97.7	19960509	9999	9999	0	0	0
GHCND:USC00417388	RAINBOW TX US	197.5	32.26667	-97.7	19960510	9999	9999	0	0	0
GHCND:USC00417388	RAINBOW TX US	197.5	32.26667	-97.7	19960511	9999	9999	0	0	0
GHCND:USC00417388	RAINBOW TX US	197.5	32.26667	-97.7	19960512	9999	9999	0	0	0
GHCND:USC00417388	RAINBOW TX US	197.5	32.26667	-97.7	19960513	9999	9999	0	0	0
GHCND:USC00417388	RAINBOW TX US	197.5	32.26667	-97.7	19960514	9999	9999	0	0	0
GHCND:USC00417388	RAINBOW TX US	197.5	32.26667	-97.7	19960515	9999	9999	0	0	0
GHCND:USC00417388	RAINBOW TX US	197.5	32.26667	-97.7	19960516	9999	9999	0	0	0
GHCND:USC00417388	RAINBOW TX US	197.5	32.26667	-97.7	19960517	9999	9999	0	0	0
GHCND:USC00417388	RAINBOW TX US	197.5	32.26667	-97.7	19960518	9999	9999	0	0	0
GHCND:USC00417388	RAINBOW TX US	197.5	32.26667	-97.7	19960519	9999	9999	0	0	0
GHCND:USC00417388	RAINBOW TX US	197.5	32.26667	-97.7	19960520	9999	9999	0	0	0
GHCND:USC00417388	RAINBOW TX US	197.5	32.26667	-97.7	19960521	9999	9999	0	0	0

STATION	STATION_NAME	ELEVATION	LATITUDE	LONGITUDE	DATE	DAPR	MDPR	PRCP	SNOW	SNWD
GHCND:USC00417388	RAINBOW TX US	197.5	32.26667	-97.7	19960522	9999	9999	0	0	0
GHCND:USC00417388	RAINBOW TX US	197.5	32.26667	-97.7	19960523	9999	9999	0	0	0
GHCND:USC00417388	RAINBOW TX US	197.5	32.26667	-97.7	19960524	9999	9999	0	0	0
GHCND:USC00417388	RAINBOW TX US	197.5	32.26667	-97.7	19960525	9999	9999	0	0	0
GHCND:USC00417388	RAINBOW TX US	197.5	32.26667	-97.7	19960526	9999	9999	0	0	0
GHCND:USC00417388	RAINBOW TX US	197.5	32.26667	-97.7	19960527	9999	9999	0	0	0
GHCND:USC00417388	RAINBOW TX US	197.5	32.26667	-97.7	19960528	9999	9999	0	0	0
GHCND:USC00417388	RAINBOW TX US	197.5	32.26667	-97.7	19960529	9999	9999	0	0	0
GHCND:USC00417388	RAINBOW TX US	197.5	32.26667	-97.7	19960530	9999	9999	0	0	0
GHCND:USC00417388	RAINBOW TX US	197.5	32.26667	-97.7	19960531	9999	9999	170	0	0
GHCND:USC00417388	RAINBOW TX US	197.5	32.26667	-97.7	19960601	9999	9999	0	0	0
GHCND:USC00417388	RAINBOW TX US	197.5	32.26667	-97.7	19960602	9999	9999	0	0	0
GHCND:USC00417388	RAINBOW TX US	197.5	32.26667	-97.7	19960603	9999	9999	0	0	0
GHCND:USC00417388	RAINBOW TX US	197.5	32.26667	-97.7	19960604	9999	9999	122	0	0
GHCND:USC00417388	RAINBOW TX US	197.5	32.26667	-97.7	19960605	9999	9999	0	0	0
GHCND:USC00417388	RAINBOW TX US	197.5	32.26667	-97.7	19960606	9999	9999	0	0	0
GHCND:USC00417388	RAINBOW TX US	197.5	32.26667	-97.7	19960607	9999	9999	124	0	0
GHCND:USC00417388	RAINBOW TX US	197.5	32.26667	-97.7	19960608	9999	9999	0	0	0
GHCND:USC00417388	RAINBOW TX US	197.5	32.26667	-97.7	19960609	9999	9999	0	0	0
GHCND:USC00417388	RAINBOW TX US	197.5	32.26667	-97.7	19960610	9999	9999	10	0	0
GHCND:USC00417388	RAINBOW TX US	197.5	32.26667	-97.7	19960611	9999	9999	5	0	0
GHCND:USC00417388	RAINBOW TX US	197.5	32.26667	-97.7	19960612	9999	9999	0	0	0
GHCND:USC00417388	RAINBOW TX US	197.5	32.26667	-97.7	19960613	9999	9999	0	0	0
GHCND:USC00417388	RAINBOW TX US	197.5	32.26667	-97.7	19960614	9999	9999	18	0	0
GHCND:USC00417388	RAINBOW TX US	197.5	32.26667	-97.7	19960615	9999	9999	0	0	0
GHCND:USC00417388	RAINBOW TX US	197.5	32.26667	-97.7	19960616	9999	9999	0	0	0
GHCND:USC00417388	RAINBOW TX US	197.5	32.26667	-97.7	19960617	9999	9999	0	0	0
GHCND:USC00417388	RAINBOW TX US	197.5	32.26667	-97.7	19960618	9999	9999	51	0	0
GHCND:USC00417388	RAINBOW TX US	197.5	32.26667	-97.7	19960619	9999	9999	0	0	0
GHCND:USC00417388	RAINBOW TX US	197.5	32.26667	-97.7	19960620	9999	9999	0	0	0
GHCND:USC00417388	RAINBOW TX US	197.5	32.26667	-97.7	19960621	9999	9999	0	0	0
GHCND:USC00417388	RAINBOW TX US	197.5	32.26667	-97.7	19960622	9999	9999	0	0	0
GHCND:USC00417388	RAINBOW TX US	197.5	32.26667	-97.7	19960623	9999	9999	0	0	0
GHCND:USC00417388	RAINBOW TX US	197.5	32.26667	-97.7	19960624	9999	9999	0	0	0
GHCND:USC00417388	RAINBOW TX US	197.5	32.26667	-97.7	19960625	9999	9999	0	0	0
GHCND:USC00417388	RAINBOW TX US	197.5	32.26667	-97.7	19960626	9999	9999	0	0	0
GHCND:USC00417388	RAINBOW TX US	197.5	32.26667	-97.7	19960627	9999	9999	10	0	0
GHCND:USC00417388	RAINBOW TX US	197.5	32.26667	-97.7	19960628	9999	9999	0	0	0
GHCND:USC00417388	RAINBOW TX US	197.5	32.26667	-97.7	19960629	9999	9999	0	0	0
GHCND:USC00417388	RAINBOW TX US	197.5	32.26667	-97.7	19960630	9999	9999	0	0	0
GHCND:USC00417388	RAINBOW TX US	197.5	32.26667	-97.7	19960701	9999	9999	0	0	0

STATION	STATION_NAME	ELEVATION	LATITUDE	LONGITUDE	DATE	DAPR	MDPR	PRCP	SNOW	SNWD
GHCND:USC00417388	RAINBOW TX US	197.5	32.26667	-97.7	19960702	9999	9999	0	0	0
GHCND:USC00417388	RAINBOW TX US	197.5	32.26667	-97.7	19960703	9999	9999	0	0	0
GHCND:USC00417388	RAINBOW TX US	197.5	32.26667	-97.7	19960704	9999	9999	0	0	0
GHCND:USC00417388	RAINBOW TX US	197.5	32.26667	-97.7	19960705	9999	9999	0	0	0
GHCND:USC00417388	RAINBOW TX US	197.5	32.26667	-97.7	19960706	9999	9999	0	0	0
GHCND:USC00417388	RAINBOW TX US	197.5	32.26667	-97.7	19960707	9999	9999	0	0	0
GHCND:USC00417388	RAINBOW TX US	197.5	32.26667	-97.7	19960708	9999	9999	0	0	0
GHCND:USC00417388	RAINBOW TX US	197.5	32.26667	-97.7	19960709	9999	9999	0	0	0
GHCND:USC00417388	RAINBOW TX US	197.5	32.26667	-97.7	19960710	9999	9999	0	0	0
GHCND:USC00417388	RAINBOW TX US	197.5	32.26667	-97.7	19960711	9999	9999	424	0	0
GHCND:USC00417388	RAINBOW TX US	197.5	32.26667	-97.7	19960712	9999	9999	0	0	0
GHCND:USC00417388	RAINBOW TX US	197.5	32.26667	-97.7	19960713	9999	9999	38	0	0
GHCND:USC00417388	RAINBOW TX US	197.5	32.26667	-97.7	19960714	9999	9999	5	0	0
GHCND:USC00417388	RAINBOW TX US	197.5	32.26667	-97.7	19960715	9999	9999	0	0	0
GHCND:USC00417388	RAINBOW TX US	197.5	32.26667	-97.7	19960716	9999	9999	38	0	0
GHCND:USC00417388	RAINBOW TX US	197.5	32.26667	-97.7	19960717	9999	9999	0	0	0
GHCND:USC00417388	RAINBOW TX US	197.5	32.26667	-97.7	19960718	9999	9999	0	0	0
GHCND:USC00417388	RAINBOW TX US	197.5	32.26667	-97.7	19960719	9999	9999	0	0	0
GHCND:USC00417388	RAINBOW TX US	197.5	32.26667	-97.7	19960720	9999	9999	0	0	0
GHCND:USC00417388	RAINBOW TX US	197.5	32.26667	-97.7	19960721	9999	9999	0	0	0
GHCND:USC00417388	RAINBOW TX US	197.5	32.26667	-97.7	19960722	9999	9999	0	0	0
GHCND:USC00417388	RAINBOW TX US	197.5	32.26667	-97.7	19960723	9999	9999	0	0	0
GHCND:USC00417388	RAINBOW TX US	197.5	32.26667	-97.7	19960724	9999	9999	127	0	0
GHCND:USC00417388	RAINBOW TX US	197.5	32.26667	-97.7	19960725	9999	9999	0	0	0
GHCND:USC00417388	RAINBOW TX US	197.5	32.26667	-97.7	19960726	9999	9999	0	0	0
GHCND:USC00417388	RAINBOW TX US	197.5	32.26667	-97.7	19960727	9999	9999	51	0	0
GHCND:USC00417388	RAINBOW TX US	197.5	32.26667	-97.7	19960728	9999	9999	5	0	0
GHCND:USC00417388	RAINBOW TX US	197.5	32.26667	-97.7	19960729	9999	9999	0	0	0
GHCND:USC00417388	RAINBOW TX US	197.5	32.26667	-97.7	19960730	9999	9999	0	0	0
GHCND:USC00417388	RAINBOW TX US	197.5	32.26667	-97.7	19960731	9999	9999	0	0	0
GHCND:USC00417388	RAINBOW TX US	197.5	32.26667	-97.7	19960801	9999	9999	20	0	0
GHCND:USC00417388	RAINBOW TX US	197.5	32.26667	-97.7	19960802	9999	9999	0	0	0
GHCND:USC00417388	RAINBOW TX US	197.5	32.26667	-97.7	19960803	9999	9999	0	0	0
GHCND:USC00417388	RAINBOW TX US	197.5	32.26667	-97.7	19960804	9999	9999	0	0	0
GHCND:USC00417388	RAINBOW TX US	197.5	32.26667	-97.7	19960805	9999	9999	0	0	0
GHCND:USC00417388	RAINBOW TX US	197.5	32.26667	-97.7	19960806	9999	9999	0	0	0
GHCND:USC00417388	RAINBOW TX US	197.5	32.26667	-97.7	19960807	9999	9999	0	0	0
GHCND:USC00417388	RAINBOW TX US	197.5	32.26667	-97.7	19960808	9999	9999	0	0	0
GHCND:USC00417388	RAINBOW TX US	197.5	32.26667	-97.7	19960809	9999	9999	0	0	0
GHCND:USC00417388	RAINBOW TX US	197.5	32.26667	-97.7	19960810	9999	9999	114	0	0
GHCND:USC00417388	RAINBOW TX US	197.5	32.26667	-97.7	19960811	9999	9999	64	0	0



STATION	STATION_NAME	ELEVATION	LATITUDE	LONGITUDE	DATE	DAPR	MDPR	PRCP	SNOW	SNWD	
GHCND:USC00417388	RAINBOW TX US	197.5	32.26667	-97.7	19960812	9999	9999	0	0	0	
GHCND:USC00417388	RAINBOW TX US	197.5	32.26667	-97.7	19960813	9999	9999	0	0	0	
GHCND:USC00417388	RAINBOW TX US	197.5	32.26667	-97.7	19960814	9999	9999	0	0	0	
GHCND:USC00417388	RAINBOW TX US	197.5	32.26667	-97.7	19960815	9999	9999	0	0	0	
GHCND:USC00417388	RAINBOW TX US	197.5	32.26667	-97.7	19960816	9999	9999	0	0	0	
GHCND:USC00417388	RAINBOW TX US	197.5	32.26667	-97.7	19960817	9999	9999	51	0	0	
GHCND:USC00417388	RAINBOW TX US	197.5	32.26667	-97.7	19960818	9999	9999	97	0	0	
GHCND:USC00417388	RAINBOW TX US	197.5	32.26667	-97.7	19960819	9999	9999	0	0	0	
GHCND:USC00417388	RAINBOW TX US	197.5	32.26667	-97.7	19960820	9999	9999	0	0	0	
GHCND:USC00417388	RAINBOW TX US	197.5	32.26667	-97.7	19960821	9999	9999	0	0	0	
GHCND:USC00417388	RAINBOW TX US	197.5	32.26667	-97.7	19960822	9999	9999	0	0	0	
GHCND:USC00417388	RAINBOW TX US	197.5	32.26667	-97.7	19960823	9999	9999	0	0	0	
GHCND:USC00417388	RAINBOW TX US	197.5	32.26667	-97.7	19960824	9999	9999	279	0	0	
GHCND:USC00417388	RAINBOW TX US	197.5	32.26667	-97.7	19960825	9999	9999	0	0	0	
GHCND:USC00417388	RAINBOW TX US	197.5	32.26667	-97.7	19960826	9999	9999	114	0	0	
GHCND:USC00417388	RAINBOW TX US	197.5	32.26667	-97.7	19960827	9999	9999	0	0	0	
GHCND:USC00417388	RAINBOW TX US	197.5	32.26667	-97.7	19960828	9999	9999	318	0	0	
GHCND:USC00417388	RAINBOW TX US	197.5	32.26667	-97.7	19960829	9999	9999	699	0	0	
GHCND:USC00417388	RAINBOW TX US	197.5	32.26667	-97.7	19960830	9999	9999	584	0	0	
GHCND:USC00417388	RAINBOW TX US	197.5	32.26667	-97.7	19960831	9999	9999	0	0	0	
GHCND:USC00417388	RAINBOW TX US	197.5	32.26667	-97.7	19960901	9999	9999	221	0	0	
GHCND:USC00417388	RAINBOW TX US	197.5	32.26667	-97.7	19960902	9999	9999	0	0	0	
GHCND:USC00417388	RAINBOW TX US	197.5	32.26667	-97.7	19960903	9999	9999	0	0	0	
GHCND:USC00417388	RAINBOW TX US	197.5	32.26667	-97.7	19960904	9999	9999	74	0	0	
GHCND:USC00417388	RAINBOW TX US	197.5	32.26667	-97.7	19960905	9999	9999	0	0	0	
GHCND:USC00417388	RAINBOW TX US	197.5	32.26667	-97.7	19960906	9999	9999	0	0	0	
GHCND:USC00417388	RAINBOW TX US	197.5	32.26667	-97.7	19960907	9999	9999	0	0	0	
GHCND:USC00417388	RAINBOW TX US	197.5	32.26667	-97.7	19960908	9999	9999	0	0	0	
GHCND:USC00417388	RAINBOW TX US	197.5	32.26667	-97.7	19960909	9999	9999	165	0	0	
GHCND:USC00417388	RAINBOW TX US	197.5	32.26667	-97.7	19960910	9999	9999	0	0	0	
GHCND:USC00417388	RAINBOW TX US	197.5	32.26667	-97.7	19960911	9999	9999	0	0	0	
GHCND:USC00417388	RAINBOW TX US	197.5	32.26667	-97.7	19960912	9999	9999	0	0	0	
GHCND:USC00417388	RAINBOW TX US	197.5	32.26667	-97.7	19960913	9999	9999	0	0	0	
GHCND:USC00417388	RAINBOW TX US	197.5	32.26667	-97.7	19960914	9999	9999	0	0	0	
GHCND:USC00417388	RAINBOW TX US	197.5	32.26667	-97.7	19960915	9999	9999	254	0	0	
GHCND:USC00417388	RAINBOW TX US	197.5	32.26667	-97.7	19960916	9999	9999	0	0	0	
GHCND:USC00417388	RAINBOW TX US	197.5	32.26667	-97.7	19960917	9999	9999	0	0	0	
GHCND:USC00417388	RAINBOW TX US	197.5	32.26667	-97.7	19960918	9999	9999	0	0	0	
GHCND:USC00417388	RAINBOW TX US	197.5	32.26667	-97.7	19960919	9999	9999	64	0	0	
GHCND:USC00417388	RAINBOW TX US	197.5	32.26667	-97.7	19960920	9999	9999	203	0	0	
GHCND:USC00417388	RAINBOW TX US	197.5	32.26667	-97.7	19960921	9999	9999	38	0	0	

STATION	STATION_NAME	ELEVATION	LATITUDE	LONGITUDE	DATE	DAPR	MDPR	PRCP	SNOW	SNWD	
GHCND:USC00417388	RAINBOW TX US	197.5	32.26667	-97.7	19960922	9999	9999	0	0	0	
GHCND:USC00417388	RAINBOW TX US	197.5	32.26667	-97.7	19960923	9999	9999	0	0	0	
GHCND:USC00417388	RAINBOW TX US	197.5	32.26667	-97.7	19960924	9999	9999	0	0	0	
GHCND:USC00417388	RAINBOW TX US	197.5	32.26667	-97.7	19960925	9999	9999	0	0	0	
GHCND:USC00417388	RAINBOW TX US	197.5	32.26667	-97.7	19960926	9999	9999	0	0	0	
GHCND:USC00417388	RAINBOW TX US	197.5	32.26667	-97.7	19960927	9999	9999	38	0	0	
GHCND:USC00417388	RAINBOW TX US	197.5	32.26667	-97.7	19960928	9999	9999	0	0	0	
GHCND:USC00417388	RAINBOW TX US	197.5	32.26667	-97.7	19960929	9999	9999	0	0	0	
GHCND:USC00417388	RAINBOW TX US	197.5	32.26667	-97.7	19960930	9999	9999	0	0	0	
GHCND:USC00417388	RAINBOW TX US	197.5	32.26667	-97.7	19961001	9999	9999	0	0	0	
GHCND:USC00417388	RAINBOW TX US	197.5	32.26667	-97.7	19961002	9999	9999	0	0	0	
GHCND:USC00417388	RAINBOW TX US	197.5	32.26667	-97.7	19961003	9999	9999	0	0	0	
GHCND:USC00417388	RAINBOW TX US	197.5	32.26667	-97.7	19961004	9999	9999	0	0	0	
GHCND:USC00417388	RAINBOW TX US	197.5	32.26667	-97.7	19961005	9999	9999	0	0	0	
GHCND:USC00417388	RAINBOW TX US	197.5	32.26667	-97.7	19961006	9999	9999	0	0	0	
GHCND:USC00417388	RAINBOW TX US	197.5	32.26667	-97.7	19961007	9999	9999	0	0	0	
GHCND:USC00417388	RAINBOW TX US	197.5	32.26667	-97.7	19961008	9999	9999	0	0	0	
GHCND:USC00417388	RAINBOW TX US	197.5	32.26667	-97.7	19961009	9999	9999	0	0	0	
GHCND:USC00417388	RAINBOW TX US	197.5	32.26667	-97.7	19961010	9999	9999	0	0	0	
GHCND:USC00417388	RAINBOW TX US	197.5	32.26667	-97.7	19961011	9999	9999	0	0	0	
GHCND:USC00417388	RAINBOW TX US	197.5	32.26667	-97.7	19961012	9999	9999	0	0	0	
GHCND:USC00417388	RAINBOW TX US	197.5	32.26667	-97.7	19961013	9999	9999	0	0	0	
GHCND:USC00417388	RAINBOW TX US	197.5	32.26667	-97.7	19961014	9999	9999	0	0	0	
GHCND:USC00417388	RAINBOW TX US	197.5	32.26667	-97.7	19961015	9999	9999	0	0	0	
GHCND:USC00417388	RAINBOW TX US	197.5	32.26667	-97.7	19961016	9999	9999	0	0	0	
GHCND:USC00417388	RAINBOW TX US	197.5	32.26667	-97.7	19961017	9999	9999	0	0	0	
GHCND:USC00417388	RAINBOW TX US	197.5	32.26667	-97.7	19961018	9999	9999	0	0	0	
GHCND:USC00417388	RAINBOW TX US	197.5	32.26667	-97.7	19961019	9999	9999	0	0	0	
GHCND:USC00417388	RAINBOW TX US	197.5	32.26667	-97.7	19961020	9999	9999	0	0	0	
GHCND:USC00417388	RAINBOW TX US	197.5	32.26667	-97.7	19961021	9999	9999	0	0	0	
GHCND:USC00417388	RAINBOW TX US	197.5	32.26667	-97.7	19961022	9999	9999	160	0	0	
GHCND:USC00417388	RAINBOW TX US	197.5	32.26667	-97.7	19961023	9999	9999	0	0	0	
GHCND:USC00417388	RAINBOW TX US	197.5	32.26667	-97.7	19961024	9999	9999	0	0	0	
GHCND:USC00417388	RAINBOW TX US	197.5	32.26667	-97.7	19961025	9999	9999	0	0	0	
GHCND:USC00417388	RAINBOW TX US	197.5	32.26667	-97.7	19961026	9999	9999	0	0	0	
GHCND:USC00417388	RAINBOW TX US	197.5	32.26667	-97.7	19961027	9999	9999	0	0	0	
GHCND:USC00417388	RAINBOW TX US	197.5	32.26667	-97.7	19961028	9999	9999	287	0	0	
GHCND:USC00417388	RAINBOW TX US	197.5	32.26667	-97.7	19961029	9999	9999	18	0	0	
GHCND:USC00417388	RAINBOW TX US	197.5	32.26667	-97.7	19961030	9999	9999	13	0	0	
GHCND:USC00417388	RAINBOW TX US	197.5	32.26667	-97.7	19961031	9999	9999	0	0	0	
GHCND:USC00417388	RAINBOW TX US	197.5	32.26667	-97.7	19961101	9999	9999	0	0	0	

STATION	STATION_NAME	ELEVATION	LATITUDE	LONGITUDE	DATE	DAPR	MDPR	PRCP	SNOW	SNWD	
GHCND:USC00417388	RAINBOW TX US	197.5	32.26667	-97.7	19961102	9999	9999	0	0	0	
GHCND:USC00417388	RAINBOW TX US	197.5	32.26667	-97.7	19961103	9999	9999	0	0	0	
GHCND:USC00417388	RAINBOW TX US	197.5	32.26667	-97.7	19961104	9999	9999	0	0	0	
GHCND:USC00417388	RAINBOW TX US	197.5	32.26667	-97.7	19961105	9999	9999	0	0	0	
GHCND:USC00417388	RAINBOW TX US	197.5	32.26667	-97.7	19961106	9999	9999	0	0	0	
GHCND:USC00417388	RAINBOW TX US	197.5	32.26667	-97.7	19961107	9999	9999	170	0	0	
GHCND:USC00417388	RAINBOW TX US	197.5	32.26667	-97.7	19961108	9999	9999	0	0	0	
GHCND:USC00417388	RAINBOW TX US	197.5	32.26667	-97.7	19961109	9999	9999	0	0	0	
GHCND:USC00417388	RAINBOW TX US	197.5	32.26667	-97.7	19961110	9999	9999	0	0	0	
GHCND:USC00417388	RAINBOW TX US	197.5	32.26667	-97.7	19961111	9999	9999	0	0	0	
GHCND:USC00417388	RAINBOW TX US	197.5	32.26667	-97.7	19961112	9999	9999	0	0	0	
GHCND:USC00417388	RAINBOW TX US	197.5	32.26667	-97.7	19961113	9999	9999	0	0	0	
GHCND:USC00417388	RAINBOW TX US	197.5	32.26667	-97.7	19961114	9999	9999	0	0	0	
GHCND:USC00417388	RAINBOW TX US	197.5	32.26667	-97.7	19961115	9999	9999	0	0	0	
GHCND:USC00417388	RAINBOW TX US	197.5	32.26667	-97.7	19961116	9999	9999	0	0	0	
GHCND:USC00417388	RAINBOW TX US	197.5	32.26667	-97.7	19961117	9999	9999	114	0	0	
GHCND:USC00417388	RAINBOW TX US	197.5	32.26667	-97.7	19961118	9999	9999	0	0	0	
GHCND:USC00417388	RAINBOW TX US	197.5	32.26667	-97.7	19961119	9999	9999	0	0	0	
GHCND:USC00417388	RAINBOW TX US	197.5	32.26667	-97.7	19961120	9999	9999	0	0	0	
GHCND:USC00417388	RAINBOW TX US	197.5	32.26667	-97.7	19961121	9999	9999	0	0	0	
GHCND:USC00417388	RAINBOW TX US	197.5	32.26667	-97.7	19961122	9999	9999	0	0	0	
GHCND:USC00417388	RAINBOW TX US	197.5	32.26667	-97.7	19961123	9999	9999	0	0	0	
GHCND:USC00417388	RAINBOW TX US	197.5	32.26667	-97.7	19961124	9999	9999	165	0	0	
GHCND:USC00417388	RAINBOW TX US	197.5	32.26667	-97.7	19961125	9999	9999	53	0	0	
GHCND:USC00417388	RAINBOW TX US	197.5	32.26667	-97.7	19961126	9999	9999	0	0	0	
GHCND:USC00417388	RAINBOW TX US	197.5	32.26667	-97.7	19961127	9999	9999	0	0	0	
GHCND:USC00417388	RAINBOW TX US	197.5	32.26667	-97.7	19961128	9999	9999	0	0	0	
GHCND:USC00417388	RAINBOW TX US	197.5	32.26667	-97.7	19961129	9999	9999	163	0	0	
GHCND:USC00417388	RAINBOW TX US	197.5	32.26667	-97.7	19961130	9999	9999	8	0	0	
GHCND:USC00417388	RAINBOW TX US	197.5	32.26667	-97.7	19961201	9999	9999	0	0	0	
GHCND:USC00417388	RAINBOW TX US	197.5	32.26667	-97.7	19961202	9999	9999	0	0	0	
GHCND:USC00417388	RAINBOW TX US	197.5	32.26667	-97.7	19961203	9999	9999	0	0	0	
GHCND:USC00417388	RAINBOW TX US	197.5	32.26667	-97.7	19961204	9999	9999	0	0	0	
GHCND:USC00417388	RAINBOW TX US	197.5	32.26667	-97.7	19961205	9999	9999	13	0	0	
GHCND:USC00417388	RAINBOW TX US	197.5	32.26667	-97.7	19961206	9999	9999	0	0	0	
GHCND:USC00417388	RAINBOW TX US	197.5	32.26667	-97.7	19961207	9999	9999	0	0	0	
GHCND:USC00417388	RAINBOW TX US	197.5	32.26667	-97.7	19961208	9999	9999	0	0	0	
GHCND:USC00417388	RAINBOW TX US	197.5	32.26667	-97.7	19961209	9999	9999	0	0	0	
GHCND:USC00417388	RAINBOW TX US	197.5	32.26667	-97.7	19961210	9999	9999	0	0	0	
GHCND:USC00417388	RAINBOW TX US	197.5	32.26667	-97.7	19961211	9999	9999	0	0	0	
GHCND:USC00417388	RAINBOW TX US	197.5	32.26667	-97.7	19961212	9999	9999	0	0	0	

STATION	STATION_NAME	ELEVATION	LATITUDE	LONGITUDE	DATE	DAPR	MDPR	PRCP	SNOW	SNWD
GHCND:USC00417388	RAINBOW TX US	197.5	32.26667	-97.7	19961213	9999	9999	0	0	0
GHCND:USC00417388	RAINBOW TX US	197.5	32.26667	-97.7	19961214	9999	9999	0	0	0
GHCND:USC00417388	RAINBOW TX US	197.5	32.26667	-97.7	19961215	9999	9999	41	0	0
GHCND:USC00417388	RAINBOW TX US	197.5	32.26667	-97.7	19961216	9999	9999	23	0	0
GHCND:USC00417388	RAINBOW TX US	197.5	32.26667	-97.7	19961217	9999	9999	0	0	0
GHCND:USC00417388	RAINBOW TX US	197.5	32.26667	-97.7	19961218	9999	9999	0	0	0
GHCND:USC00417388	RAINBOW TX US	197.5	32.26667	-97.7	19961219	9999	9999	0	0	0
GHCND:USC00417388	RAINBOW TX US	197.5	32.26667	-97.7	19961220	9999	9999	0	0	0
GHCND:USC00417388	RAINBOW TX US	197.5	32.26667	-97.7	19961221	9999	9999	0	0	0
GHCND:USC00417388	RAINBOW TX US	197.5	32.26667	-97.7	19961222	9999	9999	0	0	0
GHCND:USC00417388	RAINBOW TX US	197.5	32.26667	-97.7	19961223	9999	9999	0	0	0
GHCND:USC00417388	RAINBOW TX US	197.5	32.26667	-97.7	19961224	9999	9999	0	0	0
GHCND:USC00417388	RAINBOW TX US	197.5	32.26667	-97.7	19961225	9999	9999	0	0	0
GHCND:USC00417388	RAINBOW TX US	197.5	32.26667	-97.7	19961226	9999	9999	0	0	0
GHCND:USC00417388	RAINBOW TX US	197.5	32.26667	-97.7	19961227	9999	9999	0	0	0
GHCND:USC00417388	RAINBOW TX US	197.5	32.26667	-97.7	19961228	9999	9999	0	0	0
GHCND:USC00417388	RAINBOW TX US	197.5	32.26667	-97.7	19961229	9999	9999	0	0	0
GHCND:USC00417388	RAINBOW TX US	197.5	32.26667	-97.7	19961230	9999	9999	0	0	0
GHCND:USC00417388	RAINBOW TX US	197.5	32.26667	-97.7	19961231	9999	9999	0	0	0
GHCND:USC00417388	RAINBOW TX US	197.5	32.26667	-97.7	19970101	9999	9999	0	0	0
GHCND:USC00417388	RAINBOW TX US	197.5	32.26667	-97.7	19970102	9999	9999	0	0	0
GHCND:USC00417388	RAINBOW TX US	197.5	32.26667	-97.7	19970103	9999	9999	0	0	0
GHCND:USC00417388	RAINBOW TX US	197.5	32.26667	-97.7	19970104	9999	9999	0	0	0
GHCND:USC00417388	RAINBOW TX US	197.5	32.26667	-97.7	19970105	9999	9999	0	0	0
GHCND:USC00417388	RAINBOW TX US	197.5	32.26667	-97.7	19970106	9999	9999	0	0	0
GHCND:USC00417388	RAINBOW TX US	197.5	32.26667	-97.7	19970107	9999	9999	89	0	0
GHCND:USC00417388	RAINBOW TX US	197.5	32.26667	-97.7	19970108	9999	9999	114	0	0
GHCND:USC00417388	RAINBOW TX US	197.5	32.26667	-97.7	19970109	9999	9999	0	0	0
GHCND:USC00417388	RAINBOW TX US	197.5	32.26667	-97.7	19970110	9999	9999	0	0	0
GHCND:USC00417388	RAINBOW TX US	197.5	32.26667	-97.7	19970111	9999	9999	0	0	0
GHCND:USC00417388	RAINBOW TX US	197.5	32.26667	-97.7	19970112	9999	9999	0	0	0
GHCND:USC00417388	RAINBOW TX US	197.5	32.26667	-97.7	19970113	9999	9999	8	0	0
GHCND:USC00417388	RAINBOW TX US	197.5	32.26667	-97.7	19970114	9999	9999	0	0	0
GHCND:USC00417388	RAINBOW TX US	197.5	32.26667	-97.7	19970115	9999	9999	0	0	0
GHCND:USC00417388	RAINBOW TX US	197.5	32.26667	-97.7	19970116	9999	9999	0	0	0
GHCND:USC00417388	RAINBOW TX US	197.5	32.26667	-97.7	19970117	9999	9999	0	0	0
GHCND:USC00417388	RAINBOW TX US	197.5	32.26667	-97.7	19970118	9999	9999	0	0	0
GHCND:USC00417388	RAINBOW TX US	197.5	32.26667	-97.7	19970119	9999	9999	0	0	0
GHCND:USC00417388	RAINBOW TX US	197.5	32.26667	-97.7	19970120	9999	9999	0	0	0
GHCND:USC00417388	RAINBOW TX US	197.5	32.26667	-97.7	19970121	9999	9999	0	0	0
GHCND:USC00417388	RAINBOW TX US	197.5	32.26667	-97.7	19970122	9999	9999	0	0	0

STATION	STATION_NAME	ELEVATION	LATITUDE	LONGITUDE	DATE	DAPR	MDPR	PRCP	SNOW	SNWD	
GHCND:USC00417388	RAINBOW TX US	197.5	32.26667	-97.7	19970123	9999	9999	0	0	0	
GHCND:USC00417388	RAINBOW TX US	197.5	32.26667	-97.7	19970124	9999	9999	0	0	0	
GHCND:USC00417388	RAINBOW TX US	197.5	32.26667	-97.7	19970125	9999	9999	0	0	0	
GHCND:USC00417388	RAINBOW TX US	197.5	32.26667	-97.7	19970126	9999	9999	0	0	0	
GHCND:USC00417388	RAINBOW TX US	197.5	32.26667	-97.7	19970127	9999	9999	0	0	0	
GHCND:USC00417388	RAINBOW TX US	197.5	32.26667	-97.7	19970128	9999	9999	0	0	0	
GHCND:USC00417388	RAINBOW TX US	197.5	32.26667	-97.7	19970129	9999	9999	0	0	0	
GHCND:USC00417388	RAINBOW TX US	197.5	32.26667	-97.7	19970130	9999	9999	0	0	0	
GHCND:USC00417388	RAINBOW TX US	197.5	32.26667	-97.7	19970131	9999	9999	0	0	0	
GHCND:USC00417388	RAINBOW TX US	197.5	32.26667	-97.7	19970201	9999	9999	0	0	0	
GHCND:USC00417388	RAINBOW TX US	197.5	32.26667	-97.7	19970202	9999	9999	0	0	0	
GHCND:USC00417388	RAINBOW TX US	197.5	32.26667	-97.7	19970203	9999	9999	0	0	0	
GHCND:USC00417388	RAINBOW TX US	197.5	32.26667	-97.7	19970204	9999	9999	0	0	0	
GHCND:USC00417388	RAINBOW TX US	197.5	32.26667	-97.7	19970205	9999	9999	0	0	0	
GHCND:USC00417388	RAINBOW TX US	197.5	32.26667	-97.7	19970206	9999	9999	48	0	0	
GHCND:USC00417388	RAINBOW TX US	197.5	32.26667	-97.7	19970207	9999	9999	0	0	0	
GHCND:USC00417388	RAINBOW TX US	197.5	32.26667	-97.7	19970208	9999	9999	0	0	0	
GHCND:USC00417388	RAINBOW TX US	197.5	32.26667	-97.7	19970209	9999	9999	0	0	0	
GHCND:USC00417388	RAINBOW TX US	197.5	32.26667	-97.7	19970210	9999	9999	0	0	0	
GHCND:USC00417388	RAINBOW TX US	197.5	32.26667	-97.7	19970211	9999	9999	0	0	0	
GHCND:USC00417388	RAINBOW TX US	197.5	32.26667	-97.7	19970212	9999	9999	297	0	0	
GHCND:USC00417388	RAINBOW TX US	197.5	32.26667	-97.7	19970213	9999	9999	305	0	0	
GHCND:USC00417388	RAINBOW TX US	197.5	32.26667	-97.7	19970214	9999	9999	0	0	0	
GHCND:USC00417388	RAINBOW TX US	197.5	32.26667	-97.7	19970215	9999	9999	0	0	0	
GHCND:USC00417388	RAINBOW TX US	197.5	32.26667	-97.7	19970216	9999	9999	0	0	0	
GHCND:USC00417388	RAINBOW TX US	197.5	32.26667	-97.7	19970217	9999	9999	0	0	0	
GHCND:USC00417388	RAINBOW TX US	197.5	32.26667	-97.7	19970218	9999	9999	0	0	0	
GHCND:USC00417388	RAINBOW TX US	197.5	32.26667	-97.7	19970219	9999	9999	5	0	0	
GHCND:USC00417388	RAINBOW TX US	197.5	32.26667	-97.7	19970220	9999	9999	610	0	0	
GHCND:USC00417388	RAINBOW TX US	197.5	32.26667	-97.7	19970221	9999	9999	178	0	0	
GHCND:USC00417388	RAINBOW TX US	197.5	32.26667	-97.7	19970222	9999	9999	0	0	0	
GHCND:USC00417388	RAINBOW TX US	197.5	32.26667	-97.7	19970223	9999	9999	0	0	0	
GHCND:USC00417388	RAINBOW TX US	197.5	32.26667	-97.7	19970224	9999	9999	0	0	0	
GHCND:USC00417388	RAINBOW TX US	197.5	32.26667	-97.7	19970225	9999	9999	178	0	0	
GHCND:USC00417388	RAINBOW TX US	197.5	32.26667	-97.7	19970226	9999	9999	89	0	0	
GHCND:USC00417388	RAINBOW TX US	197.5	32.26667	-97.7	19970227	9999	9999	0	0	0	
GHCND:USC00417388	RAINBOW TX US	197.5	32.26667	-97.7	19970228	9999	9999	0	0	0	
GHCND:USC00417388	RAINBOW TX US	197.5	32.26667	-97.7	19970301	9999	9999	0	0	0	
GHCND:USC00417388	RAINBOW TX US	197.5	32.26667	-97.7	19970302	9999	9999	140	0	0	
GHCND:USC00417388	RAINBOW TX US	197.5	32.26667	-97.7	19970303	9999	9999	165	0	0	
GHCND:USC00417388	RAINBOW TX US	197.5	32.26667	-97.7	19970304	9999	9999	0	0	0	

STATION	STATION_NAME	ELEVATION	LATITUDE	LONGITUDE	DATE	DAPR	MDPR	PRCP	SNOW	SNWD	
GHCND:USC00417388	RAINBOW TX US	197.5	32.26667	-97.7	19970305	9999	9999	0	0	0	
GHCND:USC00417388	RAINBOW TX US	197.5	32.26667	-97.7	19970306	9999	9999	0	0	0	
GHCND:USC00417388	RAINBOW TX US	197.5	32.26667	-97.7	19970307	9999	9999	0	0	0	
GHCND:USC00417388	RAINBOW TX US	197.5	32.26667	-97.7	19970308	9999	9999	0	0	0	
GHCND:USC00417388	RAINBOW TX US	197.5	32.26667	-97.7	19970309	9999	9999	0	0	0	
GHCND:USC00417388	RAINBOW TX US	197.5	32.26667	-97.7	19970310	9999	9999	114	0	0	
GHCND:USC00417388	RAINBOW TX US	197.5	32.26667	-97.7	19970311	9999	9999	0	0	0	
GHCND:USC00417388	RAINBOW TX US	197.5	32.26667	-97.7	19970312	9999	9999	28	0	0	
GHCND:USC00417388	RAINBOW TX US	197.5	32.26667	-97.7	19970313	9999	9999	175	0	0	
GHCND:USC00417388	RAINBOW TX US	197.5	32.26667	-97.7	19970314	9999	9999	0	0	0	
GHCND:USC00417388	RAINBOW TX US	197.5	32.26667	-97.7	19970315	9999	9999	0	0	0	
GHCND:USC00417388	RAINBOW TX US	197.5	32.26667	-97.7	19970316	9999	9999	0	0	0	
GHCND:USC00417388	RAINBOW TX US	197.5	32.26667	-97.7	19970317	9999	9999	0	0	0	
GHCND:USC00417388	RAINBOW TX US	197.5	32.26667	-97.7	19970318	9999	9999	0	0	0	
GHCND:USC00417388	RAINBOW TX US	197.5	32.26667	-97.7	19970319	9999	9999	0	0	0	
GHCND:USC00417388	RAINBOW TX US	197.5	32.26667	-97.7	19970320	9999	9999	0	0	0	
GHCND:USC00417388	RAINBOW TX US	197.5	32.26667	-97.7	19970321	9999	9999	0	0	0	
GHCND:USC00417388	RAINBOW TX US	197.5	32.26667	-97.7	19970322	9999	9999	0	0	0	
GHCND:USC00417388	RAINBOW TX US	197.5	32.26667	-97.7	19970323	9999	9999	0	0	0	
GHCND:USC00417388	RAINBOW TX US	197.5	32.26667	-97.7	19970324	9999	9999	0	0	0	
GHCND:USC00417388	RAINBOW TX US	197.5	32.26667	-97.7	19970325	9999	9999	145	0	0	
GHCND:USC00417388	RAINBOW TX US	197.5	32.26667	-97.7	19970326	9999	9999	0	0	0	
GHCND:USC00417388	RAINBOW TX US	197.5	32.26667	-97.7	19970327	9999	9999	0	0	0	
GHCND:USC00417388	RAINBOW TX US	197.5	32.26667	-97.7	19970328	9999	9999	0	0	0	
GHCND:USC00417388	RAINBOW TX US	197.5	32.26667	-97.7	19970329	9999	9999	0	0	0	
GHCND:USC00417388	RAINBOW TX US	197.5	32.26667	-97.7	19970330	9999	9999	13	0	0	
GHCND:USC00417388	RAINBOW TX US	197.5	32.26667	-97.7	19970331	9999	9999	0	0	0	
GHCND:USC00417388	RAINBOW TX US	197.5	32.26667	-97.7	19970401	9999	9999	0	0	0	
GHCND:USC00417388	RAINBOW TX US	197.5	32.26667	-97.7	19970402	9999	9999	0	0	0	
GHCND:USC00417388	RAINBOW TX US	197.5	32.26667	-97.7	19970403	9999	9999	0	0	0	
GHCND:USC00417388	RAINBOW TX US	197.5	32.26667	-97.7	19970404	9999	9999	160	0	0	
GHCND:USC00417388	RAINBOW TX US	197.5	32.26667	-97.7	19970405	9999	9999	279	0	0	
GHCND:USC00417388	RAINBOW TX US	197.5	32.26667	-97.7	19970406	9999	9999	0	0	0	
GHCND:USC00417388	RAINBOW TX US	197.5	32.26667	-97.7	19970407	9999	9999	0	0	0	
GHCND:USC00417388	RAINBOW TX US	197.5	32.26667	-97.7	19970408	9999	9999	0	0	0	
GHCND:USC00417388	RAINBOW TX US	197.5	32.26667	-97.7	19970409	9999	9999	0	0	0	
GHCND:USC00417388	RAINBOW TX US	197.5	32.26667	-97.7	19970410	9999	9999	0	0	0	
GHCND:USC00417388	RAINBOW TX US	197.5	32.26667	-97.7	19970411	9999	9999	0	0	0	
GHCND:USC00417388	RAINBOW TX US	197.5	32.26667	-97.7	19970412	9999	9999	51	0	0	
GHCND:USC00417388	RAINBOW TX US	197.5	32.26667	-97.7	19970413	9999	9999	0	0	0	
GHCND:USC00417388	RAINBOW TX US	197.5	32.26667	-97.7	19970414	9999	9999	0	0	0	

STATION	STATION_NAME	ELEVATION	LATITUDE	LONGITUDE	DATE	DAPR	MDPR	PRCP	SNOW	SNWD	
GHCND:USC00417388	RAINBOW TX US	197.5	32.26667	-97.7	19970415	9999	9999	0	0	0	
GHCND:USC00417388	RAINBOW TX US	197.5	32.26667	-97.7	19970416	9999	9999	0	0	0	
GHCND:USC00417388	RAINBOW TX US	197.5	32.26667	-97.7	19970417	9999	9999	0	0	0	
GHCND:USC00417388	RAINBOW TX US	197.5	32.26667	-97.7	19970418	9999	9999	0	0	0	
GHCND:USC00417388	RAINBOW TX US	197.5	32.26667	-97.7	19970419	9999	9999	0	0	0	
GHCND:USC00417388	RAINBOW TX US	197.5	32.26667	-97.7	19970420	9999	9999	0	0	0	
GHCND:USC00417388	RAINBOW TX US	197.5	32.26667	-97.7	19970421	9999	9999	15	0	0	
GHCND:USC00417388	RAINBOW TX US	197.5	32.26667	-97.7	19970422	9999	9999	0	0	0	
GHCND:USC00417388	RAINBOW TX US	197.5	32.26667	-97.7	19970423	9999	9999	0	0	0	
GHCND:USC00417388	RAINBOW TX US	197.5	32.26667	-97.7	19970424	9999	9999	0	0	0	
GHCND:USC00417388	RAINBOW TX US	197.5	32.26667	-97.7	19970425	9999	9999	0	0	0	
GHCND:USC00417388	RAINBOW TX US	197.5	32.26667	-97.7	19970426	9999	9999	411	0	0	
GHCND:USC00417388	RAINBOW TX US	197.5	32.26667	-97.7	19970427	9999	9999	97	0	0	
GHCND:USC00417388	RAINBOW TX US	197.5	32.26667	-97.7	19970428	9999	9999	0	0	0	
GHCND:USC00417388	RAINBOW TX US	197.5	32.26667	-97.7	19970429	9999	9999	0	0	0	
GHCND:USC00417388	RAINBOW TX US	197.5	32.26667	-97.7	19970430	9999	9999	0	0	0	
GHCND:USC00417388	RAINBOW TX US	197.5	32.26667	-97.7	19970501	9999	9999	0	0	0	
GHCND:USC00417388	RAINBOW TX US	197.5	32.26667	-97.7	19970502	9999	9999	0	0	0	
GHCND:USC00417388	RAINBOW TX US	197.5	32.26667	-97.7	19970503	9999	9999	0	0	0	
GHCND:USC00417388	RAINBOW TX US	197.5	32.26667	-97.7	19970504	9999	9999	0	0	0	
GHCND:USC00417388	RAINBOW TX US	197.5	32.26667	-97.7	19970505	9999	9999	0	0	0	
GHCND:USC00417388	RAINBOW TX US	197.5	32.26667	-97.7	19970506	9999	9999	0	0	0	
GHCND:USC00417388	RAINBOW TX US	197.5	32.26667	-97.7	19970507	9999	9999	0	0	0	
GHCND:USC00417388	RAINBOW TX US	197.5	32.26667	-97.7	19970508	9999	9999	0	0	0	
GHCND:USC00417388	RAINBOW TX US	197.5	32.26667	-97.7	19970509	9999	9999	198	0	0	
GHCND:USC00417388	RAINBOW TX US	197.5	32.26667	-97.7	19970510	9999	9999	61	0	0	
GHCND:USC00417388	RAINBOW TX US	197.5	32.26667	-97.7	19970511	9999	9999	0	0	0	
GHCND:USC00417388	RAINBOW TX US	197.5	32.26667	-97.7	19970512	9999	9999	0	0	0	
GHCND:USC00417388	RAINBOW TX US	197.5	32.26667	-97.7	19970513	9999	9999	5	0	0	
GHCND:USC00417388	RAINBOW TX US	197.5	32.26667	-97.7	19970514	9999	9999	0	0	0	
GHCND:USC00417388	RAINBOW TX US	197.5	32.26667	-97.7	19970515	9999	9999	5	0	0	
GHCND:USC00417388	RAINBOW TX US	197.5	32.26667	-97.7	19970516	9999	9999	15	0	0	
GHCND:USC00417388	RAINBOW TX US	197.5	32.26667	-97.7	19970517	9999	9999	0	0	0	
GHCND:USC00417388	RAINBOW TX US	197.5	32.26667	-97.7	19970518	9999	9999	0	0	0	
GHCND:USC00417388	RAINBOW TX US	197.5	32.26667	-97.7	19970519	9999	9999	0	0	0	
GHCND:USC00417388	RAINBOW TX US	197.5	32.26667	-97.7	19970520	9999	9999	30	0	0	
GHCND:USC00417388	RAINBOW TX US	197.5	32.26667	-97.7	19970521	9999	9999	0	0	0	
GHCND:USC00417388	RAINBOW TX US	197.5	32.26667	-97.7	19970522	9999	9999	0	0	0	
GHCND:USC00417388	RAINBOW TX US	197.5	32.26667	-97.7	19970523	9999	9999	0	0	0	
GHCND:USC00417388	RAINBOW TX US	197.5	32.26667	-97.7	19970524	9999	9999	51	0	0	
GHCND:USC00417388	RAINBOW TX US	197.5	32.26667	-97.7	19970525	9999	9999	0	0	0	

STATION	STATION_NAME	ELEVATION	LATITUDE	LONGITUDE	DATE	DAPR	MDPR	PRCP	SNOW	SNWD	
GHCND:USC00417388	RAINBOW TX US	197.5	32.26667	-97.7	19970526	9999	9999	0	0	0	
GHCND:USC00417388	RAINBOW TX US	197.5	32.26667	-97.7	19970527	9999	9999	0	0	0	
GHCND:USC00417388	RAINBOW TX US	197.5	32.26667	-97.7	19970528	9999	9999	0	0	0	
GHCND:USC00417388	RAINBOW TX US	197.5	32.26667	-97.7	19970529	9999	9999	0	0	0	
GHCND:USC00417388	RAINBOW TX US	197.5	32.26667	-97.7	19970530	9999	9999	0	0	0	
GHCND:USC00417388	RAINBOW TX US	197.5	32.26667	-97.7	19970531	9999	9999	66	0	0	
GHCND:USC00417388	RAINBOW TX US	197.5	32.26667	-97.7	19970601	9999	9999	0	0	0	
GHCND:USC00417388	RAINBOW TX US	197.5	32.26667	-97.7	19970602	9999	9999	0	0	0	
GHCND:USC00417388	RAINBOW TX US	197.5	32.26667	-97.7	19970603	9999	9999	0	0	0	
GHCND:USC00417388	RAINBOW TX US	197.5	32.26667	-97.7	19970604	9999	9999	0	0	0	
GHCND:USC00417388	RAINBOW TX US	197.5	32.26667	-97.7	19970605	9999	9999	0	0	0	
GHCND:USC00417388	RAINBOW TX US	197.5	32.26667	-97.7	19970606	9999	9999	0	0	0	
GHCND:USC00417388	RAINBOW TX US	197.5	32.26667	-97.7	19970607	9999	9999	36	0	0	
GHCND:USC00417388	RAINBOW TX US	197.5	32.26667	-97.7	19970608	9999	9999	0	0	0	
GHCND:USC00417388	RAINBOW TX US	197.5	32.26667	-97.7	19970609	9999	9999	81	0	0	
GHCND:USC00417388	RAINBOW TX US	197.5	32.26667	-97.7	19970610	9999	9999	368	0	0	
GHCND:USC00417388	RAINBOW TX US	197.5	32.26667	-97.7	19970611	9999	9999	0	0	0	
GHCND:USC00417388	RAINBOW TX US	197.5	32.26667	-97.7	19970612	9999	9999	0	0	0	
GHCND:USC00417388	RAINBOW TX US	197.5	32.26667	-97.7	19970613	9999	9999	0	0	0	
GHCND:USC00417388	RAINBOW TX US	197.5	32.26667	-97.7	19970614	9999	9999	0	0	0	
GHCND:USC00417388	RAINBOW TX US	197.5	32.26667	-97.7	19970615	9999	9999	64	0	0	
GHCND:USC00417388	RAINBOW TX US	197.5	32.26667	-97.7	19970616	9999	9999	0	0	0	
GHCND:USC00417388	RAINBOW TX US	197.5	32.26667	-97.7	19970617	9999	9999	53	0	0	
GHCND:USC00417388	RAINBOW TX US	197.5	32.26667	-97.7	19970618	9999	9999	0	0	0	
GHCND:USC00417388	RAINBOW TX US	197.5	32.26667	-97.7	19970619	9999	9999	0	0	0	
GHCND:USC00417388	RAINBOW TX US	197.5	32.26667	-97.7	19970620	9999	9999	0	0	0	
GHCND:USC00417388	RAINBOW TX US	197.5	32.26667	-97.7	19970621	9999	9999	0	0	0	
GHCND:USC00417388	RAINBOW TX US	197.5	32.26667	-97.7	19970622	9999	9999	51	0	0	
GHCND:USC00417388	RAINBOW TX US	197.5	32.26667	-97.7	19970623	9999	9999	287	0	0	
GHCND:USC00417388	RAINBOW TX US	197.5	32.26667	-97.7	19970624	9999	9999	0	0	0	
GHCND:USC00417388	RAINBOW TX US	197.5	32.26667	-97.7	19970625	9999	9999	0	0	0	
GHCND:USC00417388	RAINBOW TX US	197.5	32.26667	-97.7	19970626	9999	9999	0	0	0	
GHCND:USC00417388	RAINBOW TX US	197.5	32.26667	-97.7	19970627	9999	9999	0	0	0	
GHCND:USC00417388	RAINBOW TX US	197.5	32.26667	-97.7	19970628	9999	9999	0	0	0	
GHCND:USC00417388	RAINBOW TX US	197.5	32.26667	-97.7	19970629	9999	9999	0	0	0	
GHCND:USC00417388	RAINBOW TX US	197.5	32.26667	-97.7	19970630	9999	9999	0	0	0	
GHCND:USC00417388	RAINBOW TX US	197.5	32.26667	-97.7	19970701	9999	9999	0	0	0	
GHCND:USC00417388	RAINBOW TX US	197.5	32.26667	-97.7	19970702	9999	9999	0	0	0	
GHCND:USC00417388	RAINBOW TX US	197.5	32.26667	-97.7	19970703	9999	9999	0	0	0	
GHCND:USC00417388	RAINBOW TX US	197.5	32.26667	-97.7	19970704	9999	9999	0	0	0	
GHCND:USC00417388	RAINBOW TX US	197.5	32.26667	-97.7	19970705	9999	9999	0	0	0	



STATION	STATION_NAME	ELEVATION	LATITUDE	LONGITUDE	DATE	DAPR	MDPR	PRCP	SNOW	SNWD
GHCND:USC00417388	RAINBOW TX US	197.5	32.26667	-97.7	19970706	9999	9999	89	0	0
GHCND:USC00417388	RAINBOW TX US	197.5	32.26667	-97.7	19970707	9999	9999	43	0	0
GHCND:USC00417388	RAINBOW TX US	197.5	32.26667	-97.7	19970708	9999	9999	0	0	0
GHCND:USC00417388	RAINBOW TX US	197.5	32.26667	-97.7	19970709	9999	9999	0	0	0
GHCND:USC00417388	RAINBOW TX US	197.5	32.26667	-97.7	19970710	9999	9999	0	0	0
GHCND:USC00417388	RAINBOW TX US	197.5	32.26667	-97.7	19970711	9999	9999	0	0	0
GHCND:USC00417388	RAINBOW TX US	197.5	32.26667	-97.7	19970712	9999	9999	0	0	0
GHCND:USC00417388	RAINBOW TX US	197.5	32.26667	-97.7	19970713	9999	9999	0	0	0
GHCND:USC00417388	RAINBOW TX US	197.5	32.26667	-97.7	19970714	9999	9999	0	0	0
GHCND:USC00417388	RAINBOW TX US	197.5	32.26667	-97.7	19970715	9999	9999	0	0	0
GHCND:USC00417388	RAINBOW TX US	197.5	32.26667	-97.7	19970716	9999	9999	0	0	0
GHCND:USC00417388	RAINBOW TX US	197.5	32.26667	-97.7	19970717	9999	9999	0	0	0
GHCND:USC00417388	RAINBOW TX US	197.5	32.26667	-97.7	19970718	9999	9999	0	0	0
GHCND:USC00417388	RAINBOW TX US	197.5	32.26667	-97.7	19970719	9999	9999	0	0	0
GHCND:USC00417388	RAINBOW TX US	197.5	32.26667	-97.7	19970720	9999	9999	0	0	0
GHCND:USC00417388	RAINBOW TX US	197.5	32.26667	-97.7	19970721	9999	9999	0	0	0
GHCND:USC00417388	RAINBOW TX US	197.5	32.26667	-97.7	19970722	9999	9999	0	0	0
GHCND:USC00417388	RAINBOW TX US	197.5	32.26667	-97.7	19970723	9999	9999	0	0	0
GHCND:USC00417388	RAINBOW TX US	197.5	32.26667	-97.7	19970724	9999	9999	0	0	0
GHCND:USC00417388	RAINBOW TX US	197.5	32.26667	-97.7	19970725	9999	9999	0	0	0
GHCND:USC00417388	RAINBOW TX US	197.5	32.26667	-97.7	19970726	9999	9999	0	0	0
GHCND:USC00417388	RAINBOW TX US	197.5	32.26667	-97.7	19970727	9999	9999	0	0	0
GHCND:USC00417388	RAINBOW TX US	197.5	32.26667	-97.7	19970728	9999	9999	0	0	0
GHCND:USC00417388	RAINBOW TX US	197.5	32.26667	-97.7	19970729	9999	9999	0	0	0
GHCND:USC00417388	RAINBOW TX US	197.5	32.26667	-97.7	19970730	9999	9999	0	0	0
GHCND:USC00417388	RAINBOW TX US	197.5	32.26667	-97.7	19970731	9999	9999	0	0	0
GHCND:USC00417388	RAINBOW TX US	197.5	32.26667	-97.7	19970801	9999	9999	0	0	9999
GHCND:USC00417388	RAINBOW TX US	197.5	32.26667	-97.7	19970802	9999	9999	0	0	0
GHCND:USC00417388	RAINBOW TX US	197.5	32.26667	-97.7	19970803	9999	9999	0	0	0
GHCND:USC00417388	RAINBOW TX US	197.5	32.26667	-97.7	19970804	9999	9999	0	0	0
GHCND:USC00417388	RAINBOW TX US	197.5	32.26667	-97.7	19970805	9999	9999	0	0	0
GHCND:USC00417388	RAINBOW TX US	197.5	32.26667	-97.7	19970806	9999	9999	0	0	0
GHCND:USC00417388	RAINBOW TX US	197.5	32.26667	-97.7	19970807	9999	9999	51	0	0
GHCND:USC00417388	RAINBOW TX US	197.5	32.26667	-97.7	19970808	9999	9999	396	0	0
GHCND:USC00417388	RAINBOW TX US	197.5	32.26667	-97.7	19970809	9999	9999	0	0	0
GHCND:USC00417388	RAINBOW TX US	197.5	32.26667	-97.7	19970810	9999	9999	0	0	0
GHCND:USC00417388	RAINBOW TX US	197.5	32.26667	-97.7	19970811	9999	9999	0	0	0
GHCND:USC00417388	RAINBOW TX US	197.5	32.26667	-97.7	19970812	9999	9999	0	0	0
GHCND:USC00417388	RAINBOW TX US	197.5	32.26667	-97.7	19970813	9999	9999	0	0	0
GHCND:USC00417388	RAINBOW TX US	197.5	32.26667	-97.7	19970814	9999	9999	0	0	0
GHCND:USC00417388	RAINBOW TX US	197.5	32.26667	-97.7	19970815	9999	9999	0	0	0

STATION	STATION_NAME	ELEVATION	LATITUDE	LONGITUDE	DATE	DAPR	MDPR	PRCP	SNOW	SNWD	
GHCND:USC00417388	RAINBOW TX US	197.5	32.26667	-97.7	19970816	9999	9999	0	0	0	
GHCND:USC00417388	RAINBOW TX US	197.5	32.26667	-97.7	19970817	9999	9999	0	0	0	
GHCND:USC00417388	RAINBOW TX US	197.5	32.26667	-97.7	19970818	9999	9999	0	0	0	
GHCND:USC00417388	RAINBOW TX US	197.5	32.26667	-97.7	19970819	9999	9999	0	0	0	
GHCND:USC00417388	RAINBOW TX US	197.5	32.26667	-97.7	19970820	9999	9999	0	0	0	
GHCND:USC00417388	RAINBOW TX US	197.5	32.26667	-97.7	19970821	9999	9999	0	0	0	
GHCND:USC00417388	RAINBOW TX US	197.5	32.26667	-97.7	19970822	9999	9999	0	0	0	
GHCND:USC00417388	RAINBOW TX US	197.5	32.26667	-97.7	19970823	9999	9999	0	0	0	
GHCND:USC00417388	RAINBOW TX US	197.5	32.26667	-97.7	19970824	9999	9999	0	0	0	
GHCND:USC00417388	RAINBOW TX US	197.5	32.26667	-97.7	19970825	9999	9999	0	0	0	
GHCND:USC00417388	RAINBOW TX US	197.5	32.26667	-97.7	19970826	9999	9999	0	0	0	
GHCND:USC00417388	RAINBOW TX US	197.5	32.26667	-97.7	19970827	9999	9999	0	0	0	
GHCND:USC00417388	RAINBOW TX US	197.5	32.26667	-97.7	19970828	9999	9999	0	0	0	
GHCND:USC00417388	RAINBOW TX US	197.5	32.26667	-97.7	19970829	9999	9999	0	0	0	
GHCND:USC00417388	RAINBOW TX US	197.5	32.26667	-97.7	19970830	9999	9999	0	0	0	
GHCND:USC00417388	RAINBOW TX US	197.5	32.26667	-97.7	19970831	9999	9999	0	0	0	
GHCND:USC00417388	RAINBOW TX US	197.5	32.26667	-97.7	19970901	9999	9999	0	0	0	
GHCND:USC00417388	RAINBOW TX US	197.5	32.26667	-97.7	19970902	9999	9999	0	0	0	
GHCND:USC00417388	RAINBOW TX US	197.5	32.26667	-97.7	19970903	9999	9999	0	0	0	
GHCND:USC00417388	RAINBOW TX US	197.5	32.26667	-97.7	19970904	9999	9999	10	0	0	
GHCND:USC00417388	RAINBOW TX US	197.5	32.26667	-97.7	19970905	9999	9999	25	0	0	
GHCND:USC00417388	RAINBOW TX US	197.5	32.26667	-97.7	19970906	9999	9999	0	0	0	
GHCND:USC00417388	RAINBOW TX US	197.5	32.26667	-97.7	19970907	9999	9999	0	0	0	
GHCND:USC00417388	RAINBOW TX US	197.5	32.26667	-97.7	19970908	9999	9999	0	0	0	
GHCND:USC00417388	RAINBOW TX US	197.5	32.26667	-97.7	19970909	9999	9999	0	0	0	
GHCND:USC00417388	RAINBOW TX US	197.5	32.26667	-97.7	19970910	9999	9999	0	0	0	
GHCND:USC00417388	RAINBOW TX US	197.5	32.26667	-97.7	19970911	9999	9999	0	0	0	
GHCND:USC00417388	RAINBOW TX US	197.5	32.26667	-97.7	19970912	9999	9999	0	0	0	
GHCND:USC00417388	RAINBOW TX US	197.5	32.26667	-97.7	19970913	9999	9999	0	0	0	
GHCND:USC00417388	RAINBOW TX US	197.5	32.26667	-97.7	19970914	9999	9999	0	0	0	
GHCND:USC00417388	RAINBOW TX US	197.5	32.26667	-97.7	19970915	9999	9999	0	0	0	
GHCND:USC00417388	RAINBOW TX US	197.5	32.26667	-97.7	19970916	9999	9999	0	0	0	
GHCND:USC00417388	RAINBOW TX US	197.5	32.26667	-97.7	19970917	9999	9999	0	0	0	
GHCND:USC00417388	RAINBOW TX US	197.5	32.26667	-97.7	19970918	9999	9999	0	0	0	
GHCND:USC00417388	RAINBOW TX US	197.5	32.26667	-97.7	19970919	9999	9999	0	0	0	
GHCND:USC00417388	RAINBOW TX US	197.5	32.26667	-97.7	19970920	9999	9999	0	0	0	
GHCND:USC00417388	RAINBOW TX US	197.5	32.26667	-97.7	19970921	9999	9999	0	0	0	
GHCND:USC00417388	RAINBOW TX US	197.5	32.26667	-97.7	19970922	9999	9999	0	0	0	
GHCND:USC00417388	RAINBOW TX US	197.5	32.26667	-97.7	19970923	9999	9999	53	0	0	
GHCND:USC00417388	RAINBOW TX US	197.5	32.26667	-97.7	19970924	9999	9999	0	0	0	
GHCND:USC00417388	RAINBOW TX US	197.5	32.26667	-97.7	19970925	9999	9999	0	0	0	

STATION	STATION_NAME	ELEVATION	LATITUDE	LONGITUDE	DATE	DAPR	MDPR	PRCP	SNOW	SNWD	
GHCND:USC00417388	RAINBOW TX US	197.5	32.26667	-97.7	19970926	9999	9999	0	0	0	
GHCND:USC00417388	RAINBOW TX US	197.5	32.26667	-97.7	19970927	9999	9999	0	0	0	
GHCND:USC00417388	RAINBOW TX US	197.5	32.26667	-97.7	19970928	9999	9999	0	0	0	
GHCND:USC00417388	RAINBOW TX US	197.5	32.26667	-97.7	19970929	9999	9999	0	0	0	
GHCND:USC00417388	RAINBOW TX US	197.5	32.26667	-97.7	19970930	9999	9999	0	0	0	
GHCND:USC00417388	RAINBOW TX US	197.5	32.26667	-97.7	19971001	9999	9999	0	0	0	
GHCND:USC00417388	RAINBOW TX US	197.5	32.26667	-97.7	19971002	9999	9999	0	0	0	
GHCND:USC00417388	RAINBOW TX US	197.5	32.26667	-97.7	19971003	9999	9999	0	0	0	
GHCND:USC00417388	RAINBOW TX US	197.5	32.26667	-97.7	19971004	9999	9999	0	0	0	
GHCND:USC00417388	RAINBOW TX US	197.5	32.26667	-97.7	19971005	9999	9999	0	0	0	
GHCND:USC00417388	RAINBOW TX US	197.5	32.26667	-97.7	19971006	9999	9999	0	0	0	
GHCND:USC00417388	RAINBOW TX US	197.5	32.26667	-97.7	19971007	9999	9999	94	0	0	
GHCND:USC00417388	RAINBOW TX US	197.5	32.26667	-97.7	19971008	9999	9999	56	0	0	
GHCND:USC00417388	RAINBOW TX US	197.5	32.26667	-97.7	19971009	9999	9999	13	0	0	
GHCND:USC00417388	RAINBOW TX US	197.5	32.26667	-97.7	19971010	9999	9999	8	0	0	
GHCND:USC00417388	RAINBOW TX US	197.5	32.26667	-97.7	19971011	9999	9999	8	0	0	
GHCND:USC00417388	RAINBOW TX US	197.5	32.26667	-97.7	19971012	9999	9999	203	0	0	
GHCND:USC00417388	RAINBOW TX US	197.5	32.26667	-97.7	19971013	9999	9999	224	0	0	
GHCND:USC00417388	RAINBOW TX US	197.5	32.26667	-97.7	19971014	9999	9999	0	0	0	
GHCND:USC00417388	RAINBOW TX US	197.5	32.26667	-97.7	19971015	9999	9999	0	0	0	
GHCND:USC00417388	RAINBOW TX US	197.5	32.26667	-97.7	19971016	9999	9999	0	0	0	
GHCND:USC00417388	RAINBOW TX US	197.5	32.26667	-97.7	19971017	9999	9999	0	0	0	
GHCND:USC00417388	RAINBOW TX US	197.5	32.26667	-97.7	19971018	9999	9999	0	0	0	
GHCND:USC00417388	RAINBOW TX US	197.5	32.26667	-97.7	19971019	9999	9999	0	0	0	
GHCND:USC00417388	RAINBOW TX US	197.5	32.26667	-97.7	19971020	9999	9999	0	0	0	
GHCND:USC00417388	RAINBOW TX US	197.5	32.26667	-97.7	19971021	9999	9999	0	0	0	
GHCND:USC00417388	RAINBOW TX US	197.5	32.26667	-97.7	19971022	9999	9999	33	0	0	
GHCND:USC00417388	RAINBOW TX US	197.5	32.26667	-97.7	19971023	9999	9999	5	0	0	
GHCND:USC00417388	RAINBOW TX US	197.5	32.26667	-97.7	19971024	9999	9999	394	0	0	
GHCND:USC00417388	RAINBOW TX US	197.5	32.26667	-97.7	19971025	9999	9999	0	0	0	
GHCND:USC00417388	RAINBOW TX US	197.5	32.26667	-97.7	19971026	9999	9999	0	0	0	
GHCND:USC00417388	RAINBOW TX US	197.5	32.26667	-97.7	19971027	9999	9999	0	0	0	
GHCND:USC00417388	RAINBOW TX US	197.5	32.26667	-97.7	19971028	9999	9999	0	0	0	
GHCND:USC00417388	RAINBOW TX US	197.5	32.26667	-97.7	19971029	9999	9999	0	0	0	
GHCND:USC00417388	RAINBOW TX US	197.5	32.26667	-97.7	19971030	9999	9999	0	0	0	
GHCND:USC00417388	RAINBOW TX US	197.5	32.26667	-97.7	19971031	9999	9999	0	0	0	
GHCND:USC00417388	RAINBOW TX US	197.5	32.26667	-97.7	19971101	9999	9999	0	0	0	
GHCND:USC00417388	RAINBOW TX US	197.5	32.26667	-97.7	19971102	9999	9999	0	0	0	
GHCND:USC00417388	RAINBOW TX US	197.5	32.26667	-97.7	19971103	9999	9999	0	0	0	
GHCND:USC00417388	RAINBOW TX US	197.5	32.26667	-97.7	19971104	9999	9999	0	0	0	
GHCND:USC00417388	RAINBOW TX US	197.5	32.26667	-97.7	19971105	9999	9999	0	0	0	

STATION	STATION_NAME	ELEVATION	LATITUDE	LONGITUDE	DATE	DAPR	MDPR	PRCP	SNOW	SNWD
GHCND:USC00417388	RAINBOW TX US	197.5	32.26667	-97.7	19971106	9999	9999	0	0	0
GHCND:USC00417388	RAINBOW TX US	197.5	32.26667	-97.7	19971107	9999	9999	0	0	0
GHCND:USC00417388	RAINBOW TX US	197.5	32.26667	-97.7	19971108	9999	9999	0	0	0
GHCND:USC00417388	RAINBOW TX US	197.5	32.26667	-97.7	19971109	9999	9999	8	0	0
GHCND:USC00417388	RAINBOW TX US	197.5	32.26667	-97.7	19971110	9999	9999	10	0	0
GHCND:USC00417388	RAINBOW TX US	197.5	32.26667	-97.7	19971111	9999	9999	0	0	0
GHCND:USC00417388	RAINBOW TX US	197.5	32.26667	-97.7	19971112	9999	9999	142	0	0
GHCND:USC00417388	RAINBOW TX US	197.5	32.26667	-97.7	19971113	9999	9999	79	0	0
GHCND:USC00417388	RAINBOW TX US	197.5	32.26667	-97.7	19971114	9999	9999	3	0	0
GHCND:USC00417388	RAINBOW TX US	197.5	32.26667	-97.7	19971115	9999	9999	0	0	0
GHCND:USC00417388	RAINBOW TX US	197.5	32.26667	-97.7	19971116	9999	9999	0	0	0
GHCND:USC00417388	RAINBOW TX US	197.5	32.26667	-97.7	19971117	9999	9999	0	0	0
GHCND:USC00417388	RAINBOW TX US	197.5	32.26667	-97.7	19971118	9999	9999	0	0	0
GHCND:USC00417388	RAINBOW TX US	197.5	32.26667	-97.7	19971119	9999	9999	0	0	0
GHCND:USC00417388	RAINBOW TX US	197.5	32.26667	-97.7	19971120	9999	9999	0	0	0
GHCND:USC00417388	RAINBOW TX US	197.5	32.26667	-97.7	19971121	9999	9999	0	0	0
GHCND:USC00417388	RAINBOW TX US	197.5	32.26667	-97.7	19971122	9999	9999	0	0	0
GHCND:USC00417388	RAINBOW TX US	197.5	32.26667	-97.7	19971123	9999	9999	0	0	0
GHCND:USC00417388	RAINBOW TX US	197.5	32.26667	-97.7	19971124	9999	9999	0	0	0
GHCND:USC00417388	RAINBOW TX US	197.5	32.26667	-97.7	19971125	9999	9999	0	0	0
GHCND:USC00417388	RAINBOW TX US	197.5	32.26667	-97.7	19971126	9999	9999	0	0	0
GHCND:USC00417388	RAINBOW TX US	197.5	32.26667	-97.7	19971127	9999	9999	0	0	0
GHCND:USC00417388	RAINBOW TX US	197.5	32.26667	-97.7	19971128	9999	9999	76	0	0
GHCND:USC00417388	RAINBOW TX US	197.5	32.26667	-97.7	19971129	9999	9999	0	0	0
GHCND:USC00417388	RAINBOW TX US	197.5	32.26667	-97.7	19971130	9999	9999	0	0	0
GHCND:USC00417388	RAINBOW TX US	197.5	32.26667	-97.7	19971201	9999	9999	0	0	0
GHCND:USC00417388	RAINBOW TX US	197.5	32.26667	-97.7	19971202	9999	9999	0	0	0
GHCND:USC00417388	RAINBOW TX US	197.5	32.26667	-97.7	19971203	9999	9999	191	0	0
GHCND:USC00417388	RAINBOW TX US	197.5	32.26667	-97.7	19971204	9999	9999	0	0	0
GHCND:USC00417388	RAINBOW TX US	197.5	32.26667	-97.7	19971205	9999	9999	0	0	0
GHCND:USC00417388	RAINBOW TX US	197.5	32.26667	-97.7	19971206	9999	9999	0	0	0
GHCND:USC00417388	RAINBOW TX US	197.5	32.26667	-97.7	19971207	9999	9999	0	0	0
GHCND:USC00417388	RAINBOW TX US	197.5	32.26667	-97.7	19971208	9999	9999	180	0	0
GHCND:USC00417388	RAINBOW TX US	197.5	32.26667	-97.7	19971209	9999	9999	0	0	0
GHCND:USC00417388	RAINBOW TX US	197.5	32.26667	-97.7	19971210	9999	9999	0	0	0
GHCND:USC00417388	RAINBOW TX US	197.5	32.26667	-97.7	19971211	9999	9999	0	0	0
GHCND:USC00417388	RAINBOW TX US	197.5	32.26667	-97.7	19971212	9999	9999	0	0	0
GHCND:USC00417388	RAINBOW TX US	197.5	32.26667	-97.7	19971213	9999	9999	0	0	0
GHCND:USC00417388	RAINBOW TX US	197.5	32.26667	-97.7	19971214	9999	9999	0	0	0
GHCND:USC00417388	RAINBOW TX US	197.5	32.26667	-97.7	19971215	9999	9999	0	0	0
GHCND:USC00417388	RAINBOW TX US	197.5	32.26667	-97.7	19971216	9999	9999	0	0	0

STATION	STATION_NAME	ELEVATION	LATITUDE	LONGITUDE	DATE	DAPR	MDPR	PRCP	SNOW	SNWD
GHCND:USC00417388	RAINBOW TX US	197.5	32.26667	-97.7	19971217	9999	9999	0	0	0
GHCND:USC00417388	RAINBOW TX US	197.5	32.26667	-97.7	19971218	9999	9999	0	0	0
GHCND:USC00417388	RAINBOW TX US	197.5	32.26667	-97.7	19971219	9999	9999	0	0	0
GHCND:USC00417388	RAINBOW TX US	197.5	32.26667	-97.7	19971220	9999	9999	122	0	0
GHCND:USC00417388	RAINBOW TX US	197.5	32.26667	-97.7	19971221	9999	9999	457	0	0
GHCND:USC00417388	RAINBOW TX US	197.5	32.26667	-97.7	19971222	9999	9999	0	0	0
GHCND:USC00417388	RAINBOW TX US	197.5	32.26667	-97.7	19971223	9999	9999	0	0	0
GHCND:USC00417388	RAINBOW TX US	197.5	32.26667	-97.7	19971224	9999	9999	64	0	0
GHCND:USC00417388	RAINBOW TX US	197.5	32.26667	-97.7	19971225	9999	9999	0	0	0
GHCND:USC00417388	RAINBOW TX US	197.5	32.26667	-97.7	19971226	9999	9999	30	0	0
GHCND:USC00417388	RAINBOW TX US	197.5	32.26667	-97.7	19971227	9999	9999	0	0	0
GHCND:USC00417388	RAINBOW TX US	197.5	32.26667	-97.7	19971228	9999	9999	0	0	0
GHCND:USC00417388	RAINBOW TX US	197.5	32.26667	-97.7	19971229	9999	9999	0	0	0
GHCND:USC00417388	RAINBOW TX US	197.5	32.26667	-97.7	19971230	9999	9999	0	0	0
GHCND:USC00417388	RAINBOW TX US	197.5	32.26667	-97.7	19971231	9999	9999	0	0	0
GHCND:USC00417388	RAINBOW TX US	197.5	32.26667	-97.7	19980101	9999	9999	0	0	0
GHCND:USC00417388	RAINBOW TX US	197.5	32.26667	-97.7	19980102	9999	9999	0	0	0
GHCND:USC00417388	RAINBOW TX US	197.5	32.26667	-97.7	19980103	9999	9999	0	0	0
GHCND:USC00417388	RAINBOW TX US	197.5	32.26667	-97.7	19980104	9999	9999	38	0	0
GHCND:USC00417388	RAINBOW TX US	197.5	32.26667	-97.7	19980105	9999	9999	33	0	0
GHCND:USC00417388	RAINBOW TX US	197.5	32.26667	-97.7	19980106	9999	9999	46	0	0
GHCND:USC00417388	RAINBOW TX US	197.5	32.26667	-97.7	19980107	9999	9999	155	0	0
GHCND:USC00417388	RAINBOW TX US	197.5	32.26667	-97.7	19980108	9999	9999	13	0	0
GHCND:USC00417388	RAINBOW TX US	197.5	32.26667	-97.7	19980109	9999	9999	3	0	0
GHCND:USC00417388	RAINBOW TX US	197.5	32.26667	-97.7	19980110	9999	9999	0	0	0
GHCND:USC00417388	RAINBOW TX US	197.5	32.26667	-97.7	19980111	9999	9999	0	0	0
GHCND:USC00417388	RAINBOW TX US	197.5	32.26667	-97.7	19980112	9999	9999	13	0	0
GHCND:USC00417388	RAINBOW TX US	197.5	32.26667	-97.7	19980113	9999	9999	0	0	0
GHCND:USC00417388	RAINBOW TX US	197.5	32.26667	-97.7	19980114	9999	9999	0	0	0
GHCND:USC00417388	RAINBOW TX US	197.5	32.26667	-97.7	19980115	9999	9999	0	0	0
GHCND:USC00417388	RAINBOW TX US	197.5	32.26667	-97.7	19980116	9999	9999	0	0	0
GHCND:USC00417388	RAINBOW TX US	197.5	32.26667	-97.7	19980117	9999	9999	0	0	0
GHCND:USC00417388	RAINBOW TX US	197.5	32.26667	-97.7	19980118	9999	9999	0	0	0
GHCND:USC00417388	RAINBOW TX US	197.5	32.26667	-97.7	19980119	9999	9999	0	0	0
GHCND:USC00417388	RAINBOW TX US	197.5	32.26667	-97.7	19980120	9999	9999	0	0	0
GHCND:USC00417388	RAINBOW TX US	197.5	32.26667	-97.7	19980121	9999	9999	0	0	0
GHCND:USC00417388	RAINBOW TX US	197.5	32.26667	-97.7	19980122	9999	9999	13	0	0
GHCND:USC00417388	RAINBOW TX US	197.5	32.26667	-97.7	19980123	9999	9999	0	0	0
GHCND:USC00417388	RAINBOW TX US	197.5	32.26667	-97.7	19980124	9999	9999	0	0	0
GHCND:USC00417388	RAINBOW TX US	197.5	32.26667	-97.7	19980125	9999	9999	0	0	0
GHCND:USC00417388	RAINBOW TX US	197.5	32.26667	-97.7	19980126	9999	9999	0	0	0

STATION	STATION_NAME	ELEVATION	LATITUDE	LONGITUDE	DATE	DAPR	MDPR	PRCP	SNOW	SNWD
GHCND:USC00417388	RAINBOW TX US	197.5	32.26667	-97.7	19980127	9999	9999	0	0	0
GHCND:USC00417388	RAINBOW TX US	197.5	32.26667	-97.7	19980128	9999	9999	0	0	0
GHCND:USC00417388	RAINBOW TX US	197.5	32.26667	-97.7	19980129	9999	9999	0	0	0
GHCND:USC00417388	RAINBOW TX US	197.5	32.26667	-97.7	19980130	9999	9999	0	0	0
GHCND:USC00417388	RAINBOW TX US	197.5	32.26667	-97.7	19980131	9999	9999	0	0	0
GHCND:USC00417388	RAINBOW TX US	197.5	32.26667	-97.7	19980201	9999	9999	102	0	0
GHCND:USC00417388	RAINBOW TX US	197.5	32.26667	-97.7	19980202	9999	9999	0	0	0
GHCND:USC00417388	RAINBOW TX US	197.5	32.26667	-97.7	19980203	9999	9999	0	0	0
GHCND:USC00417388	RAINBOW TX US	197.5	32.26667	-97.7	19980204	9999	9999	0	0	0
GHCND:USC00417388	RAINBOW TX US	197.5	32.26667	-97.7	19980205	9999	9999	18	0	0
GHCND:USC00417388	RAINBOW TX US	197.5	32.26667	-97.7	19980206	9999	9999	0	0	0
GHCND:USC00417388	RAINBOW TX US	197.5	32.26667	-97.7	19980207	9999	9999	0	0	0
GHCND:USC00417388	RAINBOW TX US	197.5	32.26667	-97.7	19980208	9999	9999	0	0	0
GHCND:USC00417388	RAINBOW TX US	197.5	32.26667	-97.7	19980209	9999	9999	0	0	0
GHCND:USC00417388	RAINBOW TX US	197.5	32.26667	-97.7	19980210	9999	9999	0	0	0
GHCND:USC00417388	RAINBOW TX US	197.5	32.26667	-97.7	19980211	9999	9999	38	0	0
GHCND:USC00417388	RAINBOW TX US	197.5	32.26667	-97.7	19980212	9999	9999	0	0	0
GHCND:USC00417388	RAINBOW TX US	197.5	32.26667	-97.7	19980213	9999	9999	76	0	0
GHCND:USC00417388	RAINBOW TX US	197.5	32.26667	-97.7	19980214	9999	9999	0	0	0
GHCND:USC00417388	RAINBOW TX US	197.5	32.26667	-97.7	19980215	9999	9999	0	0	0
GHCND:USC00417388	RAINBOW TX US	197.5	32.26667	-97.7	19980216	9999	9999	46	0	0
GHCND:USC00417388	RAINBOW TX US	197.5	32.26667	-97.7	19980217	9999	9999	5	0	0
GHCND:USC00417388	RAINBOW TX US	197.5	32.26667	-97.7	19980218	9999	9999	0	0	0
GHCND:USC00417388	RAINBOW TX US	197.5	32.26667	-97.7	19980219	9999	9999	56	0	0
GHCND:USC00417388	RAINBOW TX US	197.5	32.26667	-97.7	19980220	9999	9999	0	0	0
GHCND:USC00417388	RAINBOW TX US	197.5	32.26667	-97.7	19980221	9999	9999	0	0	0
GHCND:USC00417388	RAINBOW TX US	197.5	32.26667	-97.7	19980222	9999	9999	330	0	0
GHCND:USC00417388	RAINBOW TX US	197.5	32.26667	-97.7	19980223	9999	9999	0	0	0
GHCND:USC00417388	RAINBOW TX US	197.5	32.26667	-97.7	19980224	9999	9999	0	0	0
GHCND:USC00417388	RAINBOW TX US	197.5	32.26667	-97.7	19980225	9999	9999	0	0	0
GHCND:USC00417388	RAINBOW TX US	197.5	32.26667	-97.7	19980226	9999	9999	673	0	0
GHCND:USC00417388	RAINBOW TX US	197.5	32.26667	-97.7	19980227	9999	9999	0	0	0
GHCND:USC00417388	RAINBOW TX US	197.5	32.26667	-97.7	19980228	9999	9999	0	0	0
GHCND:USC00417388	RAINBOW TX US	197.5	32.26667	-97.7	19980301	9999	9999	0	0	0
GHCND:USC00417388	RAINBOW TX US	197.5	32.26667	-97.7	19980302	9999	9999	0	0	0
GHCND:USC00417388	RAINBOW TX US	197.5	32.26667	-97.7	19980303	9999	9999	0	0	0
GHCND:USC00417388	RAINBOW TX US	197.5	32.26667	-97.7	19980304	9999	9999	0	0	0
GHCND:USC00417388	RAINBOW TX US	197.5	32.26667	-97.7	19980305	9999	9999	0	0	0
GHCND:USC00417388	RAINBOW TX US	197.5	32.26667	-97.7	19980306	9999	9999	0	0	0
GHCND:USC00417388	RAINBOW TX US	197.5	32.26667	-97.7	19980307	9999	9999	56	0	0
GHCND:USC00417388	RAINBOW TX US	197.5	32.26667	-97.7	19980308	9999	9999	51	0	0

STATION	STATION_NAME	ELEVATION	LATITUDE	LONGITUDE	DATE	DAPR	MDPR	PRCP	SNOW	SNWD	
GHCND:USC00417388	RAINBOW TX US	197.5	32.26667	-97.7	19980309	9999	9999	0	0	0	
GHCND:USC00417388	RAINBOW TX US	197.5	32.26667	-97.7	19980310	9999	9999	0	0	0	
GHCND:USC00417388	RAINBOW TX US	197.5	32.26667	-97.7	19980311	9999	9999	0	0	0	
GHCND:USC00417388	RAINBOW TX US	197.5	32.26667	-97.7	19980312	9999	9999	0	0	0	
GHCND:USC00417388	RAINBOW TX US	197.5	32.26667	-97.7	19980313	9999	9999	0	0	0	
GHCND:USC00417388	RAINBOW TX US	197.5	32.26667	-97.7	19980314	9999	9999	0	0	0	
GHCND:USC00417388	RAINBOW TX US	197.5	32.26667	-97.7	19980315	9999	9999	64	0	0	
GHCND:USC00417388	RAINBOW TX US	197.5	32.26667	-97.7	19980316	9999	9999	1041	0	0	
GHCND:USC00417388	RAINBOW TX US	197.5	32.26667	-97.7	19980317	9999	9999	0	0	0	
GHCND:USC00417388	RAINBOW TX US	197.5	32.26667	-97.7	19980318	9999	9999	8	0	0	
GHCND:USC00417388	RAINBOW TX US	197.5	32.26667	-97.7	19980319	9999	9999	0	0	0	
GHCND:USC00417388	RAINBOW TX US	197.5	32.26667	-97.7	19980320	9999	9999	0	0	0	
GHCND:USC00417388	RAINBOW TX US	197.5	32.26667	-97.7	19980321	9999	9999	0	0	0	
GHCND:USC00417388	RAINBOW TX US	197.5	32.26667	-97.7	19980322	9999	9999	0	0	0	
GHCND:USC00417388	RAINBOW TX US	197.5	32.26667	-97.7	19980323	9999	9999	0	0	0	
GHCND:USC00417388	RAINBOW TX US	197.5	32.26667	-97.7	19980324	9999	9999	0	0	0	
GHCND:USC00417388	RAINBOW TX US	197.5	32.26667	-97.7	19980325	9999	9999	0	0	0	
GHCND:USC00417388	RAINBOW TX US	197.5	32.26667	-97.7	19980326	9999	9999	0	0	0	
GHCND:USC00417388	RAINBOW TX US	197.5	32.26667	-97.7	19980327	9999	9999	5	0	0	
GHCND:USC00417388	RAINBOW TX US	197.5	32.26667	-97.7	19980328	9999	9999	0	0	0	
GHCND:USC00417388	RAINBOW TX US	197.5	32.26667	-97.7	19980329	9999	9999	0	0	0	
GHCND:USC00417388	RAINBOW TX US	197.5	32.26667	-97.7	19980330	9999	9999	0	0	0	
GHCND:USC00417388	RAINBOW TX US	197.5	32.26667	-97.7	19980331	9999	9999	51	0	0	
GHCND:USC00417388	RAINBOW TX US	197.5	32.26667	-97.7	19980401	9999	9999	0	0	0	
GHCND:USC00417388	RAINBOW TX US	197.5	32.26667	-97.7	19980402	9999	9999	0	0	0	
GHCND:USC00417388	RAINBOW TX US	197.5	32.26667	-97.7	19980403	9999	9999	0	0	0	
GHCND:USC00417388	RAINBOW TX US	197.5	32.26667	-97.7	19980404	9999	9999	0	0	0	
GHCND:USC00417388	RAINBOW TX US	197.5	32.26667	-97.7	19980405	9999	9999	0	0	0	
GHCND:USC00417388	RAINBOW TX US	197.5	32.26667	-97.7	19980406	9999	9999	0	0	0	
GHCND:USC00417388	RAINBOW TX US	197.5	32.26667	-97.7	19980407	9999	9999	0	0	0	
GHCND:USC00417388	RAINBOW TX US	197.5	32.26667	-97.7	19980408	9999	9999	0	0	0	
GHCND:USC00417388	RAINBOW TX US	197.5	32.26667	-97.7	19980409	9999	9999	0	0	0	
GHCND:USC00417388	RAINBOW TX US	197.5	32.26667	-97.7	19980410	9999	9999	0	0	0	
GHCND:USC00417388	RAINBOW TX US	197.5	32.26667	-97.7	19980411	9999	9999	0	0	0	
GHCND:USC00417388	RAINBOW TX US	197.5	32.26667	-97.7	19980412	9999	9999	0	0	0	
GHCND:USC00417388	RAINBOW TX US	197.5	32.26667	-97.7	19980413	9999	9999	0	0	0	
GHCND:USC00417388	RAINBOW TX US	197.5	32.26667	-97.7	19980414	9999	9999	0	0	0	
GHCND:USC00417388	RAINBOW TX US	197.5	32.26667	-97.7	19980415	9999	9999	0	0	0	
GHCND:USC00417388	RAINBOW TX US	197.5	32.26667	-97.7	19980416	9999	9999	0	0	0	
GHCND:USC00417388	RAINBOW TX US	197.5	32.26667	-97.7	19980417	9999	9999	0	0	0	
GHCND:USC00417388	RAINBOW TX US	197.5	32.26667	-97.7	19980418	9999	9999	0	0	0	

STATION	STATION_NAME	ELEVATION	LATITUDE	LONGITUDE	DATE	DAPR	MDPR	PRCP	SNOW	SNWD
GHCND:USC00417388	RAINBOW TX US	197.5	32.26667	-97.7	19980419	9999	9999	0	0	0
GHCND:USC00417388	RAINBOW TX US	197.5	32.26667	-97.7	19980420	9999	9999	0	0	0
GHCND:USC00417388	RAINBOW TX US	197.5	32.26667	-97.7	19980421	9999	9999	56	0	0
GHCND:USC00417388	RAINBOW TX US	197.5	32.26667	-97.7	19980422	9999	9999	0	0	0
GHCND:USC00417388	RAINBOW TX US	197.5	32.26667	-97.7	19980423	9999	9999	0	0	0
GHCND:USC00417388	RAINBOW TX US	197.5	32.26667	-97.7	19980424	9999	9999	0	0	0
GHCND:USC00417388	RAINBOW TX US	197.5	32.26667	-97.7	19980425	9999	9999	0	0	0
GHCND:USC00417388	RAINBOW TX US	197.5	32.26667	-97.7	19980426	9999	9999	0	0	0
GHCND:USC00417388	RAINBOW TX US	197.5	32.26667	-97.7	19980427	9999	9999	30	0	0
GHCND:USC00417388	RAINBOW TX US	197.5	32.26667	-97.7	19980428	9999	9999	0	0	0
GHCND:USC00417388	RAINBOW TX US	197.5	32.26667	-97.7	19980429	9999	9999	0	0	0
GHCND:USC00417388	RAINBOW TX US	197.5	32.26667	-97.7	19980430	9999	9999	0	0	0
GHCND:USC00417388	RAINBOW TX US	197.5	32.26667	-97.7	19980501	9999	9999	0	0	0
GHCND:USC00417388	RAINBOW TX US	197.5	32.26667	-97.7	19980502	9999	9999	0	0	0
GHCND:USC00417388	RAINBOW TX US	197.5	32.26667	-97.7	19980503	9999	9999	0	0	0
GHCND:USC00417388	RAINBOW TX US	197.5	32.26667	-97.7	19980504	9999	9999	0	0	0
GHCND:USC00417388	RAINBOW TX US	197.5	32.26667	-97.7	19980505	9999	9999	0	0	0
GHCND:USC00417388	RAINBOW TX US	197.5	32.26667	-97.7	19980506	9999	9999	0	0	0
GHCND:USC00417388	RAINBOW TX US	197.5	32.26667	-97.7	19980507	9999	9999	0	0	0
GHCND:USC00417388	RAINBOW TX US	197.5	32.26667	-97.7	19980508	9999	9999	0	0	0
GHCND:USC00417388	RAINBOW TX US	197.5	32.26667	-97.7	19980509	9999	9999	0	0	0
GHCND:USC00417388	RAINBOW TX US	197.5	32.26667	-97.7	19980510	9999	9999	0	0	0
GHCND:USC00417388	RAINBOW TX US	197.5	32.26667	-97.7	19980511	9999	9999	0	0	0
GHCND:USC00417388	RAINBOW TX US	197.5	32.26667	-97.7	19980512	9999	9999	0	0	0
GHCND:USC00417388	RAINBOW TX US	197.5	32.26667	-97.7	19980513	9999	9999	0	0	0
GHCND:USC00417388	RAINBOW TX US	197.5	32.26667	-97.7	19980514	9999	9999	0	0	0
GHCND:USC00417388	RAINBOW TX US	197.5	32.26667	-97.7	19980515	9999	9999	0	0	0
GHCND:USC00417388	RAINBOW TX US	197.5	32.26667	-97.7	19980516	9999	9999	0	0	0
GHCND:USC00417388	RAINBOW TX US	197.5	32.26667	-97.7	19980517	9999	9999	0	0	0
GHCND:USC00417388	RAINBOW TX US	197.5	32.26667	-97.7	19980518	9999	9999	0	0	0
GHCND:USC00417388	RAINBOW TX US	197.5	32.26667	-97.7	19980519	9999	9999	0	0	0
GHCND:USC00417388	RAINBOW TX US	197.5	32.26667	-97.7	19980520	9999	9999	0	0	0
GHCND:USC00417388	RAINBOW TX US	197.5	32.26667	-97.7	19980521	9999	9999	0	0	0
GHCND:USC00417388	RAINBOW TX US	197.5	32.26667	-97.7	19980522	9999	9999	0	0	0
GHCND:USC00417388	RAINBOW TX US	197.5	32.26667	-97.7	19980523	9999	9999	0	0	0
GHCND:USC00417388	RAINBOW TX US	197.5	32.26667	-97.7	19980524	9999	9999	0	0	0
GHCND:USC00417388	RAINBOW TX US	197.5	32.26667	-97.7	19980525	9999	9999	0	0	0
GHCND:USC00417388	RAINBOW TX US	197.5	32.26667	-97.7	19980526	9999	9999	38	0	0
GHCND:USC00417388	RAINBOW TX US	197.5	32.26667	-97.7	19980527	9999	9999	406	0	0
GHCND:USC00417388	RAINBOW TX US	197.5	32.26667	-97.7	19980528	9999	9999	0	0	0
GHCND:USC00417388	RAINBOW TX US	197.5	32.26667	-97.7	19980529	9999	9999	0	0	0



STATION	STATION_NAME	ELEVATION	LATITUDE	LONGITUDE	DATE	DAPR	MDPR	PRCP	SNOW	SNWD	
GHCND:USC00417388	RAINBOW TX US	197.5	32.26667	-97.7	19980530	9999	9999	0	0	0	
GHCND:USC00417388	RAINBOW TX US	197.5	32.26667	-97.7	19980531	9999	9999	0	0	0	
GHCND:USC00417388	RAINBOW TX US	197.5	32.26667	-97.7	19980601	9999	9999	0	0	0	
GHCND:USC00417388	RAINBOW TX US	197.5	32.26667	-97.7	19980602	9999	9999	0	0	0	
GHCND:USC00417388	RAINBOW TX US	197.5	32.26667	-97.7	19980603	9999	9999	0	0	0	
GHCND:USC00417388	RAINBOW TX US	197.5	32.26667	-97.7	19980604	9999	9999	0	0	0	
GHCND:USC00417388	RAINBOW TX US	197.5	32.26667	-97.7	19980605	9999	9999	312	0	0	
GHCND:USC00417388	RAINBOW TX US	197.5	32.26667	-97.7	19980606	9999	9999	0	0	0	
GHCND:USC00417388	RAINBOW TX US	197.5	32.26667	-97.7	19980607	9999	9999	0	0	0	
GHCND:USC00417388	RAINBOW TX US	197.5	32.26667	-97.7	19980608	9999	9999	0	0	0	
GHCND:USC00417388	RAINBOW TX US	197.5	32.26667	-97.7	19980609	9999	9999	0	0	0	
GHCND:USC00417388	RAINBOW TX US	197.5	32.26667	-97.7	19980610	9999	9999	0	0	0	
GHCND:USC00417388	RAINBOW TX US	197.5	32.26667	-97.7	19980611	9999	9999	180	0	0	
GHCND:USC00417388	RAINBOW TX US	197.5	32.26667	-97.7	19980612	9999	9999	0	0	0	
GHCND:USC00417388	RAINBOW TX US	197.5	32.26667	-97.7	19980613	9999	9999	0	0	0	
GHCND:USC00417388	RAINBOW TX US	197.5	32.26667	-97.7	19980614	9999	9999	0	0	0	
GHCND:USC00417388	RAINBOW TX US	197.5	32.26667	-97.7	19980615	9999	9999	0	0	0	
GHCND:USC00417388	RAINBOW TX US	197.5	32.26667	-97.7	19980616	9999	9999	0	0	0	
GHCND:USC00417388	RAINBOW TX US	197.5	32.26667	-97.7	19980617	9999	9999	0	0	0	
GHCND:USC00417388	RAINBOW TX US	197.5	32.26667	-97.7	19980618	9999	9999	0	0	0	
GHCND:USC00417388	RAINBOW TX US	197.5	32.26667	-97.7	19980619	9999	9999	0	0	0	
GHCND:USC00417388	RAINBOW TX US	197.5	32.26667	-97.7	19980620	9999	9999	0	0	0	
GHCND:USC00417388	RAINBOW TX US	197.5	32.26667	-97.7	19980621	9999	9999	0	0	0	
GHCND:USC00417388	RAINBOW TX US	197.5	32.26667	-97.7	19980622	9999	9999	0	0	0	
GHCND:USC00417388	RAINBOW TX US	197.5	32.26667	-97.7	19980623	9999	9999	0	0	0	
GHCND:USC00417388	RAINBOW TX US	197.5	32.26667	-97.7	19980624	9999	9999	0	0	0	
GHCND:USC00417388	RAINBOW TX US	197.5	32.26667	-97.7	19980625	9999	9999	0	0	0	
GHCND:USC00417388	RAINBOW TX US	197.5	32.26667	-97.7	19980626	9999	9999	0	0	0	
GHCND:USC00417388	RAINBOW TX US	197.5	32.26667	-97.7	19980627	9999	9999	0	0	0	
GHCND:USC00417388	RAINBOW TX US	197.5	32.26667	-97.7	19980628	9999	9999	0	0	0	
GHCND:USC00417388	RAINBOW TX US	197.5	32.26667	-97.7	19980629	9999	9999	0	0	0	
GHCND:USC00417388	RAINBOW TX US	197.5	32.26667	-97.7	19980630	9999	9999	0	0	0	
GHCND:USC00417388	RAINBOW TX US	197.5	32.26667	-97.7	19980701	9999	9999	0	0	0	
GHCND:USC00417388	RAINBOW TX US	197.5	32.26667	-97.7	19980702	9999	9999	0	0	0	
GHCND:USC00417388	RAINBOW TX US	197.5	32.26667	-97.7	19980703	9999	9999	0	0	0	
GHCND:USC00417388	RAINBOW TX US	197.5	32.26667	-97.7	19980704	9999	9999	0	0	0	
GHCND:USC00417388	RAINBOW TX US	197.5	32.26667	-97.7	19980705	9999	9999	221	0	0	
GHCND:USC00417388	RAINBOW TX US	197.5	32.26667	-97.7	19980706	9999	9999	0	0	0	
GHCND:USC00417388	RAINBOW TX US	197.5	32.26667	-97.7	19980707	9999	9999	0	0	0	
GHCND:USC00417388	RAINBOW TX US	197.5	32.26667	-97.7	19980708	9999	9999	0	0	0	
GHCND:USC00417388	RAINBOW TX US	197.5	32.26667	-97.7	19980709	9999	9999	0	0	0	

STATION	STATION_NAME	ELEVATION	LATITUDE	LONGITUDE	DATE	DAPR	MDPR	PRCP	SNOW	SNWD	
GHCND:USC00417388	RAINBOW TX US	197.5	32.26667	-97.7	19980710	9999	9999	0	0	0	
GHCND:USC00417388	RAINBOW TX US	197.5	32.26667	-97.7	19980711	9999	9999	0	0	0	
GHCND:USC00417388	RAINBOW TX US	197.5	32.26667	-97.7	19980712	9999	9999	0	0	0	
GHCND:USC00417388	RAINBOW TX US	197.5	32.26667	-97.7	19980713	9999	9999	0	0	0	
GHCND:USC00417388	RAINBOW TX US	197.5	32.26667	-97.7	19980714	9999	9999	0	0	0	
GHCND:USC00417388	RAINBOW TX US	197.5	32.26667	-97.7	19980715	9999	9999	13	0	0	
GHCND:USC00417388	RAINBOW TX US	197.5	32.26667	-97.7	19980716	9999	9999	0	0	0	
GHCND:USC00417388	RAINBOW TX US	197.5	32.26667	-97.7	19980717	9999	9999	0	0	0	
GHCND:USC00417388	RAINBOW TX US	197.5	32.26667	-97.7	19980718	9999	9999	0	0	0	
GHCND:USC00417388	RAINBOW TX US	197.5	32.26667	-97.7	19980719	9999	9999	0	0	0	
GHCND:USC00417388	RAINBOW TX US	197.5	32.26667	-97.7	19980720	9999	9999	0	0	0	
GHCND:USC00417388	RAINBOW TX US	197.5	32.26667	-97.7	19980721	9999	9999	0	0	0	
GHCND:USC00417388	RAINBOW TX US	197.5	32.26667	-97.7	19980722	9999	9999	0	0	0	
GHCND:USC00417388	RAINBOW TX US	197.5	32.26667	-97.7	19980723	9999	9999	0	0	0	
GHCND:USC00417388	RAINBOW TX US	197.5	32.26667	-97.7	19980724	9999	9999	0	0	0	
GHCND:USC00417388	RAINBOW TX US	197.5	32.26667	-97.7	19980725	9999	9999	0	0	0	
GHCND:USC00417388	RAINBOW TX US	197.5	32.26667	-97.7	19980726	9999	9999	0	0	0	
GHCND:USC00417388	RAINBOW TX US	197.5	32.26667	-97.7	19980727	9999	9999	0	0	0	
GHCND:USC00417388	RAINBOW TX US	197.5	32.26667	-97.7	19980728	9999	9999	0	0	0	
GHCND:USC00417388	RAINBOW TX US	197.5	32.26667	-97.7	19980729	9999	9999	0	0	0	
GHCND:USC00417388	RAINBOW TX US	197.5	32.26667	-97.7	19980730	9999	9999	0	0	0	
GHCND:USC00417388	RAINBOW TX US	197.5	32.26667	-97.7	19980731	9999	9999	0	0	0	
GHCND:USC00417388	RAINBOW TX US	197.5	32.26667	-97.7	19980801	9999	9999	0	0	0	
GHCND:USC00417388	RAINBOW TX US	197.5	32.26667	-97.7	19980802	9999	9999	0	0	0	
GHCND:USC00417388	RAINBOW TX US	197.5	32.26667	-97.7	19980803	9999	9999	0	0	0	
GHCND:USC00417388	RAINBOW TX US	197.5	32.26667	-97.7	19980804	9999	9999	0	0	0	
GHCND:USC00417388	RAINBOW TX US	197.5	32.26667	-97.7	19980805	9999	9999	0	0	0	
GHCND:USC00417388	RAINBOW TX US	197.5	32.26667	-97.7	19980806	9999	9999	13	0	0	
GHCND:USC00417388	RAINBOW TX US	197.5	32.26667	-97.7	19980807	9999	9999	10	0	0	
GHCND:USC00417388	RAINBOW TX US	197.5	32.26667	-97.7	19980808	9999	9999	0	0	0	
GHCND:USC00417388	RAINBOW TX US	197.5	32.26667	-97.7	19980809	9999	9999	0	0	0	
GHCND:USC00417388	RAINBOW TX US	197.5	32.26667	-97.7	19980810	9999	9999	0	0	0	
GHCND:USC00417388	RAINBOW TX US	197.5	32.26667	-97.7	19980811	9999	9999	0	0	0	
GHCND:USC00417388	RAINBOW TX US	197.5	32.26667	-97.7	19980812	9999	9999	30	0	0	
GHCND:USC00417388	RAINBOW TX US	197.5	32.26667	-97.7	19980813	9999	9999	0	0	0	
GHCND:USC00417388	RAINBOW TX US	197.5	32.26667	-97.7	19980814	9999	9999	58	0	0	
GHCND:USC00417388	RAINBOW TX US	197.5	32.26667	-97.7	19980815	9999	9999	152	0	0	
GHCND:USC00417388	RAINBOW TX US	197.5	32.26667	-97.7	19980816	9999	9999	0	0	0	
GHCND:USC00417388	RAINBOW TX US	197.5	32.26667	-97.7	19980817	9999	9999	0	0	0	
GHCND:USC00417388	RAINBOW TX US	197.5	32.26667	-97.7	19980818	9999	9999	0	0	0	
GHCND:USC00417388	RAINBOW TX US	197.5	32.26667	-97.7	19980819	9999	9999	0	0	0	

STATION	STATION_NAME	ELEVATION	LATITUDE	LONGITUDE	DATE	DAPR	MDPR	PRCP	SNOW	SNWD
GHCND:USC00417388	RAINBOW TX US	197.5	32.26667	-97.7	19980820	9999	9999	0	0	0
GHCND:USC00417388	RAINBOW TX US	197.5	32.26667	-97.7	19980821	9999	9999	0	0	0
GHCND:USC00417388	RAINBOW TX US	197.5	32.26667	-97.7	19980822	9999	9999	0	0	0
GHCND:USC00417388	RAINBOW TX US	197.5	32.26667	-97.7	19980823	9999	9999	0	0	0
GHCND:USC00417388	RAINBOW TX US	197.5	32.26667	-97.7	19980824	9999	9999	0	0	0
GHCND:USC00417388	RAINBOW TX US	197.5	32.26667	-97.7	19980825	9999	9999	0	0	0
GHCND:USC00417388	RAINBOW TX US	197.5	32.26667	-97.7	19980826	9999	9999	0	0	0
GHCND:USC00417388	RAINBOW TX US	197.5	32.26667	-97.7	19980827	9999	9999	0	0	0
GHCND:USC00417388	RAINBOW TX US	197.5	32.26667	-97.7	19980828	9999	9999	0	0	0
GHCND:USC00417388	RAINBOW TX US	197.5	32.26667	-97.7	19980829	9999	9999	0	0	0
GHCND:USC00417388	RAINBOW TX US	197.5	32.26667	-97.7	19980830	9999	9999	0	0	0
GHCND:USC00417388	RAINBOW TX US	197.5	32.26667	-97.7	19980831	9999	9999	0	0	0
GHCND:USC00417388	RAINBOW TX US	197.5	32.26667	-97.7	19980901	9999	9999	0	0	0
GHCND:USC00417388	RAINBOW TX US	197.5	32.26667	-97.7	19980902	9999	9999	0	0	0
GHCND:USC00417388	RAINBOW TX US	197.5	32.26667	-97.7	19980903	9999	9999	0	0	0
GHCND:USC00417388	RAINBOW TX US	197.5	32.26667	-97.7	19980904	9999	9999	0	0	0
GHCND:USC00417388	RAINBOW TX US	197.5	32.26667	-97.7	19980905	9999	9999	0	0	0
GHCND:USC00417388	RAINBOW TX US	197.5	32.26667	-97.7	19980906	9999	9999	0	0	0
GHCND:USC00417388	RAINBOW TX US	197.5	32.26667	-97.7	19980907	9999	9999	0	0	0
GHCND:USC00417388	RAINBOW TX US	197.5	32.26667	-97.7	19980908	9999	9999	0	0	0
GHCND:USC00417388	RAINBOW TX US	197.5	32.26667	-97.7	19980909	9999	9999	0	0	0
GHCND:USC00417388	RAINBOW TX US	197.5	32.26667	-97.7	19980910	9999	9999	0	0	0
GHCND:USC00417388	RAINBOW TX US	197.5	32.26667	-97.7	19980911	9999	9999	0	0	0
GHCND:USC00417388	RAINBOW TX US	197.5	32.26667	-97.7	19980912	9999	9999	51	0	0
GHCND:USC00417388	RAINBOW TX US	197.5	32.26667	-97.7	19980913	9999	9999	25	0	0
GHCND:USC00417388	RAINBOW TX US	197.5	32.26667	-97.7	19980914	9999	9999	10	0	0
GHCND:USC00417388	RAINBOW TX US	197.5	32.26667	-97.7	19980915	9999	9999	0	0	0
GHCND:USC00417388	RAINBOW TX US	197.5	32.26667	-97.7	19980916	9999	9999	33	0	0
GHCND:USC00417388	RAINBOW TX US	197.5	32.26667	-97.7	19980917	9999	9999	23	0	0
GHCND:USC00417388	RAINBOW TX US	197.5	32.26667	-97.7	19980918	9999	9999	20	0	0
GHCND:USC00417388	RAINBOW TX US	197.5	32.26667	-97.7	19980919	9999	9999	0	0	0
GHCND:USC00417388	RAINBOW TX US	197.5	32.26667	-97.7	19980920	9999	9999	0	0	0
GHCND:USC00417388	RAINBOW TX US	197.5	32.26667	-97.7	19980921	9999	9999	0	0	0
GHCND:USC00417388	RAINBOW TX US	197.5	32.26667	-97.7	19980922	9999	9999	0	0	0
GHCND:USC00417388	RAINBOW TX US	197.5	32.26667	-97.7	19980923	9999	9999	0	0	0
GHCND:USC00417388	RAINBOW TX US	197.5	32.26667	-97.7	19980924	9999	9999	0	0	0
GHCND:USC00417388	RAINBOW TX US	197.5	32.26667	-97.7	19980925	9999	9999	0	0	0
GHCND:USC00417388	RAINBOW TX US	197.5	32.26667	-97.7	19980926	9999	9999	0	0	0
GHCND:USC00417388	RAINBOW TX US	197.5	32.26667	-97.7	19980927	9999	9999	0	0	0
GHCND:USC00417388	RAINBOW TX US	197.5	32.26667	-97.7	19980928	9999	9999	0	0	0
GHCND:USC00417388	RAINBOW TX US	197.5	32.26667	-97.7	19980929	9999	9999	0	0	0

STATION	STATION_NAME	ELEVATION	LATITUDE	LONGITUDE	DATE	DAPR	MDPR	PRCP	SNOW	SNWD
GHCND:USC00417388	RAINBOW TX US	197.5	32.26667	-97.7	19980930	9999	9999	0	0	0
GHCND:USC00417388	RAINBOW TX US	197.5	32.26667	-97.7	19981001	9999	9999	0	0	9999
GHCND:USC00417388	RAINBOW TX US	197.5	32.26667	-97.7	19981002	9999	9999	0	0	9999
GHCND:USC00417388	RAINBOW TX US	197.5	32.26667	-97.7	19981003	9999	9999	76	0	9999
GHCND:USC00417388	RAINBOW TX US	197.5	32.26667	-97.7	19981004	9999	9999	0	0	9999
GHCND:USC00417388	RAINBOW TX US	197.5	32.26667	-97.7	19981005	9999	9999	0	0	9999
GHCND:USC00417388	RAINBOW TX US	197.5	32.26667	-97.7	19981006	9999	9999	300	0	9999
GHCND:USC00417388	RAINBOW TX US	197.5	32.26667	-97.7	19981007	9999	9999	0	0	9999
GHCND:USC00417388	RAINBOW TX US	197.5	32.26667	-97.7	19981008	9999	9999	0	0	9999
GHCND:USC00417388	RAINBOW TX US	197.5	32.26667	-97.7	19981009	9999	9999	0	0	9999
GHCND:USC00417388	RAINBOW TX US	197.5	32.26667	-97.7	19981010	9999	9999	0	0	9999
GHCND:USC00417388	RAINBOW TX US	197.5	32.26667	-97.7	19981011	9999	9999	0	0	9999
GHCND:USC00417388	RAINBOW TX US	197.5	32.26667	-97.7	19981012	9999	9999	0	0	9999
GHCND:USC00417388	RAINBOW TX US	197.5	32.26667	-97.7	19981013	9999	9999	0	0	9999
GHCND:USC00417388	RAINBOW TX US	197.5	32.26667	-97.7	19981014	9999	9999	0	0	9999
GHCND:USC00417388	RAINBOW TX US	197.5	32.26667	-97.7	19981015	9999	9999	0	0	9999
GHCND:USC00417388	RAINBOW TX US	197.5	32.26667	-97.7	19981016	9999	9999	0	0	9999
GHCND:USC00417388	RAINBOW TX US	197.5	32.26667	-97.7	19981017	9999	9999	0	0	9999
GHCND:USC00417388	RAINBOW TX US	197.5	32.26667	-97.7	19981018	9999	9999	127	0	9999
GHCND:USC00417388	RAINBOW TX US	197.5	32.26667	-97.7	19981019	9999	9999	8	0	9999
GHCND:USC00417388	RAINBOW TX US	197.5	32.26667	-97.7	19981020	9999	9999	25	0	9999
GHCND:USC00417388	RAINBOW TX US	197.5	32.26667	-97.7	19981021	9999	9999	135	0	9999
GHCND:USC00417388	RAINBOW TX US	197.5	32.26667	-97.7	19981022	9999	9999	0	0	9999
GHCND:USC00417388	RAINBOW TX US	197.5	32.26667	-97.7	19981023	9999	9999	0	0	9999
GHCND:USC00417388	RAINBOW TX US	197.5	32.26667	-97.7	19981024	9999	9999	0	0	9999
GHCND:USC00417388	RAINBOW TX US	197.5	32.26667	-97.7	19981025	9999	9999	0	0	9999
GHCND:USC00417388	RAINBOW TX US	197.5	32.26667	-97.7	19981026	9999	9999	0	0	9999
GHCND:USC00417388	RAINBOW TX US	197.5	32.26667	-97.7	19981027	9999	9999	0	0	9999
GHCND:USC00417388	RAINBOW TX US	197.5	32.26667	-97.7	19981028	9999	9999	0	0	9999
GHCND:USC00417388	RAINBOW TX US	197.5	32.26667	-97.7	19981029	9999	9999	0	0	9999
GHCND:USC00417388	RAINBOW TX US	197.5	32.26667	-97.7	19981030	9999	9999	0	0	9999
GHCND:USC00417388	RAINBOW TX US	197.5	32.26667	-97.7	19981031	9999	9999	0	0	9999
GHCND:USC00417388	RAINBOW TX US	197.5	32.26667	-97.7	19981101	9999	9999	157	0	0
GHCND:USC00417388	RAINBOW TX US	197.5	32.26667	-97.7	19981102	9999	9999	23	0	0
GHCND:USC00417388	RAINBOW TX US	197.5	32.26667	-97.7	19981103	9999	9999	0	0	0
GHCND:USC00417388	RAINBOW TX US	197.5	32.26667	-97.7	19981104	9999	9999	0	0	0
GHCND:USC00417388	RAINBOW TX US	197.5	32.26667	-97.7	19981105	9999	9999	0	0	0
GHCND:USC00417388	RAINBOW TX US	197.5	32.26667	-97.7	19981106	9999	9999	0	0	0
GHCND:USC00417388	RAINBOW TX US	197.5	32.26667	-97.7	19981107	9999	9999	0	0	0
GHCND:USC00417388	RAINBOW TX US	197.5	32.26667	-97.7	19981108	9999	9999	0	0	0
GHCND:USC00417388	RAINBOW TX US	197.5	32.26667	-97.7	19981109	9999	9999	0	0	0

STATION	STATION_NAME	ELEVATION	LATITUDE	LONGITUDE	DATE	DAPR	MDPR	PRCP	SNOW	SNWD
GHCND:USC00417388	RAINBOW TX US	197.5	32.26667	-97.7	19981110	9999	9999	36	0	0
GHCND:USC00417388	RAINBOW TX US	197.5	32.26667	-97.7	19981111	9999	9999	0	0	0
GHCND:USC00417388	RAINBOW TX US	197.5	32.26667	-97.7	19981112	9999	9999	0	0	0
GHCND:USC00417388	RAINBOW TX US	197.5	32.26667	-97.7	19981113	9999	9999	899	0	0
GHCND:USC00417388	RAINBOW TX US	197.5	32.26667	-97.7	19981114	9999	9999	8	0	0
GHCND:USC00417388	RAINBOW TX US	197.5	32.26667	-97.7	19981115	9999	9999	0	0	0
GHCND:USC00417388	RAINBOW TX US	197.5	32.26667	-97.7	19981116	9999	9999	0	0	0
GHCND:USC00417388	RAINBOW TX US	197.5	32.26667	-97.7	19981117	9999	9999	0	0	0
GHCND:USC00417388	RAINBOW TX US	197.5	32.26667	-97.7	19981118	9999	9999	0	0	0
GHCND:USC00417388	RAINBOW TX US	197.5	32.26667	-97.7	19981119	9999	9999	0	0	0
GHCND:USC00417388	RAINBOW TX US	197.5	32.26667	-97.7	19981120	9999	9999	0	0	0
GHCND:USC00417388	RAINBOW TX US	197.5	32.26667	-97.7	19981121	9999	9999	0	0	0
GHCND:USC00417388	RAINBOW TX US	197.5	32.26667	-97.7	19981122	9999	9999	0	0	0
GHCND:USC00417388	RAINBOW TX US	197.5	32.26667	-97.7	19981123	9999	9999	0	0	0
GHCND:USC00417388	RAINBOW TX US	197.5	32.26667	-97.7	19981124	9999	9999	5	0	0
GHCND:USC00417388	RAINBOW TX US	197.5	32.26667	-97.7	19981125	9999	9999	0	0	0
GHCND:USC00417388	RAINBOW TX US	197.5	32.26667	-97.7	19981126	9999	9999	0	0	0
GHCND:USC00417388	RAINBOW TX US	197.5	32.26667	-97.7	19981127	9999	9999	0	0	0
GHCND:USC00417388	RAINBOW TX US	197.5	32.26667	-97.7	19981128	9999	9999	0	0	0
GHCND:USC00417388	RAINBOW TX US	197.5	32.26667	-97.7	19981129	9999	9999	0	0	0
GHCND:USC00417388	RAINBOW TX US	197.5	32.26667	-97.7	19981130	9999	9999	109	0	0
GHCND:USC00417388	RAINBOW TX US	197.5	32.26667	-97.7	19981201	9999	9999	0	0	0
GHCND:USC00417388	RAINBOW TX US	197.5	32.26667	-97.7	19981202	9999	9999	0	0	0
GHCND:USC00417388	RAINBOW TX US	197.5	32.26667	-97.7	19981203	9999	9999	0	0	0
GHCND:USC00417388	RAINBOW TX US	197.5	32.26667	-97.7	19981204	9999	9999	239	0	0
GHCND:USC00417388	RAINBOW TX US	197.5	32.26667	-97.7	19981205	9999	9999	0	0	0
GHCND:USC00417388	RAINBOW TX US	197.5	32.26667	-97.7	19981206	9999	9999	0	0	0
GHCND:USC00417388	RAINBOW TX US	197.5	32.26667	-97.7	19981207	9999	9999	0	0	0
GHCND:USC00417388	RAINBOW TX US	197.5	32.26667	-97.7	19981208	9999	9999	13	0	0
GHCND:USC00417388	RAINBOW TX US	197.5	32.26667	-97.7	19981209	9999	9999	0	0	0
GHCND:USC00417388	RAINBOW TX US	197.5	32.26667	-97.7	19981210	9999	9999	188	0	0
GHCND:USC00417388	RAINBOW TX US	197.5	32.26667	-97.7	19981211	9999	9999	109	0	0
GHCND:USC00417388	RAINBOW TX US	197.5	32.26667	-97.7	19981212	9999	9999	51	0	0
GHCND:USC00417388	RAINBOW TX US	197.5	32.26667	-97.7	19981213	9999	9999	0	0	0
GHCND:USC00417388	RAINBOW TX US	197.5	32.26667	-97.7	19981214	9999	9999	0	0	0
GHCND:USC00417388	RAINBOW TX US	197.5	32.26667	-97.7	19981215	9999	9999	0	0	0
GHCND:USC00417388	RAINBOW TX US	197.5	32.26667	-97.7	19981216	9999	9999	0	0	0
GHCND:USC00417388	RAINBOW TX US	197.5	32.26667	-97.7	19981217	9999	9999	0	0	0
GHCND:USC00417388	RAINBOW TX US	197.5	32.26667	-97.7	19981218	9999	9999	0	0	0
GHCND:USC00417388	RAINBOW TX US	197.5	32.26667	-97.7	19981219	9999	9999	64	0	0
GHCND:USC00417388	RAINBOW TX US	197.5	32.26667	-97.7	19981220	9999	9999	13	0	0





STATION	STATION_NAME	ELEVATION	LATITUDE	LONGITUDE	DATE	DAPR	MDPR	PRCP	SNOW	SNWD
GHCND:USC00417388	RAINBOW TX US	197.5	32.26667	-97.7	19990313	9999	9999	28	0	0
GHCND:USC00417388	RAINBOW TX US	197.5	32.26667	-97.7	19990314	9999	9999	0	0	0
GHCND:USC00417388	RAINBOW TX US	197.5	32.26667	-97.7	19990315	9999	9999	0	0	0
GHCND:USC00417388	RAINBOW TX US	197.5	32.26667	-97.7	19990316	9999	9999	0	0	0
GHCND:USC00417388	RAINBOW TX US	197.5	32.26667	-97.7	19990317	9999	9999	0	0	0
GHCND:USC00417388	RAINBOW TX US	197.5	32.26667	-97.7	19990318	9999	9999	0	0	0
GHCND:USC00417388	RAINBOW TX US	197.5	32.26667	-97.7	19990319	9999	9999	191	0	0
GHCND:USC00417388	RAINBOW TX US	197.5	32.26667	-97.7	19990320	9999	9999	0	0	0
GHCND:USC00417388	RAINBOW TX US	197.5	32.26667	-97.7	19990321	9999	9999	0	0	0
GHCND:USC00417388	RAINBOW TX US	197.5	32.26667	-97.7	19990322	9999	9999	0	0	0
GHCND:USC00417388	RAINBOW TX US	197.5	32.26667	-97.7	19990323	9999	9999	0	0	0
GHCND:USC00417388	RAINBOW TX US	197.5	32.26667	-97.7	19990324	9999	9999	0	0	0
GHCND:USC00417388	RAINBOW TX US	197.5	32.26667	-97.7	19990325	9999	9999	18	0	0
GHCND:USC00417388	RAINBOW TX US	197.5	32.26667	-97.7	19990326	9999	9999	0	0	0
GHCND:USC00417388	RAINBOW TX US	197.5	32.26667	-97.7	19990327	9999	9999	0	0	0
GHCND:USC00417388	RAINBOW TX US	197.5	32.26667	-97.7	19990328	9999	9999	51	0	0
GHCND:USC00417388	RAINBOW TX US	197.5	32.26667	-97.7	19990329	9999	9999	0	0	0
GHCND:USC00417388	RAINBOW TX US	197.5	32.26667	-97.7	19990330	9999	9999	0	0	0
GHCND:USC00417388	RAINBOW TX US	197.5	32.26667	-97.7	19990331	9999	9999	0	0	0
GHCND:USC00417388	RAINBOW TX US	197.5	32.26667	-97.7	19990401	9999	9999	0	0	0
GHCND:USC00417388	RAINBOW TX US	197.5	32.26667	-97.7	19990402	9999	9999	0	0	0
GHCND:USC00417388	RAINBOW TX US	197.5	32.26667	-97.7	19990403	9999	9999	13	0	0
GHCND:USC00417388	RAINBOW TX US	197.5	32.26667	-97.7	19990404	9999	9999	38	0	0
GHCND:USC00417388	RAINBOW TX US	197.5	32.26667	-97.7	19990405	9999	9999	0	0	0
GHCND:USC00417388	RAINBOW TX US	197.5	32.26667	-97.7	19990406	9999	9999	0	0	0
GHCND:USC00417388	RAINBOW TX US	197.5	32.26667	-97.7	19990407	9999	9999	0	0	0
GHCND:USC00417388	RAINBOW TX US	197.5	32.26667	-97.7	19990408	9999	9999	0	0	0
GHCND:USC00417388	RAINBOW TX US	197.5	32.26667	-97.7	19990409	9999	9999	0	0	0
GHCND:USC00417388	RAINBOW TX US	197.5	32.26667	-97.7	19990410	9999	9999	0	0	0
GHCND:USC00417388	RAINBOW TX US	197.5	32.26667	-97.7	19990411	9999	9999	0	0	0
GHCND:USC00417388	RAINBOW TX US	197.5	32.26667	-97.7	19990412	9999	9999	0	0	0
GHCND:USC00417388	RAINBOW TX US	197.5	32.26667	-97.7	19990413	9999	9999	0	0	0
GHCND:USC00417388	RAINBOW TX US	197.5	32.26667	-97.7	19990414	9999	9999	71	0	0
GHCND:USC00417388	RAINBOW TX US	197.5	32.26667	-97.7	19990415	9999	9999	0	0	0
GHCND:USC00417388	RAINBOW TX US	197.5	32.26667	-97.7	19990416	9999	9999	0	0	0
GHCND:USC00417388	RAINBOW TX US	197.5	32.26667	-97.7	19990417	9999	9999	0	0	0
GHCND:USC00417388	RAINBOW TX US	197.5	32.26667	-97.7	19990418	9999	9999	0	0	0
GHCND:USC00417388	RAINBOW TX US	197.5	32.26667	-97.7	19990419	9999	9999	0	0	0
GHCND:USC00417388	RAINBOW TX US	197.5	32.26667	-97.7	19990420	9999	9999	0	0	0
GHCND:USC00417388	RAINBOW TX US	197.5	32.26667	-97.7	19990421	9999	9999	0	0	0
GHCND:USC00417388	RAINBOW TX US	197.5	32.26667	-97.7	19990422	9999	9999	0	0	0



STATION	STATION_NAME	ELEVATION	LATITUDE	LONGITUDE	DATE	DAPR	MDPR	PRCP	SNOW	SNWD
GHCND:USC00417388	RAINBOW TX US	197.5	32.26667	-97.7	19990423	9999	9999	0	0	0
GHCND:USC00417388	RAINBOW TX US	197.5	32.26667	-97.7	19990424	9999	9999	0	0	0
GHCND:USC00417388	RAINBOW TX US	197.5	32.26667	-97.7	19990425	9999	9999	0	0	0
GHCND:USC00417388	RAINBOW TX US	197.5	32.26667	-97.7	19990426	9999	9999	185	0	0
GHCND:USC00417388	RAINBOW TX US	197.5	32.26667	-97.7	19990427	9999	9999	0	0	0
GHCND:USC00417388	RAINBOW TX US	197.5	32.26667	-97.7	19990428	9999	9999	0	0	0
GHCND:USC00417388	RAINBOW TX US	197.5	32.26667	-97.7	19990429	9999	9999	0	0	0
GHCND:USC00417388	RAINBOW TX US	197.5	32.26667	-97.7	19990430	9999	9999	0	0	0
GHCND:USC00417388	RAINBOW TX US	197.5	32.26667	-97.7	19990501	9999	9999	36	0	0
GHCND:USC00417388	RAINBOW TX US	197.5	32.26667	-97.7	19990502	9999	9999	0	0	0
GHCND:USC00417388	RAINBOW TX US	197.5	32.26667	-97.7	19990503	9999	9999	66	0	0
GHCND:USC00417388	RAINBOW TX US	197.5	32.26667	-97.7	19990504	9999	9999	10	0	0
GHCND:USC00417388	RAINBOW TX US	197.5	32.26667	-97.7	19990505	9999	9999	0	0	0
GHCND:USC00417388	RAINBOW TX US	197.5	32.26667	-97.7	19990506	9999	9999	0	0	0
GHCND:USC00417388	RAINBOW TX US	197.5	32.26667	-97.7	19990507	9999	9999	0	0	0
GHCND:USC00417388	RAINBOW TX US	197.5	32.26667	-97.7	19990508	9999	9999	0	0	0
GHCND:USC00417388	RAINBOW TX US	197.5	32.26667	-97.7	19990509	9999	9999	0	0	0
GHCND:USC00417388	RAINBOW TX US	197.5	32.26667	-97.7	19990510	9999	9999	287	0	0
GHCND:USC00417388	RAINBOW TX US	197.5	32.26667	-97.7	19990511	9999	9999	0	0	0
GHCND:USC00417388	RAINBOW TX US	197.5	32.26667	-97.7	19990512	9999	9999	5	0	0
GHCND:USC00417388	RAINBOW TX US	197.5	32.26667	-97.7	19990513	9999	9999	0	0	0
GHCND:USC00417388	RAINBOW TX US	197.5	32.26667	-97.7	19990514	9999	9999	0	0	0
GHCND:USC00417388	RAINBOW TX US	197.5	32.26667	-97.7	19990515	9999	9999	0	0	0
GHCND:USC00417388	RAINBOW TX US	197.5	32.26667	-97.7	19990516	9999	9999	0	0	0
GHCND:USC00417388	RAINBOW TX US	197.5	32.26667	-97.7	19990517	9999	9999	0	0	0
GHCND:USC00417388	RAINBOW TX US	197.5	32.26667	-97.7	19990518	9999	9999	15	0	0
GHCND:USC00417388	RAINBOW TX US	197.5	32.26667	-97.7	19990519	9999	9999	0	0	0
GHCND:USC00417388	RAINBOW TX US	197.5	32.26667	-97.7	19990520	9999	9999	0	0	0
GHCND:USC00417388	RAINBOW TX US	197.5	32.26667	-97.7	19990521	9999	9999	0	0	0
GHCND:USC00417388	RAINBOW TX US	197.5	32.26667	-97.7	19990522	9999	9999	0	0	0
GHCND:USC00417388	RAINBOW TX US	197.5	32.26667	-97.7	19990523	9999	9999	0	0	0
GHCND:USC00417388	RAINBOW TX US	197.5	32.26667	-97.7	19990524	9999	9999	0	0	0
GHCND:USC00417388	RAINBOW TX US	197.5	32.26667	-97.7	19990525	9999	9999	0	0	0
GHCND:USC00417388	RAINBOW TX US	197.5	32.26667	-97.7	19990526	9999	9999	257	0	0
GHCND:USC00417388	RAINBOW TX US	197.5	32.26667	-97.7	19990527	9999	9999	5	0	0
GHCND:USC00417388	RAINBOW TX US	197.5	32.26667	-97.7	19990528	9999	9999	58	0	0
GHCND:USC00417388	RAINBOW TX US	197.5	32.26667	-97.7	19990529	9999	9999	0	0	0
GHCND:USC00417388	RAINBOW TX US	197.5	32.26667	-97.7	19990530	9999	9999	0	0	0
GHCND:USC00417388	RAINBOW TX US	197.5	32.26667	-97.7	19990531	9999	9999	0	0	0
GHCND:USC00417388	RAINBOW TX US	197.5	32.26667	-97.7	19990601	9999	9999	0	0	0
GHCND:USC00417388	RAINBOW TX US	197.5	32.26667	-97.7	19990602	9999	9999	69	0	0

STATION	STATION_NAME	ELEVATION	LATITUDE	LONGITUDE	DATE	DAPR	MDPR	PRCP	SNOW	SNWD
GHCND:USC00417388	RAINBOW TX US	197.5	32.26667	-97.7	19990603	9999	9999	0	0	0
GHCND:USC00417388	RAINBOW TX US	197.5	32.26667	-97.7	19990604	9999	9999	0	0	0
GHCND:USC00417388	RAINBOW TX US	197.5	32.26667	-97.7	19990605	9999	9999	0	0	0
GHCND:USC00417388	RAINBOW TX US	197.5	32.26667	-97.7	19990606	9999	9999	0	0	0
GHCND:USC00417388	RAINBOW TX US	197.5	32.26667	-97.7	19990607	9999	9999	0	0	0
GHCND:USC00417388	RAINBOW TX US	197.5	32.26667	-97.7	19990608	9999	9999	0	0	0
GHCND:USC00417388	RAINBOW TX US	197.5	32.26667	-97.7	19990609	9999	9999	0	0	0
GHCND:USC00417388	RAINBOW TX US	197.5	32.26667	-97.7	19990610	9999	9999	0	0	0
GHCND:USC00417388	RAINBOW TX US	197.5	32.26667	-97.7	19990611	9999	9999	56	0	0
GHCND:USC00417388	RAINBOW TX US	197.5	32.26667	-97.7	19990612	9999	9999	0	0	0
GHCND:USC00417388	RAINBOW TX US	197.5	32.26667	-97.7	19990613	9999	9999	91	0	0
GHCND:USC00417388	RAINBOW TX US	197.5	32.26667	-97.7	19990614	9999	9999	0	0	0
GHCND:USC00417388	RAINBOW TX US	197.5	32.26667	-97.7	19990615	9999	9999	0	0	0
GHCND:USC00417388	RAINBOW TX US	197.5	32.26667	-97.7	19990616	9999	9999	724	0	0
GHCND:USC00417388	RAINBOW TX US	197.5	32.26667	-97.7	19990617	9999	9999	0	0	0
GHCND:USC00417388	RAINBOW TX US	197.5	32.26667	-97.7	19990618	9999	9999	0	0	0
GHCND:USC00417388	RAINBOW TX US	197.5	32.26667	-97.7	19990619	9999	9999	0	0	0
GHCND:USC00417388	RAINBOW TX US	197.5	32.26667	-97.7	19990620	9999	9999	0	0	0
GHCND:USC00417388	RAINBOW TX US	197.5	32.26667	-97.7	19990621	9999	9999	229	0	0
GHCND:USC00417388	RAINBOW TX US	197.5	32.26667	-97.7	19990622	9999	9999	165	0	0
GHCND:USC00417388	RAINBOW TX US	197.5	32.26667	-97.7	19990623	9999	9999	46	0	0
GHCND:USC00417388	RAINBOW TX US	197.5	32.26667	-97.7	19990624	9999	9999	13	0	0
GHCND:USC00417388	RAINBOW TX US	197.5	32.26667	-97.7	19990625	9999	9999	69	0	0
GHCND:USC00417388	RAINBOW TX US	197.5	32.26667	-97.7	19990626	9999	9999	64	0	0
GHCND:USC00417388	RAINBOW TX US	197.5	32.26667	-97.7	19990627	9999	9999	0	0	0
GHCND:USC00417388	RAINBOW TX US	197.5	32.26667	-97.7	19990628	9999	9999	0	0	0
GHCND:USC00417388	RAINBOW TX US	197.5	32.26667	-97.7	19990629	9999	9999	0	0	0
GHCND:USC00417388	RAINBOW TX US	197.5	32.26667	-97.7	19990630	9999	9999	0	0	0
GHCND:USC00417388	RAINBOW TX US	197.5	32.26667	-97.7	19990701	9999	9999	0	0	0
GHCND:USC00417388	RAINBOW TX US	197.5	32.26667	-97.7	19990702	9999	9999	0	0	0
GHCND:USC00417388	RAINBOW TX US	197.5	32.26667	-97.7	19990703	9999	9999	0	0	0
GHCND:USC00417388	RAINBOW TX US	197.5	32.26667	-97.7	19990704	9999	9999	0	0	0
GHCND:USC00417388	RAINBOW TX US	197.5	32.26667	-97.7	19990705	9999	9999	0	0	0
GHCND:USC00417388	RAINBOW TX US	197.5	32.26667	-97.7	19990706	9999	9999	0	0	0
GHCND:USC00417388	RAINBOW TX US	197.5	32.26667	-97.7	19990707	9999	9999	135	0	0
GHCND:USC00417388	RAINBOW TX US	197.5	32.26667	-97.7	19990708	9999	9999	0	0	0
GHCND:USC00417388	RAINBOW TX US	197.5	32.26667	-97.7	19990709	9999	9999	0	0	0
GHCND:USC00417388	RAINBOW TX US	197.5	32.26667	-97.7	19990710	9999	9999	0	0	0
GHCND:USC00417388	RAINBOW TX US	197.5	32.26667	-97.7	19990711	9999	9999	122	0	0
GHCND:USC00417388	RAINBOW TX US	197.5	32.26667	-97.7	19990712	9999	9999	0	0	0
GHCND:USC00417388	RAINBOW TX US	197.5	32.26667	-97.7	19990713	9999	9999	0	0	0

STATION	STATION_NAME	ELEVATION	LATITUDE	LONGITUDE	DATE	DAPR	MDPR	PRCP	SNOW	SNWD
GHCND:USC00417388	RAINBOW TX US	197.5	32.26667	-97.7	19990714	9999	9999	216	0	0
GHCND:USC00417388	RAINBOW TX US	197.5	32.26667	-97.7	19990715	9999	9999	0	0	0
GHCND:USC00417388	RAINBOW TX US	197.5	32.26667	-97.7	19990716	9999	9999	0	0	0
GHCND:USC00417388	RAINBOW TX US	197.5	32.26667	-97.7	19990717	9999	9999	0	0	0
GHCND:USC00417388	RAINBOW TX US	197.5	32.26667	-97.7	19990718	9999	9999	0	0	0
GHCND:USC00417388	RAINBOW TX US	197.5	32.26667	-97.7	19990719	9999	9999	0	0	0
GHCND:USC00417388	RAINBOW TX US	197.5	32.26667	-97.7	19990720	9999	9999	0	0	0
GHCND:USC00417388	RAINBOW TX US	197.5	32.26667	-97.7	19990721	9999	9999	18	0	0
GHCND:USC00417388	RAINBOW TX US	197.5	32.26667	-97.7	19990722	9999	9999	38	0	0
GHCND:USC00417388	RAINBOW TX US	197.5	32.26667	-97.7	19990723	9999	9999	0	0	0
GHCND:USC00417388	RAINBOW TX US	197.5	32.26667	-97.7	19990724	9999	9999	0	0	0
GHCND:USC00417388	RAINBOW TX US	197.5	32.26667	-97.7	19990725	9999	9999	0	0	0
GHCND:USC00417388	RAINBOW TX US	197.5	32.26667	-97.7	19990726	9999	9999	0	0	0
GHCND:USC00417388	RAINBOW TX US	197.5	32.26667	-97.7	19990727	9999	9999	0	0	0
GHCND:USC00417388	RAINBOW TX US	197.5	32.26667	-97.7	19990728	9999	9999	0	0	0
GHCND:USC00417388	RAINBOW TX US	197.5	32.26667	-97.7	19990729	9999	9999	0	0	0
GHCND:USC00417388	RAINBOW TX US	197.5	32.26667	-97.7	19990730	9999	9999	0	0	0
GHCND:USC00417388	RAINBOW TX US	197.5	32.26667	-97.7	19990731	9999	9999	0	0	0
GHCND:USC00417388	RAINBOW TX US	197.5	32.26667	-97.7	19990801	9999	9999	0	0	0
GHCND:USC00417388	RAINBOW TX US	197.5	32.26667	-97.7	19990802	9999	9999	0	0	0
GHCND:USC00417388	RAINBOW TX US	197.5	32.26667	-97.7	19990803	9999	9999	0	0	0
GHCND:USC00417388	RAINBOW TX US	197.5	32.26667	-97.7	19990804	9999	9999	0	0	0
GHCND:USC00417388	RAINBOW TX US	197.5	32.26667	-97.7	19990805	9999	9999	0	0	0
GHCND:USC00417388	RAINBOW TX US	197.5	32.26667	-97.7	19990806	9999	9999	0	0	0
GHCND:USC00417388	RAINBOW TX US	197.5	32.26667	-97.7	19990807	9999	9999	0	0	0
GHCND:USC00417388	RAINBOW TX US	197.5	32.26667	-97.7	19990808	9999	9999	0	0	0
GHCND:USC00417388	RAINBOW TX US	197.5	32.26667	-97.7	19990809	9999	9999	0	0	0
GHCND:USC00417388	RAINBOW TX US	197.5	32.26667	-97.7	19990810	9999	9999	0	0	0
GHCND:USC00417388	RAINBOW TX US	197.5	32.26667	-97.7	19990811	9999	9999	0	0	0
GHCND:USC00417388	RAINBOW TX US	197.5	32.26667	-97.7	19990812	9999	9999	0	0	0
GHCND:USC00417388	RAINBOW TX US	197.5	32.26667	-97.7	19990813	9999	9999	0	0	0
GHCND:USC00417388	RAINBOW TX US	197.5	32.26667	-97.7	19990814	9999	9999	0	0	0
GHCND:USC00417388	RAINBOW TX US	197.5	32.26667	-97.7	19990815	9999	9999	0	0	0
GHCND:USC00417388	RAINBOW TX US	197.5	32.26667	-97.7	19990816	9999	9999	0	0	0
GHCND:USC00417388	RAINBOW TX US	197.5	32.26667	-97.7	19990817	9999	9999	0	0	0
GHCND:USC00417388	RAINBOW TX US	197.5	32.26667	-97.7	19990818	9999	9999	0	0	0
GHCND:USC00417388	RAINBOW TX US	197.5	32.26667	-97.7	19990819	9999	9999	0	0	0
GHCND:USC00417388	RAINBOW TX US	197.5	32.26667	-97.7	19990820	9999	9999	0	0	0
GHCND:USC00417388	RAINBOW TX US	197.5	32.26667	-97.7	19990821	9999	9999	0	0	0
GHCND:USC00417388	RAINBOW TX US	197.5	32.26667	-97.7	19990822	9999	9999	0	0	0
GHCND:USC00417388	RAINBOW TX US	197.5	32.26667	-97.7	19990823	9999	9999	0	0	0

STATION	STATION_NAME	ELEVATION	LATITUDE	LONGITUDE	DATE	DAPR	MDPR	PRCP	SNOW	SNWD	
GHCND:USC00417388	RAINBOW TX US	197.5	32.26667	-97.7	19990824	9999	9999	0	0	0	
GHCND:USC00417388	RAINBOW TX US	197.5	32.26667	-97.7	19990825	9999	9999	0	0	0	
GHCND:USC00417388	RAINBOW TX US	197.5	32.26667	-97.7	19990826	9999	9999	0	0	0	
GHCND:USC00417388	RAINBOW TX US	197.5	32.26667	-97.7	19990827	9999	9999	0	0	0	
GHCND:USC00417388	RAINBOW TX US	197.5	32.26667	-97.7	19990828	9999	9999	0	0	0	
GHCND:USC00417388	RAINBOW TX US	197.5	32.26667	-97.7	19990829	9999	9999	0	0	0	
GHCND:USC00417388	RAINBOW TX US	197.5	32.26667	-97.7	19990830	9999	9999	0	0	0	
GHCND:USC00417388	RAINBOW TX US	197.5	32.26667	-97.7	19990831	9999	9999	0	0	0	
GHCND:USC00417388	RAINBOW TX US	197.5	32.26667	-97.7	19990901	9999	9999	0	0	0	
GHCND:USC00417388	RAINBOW TX US	197.5	32.26667	-97.7	19990902	9999	9999	0	0	0	
GHCND:USC00417388	RAINBOW TX US	197.5	32.26667	-97.7	19990903	9999	9999	0	0	0	
GHCND:USC00417388	RAINBOW TX US	197.5	32.26667	-97.7	19990904	9999	9999	0	0	0	
GHCND:USC00417388	RAINBOW TX US	197.5	32.26667	-97.7	19990905	9999	9999	0	0	0	
GHCND:USC00417388	RAINBOW TX US	197.5	32.26667	-97.7	19990906	9999	9999	216	0	0	
GHCND:USC00417388	RAINBOW TX US	197.5	32.26667	-97.7	19990907	9999	9999	0	0	0	
GHCND:USC00417388	RAINBOW TX US	197.5	32.26667	-97.7	19990908	9999	9999	0	0	0	
GHCND:USC00417388	RAINBOW TX US	197.5	32.26667	-97.7	19990909	9999	9999	5	0	0	
GHCND:USC00417388	RAINBOW TX US	197.5	32.26667	-97.7	19990910	9999	9999	0	0	0	
GHCND:USC00417388	RAINBOW TX US	197.5	32.26667	-97.7	19990911	9999	9999	0	0	0	
GHCND:USC00417388	RAINBOW TX US	197.5	32.26667	-97.7	19990912	9999	9999	0	0	0	
GHCND:USC00417388	RAINBOW TX US	197.5	32.26667	-97.7	19990913	9999	9999	61	0	0	
GHCND:USC00417388	RAINBOW TX US	197.5	32.26667	-97.7	19990914	9999	9999	23	0	0	
GHCND:USC00417388	RAINBOW TX US	197.5	32.26667	-97.7	19990915	9999	9999	0	0	0	
GHCND:USC00417388	RAINBOW TX US	197.5	32.26667	-97.7	19990916	9999	9999	0	0	0	
GHCND:USC00417388	RAINBOW TX US	197.5	32.26667	-97.7	19990917	9999	9999	0	0	0	
GHCND:USC00417388	RAINBOW TX US	197.5	32.26667	-97.7	19990918	9999	9999	0	0	0	
GHCND:USC00417388	RAINBOW TX US	197.5	32.26667	-97.7	19990919	9999	9999	0	0	0	
GHCND:USC00417388	RAINBOW TX US	197.5	32.26667	-97.7	19990920	9999	9999	0	0	0	
GHCND:USC00417388	RAINBOW TX US	197.5	32.26667	-97.7	19990921	9999	9999	0	0	0	
GHCND:USC00417388	RAINBOW TX US	197.5	32.26667	-97.7	19990922	9999	9999	0	0	0	
GHCND:USC00417388	RAINBOW TX US	197.5	32.26667	-97.7	19990923	9999	9999	0	0	0	
GHCND:USC00417388	RAINBOW TX US	197.5	32.26667	-97.7	19990924	9999	9999	0	0	0	
GHCND:USC00417388	RAINBOW TX US	197.5	32.26667	-97.7	19990925	9999	9999	0	0	0	
GHCND:USC00417388	RAINBOW TX US	197.5	32.26667	-97.7	19990926	9999	9999	0	0	0	
GHCND:USC00417388	RAINBOW TX US	197.5	32.26667	-97.7	19990927	9999	9999	0	0	0	
GHCND:USC00417388	RAINBOW TX US	197.5	32.26667	-97.7	19990928	9999	9999	0	0	0	
GHCND:USC00417388	RAINBOW TX US	197.5	32.26667	-97.7	19990929	9999	9999	0	0	0	
GHCND:USC00417388	RAINBOW TX US	197.5	32.26667	-97.7	19990930	9999	9999	0	0	0	
GHCND:USC00417388	RAINBOW TX US	197.5	32.26667	-97.7	19991001	9999	9999	0	0	0	
GHCND:USC00417388	RAINBOW TX US	197.5	32.26667	-97.7	19991002	9999	9999	0	0	0	
GHCND:USC00417388	RAINBOW TX US	197.5	32.26667	-97.7	19991003	9999	9999	0	0	0	

STATION	STATION_NAME	ELEVATION	LATITUDE	LONGITUDE	DATE	DAPR	MDPR	PRCP	SNOW	SNWD
GHCND:USC00417388	RAINBOW TX US	197.5	32.26667	-97.7	19991004	9999	9999	0	0	0
GHCND:USC00417388	RAINBOW TX US	197.5	32.26667	-97.7	19991005	9999	9999	0	0	0
GHCND:USC00417388	RAINBOW TX US	197.5	32.26667	-97.7	19991006	9999	9999	0	0	0
GHCND:USC00417388	RAINBOW TX US	197.5	32.26667	-97.7	19991007	9999	9999	0	0	0
GHCND:USC00417388	RAINBOW TX US	197.5	32.26667	-97.7	19991008	9999	9999	0	0	0
GHCND:USC00417388	RAINBOW TX US	197.5	32.26667	-97.7	19991009	9999	9999	0	0	0
GHCND:USC00417388	RAINBOW TX US	197.5	32.26667	-97.7	19991010	9999	9999	0	0	0
GHCND:USC00417388	RAINBOW TX US	197.5	32.26667	-97.7	19991011	9999	9999	0	0	0
GHCND:USC00417388	RAINBOW TX US	197.5	32.26667	-97.7	19991012	9999	9999	0	0	0
GHCND:USC00417388	RAINBOW TX US	197.5	32.26667	-97.7	19991013	9999	9999	0	0	0
GHCND:USC00417388	RAINBOW TX US	197.5	32.26667	-97.7	19991014	9999	9999	0	0	0
GHCND:USC00417388	RAINBOW TX US	197.5	32.26667	-97.7	19991015	9999	9999	0	0	0
GHCND:USC00417388	RAINBOW TX US	197.5	32.26667	-97.7	19991016	9999	9999	0	0	0
GHCND:USC00417388	RAINBOW TX US	197.5	32.26667	-97.7	19991017	9999	9999	0	0	0
GHCND:USC00417388	RAINBOW TX US	197.5	32.26667	-97.7	19991018	9999	9999	8	0	0
GHCND:USC00417388	RAINBOW TX US	197.5	32.26667	-97.7	19991019	9999	9999	56	0	0
GHCND:USC00417388	RAINBOW TX US	197.5	32.26667	-97.7	19991020	9999	9999	0	0	0
GHCND:USC00417388	RAINBOW TX US	197.5	32.26667	-97.7	19991021	9999	9999	0	0	0
GHCND:USC00417388	RAINBOW TX US	197.5	32.26667	-97.7	19991022	9999	9999	0	0	0
GHCND:USC00417388	RAINBOW TX US	197.5	32.26667	-97.7	19991023	9999	9999	0	0	0
GHCND:USC00417388	RAINBOW TX US	197.5	32.26667	-97.7	19991024	9999	9999	0	0	0
GHCND:USC00417388	RAINBOW TX US	197.5	32.26667	-97.7	19991025	9999	9999	0	0	0
GHCND:USC00417388	RAINBOW TX US	197.5	32.26667	-97.7	19991026	9999	9999	0	0	0
GHCND:USC00417388	RAINBOW TX US	197.5	32.26667	-97.7	19991027	9999	9999	0	0	0
GHCND:USC00417388	RAINBOW TX US	197.5	32.26667	-97.7	19991028	9999	9999	0	0	0
GHCND:USC00417388	RAINBOW TX US	197.5	32.26667	-97.7	19991029	9999	9999	0	0	0
GHCND:USC00417388	RAINBOW TX US	197.5	32.26667	-97.7	19991030	9999	9999	178	0	0
GHCND:USC00417388	RAINBOW TX US	197.5	32.26667	-97.7	19991031	9999	9999	127	0	0
GHCND:USC00417388	RAINBOW TX US	197.5	32.26667	-97.7	19991101	9999	9999	0	0	0
GHCND:USC00417388	RAINBOW TX US	197.5	32.26667	-97.7	19991102	9999	9999	0	0	0
GHCND:USC00417388	RAINBOW TX US	197.5	32.26667	-97.7	19991103	9999	9999	0	0	0
GHCND:USC00417388	RAINBOW TX US	197.5	32.26667	-97.7	19991104	9999	9999	0	0	0
GHCND:USC00417388	RAINBOW TX US	197.5	32.26667	-97.7	19991105	9999	9999	0	0	0
GHCND:USC00417388	RAINBOW TX US	197.5	32.26667	-97.7	19991106	9999	9999	0	0	0
GHCND:USC00417388	RAINBOW TX US	197.5	32.26667	-97.7	19991107	9999	9999	0	0	0
GHCND:USC00417388	RAINBOW TX US	197.5	32.26667	-97.7	19991108	9999	9999	0	0	0
GHCND:USC00417388	RAINBOW TX US	197.5	32.26667	-97.7	19991109	9999	9999	0	0	0
GHCND:USC00417388	RAINBOW TX US	197.5	32.26667	-97.7	19991110	9999	9999	0	0	0
GHCND:USC00417388	RAINBOW TX US	197.5	32.26667	-97.7	19991111	9999	9999	0	0	0
GHCND:USC00417388	RAINBOW TX US	197.5	32.26667	-97.7	19991112	9999	9999	0	0	0
GHCND:USC00417388	RAINBOW TX US	197.5	32.26667	-97.7	19991113	9999	9999	0	0	0

STATION	STATION_NAME	ELEVATION	LATITUDE	LONGITUDE	DATE	DAPR	MDPR	PRCP	SNOW	SNWD	
GHCND:USC00417388	RAINBOW TX US	197.5	32.26667	-97.7	19991114	9999	9999	0	0	0	
GHCND:USC00417388	RAINBOW TX US	197.5	32.26667	-97.7	19991115	9999	9999	0	0	0	
GHCND:USC00417388	RAINBOW TX US	197.5	32.26667	-97.7	19991116	9999	9999	0	0	0	
GHCND:USC00417388	RAINBOW TX US	197.5	32.26667	-97.7	19991117	9999	9999	0	0	0	
GHCND:USC00417388	RAINBOW TX US	197.5	32.26667	-97.7	19991118	9999	9999	0	0	0	
GHCND:USC00417388	RAINBOW TX US	197.5	32.26667	-97.7	19991119	9999	9999	0	0	0	
GHCND:USC00417388	RAINBOW TX US	197.5	32.26667	-97.7	19991120	9999	9999	0	0	0	
GHCND:USC00417388	RAINBOW TX US	197.5	32.26667	-97.7	19991121	9999	9999	0	0	0	
GHCND:USC00417388	RAINBOW TX US	197.5	32.26667	-97.7	19991122	9999	9999	0	0	0	
GHCND:USC00417388	RAINBOW TX US	197.5	32.26667	-97.7	19991123	9999	9999	13	0	0	
GHCND:USC00417388	RAINBOW TX US	197.5	32.26667	-97.7	19991124	9999	9999	0	0	0	
GHCND:USC00417388	RAINBOW TX US	197.5	32.26667	-97.7	19991125	9999	9999	0	0	0	
GHCND:USC00417388	RAINBOW TX US	197.5	32.26667	-97.7	19991126	9999	9999	0	0	0	
GHCND:USC00417388	RAINBOW TX US	197.5	32.26667	-97.7	19991127	9999	9999	0	0	0	
GHCND:USC00417388	RAINBOW TX US	197.5	32.26667	-97.7	19991128	9999	9999	0	0	0	
GHCND:USC00417388	RAINBOW TX US	197.5	32.26667	-97.7	19991129	9999	9999	0	0	0	
GHCND:USC00417388	RAINBOW TX US	197.5	32.26667	-97.7	19991130	9999	9999	0	0	0	
GHCND:USC00417388	RAINBOW TX US	197.5	32.26667	-97.7	19991201	9999	9999	0	0	0	
GHCND:USC00417388	RAINBOW TX US	197.5	32.26667	-97.7	19991202	9999	9999	0	0	0	
GHCND:USC00417388	RAINBOW TX US	197.5	32.26667	-97.7	19991203	9999	9999	0	0	0	
GHCND:USC00417388	RAINBOW TX US	197.5	32.26667	-97.7	19991204	9999	9999	13	0	0	
GHCND:USC00417388	RAINBOW TX US	197.5	32.26667	-97.7	19991205	9999	9999	0	0	0	
GHCND:USC00417388	RAINBOW TX US	197.5	32.26667	-97.7	19991206	9999	9999	0	0	0	
GHCND:USC00417388	RAINBOW TX US	197.5	32.26667	-97.7	19991207	9999	9999	0	0	0	
GHCND:USC00417388	RAINBOW TX US	197.5	32.26667	-97.7	19991208	9999	9999	0	0	0	
GHCND:USC00417388	RAINBOW TX US	197.5	32.26667	-97.7	19991209	9999	9999	102	0	0	
GHCND:USC00417388	RAINBOW TX US	197.5	32.26667	-97.7	19991210	9999	9999	0	0	0	
GHCND:USC00417388	RAINBOW TX US	197.5	32.26667	-97.7	19991211	9999	9999	0	0	0	
GHCND:USC00417388	RAINBOW TX US	197.5	32.26667	-97.7	19991212	9999	9999	300	0	0	
GHCND:USC00417388	RAINBOW TX US	197.5	32.26667	-97.7	19991213	9999	9999	8	0	0	
GHCND:USC00417388	RAINBOW TX US	197.5	32.26667	-97.7	19991214	9999	9999	0	0	0	
GHCND:USC00417388	RAINBOW TX US	197.5	32.26667	-97.7	19991215	9999	9999	0	0	0	
GHCND:USC00417388	RAINBOW TX US	197.5	32.26667	-97.7	19991216	9999	9999	0	0	0	
GHCND:USC00417388	RAINBOW TX US	197.5	32.26667	-97.7	19991217	9999	9999	0	0	0	
GHCND:USC00417388	RAINBOW TX US	197.5	32.26667	-97.7	19991218	9999	9999	0	0	0	
GHCND:USC00417388	RAINBOW TX US	197.5	32.26667	-97.7	19991219	9999	9999	0	0	0	
GHCND:USC00417388	RAINBOW TX US	197.5	32.26667	-97.7	19991220	9999	9999	0	0	0	
GHCND:USC00417388	RAINBOW TX US	197.5	32.26667	-97.7	19991221	9999	9999	0	0	0	
GHCND:USC00417388	RAINBOW TX US	197.5	32.26667	-97.7	19991222	9999	9999	0	0	0	
GHCND:USC00417388	RAINBOW TX US	197.5	32.26667	-97.7	19991223	9999	9999	0	0	0	
GHCND:USC00417388	RAINBOW TX US	197.5	32.26667	-97.7	19991224	9999	9999	0	0	0	

STATION	STATION_NAME	ELEVATION	LATITUDE	LONGITUDE	DATE	DAPR	MDPR	PRCP	SNOW	SNWD	
GHCND:USC00417388	RAINBOW TX US	197.5	32.26667	-97.7	19991225	9999	9999	0	0	0	
GHCND:USC00417388	RAINBOW TX US	197.5	32.26667	-97.7	19991226	9999	9999	0	0	0	
GHCND:USC00417388	RAINBOW TX US	197.5	32.26667	-97.7	19991227	9999	9999	0	0	0	
GHCND:USC00417388	RAINBOW TX US	197.5	32.26667	-97.7	19991228	9999	9999	0	0	0	
GHCND:USC00417388	RAINBOW TX US	197.5	32.26667	-97.7	19991229	9999	9999	0	0	0	
GHCND:USC00417388	RAINBOW TX US	197.5	32.26667	-97.7	19991230	9999	9999	0	0	0	
GHCND:USC00417388	RAINBOW TX US	197.5	32.26667	-97.7	19991231	9999	9999	0	0	0	
GHCND:USC00417388	RAINBOW TX US	197.5	32.26667	-97.7	20000101	9999	9999	0	0	0	
GHCND:USC00417388	RAINBOW TX US	197.5	32.26667	-97.7	20000102	9999	9999	0	0	0	
GHCND:USC00417388	RAINBOW TX US	197.5	32.26667	-97.7	20000103	9999	9999	0	0	0	
GHCND:USC00417388	RAINBOW TX US	197.5	32.26667	-97.7	20000104	9999	9999	0	0	0	
GHCND:USC00417388	RAINBOW TX US	197.5	32.26667	-97.7	20000105	9999	9999	0	0	0	
GHCND:USC00417388	RAINBOW TX US	197.5	32.26667	-97.7	20000106	9999	9999	0	0	0	
GHCND:USC00417388	RAINBOW TX US	197.5	32.26667	-97.7	20000107	9999	9999	0	0	0	
GHCND:USC00417388	RAINBOW TX US	197.5	32.26667	-97.7	20000108	9999	9999	264	0	0	
GHCND:USC00417388	RAINBOW TX US	197.5	32.26667	-97.7	20000109	9999	9999	0	0	0	
GHCND:USC00417388	RAINBOW TX US	197.5	32.26667	-97.7	20000110	9999	9999	0	0	0	
GHCND:USC00417388	RAINBOW TX US	197.5	32.26667	-97.7	20000111	9999	9999	0	0	0	
GHCND:USC00417388	RAINBOW TX US	197.5	32.26667	-97.7	20000112	9999	9999	0	0	0	
GHCND:USC00417388	RAINBOW TX US	197.5	32.26667	-97.7	20000113	9999	9999	0	0	0	
GHCND:USC00417388	RAINBOW TX US	197.5	32.26667	-97.7	20000114	9999	9999	0	0	0	
GHCND:USC00417388	RAINBOW TX US	197.5	32.26667	-97.7	20000115	9999	9999	0	0	0	
GHCND:USC00417388	RAINBOW TX US	197.5	32.26667	-97.7	20000116	9999	9999	0	0	0	
GHCND:USC00417388	RAINBOW TX US	197.5	32.26667	-97.7	20000117	9999	9999	0	0	0	
GHCND:USC00417388	RAINBOW TX US	197.5	32.26667	-97.7	20000118	9999	9999	0	0	0	
GHCND:USC00417388	RAINBOW TX US	197.5	32.26667	-97.7	20000119	9999	9999	0	0	0	
GHCND:USC00417388	RAINBOW TX US	197.5	32.26667	-97.7	20000120	9999	9999	0	0	0	
GHCND:USC00417388	RAINBOW TX US	197.5	32.26667	-97.7	20000121	9999	9999	0	0	0	
GHCND:USC00417388	RAINBOW TX US	197.5	32.26667	-97.7	20000122	9999	9999	0	0	0	
GHCND:USC00417388	RAINBOW TX US	197.5	32.26667	-97.7	20000123	9999	9999	0	0	0	
GHCND:USC00417388	RAINBOW TX US	197.5	32.26667	-97.7	20000124	9999	9999	0	0	0	
GHCND:USC00417388	RAINBOW TX US	197.5	32.26667	-97.7	20000125	9999	9999	0	0	0	
GHCND:USC00417388	RAINBOW TX US	197.5	32.26667	-97.7	20000126	9999	9999	0	0	0	
GHCND:USC00417388	RAINBOW TX US	197.5	32.26667	-97.7	20000127	9999	9999	13	0	0	
GHCND:USC00417388	RAINBOW TX US	197.5	32.26667	-97.7	20000128	9999	9999	84	0	0	
GHCND:USC00417388	RAINBOW TX US	197.5	32.26667	-97.7	20000129	9999	9999	0	0	0	
GHCND:USC00417388	RAINBOW TX US	197.5	32.26667	-97.7	20000130	9999	9999	0	0	0	
GHCND:USC00417388	RAINBOW TX US	197.5	32.26667	-97.7	20000131	9999	9999	0	0	0	
GHCND:USC00417388	RAINBOW TX US	197.5	32.26667	-97.7	20000201	9999	9999	0	0	0	
GHCND:USC00417388	RAINBOW TX US	197.5	32.26667	-97.7	20000202	9999	9999	0	0	0	
GHCND:USC00417388	RAINBOW TX US	197.5	32.26667	-97.7	20000203	9999	9999	0	0	0	

STATION	STATION_NAME	ELEVATION	LATITUDE	LONGITUDE	DATE	DAPR	MDPR	PRCP	SNOW	SNWD	
GHCND:USC00417388	RAINBOW TX US	197.5	32.26667	-97.7	20000204	9999	9999	0	0	0	
GHCND:USC00417388	RAINBOW TX US	197.5	32.26667	-97.7	20000205	9999	9999	0	0	0	
GHCND:USC00417388	RAINBOW TX US	197.5	32.26667	-97.7	20000206	9999	9999	0	0	0	
GHCND:USC00417388	RAINBOW TX US	197.5	32.26667	-97.7	20000207	9999	9999	0	0	0	
GHCND:USC00417388	RAINBOW TX US	197.5	32.26667	-97.7	20000208	9999	9999	0	0	0	
GHCND:USC00417388	RAINBOW TX US	197.5	32.26667	-97.7	20000209	9999	9999	0	0	0	
GHCND:USC00417388	RAINBOW TX US	197.5	32.26667	-97.7	20000210	9999	9999	0	0	0	
GHCND:USC00417388	RAINBOW TX US	197.5	32.26667	-97.7	20000211	9999	9999	0	0	0	
GHCND:USC00417388	RAINBOW TX US	197.5	32.26667	-97.7	20000212	9999	9999	0	0	0	
GHCND:USC00417388	RAINBOW TX US	197.5	32.26667	-97.7	20000213	9999	9999	0	0	0	
GHCND:USC00417388	RAINBOW TX US	197.5	32.26667	-97.7	20000214	9999	9999	0	0	0	
GHCND:USC00417388	RAINBOW TX US	197.5	32.26667	-97.7	20000215	9999	9999	0	0	0	
GHCND:USC00417388	RAINBOW TX US	197.5	32.26667	-97.7	20000216	9999	9999	0	0	0	
GHCND:USC00417388	RAINBOW TX US	197.5	32.26667	-97.7	20000217	9999	9999	0	0	0	
GHCND:USC00417388	RAINBOW TX US	197.5	32.26667	-97.7	20000218	9999	9999	0	0	0	
GHCND:USC00417388	RAINBOW TX US	197.5	32.26667	-97.7	20000219	9999	9999	0	0	0	
GHCND:USC00417388	RAINBOW TX US	197.5	32.26667	-97.7	20000220	9999	9999	0	0	0	
GHCND:USC00417388	RAINBOW TX US	197.5	32.26667	-97.7	20000221	9999	9999	0	0	0	
GHCND:USC00417388	RAINBOW TX US	197.5	32.26667	-97.7	20000222	9999	9999	0	0	0	
GHCND:USC00417388	RAINBOW TX US	197.5	32.26667	-97.7	20000223	9999	9999	249	0	0	
GHCND:USC00417388	RAINBOW TX US	197.5	32.26667	-97.7	20000224	9999	9999	0	0	0	
GHCND:USC00417388	RAINBOW TX US	197.5	32.26667	-97.7	20000225	9999	9999	0	0	0	
GHCND:USC00417388	RAINBOW TX US	197.5	32.26667	-97.7	20000226	9999	9999	0	0	0	
GHCND:USC00417388	RAINBOW TX US	197.5	32.26667	-97.7	20000227	9999	9999	0	0	0	
GHCND:USC00417388	RAINBOW TX US	197.5	32.26667	-97.7	20000228	9999	9999	0	0	0	
GHCND:USC00417388	RAINBOW TX US	197.5	32.26667	-97.7	20000229	9999	9999	0	0	0	
GHCND:USC00417388	RAINBOW TX US	197.5	32.26667	-97.7	20000301	9999	9999	0	0	0	
GHCND:USC00417388	RAINBOW TX US	197.5	32.26667	-97.7	20000302	9999	9999	0	0	0	
GHCND:USC00417388	RAINBOW TX US	197.5	32.26667	-97.7	20000303	9999	9999	15	0	0	
GHCND:USC00417388	RAINBOW TX US	197.5	32.26667	-97.7	20000304	9999	9999	0	0	0	
GHCND:USC00417388	RAINBOW TX US	197.5	32.26667	-97.7	20000305	9999	9999	0	0	0	
GHCND:USC00417388	RAINBOW TX US	197.5	32.26667	-97.7	20000306	9999	9999	0	0	0	
GHCND:USC00417388	RAINBOW TX US	197.5	32.26667	-97.7	20000307	9999	9999	0	0	0	
GHCND:USC00417388	RAINBOW TX US	197.5	32.26667	-97.7	20000308	9999	9999	8	0	0	
GHCND:USC00417388	RAINBOW TX US	197.5	32.26667	-97.7	20000309	9999	9999	0	0	0	
GHCND:USC00417388	RAINBOW TX US	197.5	32.26667	-97.7	20000310	9999	9999	0	0	0	
GHCND:USC00417388	RAINBOW TX US	197.5	32.26667	-97.7	20000311	9999	9999	135	0	0	
GHCND:USC00417388	RAINBOW TX US	197.5	32.26667	-97.7	20000312	9999	9999	0	0	0	
GHCND:USC00417388	RAINBOW TX US	197.5	32.26667	-97.7	20000313	9999	9999	0	0	0	
GHCND:USC00417388	RAINBOW TX US	197.5	32.26667	-97.7	20000314	9999	9999	0	0	0	
GHCND:USC00417388	RAINBOW TX US	197.5	32.26667	-97.7	20000315	9999	9999	25	0	0	



STATION	STATION_NAME	ELEVATION	LATITUDE	LONGITUDE	DATE	DAPR	MDPR	PRCP	SNOW	SNWD	
GHCND:USC00417388	RAINBOW TX US	197.5	32.26667	-97.7	20000316	9999	9999	0	0	0	
GHCND:USC00417388	RAINBOW TX US	197.5	32.26667	-97.7	20000317	9999	9999	0	0	0	
GHCND:USC00417388	RAINBOW TX US	197.5	32.26667	-97.7	20000318	9999	9999	0	0	0	
GHCND:USC00417388	RAINBOW TX US	197.5	32.26667	-97.7	20000319	9999	9999	0	0	0	
GHCND:USC00417388	RAINBOW TX US	197.5	32.26667	-97.7	20000320	9999	9999	0	0	0	
GHCND:USC00417388	RAINBOW TX US	197.5	32.26667	-97.7	20000321	9999	9999	0	0	0	
GHCND:USC00417388	RAINBOW TX US	197.5	32.26667	-97.7	20000322	9999	9999	20	0	0	
GHCND:USC00417388	RAINBOW TX US	197.5	32.26667	-97.7	20000323	9999	9999	0	0	0	
GHCND:USC00417388	RAINBOW TX US	197.5	32.26667	-97.7	20000324	9999	9999	25	0	0	
GHCND:USC00417388	RAINBOW TX US	197.5	32.26667	-97.7	20000325	9999	9999	0	0	0	
GHCND:USC00417388	RAINBOW TX US	197.5	32.26667	-97.7	20000326	9999	9999	241	0	0	
GHCND:USC00417388	RAINBOW TX US	197.5	32.26667	-97.7	20000327	9999	9999	0	0	0	
GHCND:USC00417388	RAINBOW TX US	197.5	32.26667	-97.7	20000328	9999	9999	0	0	0	
GHCND:USC00417388	RAINBOW TX US	197.5	32.26667	-97.7	20000329	9999	9999	10	0	0	
GHCND:USC00417388	RAINBOW TX US	197.5	32.26667	-97.7	20000330	9999	9999	0	0	0	
GHCND:USC00417388	RAINBOW TX US	197.5	32.26667	-97.7	20000331	9999	9999	0	0	0	
GHCND:USC00417388	RAINBOW TX US	197.5	32.26667	-97.7	20000401	9999	9999	0	0	0	
GHCND:USC00417388	RAINBOW TX US	197.5	32.26667	-97.7	20000402	9999	9999	13	0	0	
GHCND:USC00417388	RAINBOW TX US	197.5	32.26667	-97.7	20000403	9999	9999	5	0	0	
GHCND:USC00417388	RAINBOW TX US	197.5	32.26667	-97.7	20000404	9999	9999	0	0	0	
GHCND:USC00417388	RAINBOW TX US	197.5	32.26667	-97.7	20000405	9999	9999	0	0	0	
GHCND:USC00417388	RAINBOW TX US	197.5	32.26667	-97.7	20000406	9999	9999	0	0	0	
GHCND:USC00417388	RAINBOW TX US	197.5	32.26667	-97.7	20000407	9999	9999	0	0	0	
GHCND:USC00417388	RAINBOW TX US	197.5	32.26667	-97.7	20000408	9999	9999	0	0	0	
GHCND:USC00417388	RAINBOW TX US	197.5	32.26667	-97.7	20000409	9999	9999	0	0	0	
GHCND:USC00417388	RAINBOW TX US	197.5	32.26667	-97.7	20000410	9999	9999	0	0	0	
GHCND:USC00417388	RAINBOW TX US	197.5	32.26667	-97.7	20000411	9999	9999	0	0	0	
GHCND:USC00417388	RAINBOW TX US	197.5	32.26667	-97.7	20000412	9999	9999	391	0	0	
GHCND:USC00417388	RAINBOW TX US	197.5	32.26667	-97.7	20000413	9999	9999	3	0	0	
GHCND:USC00417388	RAINBOW TX US	197.5	32.26667	-97.7	20000414	9999	9999	0	0	0	
GHCND:USC00417388	RAINBOW TX US	197.5	32.26667	-97.7	20000415	9999	9999	0	0	0	
GHCND:USC00417388	RAINBOW TX US	197.5	32.26667	-97.7	20000416	9999	9999	0	0	0	
GHCND:USC00417388	RAINBOW TX US	197.5	32.26667	-97.7	20000417	9999	9999	0	0	0	
GHCND:USC00417388	RAINBOW TX US	197.5	32.26667	-97.7	20000418	9999	9999	0	0	0	
GHCND:USC00417388	RAINBOW TX US	197.5	32.26667	-97.7	20000419	9999	9999	0	0	0	
GHCND:USC00417388	RAINBOW TX US	197.5	32.26667	-97.7	20000420	9999	9999	0	0	0	
GHCND:USC00417388	RAINBOW TX US	197.5	32.26667	-97.7	20000421	9999	9999	0	0	0	
GHCND:USC00417388	RAINBOW TX US	197.5	32.26667	-97.7	20000422	9999	9999	0	0	0	
GHCND:USC00417388	RAINBOW TX US	197.5	32.26667	-97.7	20000423	9999	9999	0	0	0	
GHCND:USC00417388	RAINBOW TX US	197.5	32.26667	-97.7	20000424	9999	9999	0	0	0	
GHCND:USC00417388	RAINBOW TX US	197.5	32.26667	-97.7	20000425	9999	9999	0	0	0	

STATION	STATION_NAME	ELEVATION	LATITUDE	LONGITUDE	DATE	DAPR	MDPR	PRCP	SNOW	SNWD
GHCND:USC00417388	RAINBOW TX US	197.5	32.26667	-97.7	20000426	9999	9999	0	0	0
GHCND:USC00417388	RAINBOW TX US	197.5	32.26667	-97.7	20000427	9999	9999	0	0	0
GHCND:USC00417388	RAINBOW TX US	197.5	32.26667	-97.7	20000428	9999	9999	0	0	0
GHCND:USC00417388	RAINBOW TX US	197.5	32.26667	-97.7	20000429	9999	9999	0	0	0
GHCND:USC00417388	RAINBOW TX US	197.5	32.26667	-97.7	20000430	9999	9999	0	0	0
GHCND:USC00417388	RAINBOW TX US	197.5	32.26667	-97.7	20000501	9999	9999	142	0	0
GHCND:USC00417388	RAINBOW TX US	197.5	32.26667	-97.7	20000502	9999	9999	8	0	0
GHCND:USC00417388	RAINBOW TX US	197.5	32.26667	-97.7	20000503	9999	9999	0	0	0
GHCND:USC00417388	RAINBOW TX US	197.5	32.26667	-97.7	20000504	9999	9999	33	0	0
GHCND:USC00417388	RAINBOW TX US	197.5	32.26667	-97.7	20000505	9999	9999	13	0	0
GHCND:USC00417388	RAINBOW TX US	197.5	32.26667	-97.7	20000506	9999	9999	0	0	0
GHCND:USC00417388	RAINBOW TX US	197.5	32.26667	-97.7	20000507	9999	9999	0	0	0
GHCND:USC00417388	RAINBOW TX US	197.5	32.26667	-97.7	20000508	9999	9999	0	0	0
GHCND:USC00417388	RAINBOW TX US	197.5	32.26667	-97.7	20000509	9999	9999	0	0	0
GHCND:USC00417388	RAINBOW TX US	197.5	32.26667	-97.7	20000510	9999	9999	0	0	0
GHCND:USC00417388	RAINBOW TX US	197.5	32.26667	-97.7	20000511	9999	9999	0	0	0
GHCND:USC00417388	RAINBOW TX US	197.5	32.26667	-97.7	20000512	9999	9999	0	0	0
GHCND:USC00417388	RAINBOW TX US	197.5	32.26667	-97.7	20000513	9999	9999	0	0	0
GHCND:USC00417388	RAINBOW TX US	197.5	32.26667	-97.7	20000514	9999	9999	0	0	0
GHCND:USC00417388	RAINBOW TX US	197.5	32.26667	-97.7	20000515	9999	9999	0	0	0
GHCND:USC00417388	RAINBOW TX US	197.5	32.26667	-97.7	20000516	9999	9999	0	0	0
GHCND:USC00417388	RAINBOW TX US	197.5	32.26667	-97.7	20000517	9999	9999	0	0	0
GHCND:USC00417388	RAINBOW TX US	197.5	32.26667	-97.7	20000518	9999	9999	0	0	0
GHCND:USC00417388	RAINBOW TX US	197.5	32.26667	-97.7	20000519	9999	9999	135	0	0
GHCND:USC00417388	RAINBOW TX US	197.5	32.26667	-97.7	20000520	9999	9999	318	0	0
GHCND:USC00417388	RAINBOW TX US	197.5	32.26667	-97.7	20000521	9999	9999	0	0	0
GHCND:USC00417388	RAINBOW TX US	197.5	32.26667	-97.7	20000522	9999	9999	0	0	0
GHCND:USC00417388	RAINBOW TX US	197.5	32.26667	-97.7	20000523	9999	9999	0	0	0
GHCND:USC00417388	RAINBOW TX US	197.5	32.26667	-97.7	20000524	9999	9999	0	0	0
GHCND:USC00417388	RAINBOW TX US	197.5	32.26667	-97.7	20000525	9999	9999	0	0	0
GHCND:USC00417388	RAINBOW TX US	197.5	32.26667	-97.7	20000526	9999	9999	0	0	0
GHCND:USC00417388	RAINBOW TX US	197.5	32.26667	-97.7	20000527	9999	9999	0	0	0
GHCND:USC00417388	RAINBOW TX US	197.5	32.26667	-97.7	20000528	9999	9999	15	0	0
GHCND:USC00417388	RAINBOW TX US	197.5	32.26667	-97.7	20000529	9999	9999	0	0	0
GHCND:USC00417388	RAINBOW TX US	197.5	32.26667	-97.7	20000530	9999	9999	0	0	0
GHCND:USC00417388	RAINBOW TX US	197.5	32.26667	-97.7	20000531	9999	9999	0	0	0
GHCND:USC00417388	RAINBOW TX US	197.5	32.26667	-97.7	20000601	9999	9999	0	0	0
GHCND:USC00417388	RAINBOW TX US	197.5	32.26667	-97.7	20000602	9999	9999	0	0	0
GHCND:USC00417388	RAINBOW TX US	197.5	32.26667	-97.7	20000603	9999	9999	0	0	0
GHCND:USC00417388	RAINBOW TX US	197.5	32.26667	-97.7	20000604	9999	9999	1524	0	0
GHCND:USC00417388	RAINBOW TX US	197.5	32.26667	-97.7	20000605	9999	9999	0	0	0

STATION	STATION_NAME	ELEVATION	LATITUDE	LONGITUDE	DATE	DAPR	MDPR	PRCP	SNOW	SNWD
GHCND:USC00417388	RAINBOW TX US	197.5	32.26667	-97.7	20000606	9999	9999	0	0	0
GHCND:USC00417388	RAINBOW TX US	197.5	32.26667	-97.7	20000607	9999	9999	0	0	0
GHCND:USC00417388	RAINBOW TX US	197.5	32.26667	-97.7	20000608	9999	9999	0	0	0
GHCND:USC00417388	RAINBOW TX US	197.5	32.26667	-97.7	20000609	9999	9999	61	0	0
GHCND:USC00417388	RAINBOW TX US	197.5	32.26667	-97.7	20000610	9999	9999	89	0	0
GHCND:USC00417388	RAINBOW TX US	197.5	32.26667	-97.7	20000611	9999	9999	127	0	0
GHCND:USC00417388	RAINBOW TX US	197.5	32.26667	-97.7	20000612	9999	9999	56	0	0
GHCND:USC00417388	RAINBOW TX US	197.5	32.26667	-97.7	20000613	9999	9999	13	0	0
GHCND:USC00417388	RAINBOW TX US	197.5	32.26667	-97.7	20000614	9999	9999	0	0	0
GHCND:USC00417388	RAINBOW TX US	197.5	32.26667	-97.7	20000615	9999	9999	991	0	0
GHCND:USC00417388	RAINBOW TX US	197.5	32.26667	-97.7	20000616	9999	9999	0	0	0
GHCND:USC00417388	RAINBOW TX US	197.5	32.26667	-97.7	20000617	9999	9999	0	0	0
GHCND:USC00417388	RAINBOW TX US	197.5	32.26667	-97.7	20000618	9999	9999	13	0	0
GHCND:USC00417388	RAINBOW TX US	197.5	32.26667	-97.7	20000619	9999	9999	36	0	0
GHCND:USC00417388	RAINBOW TX US	197.5	32.26667	-97.7	20000620	9999	9999	0	0	0
GHCND:USC00417388	RAINBOW TX US	197.5	32.26667	-97.7	20000621	9999	9999	0	0	0
GHCND:USC00417388	RAINBOW TX US	197.5	32.26667	-97.7	20000622	9999	9999	0	0	0
GHCND:USC00417388	RAINBOW TX US	197.5	32.26667	-97.7	20000623	9999	9999	0	0	0
GHCND:USC00417388	RAINBOW TX US	197.5	32.26667	-97.7	20000624	9999	9999	0	0	0
GHCND:USC00417388	RAINBOW TX US	197.5	32.26667	-97.7	20000625	9999	9999	0	0	0
GHCND:USC00417388	RAINBOW TX US	197.5	32.26667	-97.7	20000626	9999	9999	0	0	0
GHCND:USC00417388	RAINBOW TX US	197.5	32.26667	-97.7	20000627	9999	9999	0	0	0
GHCND:USC00417388	RAINBOW TX US	197.5	32.26667	-97.7	20000628	9999	9999	0	0	0
GHCND:USC00417388	RAINBOW TX US	197.5	32.26667	-97.7	20000629	9999	9999	0	0	0
GHCND:USC00417388	RAINBOW TX US	197.5	32.26667	-97.7	20000630	9999	9999	0	0	0
GHCND:USC00417388	RAINBOW TX US	197.5	32.26194	-97.70639	20000701	9999	9999	0	0	0
GHCND:USC00417388	RAINBOW TX US	197.5	32.26194	-97.70639	20000702	9999	9999	0	0	0
GHCND:USC00417388	RAINBOW TX US	197.5	32.26194	-97.70639	20000703	9999	9999	0	0	0
GHCND:USC00417388	RAINBOW TX US	197.5	32.26194	-97.70639	20000704	9999	9999	0	0	0
GHCND:USC00417388	RAINBOW TX US	197.5	32.26194	-97.70639	20000705	9999	9999	0	0	0
GHCND:USC00417388	RAINBOW TX US	197.5	32.26194	-97.70639	20000706	9999	9999	0	0	0
GHCND:USC00417388	RAINBOW TX US	197.5	32.26194	-97.70639	20000707	9999	9999	0	0	0
GHCND:USC00417388	RAINBOW TX US	197.5	32.26194	-97.70639	20000708	9999	9999	0	0	0
GHCND:USC00417388	RAINBOW TX US	197.5	32.26194	-97.70639	20000709	9999	9999	0	0	0
GHCND:USC00417388	RAINBOW TX US	197.5	32.26194	-97.70639	20000710	9999	9999	0	0	0
GHCND:USC00417388	RAINBOW TX US	197.5	32.26194	-97.70639	20000711	9999	9999	0	0	0
GHCND:USC00417388	RAINBOW TX US	197.5	32.26194	-97.70639	20000712	9999	9999	0	0	0
GHCND:USC00417388	RAINBOW TX US	197.5	32.26194	-97.70639	20000713	9999	9999	0	0	0
GHCND:USC00417388	RAINBOW TX US	197.5	32.26194	-97.70639	20000714	9999	9999	0	0	0
GHCND:USC00417388	RAINBOW TX US	197.5	32.26194	-97.70639	20000715	9999	9999	0	0	0
GHCND:USC00417388	RAINBOW TX US	197.5	32.26194	-97.70639	20000716	9999	9999	0	0	0





STATION	STATION_NAME	ELEVATION	LATITUDE	LONGITUDE	DATE	DAPR	MDPR	PRCP	SNOW	SNWD
GHCND:USC00417388	RAINBOW TX US	197.5	32.26194	-97.70639	20001007	9999	9999	0	0	0
GHCND:USC00417388	RAINBOW TX US	197.5	32.26194	-97.70639	20001008	9999	9999	0	0	0
GHCND:USC00417388	RAINBOW TX US	197.5	32.26194	-97.70639	20001009	9999	9999	0	0	0
GHCND:USC00417388	RAINBOW TX US	197.5	32.26194	-97.70639	20001010	9999	9999	0	0	0
GHCND:USC00417388	RAINBOW TX US	197.5	32.26194	-97.70639	20001011	9999	9999	0	0	0
GHCND:USC00417388	RAINBOW TX US	197.5	32.26194	-97.70639	20001012	9999	9999	0	0	0
GHCND:USC00417388	RAINBOW TX US	197.5	32.26194	-97.70639	20001013	9999	9999	0	0	0
GHCND:USC00417388	RAINBOW TX US	197.5	32.26194	-97.70639	20001014	9999	9999	0	0	0
GHCND:USC00417388	RAINBOW TX US	197.5	32.26194	-97.70639	20001015	9999	9999	0	0	0
GHCND:USC00417388	RAINBOW TX US	197.5	32.26194	-97.70639	20001016	9999	9999	203	0	0
GHCND:USC00417388	RAINBOW TX US	197.5	32.26194	-97.70639	20001017	9999	9999	0	0	0
GHCND:USC00417388	RAINBOW TX US	197.5	32.26194	-97.70639	20001018	9999	9999	13	0	0
GHCND:USC00417388	RAINBOW TX US	197.5	32.26194	-97.70639	20001019	9999	9999	28	0	0
GHCND:USC00417388	RAINBOW TX US	197.5	32.26194	-97.70639	20001020	9999	9999	10	0	0
GHCND:USC00417388	RAINBOW TX US	197.5	32.26194	-97.70639	20001021	9999	9999	51	0	0
GHCND:USC00417388	RAINBOW TX US	197.5	32.26194	-97.70639	20001022	9999	9999	165	0	0
GHCND:USC00417388	RAINBOW TX US	197.5	32.26194	-97.70639	20001023	9999	9999	64	0	0
GHCND:USC00417388	RAINBOW TX US	197.5	32.26194	-97.70639	20001024	9999	9999	140	0	0
GHCND:USC00417388	RAINBOW TX US	197.5	32.26194	-97.70639	20001025	9999	9999	3	0	0
GHCND:USC00417388	RAINBOW TX US	197.5	32.26194	-97.70639	20001026	9999	9999	0	0	0
GHCND:USC00417388	RAINBOW TX US	197.5	32.26194	-97.70639	20001027	9999	9999	0	0	0
GHCND:USC00417388	RAINBOW TX US	197.5	32.26194	-97.70639	20001028	9999	9999	0	0	0
GHCND:USC00417388	RAINBOW TX US	197.5	32.26194	-97.70639	20001029	9999	9999	737	0	0
GHCND:USC00417388	RAINBOW TX US	197.5	32.26194	-97.70639	20001030	9999	9999	119	0	0
GHCND:USC00417388	RAINBOW TX US	197.5	32.26194	-97.70639	20001031	9999	9999	0	0	0
GHCND:USC00417388	RAINBOW TX US	197.5	32.26194	-97.70639	20001101	9999	9999	0	0	0
GHCND:USC00417388	RAINBOW TX US	197.5	32.26194	-97.70639	20001102	9999	9999	15	0	0
GHCND:USC00417388	RAINBOW TX US	197.5	32.26194	-97.70639	20001103	9999	9999	89	0	0
GHCND:USC00417388	RAINBOW TX US	197.5	32.26194	-97.70639	20001104	9999	9999	234	0	0
GHCND:USC00417388	RAINBOW TX US	197.5	32.26194	-97.70639	20001105	9999	9999	0	0	0
GHCND:USC00417388	RAINBOW TX US	197.5	32.26194	-97.70639	20001106	9999	9999	434	0	0
GHCND:USC00417388	RAINBOW TX US	197.5	32.26194	-97.70639	20001107	9999	9999	5	0	0
GHCND:USC00417388	RAINBOW TX US	197.5	32.26194	-97.70639	20001108	9999	9999	130	0	0
GHCND:USC00417388	RAINBOW TX US	197.5	32.26194	-97.70639	20001109	9999	9999	8	0	0
GHCND:USC00417388	RAINBOW TX US	197.5	32.26194	-97.70639	20001110	9999	9999	0	0	0
GHCND:USC00417388	RAINBOW TX US	197.5	32.26194	-97.70639	20001111	9999	9999	0	0	0
GHCND:USC00417388	RAINBOW TX US	197.5	32.26194	-97.70639	20001112	9999	9999	178	0	0
GHCND:USC00417388	RAINBOW TX US	197.5	32.26194	-97.70639	20001113	9999	9999	152	0	0
GHCND:USC00417388	RAINBOW TX US	197.5	32.26194	-97.70639	20001114	9999	9999	0	0	0
GHCND:USC00417388	RAINBOW TX US	197.5	32.26194	-97.70639	20001115	9999	9999	0	0	0
GHCND:USC00417388	RAINBOW TX US	197.5	32.26194	-97.70639	20001116	9999	9999	0	0	0

STATION	STATION_NAME	ELEVATION	LATITUDE	LONGITUDE	DATE	DAPR	MDPR	PRCP	SNOW	SNWD
GHCND:USC00417388	RAINBOW TX US	197.5	32.26194	-97.70639	20001117	9999	9999	0	0	0
GHCND:USC00417388	RAINBOW TX US	197.5	32.26194	-97.70639	20001118	9999	9999	25	0	0
GHCND:USC00417388	RAINBOW TX US	197.5	32.26194	-97.70639	20001119	9999	9999	0	0	0
GHCND:USC00417388	RAINBOW TX US	197.5	32.26194	-97.70639	20001120	9999	9999	0	0	0
GHCND:USC00417388	RAINBOW TX US	197.5	32.26194	-97.70639	20001121	9999	9999	0	0	0
GHCND:USC00417388	RAINBOW TX US	197.5	32.26194	-97.70639	20001122	9999	9999	0	0	0
GHCND:USC00417388	RAINBOW TX US	197.5	32.26194	-97.70639	20001123	9999	9999	30	0	0
GHCND:USC00417388	RAINBOW TX US	197.5	32.26194	-97.70639	20001124	9999	9999	91	0	0
GHCND:USC00417388	RAINBOW TX US	197.5	32.26194	-97.70639	20001125	9999	9999	0	0	0
GHCND:USC00417388	RAINBOW TX US	197.5	32.26194	-97.70639	20001126	9999	9999	0	0	0
GHCND:USC00417388	RAINBOW TX US	197.5	32.26194	-97.70639	20001127	9999	9999	0	0	0
GHCND:USC00417388	RAINBOW TX US	197.5	32.26194	-97.70639	20001128	9999	9999	0	0	0
GHCND:USC00417388	RAINBOW TX US	197.5	32.26194	-97.70639	20001129	9999	9999	0	0	0
GHCND:USC00417388	RAINBOW TX US	197.5	32.26194	-97.70639	20001130	9999	9999	0	0	0
GHCND:USC00417388	RAINBOW TX US	197.5	32.26194	-97.70639	20001201	9999	9999	0	0	0
GHCND:USC00417388	RAINBOW TX US	197.5	32.26194	-97.70639	20001202	9999	9999	0	0	0
GHCND:USC00417388	RAINBOW TX US	197.5	32.26194	-97.70639	20001203	9999	9999	0	0	0
GHCND:USC00417388	RAINBOW TX US	197.5	32.26194	-97.70639	20001204	9999	9999	3	0	0
GHCND:USC00417388	RAINBOW TX US	197.5	32.26194	-97.70639	20001205	9999	9999	0	0	0
GHCND:USC00417388	RAINBOW TX US	197.5	32.26194	-97.70639	20001206	9999	9999	0	0	0
GHCND:USC00417388	RAINBOW TX US	197.5	32.26194	-97.70639	20001207	9999	9999	0	0	0
GHCND:USC00417388	RAINBOW TX US	197.5	32.26194	-97.70639	20001208	9999	9999	0	0	0
GHCND:USC00417388	RAINBOW TX US	197.5	32.26194	-97.70639	20001209	9999	9999	0	0	0
GHCND:USC00417388	RAINBOW TX US	197.5	32.26194	-97.70639	20001210	9999	9999	0	0	0
GHCND:USC00417388	RAINBOW TX US	197.5	32.26194	-97.70639	20001211	9999	9999	0	0	0
GHCND:USC00417388	RAINBOW TX US	197.5	32.26194	-97.70639	20001212	9999	9999	0	0	0
GHCND:USC00417388	RAINBOW TX US	197.5	32.26194	-97.70639	20001213	9999	9999	18	9999	9999
GHCND:USC00417388	RAINBOW TX US	197.5	32.26194	-97.70639	20001214	9999	9999	0	0	0
GHCND:USC00417388	RAINBOW TX US	197.5	32.26194	-97.70639	20001215	9999	9999	36	0	0
GHCND:USC00417388	RAINBOW TX US	197.5	32.26194	-97.70639	20001216	9999	9999	0	0	0
GHCND:USC00417388	RAINBOW TX US	197.5	32.26194	-97.70639	20001217	9999	9999	0	0	0
GHCND:USC00417388	RAINBOW TX US	197.5	32.26194	-97.70639	20001218	9999	9999	0	0	0
GHCND:USC00417388	RAINBOW TX US	197.5	32.26194	-97.70639	20001219	9999	9999	0	0	0
GHCND:USC00417388	RAINBOW TX US	197.5	32.26194	-97.70639	20001220	9999	9999	0	0	0
GHCND:USC00417388	RAINBOW TX US	197.5	32.26194	-97.70639	20001221	9999	9999	0	0	0
GHCND:USC00417388	RAINBOW TX US	197.5	32.26194	-97.70639	20001222	9999	9999	0	0	0
GHCND:USC00417388	RAINBOW TX US	197.5	32.26194	-97.70639	20001223	9999	9999	0	0	0
GHCND:USC00417388	RAINBOW TX US	197.5	32.26194	-97.70639	20001224	9999	9999	0	0	0
GHCND:USC00417388	RAINBOW TX US	197.5	32.26194	-97.70639	20001225	9999	9999	36	0	0
GHCND:USC00417388	RAINBOW TX US	197.5	32.26194	-97.70639	20001226	9999	9999	340	0	0
GHCND:USC00417388	RAINBOW TX US	197.5	32.26194	-97.70639	20001227	9999	9999	117	0	0

STATION	STATION_NAME	ELEVATION	LATITUDE	LONGITUDE	DATE	DAPR	MDPR	PRCP	SNOW	SNWD
GHCND:USC00417388	RAINBOW TX US	197.5	32.26194	-97.70639	20001228	9999	9999	38	0	0
GHCND:USC00417388	RAINBOW TX US	197.5	32.26194	-97.70639	20001229	9999	9999	0	0	0
GHCND:USC00417388	RAINBOW TX US	197.5	32.26194	-97.70639	20001230	9999	9999	0	0	0
GHCND:USC00417388	RAINBOW TX US	197.5	32.26194	-97.70639	20001231	9999	9999	0	0	0
GHCND:USC00417388	RAINBOW TX US	197.5	32.26194	-97.70639	20010101	9999	9999	38	0	0
GHCND:USC00417388	RAINBOW TX US	197.5	32.26194	-97.70639	20010102	9999	9999	0	0	0
GHCND:USC00417388	RAINBOW TX US	197.5	32.26194	-97.70639	20010103	9999	9999	0	0	0
GHCND:USC00417388	RAINBOW TX US	197.5	32.26194	-97.70639	20010104	9999	9999	0	0	0
GHCND:USC00417388	RAINBOW TX US	197.5	32.26194	-97.70639	20010105	9999	9999	0	0	0
GHCND:USC00417388	RAINBOW TX US	197.5	32.26194	-97.70639	20010106	9999	9999	0	0	0
GHCND:USC00417388	RAINBOW TX US	197.5	32.26194	-97.70639	20010107	9999	9999	0	0	0
GHCND:USC00417388	RAINBOW TX US	197.5	32.26194	-97.70639	20010108	9999	9999	0	0	0
GHCND:USC00417388	RAINBOW TX US	197.5	32.26194	-97.70639	20010109	9999	9999	0	0	0
GHCND:USC00417388	RAINBOW TX US	197.5	32.26194	-97.70639	20010110	9999	9999	8	0	0
GHCND:USC00417388	RAINBOW TX US	197.5	32.26194	-97.70639	20010111	9999	9999	109	0	0
GHCND:USC00417388	RAINBOW TX US	197.5	32.26194	-97.70639	20010112	9999	9999	0	0	0
GHCND:USC00417388	RAINBOW TX US	197.5	32.26194	-97.70639	20010113	9999	9999	0	0	0
GHCND:USC00417388	RAINBOW TX US	197.5	32.26194	-97.70639	20010114	9999	9999	25	0	0
GHCND:USC00417388	RAINBOW TX US	197.5	32.26194	-97.70639	20010115	9999	9999	0	0	0
GHCND:USC00417388	RAINBOW TX US	197.5	32.26194	-97.70639	20010116	9999	9999	10	0	0
GHCND:USC00417388	RAINBOW TX US	197.5	32.26194	-97.70639	20010117	9999	9999	94	0	0
GHCND:USC00417388	RAINBOW TX US	197.5	32.26194	-97.70639	20010118	9999	9999	56	0	0
GHCND:USC00417388	RAINBOW TX US	197.5	32.26194	-97.70639	20010119	9999	9999	10	0	0
GHCND:USC00417388	RAINBOW TX US	197.5	32.26194	-97.70639	20010120	9999	9999	0	0	0
GHCND:USC00417388	RAINBOW TX US	197.5	32.26194	-97.70639	20010121	9999	9999	0	0	0
GHCND:USC00417388	RAINBOW TX US	197.5	32.26194	-97.70639	20010122	9999	9999	0	0	0
GHCND:USC00417388	RAINBOW TX US	197.5	32.26194	-97.70639	20010123	9999	9999	0	0	0
GHCND:USC00417388	RAINBOW TX US	197.5	32.26194	-97.70639	20010124	9999	9999	0	0	0
GHCND:USC00417388	RAINBOW TX US	197.5	32.26194	-97.70639	20010125	9999	9999	0	0	0
GHCND:USC00417388	RAINBOW TX US	197.5	32.26194	-97.70639	20010126	9999	9999	0	0	0
GHCND:USC00417388	RAINBOW TX US	197.5	32.26194	-97.70639	20010127	9999	9999	25	0	0
GHCND:USC00417388	RAINBOW TX US	197.5	32.26194	-97.70639	20010128	9999	9999	102	0	0
GHCND:USC00417388	RAINBOW TX US	197.5	32.26194	-97.70639	20010129	9999	9999	386	0	0
GHCND:USC00417388	RAINBOW TX US	197.5	32.26194	-97.70639	20010130	9999	9999	0	0	0
GHCND:USC00417388	RAINBOW TX US	197.5	32.26194	-97.70639	20010131	9999	9999	0	0	0
GHCND:USC00417388	RAINBOW TX US	197.5	32.26194	-97.70639	20010201	9999	9999	0	0	0
GHCND:USC00417388	RAINBOW TX US	197.5	32.26194	-97.70639	20010202	9999	9999	0	0	0
GHCND:USC00417388	RAINBOW TX US	197.5	32.26194	-97.70639	20010203	9999	9999	0	0	0
GHCND:USC00417388	RAINBOW TX US	197.5	32.26194	-97.70639	20010204	9999	9999	0	0	0
GHCND:USC00417388	RAINBOW TX US	197.5	32.26194	-97.70639	20010205	9999	9999	0	0	0
GHCND:USC00417388	RAINBOW TX US	197.5	32.26194	-97.70639	20010206	9999	9999	0	0	0



STATION	STATION_NAME	ELEVATION	LATITUDE	LONGITUDE	DATE	DAPR	MDPR	PRCP	SNOW	SNWD
GHCND:USC00417388	RAINBOW TX US	197.5	32.26194	-97.70639	20010207	9999	9999	0	0	0
GHCND:USC00417388	RAINBOW TX US	197.5	32.26194	-97.70639	20010208	9999	9999	0	0	0
GHCND:USC00417388	RAINBOW TX US	197.5	32.26194	-97.70639	20010209	9999	9999	58	0	0
GHCND:USC00417388	RAINBOW TX US	197.5	32.26194	-97.70639	20010210	9999	9999	0	0	0
GHCND:USC00417388	RAINBOW TX US	197.5	32.26194	-97.70639	20010211	9999	9999	0	0	0
GHCND:USC00417388	RAINBOW TX US	197.5	32.26194	-97.70639	20010212	9999	9999	8	0	0
GHCND:USC00417388	RAINBOW TX US	197.5	32.26194	-97.70639	20010213	9999	9999	36	0	0
GHCND:USC00417388	RAINBOW TX US	197.5	32.26194	-97.70639	20010214	9999	9999	8	0	0
GHCND:USC00417388	RAINBOW TX US	197.5	32.26194	-97.70639	20010215	9999	9999	58	0	0
GHCND:USC00417388	RAINBOW TX US	197.5	32.26194	-97.70639	20010216	9999	9999	465	0	0
GHCND:USC00417388	RAINBOW TX US	197.5	32.26194	-97.70639	20010217	9999	9999	0	0	0
GHCND:USC00417388	RAINBOW TX US	197.5	32.26194	-97.70639	20010218	9999	9999	0	0	0
GHCND:USC00417388	RAINBOW TX US	197.5	32.26194	-97.70639	20010219	9999	9999	0	0	0
GHCND:USC00417388	RAINBOW TX US	197.5	32.26194	-97.70639	20010220	9999	9999	0	0	0
GHCND:USC00417388	RAINBOW TX US	197.5	32.26194	-97.70639	20010221	9999	9999	0	0	0
GHCND:USC00417388	RAINBOW TX US	197.5	32.26194	-97.70639	20010222	9999	9999	0	0	0
GHCND:USC00417388	RAINBOW TX US	197.5	32.26194	-97.70639	20010223	9999	9999	8	0	0
GHCND:USC00417388	RAINBOW TX US	197.5	32.26194	-97.70639	20010224	9999	9999	102	0	0
GHCND:USC00417388	RAINBOW TX US	197.5	32.26194	-97.70639	20010225	9999	9999	20	0	0
GHCND:USC00417388	RAINBOW TX US	197.5	32.26194	-97.70639	20010226	9999	9999	0	0	0
GHCND:USC00417388	RAINBOW TX US	197.5	32.26194	-97.70639	20010227	9999	9999	89	0	0
GHCND:USC00417388	RAINBOW TX US	197.5	32.26194	-97.70639	20010228	9999	9999	351	0	0
GHCND:USC00417388	RAINBOW TX US	197.5	32.26194	-97.70639	20010301	9999	9999	279	0	0
GHCND:USC00417388	RAINBOW TX US	197.5	32.26194	-97.70639	20010302	9999	9999	18	0	0
GHCND:USC00417388	RAINBOW TX US	197.5	32.26194	-97.70639	20010303	9999	9999	51	0	0
GHCND:USC00417388	RAINBOW TX US	197.5	32.26194	-97.70639	20010304	9999	9999	25	0	0
GHCND:USC00417388	RAINBOW TX US	197.5	32.26194	-97.70639	20010305	9999	9999	0	0	0
GHCND:USC00417388	RAINBOW TX US	197.5	32.26194	-97.70639	20010306	9999	9999	0	0	0
GHCND:USC00417388	RAINBOW TX US	197.5	32.26194	-97.70639	20010307	9999	9999	0	0	0
GHCND:USC00417388	RAINBOW TX US	197.5	32.26194	-97.70639	20010308	9999	9999	0	0	0
GHCND:USC00417388	RAINBOW TX US	197.5	32.26194	-97.70639	20010309	9999	9999	284	0	0
GHCND:USC00417388	RAINBOW TX US	197.5	32.26194	-97.70639	20010310	9999	9999	0	0	0
GHCND:USC00417388	RAINBOW TX US	197.5	32.26194	-97.70639	20010311	9999	9999	0	0	0
GHCND:USC00417388	RAINBOW TX US	197.5	32.26194	-97.70639	20010312	9999	9999	89	0	0
GHCND:USC00417388	RAINBOW TX US	197.5	32.26194	-97.70639	20010313	9999	9999	0	0	0
GHCND:USC00417388	RAINBOW TX US	197.5	32.26194	-97.70639	20010314	9999	9999	0	0	0
GHCND:USC00417388	RAINBOW TX US	197.5	32.26194	-97.70639	20010315	9999	9999	28	0	0
GHCND:USC00417388	RAINBOW TX US	197.5	32.26194	-97.70639	20010316	9999	9999	0	0	0
GHCND:USC00417388	RAINBOW TX US	197.5	32.26194	-97.70639	20010317	9999	9999	0	0	0
GHCND:USC00417388	RAINBOW TX US	197.5	32.26194	-97.70639	20010318	9999	9999	0	0	0
GHCND:USC00417388	RAINBOW TX US	197.5	32.26194	-97.70639	20010319	9999	9999	5	0	0

STATION	STATION_NAME	ELEVATION	LATITUDE	LONGITUDE	DATE	DAPR	MDPR	PRCP	SNOW	SNWD
GHCND:USC00417388	RAINBOW TX US	197.5	32.26194	-97.70639	20010320	9999	9999	3	0	0
GHCND:USC00417388	RAINBOW TX US	197.5	32.26194	-97.70639	20010321	9999	9999	0	0	0
GHCND:USC00417388	RAINBOW TX US	197.5	32.26194	-97.70639	20010322	9999	9999	0	0	0
GHCND:USC00417388	RAINBOW TX US	197.5	32.26194	-97.70639	20010323	9999	9999	0	0	0
GHCND:USC00417388	RAINBOW TX US	197.5	32.26194	-97.70639	20010324	9999	9999	124	0	0
GHCND:USC00417388	RAINBOW TX US	197.5	32.26194	-97.70639	20010325	9999	9999	99	0	0
GHCND:USC00417388	RAINBOW TX US	197.5	32.26194	-97.70639	20010326	9999	9999	0	0	0
GHCND:USC00417388	RAINBOW TX US	197.5	32.26194	-97.70639	20010327	9999	9999	15	0	0
GHCND:USC00417388	RAINBOW TX US	197.5	32.26194	-97.70639	20010328	9999	9999	150	0	0
GHCND:USC00417388	RAINBOW TX US	197.5	32.26194	-97.70639	20010329	9999	9999	10	0	0
GHCND:USC00417388	RAINBOW TX US	197.5	32.26194	-97.70639	20010330	9999	9999	64	0	0
GHCND:USC00417388	RAINBOW TX US	197.5	32.26194	-97.70639	20010331	9999	9999	13	0	0
GHCND:USC00417388	RAINBOW TX US	197.5	32.26194	-97.70639	20010401	9999	9999	0	0	0
GHCND:USC00417388	RAINBOW TX US	197.5	32.26194	-97.70639	20010402	9999	9999	0	0	0
GHCND:USC00417388	RAINBOW TX US	197.5	32.26194	-97.70639	20010403	9999	9999	0	0	0
GHCND:USC00417388	RAINBOW TX US	197.5	32.26194	-97.70639	20010404	9999	9999	0	0	0
GHCND:USC00417388	RAINBOW TX US	197.5	32.26194	-97.70639	20010405	9999	9999	0	0	0
GHCND:USC00417388	RAINBOW TX US	197.5	32.26194	-97.70639	20010406	9999	9999	0	0	0
GHCND:USC00417388	RAINBOW TX US	197.5	32.26194	-97.70639	20010407	9999	9999	0	0	0
GHCND:USC00417388	RAINBOW TX US	197.5	32.26194	-97.70639	20010408	9999	9999	0	0	0
GHCND:USC00417388	RAINBOW TX US	197.5	32.26194	-97.70639	20010409	9999	9999	0	0	0
GHCND:USC00417388	RAINBOW TX US	197.5	32.26194	-97.70639	20010410	9999	9999	0	0	0
GHCND:USC00417388	RAINBOW TX US	197.5	32.26194	-97.70639	20010411	9999	9999	165	0	0
GHCND:USC00417388	RAINBOW TX US	197.5	32.26194	-97.70639	20010412	9999	9999	0	0	0
GHCND:USC00417388	RAINBOW TX US	197.5	32.26194	-97.70639	20010413	9999	9999	0	0	0
GHCND:USC00417388	RAINBOW TX US	197.5	32.26194	-97.70639	20010414	9999	9999	0	0	0
GHCND:USC00417388	RAINBOW TX US	197.5	32.26194	-97.70639	20010415	9999	9999	0	0	0
GHCND:USC00417388	RAINBOW TX US	197.5	32.26194	-97.70639	20010416	9999	9999	0	0	0
GHCND:USC00417388	RAINBOW TX US	197.5	32.26194	-97.70639	20010417	9999	9999	3	0	0
GHCND:USC00417388	RAINBOW TX US	197.5	32.26194	-97.70639	20010418	9999	9999	0	0	0
GHCND:USC00417388	RAINBOW TX US	197.5	32.26194	-97.70639	20010419	9999	9999	0	0	0
GHCND:USC00417388	RAINBOW TX US	197.5	32.26194	-97.70639	20010420	9999	9999	0	0	0
GHCND:USC00417388	RAINBOW TX US	197.5	32.26194	-97.70639	20010421	9999	9999	0	0	0
GHCND:USC00417388	RAINBOW TX US	197.5	32.26194	-97.70639	20010422	9999	9999	0	0	0
GHCND:USC00417388	RAINBOW TX US	197.5	32.26194	-97.70639	20010423	9999	9999	13	0	0
GHCND:USC00417388	RAINBOW TX US	197.5	32.26194	-97.70639	20010424	9999	9999	0	0	0
GHCND:USC00417388	RAINBOW TX US	197.5	32.26194	-97.70639	20010425	9999	9999	0	0	0
GHCND:USC00417388	RAINBOW TX US	197.5	32.26194	-97.70639	20010426	9999	9999	0	0	0
GHCND:USC00417388	RAINBOW TX US	197.5	32.26194	-97.70639	20010427	9999	9999	0	0	0
GHCND:USC00417388	RAINBOW TX US	197.5	32.26194	-97.70639	20010428	9999	9999	0	0	0
GHCND:USC00417388	RAINBOW TX US	197.5	32.26194	-97.70639	20010429	9999	9999	0	0	0

STATION	STATION_NAME	ELEVATION	LATITUDE	LONGITUDE	DATE	DAPR	MDPR	PRCP	SNOW	SNWD	
GHCND:USC00417388	RAINBOW TX US	197.5	32.26194	-97.70639	20010430	9999	9999	0	0	0	
GHCND:USC00417388	RAINBOW TX US	197.5	32.26194	-97.70639	20010501	9999	9999	0	0	0	
GHCND:USC00417388	RAINBOW TX US	197.5	32.26194	-97.70639	20010502	9999	9999	0	0	0	
GHCND:USC00417388	RAINBOW TX US	197.5	32.26194	-97.70639	20010503	9999	9999	0	0	0	
GHCND:USC00417388	RAINBOW TX US	197.5	32.26194	-97.70639	20010504	9999	9999	0	0	0	
GHCND:USC00417388	RAINBOW TX US	197.5	32.26194	-97.70639	20010505	9999	9999	140	0	0	
GHCND:USC00417388	RAINBOW TX US	197.5	32.26194	-97.70639	20010506	9999	9999	89	0	0	
GHCND:USC00417388	RAINBOW TX US	197.5	32.26194	-97.70639	20010507	9999	9999	5	0	0	
GHCND:USC00417388	RAINBOW TX US	197.5	32.26194	-97.70639	20010508	9999	9999	0	0	0	
GHCND:USC00417388	RAINBOW TX US	197.5	32.26194	-97.70639	20010509	9999	9999	0	0	0	
GHCND:USC00417388	RAINBOW TX US	197.5	32.26194	-97.70639	20010510	9999	9999	0	0	0	
GHCND:USC00417388	RAINBOW TX US	197.5	32.26194	-97.70639	20010511	9999	9999	0	0	0	
GHCND:USC00417388	RAINBOW TX US	197.5	32.26194	-97.70639	20010512	9999	9999	25	0	0	
GHCND:USC00417388	RAINBOW TX US	197.5	32.26194	-97.70639	20010513	9999	9999	0	0	0	
GHCND:USC00417388	RAINBOW TX US	197.5	32.26194	-97.70639	20010514	9999	9999	0	0	0	
GHCND:USC00417388	RAINBOW TX US	197.5	32.26194	-97.70639	20010515	9999	9999	0	0	0	
GHCND:USC00417388	RAINBOW TX US	197.5	32.26194	-97.70639	20010516	9999	9999	0	0	0	
GHCND:USC00417388	RAINBOW TX US	197.5	32.26194	-97.70639	20010517	9999	9999	0	0	0	
GHCND:USC00417388	RAINBOW TX US	197.5	32.26194	-97.70639	20010518	9999	9999	0	0	0	
GHCND:USC00417388	RAINBOW TX US	197.5	32.26194	-97.70639	20010519	9999	9999	0	0	0	
GHCND:USC00417388	RAINBOW TX US	197.5	32.26194	-97.70639	20010520	9999	9999	0	0	0	
GHCND:USC00417388	RAINBOW TX US	197.5	32.26194	-97.70639	20010521	9999	9999	0	0	0	
GHCND:USC00417388	RAINBOW TX US	197.5	32.26194	-97.70639	20010522	9999	9999	0	0	0	
GHCND:USC00417388	RAINBOW TX US	197.5	32.26194	-97.70639	20010523	9999	9999	0	0	0	
GHCND:USC00417388	RAINBOW TX US	197.5	32.26194	-97.70639	20010524	9999	9999	0	0	0	
GHCND:USC00417388	RAINBOW TX US	197.5	32.26194	-97.70639	20010525	9999	9999	0	0	0	
GHCND:USC00417388	RAINBOW TX US	197.5	32.26194	-97.70639	20010526	9999	9999	76	0	0	
GHCND:USC00417388	RAINBOW TX US	197.5	32.26194	-97.70639	20010527	9999	9999	135	0	0	
GHCND:USC00417388	RAINBOW TX US	197.5	32.26194	-97.70639	20010528	9999	9999	0	0	0	
GHCND:USC00417388	RAINBOW TX US	197.5	32.26194	-97.70639	20010529	9999	9999	0	0	0	
GHCND:USC00417388	RAINBOW TX US	197.5	32.26194	-97.70639	20010530	9999	9999	0	0	0	
GHCND:USC00417388	RAINBOW TX US	197.5	32.26194	-97.70639	20010531	9999	9999	97	0	0	
GHCND:USC00417388	RAINBOW TX US	197.5	32.26194	-97.70639	20010601	9999	9999	0	0	0	
GHCND:USC00417388	RAINBOW TX US	197.5	32.26194	-97.70639	20010602	9999	9999	0	0	0	
GHCND:USC00417388	RAINBOW TX US	197.5	32.26194	-97.70639	20010603	9999	9999	0	0	0	
GHCND:USC00417388	RAINBOW TX US	197.5	32.26194	-97.70639	20010604	9999	9999	0	0	0	
GHCND:USC00417388	RAINBOW TX US	197.5	32.26194	-97.70639	20010605	9999	9999	0	0	0	
GHCND:USC00417388	RAINBOW TX US	197.5	32.26194	-97.70639	20010606	9999	9999	0	0	0	
GHCND:USC00417388	RAINBOW TX US	197.5	32.26194	-97.70639	20010607	9999	9999	0	0	0	
GHCND:USC00417388	RAINBOW TX US	197.5	32.26194	-97.70639	20010608	9999	9999	0	0	0	
GHCND:USC00417388	RAINBOW TX US	197.5	32.26194	-97.70639	20010609	9999	9999	0	0	0	

STATION	STATION_NAME	ELEVATION	LATITUDE	LONGITUDE	DATE	DAPR	MDPR	PRCP	SNOW	SNWD
GHCND:USC00417388	RAINBOW TX US	197.5	32.26194	-97.70639	20010610	9999	9999	0	0	0
GHCND:USC00417388	RAINBOW TX US	197.5	32.26194	-97.70639	20010611	9999	9999	0	0	0
GHCND:USC00417388	RAINBOW TX US	197.5	32.26194	-97.70639	20010612	9999	9999	0	0	0
GHCND:USC00417388	RAINBOW TX US	197.5	32.26194	-97.70639	20010613	9999	9999	0	0	0
GHCND:USC00417388	RAINBOW TX US	197.5	32.26194	-97.70639	20010614	9999	9999	0	0	0
GHCND:USC00417388	RAINBOW TX US	197.5	32.26194	-97.70639	20010615	9999	9999	157	0	0
GHCND:USC00417388	RAINBOW TX US	197.5	32.26194	-97.70639	20010616	9999	9999	0	0	0
GHCND:USC00417388	RAINBOW TX US	197.5	32.26194	-97.70639	20010617	9999	9999	0	0	0
GHCND:USC00417388	RAINBOW TX US	197.5	32.26194	-97.70639	20010618	9999	9999	0	0	0
GHCND:USC00417388	RAINBOW TX US	197.5	32.26194	-97.70639	20010619	9999	9999	0	0	0
GHCND:USC00417388	RAINBOW TX US	197.5	32.26194	-97.70639	20010620	9999	9999	0	0	0
GHCND:USC00417388	RAINBOW TX US	197.5	32.26194	-97.70639	20010621	9999	9999	0	0	0
GHCND:USC00417388	RAINBOW TX US	197.5	32.26194	-97.70639	20010622	9999	9999	51	0	0
GHCND:USC00417388	RAINBOW TX US	197.5	32.26194	-97.70639	20010623	9999	9999	0	0	0
GHCND:USC00417388	RAINBOW TX US	197.5	32.26194	-97.70639	20010624	9999	9999	0	0	0
GHCND:USC00417388	RAINBOW TX US	197.5	32.26194	-97.70639	20010625	9999	9999	0	0	0
GHCND:USC00417388	RAINBOW TX US	197.5	32.26194	-97.70639	20010626	9999	9999	0	0	0
GHCND:USC00417388	RAINBOW TX US	197.5	32.26194	-97.70639	20010627	9999	9999	0	0	0
GHCND:USC00417388	RAINBOW TX US	197.5	32.26194	-97.70639	20010628	9999	9999	10	0	0
GHCND:USC00417388	RAINBOW TX US	197.5	32.26194	-97.70639	20010629	9999	9999	0	0	0
GHCND:USC00417388	RAINBOW TX US	197.5	32.26194	-97.70639	20010630	9999	9999	0	0	0
GHCND:USC00417388	RAINBOW TX US	197.5	32.26194	-97.70639	20010701	9999	9999	5	0	0
GHCND:USC00417388	RAINBOW TX US	197.5	32.26194	-97.70639	20010702	9999	9999	178	0	0
GHCND:USC00417388	RAINBOW TX US	197.5	32.26194	-97.70639	20010703	9999	9999	0	0	0
GHCND:USC00417388	RAINBOW TX US	197.5	32.26194	-97.70639	20010704	9999	9999	0	0	0
GHCND:USC00417388	RAINBOW TX US	197.5	32.26194	-97.70639	20010705	9999	9999	0	0	0
GHCND:USC00417388	RAINBOW TX US	197.5	32.26194	-97.70639	20010706	9999	9999	0	0	0
GHCND:USC00417388	RAINBOW TX US	197.5	32.26194	-97.70639	20010707	9999	9999	0	0	0
GHCND:USC00417388	RAINBOW TX US	197.5	32.26194	-97.70639	20010708	9999	9999	0	0	0
GHCND:USC00417388	RAINBOW TX US	197.5	32.26194	-97.70639	20010709	9999	9999	0	0	0
GHCND:USC00417388	RAINBOW TX US	197.5	32.26194	-97.70639	20010710	9999	9999	0	0	0
GHCND:USC00417388	RAINBOW TX US	197.5	32.26194	-97.70639	20010711	9999	9999	0	0	0
GHCND:USC00417388	RAINBOW TX US	197.5	32.26194	-97.70639	20010712	9999	9999	0	0	0
GHCND:USC00417388	RAINBOW TX US	197.5	32.26194	-97.70639	20010713	9999	9999	0	0	0
GHCND:USC00417388	RAINBOW TX US	197.5	32.26194	-97.70639	20010714	9999	9999	0	0	0
GHCND:USC00417388	RAINBOW TX US	197.5	32.26194	-97.70639	20010715	9999	9999	0	0	0
GHCND:USC00417388	RAINBOW TX US	197.5	32.26194	-97.70639	20010716	9999	9999	0	0	0
GHCND:USC00417388	RAINBOW TX US	197.5	32.26194	-97.70639	20010717	9999	9999	0	0	0
GHCND:USC00417388	RAINBOW TX US	197.5	32.26194	-97.70639	20010718	9999	9999	0	0	0
GHCND:USC00417388	RAINBOW TX US	197.5	32.26194	-97.70639	20010719	9999	9999	0	0	0
GHCND:USC00417388	RAINBOW TX US	197.5	32.26194	-97.70639	20010720	9999	9999	0	0	0



STATION	STATION_NAME	ELEVATION	LATITUDE	LONGITUDE	DATE	DAPR	MDPR	PRCP	SNOW	SNWD
GHCND:USC00417388	RAINBOW TX US	197.5	32.26194	-97.70639	20010831	9999	9999	150	0	0
GHCND:USC00417388	RAINBOW TX US	197.5	32.26194	-97.70639	20010901	9999	9999	447	0	0
GHCND:USC00417388	RAINBOW TX US	197.5	32.26194	-97.70639	20010902	9999	9999	38	0	0
GHCND:USC00417388	RAINBOW TX US	197.5	32.26194	-97.70639	20010903	9999	9999	0	0	0
GHCND:USC00417388	RAINBOW TX US	197.5	32.26194	-97.70639	20010904	9999	9999	53	0	0
GHCND:USC00417388	RAINBOW TX US	197.5	32.26194	-97.70639	20010905	9999	9999	224	0	0
GHCND:USC00417388	RAINBOW TX US	197.5	32.26194	-97.70639	20010906	9999	9999	8	0	0
GHCND:USC00417388	RAINBOW TX US	197.5	32.26194	-97.70639	20010907	9999	9999	0	0	0
GHCND:USC00417388	RAINBOW TX US	197.5	32.26194	-97.70639	20010908	9999	9999	0	0	0
GHCND:USC00417388	RAINBOW TX US	197.5	32.26194	-97.70639	20010909	9999	9999	114	0	0
GHCND:USC00417388	RAINBOW TX US	197.5	32.26194	-97.70639	20010910	9999	9999	0	0	0
GHCND:USC00417388	RAINBOW TX US	197.5	32.26194	-97.70639	20010911	9999	9999	0	0	0
GHCND:USC00417388	RAINBOW TX US	197.5	32.26194	-97.70639	20010912	9999	9999	0	0	0
GHCND:USC00417388	RAINBOW TX US	197.5	32.26194	-97.70639	20010913	9999	9999	0	0	0
GHCND:USC00417388	RAINBOW TX US	197.5	32.26194	-97.70639	20010914	9999	9999	0	0	0
GHCND:USC00417388	RAINBOW TX US	197.5	32.26194	-97.70639	20010915	9999	9999	0	0	0
GHCND:USC00417388	RAINBOW TX US	197.5	32.26194	-97.70639	20010916	9999	9999	0	0	0
GHCND:USC00417388	RAINBOW TX US	197.5	32.26194	-97.70639	20010917	9999	9999	0	0	0
GHCND:USC00417388	RAINBOW TX US	197.5	32.26194	-97.70639	20010918	9999	9999	0	0	0
GHCND:USC00417388	RAINBOW TX US	197.5	32.26194	-97.70639	20010919	9999	9999	0	0	0
GHCND:USC00417388	RAINBOW TX US	197.5	32.26194	-97.70639	20010920	9999	9999	0	0	0
GHCND:USC00417388	RAINBOW TX US	197.5	32.26194	-97.70639	20010921	9999	9999	168	0	0
GHCND:USC00417388	RAINBOW TX US	197.5	32.26194	-97.70639	20010922	9999	9999	0	0	0
GHCND:USC00417388	RAINBOW TX US	197.5	32.26194	-97.70639	20010923	9999	9999	0	0	0
GHCND:USC00417388	RAINBOW TX US	197.5	32.26194	-97.70639	20010924	9999	9999	3	0	0
GHCND:USC00417388	RAINBOW TX US	197.5	32.26194	-97.70639	20010925	9999	9999	0	0	0
GHCND:USC00417388	RAINBOW TX US	197.5	32.26194	-97.70639	20010926	9999	9999	0	0	0
GHCND:USC00417388	RAINBOW TX US	197.5	32.26194	-97.70639	20010927	9999	9999	0	0	0
GHCND:USC00417388	RAINBOW TX US	197.5	32.26194	-97.70639	20010928	9999	9999	0	0	0
GHCND:USC00417388	RAINBOW TX US	197.5	32.26194	-97.70639	20010929	9999	9999	0	0	0
GHCND:USC00417388	RAINBOW TX US	197.5	32.26194	-97.70639	20010930	9999	9999	0	0	0
GHCND:USC00417388	RAINBOW TX US	197.5	32.26194	-97.70639	20011001	9999	9999	0	0	0
GHCND:USC00417388	RAINBOW TX US	197.5	32.26194	-97.70639	20011002	9999	9999	0	0	0
GHCND:USC00417388	RAINBOW TX US	197.5	32.26194	-97.70639	20011003	9999	9999	0	0	0
GHCND:USC00417388	RAINBOW TX US	197.5	32.26194	-97.70639	20011004	9999	9999	0	0	0
GHCND:USC00417388	RAINBOW TX US	197.5	32.26194	-97.70639	20011005	9999	9999	0	0	0
GHCND:USC00417388	RAINBOW TX US	197.5	32.26194	-97.70639	20011006	9999	9999	18	0	0
GHCND:USC00417388	RAINBOW TX US	197.5	32.26194	-97.70639	20011007	9999	9999	0	0	0
GHCND:USC00417388	RAINBOW TX US	197.5	32.26194	-97.70639	20011008	9999	9999	0	0	0
GHCND:USC00417388	RAINBOW TX US	197.5	32.26194	-97.70639	20011009	9999	9999	0	0	0
GHCND:USC00417388	RAINBOW TX US	197.5	32.26194	-97.70639	20011010	9999	9999	0	0	0

STATION	STATION_NAME	ELEVATION	LATITUDE	LONGITUDE	DATE	DAPR	MDPR	PRCP	SNOW	SNWD
GHCND:USC00417388	RAINBOW TX US	197.5	32.26194	-97.70639	20011011	9999	9999	246	0	0
GHCND:USC00417388	RAINBOW TX US	197.5	32.26194	-97.70639	20011012	9999	9999	0	0	0
GHCND:USC00417388	RAINBOW TX US	197.5	32.26194	-97.70639	20011013	9999	9999	279	0	0
GHCND:USC00417388	RAINBOW TX US	197.5	32.26194	-97.70639	20011014	9999	9999	0	0	0
GHCND:USC00417388	RAINBOW TX US	197.5	32.26194	-97.70639	20011015	9999	9999	0	0	0
GHCND:USC00417388	RAINBOW TX US	197.5	32.26194	-97.70639	20011016	9999	9999	0	0	0
GHCND:USC00417388	RAINBOW TX US	197.5	32.26194	-97.70639	20011017	9999	9999	0	0	0
GHCND:USC00417388	RAINBOW TX US	197.5	32.26194	-97.70639	20011018	9999	9999	0	0	0
GHCND:USC00417388	RAINBOW TX US	197.5	32.26194	-97.70639	20011019	9999	9999	0	0	0
GHCND:USC00417388	RAINBOW TX US	197.5	32.26194	-97.70639	20011020	9999	9999	0	0	0
GHCND:USC00417388	RAINBOW TX US	197.5	32.26194	-97.70639	20011021	9999	9999	0	0	0
GHCND:USC00417388	RAINBOW TX US	197.5	32.26194	-97.70639	20011022	9999	9999	0	0	0
GHCND:USC00417388	RAINBOW TX US	197.5	32.26194	-97.70639	20011023	9999	9999	0	0	0
GHCND:USC00417388	RAINBOW TX US	197.5	32.26194	-97.70639	20011024	9999	9999	0	0	0
GHCND:USC00417388	RAINBOW TX US	197.5	32.26194	-97.70639	20011025	9999	9999	0	0	0
GHCND:USC00417388	RAINBOW TX US	197.5	32.26194	-97.70639	20011026	9999	9999	0	0	0
GHCND:USC00417388	RAINBOW TX US	197.5	32.26194	-97.70639	20011027	9999	9999	0	0	0
GHCND:USC00417388	RAINBOW TX US	197.5	32.26194	-97.70639	20011028	9999	9999	0	0	0
GHCND:USC00417388	RAINBOW TX US	197.5	32.26194	-97.70639	20011029	9999	9999	0	0	0
GHCND:USC00417388	RAINBOW TX US	197.5	32.26194	-97.70639	20011030	9999	9999	0	0	0
GHCND:USC00417388	RAINBOW TX US	197.5	32.26194	-97.70639	20011031	9999	9999	0	0	0
GHCND:USC00417388	RAINBOW TX US	197.5	32.26194	-97.70639	20011101	9999	9999	0	0	0
GHCND:USC00417388	RAINBOW TX US	197.5	32.26194	-97.70639	20011102	9999	9999	0	0	0
GHCND:USC00417388	RAINBOW TX US	197.5	32.26194	-97.70639	20011103	9999	9999	0	0	0
GHCND:USC00417388	RAINBOW TX US	197.5	32.26194	-97.70639	20011104	9999	9999	0	0	0
GHCND:USC00417388	RAINBOW TX US	197.5	32.26194	-97.70639	20011105	9999	9999	28	0	0
GHCND:USC00417388	RAINBOW TX US	197.5	32.26194	-97.70639	20011106	9999	9999	0	0	0
GHCND:USC00417388	RAINBOW TX US	197.5	32.26194	-97.70639	20011107	9999	9999	0	0	0
GHCND:USC00417388	RAINBOW TX US	197.5	32.26194	-97.70639	20011108	9999	9999	0	0	0
GHCND:USC00417388	RAINBOW TX US	197.5	32.26194	-97.70639	20011109	9999	9999	30	0	0
GHCND:USC00417388	RAINBOW TX US	197.5	32.26194	-97.70639	20011110	9999	9999	13	0	0
GHCND:USC00417388	RAINBOW TX US	197.5	32.26194	-97.70639	20011111	9999	9999	0	0	0
GHCND:USC00417388	RAINBOW TX US	197.5	32.26194	-97.70639	20011112	9999	9999	358	0	0
GHCND:USC00417388	RAINBOW TX US	197.5	32.26194	-97.70639	20011113	9999	9999	5	0	0
GHCND:USC00417388	RAINBOW TX US	197.5	32.26194	-97.70639	20011114	9999	9999	0	0	0
GHCND:USC00417388	RAINBOW TX US	197.5	32.26194	-97.70639	20011115	9999	9999	0	0	0
GHCND:USC00417388	RAINBOW TX US	197.5	32.26194	-97.70639	20011116	9999	9999	378	0	0
GHCND:USC00417388	RAINBOW TX US	197.5	32.26194	-97.70639	20011117	9999	9999	229	0	0
GHCND:USC00417388	RAINBOW TX US	197.5	32.26194	-97.70639	20011118	9999	9999	0	0	0
GHCND:USC00417388	RAINBOW TX US	197.5	32.26194	-97.70639	20011119	9999	9999	0	0	0
GHCND:USC00417388	RAINBOW TX US	197.5	32.26194	-97.70639	20011120	9999	9999	0	0	0

STATION	STATION_NAME	ELEVATION	LATITUDE	LONGITUDE	DATE	DAPR	MDPR	PRCP	SNOW	SNWD
GHCND:USC00417388	RAINBOW TX US	197.5	32.26194	-97.70639	20011121	9999	9999	0	0	0
GHCND:USC00417388	RAINBOW TX US	197.5	32.26194	-97.70639	20011122	9999	9999	0	0	0
GHCND:USC00417388	RAINBOW TX US	197.5	32.26194	-97.70639	20011123	9999	9999	0	0	0
GHCND:USC00417388	RAINBOW TX US	197.5	32.26194	-97.70639	20011124	9999	9999	0	0	0
GHCND:USC00417388	RAINBOW TX US	197.5	32.26194	-97.70639	20011125	9999	9999	0	0	0
GHCND:USC00417388	RAINBOW TX US	197.5	32.26194	-97.70639	20011126	9999	9999	0	0	0
GHCND:USC00417388	RAINBOW TX US	197.5	32.26194	-97.70639	20011127	9999	9999	0	0	0
GHCND:USC00417388	RAINBOW TX US	197.5	32.26194	-97.70639	20011128	9999	9999	71	0	0
GHCND:USC00417388	RAINBOW TX US	197.5	32.26194	-97.70639	20011129	9999	9999	30	0	0
GHCND:USC00417388	RAINBOW TX US	197.5	32.26194	-97.70639	20011130	9999	9999	0	0	0
GHCND:USC00417388	RAINBOW TX US	197.5	32.26194	-97.70639	20011201	9999	9999	0	0	0
GHCND:USC00417388	RAINBOW TX US	197.5	32.26194	-97.70639	20011202	9999	9999	0	0	0
GHCND:USC00417388	RAINBOW TX US	197.5	32.26194	-97.70639	20011203	9999	9999	5	0	0
GHCND:USC00417388	RAINBOW TX US	197.5	32.26194	-97.70639	20011204	9999	9999	0	0	0
GHCND:USC00417388	RAINBOW TX US	197.5	32.26194	-97.70639	20011205	9999	9999	0	0	0
GHCND:USC00417388	RAINBOW TX US	197.5	32.26194	-97.70639	20011206	9999	9999	51	0	0
GHCND:USC00417388	RAINBOW TX US	197.5	32.26194	-97.70639	20011207	9999	9999	0	0	0
GHCND:USC00417388	RAINBOW TX US	197.5	32.26194	-97.70639	20011208	9999	9999	0	0	0
GHCND:USC00417388	RAINBOW TX US	197.5	32.26194	-97.70639	20011209	9999	9999	0	0	0
GHCND:USC00417388	RAINBOW TX US	197.5	32.26194	-97.70639	20011210	9999	9999	0	0	0
GHCND:USC00417388	RAINBOW TX US	197.5	32.26194	-97.70639	20011211	9999	9999	0	0	0
GHCND:USC00417388	RAINBOW TX US	197.5	32.26194	-97.70639	20011212	9999	9999	53	0	0
GHCND:USC00417388	RAINBOW TX US	197.5	32.26194	-97.70639	20011213	9999	9999	3	0	0
GHCND:USC00417388	RAINBOW TX US	197.5	32.26194	-97.70639	20011214	9999	9999	89	0	0
GHCND:USC00417388	RAINBOW TX US	197.5	32.26194	-97.70639	20011215	9999	9999	0	0	0
GHCND:USC00417388	RAINBOW TX US	197.5	32.26194	-97.70639	20011216	9999	9999	292	0	0
GHCND:USC00417388	RAINBOW TX US	197.5	32.26194	-97.70639	20011217	9999	9999	94	0	0
GHCND:USC00417388	RAINBOW TX US	197.5	32.26194	-97.70639	20011218	9999	9999	0	0	0
GHCND:USC00417388	RAINBOW TX US	197.5	32.26194	-97.70639	20011219	9999	9999	0	0	0
GHCND:USC00417388	RAINBOW TX US	197.5	32.26194	-97.70639	20011220	9999	9999	0	0	0
GHCND:USC00417388	RAINBOW TX US	197.5	32.26194	-97.70639	20011221	9999	9999	0	0	0
GHCND:USC00417388	RAINBOW TX US	197.5	32.26194	-97.70639	20011222	9999	9999	0	0	0
GHCND:USC00417388	RAINBOW TX US	197.5	32.26194	-97.70639	20011223	9999	9999	0	0	0
GHCND:USC00417388	RAINBOW TX US	197.5	32.26194	-97.70639	20011224	9999	9999	0	0	0
GHCND:USC00417388	RAINBOW TX US	197.5	32.26194	-97.70639	20011225	9999	9999	0	0	0
GHCND:USC00417388	RAINBOW TX US	197.5	32.26194	-97.70639	20011226	9999	9999	0	0	0
GHCND:USC00417388	RAINBOW TX US	197.5	32.26194	-97.70639	20011227	9999	9999	0	0	0
GHCND:USC00417388	RAINBOW TX US	197.5	32.26194	-97.70639	20011228	9999	9999	0	0	0
GHCND:USC00417388	RAINBOW TX US	197.5	32.26194	-97.70639	20011229	9999	9999	0	0	0
GHCND:USC00417388	RAINBOW TX US	197.5	32.26194	-97.70639	20011230	9999	9999	0	0	0
GHCND:USC00417388	RAINBOW TX US	197.5	32.26194	-97.70639	20011231	9999	9999	0	0	0



STATION	STATION_NAME	ELEVATION	LATITUDE	LONGITUDE	DATE	DAPR	MDPR	PRCP	SNOW	SNWD
GHCND:USC00417388	RAINBOW TX US	197.5	32.26194	-97.70639	20020101	9999	9999	5	0	0
GHCND:USC00417388	RAINBOW TX US	197.5	32.26194	-97.70639	20020102	9999	9999	0	0	0
GHCND:USC00417388	RAINBOW TX US	197.5	32.26194	-97.70639	20020103	9999	9999	0	0	0
GHCND:USC00417388	RAINBOW TX US	197.5	32.26194	-97.70639	20020104	9999	9999	0	0	0
GHCND:USC00417388	RAINBOW TX US	197.5	32.26194	-97.70639	20020105	9999	9999	18	0	0
GHCND:USC00417388	RAINBOW TX US	197.5	32.26194	-97.70639	20020106	9999	9999	0	0	0
GHCND:USC00417388	RAINBOW TX US	197.5	32.26194	-97.70639	20020107	9999	9999	0	0	0
GHCND:USC00417388	RAINBOW TX US	197.5	32.26194	-97.70639	20020108	9999	9999	0	0	0
GHCND:USC00417388	RAINBOW TX US	197.5	32.26194	-97.70639	20020109	9999	9999	0	0	0
GHCND:USC00417388	RAINBOW TX US	197.5	32.26194	-97.70639	20020110	9999	9999	0	0	0
GHCND:USC00417388	RAINBOW TX US	197.5	32.26194	-97.70639	20020111	9999	9999	0	0	0
GHCND:USC00417388	RAINBOW TX US	197.5	32.26194	-97.70639	20020112	9999	9999	0	0	0
GHCND:USC00417388	RAINBOW TX US	197.5	32.26194	-97.70639	20020113	9999	9999	0	0	0
GHCND:USC00417388	RAINBOW TX US	197.5	32.26194	-97.70639	20020114	9999	9999	0	0	0
GHCND:USC00417388	RAINBOW TX US	197.5	32.26194	-97.70639	20020115	9999	9999	0	0	0
GHCND:USC00417388	RAINBOW TX US	197.5	32.26194	-97.70639	20020116	9999	9999	0	0	0
GHCND:USC00417388	RAINBOW TX US	197.5	32.26194	-97.70639	20020117	9999	9999	0	0	0
GHCND:USC00417388	RAINBOW TX US	197.5	32.26194	-97.70639	20020118	9999	9999	0	0	0
GHCND:USC00417388	RAINBOW TX US	197.5	32.26194	-97.70639	20020119	9999	9999	0	0	0
GHCND:USC00417388	RAINBOW TX US	197.5	32.26194	-97.70639	20020120	9999	9999	0	0	0
GHCND:USC00417388	RAINBOW TX US	197.5	32.26194	-97.70639	20020121	9999	9999	0	0	0
GHCND:USC00417388	RAINBOW TX US	197.5	32.26194	-97.70639	20020122	9999	9999	0	0	0
GHCND:USC00417388	RAINBOW TX US	197.5	32.26194	-97.70639	20020123	9999	9999	0	0	0
GHCND:USC00417388	RAINBOW TX US	197.5	32.26194	-97.70639	20020124	9999	9999	66	0	0
GHCND:USC00417388	RAINBOW TX US	197.5	32.26194	-97.70639	20020125	9999	9999	81	0	0
GHCND:USC00417388	RAINBOW TX US	197.5	32.26194	-97.70639	20020126	9999	9999	0	0	0
GHCND:USC00417388	RAINBOW TX US	197.5	32.26194	-97.70639	20020127	9999	9999	0	0	0
GHCND:USC00417388	RAINBOW TX US	197.5	32.26194	-97.70639	20020128	9999	9999	0	0	0
GHCND:USC00417388	RAINBOW TX US	197.5	32.26194	-97.70639	20020129	9999	9999	0	0	0
GHCND:USC00417388	RAINBOW TX US	197.5	32.26194	-97.70639	20020130	9999	9999	13	0	0
GHCND:USC00417388	RAINBOW TX US	197.5	32.26194	-97.70639	20020131	9999	9999	1059	0	0
GHCND:USC00417388	RAINBOW TX US	197.5	32.26194	-97.70639	20020201	9999	9999	3	0	0
GHCND:USC00417388	RAINBOW TX US	197.5	32.26194	-97.70639	20020202	9999	9999	0	0	0
GHCND:USC00417388	RAINBOW TX US	197.5	32.26194	-97.70639	20020203	9999	9999	0	0	0
GHCND:USC00417388	RAINBOW TX US	197.5	32.26194	-97.70639	20020204	9999	9999	0	0	0
GHCND:USC00417388	RAINBOW TX US	197.5	32.26194	-97.70639	20020205	9999	9999	165	0	0
GHCND:USC00417388	RAINBOW TX US	197.5	32.26194	-97.70639	20020206	9999	9999	185	0	0
GHCND:USC00417388	RAINBOW TX US	197.5	32.26194	-97.70639	20020207	9999	9999	0	0	0
GHCND:USC00417388	RAINBOW TX US	197.5	32.26194	-97.70639	20020208	9999	9999	0	0	0
GHCND:USC00417388	RAINBOW TX US	197.5	32.26194	-97.70639	20020209	9999	9999	0	0	0
GHCND:USC00417388	RAINBOW TX US	197.5	32.26194	-97.70639	20020210	9999	9999	0	0	0



STATION	STATION_NAME	ELEVATION	LATITUDE	LONGITUDE	DATE	DAPR	MDPR	PRCP	SNOW	SNWD
GHCND:USC00417388	RAINBOW TX US	197.5	32.26194	-97.70639	20020324	9999	9999	0	0	0
GHCND:USC00417388	RAINBOW TX US	197.5	32.26194	-97.70639	20020325	9999	9999	3	0	0
GHCND:USC00417388	RAINBOW TX US	197.5	32.26194	-97.70639	20020326	9999	9999	0	0	0
GHCND:USC00417388	RAINBOW TX US	197.5	32.26194	-97.70639	20020327	9999	9999	0	0	0
GHCND:USC00417388	RAINBOW TX US	197.5	32.26194	-97.70639	20020328	9999	9999	0	0	0
GHCND:USC00417388	RAINBOW TX US	197.5	32.26194	-97.70639	20020329	9999	9999	0	0	0
GHCND:USC00417388	RAINBOW TX US	197.5	32.26194	-97.70639	20020330	9999	9999	157	0	0
GHCND:USC00417388	RAINBOW TX US	197.5	32.26194	-97.70639	20020331	9999	9999	145	0	0
GHCND:USC00417388	RAINBOW TX US	197.5	32.26194	-97.70639	20020401	9999	9999	0	0	0
GHCND:USC00417388	RAINBOW TX US	197.5	32.26194	-97.70639	20020402	9999	9999	0	0	0
GHCND:USC00417388	RAINBOW TX US	197.5	32.26194	-97.70639	20020403	9999	9999	0	0	0
GHCND:USC00417388	RAINBOW TX US	197.5	32.26194	-97.70639	20020404	9999	9999	0	0	0
GHCND:USC00417388	RAINBOW TX US	197.5	32.26194	-97.70639	20020405	9999	9999	0	0	0
GHCND:USC00417388	RAINBOW TX US	197.5	32.26194	-97.70639	20020406	9999	9999	0	0	0
GHCND:USC00417388	RAINBOW TX US	197.5	32.26194	-97.70639	20020407	9999	9999	221	0	0
GHCND:USC00417388	RAINBOW TX US	197.5	32.26194	-97.70639	20020408	9999	9999	348	0	0
GHCND:USC00417388	RAINBOW TX US	197.5	32.26194	-97.70639	20020409	9999	9999	0	0	0
GHCND:USC00417388	RAINBOW TX US	197.5	32.26194	-97.70639	20020410	9999	9999	0	0	0
GHCND:USC00417388	RAINBOW TX US	197.5	32.26194	-97.70639	20020411	9999	9999	0	0	0
GHCND:USC00417388	RAINBOW TX US	197.5	32.26194	-97.70639	20020412	9999	9999	0	0	0
GHCND:USC00417388	RAINBOW TX US	197.5	32.26194	-97.70639	20020413	9999	9999	0	0	0
GHCND:USC00417388	RAINBOW TX US	197.5	32.26194	-97.70639	20020414	9999	9999	124	0	0
GHCND:USC00417388	RAINBOW TX US	197.5	32.26194	-97.70639	20020415	9999	9999	0	0	0
GHCND:USC00417388	RAINBOW TX US	197.5	32.26194	-97.70639	20020416	9999	9999	0	0	0
GHCND:USC00417388	RAINBOW TX US	197.5	32.26194	-97.70639	20020417	9999	9999	46	0	0
GHCND:USC00417388	RAINBOW TX US	197.5	32.26194	-97.70639	20020418	9999	9999	0	0	0
GHCND:USC00417388	RAINBOW TX US	197.5	32.26194	-97.70639	20020419	9999	9999	0	0	0
GHCND:USC00417388	RAINBOW TX US	197.5	32.26194	-97.70639	20020420	9999	9999	0	0	0
GHCND:USC00417388	RAINBOW TX US	197.5	32.26194	-97.70639	20020421	9999	9999	0	0	0
GHCND:USC00417388	RAINBOW TX US	197.5	32.26194	-97.70639	20020422	9999	9999	3	0	0
GHCND:USC00417388	RAINBOW TX US	197.5	32.26194	-97.70639	20020423	9999	9999	0	0	0
GHCND:USC00417388	RAINBOW TX US	197.5	32.26194	-97.70639	20020424	9999	9999	0	0	0
GHCND:USC00417388	RAINBOW TX US	197.5	32.26194	-97.70639	20020425	9999	9999	0	0	0
GHCND:USC00417388	RAINBOW TX US	197.5	32.26194	-97.70639	20020426	9999	9999	20	0	0
GHCND:USC00417388	RAINBOW TX US	197.5	32.26194	-97.70639	20020427	9999	9999	0	0	0
GHCND:USC00417388	RAINBOW TX US	197.5	32.26194	-97.70639	20020428	9999	9999	0	0	0
GHCND:USC00417388	RAINBOW TX US	197.5	32.26194	-97.70639	20020429	9999	9999	0	0	0
GHCND:USC00417388	RAINBOW TX US	197.5	32.26194	-97.70639	20020430	9999	9999	0	0	0
GHCND:USC00417388	RAINBOW TX US	197.5	32.26194	-97.70639	20020501	9999	9999	0	0	0
GHCND:USC00417388	RAINBOW TX US	197.5	32.26194	-97.70639	20020502	9999	9999	0	0	0
GHCND:USC00417388	RAINBOW TX US	197.5	32.26194	-97.70639	20020503	9999	9999	513	0	0

STATION	STATION_NAME	ELEVATION	LATITUDE	LONGITUDE	DATE	DAPR	MDPR	PRCP	SNOW	SNWD
GHCND:USC00417388	RAINBOW TX US	197.5	32.26194	-97.70639	20020504	9999	9999	51	0	0
GHCND:USC00417388	RAINBOW TX US	197.5	32.26194	-97.70639	20020505	9999	9999	97	0	0
GHCND:USC00417388	RAINBOW TX US	197.5	32.26194	-97.70639	20020506	9999	9999	0	0	0
GHCND:USC00417388	RAINBOW TX US	197.5	32.26194	-97.70639	20020507	9999	9999	0	0	0
GHCND:USC00417388	RAINBOW TX US	197.5	32.26194	-97.70639	20020508	9999	9999	0	0	0
GHCND:USC00417388	RAINBOW TX US	197.5	32.26194	-97.70639	20020509	9999	9999	109	0	0
GHCND:USC00417388	RAINBOW TX US	197.5	32.26194	-97.70639	20020510	9999	9999	239	0	0
GHCND:USC00417388	RAINBOW TX US	197.5	32.26194	-97.70639	20020511	9999	9999	0	0	0
GHCND:USC00417388	RAINBOW TX US	197.5	32.26194	-97.70639	20020512	9999	9999	0	0	0
GHCND:USC00417388	RAINBOW TX US	197.5	32.26194	-97.70639	20020513	9999	9999	33	0	0
GHCND:USC00417388	RAINBOW TX US	197.5	32.26194	-97.70639	20020514	9999	9999	0	0	0
GHCND:USC00417388	RAINBOW TX US	197.5	32.26194	-97.70639	20020515	9999	9999	0	0	0
GHCND:USC00417388	RAINBOW TX US	197.5	32.26194	-97.70639	20020516	9999	9999	0	0	0
GHCND:USC00417388	RAINBOW TX US	197.5	32.26194	-97.70639	20020517	9999	9999	0	0	0
GHCND:USC00417388	RAINBOW TX US	197.5	32.26194	-97.70639	20020518	9999	9999	0	0	0
GHCND:USC00417388	RAINBOW TX US	197.5	32.26194	-97.70639	20020519	9999	9999	0	0	0
GHCND:USC00417388	RAINBOW TX US	197.5	32.26194	-97.70639	20020520	9999	9999	0	0	0
GHCND:USC00417388	RAINBOW TX US	197.5	32.26194	-97.70639	20020521	9999	9999	0	0	0
GHCND:USC00417388	RAINBOW TX US	197.5	32.26194	-97.70639	20020522	9999	9999	0	0	0
GHCND:USC00417388	RAINBOW TX US	197.5	32.26194	-97.70639	20020523	9999	9999	0	0	0
GHCND:USC00417388	RAINBOW TX US	197.5	32.26194	-97.70639	20020524	9999	9999	0	0	0
GHCND:USC00417388	RAINBOW TX US	197.5	32.26194	-97.70639	20020525	9999	9999	0	0	0
GHCND:USC00417388	RAINBOW TX US	197.5	32.26194	-97.70639	20020526	9999	9999	203	0	0
GHCND:USC00417388	RAINBOW TX US	197.5	32.26194	-97.70639	20020527	9999	9999	0	0	0
GHCND:USC00417388	RAINBOW TX US	197.5	32.26194	-97.70639	20020528	9999	9999	579	0	0
GHCND:USC00417388	RAINBOW TX US	197.5	32.26194	-97.70639	20020529	9999	9999	109	0	0
GHCND:USC00417388	RAINBOW TX US	197.5	32.26194	-97.70639	20020530	9999	9999	0	0	0
GHCND:USC00417388	RAINBOW TX US	197.5	32.26194	-97.70639	20020531	9999	9999	0	0	0
GHCND:USC00417388	RAINBOW TX US	197.5	32.26194	-97.70639	20020601	9999	9999	0	0	0
GHCND:USC00417388	RAINBOW TX US	197.5	32.26194	-97.70639	20020602	9999	9999	0	0	0
GHCND:USC00417388	RAINBOW TX US	197.5	32.26194	-97.70639	20020603	9999	9999	0	0	0
GHCND:USC00417388	RAINBOW TX US	197.5	32.26194	-97.70639	20020604	9999	9999	0	0	0
GHCND:USC00417388	RAINBOW TX US	197.5	32.26194	-97.70639	20020605	9999	9999	0	0	0
GHCND:USC00417388	RAINBOW TX US	197.5	32.26194	-97.70639	20020606	9999	9999	46	0	0
GHCND:USC00417388	RAINBOW TX US	197.5	32.26194	-97.70639	20020607	9999	9999	0	0	0
GHCND:USC00417388	RAINBOW TX US	197.5	32.26194	-97.70639	20020608	9999	9999	0	0	0
GHCND:USC00417388	RAINBOW TX US	197.5	32.26194	-97.70639	20020609	9999	9999	0	0	0
GHCND:USC00417388	RAINBOW TX US	197.5	32.26194	-97.70639	20020610	9999	9999	0	0	0
GHCND:USC00417388	RAINBOW TX US	197.5	32.26194	-97.70639	20020611	9999	9999	0	0	0
GHCND:USC00417388	RAINBOW TX US	197.5	32.26194	-97.70639	20020612	9999	9999	0	0	0
GHCND:USC00417388	RAINBOW TX US	197.5	32.26194	-97.70639	20020613	9999	9999	0	0	0

STATION	STATION_NAME	ELEVATION	LATITUDE	LONGITUDE	DATE	DAPR	MDPR	PRCP	SNOW	SNWD
GHCND:USC00417388	RAINBOW TX US	197.5	32.26194	-97.70639	20020614	9999	9999	13	0	0
GHCND:USC00417388	RAINBOW TX US	197.5	32.26194	-97.70639	20020615	9999	9999	0	0	0
GHCND:USC00417388	RAINBOW TX US	197.5	32.26194	-97.70639	20020616	9999	9999	142	0	0
GHCND:USC00417388	RAINBOW TX US	197.5	32.26194	-97.70639	20020617	9999	9999	0	0	0
GHCND:USC00417388	RAINBOW TX US	197.5	32.26194	-97.70639	20020618	9999	9999	0	0	0
GHCND:USC00417388	RAINBOW TX US	197.5	32.26194	-97.70639	20020619	9999	9999	0	0	0
GHCND:USC00417388	RAINBOW TX US	197.5	32.26194	-97.70639	20020620	9999	9999	0	0	0
GHCND:USC00417388	RAINBOW TX US	197.5	32.26194	-97.70639	20020621	9999	9999	0	0	0
GHCND:USC00417388	RAINBOW TX US	197.5	32.26194	-97.70639	20020622	9999	9999	0	0	0
GHCND:USC00417388	RAINBOW TX US	197.5	32.26194	-97.70639	20020623	9999	9999	0	0	0
GHCND:USC00417388	RAINBOW TX US	197.5	32.26194	-97.70639	20020624	9999	9999	0	0	0
GHCND:USC00417388	RAINBOW TX US	197.5	32.26194	-97.70639	20020625	9999	9999	0	0	0
GHCND:USC00417388	RAINBOW TX US	197.5	32.26194	-97.70639	20020626	9999	9999	0	0	0
GHCND:USC00417388	RAINBOW TX US	197.5	32.26194	-97.70639	20020627	9999	9999	0	0	0
GHCND:USC00417388	RAINBOW TX US	197.5	32.26194	-97.70639	20020628	9999	9999	0	0	0
GHCND:USC00417388	RAINBOW TX US	197.5	32.26194	-97.70639	20020629	9999	9999	0	0	0
GHCND:USC00417388	RAINBOW TX US	197.5	32.26194	-97.70639	20020630	9999	9999	25	0	0
GHCND:USC00417388	RAINBOW TX US	197.5	32.26194	-97.70639	20020701	9999	9999	470	0	0
GHCND:USC00417388	RAINBOW TX US	197.5	32.26194	-97.70639	20020702	9999	9999	46	0	0
GHCND:USC00417388	RAINBOW TX US	197.5	32.26194	-97.70639	20020703	9999	9999	335	0	0
GHCND:USC00417388	RAINBOW TX US	197.5	32.26194	-97.70639	20020704	9999	9999	38	0	0
GHCND:USC00417388	RAINBOW TX US	197.5	32.26194	-97.70639	20020705	9999	9999	30	0	0
GHCND:USC00417388	RAINBOW TX US	197.5	32.26194	-97.70639	20020706	9999	9999	56	0	0
GHCND:USC00417388	RAINBOW TX US	197.5	32.26194	-97.70639	20020707	9999	9999	0	0	0
GHCND:USC00417388	RAINBOW TX US	197.5	32.26194	-97.70639	20020708	9999	9999	0	0	0
GHCND:USC00417388	RAINBOW TX US	197.5	32.26194	-97.70639	20020709	9999	9999	0	0	0
GHCND:USC00417388	RAINBOW TX US	197.5	32.26194	-97.70639	20020710	9999	9999	23	0	0
GHCND:USC00417388	RAINBOW TX US	197.5	32.26194	-97.70639	20020711	9999	9999	0	0	0
GHCND:USC00417388	RAINBOW TX US	197.5	32.26194	-97.70639	20020712	9999	9999	0	0	0
GHCND:USC00417388	RAINBOW TX US	197.5	32.26194	-97.70639	20020713	9999	9999	0	0	0
GHCND:USC00417388	RAINBOW TX US	197.5	32.26194	-97.70639	20020714	9999	9999	0	0	0
GHCND:USC00417388	RAINBOW TX US	197.5	32.26194	-97.70639	20020715	9999	9999	0	0	0
GHCND:USC00417388	RAINBOW TX US	197.5	32.26194	-97.70639	20020716	9999	9999	38	0	0
GHCND:USC00417388	RAINBOW TX US	197.5	32.26194	-97.70639	20020717	9999	9999	41	0	0
GHCND:USC00417388	RAINBOW TX US	197.5	32.26194	-97.70639	20020718	9999	9999	15	0	0
GHCND:USC00417388	RAINBOW TX US	197.5	32.26194	-97.70639	20020719	9999	9999	0	0	0
GHCND:USC00417388	RAINBOW TX US	197.5	32.26194	-97.70639	20020720	9999	9999	0	0	0
GHCND:USC00417388	RAINBOW TX US	197.5	32.26194	-97.70639	20020721	9999	9999	0	0	0
GHCND:USC00417388	RAINBOW TX US	197.5	32.26194	-97.70639	20020722	9999	9999	0	0	0
GHCND:USC00417388	RAINBOW TX US	197.5	32.26194	-97.70639	20020723	9999	9999	0	0	0
GHCND:USC00417388	RAINBOW TX US	197.5	32.26194	-97.70639	20020724	9999	9999	0	0	0



STATION	STATION_NAME	ELEVATION	LATITUDE	LONGITUDE	DATE	DAPR	MDPR	PRCP	SNOW	SNWD
GHCND:USC00417388	RAINBOW TX US	197.5	32.26194	-97.70639	20020904	9999	9999	0	0	0
GHCND:USC00417388	RAINBOW TX US	197.5	32.26194	-97.70639	20020905	9999	9999	0	0	0
GHCND:USC00417388	RAINBOW TX US	197.5	32.26194	-97.70639	20020906	9999	9999	0	0	0
GHCND:USC00417388	RAINBOW TX US	197.5	32.26194	-97.70639	20020907	9999	9999	0	0	0
GHCND:USC00417388	RAINBOW TX US	197.5	32.26194	-97.70639	20020908	9999	9999	66	0	0
GHCND:USC00417388	RAINBOW TX US	197.5	32.26194	-97.70639	20020909	9999	9999	241	0	0
GHCND:USC00417388	RAINBOW TX US	197.5	32.26194	-97.70639	20020910	9999	9999	28	0	0
GHCND:USC00417388	RAINBOW TX US	197.5	32.26194	-97.70639	20020911	9999	9999	0	0	0
GHCND:USC00417388	RAINBOW TX US	197.5	32.26194	-97.70639	20020912	9999	9999	0	0	0
GHCND:USC00417388	RAINBOW TX US	197.5	32.26194	-97.70639	20020913	9999	9999	0	0	0
GHCND:USC00417388	RAINBOW TX US	197.5	32.26194	-97.70639	20020914	9999	9999	0	0	0
GHCND:USC00417388	RAINBOW TX US	197.5	32.26194	-97.70639	20020915	9999	9999	0	0	0
GHCND:USC00417388	RAINBOW TX US	197.5	32.26194	-97.70639	20020916	9999	9999	0	0	0
GHCND:USC00417388	RAINBOW TX US	197.5	32.26194	-97.70639	20020917	9999	9999	0	0	0
GHCND:USC00417388	RAINBOW TX US	197.5	32.26194	-97.70639	20020918	9999	9999	0	0	0
GHCND:USC00417388	RAINBOW TX US	197.5	32.26194	-97.70639	20020919	9999	9999	175	0	0
GHCND:USC00417388	RAINBOW TX US	197.5	32.26194	-97.70639	20020920	9999	9999	51	0	0
GHCND:USC00417388	RAINBOW TX US	197.5	32.26194	-97.70639	20020921	9999	9999	0	0	0
GHCND:USC00417388	RAINBOW TX US	197.5	32.26194	-97.70639	20020922	9999	9999	0	0	0
GHCND:USC00417388	RAINBOW TX US	197.5	32.26194	-97.70639	20020923	9999	9999	0	0	0
GHCND:USC00417388	RAINBOW TX US	197.5	32.26194	-97.70639	20020924	9999	9999	0	0	0
GHCND:USC00417388	RAINBOW TX US	197.5	32.26194	-97.70639	20020925	9999	9999	0	0	0
GHCND:USC00417388	RAINBOW TX US	197.5	32.26194	-97.70639	20020926	9999	9999	0	0	0
GHCND:USC00417388	RAINBOW TX US	197.5	32.26194	-97.70639	20020927	9999	9999	0	0	0
GHCND:USC00417388	RAINBOW TX US	197.5	32.26194	-97.70639	20020928	9999	9999	0	0	0
GHCND:USC00417388	RAINBOW TX US	197.5	32.26194	-97.70639	20020929	9999	9999	0	0	0
GHCND:USC00417388	RAINBOW TX US	197.5	32.26194	-97.70639	20020930	9999	9999	0	0	0
GHCND:USC00417388	RAINBOW TX US	197.5	32.26194	-97.70639	20021001	9999	9999	0	0	0
GHCND:USC00417388	RAINBOW TX US	197.5	32.26194	-97.70639	20021002	9999	9999	0	0	0
GHCND:USC00417388	RAINBOW TX US	197.5	32.26194	-97.70639	20021003	9999	9999	0	0	0
GHCND:USC00417388	RAINBOW TX US	197.5	32.26194	-97.70639	20021004	9999	9999	0	0	0
GHCND:USC00417388	RAINBOW TX US	197.5	32.26194	-97.70639	20021005	9999	9999	0	0	0
GHCND:USC00417388	RAINBOW TX US	197.5	32.26194	-97.70639	20021006	9999	9999	0	0	0
GHCND:USC00417388	RAINBOW TX US	197.5	32.26194	-97.70639	20021007	9999	9999	20	0	0
GHCND:USC00417388	RAINBOW TX US	197.5	32.26194	-97.70639	20021008	9999	9999	13	0	0
GHCND:USC00417388	RAINBOW TX US	197.5	32.26194	-97.70639	20021009	9999	9999	340	0	0
GHCND:USC00417388	RAINBOW TX US	197.5	32.26194	-97.70639	20021010	9999	9999	8	0	0
GHCND:USC00417388	RAINBOW TX US	197.5	32.26194	-97.70639	20021011	9999	9999	0	0	0
GHCND:USC00417388	RAINBOW TX US	197.5	32.26194	-97.70639	20021012	9999	9999	0	0	0
GHCND:USC00417388	RAINBOW TX US	197.5	32.26194	-97.70639	20021013	9999	9999	0	0	0
GHCND:USC00417388	RAINBOW TX US	197.5	32.26194	-97.70639	20021014	9999	9999	0	0	0

STATION	STATION_NAME	ELEVATION	LATITUDE	LONGITUDE	DATE	DAPR	MDPR	PRCP	SNOW	SNWD
GHCND:USC00417388	RAINBOW TX US	197.5	32.26194	-97.70639	20021015	9999	9999	0	0	0
GHCND:USC00417388	RAINBOW TX US	197.5	32.26194	-97.70639	20021016	9999	9999	0	0	0
GHCND:USC00417388	RAINBOW TX US	197.5	32.26194	-97.70639	20021017	9999	9999	0	0	0
GHCND:USC00417388	RAINBOW TX US	197.5	32.26194	-97.70639	20021018	9999	9999	0	0	0
GHCND:USC00417388	RAINBOW TX US	197.5	32.26194	-97.70639	20021019	9999	9999	544	0	0
GHCND:USC00417388	RAINBOW TX US	197.5	32.26194	-97.70639	20021020	9999	9999	5	0	0
GHCND:USC00417388	RAINBOW TX US	197.5	32.26194	-97.70639	20021021	9999	9999	0	0	0
GHCND:USC00417388	RAINBOW TX US	197.5	32.26194	-97.70639	20021022	9999	9999	203	0	0
GHCND:USC00417388	RAINBOW TX US	197.5	32.26194	-97.70639	20021023	9999	9999	38	0	0
GHCND:USC00417388	RAINBOW TX US	197.5	32.26194	-97.70639	20021024	9999	9999	30	0	0
GHCND:USC00417388	RAINBOW TX US	197.5	32.26194	-97.70639	20021025	9999	9999	43	0	0
GHCND:USC00417388	RAINBOW TX US	197.5	32.26194	-97.70639	20021026	9999	9999	5	0	0
GHCND:USC00417388	RAINBOW TX US	197.5	32.26194	-97.70639	20021027	9999	9999	10	0	0
GHCND:USC00417388	RAINBOW TX US	197.5	32.26194	-97.70639	20021028	9999	9999	5	0	0
GHCND:USC00417388	RAINBOW TX US	197.5	32.26194	-97.70639	20021029	9999	9999	0	0	0
GHCND:USC00417388	RAINBOW TX US	197.5	32.26194	-97.70639	20021030	9999	9999	0	0	0
GHCND:USC00417388	RAINBOW TX US	197.5	32.26194	-97.70639	20021031	9999	9999	0	0	0
GHCND:USC00417388	RAINBOW TX US	197.5	32.26194	-97.70639	20021101	9999	9999	25	0	0
GHCND:USC00417388	RAINBOW TX US	197.5	32.26194	-97.70639	20021102	9999	9999	64	0	0
GHCND:USC00417388	RAINBOW TX US	197.5	32.26194	-97.70639	20021103	9999	9999	30	0	0
GHCND:USC00417388	RAINBOW TX US	197.5	32.26194	-97.70639	20021104	9999	9999	5	0	0
GHCND:USC00417388	RAINBOW TX US	197.5	32.26194	-97.70639	20021105	9999	9999	58	0	0
GHCND:USC00417388	RAINBOW TX US	197.5	32.26194	-97.70639	20021106	9999	9999	0	0	0
GHCND:USC00417388	RAINBOW TX US	197.5	32.26194	-97.70639	20021107	9999	9999	0	0	0
GHCND:USC00417388	RAINBOW TX US	197.5	32.26194	-97.70639	20021108	9999	9999	0	0	0
GHCND:USC00417388	RAINBOW TX US	197.5	32.26194	-97.70639	20021109	9999	9999	0	0	0
GHCND:USC00417388	RAINBOW TX US	197.5	32.26194	-97.70639	20021110	9999	9999	0	0	0
GHCND:USC00417388	RAINBOW TX US	197.5	32.26194	-97.70639	20021111	9999	9999	0	0	0
GHCND:USC00417388	RAINBOW TX US	197.5	32.26194	-97.70639	20021112	9999	9999	0	0	0
GHCND:USC00417388	RAINBOW TX US	197.5	32.26194	-97.70639	20021113	9999	9999	0	0	0
GHCND:USC00417388	RAINBOW TX US	197.5	32.26194	-97.70639	20021114	9999	9999	0	0	0
GHCND:USC00417388	RAINBOW TX US	197.5	32.26194	-97.70639	20021115	9999	9999	0	0	0
GHCND:USC00417388	RAINBOW TX US	197.5	32.26194	-97.70639	20021116	9999	9999	0	0	0
GHCND:USC00417388	RAINBOW TX US	197.5	32.26194	-97.70639	20021117	9999	9999	0	0	0
GHCND:USC00417388	RAINBOW TX US	197.5	32.26194	-97.70639	20021118	9999	9999	0	0	0
GHCND:USC00417388	RAINBOW TX US	197.5	32.26194	-97.70639	20021119	9999	9999	0	0	0
GHCND:USC00417388	RAINBOW TX US	197.5	32.26194	-97.70639	20021120	9999	9999	0	0	0
GHCND:USC00417388	RAINBOW TX US	197.5	32.26194	-97.70639	20021121	9999	9999	0	0	0
GHCND:USC00417388	RAINBOW TX US	197.5	32.26194	-97.70639	20021122	9999	9999	0	0	0
GHCND:USC00417388	RAINBOW TX US	197.5	32.26194	-97.70639	20021123	9999	9999	0	0	0
GHCND:USC00417388	RAINBOW TX US	197.5	32.26194	-97.70639	20021124	9999	9999	0	0	0



STATION	STATION_NAME	ELEVATION	LATITUDE	LONGITUDE	DATE	DAPR	MDPR	PRCP	SNOW	SNWD
GHCND:USC00417388	RAINBOW TX US	197.5	32.26194	-97.70639	20021125	9999	9999	0	0	0
GHCND:USC00417388	RAINBOW TX US	197.5	32.26194	-97.70639	20021126	9999	9999	0	0	0
GHCND:USC00417388	RAINBOW TX US	197.5	32.26194	-97.70639	20021127	9999	9999	0	0	0
GHCND:USC00417388	RAINBOW TX US	197.5	32.26194	-97.70639	20021128	9999	9999	0	0	0
GHCND:USC00417388	RAINBOW TX US	197.5	32.26194	-97.70639	20021129	9999	9999	0	0	0
GHCND:USC00417388	RAINBOW TX US	197.5	32.26194	-97.70639	20021130	9999	9999	0	0	0
GHCND:USC00417388	RAINBOW TX US	197.5	32.26194	-97.70639	20021201	9999	9999	0	0	0
GHCND:USC00417388	RAINBOW TX US	197.5	32.26194	-97.70639	20021202	9999	9999	0	0	0
GHCND:USC00417388	RAINBOW TX US	197.5	32.26194	-97.70639	20021203	9999	9999	33	0	0
GHCND:USC00417388	RAINBOW TX US	197.5	32.26194	-97.70639	20021204	9999	9999	297	0	0
GHCND:USC00417388	RAINBOW TX US	197.5	32.26194	-97.70639	20021205	9999	9999	5	0	0
GHCND:USC00417388	RAINBOW TX US	197.5	32.26194	-97.70639	20021206	9999	9999	0	0	0
GHCND:USC00417388	RAINBOW TX US	197.5	32.26194	-97.70639	20021207	9999	9999	0	0	0
GHCND:USC00417388	RAINBOW TX US	197.5	32.26194	-97.70639	20021208	9999	9999	0	0	0
GHCND:USC00417388	RAINBOW TX US	197.5	32.26194	-97.70639	20021209	9999	9999	376	0	0
GHCND:USC00417388	RAINBOW TX US	197.5	32.26194	-97.70639	20021210	9999	9999	18	0	0
GHCND:USC00417388	RAINBOW TX US	197.5	32.26194	-97.70639	20021211	9999	9999	5	0	0
GHCND:USC00417388	RAINBOW TX US	197.5	32.26194	-97.70639	20021212	9999	9999	0	0	0
GHCND:USC00417388	RAINBOW TX US	197.5	32.26194	-97.70639	20021213	9999	9999	15	0	0
GHCND:USC00417388	RAINBOW TX US	197.5	32.26194	-97.70639	20021214	9999	9999	0	0	0
GHCND:USC00417388	RAINBOW TX US	197.5	32.26194	-97.70639	20021215	9999	9999	0	0	0
GHCND:USC00417388	RAINBOW TX US	197.5	32.26194	-97.70639	20021216	9999	9999	0	0	0
GHCND:USC00417388	RAINBOW TX US	197.5	32.26194	-97.70639	20021217	9999	9999	0	0	0
GHCND:USC00417388	RAINBOW TX US	197.5	32.26194	-97.70639	20021218	9999	9999	0	0	0
GHCND:USC00417388	RAINBOW TX US	197.5	32.26194	-97.70639	20021219	9999	9999	0	0	0
GHCND:USC00417388	RAINBOW TX US	197.5	32.26194	-97.70639	20021220	9999	9999	0	0	0
GHCND:USC00417388	RAINBOW TX US	197.5	32.26194	-97.70639	20021221	9999	9999	0	0	0
GHCND:USC00417388	RAINBOW TX US	197.5	32.26194	-97.70639	20021222	9999	9999	0	0	0
GHCND:USC00417388	RAINBOW TX US	197.5	32.26194	-97.70639	20021223	9999	9999	64	0	0
GHCND:USC00417388	RAINBOW TX US	197.5	32.26194	-97.70639	20021224	9999	9999	124	0	0
GHCND:USC00417388	RAINBOW TX US	197.5	32.26194	-97.70639	20021225	9999	9999	0	0	0
GHCND:USC00417388	RAINBOW TX US	197.5	32.26194	-97.70639	20021226	9999	9999	0	0	0
GHCND:USC00417388	RAINBOW TX US	197.5	32.26194	-97.70639	20021227	9999	9999	0	0	0
GHCND:USC00417388	RAINBOW TX US	197.5	32.26194	-97.70639	20021228	9999	9999	0	0	0
GHCND:USC00417388	RAINBOW TX US	197.5	32.26194	-97.70639	20021229	9999	9999	0	0	0
GHCND:USC00417388	RAINBOW TX US	197.5	32.26194	-97.70639	20021230	9999	9999	0	0	0
GHCND:USC00417388	RAINBOW TX US	197.5	32.26194	-97.70639	20021231	9999	9999	41	0	0
GHCND:USC00417388	RAINBOW TX US	197.5	32.26194	-97.70639	20030101	9999	9999	0	0	0
GHCND:USC00417388	RAINBOW TX US	197.5	32.26194	-97.70639	20030102	9999	9999	0	0	0
GHCND:USC00417388	RAINBOW TX US	197.5	32.26194	-97.70639	20030103	9999	9999	0	0	0
GHCND:USC00417388	RAINBOW TX US	197.5	32.26194	-97.70639	20030104	9999	9999	0	0	0

STATION	STATION_NAME	ELEVATION	LATITUDE	LONGITUDE	DATE	DAPR	MDPR	PRCP	SNOW	SNWD	
GHCND:USC00417388	RAINBOW TX US	197.5	32.26194	-97.70639	20030105	9999	9999	0	0	0	
GHCND:USC00417388	RAINBOW TX US	197.5	32.26194	-97.70639	20030106	9999	9999	0	0	0	
GHCND:USC00417388	RAINBOW TX US	197.5	32.26194	-97.70639	20030107	9999	9999	0	0	0	
GHCND:USC00417388	RAINBOW TX US	197.5	32.26194	-97.70639	20030108	9999	9999	0	0	0	
GHCND:USC00417388	RAINBOW TX US	197.5	32.26194	-97.70639	20030109	9999	9999	0	0	0	
GHCND:USC00417388	RAINBOW TX US	197.5	32.26194	-97.70639	20030110	9999	9999	0	0	0	
GHCND:USC00417388	RAINBOW TX US	197.5	32.26194	-97.70639	20030111	9999	9999	0	0	0	
GHCND:USC00417388	RAINBOW TX US	197.5	32.26194	-97.70639	20030112	9999	9999	15	0	0	
GHCND:USC00417388	RAINBOW TX US	197.5	32.26194	-97.70639	20030113	9999	9999	114	0	0	
GHCND:USC00417388	RAINBOW TX US	197.5	32.26194	-97.70639	20030114	9999	9999	10	0	0	
GHCND:USC00417388	RAINBOW TX US	197.5	32.26194	-97.70639	20030115	9999	9999	5	0	0	
GHCND:USC00417388	RAINBOW TX US	197.5	32.26194	-97.70639	20030116	9999	9999	0	0	0	
GHCND:USC00417388	RAINBOW TX US	197.5	32.26194	-97.70639	20030117	9999	9999	0	0	0	
GHCND:USC00417388	RAINBOW TX US	197.5	32.26194	-97.70639	20030118	9999	9999	0	0	0	
GHCND:USC00417388	RAINBOW TX US	197.5	32.26194	-97.70639	20030119	9999	9999	0	0	0	
GHCND:USC00417388	RAINBOW TX US	197.5	32.26194	-97.70639	20030120	9999	9999	0	0	0	
GHCND:USC00417388	RAINBOW TX US	197.5	32.26194	-97.70639	20030121	9999	9999	0	0	0	
GHCND:USC00417388	RAINBOW TX US	197.5	32.26194	-97.70639	20030122	9999	9999	0	0	0	
GHCND:USC00417388	RAINBOW TX US	197.5	32.26194	-97.70639	20030123	9999	9999	0	0	0	
GHCND:USC00417388	RAINBOW TX US	197.5	32.26194	-97.70639	20030124	9999	9999	0	0	0	
GHCND:USC00417388	RAINBOW TX US	197.5	32.26194	-97.70639	20030125	9999	9999	0	0	0	
GHCND:USC00417388	RAINBOW TX US	197.5	32.26194	-97.70639	20030126	9999	9999	3	0	0	
GHCND:USC00417388	RAINBOW TX US	197.5	32.26194	-97.70639	20030127	9999	9999	0	0	0	
GHCND:USC00417388	RAINBOW TX US	197.5	32.26194	-97.70639	20030128	9999	9999	0	0	0	
GHCND:USC00417388	RAINBOW TX US	197.5	32.26194	-97.70639	20030129	9999	9999	0	0	0	
GHCND:USC00417388	RAINBOW TX US	197.5	32.26194	-97.70639	20030130	9999	9999	0	0	0	
GHCND:USC00417388	RAINBOW TX US	197.5	32.26194	-97.70639	20030131	9999	9999	0	0	0	
GHCND:USC00417388	RAINBOW TX US	197.5	32.26194	-97.70639	20030201	9999	9999	0	0	0	
GHCND:USC00417388	RAINBOW TX US	197.5	32.26194	-97.70639	20030202	9999	9999	0	0	0	
GHCND:USC00417388	RAINBOW TX US	197.5	32.26194	-97.70639	20030203	9999	9999	0	0	0	
GHCND:USC00417388	RAINBOW TX US	197.5	32.26194	-97.70639	20030204	9999	9999	0	0	0	
GHCND:USC00417388	RAINBOW TX US	197.5	32.26194	-97.70639	20030205	9999	9999	0	0	0	
GHCND:USC00417388	RAINBOW TX US	197.5	32.26194	-97.70639	20030206	9999	9999	122	0	0	
GHCND:USC00417388	RAINBOW TX US	197.5	32.26194	-97.70639	20030207	9999	9999	8	0	0	
GHCND:USC00417388	RAINBOW TX US	197.5	32.26194	-97.70639	20030208	9999	9999	0	0	0	
GHCND:USC00417388	RAINBOW TX US	197.5	32.26194	-97.70639	20030209	9999	9999	20	0	0	
GHCND:USC00417388	RAINBOW TX US	197.5	32.26194	-97.70639	20030210	9999	9999	0	0	0	
GHCND:USC00417388	RAINBOW TX US	197.5	32.26194	-97.70639	20030211	9999	9999	0	0	0	
GHCND:USC00417388	RAINBOW TX US	197.5	32.26194	-97.70639	20030212	9999	9999	0	0	0	
GHCND:USC00417388	RAINBOW TX US	197.5	32.26194	-97.70639	20030213	9999	9999	0	0	0	
GHCND:USC00417388	RAINBOW TX US	197.5	32.26194	-97.70639	20030214	9999	9999	74	0	0	

STATION	STATION_NAME	ELEVATION	LATITUDE	LONGITUDE	DATE	DAPR	MDPR	PRCP	SNOW	SNWD
GHCND:USC00417388	RAINBOW TX US	197.5	32.26194	-97.70639	20030215	9999	9999	10	0	0
GHCND:USC00417388	RAINBOW TX US	197.5	32.26194	-97.70639	20030216	9999	9999	0	0	0
GHCND:USC00417388	RAINBOW TX US	197.5	32.26194	-97.70639	20030217	9999	9999	0	0	0
GHCND:USC00417388	RAINBOW TX US	197.5	32.26194	-97.70639	20030218	9999	9999	0	0	0
GHCND:USC00417388	RAINBOW TX US	197.5	32.26194	-97.70639	20030219	9999	9999	0	0	0
GHCND:USC00417388	RAINBOW TX US	197.5	32.26194	-97.70639	20030220	9999	9999	71	0	0
GHCND:USC00417388	RAINBOW TX US	197.5	32.26194	-97.70639	20030221	9999	9999	218	0	0
GHCND:USC00417388	RAINBOW TX US	197.5	32.26194	-97.70639	20030222	9999	9999	330	0	0
GHCND:USC00417388	RAINBOW TX US	197.5	32.26194	-97.70639	20030223	9999	9999	0	0	0
GHCND:USC00417388	RAINBOW TX US	197.5	32.26194	-97.70639	20030224	9999	9999	0	0	0
GHCND:USC00417388	RAINBOW TX US	197.5	32.26194	-97.70639	20030225	9999	9999	102	0	0
GHCND:USC00417388	RAINBOW TX US	197.5	32.26194	-97.70639	20030226	9999	9999	0	0	0
GHCND:USC00417388	RAINBOW TX US	197.5	32.26194	-97.70639	20030227	9999	9999	0	0	0
GHCND:USC00417388	RAINBOW TX US	197.5	32.26194	-97.70639	20030228	9999	9999	0	0	0
GHCND:USC00417388	RAINBOW TX US	197.5	32.26194	-97.70639	20030301	9999	9999	0	0	0
GHCND:USC00417388	RAINBOW TX US	197.5	32.26194	-97.70639	20030302	9999	9999	18	0	0
GHCND:USC00417388	RAINBOW TX US	197.5	32.26194	-97.70639	20030303	9999	9999	3	0	0
GHCND:USC00417388	RAINBOW TX US	197.5	32.26194	-97.70639	20030304	9999	9999	66	0	0
GHCND:USC00417388	RAINBOW TX US	197.5	32.26194	-97.70639	20030305	9999	9999	0	0	0
GHCND:USC00417388	RAINBOW TX US	197.5	32.26194	-97.70639	20030306	9999	9999	0	0	0
GHCND:USC00417388	RAINBOW TX US	197.5	32.26194	-97.70639	20030307	9999	9999	0	0	0
GHCND:USC00417388	RAINBOW TX US	197.5	32.26194	-97.70639	20030308	9999	9999	0	0	0
GHCND:USC00417388	RAINBOW TX US	197.5	32.26194	-97.70639	20030309	9999	9999	0	0	0
GHCND:USC00417388	RAINBOW TX US	197.5	32.26194	-97.70639	20030310	9999	9999	0	0	0
GHCND:USC00417388	RAINBOW TX US	197.5	32.26194	-97.70639	20030311	9999	9999	0	0	0
GHCND:USC00417388	RAINBOW TX US	197.5	32.26194	-97.70639	20030312	9999	9999	0	0	0
GHCND:USC00417388	RAINBOW TX US	197.5	32.26194	-97.70639	20030313	9999	9999	0	0	0
GHCND:USC00417388	RAINBOW TX US	197.5	32.26194	-97.70639	20030314	9999	9999	0	0	0
GHCND:USC00417388	RAINBOW TX US	197.5	32.26194	-97.70639	20030315	9999	9999	0	0	0
GHCND:USC00417388	RAINBOW TX US	197.5	32.26194	-97.70639	20030316	9999	9999	0	0	0
GHCND:USC00417388	RAINBOW TX US	197.5	32.26194	-97.70639	20030317	9999	9999	0	0	0
GHCND:USC00417388	RAINBOW TX US	197.5	32.26194	-97.70639	20030318	9999	9999	157	0	0
GHCND:USC00417388	RAINBOW TX US	197.5	32.26194	-97.70639	20030319	9999	9999	94	0	0
GHCND:USC00417388	RAINBOW TX US	197.5	32.26194	-97.70639	20030320	9999	9999	0	0	0
GHCND:USC00417388	RAINBOW TX US	197.5	32.26194	-97.70639	20030321	9999	9999	0	0	0
GHCND:USC00417388	RAINBOW TX US	197.5	32.26194	-97.70639	20030322	9999	9999	0	0	0
GHCND:USC00417388	RAINBOW TX US	197.5	32.26194	-97.70639	20030323	9999	9999	94	0	0
GHCND:USC00417388	RAINBOW TX US	197.5	32.26194	-97.70639	20030324	9999	9999	0	0	0
GHCND:USC00417388	RAINBOW TX US	197.5	32.26194	-97.70639	20030325	9999	9999	0	0	0
GHCND:USC00417388	RAINBOW TX US	197.5	32.26194	-97.70639	20030326	9999	9999	0	0	0
GHCND:USC00417388	RAINBOW TX US	197.5	32.26194	-97.70639	20030327	9999	9999	0	0	0

STATION	STATION_NAME	ELEVATION	LATITUDE	LONGITUDE	DATE	DAPR	MDPR	PRCP	SNOW	SNWD
GHCND:USC00417388	RAINBOW TX US	197.5	32.26194	-97.70639	20030328	9999	9999	0	0	0
GHCND:USC00417388	RAINBOW TX US	197.5	32.26194	-97.70639	20030329	9999	9999	0	0	0
GHCND:USC00417388	RAINBOW TX US	197.5	32.26194	-97.70639	20030330	9999	9999	0	0	0
GHCND:USC00417388	RAINBOW TX US	197.5	32.26194	-97.70639	20030331	9999	9999	0	0	0
GHCND:USC00417388	RAINBOW TX US	197.5	32.26194	-97.70639	20030401	9999	9999	0	0	0
GHCND:USC00417388	RAINBOW TX US	197.5	32.26194	-97.70639	20030402	9999	9999	0	0	0
GHCND:USC00417388	RAINBOW TX US	197.5	32.26194	-97.70639	20030403	9999	9999	0	0	0
GHCND:USC00417388	RAINBOW TX US	197.5	32.26194	-97.70639	20030404	9999	9999	61	0	0
GHCND:USC00417388	RAINBOW TX US	197.5	32.26194	-97.70639	20030405	9999	9999	41	0	0
GHCND:USC00417388	RAINBOW TX US	197.5	32.26194	-97.70639	20030406	9999	9999	0	0	0
GHCND:USC00417388	RAINBOW TX US	197.5	32.26194	-97.70639	20030407	9999	9999	0	0	0
GHCND:USC00417388	RAINBOW TX US	197.5	32.26194	-97.70639	20030408	9999	9999	0	0	0
GHCND:USC00417388	RAINBOW TX US	197.5	32.26194	-97.70639	20030409	9999	9999	0	0	0
GHCND:USC00417388	RAINBOW TX US	197.5	32.26194	-97.70639	20030410	9999	9999	0	0	0
GHCND:USC00417388	RAINBOW TX US	197.5	32.26194	-97.70639	20030411	9999	9999	0	0	0
GHCND:USC00417388	RAINBOW TX US	197.5	32.26194	-97.70639	20030412	9999	9999	0	0	0
GHCND:USC00417388	RAINBOW TX US	197.5	32.26194	-97.70639	20030413	9999	9999	0	0	0
GHCND:USC00417388	RAINBOW TX US	197.5	32.26194	-97.70639	20030414	9999	9999	0	0	0
GHCND:USC00417388	RAINBOW TX US	197.5	32.26194	-97.70639	20030415	9999	9999	0	0	0
GHCND:USC00417388	RAINBOW TX US	197.5	32.26194	-97.70639	20030416	9999	9999	0	0	0
GHCND:USC00417388	RAINBOW TX US	197.5	32.26194	-97.70639	20030417	9999	9999	0	0	0
GHCND:USC00417388	RAINBOW TX US	197.5	32.26194	-97.70639	20030418	9999	9999	0	0	0
GHCND:USC00417388	RAINBOW TX US	197.5	32.26194	-97.70639	20030419	9999	9999	0	0	0
GHCND:USC00417388	RAINBOW TX US	197.5	32.26194	-97.70639	20030420	9999	9999	0	0	0
GHCND:USC00417388	RAINBOW TX US	197.5	32.26194	-97.70639	20030421	9999	9999	0	0	0
GHCND:USC00417388	RAINBOW TX US	197.5	32.26194	-97.70639	20030422	9999	9999	0	0	0
GHCND:USC00417388	RAINBOW TX US	197.5	32.26194	-97.70639	20030423	9999	9999	66	0	0
GHCND:USC00417388	RAINBOW TX US	197.5	32.26194	-97.70639	20030424	9999	9999	401	0	0
GHCND:USC00417388	RAINBOW TX US	197.5	32.26194	-97.70639	20030425	9999	9999	0	0	0
GHCND:USC00417388	RAINBOW TX US	197.5	32.26194	-97.70639	20030426	9999	9999	0	0	0
GHCND:USC00417388	RAINBOW TX US	197.5	32.26194	-97.70639	20030427	9999	9999	0	0	0
GHCND:USC00417388	RAINBOW TX US	197.5	32.26194	-97.70639	20030428	9999	9999	0	0	0
GHCND:USC00417388	RAINBOW TX US	197.5	32.26194	-97.70639	20030429	9999	9999	0	0	0
GHCND:USC00417388	RAINBOW TX US	197.5	32.26194	-97.70639	20030430	9999	9999	46	0	0
GHCND:USC00417388	RAINBOW TX US	197.5	32.26194	-97.70639	20030501	9999	9999	0	0	0
GHCND:USC00417388	RAINBOW TX US	197.5	32.26194	-97.70639	20030502	9999	9999	5	0	0
GHCND:USC00417388	RAINBOW TX US	197.5	32.26194	-97.70639	20030503	9999	9999	48	0	0
GHCND:USC00417388	RAINBOW TX US	197.5	32.26194	-97.70639	20030504	9999	9999	0	0	0
GHCND:USC00417388	RAINBOW TX US	197.5	32.26194	-97.70639	20030505	9999	9999	0	0	0
GHCND:USC00417388	RAINBOW TX US	197.5	32.26194	-97.70639	20030506	9999	9999	0	0	0
GHCND:USC00417388	RAINBOW TX US	197.5	32.26194	-97.70639	20030507	9999	9999	0	0	0

STATION	STATION_NAME	ELEVATION	LATITUDE	LONGITUDE	DATE	DAPR	MDPR	PRCP	SNOW	SNWD
GHCND:USC00417388	RAINBOW TX US	197.5	32.26194	-97.70639	20030508	9999	9999	0	0	0
GHCND:USC00417388	RAINBOW TX US	197.5	32.26194	-97.70639	20030509	9999	9999	0	0	0
GHCND:USC00417388	RAINBOW TX US	197.5	32.26194	-97.70639	20030510	9999	9999	0	0	0
GHCND:USC00417388	RAINBOW TX US	197.5	32.26194	-97.70639	20030511	9999	9999	0	0	0
GHCND:USC00417388	RAINBOW TX US	197.5	32.26194	-97.70639	20030512	9999	9999	0	0	0
GHCND:USC00417388	RAINBOW TX US	197.5	32.26194	-97.70639	20030513	9999	9999	30	0	0
GHCND:USC00417388	RAINBOW TX US	197.5	32.26194	-97.70639	20030514	9999	9999	0	0	0
GHCND:USC00417388	RAINBOW TX US	197.5	32.26194	-97.70639	20030515	9999	9999	0	0	0
GHCND:USC00417388	RAINBOW TX US	197.5	32.26194	-97.70639	20030516	9999	9999	5	0	0
GHCND:USC00417388	RAINBOW TX US	197.5	32.26194	-97.70639	20030517	9999	9999	0	0	0
GHCND:USC00417388	RAINBOW TX US	197.5	32.26194	-97.70639	20030518	9999	9999	0	0	0
GHCND:USC00417388	RAINBOW TX US	197.5	32.26194	-97.70639	20030519	9999	9999	0	0	0
GHCND:USC00417388	RAINBOW TX US	197.5	32.26194	-97.70639	20030520	9999	9999	0	0	0
GHCND:USC00417388	RAINBOW TX US	197.5	32.26194	-97.70639	20030521	9999	9999	122	0	0
GHCND:USC00417388	RAINBOW TX US	197.5	32.26194	-97.70639	20030522	9999	9999	66	0	0
GHCND:USC00417388	RAINBOW TX US	197.5	32.26194	-97.70639	20030523	9999	9999	0	0	0
GHCND:USC00417388	RAINBOW TX US	197.5	32.26194	-97.70639	20030524	9999	9999	0	0	0
GHCND:USC00417388	RAINBOW TX US	197.5	32.26194	-97.70639	20030525	9999	9999	61	0	0
GHCND:USC00417388	RAINBOW TX US	197.5	32.26194	-97.70639	20030526	9999	9999	3	0	0
GHCND:USC00417388	RAINBOW TX US	197.5	32.26194	-97.70639	20030527	9999	9999	104	0	0
GHCND:USC00417388	RAINBOW TX US	197.5	32.26194	-97.70639	20030528	9999	9999	0	0	0
GHCND:USC00417388	RAINBOW TX US	197.5	32.26194	-97.70639	20030529	9999	9999	0	0	0
GHCND:USC00417388	RAINBOW TX US	197.5	32.26194	-97.70639	20030530	9999	9999	0	0	0
GHCND:USC00417388	RAINBOW TX US	197.5	32.26194	-97.70639	20030531	9999	9999	0	0	0
GHCND:USC00417388	RAINBOW TX US	197.5	32.26194	-97.70639	20030601	9999	9999	0	0	0
GHCND:USC00417388	RAINBOW TX US	197.5	32.26194	-97.70639	20030602	9999	9999	0	0	0
GHCND:USC00417388	RAINBOW TX US	197.5	32.26194	-97.70639	20030603	9999	9999	0	0	0
GHCND:USC00417388	RAINBOW TX US	197.5	32.26194	-97.70639	20030604	9999	9999	399	0	0
GHCND:USC00417388	RAINBOW TX US	197.5	32.26194	-97.70639	20030605	9999	9999	127	0	0
GHCND:USC00417388	RAINBOW TX US	197.5	32.26194	-97.70639	20030606	9999	9999	259	0	0
GHCND:USC00417388	RAINBOW TX US	197.5	32.26194	-97.70639	20030607	9999	9999	23	0	0
GHCND:USC00417388	RAINBOW TX US	197.5	32.26194	-97.70639	20030608	9999	9999	168	0	0
GHCND:USC00417388	RAINBOW TX US	197.5	32.26194	-97.70639	20030609	9999	9999	109	0	0
GHCND:USC00417388	RAINBOW TX US	197.5	32.26194	-97.70639	20030610	9999	9999	0	0	0
GHCND:USC00417388	RAINBOW TX US	197.5	32.26194	-97.70639	20030611	9999	9999	0	0	0
GHCND:USC00417388	RAINBOW TX US	197.5	32.26194	-97.70639	20030612	9999	9999	56	9999	9999
GHCND:USC00417388	RAINBOW TX US	197.5	32.26194	-97.70639	20030613	9999	9999	15	0	9999
GHCND:USC00417388	RAINBOW TX US	197.5	32.26194	-97.70639	20030614	9999	9999	130	0	9999
GHCND:USC00417388	RAINBOW TX US	197.5	32.26194	-97.70639	20030615	9999	9999	30	0	0
GHCND:USC00417388	RAINBOW TX US	197.5	32.26194	-97.70639	20030616	9999	9999	0	0	0
GHCND:USC00417388	RAINBOW TX US	197.5	32.26194	-97.70639	20030617	9999	9999	0	0	0



STATION	STATION_NAME	ELEVATION	LATITUDE	LONGITUDE	DATE	DAPR	MDPR	PRCP	SNOW	SNWD	
GHCND:USC00417388	RAINBOW TX US	197.5	32.26194	-97.70639	20030729	9999	9999	0	0	0	0
GHCND:USC00417388	RAINBOW TX US	197.5	32.26194	-97.70639	20030730	9999	9999	0	0	0	0
GHCND:USC00417388	RAINBOW TX US	197.5	32.26194	-97.70639	20030731	9999	9999	0	0	0	0
GHCND:USC00417388	RAINBOW TX US	197.5	32.26194	-97.70639	20030801	9999	9999	0	0	0	0
GHCND:USC00417388	RAINBOW TX US	197.5	32.26194	-97.70639	20030802	9999	9999	0	0	0	0
GHCND:USC00417388	RAINBOW TX US	197.5	32.26194	-97.70639	20030803	9999	9999	0	0	0	0
GHCND:USC00417388	RAINBOW TX US	197.5	32.26194	-97.70639	20030804	9999	9999	0	0	0	0
GHCND:USC00417388	RAINBOW TX US	197.5	32.26194	-97.70639	20030805	9999	9999	0	0	0	0
GHCND:USC00417388	RAINBOW TX US	197.5	32.26194	-97.70639	20030806	9999	9999	0	0	0	0
GHCND:USC00417388	RAINBOW TX US	197.5	32.26194	-97.70639	20030807	9999	9999	0	0	0	0
GHCND:USC00417388	RAINBOW TX US	197.5	32.26194	-97.70639	20030808	9999	9999	0	0	0	0
GHCND:USC00417388	RAINBOW TX US	197.5	32.26194	-97.70639	20030809	9999	9999	0	0	0	0
GHCND:USC00417388	RAINBOW TX US	197.5	32.26194	-97.70639	20030810	9999	9999	320	0	0	0
GHCND:USC00417388	RAINBOW TX US	197.5	32.26194	-97.70639	20030811	9999	9999	0	0	0	0
GHCND:USC00417388	RAINBOW TX US	197.5	32.26194	-97.70639	20030812	9999	9999	33	0	0	0
GHCND:USC00417388	RAINBOW TX US	197.5	32.26194	-97.70639	20030813	9999	9999	119	0	0	0
GHCND:USC00417388	RAINBOW TX US	197.5	32.26194	-97.70639	20030814	9999	9999	13	0	0	0
GHCND:USC00417388	RAINBOW TX US	197.5	32.26194	-97.70639	20030815	9999	9999	13	0	0	0
GHCND:USC00417388	RAINBOW TX US	197.5	32.26194	-97.70639	20030816	9999	9999	0	0	0	0
GHCND:USC00417388	RAINBOW TX US	197.5	32.26194	-97.70639	20030817	9999	9999	0	0	0	0
GHCND:USC00417388	RAINBOW TX US	197.5	32.26194	-97.70639	20030818	9999	9999	0	0	0	0
GHCND:USC00417388	RAINBOW TX US	197.5	32.26194	-97.70639	20030819	9999	9999	0	0	0	0
GHCND:USC00417388	RAINBOW TX US	197.5	32.26194	-97.70639	20030820	9999	9999	0	0	0	0
GHCND:USC00417388	RAINBOW TX US	197.5	32.26194	-97.70639	20030821	9999	9999	0	0	0	0
GHCND:USC00417388	RAINBOW TX US	197.5	32.26194	-97.70639	20030822	9999	9999	0	0	0	0
GHCND:USC00417388	RAINBOW TX US	197.5	32.26194	-97.70639	20030823	9999	9999	0	0	0	0
GHCND:USC00417388	RAINBOW TX US	197.5	32.26194	-97.70639	20030824	9999	9999	20	0	0	0
GHCND:USC00417388	RAINBOW TX US	197.5	32.26194	-97.70639	20030825	9999	9999	0	0	0	0
GHCND:USC00417388	RAINBOW TX US	197.5	32.26194	-97.70639	20030826	9999	9999	0	0	0	0
GHCND:USC00417388	RAINBOW TX US	197.5	32.26194	-97.70639	20030827	9999	9999	25	0	0	0
GHCND:USC00417388	RAINBOW TX US	197.5	32.26194	-97.70639	20030828	9999	9999	0	0	0	0
GHCND:USC00417388	RAINBOW TX US	197.5	32.26194	-97.70639	20030829	9999	9999	0	0	0	0
GHCND:USC00417388	RAINBOW TX US	197.5	32.26194	-97.70639	20030830	9999	9999	0	0	0	0
GHCND:USC00417388	RAINBOW TX US	197.5	32.26194	-97.70639	20030831	9999	9999	18	0	0	0
GHCND:USC00417388	RAINBOW TX US	197.5	32.26194	-97.70639	20030901	9999	9999	91	0	0	0
GHCND:USC00417388	RAINBOW TX US	197.5	32.26194	-97.70639	20030902	9999	9999	3	0	0	0
GHCND:USC00417388	RAINBOW TX US	197.5	32.26194	-97.70639	20030903	9999	9999	0	0	0	0
GHCND:USC00417388	RAINBOW TX US	197.5	32.26194	-97.70639	20030904	9999	9999	0	0	0	0
GHCND:USC00417388	RAINBOW TX US	197.5	32.26194	-97.70639	20030905	9999	9999	0	0	0	0
GHCND:USC00417388	RAINBOW TX US	197.5	32.26194	-97.70639	20030906	9999	9999	0	0	0	0
GHCND:USC00417388	RAINBOW TX US	197.5	32.26194	-97.70639	20030907	9999	9999	0	0	0	0

STATION	STATION_NAME	ELEVATION	LATITUDE	LONGITUDE	DATE	DAPR	MDPR	PRCP	SNOW	SNWD
GHCND:USC00417388	RAINBOW TX US	197.5	32.26194	-97.70639	20030908	9999	9999	0	0	0
GHCND:USC00417388	RAINBOW TX US	197.5	32.26194	-97.70639	20030909	9999	9999	0	0	0
GHCND:USC00417388	RAINBOW TX US	197.5	32.26194	-97.70639	20030910	9999	9999	0	0	0
GHCND:USC00417388	RAINBOW TX US	197.5	32.26194	-97.70639	20030911	9999	9999	0	0	0
GHCND:USC00417388	RAINBOW TX US	197.5	32.26194	-97.70639	20030912	9999	9999	302	0	0
GHCND:USC00417388	RAINBOW TX US	197.5	32.26194	-97.70639	20030913	9999	9999	5	0	0
GHCND:USC00417388	RAINBOW TX US	197.5	32.26194	-97.70639	20030914	9999	9999	0	0	0
GHCND:USC00417388	RAINBOW TX US	197.5	32.26194	-97.70639	20030915	9999	9999	53	0	0
GHCND:USC00417388	RAINBOW TX US	197.5	32.26194	-97.70639	20030916	9999	9999	0	0	0
GHCND:USC00417388	RAINBOW TX US	197.5	32.26194	-97.70639	20030917	9999	9999	0	0	0
GHCND:USC00417388	RAINBOW TX US	197.5	32.26194	-97.70639	20030918	9999	9999	0	0	0
GHCND:USC00417388	RAINBOW TX US	197.5	32.26194	-97.70639	20030919	9999	9999	391	0	0
GHCND:USC00417388	RAINBOW TX US	197.5	32.26194	-97.70639	20030920	9999	9999	0	0	0
GHCND:USC00417388	RAINBOW TX US	197.5	32.26194	-97.70639	20030921	9999	9999	0	0	0
GHCND:USC00417388	RAINBOW TX US	197.5	32.26194	-97.70639	20030922	9999	9999	0	0	0
GHCND:USC00417388	RAINBOW TX US	197.5	32.26194	-97.70639	20030923	9999	9999	0	0	0
GHCND:USC00417388	RAINBOW TX US	197.5	32.26194	-97.70639	20030924	9999	9999	0	0	0
GHCND:USC00417388	RAINBOW TX US	197.5	32.26194	-97.70639	20030925	9999	9999	0	0	0
GHCND:USC00417388	RAINBOW TX US	197.5	32.26194	-97.70639	20030926	9999	9999	69	0	0
GHCND:USC00417388	RAINBOW TX US	197.5	32.26194	-97.70639	20030927	9999	9999	0	0	0
GHCND:USC00417388	RAINBOW TX US	197.5	32.26194	-97.70639	20030928	9999	9999	0	0	0
GHCND:USC00417388	RAINBOW TX US	197.5	32.26194	-97.70639	20030929	9999	9999	0	0	0
GHCND:USC00417388	RAINBOW TX US	197.5	32.26194	-97.70639	20030930	9999	9999	0	0	0
GHCND:USC00417388	RAINBOW TX US	197.5	32.26194	-97.70639	20031001	9999	9999	0	0	0
GHCND:USC00417388	RAINBOW TX US	197.5	32.26194	-97.70639	20031002	9999	9999	0	0	0
GHCND:USC00417388	RAINBOW TX US	197.5	32.26194	-97.70639	20031003	9999	9999	0	0	0
GHCND:USC00417388	RAINBOW TX US	197.5	32.26194	-97.70639	20031004	9999	9999	0	0	0
GHCND:USC00417388	RAINBOW TX US	197.5	32.26194	-97.70639	20031005	9999	9999	0	0	0
GHCND:USC00417388	RAINBOW TX US	197.5	32.26194	-97.70639	20031006	9999	9999	307	0	0
GHCND:USC00417388	RAINBOW TX US	197.5	32.26194	-97.70639	20031007	9999	9999	33	0	0
GHCND:USC00417388	RAINBOW TX US	197.5	32.26194	-97.70639	20031008	9999	9999	0	0	0
GHCND:USC00417388	RAINBOW TX US	197.5	32.26194	-97.70639	20031009	9999	9999	442	0	0
GHCND:USC00417388	RAINBOW TX US	197.5	32.26194	-97.70639	20031010	9999	9999	71	0	0
GHCND:USC00417388	RAINBOW TX US	197.5	32.26194	-97.70639	20031011	9999	9999	0	0	0
GHCND:USC00417388	RAINBOW TX US	197.5	32.26194	-97.70639	20031012	9999	9999	38	0	0
GHCND:USC00417388	RAINBOW TX US	197.5	32.26194	-97.70639	20031013	9999	9999	0	0	0
GHCND:USC00417388	RAINBOW TX US	197.5	32.26194	-97.70639	20031014	9999	9999	0	0	0
GHCND:USC00417388	RAINBOW TX US	197.5	32.26194	-97.70639	20031015	9999	9999	0	0	0
GHCND:USC00417388	RAINBOW TX US	197.5	32.26194	-97.70639	20031016	9999	9999	0	0	0
GHCND:USC00417388	RAINBOW TX US	197.5	32.26194	-97.70639	20031017	9999	9999	0	0	0
GHCND:USC00417388	RAINBOW TX US	197.5	32.26194	-97.70639	20031018	9999	9999	0	0	0



STATION	STATION_NAME	ELEVATION	LATITUDE	LONGITUDE	DATE	DAPR	MDPR	PRCP	SNOW	SNWD	
GHCND:USC00417388	RAINBOW TX US	197.5	32.26194	-97.70639	20031019	9999	9999	0	0	0	
GHCND:USC00417388	RAINBOW TX US	197.5	32.26194	-97.70639	20031020	9999	9999	0	0	0	
GHCND:USC00417388	RAINBOW TX US	197.5	32.26194	-97.70639	20031021	9999	9999	0	0	0	
GHCND:USC00417388	RAINBOW TX US	197.5	32.26194	-97.70639	20031022	9999	9999	0	0	0	
GHCND:USC00417388	RAINBOW TX US	197.5	32.26194	-97.70639	20031023	9999	9999	0	0	0	
GHCND:USC00417388	RAINBOW TX US	197.5	32.26194	-97.70639	20031024	9999	9999	0	0	0	
GHCND:USC00417388	RAINBOW TX US	197.5	32.26194	-97.70639	20031025	9999	9999	0	0	0	
GHCND:USC00417388	RAINBOW TX US	197.5	32.26194	-97.70639	20031026	9999	9999	0	0	0	
GHCND:USC00417388	RAINBOW TX US	197.5	32.26194	-97.70639	20031027	9999	9999	0	0	0	
GHCND:USC00417388	RAINBOW TX US	197.5	32.26194	-97.70639	20031028	9999	9999	0	0	0	
GHCND:USC00417388	RAINBOW TX US	197.5	32.26194	-97.70639	20031029	9999	9999	0	0	0	
GHCND:USC00417388	RAINBOW TX US	197.5	32.26194	-97.70639	20031030	9999	9999	0	0	0	
GHCND:USC00417388	RAINBOW TX US	197.5	32.26194	-97.70639	20031031	9999	9999	0	0	0	
GHCND:USC00417388	RAINBOW TX US	197.5	32.26194	-97.70639	20031101	9999	9999	0	0	0	
GHCND:USC00417388	RAINBOW TX US	197.5	32.26194	-97.70639	20031102	9999	9999	0	0	0	
GHCND:USC00417388	RAINBOW TX US	197.5	32.26194	-97.70639	20031103	9999	9999	8	0	0	
GHCND:USC00417388	RAINBOW TX US	197.5	32.26194	-97.70639	20031104	9999	9999	0	0	0	
GHCND:USC00417388	RAINBOW TX US	197.5	32.26194	-97.70639	20031105	9999	9999	0	0	0	
GHCND:USC00417388	RAINBOW TX US	197.5	32.26194	-97.70639	20031106	9999	9999	0	0	0	
GHCND:USC00417388	RAINBOW TX US	197.5	32.26194	-97.70639	20031107	9999	9999	36	0	0	
GHCND:USC00417388	RAINBOW TX US	197.5	32.26194	-97.70639	20031108	9999	9999	53	0	0	
GHCND:USC00417388	RAINBOW TX US	197.5	32.26194	-97.70639	20031109	9999	9999	13	0	0	
GHCND:USC00417388	RAINBOW TX US	197.5	32.26194	-97.70639	20031110	9999	9999	0	0	0	
GHCND:USC00417388	RAINBOW TX US	197.5	32.26194	-97.70639	20031111	9999	9999	0	0	0	
GHCND:USC00417388	RAINBOW TX US	197.5	32.26194	-97.70639	20031112	9999	9999	0	0	0	
GHCND:USC00417388	RAINBOW TX US	197.5	32.26194	-97.70639	20031113	9999	9999	0	0	0	
GHCND:USC00417388	RAINBOW TX US	197.5	32.26194	-97.70639	20031114	9999	9999	0	0	0	
GHCND:USC00417388	RAINBOW TX US	197.5	32.26194	-97.70639	20031115	9999	9999	0	0	0	
GHCND:USC00417388	RAINBOW TX US	197.5	32.26194	-97.70639	20031116	9999	9999	0	0	0	
GHCND:USC00417388	RAINBOW TX US	197.5	32.26194	-97.70639	20031117	9999	9999	0	0	0	
GHCND:USC00417388	RAINBOW TX US	197.5	32.26194	-97.70639	20031118	9999	9999	140	0	0	
GHCND:USC00417388	RAINBOW TX US	197.5	32.26194	-97.70639	20031119	9999	9999	0	0	0	
GHCND:USC00417388	RAINBOW TX US	197.5	32.26194	-97.70639	20031120	9999	9999	0	0	0	
GHCND:USC00417388	RAINBOW TX US	197.5	32.26194	-97.70639	20031121	9999	9999	0	0	0	
GHCND:USC00417388	RAINBOW TX US	197.5	32.26194	-97.70639	20031122	9999	9999	0	0	0	
GHCND:USC00417388	RAINBOW TX US	197.5	32.26194	-97.70639	20031123	9999	9999	51	0	0	
GHCND:USC00417388	RAINBOW TX US	197.5	32.26194	-97.70639	20031124	9999	9999	0	0	0	
GHCND:USC00417388	RAINBOW TX US	197.5	32.26194	-97.70639	20031125	9999	9999	0	0	0	
GHCND:USC00417388	RAINBOW TX US	197.5	32.26194	-97.70639	20031126	9999	9999	0	0	0	
GHCND:USC00417388	RAINBOW TX US	197.5	32.26194	-97.70639	20031127	9999	9999	0	0	0	
GHCND:USC00417388	RAINBOW TX US	197.5	32.26194	-97.70639	20031128	9999	9999	0	0	0	



STATION	STATION_NAME	ELEVATION	LATITUDE	LONGITUDE	DATE	DAPR	MDPR	PRCP	SNOW	SNWD
GHCND:USC00417388	RAINBOW TX US	197.5	32.26194	-97.70639	20040109	9999	9999	0	0	0
GHCND:USC00417388	RAINBOW TX US	197.5	32.26194	-97.70639	20040110	9999	9999	0	0	0
GHCND:USC00417388	RAINBOW TX US	197.5	32.26194	-97.70639	20040111	9999	9999	0	0	0
GHCND:USC00417388	RAINBOW TX US	197.5	32.26194	-97.70639	20040112	9999	9999	0	0	0
GHCND:USC00417388	RAINBOW TX US	197.5	32.26194	-97.70639	20040113	9999	9999	0	0	0
GHCND:USC00417388	RAINBOW TX US	197.5	32.26194	-97.70639	20040114	9999	9999	0	0	0
GHCND:USC00417388	RAINBOW TX US	197.5	32.26194	-97.70639	20040115	9999	9999	0	0	0
GHCND:USC00417388	RAINBOW TX US	197.5	32.26194	-97.70639	20040116	9999	9999	41	0	0
GHCND:USC00417388	RAINBOW TX US	197.5	32.26194	-97.70639	20040117	9999	9999	394	0	0
GHCND:USC00417388	RAINBOW TX US	197.5	32.26194	-97.70639	20040118	9999	9999	5	0	0
GHCND:USC00417388	RAINBOW TX US	197.5	32.26194	-97.70639	20040119	9999	9999	46	0	0
GHCND:USC00417388	RAINBOW TX US	197.5	32.26194	-97.70639	20040120	9999	9999	0	0	0
GHCND:USC00417388	RAINBOW TX US	197.5	32.26194	-97.70639	20040121	9999	9999	0	0	0
GHCND:USC00417388	RAINBOW TX US	197.5	32.26194	-97.70639	20040122	9999	9999	0	0	0
GHCND:USC00417388	RAINBOW TX US	197.5	32.26194	-97.70639	20040123	9999	9999	0	0	0
GHCND:USC00417388	RAINBOW TX US	197.5	32.26194	-97.70639	20040124	9999	9999	3	0	0
GHCND:USC00417388	RAINBOW TX US	197.5	32.26194	-97.70639	20040125	9999	9999	5	0	0
GHCND:USC00417388	RAINBOW TX US	197.5	32.26194	-97.70639	20040126	9999	9999	0	0	0
GHCND:USC00417388	RAINBOW TX US	197.5	32.26194	-97.70639	20040127	9999	9999	0	0	0
GHCND:USC00417388	RAINBOW TX US	197.5	32.26194	-97.70639	20040128	9999	9999	0	0	0
GHCND:USC00417388	RAINBOW TX US	197.5	32.26194	-97.70639	20040129	9999	9999	0	0	0
GHCND:USC00417388	RAINBOW TX US	197.5	32.26194	-97.70639	20040130	9999	9999	0	0	0
GHCND:USC00417388	RAINBOW TX US	197.5	32.26194	-97.70639	20040131	9999	9999	0	0	0
GHCND:USC00417388	RAINBOW TX US	197.5	32.26194	-97.70639	20040201	9999	9999	3	0	0
GHCND:USC00417388	RAINBOW TX US	197.5	32.26194	-97.70639	20040202	9999	9999	89	0	0
GHCND:USC00417388	RAINBOW TX US	197.5	32.26194	-97.70639	20040203	9999	9999	0	0	0
GHCND:USC00417388	RAINBOW TX US	197.5	32.26194	-97.70639	20040204	9999	9999	3	0	0
GHCND:USC00417388	RAINBOW TX US	197.5	32.26194	-97.70639	20040205	9999	9999	102	0	0
GHCND:USC00417388	RAINBOW TX US	197.5	32.26194	-97.70639	20040206	9999	9999	0	0	0
GHCND:USC00417388	RAINBOW TX US	197.5	32.26194	-97.70639	20040207	9999	9999	0	0	0
GHCND:USC00417388	RAINBOW TX US	197.5	32.26194	-97.70639	20040208	9999	9999	0	0	0
GHCND:USC00417388	RAINBOW TX US	197.5	32.26194	-97.70639	20040209	9999	9999	0	0	0
GHCND:USC00417388	RAINBOW TX US	197.5	32.26194	-97.70639	20040210	9999	9999	0	0	0
GHCND:USC00417388	RAINBOW TX US	197.5	32.26194	-97.70639	20040211	9999	9999	150	0	0
GHCND:USC00417388	RAINBOW TX US	197.5	32.26194	-97.70639	20040212	9999	9999	38	0	0
GHCND:USC00417388	RAINBOW TX US	197.5	32.26194	-97.70639	20040213	9999	9999	0	0	0
GHCND:USC00417388	RAINBOW TX US	197.5	32.26194	-97.70639	20040214	9999	9999	64	76	9999
GHCND:USC00417388	RAINBOW TX US	197.5	32.26194	-97.70639	20040215	9999	9999	0	0	9999
GHCND:USC00417388	RAINBOW TX US	197.5	32.26194	-97.70639	20040216	9999	9999	0	0	9999
GHCND:USC00417388	RAINBOW TX US	197.5	32.26194	-97.70639	20040217	9999	9999	0	0	9999
GHCND:USC00417388	RAINBOW TX US	197.5	32.26194	-97.70639	20040218	9999	9999	0	0	9999

STATION	STATION_NAME	ELEVATION	LATITUDE	LONGITUDE	DATE	DAPR	MDPR	PRCP	SNOW	SNWD
GHCND:USC00417388	RAINBOW TX US	197.5	32.26194	-97.70639	20040219	9999	9999	0	0	0
GHCND:USC00417388	RAINBOW TX US	197.5	32.26194	-97.70639	20040220	9999	9999	0	0	0
GHCND:USC00417388	RAINBOW TX US	197.5	32.26194	-97.70639	20040221	9999	9999	0	0	0
GHCND:USC00417388	RAINBOW TX US	197.5	32.26194	-97.70639	20040222	9999	9999	0	0	0
GHCND:USC00417388	RAINBOW TX US	197.5	32.26194	-97.70639	20040223	9999	9999	8	0	0
GHCND:USC00417388	RAINBOW TX US	197.5	32.26194	-97.70639	20040224	9999	9999	119	0	0
GHCND:USC00417388	RAINBOW TX US	197.5	32.26194	-97.70639	20040225	9999	9999	574	0	0
GHCND:USC00417388	RAINBOW TX US	197.5	32.26194	-97.70639	20040226	9999	9999	8	0	0
GHCND:USC00417388	RAINBOW TX US	197.5	32.26194	-97.70639	20040227	9999	9999	0	0	0
GHCND:USC00417388	RAINBOW TX US	197.5	32.26194	-97.70639	20040228	9999	9999	0	0	0
GHCND:USC00417388	RAINBOW TX US	197.5	32.26194	-97.70639	20040229	9999	9999	109	0	0
GHCND:USC00417388	RAINBOW TX US	197.5	32.26194	-97.70639	20040301	9999	9999	38	0	0
GHCND:USC00417388	RAINBOW TX US	197.5	32.26194	-97.70639	20040302	9999	9999	0	0	0
GHCND:USC00417388	RAINBOW TX US	197.5	32.26194	-97.70639	20040303	9999	9999	20	0	0
GHCND:USC00417388	RAINBOW TX US	197.5	32.26194	-97.70639	20040304	9999	9999	8	0	0
GHCND:USC00417388	RAINBOW TX US	197.5	32.26194	-97.70639	20040305	9999	9999	89	0	0
GHCND:USC00417388	RAINBOW TX US	197.5	32.26194	-97.70639	20040306	9999	9999	0	0	0
GHCND:USC00417388	RAINBOW TX US	197.5	32.26194	-97.70639	20040307	9999	9999	0	0	0
GHCND:USC00417388	RAINBOW TX US	197.5	32.26194	-97.70639	20040308	9999	9999	0	0	0
GHCND:USC00417388	RAINBOW TX US	197.5	32.26194	-97.70639	20040309	9999	9999	0	0	0
GHCND:USC00417388	RAINBOW TX US	197.5	32.26194	-97.70639	20040310	9999	9999	0	0	0
GHCND:USC00417388	RAINBOW TX US	197.5	32.26194	-97.70639	20040311	9999	9999	0	0	0
GHCND:USC00417388	RAINBOW TX US	197.5	32.26194	-97.70639	20040312	9999	9999	0	0	0
GHCND:USC00417388	RAINBOW TX US	197.5	32.26194	-97.70639	20040313	9999	9999	25	0	0
GHCND:USC00417388	RAINBOW TX US	197.5	32.26194	-97.70639	20040314	9999	9999	28	0	0
GHCND:USC00417388	RAINBOW TX US	197.5	32.26194	-97.70639	20040315	9999	9999	0	0	0
GHCND:USC00417388	RAINBOW TX US	197.5	32.26194	-97.70639	20040316	9999	9999	0	0	0
GHCND:USC00417388	RAINBOW TX US	197.5	32.26194	-97.70639	20040317	9999	9999	0	0	0
GHCND:USC00417388	RAINBOW TX US	197.5	32.26194	-97.70639	20040318	9999	9999	0	0	0
GHCND:USC00417388	RAINBOW TX US	197.5	32.26194	-97.70639	20040319	9999	9999	0	0	0
GHCND:USC00417388	RAINBOW TX US	197.5	32.26194	-97.70639	20040320	9999	9999	0	0	0
GHCND:USC00417388	RAINBOW TX US	197.5	32.26194	-97.70639	20040321	9999	9999	0	0	0
GHCND:USC00417388	RAINBOW TX US	197.5	32.26194	-97.70639	20040322	9999	9999	0	0	0
GHCND:USC00417388	RAINBOW TX US	197.5	32.26194	-97.70639	20040323	9999	9999	0	0	0
GHCND:USC00417388	RAINBOW TX US	197.5	32.26194	-97.70639	20040324	9999	9999	0	0	0
GHCND:USC00417388	RAINBOW TX US	197.5	32.26194	-97.70639	20040325	9999	9999	0	0	0
GHCND:USC00417388	RAINBOW TX US	197.5	32.26194	-97.70639	20040326	9999	9999	0	0	0
GHCND:USC00417388	RAINBOW TX US	197.5	32.26194	-97.70639	20040327	9999	9999	0	0	0
GHCND:USC00417388	RAINBOW TX US	197.5	32.26194	-97.70639	20040328	9999	9999	0	0	0
GHCND:USC00417388	RAINBOW TX US	197.5	32.26194	-97.70639	20040329	9999	9999	13	0	0
GHCND:USC00417388	RAINBOW TX US	197.5	32.26194	-97.70639	20040330	9999	9999	0	0	0

STATION	STATION_NAME	ELEVATION	LATITUDE	LONGITUDE	DATE	DAPR	MDPR	PRCP	SNOW	SNWD	
GHCND:USC00417388	RAINBOW TX US	197.5	32.26194	-97.70639	20040331	9999	9999	0	0	0	
GHCND:USC00417388	RAINBOW TX US	197.5	32.26194	-97.70639	20040401	9999	9999	0	0	0	
GHCND:USC00417388	RAINBOW TX US	197.5	32.26194	-97.70639	20040402	9999	9999	0	0	0	
GHCND:USC00417388	RAINBOW TX US	197.5	32.26194	-97.70639	20040403	9999	9999	3	0	0	
GHCND:USC00417388	RAINBOW TX US	197.5	32.26194	-97.70639	20040404	9999	9999	0	0	0	
GHCND:USC00417388	RAINBOW TX US	197.5	32.26194	-97.70639	20040405	9999	9999	0	0	0	
GHCND:USC00417388	RAINBOW TX US	197.5	32.26194	-97.70639	20040406	9999	9999	168	0	0	
GHCND:USC00417388	RAINBOW TX US	197.5	32.26194	-97.70639	20040407	9999	9999	8	0	0	
GHCND:USC00417388	RAINBOW TX US	197.5	32.26194	-97.70639	20040408	9999	9999	0	0	0	
GHCND:USC00417388	RAINBOW TX US	197.5	32.26194	-97.70639	20040409	9999	9999	0	0	0	
GHCND:USC00417388	RAINBOW TX US	197.5	32.26194	-97.70639	20040410	9999	9999	0	0	0	
GHCND:USC00417388	RAINBOW TX US	197.5	32.26194	-97.70639	20040411	9999	9999	5	0	0	
GHCND:USC00417388	RAINBOW TX US	197.5	32.26194	-97.70639	20040412	9999	9999	30	0	0	
GHCND:USC00417388	RAINBOW TX US	197.5	32.26194	-97.70639	20040413	9999	9999	5	0	0	
GHCND:USC00417388	RAINBOW TX US	197.5	32.26194	-97.70639	20040414	9999	9999	0	0	0	
GHCND:USC00417388	RAINBOW TX US	197.5	32.26194	-97.70639	20040415	9999	9999	0	0	0	
GHCND:USC00417388	RAINBOW TX US	197.5	32.26194	-97.70639	20040416	9999	9999	0	0	0	
GHCND:USC00417388	RAINBOW TX US	197.5	32.26194	-97.70639	20040417	9999	9999	0	0	0	
GHCND:USC00417388	RAINBOW TX US	197.5	32.26194	-97.70639	20040418	9999	9999	0	0	0	
GHCND:USC00417388	RAINBOW TX US	197.5	32.26194	-97.70639	20040419	9999	9999	0	0	0	
GHCND:USC00417388	RAINBOW TX US	197.5	32.26194	-97.70639	20040420	9999	9999	0	0	0	
GHCND:USC00417388	RAINBOW TX US	197.5	32.26194	-97.70639	20040421	9999	9999	0	0	0	
GHCND:USC00417388	RAINBOW TX US	197.5	32.26194	-97.70639	20040422	9999	9999	0	0	0	
GHCND:USC00417388	RAINBOW TX US	197.5	32.26194	-97.70639	20040423	9999	9999	0	0	0	
GHCND:USC00417388	RAINBOW TX US	197.5	32.26194	-97.70639	20040424	9999	9999	660	0	0	
GHCND:USC00417388	RAINBOW TX US	197.5	32.26194	-97.70639	20040425	9999	9999	318	0	0	
GHCND:USC00417388	RAINBOW TX US	197.5	32.26194	-97.70639	20040426	9999	9999	89	0	0	
GHCND:USC00417388	RAINBOW TX US	197.5	32.26194	-97.70639	20040427	9999	9999	0	0	0	
GHCND:USC00417388	RAINBOW TX US	197.5	32.26194	-97.70639	20040428	9999	9999	0	0	0	
GHCND:USC00417388	RAINBOW TX US	197.5	32.26194	-97.70639	20040429	9999	9999	8	0	0	
GHCND:USC00417388	RAINBOW TX US	197.5	32.26194	-97.70639	20040430	9999	9999	0	0	0	
GHCND:USC00417388	RAINBOW TX US	197.5	32.26194	-97.70639	20040501	9999	9999	559	0	0	
GHCND:USC00417388	RAINBOW TX US	197.5	32.26194	-97.70639	20040502	9999	9999	5	0	0	
GHCND:USC00417388	RAINBOW TX US	197.5	32.26194	-97.70639	20040503	9999	9999	0	0	0	
GHCND:USC00417388	RAINBOW TX US	197.5	32.26194	-97.70639	20040504	9999	9999	0	0	0	
GHCND:USC00417388	RAINBOW TX US	197.5	32.26194	-97.70639	20040505	9999	9999	0	0	0	
GHCND:USC00417388	RAINBOW TX US	197.5	32.26194	-97.70639	20040506	9999	9999	0	0	0	
GHCND:USC00417388	RAINBOW TX US	197.5	32.26194	-97.70639	20040507	9999	9999	0	0	0	
GHCND:USC00417388	RAINBOW TX US	197.5	32.26194	-97.70639	20040508	9999	9999	0	0	0	
GHCND:USC00417388	RAINBOW TX US	197.5	32.26194	-97.70639	20040509	9999	9999	0	0	0	
GHCND:USC00417388	RAINBOW TX US	197.5	32.26194	-97.70639	20040510	9999	9999	0	0	0	

STATION	STATION_NAME	ELEVATION	LATITUDE	LONGITUDE	DATE	DAPR	MDPR	PRCP	SNOW	SNWD
GHCND:USC00417388	RAINBOW TX US	197.5	32.26194	-97.70639	20040511	9999	9999	0	0	0
GHCND:USC00417388	RAINBOW TX US	197.5	32.26194	-97.70639	20040512	9999	9999	0	0	0
GHCND:USC00417388	RAINBOW TX US	197.5	32.26194	-97.70639	20040513	9999	9999	0	0	0
GHCND:USC00417388	RAINBOW TX US	197.5	32.26194	-97.70639	20040514	9999	9999	3	0	0
GHCND:USC00417388	RAINBOW TX US	197.5	32.26194	-97.70639	20040515	9999	9999	0	0	0
GHCND:USC00417388	RAINBOW TX US	197.5	32.26194	-97.70639	20040516	9999	9999	0	0	0
GHCND:USC00417388	RAINBOW TX US	197.5	32.26194	-97.70639	20040517	9999	9999	0	0	0
GHCND:USC00417388	RAINBOW TX US	197.5	32.26194	-97.70639	20040518	9999	9999	0	0	0
GHCND:USC00417388	RAINBOW TX US	197.5	32.26194	-97.70639	20040519	9999	9999	0	0	0
GHCND:USC00417388	RAINBOW TX US	197.5	32.26194	-97.70639	20040520	9999	9999	0	0	0
GHCND:USC00417388	RAINBOW TX US	197.5	32.26194	-97.70639	20040521	9999	9999	0	0	0
GHCND:USC00417388	RAINBOW TX US	197.5	32.26194	-97.70639	20040522	9999	9999	0	0	0
GHCND:USC00417388	RAINBOW TX US	197.5	32.26194	-97.70639	20040523	9999	9999	0	0	0
GHCND:USC00417388	RAINBOW TX US	197.5	32.26194	-97.70639	20040524	9999	9999	0	0	0
GHCND:USC00417388	RAINBOW TX US	197.5	32.26194	-97.70639	20040525	9999	9999	0	0	0
GHCND:USC00417388	RAINBOW TX US	197.5	32.26194	-97.70639	20040526	9999	9999	0	0	0
GHCND:USC00417388	RAINBOW TX US	197.5	32.26194	-97.70639	20040527	9999	9999	0	0	0
GHCND:USC00417388	RAINBOW TX US	197.5	32.26194	-97.70639	20040528	9999	9999	300	0	0
GHCND:USC00417388	RAINBOW TX US	197.5	32.26194	-97.70639	20040529	9999	9999	0	0	0
GHCND:USC00417388	RAINBOW TX US	197.5	32.26194	-97.70639	20040530	9999	9999	0	0	0
GHCND:USC00417388	RAINBOW TX US	197.5	32.26194	-97.70639	20040531	9999	9999	0	0	0
GHCND:USC00417388	RAINBOW TX US	197.5	32.26194	-97.70639	20040601	9999	9999	46	0	0
GHCND:USC00417388	RAINBOW TX US	197.5	32.26194	-97.70639	20040602	9999	9999	8	0	0
GHCND:USC00417388	RAINBOW TX US	197.5	32.26194	-97.70639	20040603	9999	9999	160	0	0
GHCND:USC00417388	RAINBOW TX US	197.5	32.26194	-97.70639	20040604	9999	9999	0	0	0
GHCND:USC00417388	RAINBOW TX US	197.5	32.26194	-97.70639	20040605	9999	9999	13	0	0
GHCND:USC00417388	RAINBOW TX US	197.5	32.26194	-97.70639	20040606	9999	9999	0	0	0
GHCND:USC00417388	RAINBOW TX US	197.5	32.26194	-97.70639	20040607	9999	9999	0	0	0
GHCND:USC00417388	RAINBOW TX US	197.5	32.26194	-97.70639	20040608	9999	9999	84	0	0
GHCND:USC00417388	RAINBOW TX US	197.5	32.26194	-97.70639	20040609	9999	9999	963	0	0
GHCND:USC00417388	RAINBOW TX US	197.5	32.26194	-97.70639	20040610	9999	9999	264	0	0
GHCND:USC00417388	RAINBOW TX US	197.5	32.26194	-97.70639	20040611	9999	9999	0	0	0
GHCND:USC00417388	RAINBOW TX US	197.5	32.26194	-97.70639	20040612	9999	9999	0	0	0
GHCND:USC00417388	RAINBOW TX US	197.5	32.26194	-97.70639	20040613	9999	9999	0	0	0
GHCND:USC00417388	RAINBOW TX US	197.5	32.26194	-97.70639	20040614	9999	9999	0	0	0
GHCND:USC00417388	RAINBOW TX US	197.5	32.26194	-97.70639	20040615	9999	9999	0	0	0
GHCND:USC00417388	RAINBOW TX US	197.5	32.26194	-97.70639	20040616	9999	9999	0	0	0
GHCND:USC00417388	RAINBOW TX US	197.5	32.26194	-97.70639	20040617	9999	9999	0	0	0
GHCND:USC00417388	RAINBOW TX US	197.5	32.26194	-97.70639	20040618	9999	9999	0	0	0
GHCND:USC00417388	RAINBOW TX US	197.5	32.26194	-97.70639	20040619	9999	9999	0	0	0
GHCND:USC00417388	RAINBOW TX US	197.5	32.26194	-97.70639	20040620	9999	9999	0	0	0

STATION	STATION_NAME	ELEVATION	LATITUDE	LONGITUDE	DATE	DAPR	MDPR	PRCP	SNOW	SNWD
GHCND:USC00417388	RAINBOW TX US	197.5	32.26194	-97.70639	20040621	9999	9999	0	0	0
GHCND:USC00417388	RAINBOW TX US	197.5	32.26194	-97.70639	20040622	9999	9999	0	0	0
GHCND:USC00417388	RAINBOW TX US	197.5	32.26194	-97.70639	20040623	9999	9999	0	0	0
GHCND:USC00417388	RAINBOW TX US	197.5	32.26194	-97.70639	20040624	9999	9999	0	0	0
GHCND:USC00417388	RAINBOW TX US	197.5	32.26194	-97.70639	20040625	9999	9999	0	0	0
GHCND:USC00417388	RAINBOW TX US	197.5	32.26194	-97.70639	20040626	9999	9999	102	0	0
GHCND:USC00417388	RAINBOW TX US	197.5	32.26194	-97.70639	20040627	9999	9999	71	0	0
GHCND:USC00417388	RAINBOW TX US	197.5	32.26194	-97.70639	20040628	9999	9999	3	0	0
GHCND:USC00417388	RAINBOW TX US	197.5	32.26194	-97.70639	20040629	9999	9999	180	0	0
GHCND:USC00417388	RAINBOW TX US	197.5	32.26194	-97.70639	20040630	9999	9999	269	0	0
GHCND:USC00417388	RAINBOW TX US	197.5	32.26194	-97.70639	20040701	9999	9999	36	0	0
GHCND:USC00417388	RAINBOW TX US	197.5	32.26194	-97.70639	20040702	9999	9999	0	0	0
GHCND:USC00417388	RAINBOW TX US	197.5	32.26194	-97.70639	20040703	9999	9999	0	0	0
GHCND:USC00417388	RAINBOW TX US	197.5	32.26194	-97.70639	20040704	9999	9999	0	0	0
GHCND:USC00417388	RAINBOW TX US	197.5	32.26194	-97.70639	20040705	9999	9999	0	0	0
GHCND:USC00417388	RAINBOW TX US	197.5	32.26194	-97.70639	20040706	9999	9999	0	0	0
GHCND:USC00417388	RAINBOW TX US	197.5	32.26194	-97.70639	20040707	9999	9999	0	0	0
GHCND:USC00417388	RAINBOW TX US	197.5	32.26194	-97.70639	20040708	9999	9999	0	0	0
GHCND:USC00417388	RAINBOW TX US	197.5	32.26194	-97.70639	20040709	9999	9999	0	0	0
GHCND:USC00417388	RAINBOW TX US	197.5	32.26194	-97.70639	20040710	9999	9999	0	0	0
GHCND:USC00417388	RAINBOW TX US	197.5	32.26194	-97.70639	20040711	9999	9999	0	0	0
GHCND:USC00417388	RAINBOW TX US	197.5	32.26194	-97.70639	20040712	9999	9999	0	0	0
GHCND:USC00417388	RAINBOW TX US	197.5	32.26194	-97.70639	20040713	9999	9999	0	0	0
GHCND:USC00417388	RAINBOW TX US	197.5	32.26194	-97.70639	20040714	9999	9999	0	0	0
GHCND:USC00417388	RAINBOW TX US	197.5	32.26194	-97.70639	20040715	9999	9999	0	0	0
GHCND:USC00417388	RAINBOW TX US	197.5	32.26194	-97.70639	20040716	9999	9999	0	0	0
GHCND:USC00417388	RAINBOW TX US	197.5	32.26194	-97.70639	20040717	9999	9999	0	0	0
GHCND:USC00417388	RAINBOW TX US	197.5	32.26194	-97.70639	20040718	9999	9999	0	0	0
GHCND:USC00417388	RAINBOW TX US	197.5	32.26194	-97.70639	20040719	9999	9999	0	0	0
GHCND:USC00417388	RAINBOW TX US	197.5	32.26194	-97.70639	20040720	9999	9999	0	0	0
GHCND:USC00417388	RAINBOW TX US	197.5	32.26194	-97.70639	20040721	9999	9999	0	0	0
GHCND:USC00417388	RAINBOW TX US	197.5	32.26194	-97.70639	20040722	9999	9999	0	0	0
GHCND:USC00417388	RAINBOW TX US	197.5	32.26194	-97.70639	20040723	9999	9999	0	0	0
GHCND:USC00417388	RAINBOW TX US	197.5	32.26194	-97.70639	20040724	9999	9999	0	0	0
GHCND:USC00417388	RAINBOW TX US	197.5	32.26194	-97.70639	20040725	9999	9999	0	0	0
GHCND:USC00417388	RAINBOW TX US	197.5	32.26194	-97.70639	20040726	9999	9999	0	0	0
GHCND:USC00417388	RAINBOW TX US	197.5	32.26194	-97.70639	20040727	9999	9999	0	0	0
GHCND:USC00417388	RAINBOW TX US	197.5	32.26194	-97.70639	20040728	9999	9999	18	0	0
GHCND:USC00417388	RAINBOW TX US	197.5	32.26194	-97.70639	20040729	9999	9999	307	0	0
GHCND:USC00417388	RAINBOW TX US	197.5	32.26194	-97.70639	20040730	9999	9999	107	0	0
GHCND:USC00417388	RAINBOW TX US	197.5	32.26194	-97.70639	20040731	9999	9999	5	0	0





STATION	STATION_NAME	ELEVATION	LATITUDE	LONGITUDE	DATE	DAPR	MDPR	PRCP	SNOW	SNWD
GHCND:USC00417388	RAINBOW TX US	197.5	32.26194	-97.70639	20040911	9999	9999	0	0	0
GHCND:USC00417388	RAINBOW TX US	197.5	32.26194	-97.70639	20040912	9999	9999	0	0	0
GHCND:USC00417388	RAINBOW TX US	197.5	32.26194	-97.70639	20040913	9999	9999	0	0	0
GHCND:USC00417388	RAINBOW TX US	197.5	32.26194	-97.70639	20040914	9999	9999	0	0	0
GHCND:USC00417388	RAINBOW TX US	197.5	32.26194	-97.70639	20040915	9999	9999	102	0	0
GHCND:USC00417388	RAINBOW TX US	197.5	32.26194	-97.70639	20040916	9999	9999	0	0	0
GHCND:USC00417388	RAINBOW TX US	197.5	32.26194	-97.70639	20040917	9999	9999	0	0	0
GHCND:USC00417388	RAINBOW TX US	197.5	32.26194	-97.70639	20040918	9999	9999	0	0	0
GHCND:USC00417388	RAINBOW TX US	197.5	32.26194	-97.70639	20040919	9999	9999	0	0	0
GHCND:USC00417388	RAINBOW TX US	197.5	32.26194	-97.70639	20040920	9999	9999	0	0	0
GHCND:USC00417388	RAINBOW TX US	197.5	32.26194	-97.70639	20040921	9999	9999	0	0	0
GHCND:USC00417388	RAINBOW TX US	197.5	32.26194	-97.70639	20040922	9999	9999	0	0	0
GHCND:USC00417388	RAINBOW TX US	197.5	32.26194	-97.70639	20040923	9999	9999	0	0	0
GHCND:USC00417388	RAINBOW TX US	197.5	32.26194	-97.70639	20040924	9999	9999	0	0	0
GHCND:USC00417388	RAINBOW TX US	197.5	32.26194	-97.70639	20040925	9999	9999	5	0	0
GHCND:USC00417388	RAINBOW TX US	197.5	32.26194	-97.70639	20040926	9999	9999	0	0	0
GHCND:USC00417388	RAINBOW TX US	197.5	32.26194	-97.70639	20040927	9999	9999	0	0	0
GHCND:USC00417388	RAINBOW TX US	197.5	32.26194	-97.70639	20040928	9999	9999	0	0	0
GHCND:USC00417388	RAINBOW TX US	197.5	32.26194	-97.70639	20040929	9999	9999	0	0	0
GHCND:USC00417388	RAINBOW TX US	197.5	32.26194	-97.70639	20040930	9999	9999	0	0	0
GHCND:USC00417388	RAINBOW TX US	197.5	32.26194	-97.70639	20041001	9999	9999	0	0	0
GHCND:USC00417388	RAINBOW TX US	197.5	32.26194	-97.70639	20041002	9999	9999	3	0	0
GHCND:USC00417388	RAINBOW TX US	197.5	32.26194	-97.70639	20041003	9999	9999	0	0	0
GHCND:USC00417388	RAINBOW TX US	197.5	32.26194	-97.70639	20041004	9999	9999	69	0	0
GHCND:USC00417388	RAINBOW TX US	197.5	32.26194	-97.70639	20041005	9999	9999	404	0	0
GHCND:USC00417388	RAINBOW TX US	197.5	32.26194	-97.70639	20041006	9999	9999	20	0	0
GHCND:USC00417388	RAINBOW TX US	197.5	32.26194	-97.70639	20041007	9999	9999	0	0	0
GHCND:USC00417388	RAINBOW TX US	197.5	32.26194	-97.70639	20041008	9999	9999	0	0	0
GHCND:USC00417388	RAINBOW TX US	197.5	32.26194	-97.70639	20041009	9999	9999	0	0	0
GHCND:USC00417388	RAINBOW TX US	197.5	32.26194	-97.70639	20041010	9999	9999	8	0	0
GHCND:USC00417388	RAINBOW TX US	197.5	32.26194	-97.70639	20041011	9999	9999	0	0	0
GHCND:USC00417388	RAINBOW TX US	197.5	32.26194	-97.70639	20041012	9999	9999	0	0	0
GHCND:USC00417388	RAINBOW TX US	197.5	32.26194	-97.70639	20041013	9999	9999	0	0	0
GHCND:USC00417388	RAINBOW TX US	197.5	32.26194	-97.70639	20041014	9999	9999	0	0	0
GHCND:USC00417388	RAINBOW TX US	197.5	32.26194	-97.70639	20041015	9999	9999	0	0	0
GHCND:USC00417388	RAINBOW TX US	197.5	32.26194	-97.70639	20041016	9999	9999	0	0	0
GHCND:USC00417388	RAINBOW TX US	197.5	32.26194	-97.70639	20041017	9999	9999	0	0	0
GHCND:USC00417388	RAINBOW TX US	197.5	32.26194	-97.70639	20041018	9999	9999	0	0	0
GHCND:USC00417388	RAINBOW TX US	197.5	32.26194	-97.70639	20041019	9999	9999	0	0	0
GHCND:USC00417388	RAINBOW TX US	197.5	32.26194	-97.70639	20041020	9999	9999	0	0	0
GHCND:USC00417388	RAINBOW TX US	197.5	32.26194	-97.70639	20041021	9999	9999	0	0	0

STATION	STATION_NAME	ELEVATION	LATITUDE	LONGITUDE	DATE	DAPR	MDPR	PRCP	SNOW	SNWD
GHCND:USC00417388	RAINBOW TX US	197.5	32.26194	-97.70639	20041022	9999	9999	0	0	0
GHCND:USC00417388	RAINBOW TX US	197.5	32.26194	-97.70639	20041023	9999	9999	140	0	0
GHCND:USC00417388	RAINBOW TX US	197.5	32.26194	-97.70639	20041024	9999	9999	0	0	0
GHCND:USC00417388	RAINBOW TX US	197.5	32.26194	-97.70639	20041025	9999	9999	61	0	0
GHCND:USC00417388	RAINBOW TX US	197.5	32.26194	-97.70639	20041026	9999	9999	89	0	0
GHCND:USC00417388	RAINBOW TX US	197.5	32.26194	-97.70639	20041027	9999	9999	5	0	0
GHCND:USC00417388	RAINBOW TX US	197.5	32.26194	-97.70639	20041028	9999	9999	3	0	0
GHCND:USC00417388	RAINBOW TX US	197.5	32.26194	-97.70639	20041029	9999	9999	5	0	0
GHCND:USC00417388	RAINBOW TX US	197.5	32.26194	-97.70639	20041030	9999	9999	0	0	0
GHCND:USC00417388	RAINBOW TX US	197.5	32.26194	-97.70639	20041031	9999	9999	0	0	0
GHCND:USC00417388	RAINBOW TX US	197.5	32.26194	-97.70639	20041101	9999	9999	282	0	0
GHCND:USC00417388	RAINBOW TX US	197.5	32.26194	-97.70639	20041102	9999	9999	10	0	0
GHCND:USC00417388	RAINBOW TX US	197.5	32.26194	-97.70639	20041103	9999	9999	76	0	0
GHCND:USC00417388	RAINBOW TX US	197.5	32.26194	-97.70639	20041104	9999	9999	3	0	0
GHCND:USC00417388	RAINBOW TX US	197.5	32.26194	-97.70639	20041105	9999	9999	0	0	0
GHCND:USC00417388	RAINBOW TX US	197.5	32.26194	-97.70639	20041106	9999	9999	0	0	0
GHCND:USC00417388	RAINBOW TX US	197.5	32.26194	-97.70639	20041107	9999	9999	0	0	0
GHCND:USC00417388	RAINBOW TX US	197.5	32.26194	-97.70639	20041108	9999	9999	0	0	0
GHCND:USC00417388	RAINBOW TX US	197.5	32.26194	-97.70639	20041109	9999	9999	0	0	0
GHCND:USC00417388	RAINBOW TX US	197.5	32.26194	-97.70639	20041110	9999	9999	0	0	0
GHCND:USC00417388	RAINBOW TX US	197.5	32.26194	-97.70639	20041111	9999	9999	0	0	0
GHCND:USC00417388	RAINBOW TX US	197.5	32.26194	-97.70639	20041112	9999	9999	0	0	0
GHCND:USC00417388	RAINBOW TX US	197.5	32.26194	-97.70639	20041113	9999	9999	0	0	0
GHCND:USC00417388	RAINBOW TX US	197.5	32.26194	-97.70639	20041114	9999	9999	51	0	0
GHCND:USC00417388	RAINBOW TX US	197.5	32.26194	-97.70639	20041115	9999	9999	193	0	0
GHCND:USC00417388	RAINBOW TX US	197.5	32.26194	-97.70639	20041116	9999	9999	56	0	0
GHCND:USC00417388	RAINBOW TX US	197.5	32.26194	-97.70639	20041117	9999	9999	528	0	0
GHCND:USC00417388	RAINBOW TX US	197.5	32.26194	-97.70639	20041118	9999	9999	234	0	0
GHCND:USC00417388	RAINBOW TX US	197.5	32.26194	-97.70639	20041119	9999	9999	0	0	0
GHCND:USC00417388	RAINBOW TX US	197.5	32.26194	-97.70639	20041120	9999	9999	0	0	0
GHCND:USC00417388	RAINBOW TX US	197.5	32.26194	-97.70639	20041121	9999	9999	3	0	0
GHCND:USC00417388	RAINBOW TX US	197.5	32.26194	-97.70639	20041122	9999	9999	394	0	0
GHCND:USC00417388	RAINBOW TX US	197.5	32.26194	-97.70639	20041123	9999	9999	76	0	0
GHCND:USC00417388	RAINBOW TX US	197.5	32.26194	-97.70639	20041124	9999	9999	74	0	0
GHCND:USC00417388	RAINBOW TX US	197.5	32.26194	-97.70639	20041125	9999	9999	0	0	0
GHCND:USC00417388	RAINBOW TX US	197.5	32.26194	-97.70639	20041126	9999	9999	0	0	0
GHCND:USC00417388	RAINBOW TX US	197.5	32.26194	-97.70639	20041127	9999	9999	0	0	0
GHCND:USC00417388	RAINBOW TX US	197.5	32.26194	-97.70639	20041128	9999	9999	0	0	0
GHCND:USC00417388	RAINBOW TX US	197.5	32.26194	-97.70639	20041129	9999	9999	13	0	0
GHCND:USC00417388	RAINBOW TX US	197.5	32.26194	-97.70639	20041130	9999	9999	104	0	0
GHCND:USC00417388	RAINBOW TX US	197.5	32.26194	-97.70639	20041201	9999	9999	0	0	0

STATION	STATION_NAME	ELEVATION	LATITUDE	LONGITUDE	DATE	DAPR	MDPR	PRCP	SNOW	SNWD
GHCND:USC00417388	RAINBOW TX US	197.5	32.26194	-97.70639	20041202	9999	9999	0	0	0
GHCND:USC00417388	RAINBOW TX US	197.5	32.26194	-97.70639	20041203	9999	9999	0	0	0
GHCND:USC00417388	RAINBOW TX US	197.5	32.26194	-97.70639	20041204	9999	9999	0	0	0
GHCND:USC00417388	RAINBOW TX US	197.5	32.26194	-97.70639	20041205	9999	9999	3	0	0
GHCND:USC00417388	RAINBOW TX US	197.5	32.26194	-97.70639	20041206	9999	9999	0	0	0
GHCND:USC00417388	RAINBOW TX US	197.5	32.26194	-97.70639	20041207	9999	9999	56	0	0
GHCND:USC00417388	RAINBOW TX US	197.5	32.26194	-97.70639	20041208	9999	9999	0	0	0
GHCND:USC00417388	RAINBOW TX US	197.5	32.26194	-97.70639	20041209	9999	9999	0	0	0
GHCND:USC00417388	RAINBOW TX US	197.5	32.26194	-97.70639	20041210	9999	9999	0	0	0
GHCND:USC00417388	RAINBOW TX US	197.5	32.26194	-97.70639	20041211	9999	9999	0	0	0
GHCND:USC00417388	RAINBOW TX US	197.5	32.26194	-97.70639	20041212	9999	9999	0	0	0
GHCND:USC00417388	RAINBOW TX US	197.5	32.26194	-97.70639	20041213	9999	9999	0	0	0
GHCND:USC00417388	RAINBOW TX US	197.5	32.26194	-97.70639	20041214	9999	9999	0	0	0
GHCND:USC00417388	RAINBOW TX US	197.5	32.26194	-97.70639	20041215	9999	9999	0	0	0
GHCND:USC00417388	RAINBOW TX US	197.5	32.26194	-97.70639	20041216	9999	9999	0	0	0
GHCND:USC00417388	RAINBOW TX US	197.5	32.26194	-97.70639	20041217	9999	9999	0	0	0
GHCND:USC00417388	RAINBOW TX US	197.5	32.26194	-97.70639	20041218	9999	9999	0	0	0
GHCND:USC00417388	RAINBOW TX US	197.5	32.26194	-97.70639	20041219	9999	9999	0	0	0
GHCND:USC00417388	RAINBOW TX US	197.5	32.26194	-97.70639	20041220	9999	9999	0	0	0
GHCND:USC00417388	RAINBOW TX US	197.5	32.26194	-97.70639	20041221	9999	9999	0	0	0
GHCND:USC00417388	RAINBOW TX US	197.5	32.26194	-97.70639	20041222	9999	9999	43	0	0
GHCND:USC00417388	RAINBOW TX US	197.5	32.26194	-97.70639	20041223	9999	9999	20	0	0
GHCND:USC00417388	RAINBOW TX US	197.5	32.26194	-97.70639	20041224	9999	9999	0	0	0
GHCND:USC00417388	RAINBOW TX US	197.5	32.26194	-97.70639	20041225	9999	9999	0	0	0
GHCND:USC00417388	RAINBOW TX US	197.5	32.26194	-97.70639	20041226	9999	9999	0	0	0
GHCND:USC00417388	RAINBOW TX US	197.5	32.26194	-97.70639	20041227	9999	9999	0	0	0
GHCND:USC00417388	RAINBOW TX US	197.5	32.26194	-97.70639	20041228	9999	9999	0	0	0
GHCND:USC00417388	RAINBOW TX US	197.5	32.26194	-97.70639	20041229	9999	9999	0	0	0
GHCND:USC00417388	RAINBOW TX US	197.5	32.26194	-97.70639	20041230	9999	9999	0	0	0
GHCND:USC00417388	RAINBOW TX US	197.5	32.26194	-97.70639	20041231	9999	9999	0	0	0
GHCND:USC00417388	RAINBOW TX US	197.5	32.26194	-97.70639	20050101	9999	9999	0	0	0
GHCND:USC00417388	RAINBOW TX US	197.5	32.26194	-97.70639	20050102	9999	9999	5	0	0
GHCND:USC00417388	RAINBOW TX US	197.5	32.26194	-97.70639	20050103	9999	9999	81	0	0
GHCND:USC00417388	RAINBOW TX US	197.5	32.26194	-97.70639	20050104	9999	9999	8	0	0
GHCND:USC00417388	RAINBOW TX US	197.5	32.26194	-97.70639	20050105	9999	9999	15	0	0
GHCND:USC00417388	RAINBOW TX US	197.5	32.26194	-97.70639	20050106	9999	9999	51	0	0
GHCND:USC00417388	RAINBOW TX US	197.5	32.26194	-97.70639	20050107	9999	9999	3	0	0
GHCND:USC00417388	RAINBOW TX US	197.5	32.26194	-97.70639	20050108	9999	9999	0	0	0
GHCND:USC00417388	RAINBOW TX US	197.5	32.26194	-97.70639	20050109	9999	9999	0	0	0
GHCND:USC00417388	RAINBOW TX US	197.5	32.26194	-97.70639	20050110	9999	9999	0	0	0
GHCND:USC00417388	RAINBOW TX US	197.5	32.26194	-97.70639	20050111	9999	9999	0	0	0

STATION	STATION_NAME	ELEVATION	LATITUDE	LONGITUDE	DATE	DAPR	MDPR	PRCP	SNOW	SNWD
GHCND:USC00417388	RAINBOW TX US	197.5	32.26194	-97.70639	20050112	9999	9999	0	0	0
GHCND:USC00417388	RAINBOW TX US	197.5	32.26194	-97.70639	20050113	9999	9999	0	0	0
GHCND:USC00417388	RAINBOW TX US	197.5	32.26194	-97.70639	20050114	9999	9999	0	0	0
GHCND:USC00417388	RAINBOW TX US	197.5	32.26194	-97.70639	20050115	9999	9999	0	0	0
GHCND:USC00417388	RAINBOW TX US	197.5	32.26194	-97.70639	20050116	9999	9999	0	0	0
GHCND:USC00417388	RAINBOW TX US	197.5	32.26194	-97.70639	20050117	9999	9999	0	0	0
GHCND:USC00417388	RAINBOW TX US	197.5	32.26194	-97.70639	20050118	9999	9999	0	0	0
GHCND:USC00417388	RAINBOW TX US	197.5	32.26194	-97.70639	20050119	9999	9999	0	0	0
GHCND:USC00417388	RAINBOW TX US	197.5	32.26194	-97.70639	20050120	9999	9999	0	0	0
GHCND:USC00417388	RAINBOW TX US	197.5	32.26194	-97.70639	20050121	9999	9999	0	0	0
GHCND:USC00417388	RAINBOW TX US	197.5	32.26194	-97.70639	20050122	9999	9999	0	0	0
GHCND:USC00417388	RAINBOW TX US	197.5	32.26194	-97.70639	20050123	9999	9999	0	0	0
GHCND:USC00417388	RAINBOW TX US	197.5	32.26194	-97.70639	20050124	9999	9999	0	0	0
GHCND:USC00417388	RAINBOW TX US	197.5	32.26194	-97.70639	20050125	9999	9999	0	0	0
GHCND:USC00417388	RAINBOW TX US	197.5	32.26194	-97.70639	20050126	9999	9999	0	0	0
GHCND:USC00417388	RAINBOW TX US	197.5	32.26194	-97.70639	20050127	9999	9999	5	0	0
GHCND:USC00417388	RAINBOW TX US	197.5	32.26194	-97.70639	20050128	9999	9999	206	0	0
GHCND:USC00417388	RAINBOW TX US	197.5	32.26194	-97.70639	20050129	9999	9999	3	0	0
GHCND:USC00417388	RAINBOW TX US	197.5	32.26194	-97.70639	20050130	9999	9999	0	0	0
GHCND:USC00417388	RAINBOW TX US	197.5	32.26194	-97.70639	20050131	9999	9999	84	0	0
GHCND:USC00417388	RAINBOW TX US	197.5	32.26194	-97.70639	20050201	9999	9999	5	0	0
GHCND:USC00417388	RAINBOW TX US	197.5	32.26194	-97.70639	20050202	9999	9999	89	0	0
GHCND:USC00417388	RAINBOW TX US	197.5	32.26194	-97.70639	20050203	9999	9999	0	0	0
GHCND:USC00417388	RAINBOW TX US	197.5	32.26194	-97.70639	20050204	9999	9999	0	0	0
GHCND:USC00417388	RAINBOW TX US	197.5	32.26194	-97.70639	20050205	9999	9999	0	0	0
GHCND:USC00417388	RAINBOW TX US	197.5	32.26194	-97.70639	20050206	9999	9999	10	0	0
GHCND:USC00417388	RAINBOW TX US	197.5	32.26194	-97.70639	20050207	9999	9999	5	0	0
GHCND:USC00417388	RAINBOW TX US	197.5	32.26194	-97.70639	20050208	9999	9999	0	0	0
GHCND:USC00417388	RAINBOW TX US	197.5	32.26194	-97.70639	20050209	9999	9999	0	0	0
GHCND:USC00417388	RAINBOW TX US	197.5	32.26194	-97.70639	20050210	9999	9999	0	0	0
GHCND:USC00417388	RAINBOW TX US	197.5	32.26194	-97.70639	20050211	9999	9999	0	0	0
GHCND:USC00417388	RAINBOW TX US	197.5	32.26194	-97.70639	20050212	9999	9999	0	0	0
GHCND:USC00417388	RAINBOW TX US	197.5	32.26194	-97.70639	20050213	9999	9999	51	0	0
GHCND:USC00417388	RAINBOW TX US	197.5	32.26194	-97.70639	20050214	9999	9999	0	0	0
GHCND:USC00417388	RAINBOW TX US	197.5	32.26194	-97.70639	20050215	9999	9999	0	0	0
GHCND:USC00417388	RAINBOW TX US	197.5	32.26194	-97.70639	20050216	9999	9999	0	0	0
GHCND:USC00417388	RAINBOW TX US	197.5	32.26194	-97.70639	20050217	9999	9999	0	0	0
GHCND:USC00417388	RAINBOW TX US	197.5	32.26194	-97.70639	20050218	9999	9999	0	0	0
GHCND:USC00417388	RAINBOW TX US	197.5	32.26194	-97.70639	20050219	9999	9999	0	0	0
GHCND:USC00417388	RAINBOW TX US	197.5	32.26194	-97.70639	20050220	9999	9999	0	0	0
GHCND:USC00417388	RAINBOW TX US	197.5	32.26194	-97.70639	20050221	9999	9999	0	0	0

STATION	STATION_NAME	ELEVATION	LATITUDE	LONGITUDE	DATE	DAPR	MDPR	PRCP	SNOW	SNWD
GHCND:USC00417388	RAINBOW TX US	197.5	32.26194	-97.70639	20050222	9999	9999	0	0	0
GHCND:USC00417388	RAINBOW TX US	197.5	32.26194	-97.70639	20050223	9999	9999	211	0	0
GHCND:USC00417388	RAINBOW TX US	197.5	32.26194	-97.70639	20050224	9999	9999	81	0	0
GHCND:USC00417388	RAINBOW TX US	197.5	32.26194	-97.70639	20050225	9999	9999	0	0	0
GHCND:USC00417388	RAINBOW TX US	197.5	32.26194	-97.70639	20050226	9999	9999	0	0	0
GHCND:USC00417388	RAINBOW TX US	197.5	32.26194	-97.70639	20050227	9999	9999	198	0	0
GHCND:USC00417388	RAINBOW TX US	197.5	32.26194	-97.70639	20050228	9999	9999	0	0	0
GHCND:USC00417388	RAINBOW TX US	197.5	32.26194	-97.70639	20050301	9999	9999	0	0	0
GHCND:USC00417388	RAINBOW TX US	197.5	32.26194	-97.70639	20050302	9999	9999	86	0	0
GHCND:USC00417388	RAINBOW TX US	197.5	32.26194	-97.70639	20050303	9999	9999	0	0	0
GHCND:USC00417388	RAINBOW TX US	197.5	32.26194	-97.70639	20050304	9999	9999	25	0	0
GHCND:USC00417388	RAINBOW TX US	197.5	32.26194	-97.70639	20050305	9999	9999	0	0	0
GHCND:USC00417388	RAINBOW TX US	197.5	32.26194	-97.70639	20050306	9999	9999	8	0	0
GHCND:USC00417388	RAINBOW TX US	197.5	32.26194	-97.70639	20050307	9999	9999	5	0	0
GHCND:USC00417388	RAINBOW TX US	197.5	32.26194	-97.70639	20050308	9999	9999	0	0	0
GHCND:USC00417388	RAINBOW TX US	197.5	32.26194	-97.70639	20050309	9999	9999	0	0	0
GHCND:USC00417388	RAINBOW TX US	197.5	32.26194	-97.70639	20050310	9999	9999	0	0	0
GHCND:USC00417388	RAINBOW TX US	197.5	32.26194	-97.70639	20050311	9999	9999	0	0	0
GHCND:USC00417388	RAINBOW TX US	197.5	32.26194	-97.70639	20050312	9999	9999	0	0	0
GHCND:USC00417388	RAINBOW TX US	197.5	32.26194	-97.70639	20050313	9999	9999	0	0	0
GHCND:USC00417388	RAINBOW TX US	197.5	32.26194	-97.70639	20050314	9999	9999	0	0	0
GHCND:USC00417388	RAINBOW TX US	197.5	32.26194	-97.70639	20050315	9999	9999	0	0	0
GHCND:USC00417388	RAINBOW TX US	197.5	32.26194	-97.70639	20050316	9999	9999	0	0	0
GHCND:USC00417388	RAINBOW TX US	197.5	32.26194	-97.70639	20050317	9999	9999	0	0	0
GHCND:USC00417388	RAINBOW TX US	197.5	32.26194	-97.70639	20050318	9999	9999	0	0	0
GHCND:USC00417388	RAINBOW TX US	197.5	32.26194	-97.70639	20050319	9999	9999	0	0	0
GHCND:USC00417388	RAINBOW TX US	197.5	32.26194	-97.70639	20050320	9999	9999	0	0	0
GHCND:USC00417388	RAINBOW TX US	197.5	32.26194	-97.70639	20050321	9999	9999	53	0	0
GHCND:USC00417388	RAINBOW TX US	197.5	32.26194	-97.70639	20050322	9999	9999	23	0	0
GHCND:USC00417388	RAINBOW TX US	197.5	32.26194	-97.70639	20050323	9999	9999	0	0	0
GHCND:USC00417388	RAINBOW TX US	197.5	32.26194	-97.70639	20050324	9999	9999	0	0	0
GHCND:USC00417388	RAINBOW TX US	197.5	32.26194	-97.70639	20050325	9999	9999	0	0	0
GHCND:USC00417388	RAINBOW TX US	197.5	32.26194	-97.70639	20050326	9999	9999	102	0	0
GHCND:USC00417388	RAINBOW TX US	197.5	32.26194	-97.70639	20050327	9999	9999	175	0	0
GHCND:USC00417388	RAINBOW TX US	197.5	32.26194	-97.70639	20050328	9999	9999	13	0	0
GHCND:USC00417388	RAINBOW TX US	197.5	32.26194	-97.70639	20050329	9999	9999	0	0	0
GHCND:USC00417388	RAINBOW TX US	197.5	32.26194	-97.70639	20050330	9999	9999	0	0	0
GHCND:USC00417388	RAINBOW TX US	197.5	32.26194	-97.70639	20050331	9999	9999	0	0	0
GHCND:USC00417388	RAINBOW TX US	197.5	32.26194	-97.70639	20050401	9999	9999	0	0	0
GHCND:USC00417388	RAINBOW TX US	197.5	32.26194	-97.70639	20050402	9999	9999	0	0	0
GHCND:USC00417388	RAINBOW TX US	197.5	32.26194	-97.70639	20050403	9999	9999	0	0	0

STATION	STATION_NAME	ELEVATION	LATITUDE	LONGITUDE	DATE	DAPR	MDPR	PRCP	SNOW	SNWD
GHCND:USC00417388	RAINBOW TX US	197.5	32.26194	-97.70639	20050404	9999	9999	0	0	0
GHCND:USC00417388	RAINBOW TX US	197.5	32.26194	-97.70639	20050405	9999	9999	0	0	0
GHCND:USC00417388	RAINBOW TX US	197.5	32.26194	-97.70639	20050406	9999	9999	0	0	0
GHCND:USC00417388	RAINBOW TX US	197.5	32.26194	-97.70639	20050407	9999	9999	0	0	0
GHCND:USC00417388	RAINBOW TX US	197.5	32.26194	-97.70639	20050408	9999	9999	0	0	0
GHCND:USC00417388	RAINBOW TX US	197.5	32.26194	-97.70639	20050409	9999	9999	0	0	0
GHCND:USC00417388	RAINBOW TX US	197.5	32.26194	-97.70639	20050410	9999	9999	0	0	0
GHCND:USC00417388	RAINBOW TX US	197.5	32.26194	-97.70639	20050411	9999	9999	3	0	0
GHCND:USC00417388	RAINBOW TX US	197.5	32.26194	-97.70639	20050412	9999	9999	0	0	0
GHCND:USC00417388	RAINBOW TX US	197.5	32.26194	-97.70639	20050413	9999	9999	0	0	0
GHCND:USC00417388	RAINBOW TX US	197.5	32.26194	-97.70639	20050414	9999	9999	0	0	0
GHCND:USC00417388	RAINBOW TX US	197.5	32.26194	-97.70639	20050415	9999	9999	0	0	0
GHCND:USC00417388	RAINBOW TX US	197.5	32.26194	-97.70639	20050416	9999	9999	0	0	0
GHCND:USC00417388	RAINBOW TX US	197.5	32.26194	-97.70639	20050417	9999	9999	0	0	0
GHCND:USC00417388	RAINBOW TX US	197.5	32.26194	-97.70639	20050418	9999	9999	0	0	0
GHCND:USC00417388	RAINBOW TX US	197.5	32.26194	-97.70639	20050419	9999	9999	0	0	0
GHCND:USC00417388	RAINBOW TX US	197.5	32.26194	-97.70639	20050420	9999	9999	0	0	0
GHCND:USC00417388	RAINBOW TX US	197.5	32.26194	-97.70639	20050421	9999	9999	0	0	0
GHCND:USC00417388	RAINBOW TX US	197.5	32.26194	-97.70639	20050422	9999	9999	0	0	0
GHCND:USC00417388	RAINBOW TX US	197.5	32.26194	-97.70639	20050423	9999	9999	0	0	0
GHCND:USC00417388	RAINBOW TX US	197.5	32.26194	-97.70639	20050424	9999	9999	0	0	0
GHCND:USC00417388	RAINBOW TX US	197.5	32.26194	-97.70639	20050425	9999	9999	5	0	0
GHCND:USC00417388	RAINBOW TX US	197.5	32.26194	-97.70639	20050426	9999	9999	0	0	0
GHCND:USC00417388	RAINBOW TX US	197.5	32.26194	-97.70639	20050427	9999	9999	0	0	0
GHCND:USC00417388	RAINBOW TX US	197.5	32.26194	-97.70639	20050428	9999	9999	0	0	0
GHCND:USC00417388	RAINBOW TX US	197.5	32.26194	-97.70639	20050429	9999	9999	0	0	0
GHCND:USC00417388	RAINBOW TX US	197.5	32.26194	-97.70639	20050430	9999	9999	13	0	0
GHCND:USC00417388	RAINBOW TX US	197.5	32.26194	-97.70639	20050501	9999	9999	0	0	0
GHCND:USC00417388	RAINBOW TX US	197.5	32.26194	-97.70639	20050502	9999	9999	0	0	0
GHCND:USC00417388	RAINBOW TX US	197.5	32.26194	-97.70639	20050503	9999	9999	0	0	0
GHCND:USC00417388	RAINBOW TX US	197.5	32.26194	-97.70639	20050504	9999	9999	104	0	0
GHCND:USC00417388	RAINBOW TX US	197.5	32.26194	-97.70639	20050505	9999	9999	160	0	0
GHCND:USC00417388	RAINBOW TX US	197.5	32.26194	-97.70639	20050506	9999	9999	0	0	0
GHCND:USC00417388	RAINBOW TX US	197.5	32.26194	-97.70639	20050507	9999	9999	0	0	0
GHCND:USC00417388	RAINBOW TX US	197.5	32.26194	-97.70639	20050508	9999	9999	18	0	0
GHCND:USC00417388	RAINBOW TX US	197.5	32.26194	-97.70639	20050509	9999	9999	33	0	0
GHCND:USC00417388	RAINBOW TX US	197.5	32.26194	-97.70639	20050510	9999	9999	0	0	0
GHCND:USC00417388	RAINBOW TX US	197.5	32.26194	-97.70639	20050511	9999	9999	0	0	0
GHCND:USC00417388	RAINBOW TX US	197.5	32.26194	-97.70639	20050512	9999	9999	0	0	0
GHCND:USC00417388	RAINBOW TX US	197.5	32.26194	-97.70639	20050513	9999	9999	0	0	0
GHCND:USC00417388	RAINBOW TX US	197.5	32.26194	-97.70639	20050514	9999	9999	112	0	0

STATION	STATION_NAME	ELEVATION	LATITUDE	LONGITUDE	DATE	DAPR	MDPR	PRCP	SNOW	SNWD
GHCND:USC00417388	RAINBOW TX US	197.5	32.26194	-97.70639	20050515	9999	9999	0	0	0
GHCND:USC00417388	RAINBOW TX US	197.5	32.26194	-97.70639	20050516	9999	9999	0	0	0
GHCND:USC00417388	RAINBOW TX US	197.5	32.26194	-97.70639	20050517	9999	9999	0	0	0
GHCND:USC00417388	RAINBOW TX US	197.5	32.26194	-97.70639	20050518	9999	9999	0	0	0
GHCND:USC00417388	RAINBOW TX US	197.5	32.26194	-97.70639	20050519	9999	9999	0	0	0
GHCND:USC00417388	RAINBOW TX US	197.5	32.26194	-97.70639	20050520	9999	9999	0	0	0
GHCND:USC00417388	RAINBOW TX US	197.5	32.26194	-97.70639	20050521	9999	9999	0	0	0
GHCND:USC00417388	RAINBOW TX US	197.5	32.26194	-97.70639	20050522	9999	9999	0	0	0
GHCND:USC00417388	RAINBOW TX US	197.5	32.26194	-97.70639	20050523	9999	9999	0	0	0
GHCND:USC00417388	RAINBOW TX US	197.5	32.26194	-97.70639	20050524	9999	9999	0	0	0
GHCND:USC00417388	RAINBOW TX US	197.5	32.26194	-97.70639	20050525	9999	9999	0	0	0
GHCND:USC00417388	RAINBOW TX US	197.5	32.26194	-97.70639	20050526	9999	9999	0	0	0
GHCND:USC00417388	RAINBOW TX US	197.5	32.26194	-97.70639	20050527	9999	9999	0	0	0
GHCND:USC00417388	RAINBOW TX US	197.5	32.26194	-97.70639	20050528	9999	9999	5	0	0
GHCND:USC00417388	RAINBOW TX US	197.5	32.26194	-97.70639	20050529	9999	9999	229	0	0
GHCND:USC00417388	RAINBOW TX US	197.5	32.26194	-97.70639	20050530	9999	9999	8	0	0
GHCND:USC00417388	RAINBOW TX US	197.5	32.26194	-97.70639	20050531	9999	9999	0	0	0
GHCND:USC00417388	RAINBOW TX US	197.5	32.26194	-97.70639	20050601	9999	9999	180	0	0
GHCND:USC00417388	RAINBOW TX US	197.5	32.26194	-97.70639	20050602	9999	9999	3	0	0
GHCND:USC00417388	RAINBOW TX US	197.5	32.26194	-97.70639	20050603	9999	9999	0	0	0
GHCND:USC00417388	RAINBOW TX US	197.5	32.26194	-97.70639	20050604	9999	9999	48	0	0
GHCND:USC00417388	RAINBOW TX US	197.5	32.26194	-97.70639	20050605	9999	9999	0	0	0
GHCND:USC00417388	RAINBOW TX US	197.5	32.26194	-97.70639	20050606	9999	9999	0	0	0
GHCND:USC00417388	RAINBOW TX US	197.5	32.26194	-97.70639	20050607	9999	9999	0	0	0
GHCND:USC00417388	RAINBOW TX US	197.5	32.26194	-97.70639	20050608	9999	9999	0	0	0
GHCND:USC00417388	RAINBOW TX US	197.5	32.26194	-97.70639	20050609	9999	9999	0	0	0
GHCND:USC00417388	RAINBOW TX US	197.5	32.26194	-97.70639	20050610	9999	9999	0	0	0
GHCND:USC00417388	RAINBOW TX US	197.5	32.26194	-97.70639	20050611	9999	9999	0	0	0
GHCND:USC00417388	RAINBOW TX US	197.5	32.26194	-97.70639	20050612	9999	9999	0	0	0
GHCND:USC00417388	RAINBOW TX US	197.5	32.26194	-97.70639	20050613	9999	9999	0	0	0
GHCND:USC00417388	RAINBOW TX US	197.5	32.26194	-97.70639	20050614	9999	9999	18	0	0
GHCND:USC00417388	RAINBOW TX US	197.5	32.26194	-97.70639	20050615	9999	9999	0	0	0
GHCND:USC00417388	RAINBOW TX US	197.5	32.26194	-97.70639	20050616	9999	9999	0	0	0
GHCND:USC00417388	RAINBOW TX US	197.5	32.26194	-97.70639	20050617	9999	9999	0	0	0
GHCND:USC00417388	RAINBOW TX US	197.5	32.26194	-97.70639	20050618	9999	9999	0	0	0
GHCND:USC00417388	RAINBOW TX US	197.5	32.26194	-97.70639	20050619	9999	9999	0	0	0
GHCND:USC00417388	RAINBOW TX US	197.5	32.26194	-97.70639	20050620	9999	9999	0	0	0
GHCND:USC00417388	RAINBOW TX US	197.5	32.26194	-97.70639	20050621	9999	9999	0	0	0
GHCND:USC00417388	RAINBOW TX US	197.5	32.26194	-97.70639	20050622	9999	9999	0	0	0
GHCND:USC00417388	RAINBOW TX US	197.5	32.26194	-97.70639	20050623	9999	9999	0	0	0
GHCND:USC00417388	RAINBOW TX US	197.5	32.26194	-97.70639	20050624	9999	9999	0	0	0





STATION	STATION_NAME	ELEVATION	LATITUDE	LONGITUDE	DATE	DAPR	MDPR	PRCP	SNOW	SNWD
GHCND:USC00417388	RAINBOW TX US	197.5	32.26194	-97.70639	20050805	9999	9999	8	0	0
GHCND:USC00417388	RAINBOW TX US	197.5	32.26194	-97.70639	20050806	9999	9999	0	0	0
GHCND:USC00417388	RAINBOW TX US	197.5	32.26194	-97.70639	20050807	9999	9999	0	0	0
GHCND:USC00417388	RAINBOW TX US	197.5	32.26194	-97.70639	20050808	9999	9999	0	0	0
GHCND:USC00417388	RAINBOW TX US	197.5	32.26194	-97.70639	20050809	9999	9999	452	0	0
GHCND:USC00417388	RAINBOW TX US	197.5	32.26194	-97.70639	20050810	9999	9999	3	0	0
GHCND:USC00417388	RAINBOW TX US	197.5	32.26194	-97.70639	20050811	9999	9999	0	0	0
GHCND:USC00417388	RAINBOW TX US	197.5	32.26194	-97.70639	20050812	9999	9999	0	0	0
GHCND:USC00417388	RAINBOW TX US	197.5	32.26194	-97.70639	20050813	9999	9999	0	0	0
GHCND:USC00417388	RAINBOW TX US	197.5	32.26194	-97.70639	20050814	9999	9999	0	0	0
GHCND:USC00417388	RAINBOW TX US	197.5	32.26194	-97.70639	20050815	9999	9999	5	0	0
GHCND:USC00417388	RAINBOW TX US	197.5	32.26194	-97.70639	20050816	9999	9999	20	0	0
GHCND:USC00417388	RAINBOW TX US	197.5	32.26194	-97.70639	20050817	9999	9999	0	0	0
GHCND:USC00417388	RAINBOW TX US	197.5	32.26194	-97.70639	20050818	9999	9999	0	0	0
GHCND:USC00417388	RAINBOW TX US	197.5	32.26194	-97.70639	20050819	9999	9999	0	0	0
GHCND:USC00417388	RAINBOW TX US	197.5	32.26194	-97.70639	20050820	9999	9999	0	0	0
GHCND:USC00417388	RAINBOW TX US	197.5	32.26194	-97.70639	20050821	9999	9999	0	0	0
GHCND:USC00417388	RAINBOW TX US	197.5	32.26194	-97.70639	20050822	9999	9999	0	0	0
GHCND:USC00417388	RAINBOW TX US	197.5	32.26194	-97.70639	20050823	9999	9999	0	0	0
GHCND:USC00417388	RAINBOW TX US	197.5	32.26194	-97.70639	20050824	9999	9999	0	0	0
GHCND:USC00417388	RAINBOW TX US	197.5	32.26194	-97.70639	20050825	9999	9999	0	0	0
GHCND:USC00417388	RAINBOW TX US	197.5	32.26194	-97.70639	20050826	9999	9999	0	0	0
GHCND:USC00417388	RAINBOW TX US	197.5	32.26194	-97.70639	20050827	9999	9999	0	0	0
GHCND:USC00417388	RAINBOW TX US	197.5	32.26194	-97.70639	20050828	9999	9999	0	0	0
GHCND:USC00417388	RAINBOW TX US	197.5	32.26194	-97.70639	20050829	9999	9999	3	0	0
GHCND:USC00417388	RAINBOW TX US	197.5	32.26194	-97.70639	20050830	9999	9999	0	0	0
GHCND:USC00417388	RAINBOW TX US	197.5	32.26194	-97.70639	20050831	9999	9999	0	0	0
GHCND:USC00417388	RAINBOW TX US	197.5	32.26194	-97.70639	20050901	9999	9999	0	0	0
GHCND:USC00417388	RAINBOW TX US	197.5	32.26194	-97.70639	20050902	9999	9999	0	0	0
GHCND:USC00417388	RAINBOW TX US	197.5	32.26194	-97.70639	20050903	9999	9999	0	0	0
GHCND:USC00417388	RAINBOW TX US	197.5	32.26194	-97.70639	20050904	9999	9999	0	0	0
GHCND:USC00417388	RAINBOW TX US	197.5	32.26194	-97.70639	20050905	9999	9999	0	0	0
GHCND:USC00417388	RAINBOW TX US	197.5	32.26194	-97.70639	20050906	9999	9999	0	0	0
GHCND:USC00417388	RAINBOW TX US	197.5	32.26194	-97.70639	20050907	9999	9999	0	0	0
GHCND:USC00417388	RAINBOW TX US	197.5	32.26194	-97.70639	20050908	9999	9999	0	0	0
GHCND:USC00417388	RAINBOW TX US	197.5	32.26194	-97.70639	20050909	9999	9999	0	0	0
GHCND:USC00417388	RAINBOW TX US	197.5	32.26194	-97.70639	20050910	9999	9999	0	0	0
GHCND:USC00417388	RAINBOW TX US	197.5	32.26194	-97.70639	20050911	9999	9999	0	0	0
GHCND:USC00417388	RAINBOW TX US	197.5	32.26194	-97.70639	20050912	9999	9999	0	0	0
GHCND:USC00417388	RAINBOW TX US	197.5	32.26194	-97.70639	20050913	9999	9999	0	0	0
GHCND:USC00417388	RAINBOW TX US	197.5	32.26194	-97.70639	20050914	9999	9999	0	0	0

STATION	STATION_NAME	ELEVATION	LATITUDE	LONGITUDE	DATE	DAPR	MDPR	PRCP	SNOW	SNWD
GHCND:USC00417388	RAINBOW TX US	197.5	32.26194	-97.70639	20050915	9999	9999	0	0	0
GHCND:USC00417388	RAINBOW TX US	197.5	32.26194	-97.70639	20050916	9999	9999	439	0	0
GHCND:USC00417388	RAINBOW TX US	197.5	32.26194	-97.70639	20050917	9999	9999	13	0	0
GHCND:USC00417388	RAINBOW TX US	197.5	32.26194	-97.70639	20050918	9999	9999	0	0	0
GHCND:USC00417388	RAINBOW TX US	197.5	32.26194	-97.70639	20050919	9999	9999	0	0	0
GHCND:USC00417388	RAINBOW TX US	197.5	32.26194	-97.70639	20050920	9999	9999	0	0	0
GHCND:USC00417388	RAINBOW TX US	197.5	32.26194	-97.70639	20050921	9999	9999	0	0	0
GHCND:USC00417388	RAINBOW TX US	197.5	32.26194	-97.70639	20050922	9999	9999	0	0	0
GHCND:USC00417388	RAINBOW TX US	197.5	32.26194	-97.70639	20050923	9999	9999	0	0	0
GHCND:USC00417388	RAINBOW TX US	197.5	32.26194	-97.70639	20050924	9999	9999	0	0	0
GHCND:USC00417388	RAINBOW TX US	197.5	32.26194	-97.70639	20050925	9999	9999	0	0	0
GHCND:USC00417388	RAINBOW TX US	197.5	32.26194	-97.70639	20050926	9999	9999	0	0	0
GHCND:USC00417388	RAINBOW TX US	197.5	32.26194	-97.70639	20050927	9999	9999	0	0	0
GHCND:USC00417388	RAINBOW TX US	197.5	32.26194	-97.70639	20050928	9999	9999	0	0	0
GHCND:USC00417388	RAINBOW TX US	197.5	32.26194	-97.70639	20050929	9999	9999	0	0	0
GHCND:USC00417388	RAINBOW TX US	197.5	32.26194	-97.70639	20050930	9999	9999	0	0	0
GHCND:USC00417388	RAINBOW TX US	197.5	32.26194	-97.70639	20051001	9999	9999	0	0	0
GHCND:USC00417388	RAINBOW TX US	197.5	32.26194	-97.70639	20051002	9999	9999	0	0	0
GHCND:USC00417388	RAINBOW TX US	197.5	32.26194	-97.70639	20051003	9999	9999	0	0	0
GHCND:USC00417388	RAINBOW TX US	197.5	32.26194	-97.70639	20051004	9999	9999	0	0	0
GHCND:USC00417388	RAINBOW TX US	197.5	32.26194	-97.70639	20051005	9999	9999	0	0	0
GHCND:USC00417388	RAINBOW TX US	197.5	32.26194	-97.70639	20051006	9999	9999	0	0	0
GHCND:USC00417388	RAINBOW TX US	197.5	32.26194	-97.70639	20051007	9999	9999	28	0	0
GHCND:USC00417388	RAINBOW TX US	197.5	32.26194	-97.70639	20051008	9999	9999	23	0	0
GHCND:USC00417388	RAINBOW TX US	197.5	32.26194	-97.70639	20051009	9999	9999	0	0	0
GHCND:USC00417388	RAINBOW TX US	197.5	32.26194	-97.70639	20051010	9999	9999	33	0	0
GHCND:USC00417388	RAINBOW TX US	197.5	32.26194	-97.70639	20051011	9999	9999	3	0	0
GHCND:USC00417388	RAINBOW TX US	197.5	32.26194	-97.70639	20051012	9999	9999	8	0	0
GHCND:USC00417388	RAINBOW TX US	197.5	32.26194	-97.70639	20051013	9999	9999	0	0	0
GHCND:USC00417388	RAINBOW TX US	197.5	32.26194	-97.70639	20051014	9999	9999	0	0	0
GHCND:USC00417388	RAINBOW TX US	197.5	32.26194	-97.70639	20051015	9999	9999	0	0	0
GHCND:USC00417388	RAINBOW TX US	197.5	32.26194	-97.70639	20051016	9999	9999	0	0	0
GHCND:USC00417388	RAINBOW TX US	197.5	32.26194	-97.70639	20051017	9999	9999	0	0	0
GHCND:USC00417388	RAINBOW TX US	197.5	32.26194	-97.70639	20051018	9999	9999	0	0	0
GHCND:USC00417388	RAINBOW TX US	197.5	32.26194	-97.70639	20051019	9999	9999	0	0	0
GHCND:USC00417388	RAINBOW TX US	197.5	32.26194	-97.70639	20051020	9999	9999	0	0	0
GHCND:USC00417388	RAINBOW TX US	197.5	32.26194	-97.70639	20051021	9999	9999	0	0	0
GHCND:USC00417388	RAINBOW TX US	197.5	32.26194	-97.70639	20051022	9999	9999	0	0	0
GHCND:USC00417388	RAINBOW TX US	197.5	32.26194	-97.70639	20051023	9999	9999	0	0	0
GHCND:USC00417388	RAINBOW TX US	197.5	32.26194	-97.70639	20051024	9999	9999	3	0	0
GHCND:USC00417388	RAINBOW TX US	197.5	32.26194	-97.70639	20051025	9999	9999	0	0	0



STATION	STATION_NAME	ELEVATION	LATITUDE	LONGITUDE	DATE	DAPR	MDPR	PRCP	SNOW	SNWD
GHCND:USC00417388	RAINBOW TX US	197.5	32.26194	-97.70639	20051206	9999	9999	0	0	0
GHCND:USC00417388	RAINBOW TX US	197.5	32.26194	-97.70639	20051207	9999	9999	0	0	0
GHCND:USC00417388	RAINBOW TX US	197.5	32.26194	-97.70639	20051208	9999	9999	9999	3	9999
GHCND:USC00417388	RAINBOW TX US	197.5	32.26194	-97.70639	20051209	9999	9999	0	0	9999
GHCND:USC00417388	RAINBOW TX US	197.5	32.26194	-97.70639	20051210	9999	9999	0	0	9999
GHCND:USC00417388	RAINBOW TX US	197.5	32.26194	-97.70639	20051211	9999	9999	0	0	0
GHCND:USC00417388	RAINBOW TX US	197.5	32.26194	-97.70639	20051212	9999	9999	0	0	0
GHCND:USC00417388	RAINBOW TX US	197.5	32.26194	-97.70639	20051213	9999	9999	0	0	0
GHCND:USC00417388	RAINBOW TX US	197.5	32.26194	-97.70639	20051214	9999	9999	3	0	0
GHCND:USC00417388	RAINBOW TX US	197.5	32.26194	-97.70639	20051215	9999	9999	0	0	0
GHCND:USC00417388	RAINBOW TX US	197.5	32.26194	-97.70639	20051216	9999	9999	0	0	0
GHCND:USC00417388	RAINBOW TX US	197.5	32.26194	-97.70639	20051217	9999	9999	5	0	0
GHCND:USC00417388	RAINBOW TX US	197.5	32.26194	-97.70639	20051218	9999	9999	0	0	0
GHCND:USC00417388	RAINBOW TX US	197.5	32.26194	-97.70639	20051219	9999	9999	0	0	0
GHCND:USC00417388	RAINBOW TX US	197.5	32.26194	-97.70639	20051220	9999	9999	0	0	0
GHCND:USC00417388	RAINBOW TX US	197.5	32.26194	-97.70639	20051221	9999	9999	5	0	0
GHCND:USC00417388	RAINBOW TX US	197.5	32.26194	-97.70639	20051222	9999	9999	0	0	0
GHCND:USC00417388	RAINBOW TX US	197.5	32.26194	-97.70639	20051223	9999	9999	0	0	0
GHCND:USC00417388	RAINBOW TX US	197.5	32.26194	-97.70639	20051224	9999	9999	0	0	0
GHCND:USC00417388	RAINBOW TX US	197.5	32.26194	-97.70639	20051225	9999	9999	0	0	0
GHCND:USC00417388	RAINBOW TX US	197.5	32.26194	-97.70639	20051226	9999	9999	0	0	0
GHCND:USC00417388	RAINBOW TX US	197.5	32.26194	-97.70639	20051227	9999	9999	0	0	0
GHCND:USC00417388	RAINBOW TX US	197.5	32.26194	-97.70639	20051228	9999	9999	0	0	0
GHCND:USC00417388	RAINBOW TX US	197.5	32.26194	-97.70639	20051229	9999	9999	0	0	0
GHCND:USC00417388	RAINBOW TX US	197.5	32.26194	-97.70639	20051230	9999	9999	0	0	0
GHCND:USC00417388	RAINBOW TX US	197.5	32.26194	-97.70639	20051231	9999	9999	0	0	0
GHCND:USC00417388	RAINBOW TX US	197.5	32.26194	-97.70639	20060101	9999	9999	0	0	0
GHCND:USC00417388	RAINBOW TX US	197.5	32.26194	-97.70639	20060102	9999	9999	0	0	0
GHCND:USC00417388	RAINBOW TX US	197.5	32.26194	-97.70639	20060103	9999	9999	0	0	0
GHCND:USC00417388	RAINBOW TX US	197.5	32.26194	-97.70639	20060104	9999	9999	0	0	0
GHCND:USC00417388	RAINBOW TX US	197.5	32.26194	-97.70639	20060105	9999	9999	0	0	0
GHCND:USC00417388	RAINBOW TX US	197.5	32.26194	-97.70639	20060106	9999	9999	0	0	0
GHCND:USC00417388	RAINBOW TX US	197.5	32.26194	-97.70639	20060107	9999	9999	0	0	0
GHCND:USC00417388	RAINBOW TX US	197.5	32.26194	-97.70639	20060108	9999	9999	0	0	0
GHCND:USC00417388	RAINBOW TX US	197.5	32.26194	-97.70639	20060109	9999	9999	0	0	0
GHCND:USC00417388	RAINBOW TX US	197.5	32.26194	-97.70639	20060110	9999	9999	0	0	0
GHCND:USC00417388	RAINBOW TX US	197.5	32.26194	-97.70639	20060111	9999	9999	0	0	0
GHCND:USC00417388	RAINBOW TX US	197.5	32.26194	-97.70639	20060112	9999	9999	0	0	0
GHCND:USC00417388	RAINBOW TX US	197.5	32.26194	-97.70639	20060113	9999	9999	0	0	0
GHCND:USC00417388	RAINBOW TX US	197.5	32.26194	-97.70639	20060114	9999	9999	0	0	0
GHCND:USC00417388	RAINBOW TX US	197.5	32.26194	-97.70639	20060115	9999	9999	0	0	0

STATION	STATION_NAME	ELEVATION	LATITUDE	LONGITUDE	DATE	DAPR	MDPR	PRCP	SNOW	SNWD
GHCND:USC00417388	RAINBOW TX US	197.5	32.26194	-97.70639	20060116	9999	9999	0	0	0
GHCND:USC00417388	RAINBOW TX US	197.5	32.26194	-97.70639	20060117	9999	9999	0	0	0
GHCND:USC00417388	RAINBOW TX US	197.5	32.26194	-97.70639	20060118	9999	9999	0	0	0
GHCND:USC00417388	RAINBOW TX US	197.5	32.26194	-97.70639	20060119	9999	9999	0	0	0
GHCND:USC00417388	RAINBOW TX US	197.5	32.26194	-97.70639	20060120	9999	9999	0	0	0
GHCND:USC00417388	RAINBOW TX US	197.5	32.26194	-97.70639	20060121	9999	9999	0	0	0
GHCND:USC00417388	RAINBOW TX US	197.5	32.26194	-97.70639	20060122	9999	9999	51	0	0
GHCND:USC00417388	RAINBOW TX US	197.5	32.26194	-97.70639	20060123	9999	9999	109	0	0
GHCND:USC00417388	RAINBOW TX US	197.5	32.26194	-97.70639	20060124	9999	9999	0	0	0
GHCND:USC00417388	RAINBOW TX US	197.5	32.26194	-97.70639	20060125	9999	9999	0	0	0
GHCND:USC00417388	RAINBOW TX US	197.5	32.26194	-97.70639	20060126	9999	9999	0	0	0
GHCND:USC00417388	RAINBOW TX US	197.5	32.26194	-97.70639	20060127	9999	9999	0	0	0
GHCND:USC00417388	RAINBOW TX US	197.5	32.26194	-97.70639	20060128	9999	9999	533	0	0
GHCND:USC00417388	RAINBOW TX US	197.5	32.26194	-97.70639	20060129	9999	9999	25	0	0
GHCND:USC00417388	RAINBOW TX US	197.5	32.26194	-97.70639	20060130	9999	9999	0	0	0
GHCND:USC00417388	RAINBOW TX US	197.5	32.26194	-97.70639	20060131	9999	9999	0	0	0
GHCND:USC00417388	RAINBOW TX US	197.5	32.26194	-97.70639	20060201	9999	9999	0	0	0
GHCND:USC00417388	RAINBOW TX US	197.5	32.26194	-97.70639	20060202	9999	9999	0	0	0
GHCND:USC00417388	RAINBOW TX US	197.5	32.26194	-97.70639	20060203	9999	9999	3	0	0
GHCND:USC00417388	RAINBOW TX US	197.5	32.26194	-97.70639	20060204	9999	9999	0	0	0
GHCND:USC00417388	RAINBOW TX US	197.5	32.26194	-97.70639	20060205	9999	9999	0	0	0
GHCND:USC00417388	RAINBOW TX US	197.5	32.26194	-97.70639	20060206	9999	9999	0	0	0
GHCND:USC00417388	RAINBOW TX US	197.5	32.26194	-97.70639	20060207	9999	9999	0	0	0
GHCND:USC00417388	RAINBOW TX US	197.5	32.26194	-97.70639	20060208	9999	9999	0	0	0
GHCND:USC00417388	RAINBOW TX US	197.5	32.26194	-97.70639	20060209	9999	9999	0	0	0
GHCND:USC00417388	RAINBOW TX US	197.5	32.26194	-97.70639	20060210	9999	9999	8	0	0
GHCND:USC00417388	RAINBOW TX US	197.5	32.26194	-97.70639	20060211	9999	9999	5	0	0
GHCND:USC00417388	RAINBOW TX US	197.5	32.26194	-97.70639	20060212	9999	9999	0	0	0
GHCND:USC00417388	RAINBOW TX US	197.5	32.26194	-97.70639	20060213	9999	9999	0	0	0
GHCND:USC00417388	RAINBOW TX US	197.5	32.26194	-97.70639	20060214	9999	9999	0	0	0
GHCND:USC00417388	RAINBOW TX US	197.5	32.26194	-97.70639	20060215	9999	9999	0	0	0
GHCND:USC00417388	RAINBOW TX US	197.5	32.26194	-97.70639	20060216	9999	9999	0	0	0
GHCND:USC00417388	RAINBOW TX US	197.5	32.26194	-97.70639	20060217	9999	9999	0	0	0
GHCND:USC00417388	RAINBOW TX US	197.5	32.26194	-97.70639	20060218	9999	9999	0	0	0
GHCND:USC00417388	RAINBOW TX US	197.5	32.26194	-97.70639	20060219	9999	9999	0	0	0
GHCND:USC00417388	RAINBOW TX US	197.5	32.26194	-97.70639	20060220	9999	9999	8	0	0
GHCND:USC00417388	RAINBOW TX US	197.5	32.26194	-97.70639	20060221	9999	9999	10	0	0
GHCND:USC00417388	RAINBOW TX US	197.5	32.26194	-97.70639	20060222	9999	9999	3	0	0
GHCND:USC00417388	RAINBOW TX US	197.5	32.26194	-97.70639	20060223	9999	9999	0	0	0
GHCND:USC00417388	RAINBOW TX US	197.5	32.26194	-97.70639	20060224	9999	9999	0	0	0
GHCND:USC00417388	RAINBOW TX US	197.5	32.26194	-97.70639	20060225	9999	9999	488	0	0

STATION	STATION_NAME	ELEVATION	LATITUDE	LONGITUDE	DATE	DAPR	MDPR	PRCP	SNOW	SNWD
GHCND:USC00417388	RAINBOW TX US	197.5	32.26194	-97.70639	20060226	9999	9999	56	0	0
GHCND:USC00417388	RAINBOW TX US	197.5	32.26194	-97.70639	20060227	9999	9999	0	0	0
GHCND:USC00417388	RAINBOW TX US	197.5	32.26194	-97.70639	20060228	9999	9999	0	0	0
GHCND:USC00417388	RAINBOW TX US	197.5	32.26194	-97.70639	20060301	9999	9999	0	0	0
GHCND:USC00417388	RAINBOW TX US	197.5	32.26194	-97.70639	20060302	9999	9999	0	0	0
GHCND:USC00417388	RAINBOW TX US	197.5	32.26194	-97.70639	20060303	9999	9999	0	0	0
GHCND:USC00417388	RAINBOW TX US	197.5	32.26194	-97.70639	20060304	9999	9999	0	0	0
GHCND:USC00417388	RAINBOW TX US	197.5	32.26194	-97.70639	20060305	9999	9999	0	0	0
GHCND:USC00417388	RAINBOW TX US	197.5	32.26194	-97.70639	20060306	9999	9999	0	0	0
GHCND:USC00417388	RAINBOW TX US	197.5	32.26194	-97.70639	20060307	9999	9999	0	0	0
GHCND:USC00417388	RAINBOW TX US	197.5	32.26194	-97.70639	20060308	9999	9999	0	0	0
GHCND:USC00417388	RAINBOW TX US	197.5	32.26194	-97.70639	20060309	9999	9999	0	0	0
GHCND:USC00417388	RAINBOW TX US	197.5	32.26194	-97.70639	20060310	9999	9999	0	0	0
GHCND:USC00417388	RAINBOW TX US	197.5	32.26194	-97.70639	20060311	9999	9999	0	0	0
GHCND:USC00417388	RAINBOW TX US	197.5	32.26194	-97.70639	20060312	9999	9999	0	0	0
GHCND:USC00417388	RAINBOW TX US	197.5	32.26194	-97.70639	20060313	9999	9999	0	0	0
GHCND:USC00417388	RAINBOW TX US	197.5	32.26194	-97.70639	20060314	9999	9999	0	0	0
GHCND:USC00417388	RAINBOW TX US	197.5	32.26194	-97.70639	20060315	9999	9999	0	0	0
GHCND:USC00417388	RAINBOW TX US	197.5	32.26194	-97.70639	20060316	9999	9999	0	0	0
GHCND:USC00417388	RAINBOW TX US	197.5	32.26194	-97.70639	20060317	9999	9999	0	0	0
GHCND:USC00417388	RAINBOW TX US	197.5	32.26194	-97.70639	20060318	9999	9999	8	0	0
GHCND:USC00417388	RAINBOW TX US	197.5	32.26194	-97.70639	20060319	9999	9999	406	0	0
GHCND:USC00417388	RAINBOW TX US	197.5	32.26194	-97.70639	20060320	9999	9999	1151	0	0
GHCND:USC00417388	RAINBOW TX US	197.5	32.26194	-97.70639	20060321	9999	9999	0	0	0
GHCND:USC00417388	RAINBOW TX US	197.5	32.26194	-97.70639	20060322	9999	9999	0	0	0
GHCND:USC00417388	RAINBOW TX US	197.5	32.26194	-97.70639	20060323	9999	9999	18	0	0
GHCND:USC00417388	RAINBOW TX US	197.5	32.26194	-97.70639	20060324	9999	9999	0	0	0
GHCND:USC00417388	RAINBOW TX US	197.5	32.26194	-97.70639	20060325	9999	9999	0	0	0
GHCND:USC00417388	RAINBOW TX US	197.5	32.26194	-97.70639	20060326	9999	9999	0	0	0
GHCND:USC00417388	RAINBOW TX US	197.5	32.26194	-97.70639	20060327	9999	9999	0	0	0
GHCND:USC00417388	RAINBOW TX US	197.5	32.26194	-97.70639	20060328	9999	9999	0	0	0
GHCND:USC00417388	RAINBOW TX US	197.5	32.26194	-97.70639	20060329	9999	9999	15	0	0
GHCND:USC00417388	RAINBOW TX US	197.5	32.26194	-97.70639	20060330	9999	9999	23	0	0
GHCND:USC00417388	RAINBOW TX US	197.5	32.26194	-97.70639	20060331	9999	9999	0	0	0
GHCND:USC00417388	RAINBOW TX US	197.5	32.26194	-97.70639	20060401	9999	9999	0	0	0
GHCND:USC00417388	RAINBOW TX US	197.5	32.26194	-97.70639	20060402	9999	9999	0	0	0
GHCND:USC00417388	RAINBOW TX US	197.5	32.26194	-97.70639	20060403	9999	9999	0	0	0
GHCND:USC00417388	RAINBOW TX US	197.5	32.26194	-97.70639	20060404	9999	9999	0	0	0
GHCND:USC00417388	RAINBOW TX US	197.5	32.26194	-97.70639	20060405	9999	9999	0	0	0
GHCND:USC00417388	RAINBOW TX US	197.5	32.26194	-97.70639	20060406	9999	9999	0	0	0
GHCND:USC00417388	RAINBOW TX US	197.5	32.26194	-97.70639	20060407	9999	9999	0	0	0

STATION	STATION_NAME	ELEVATION	LATITUDE	LONGITUDE	DATE	DAPR	MDPR	PRCP	SNOW	SNWD
GHCND:USC00417388	RAINBOW TX US	197.5	32.26194	-97.70639	20060408	9999	9999	0	0	0
GHCND:USC00417388	RAINBOW TX US	197.5	32.26194	-97.70639	20060409	9999	9999	0	0	0
GHCND:USC00417388	RAINBOW TX US	197.5	32.26194	-97.70639	20060410	9999	9999	0	0	0
GHCND:USC00417388	RAINBOW TX US	197.5	32.26194	-97.70639	20060411	9999	9999	0	0	0
GHCND:USC00417388	RAINBOW TX US	197.5	32.26194	-97.70639	20060412	9999	9999	0	0	0
GHCND:USC00417388	RAINBOW TX US	197.5	32.26194	-97.70639	20060413	9999	9999	0	0	0
GHCND:USC00417388	RAINBOW TX US	197.5	32.26194	-97.70639	20060414	9999	9999	0	0	0
GHCND:USC00417388	RAINBOW TX US	197.5	32.26194	-97.70639	20060415	9999	9999	0	0	0
GHCND:USC00417388	RAINBOW TX US	197.5	32.26194	-97.70639	20060416	9999	9999	0	0	0
GHCND:USC00417388	RAINBOW TX US	197.5	32.26194	-97.70639	20060417	9999	9999	0	0	0
GHCND:USC00417388	RAINBOW TX US	197.5	32.26194	-97.70639	20060418	9999	9999	0	0	0
GHCND:USC00417388	RAINBOW TX US	197.5	32.26194	-97.70639	20060419	9999	9999	0	0	0
GHCND:USC00417388	RAINBOW TX US	197.5	32.26194	-97.70639	20060420	9999	9999	363	0	0
GHCND:USC00417388	RAINBOW TX US	197.5	32.26194	-97.70639	20060421	9999	9999	155	0	0
GHCND:USC00417388	RAINBOW TX US	197.5	32.26194	-97.70639	20060422	9999	9999	0	0	0
GHCND:USC00417388	RAINBOW TX US	197.5	32.26194	-97.70639	20060423	9999	9999	0	0	0
GHCND:USC00417388	RAINBOW TX US	197.5	32.26194	-97.70639	20060424	9999	9999	0	0	0
GHCND:USC00417388	RAINBOW TX US	197.5	32.26194	-97.70639	20060425	9999	9999	0	0	0
GHCND:USC00417388	RAINBOW TX US	197.5	32.26194	-97.70639	20060426	9999	9999	109	0	0
GHCND:USC00417388	RAINBOW TX US	197.5	32.26194	-97.70639	20060427	9999	9999	0	0	0
GHCND:USC00417388	RAINBOW TX US	197.5	32.26194	-97.70639	20060428	9999	9999	0	0	0
GHCND:USC00417388	RAINBOW TX US	197.5	32.26194	-97.70639	20060429	9999	9999	206	0	0
GHCND:USC00417388	RAINBOW TX US	197.5	32.26194	-97.70639	20060430	9999	9999	0	0	0
GHCND:USC00417388	RAINBOW TX US	197.5	32.26194	-97.70639	20060501	9999	9999	0	0	0
GHCND:USC00417388	RAINBOW TX US	197.5	32.26194	-97.70639	20060502	9999	9999	64	0	0
GHCND:USC00417388	RAINBOW TX US	197.5	32.26194	-97.70639	20060503	9999	9999	107	0	0
GHCND:USC00417388	RAINBOW TX US	197.5	32.26194	-97.70639	20060504	9999	9999	112	0	0
GHCND:USC00417388	RAINBOW TX US	197.5	32.26194	-97.70639	20060505	9999	9999	246	0	0
GHCND:USC00417388	RAINBOW TX US	197.5	32.26194	-97.70639	20060506	9999	9999	310	0	0
GHCND:USC00417388	RAINBOW TX US	197.5	32.26194	-97.70639	20060507	9999	9999	0	0	0
GHCND:USC00417388	RAINBOW TX US	197.5	32.26194	-97.70639	20060508	9999	9999	0	0	0
GHCND:USC00417388	RAINBOW TX US	197.5	32.26194	-97.70639	20060509	9999	9999	0	0	0
GHCND:USC00417388	RAINBOW TX US	197.5	32.26194	-97.70639	20060510	9999	9999	0	0	0
GHCND:USC00417388	RAINBOW TX US	197.5	32.26194	-97.70639	20060511	9999	9999	0	0	0
GHCND:USC00417388	RAINBOW TX US	197.5	32.26194	-97.70639	20060512	9999	9999	0	0	0
GHCND:USC00417388	RAINBOW TX US	197.5	32.26194	-97.70639	20060513	9999	9999	0	0	0
GHCND:USC00417388	RAINBOW TX US	197.5	32.26194	-97.70639	20060514	9999	9999	0	0	0
GHCND:USC00417388	RAINBOW TX US	197.5	32.26194	-97.70639	20060515	9999	9999	0	0	0
GHCND:USC00417388	RAINBOW TX US	197.5	32.26194	-97.70639	20060516	9999	9999	0	0	0
GHCND:USC00417388	RAINBOW TX US	197.5	32.26194	-97.70639	20060517	9999	9999	0	0	0
GHCND:USC00417388	RAINBOW TX US	197.5	32.26194	-97.70639	20060518	9999	9999	0	0	0







STATION	STATION_NAME	ELEVATION	LATITUDE	LONGITUDE	DATE	DAPR	MDPR	PRCP	SNOW	SNWD
GHCND:USC00417388	RAINBOW TX US	197.5	32.26194	-97.70639	20060809	9999	9999	0	0	0
GHCND:USC00417388	RAINBOW TX US	197.5	32.26194	-97.70639	20060810	9999	9999	0	0	0
GHCND:USC00417388	RAINBOW TX US	197.5	32.26194	-97.70639	20060811	9999	9999	0	0	0
GHCND:USC00417388	RAINBOW TX US	197.5	32.26194	-97.70639	20060812	9999	9999	0	0	0
GHCND:USC00417388	RAINBOW TX US	197.5	32.26194	-97.70639	20060813	9999	9999	0	0	0
GHCND:USC00417388	RAINBOW TX US	197.5	32.26194	-97.70639	20060814	9999	9999	0	0	0
GHCND:USC00417388	RAINBOW TX US	197.5	32.26194	-97.70639	20060815	9999	9999	0	0	0
GHCND:USC00417388	RAINBOW TX US	197.5	32.26194	-97.70639	20060816	9999	9999	0	0	0
GHCND:USC00417388	RAINBOW TX US	197.5	32.26194	-97.70639	20060817	9999	9999	0	0	0
GHCND:USC00417388	RAINBOW TX US	197.5	32.26194	-97.70639	20060818	9999	9999	0	0	0
GHCND:USC00417388	RAINBOW TX US	197.5	32.26194	-97.70639	20060819	9999	9999	0	0	0
GHCND:USC00417388	RAINBOW TX US	197.5	32.26194	-97.70639	20060820	9999	9999	0	0	0
GHCND:USC00417388	RAINBOW TX US	197.5	32.26194	-97.70639	20060821	9999	9999	0	0	0
GHCND:USC00417388	RAINBOW TX US	197.5	32.26194	-97.70639	20060822	9999	9999	0	0	0
GHCND:USC00417388	RAINBOW TX US	197.5	32.26194	-97.70639	20060823	9999	9999	0	0	0
GHCND:USC00417388	RAINBOW TX US	197.5	32.26194	-97.70639	20060824	9999	9999	25	0	0
GHCND:USC00417388	RAINBOW TX US	197.5	32.26194	-97.70639	20060825	9999	9999	0	0	0
GHCND:USC00417388	RAINBOW TX US	197.5	32.26194	-97.70639	20060826	9999	9999	0	0	0
GHCND:USC00417388	RAINBOW TX US	197.5	32.26194	-97.70639	20060827	9999	9999	0	0	0
GHCND:USC00417388	RAINBOW TX US	197.5	32.26194	-97.70639	20060828	9999	9999	330	0	0
GHCND:USC00417388	RAINBOW TX US	197.5	32.26194	-97.70639	20060829	9999	9999	213	0	0
GHCND:USC00417388	RAINBOW TX US	197.5	32.26194	-97.70639	20060830	9999	9999	0	0	0
GHCND:USC00417388	RAINBOW TX US	197.5	32.26194	-97.70639	20060831	9999	9999	0	0	0
GHCND:USC00417388	RAINBOW TX US	197.5	32.26194	-97.70639	20060901	9999	9999	0	0	0
GHCND:USC00417388	RAINBOW TX US	197.5	32.26194	-97.70639	20060902	9999	9999	38	0	0
GHCND:USC00417388	RAINBOW TX US	197.5	32.26194	-97.70639	20060903	9999	9999	3	0	0
GHCND:USC00417388	RAINBOW TX US	197.5	32.26194	-97.70639	20060904	9999	9999	8	0	0
GHCND:USC00417388	RAINBOW TX US	197.5	32.26194	-97.70639	20060905	9999	9999	107	0	0
GHCND:USC00417388	RAINBOW TX US	197.5	32.26194	-97.70639	20060906	9999	9999	0	0	0
GHCND:USC00417388	RAINBOW TX US	197.5	32.26194	-97.70639	20060907	9999	9999	0	0	0
GHCND:USC00417388	RAINBOW TX US	197.5	32.26194	-97.70639	20060908	9999	9999	0	0	0
GHCND:USC00417388	RAINBOW TX US	197.5	32.26194	-97.70639	20060909	9999	9999	0	0	0
GHCND:USC00417388	RAINBOW TX US	197.5	32.26194	-97.70639	20060910	9999	9999	0	0	0
GHCND:USC00417388	RAINBOW TX US	197.5	32.26194	-97.70639	20060911	9999	9999	0	0	0
GHCND:USC00417388	RAINBOW TX US	197.5	32.26194	-97.70639	20060912	9999	9999	0	0	0
GHCND:USC00417388	RAINBOW TX US	197.5	32.26194	-97.70639	20060913	9999	9999	0	0	0
GHCND:USC00417388	RAINBOW TX US	197.5	32.26194	-97.70639	20060914	9999	9999	0	0	0
GHCND:USC00417388	RAINBOW TX US	197.5	32.26194	-97.70639	20060915	9999	9999	0	0	0
GHCND:USC00417388	RAINBOW TX US	197.5	32.26194	-97.70639	20060916	9999	9999	0	0	0
GHCND:USC00417388	RAINBOW TX US	197.5	32.26194	-97.70639	20060917	9999	9999	0	0	0
GHCND:USC00417388	RAINBOW TX US	197.5	32.26194	-97.70639	20060918	9999	9999	76	0	0

STATION	STATION_NAME	ELEVATION	LATITUDE	LONGITUDE	DATE	DAPR	MDPR	PRCP	SNOW	SNWD
GHCND:USC00417388	RAINBOW TX US	197.5	32.26194	-97.70639	20060919	9999	9999	0	0	0
GHCND:USC00417388	RAINBOW TX US	197.5	32.26194	-97.70639	20060920	9999	9999	0	0	0
GHCND:USC00417388	RAINBOW TX US	197.5	32.26194	-97.70639	20060921	9999	9999	0	0	0
GHCND:USC00417388	RAINBOW TX US	197.5	32.26194	-97.70639	20060922	9999	9999	0	0	0
GHCND:USC00417388	RAINBOW TX US	197.5	32.26194	-97.70639	20060923	9999	9999	0	0	0
GHCND:USC00417388	RAINBOW TX US	197.5	32.26194	-97.70639	20060924	9999	9999	0	0	0
GHCND:USC00417388	RAINBOW TX US	197.5	32.26194	-97.70639	20060925	9999	9999	0	0	0
GHCND:USC00417388	RAINBOW TX US	197.5	32.26194	-97.70639	20060926	9999	9999	0	0	0
GHCND:USC00417388	RAINBOW TX US	197.5	32.26194	-97.70639	20060927	9999	9999	0	0	0
GHCND:USC00417388	RAINBOW TX US	197.5	32.26194	-97.70639	20060928	9999	9999	0	0	0
GHCND:USC00417388	RAINBOW TX US	197.5	32.26194	-97.70639	20060929	9999	9999	0	0	0
GHCND:USC00417388	RAINBOW TX US	197.5	32.26194	-97.70639	20060930	9999	9999	0	0	0
GHCND:USC00417388	RAINBOW TX US	197.5	32.26194	-97.70639	20061001	9999	9999	0	0	0
GHCND:USC00417388	RAINBOW TX US	197.5	32.26194	-97.70639	20061002	9999	9999	0	0	0
GHCND:USC00417388	RAINBOW TX US	197.5	32.26194	-97.70639	20061003	9999	9999	0	0	0
GHCND:USC00417388	RAINBOW TX US	197.5	32.26194	-97.70639	20061004	9999	9999	0	0	0
GHCND:USC00417388	RAINBOW TX US	197.5	32.26194	-97.70639	20061005	9999	9999	0	0	0
GHCND:USC00417388	RAINBOW TX US	197.5	32.26194	-97.70639	20061006	9999	9999	0	0	0
GHCND:USC00417388	RAINBOW TX US	197.5	32.26194	-97.70639	20061007	9999	9999	0	0	0
GHCND:USC00417388	RAINBOW TX US	197.5	32.26194	-97.70639	20061008	9999	9999	0	0	0
GHCND:USC00417388	RAINBOW TX US	197.5	32.26194	-97.70639	20061009	9999	9999	0	0	0
GHCND:USC00417388	RAINBOW TX US	197.5	32.26194	-97.70639	20061010	9999	9999	635	0	0
GHCND:USC00417388	RAINBOW TX US	197.5	32.26194	-97.70639	20061011	9999	9999	15	0	0
GHCND:USC00417388	RAINBOW TX US	197.5	32.26194	-97.70639	20061012	9999	9999	0	0	0
GHCND:USC00417388	RAINBOW TX US	197.5	32.26194	-97.70639	20061013	9999	9999	0	0	0
GHCND:USC00417388	RAINBOW TX US	197.5	32.26194	-97.70639	20061014	9999	9999	130	0	0
GHCND:USC00417388	RAINBOW TX US	197.5	32.26194	-97.70639	20061015	9999	9999	0	0	0
GHCND:USC00417388	RAINBOW TX US	197.5	32.26194	-97.70639	20061016	9999	9999	262	0	0
GHCND:USC00417388	RAINBOW TX US	197.5	32.26194	-97.70639	20061017	9999	9999	23	0	0
GHCND:USC00417388	RAINBOW TX US	197.5	32.26194	-97.70639	20061018	9999	9999	0	0	0
GHCND:USC00417388	RAINBOW TX US	197.5	32.26194	-97.70639	20061019	9999	9999	0	0	0
GHCND:USC00417388	RAINBOW TX US	197.5	32.26194	-97.70639	20061020	9999	9999	0	0	0
GHCND:USC00417388	RAINBOW TX US	197.5	32.26194	-97.70639	20061021	9999	9999	0	0	0
GHCND:USC00417388	RAINBOW TX US	197.5	32.26194	-97.70639	20061022	9999	9999	0	0	0
GHCND:USC00417388	RAINBOW TX US	197.5	32.26194	-97.70639	20061023	9999	9999	0	0	0
GHCND:USC00417388	RAINBOW TX US	197.5	32.26194	-97.70639	20061024	9999	9999	0	0	0
GHCND:USC00417388	RAINBOW TX US	197.5	32.26194	-97.70639	20061025	9999	9999	79	0	0
GHCND:USC00417388	RAINBOW TX US	197.5	32.26194	-97.70639	20061026	9999	9999	15	0	0
GHCND:USC00417388	RAINBOW TX US	197.5	32.26194	-97.70639	20061027	9999	9999	0	0	0
GHCND:USC00417388	RAINBOW TX US	197.5	32.26194	-97.70639	20061028	9999	9999	0	0	0
GHCND:USC00417388	RAINBOW TX US	197.5	32.26194	-97.70639	20061029	9999	9999	0	0	0

STATION	STATION_NAME	ELEVATION	LATITUDE	LONGITUDE	DATE	DAPR	MDPR	PRCP	SNOW	SNWD
GHCND:USC00417388	RAINBOW TX US	197.5	32.26194	-97.70639	20061030	9999	9999	0	0	0
GHCND:USC00417388	RAINBOW TX US	197.5	32.26194	-97.70639	20061031	9999	9999	0	0	0
GHCND:USC00417388	RAINBOW TX US	197.5	32.26194	-97.70639	20061101	9999	9999	0	0	0
GHCND:USC00417388	RAINBOW TX US	197.5	32.26194	-97.70639	20061102	9999	9999	0	0	0
GHCND:USC00417388	RAINBOW TX US	197.5	32.26194	-97.70639	20061103	9999	9999	0	0	0
GHCND:USC00417388	RAINBOW TX US	197.5	32.26194	-97.70639	20061104	9999	9999	0	0	0
GHCND:USC00417388	RAINBOW TX US	197.5	32.26194	-97.70639	20061105	9999	9999	3	0	0
GHCND:USC00417388	RAINBOW TX US	197.5	32.26194	-97.70639	20061106	9999	9999	445	0	0
GHCND:USC00417388	RAINBOW TX US	197.5	32.26194	-97.70639	20061107	9999	9999	5	0	0
GHCND:USC00417388	RAINBOW TX US	197.5	32.26194	-97.70639	20061108	9999	9999	0	0	0
GHCND:USC00417388	RAINBOW TX US	197.5	32.26194	-97.70639	20061109	9999	9999	0	0	0
GHCND:USC00417388	RAINBOW TX US	197.5	32.26194	-97.70639	20061110	9999	9999	0	0	0
GHCND:USC00417388	RAINBOW TX US	197.5	32.26194	-97.70639	20061111	9999	9999	0	0	0
GHCND:USC00417388	RAINBOW TX US	197.5	32.26194	-97.70639	20061112	9999	9999	0	0	0
GHCND:USC00417388	RAINBOW TX US	197.5	32.26194	-97.70639	20061113	9999	9999	0	0	0
GHCND:USC00417388	RAINBOW TX US	197.5	32.26194	-97.70639	20061114	9999	9999	0	0	0
GHCND:USC00417388	RAINBOW TX US	197.5	32.26194	-97.70639	20061115	9999	9999	0	0	0
GHCND:USC00417388	RAINBOW TX US	197.5	32.26194	-97.70639	20061116	9999	9999	0	0	0
GHCND:USC00417388	RAINBOW TX US	197.5	32.26194	-97.70639	20061117	9999	9999	0	0	0
GHCND:USC00417388	RAINBOW TX US	197.5	32.26194	-97.70639	20061118	9999	9999	0	0	0
GHCND:USC00417388	RAINBOW TX US	197.5	32.26194	-97.70639	20061119	9999	9999	0	0	0
GHCND:USC00417388	RAINBOW TX US	197.5	32.26194	-97.70639	20061120	9999	9999	0	0	0
GHCND:USC00417388	RAINBOW TX US	197.5	32.26194	-97.70639	20061121	9999	9999	0	0	0
GHCND:USC00417388	RAINBOW TX US	197.5	32.26194	-97.70639	20061122	9999	9999	0	0	0
GHCND:USC00417388	RAINBOW TX US	197.5	32.26194	-97.70639	20061123	9999	9999	0	0	0
GHCND:USC00417388	RAINBOW TX US	197.5	32.26194	-97.70639	20061124	9999	9999	0	0	0
GHCND:USC00417388	RAINBOW TX US	197.5	32.26194	-97.70639	20061125	9999	9999	0	0	0
GHCND:USC00417388	RAINBOW TX US	197.5	32.26194	-97.70639	20061126	9999	9999	0	0	0
GHCND:USC00417388	RAINBOW TX US	197.5	32.26194	-97.70639	20061127	9999	9999	0	0	0
GHCND:USC00417388	RAINBOW TX US	197.5	32.26194	-97.70639	20061128	9999	9999	10	0	0
GHCND:USC00417388	RAINBOW TX US	197.5	32.26194	-97.70639	20061129	9999	9999	0	0	0
GHCND:USC00417388	RAINBOW TX US	197.5	32.26194	-97.70639	20061130	9999	9999	102	0	0
GHCND:USC00417388	RAINBOW TX US	197.5	32.26194	-97.70639	20061201	9999	9999	13	9999	9999
GHCND:USC00417388	RAINBOW TX US	197.5	32.26194	-97.70639	20061202	9999	9999	0	0	9999
GHCND:USC00417388	RAINBOW TX US	197.5	32.26194	-97.70639	20061203	9999	9999	0	0	9999
GHCND:USC00417388	RAINBOW TX US	197.5	32.26194	-97.70639	20061204	9999	9999	0	0	0
GHCND:USC00417388	RAINBOW TX US	197.5	32.26194	-97.70639	20061205	9999	9999	0	0	0
GHCND:USC00417388	RAINBOW TX US	197.5	32.26194	-97.70639	20061206	9999	9999	0	0	0
GHCND:USC00417388	RAINBOW TX US	197.5	32.26194	-97.70639	20061207	9999	9999	0	0	0
GHCND:USC00417388	RAINBOW TX US	197.5	32.26194	-97.70639	20061208	9999	9999	0	0	0
GHCND:USC00417388	RAINBOW TX US	197.5	32.26194	-97.70639	20061209	9999	9999	0	0	0

STATION	STATION_NAME	ELEVATION	LATITUDE	LONGITUDE	DATE	DAPR	MDPR	PRCP	SNOW	SNWD
GHCND:USC00417388	RAINBOW TX US	197.5	32.26194	-97.70639	20061210	9999	9999	0	0	0
GHCND:USC00417388	RAINBOW TX US	197.5	32.26194	-97.70639	20061211	9999	9999	0	0	0
GHCND:USC00417388	RAINBOW TX US	197.5	32.26194	-97.70639	20061212	9999	9999	0	0	0
GHCND:USC00417388	RAINBOW TX US	197.5	32.26194	-97.70639	20061213	9999	9999	0	0	0
GHCND:USC00417388	RAINBOW TX US	197.5	32.26194	-97.70639	20061214	9999	9999	0	0	0
GHCND:USC00417388	RAINBOW TX US	197.5	32.26194	-97.70639	20061215	9999	9999	0	0	0
GHCND:USC00417388	RAINBOW TX US	197.5	32.26194	-97.70639	20061216	9999	9999	0	0	0
GHCND:USC00417388	RAINBOW TX US	197.5	32.26194	-97.70639	20061217	9999	9999	0	0	0
GHCND:USC00417388	RAINBOW TX US	197.5	32.26194	-97.70639	20061218	9999	9999	0	0	0
GHCND:USC00417388	RAINBOW TX US	197.5	32.26194	-97.70639	20061219	9999	9999	0	0	0
GHCND:USC00417388	RAINBOW TX US	197.5	32.26194	-97.70639	20061220	9999	9999	132	0	0
GHCND:USC00417388	RAINBOW TX US	197.5	32.26194	-97.70639	20061221	9999	9999	10	0	0
GHCND:USC00417388	RAINBOW TX US	197.5	32.26194	-97.70639	20061222	9999	9999	0	0	0
GHCND:USC00417388	RAINBOW TX US	197.5	32.26194	-97.70639	20061223	9999	9999	0	0	0
GHCND:USC00417388	RAINBOW TX US	197.5	32.26194	-97.70639	20061224	9999	9999	0	0	0
GHCND:USC00417388	RAINBOW TX US	197.5	32.26194	-97.70639	20061225	9999	9999	94	0	0
GHCND:USC00417388	RAINBOW TX US	197.5	32.26194	-97.70639	20061226	9999	9999	0	0	0
GHCND:USC00417388	RAINBOW TX US	197.5	32.26194	-97.70639	20061227	9999	9999	0	0	0
GHCND:USC00417388	RAINBOW TX US	197.5	32.26194	-97.70639	20061228	9999	9999	0	0	0
GHCND:USC00417388	RAINBOW TX US	197.5	32.26194	-97.70639	20061229	9999	9999	13	0	0
GHCND:USC00417388	RAINBOW TX US	197.5	32.26194	-97.70639	20061230	9999	9999	117	0	0
GHCND:USC00417388	RAINBOW TX US	197.5	32.26194	-97.70639	20061231	9999	9999	3	0	0
GHCND:USC00417388	RAINBOW TX US	197.5	32.26194	-97.70639	20070101	9999	9999	0	0	0
GHCND:USC00417388	RAINBOW TX US	197.5	32.26194	-97.70639	20070102	9999	9999	0	0	0
GHCND:USC00417388	RAINBOW TX US	197.5	32.26194	-97.70639	20070103	9999	9999	0	0	0
GHCND:USC00417388	RAINBOW TX US	197.5	32.26194	-97.70639	20070104	9999	9999	351	0	0
GHCND:USC00417388	RAINBOW TX US	197.5	32.26194	-97.70639	20070105	9999	9999	8	0	0
GHCND:USC00417388	RAINBOW TX US	197.5	32.26194	-97.70639	20070106	9999	9999	0	0	0
GHCND:USC00417388	RAINBOW TX US	197.5	32.26194	-97.70639	20070107	9999	9999	0	0	0
GHCND:USC00417388	RAINBOW TX US	197.5	32.26194	-97.70639	20070108	9999	9999	0	0	0
GHCND:USC00417388	RAINBOW TX US	197.5	32.26194	-97.70639	20070109	9999	9999	0	0	0
GHCND:USC00417388	RAINBOW TX US	197.5	32.26194	-97.70639	20070110	9999	9999	0	0	0
GHCND:USC00417388	RAINBOW TX US	197.5	32.26194	-97.70639	20070111	9999	9999	0	0	0
GHCND:USC00417388	RAINBOW TX US	197.5	32.26194	-97.70639	20070112	9999	9999	0	0	0
GHCND:USC00417388	RAINBOW TX US	197.5	32.26194	-97.70639	20070113	9999	9999	117	0	0
GHCND:USC00417388	RAINBOW TX US	197.5	32.26194	-97.70639	20070114	9999	9999	43	0	0
GHCND:USC00417388	RAINBOW TX US	197.5	32.26194	-97.70639	20070115	9999	9999	41	0	0
GHCND:USC00417388	RAINBOW TX US	197.5	32.26194	-97.70639	20070116	9999	9999	0	0	0
GHCND:USC00417388	RAINBOW TX US	197.5	32.26194	-97.70639	20070117	9999	9999	61	0	0
GHCND:USC00417388	RAINBOW TX US	197.5	32.26194	-97.70639	20070118	9999	9999	0	0	0
GHCND:USC00417388	RAINBOW TX US	197.5	32.26194	-97.70639	20070119	9999	9999	10	0	0

STATION	STATION_NAME	ELEVATION	LATITUDE	LONGITUDE	DATE	DAPR	MDPR	PRCP	SNOW	SNWD
GHCND:USC00417388	RAINBOW TX US	197.5	32.26194	-97.70639	20070120	9999	9999	84	0	0
GHCND:USC00417388	RAINBOW TX US	197.5	32.26194	-97.70639	20070121	9999	9999	102	0	0
GHCND:USC00417388	RAINBOW TX US	197.5	32.26194	-97.70639	20070122	9999	9999	0	0	0
GHCND:USC00417388	RAINBOW TX US	197.5	32.26194	-97.70639	20070123	9999	9999	0	0	0
GHCND:USC00417388	RAINBOW TX US	197.5	32.26194	-97.70639	20070124	9999	9999	0	0	0
GHCND:USC00417388	RAINBOW TX US	197.5	32.26194	-97.70639	20070125	9999	9999	0	0	0
GHCND:USC00417388	RAINBOW TX US	197.5	32.26194	-97.70639	20070126	9999	9999	0	0	0
GHCND:USC00417388	RAINBOW TX US	197.5	32.26194	-97.70639	20070127	9999	9999	0	0	0
GHCND:USC00417388	RAINBOW TX US	197.5	32.26194	-97.70639	20070128	9999	9999	0	0	0
GHCND:USC00417388	RAINBOW TX US	197.5	32.26194	-97.70639	20070129	9999	9999	0	0	0
GHCND:USC00417388	RAINBOW TX US	197.5	32.26194	-97.70639	20070130	9999	9999	0	0	0
GHCND:USC00417388	RAINBOW TX US	197.5	32.26194	-97.70639	20070131	9999	9999	25	0	0
GHCND:USC00417388	RAINBOW TX US	197.5	32.26194	-97.70639	20070201	9999	9999	51	0	0
GHCND:USC00417388	RAINBOW TX US	197.5	32.26194	-97.70639	20070202	9999	9999	137	0	0
GHCND:USC00417388	RAINBOW TX US	197.5	32.26194	-97.70639	20070203	9999	9999	8	0	0
GHCND:USC00417388	RAINBOW TX US	197.5	32.26194	-97.70639	20070204	9999	9999	0	0	0
GHCND:USC00417388	RAINBOW TX US	197.5	32.26194	-97.70639	20070205	9999	9999	0	0	0
GHCND:USC00417388	RAINBOW TX US	197.5	32.26194	-97.70639	20070206	9999	9999	0	0	0
GHCND:USC00417388	RAINBOW TX US	197.5	32.26194	-97.70639	20070207	9999	9999	0	0	0
GHCND:USC00417388	RAINBOW TX US	197.5	32.26194	-97.70639	20070208	9999	9999	0	0	0
GHCND:USC00417388	RAINBOW TX US	197.5	32.26194	-97.70639	20070209	9999	9999	0	0	0
GHCND:USC00417388	RAINBOW TX US	197.5	32.26194	-97.70639	20070210	9999	9999	0	0	0
GHCND:USC00417388	RAINBOW TX US	197.5	32.26194	-97.70639	20070211	9999	9999	0	0	0
GHCND:USC00417388	RAINBOW TX US	197.5	32.26194	-97.70639	20070212	9999	9999	8	0	0
GHCND:USC00417388	RAINBOW TX US	197.5	32.26194	-97.70639	20070213	9999	9999	5	0	0
GHCND:USC00417388	RAINBOW TX US	197.5	32.26194	-97.70639	20070214	9999	9999	0	0	0
GHCND:USC00417388	RAINBOW TX US	197.5	32.26194	-97.70639	20070215	9999	9999	0	0	0
GHCND:USC00417388	RAINBOW TX US	197.5	32.26194	-97.70639	20070216	9999	9999	0	0	0
GHCND:USC00417388	RAINBOW TX US	197.5	32.26194	-97.70639	20070217	9999	9999	0	0	0
GHCND:USC00417388	RAINBOW TX US	197.5	32.26194	-97.70639	20070218	9999	9999	0	0	0
GHCND:USC00417388	RAINBOW TX US	197.5	32.26194	-97.70639	20070219	9999	9999	0	0	0
GHCND:USC00417388	RAINBOW TX US	197.5	32.26194	-97.70639	20070220	9999	9999	0	0	0
GHCND:USC00417388	RAINBOW TX US	197.5	32.26194	-97.70639	20070221	9999	9999	0	0	0
GHCND:USC00417388	RAINBOW TX US	197.5	32.26194	-97.70639	20070222	9999	9999	0	0	0
GHCND:USC00417388	RAINBOW TX US	197.5	32.26194	-97.70639	20070223	9999	9999	0	0	0
GHCND:USC00417388	RAINBOW TX US	197.5	32.26194	-97.70639	20070224	9999	9999	0	0	0
GHCND:USC00417388	RAINBOW TX US	197.5	32.26194	-97.70639	20070225	9999	9999	0	0	0
GHCND:USC00417388	RAINBOW TX US	197.5	32.26194	-97.70639	20070226	9999	9999	0	0	0
GHCND:USC00417388	RAINBOW TX US	197.5	32.26194	-97.70639	20070227	9999	9999	0	0	0
GHCND:USC00417388	RAINBOW TX US	197.5	32.26194	-97.70639	20070228	9999	9999	0	0	0
GHCND:USC00417388	RAINBOW TX US	197.5	32.26194	-97.70639	20070301	9999	9999	0	0	0

STATION	STATION_NAME	ELEVATION	LATITUDE	LONGITUDE	DATE	DAPR	MDPR	PRCP	SNOW	SNWD
GHCND:USC00417388	RAINBOW TX US	197.5	32.26194	-97.70639	20070302	9999	9999	0	0	0
GHCND:USC00417388	RAINBOW TX US	197.5	32.26194	-97.70639	20070303	9999	9999	0	0	0
GHCND:USC00417388	RAINBOW TX US	197.5	32.26194	-97.70639	20070304	9999	9999	0	0	0
GHCND:USC00417388	RAINBOW TX US	197.5	32.26194	-97.70639	20070305	9999	9999	0	0	0
GHCND:USC00417388	RAINBOW TX US	197.5	32.26194	-97.70639	20070306	9999	9999	0	0	0
GHCND:USC00417388	RAINBOW TX US	197.5	32.26194	-97.70639	20070307	9999	9999	0	0	0
GHCND:USC00417388	RAINBOW TX US	197.5	32.26194	-97.70639	20070308	9999	9999	0	0	0
GHCND:USC00417388	RAINBOW TX US	197.5	32.26194	-97.70639	20070309	9999	9999	0	0	0
GHCND:USC00417388	RAINBOW TX US	197.5	32.26194	-97.70639	20070310	9999	9999	0	0	0
GHCND:USC00417388	RAINBOW TX US	197.5	32.26194	-97.70639	20070311	9999	9999	0	0	0
GHCND:USC00417388	RAINBOW TX US	197.5	32.26194	-97.70639	20070312	9999	9999	244	0	0
GHCND:USC00417388	RAINBOW TX US	197.5	32.26194	-97.70639	20070313	9999	9999	0	0	0
GHCND:USC00417388	RAINBOW TX US	197.5	32.26194	-97.70639	20070314	9999	9999	18	0	0
GHCND:USC00417388	RAINBOW TX US	197.5	32.26194	-97.70639	20070315	9999	9999	15	0	0
GHCND:USC00417388	RAINBOW TX US	197.5	32.26194	-97.70639	20070316	9999	9999	0	0	0
GHCND:USC00417388	RAINBOW TX US	197.5	32.26194	-97.70639	20070317	9999	9999	0	0	0
GHCND:USC00417388	RAINBOW TX US	197.5	32.26194	-97.70639	20070318	9999	9999	0	0	0
GHCND:USC00417388	RAINBOW TX US	197.5	32.26194	-97.70639	20070319	9999	9999	0	0	0
GHCND:USC00417388	RAINBOW TX US	197.5	32.26194	-97.70639	20070320	9999	9999	0	0	0
GHCND:USC00417388	RAINBOW TX US	197.5	32.26194	-97.70639	20070321	9999	9999	3	0	0
GHCND:USC00417388	RAINBOW TX US	197.5	32.26194	-97.70639	20070322	9999	9999	0	0	0
GHCND:USC00417388	RAINBOW TX US	197.5	32.26194	-97.70639	20070323	9999	9999	5	0	0
GHCND:USC00417388	RAINBOW TX US	197.5	32.26194	-97.70639	20070324	9999	9999	0	0	0
GHCND:USC00417388	RAINBOW TX US	197.5	32.26194	-97.70639	20070325	9999	9999	0	0	0
GHCND:USC00417388	RAINBOW TX US	197.5	32.26194	-97.70639	20070326	9999	9999	18	0	0
GHCND:USC00417388	RAINBOW TX US	197.5	32.26194	-97.70639	20070327	9999	9999	241	0	0
GHCND:USC00417388	RAINBOW TX US	197.5	32.26194	-97.70639	20070328	9999	9999	0	0	0
GHCND:USC00417388	RAINBOW TX US	197.5	32.26194	-97.70639	20070329	9999	9999	23	0	0
GHCND:USC00417388	RAINBOW TX US	197.5	32.26194	-97.70639	20070330	9999	9999	340	0	0
GHCND:USC00417388	RAINBOW TX US	197.5	32.26194	-97.70639	20070331	9999	9999	533	0	0
GHCND:USC00417388	RAINBOW TX US	197.5	32.26194	-97.70639	20070401	9999	9999	0	0	0
GHCND:USC00417388	RAINBOW TX US	197.5	32.26194	-97.70639	20070402	9999	9999	0	0	0
GHCND:USC00417388	RAINBOW TX US	197.5	32.26194	-97.70639	20070403	9999	9999	0	0	0
GHCND:USC00417388	RAINBOW TX US	197.5	32.26194	-97.70639	20070404	9999	9999	361	0	0
GHCND:USC00417388	RAINBOW TX US	197.5	32.26194	-97.70639	20070405	9999	9999	0	0	0
GHCND:USC00417388	RAINBOW TX US	197.5	32.26194	-97.70639	20070406	9999	9999	0	0	0
GHCND:USC00417388	RAINBOW TX US	197.5	32.26194	-97.70639	20070407	9999	9999	0	0	0
GHCND:USC00417388	RAINBOW TX US	197.5	32.26194	-97.70639	20070408	9999	9999	51	0	0
GHCND:USC00417388	RAINBOW TX US	197.5	32.26194	-97.70639	20070409	9999	9999	3	0	0
GHCND:USC00417388	RAINBOW TX US	197.5	32.26194	-97.70639	20070410	9999	9999	10	0	0
GHCND:USC00417388	RAINBOW TX US	197.5	32.26194	-97.70639	20070411	9999	9999	0	0	0

STATION	STATION_NAME	ELEVATION	LATITUDE	LONGITUDE	DATE	DAPR	MDPR	PRCP	SNOW	SNWD
GHCND:USC00417388	RAINBOW TX US	197.5	32.26194	-97.70639	20070412	9999	9999	0	0	0
GHCND:USC00417388	RAINBOW TX US	197.5	32.26194	-97.70639	20070413	9999	9999	0	0	0
GHCND:USC00417388	RAINBOW TX US	197.5	32.26194	-97.70639	20070414	9999	9999	61	0	0
GHCND:USC00417388	RAINBOW TX US	197.5	32.26194	-97.70639	20070415	9999	9999	0	0	0
GHCND:USC00417388	RAINBOW TX US	197.5	32.26194	-97.70639	20070416	9999	9999	0	0	0
GHCND:USC00417388	RAINBOW TX US	197.5	32.26194	-97.70639	20070417	9999	9999	0	0	0
GHCND:USC00417388	RAINBOW TX US	197.5	32.26194	-97.70639	20070418	9999	9999	109	0	0
GHCND:USC00417388	RAINBOW TX US	197.5	32.26194	-97.70639	20070419	9999	9999	0	0	0
GHCND:USC00417388	RAINBOW TX US	197.5	32.26194	-97.70639	20070420	9999	9999	0	0	0
GHCND:USC00417388	RAINBOW TX US	197.5	32.26194	-97.70639	20070421	9999	9999	0	0	0
GHCND:USC00417388	RAINBOW TX US	197.5	32.26194	-97.70639	20070422	9999	9999	0	0	0
GHCND:USC00417388	RAINBOW TX US	197.5	32.26194	-97.70639	20070423	9999	9999	0	0	0
GHCND:USC00417388	RAINBOW TX US	197.5	32.26194	-97.70639	20070424	9999	9999	0	0	0
GHCND:USC00417388	RAINBOW TX US	197.5	32.26194	-97.70639	20070425	9999	9999	150	0	0
GHCND:USC00417388	RAINBOW TX US	197.5	32.26194	-97.70639	20070426	9999	9999	0	0	0
GHCND:USC00417388	RAINBOW TX US	197.5	32.26194	-97.70639	20070427	9999	9999	0	0	0
GHCND:USC00417388	RAINBOW TX US	197.5	32.26194	-97.70639	20070428	9999	9999	0	0	0
GHCND:USC00417388	RAINBOW TX US	197.5	32.26194	-97.70639	20070429	9999	9999	0	0	0
GHCND:USC00417388	RAINBOW TX US	197.5	32.26194	-97.70639	20070430	9999	9999	0	0	0
GHCND:USC00417388	RAINBOW TX US	197.5	32.26194	-97.70639	20070501	9999	9999	792	0	0
GHCND:USC00417388	RAINBOW TX US	197.5	32.26194	-97.70639	20070502	9999	9999	79	0	0
GHCND:USC00417388	RAINBOW TX US	197.5	32.26194	-97.70639	20070503	9999	9999	292	0	0
GHCND:USC00417388	RAINBOW TX US	197.5	32.26194	-97.70639	20070504	9999	9999	0	0	0
GHCND:USC00417388	RAINBOW TX US	197.5	32.26194	-97.70639	20070505	9999	9999	0	0	0
GHCND:USC00417388	RAINBOW TX US	197.5	32.26194	-97.70639	20070506	9999	9999	0	0	0
GHCND:USC00417388	RAINBOW TX US	197.5	32.26194	-97.70639	20070507	9999	9999	8	0	0
GHCND:USC00417388	RAINBOW TX US	197.5	32.26194	-97.70639	20070508	9999	9999	0	0	0
GHCND:USC00417388	RAINBOW TX US	197.5	32.26194	-97.70639	20070509	9999	9999	30	0	0
GHCND:USC00417388	RAINBOW TX US	197.5	32.26194	-97.70639	20070510	9999	9999	5	0	0
GHCND:USC00417388	RAINBOW TX US	197.5	32.26194	-97.70639	20070511	9999	9999	25	0	0
GHCND:USC00417388	RAINBOW TX US	197.5	32.26194	-97.70639	20070512	9999	9999	0	0	0
GHCND:USC00417388	RAINBOW TX US	197.5	32.26194	-97.70639	20070513	9999	9999	18	0	0
GHCND:USC00417388	RAINBOW TX US	197.5	32.26194	-97.70639	20070514	9999	9999	18	0	0
GHCND:USC00417388	RAINBOW TX US	197.5	32.26194	-97.70639	20070515	9999	9999	20	0	0
GHCND:USC00417388	RAINBOW TX US	197.5	32.26194	-97.70639	20070516	9999	9999	0	0	0
GHCND:USC00417388	RAINBOW TX US	197.5	32.26194	-97.70639	20070517	9999	9999	0	0	0
GHCND:USC00417388	RAINBOW TX US	197.5	32.26194	-97.70639	20070518	9999	9999	0	0	0
GHCND:USC00417388	RAINBOW TX US	197.5	32.26194	-97.70639	20070519	9999	9999	0	0	0
GHCND:USC00417388	RAINBOW TX US	197.5	32.26194	-97.70639	20070520	9999	9999	0	0	0
GHCND:USC00417388	RAINBOW TX US	197.5	32.26194	-97.70639	20070521	9999	9999	0	0	0
GHCND:USC00417388	RAINBOW TX US	197.5	32.26194	-97.70639	20070522	9999	9999	0	0	0



STATION	STATION_NAME	ELEVATION	LATITUDE	LONGITUDE	DATE	DAPR	MDPR	PRCP	SNOW	SNWD
GHCND:USC00417388	RAINBOW TX US	197.5	32.26194	-97.70639	20070523	9999	9999	0	0	0
GHCND:USC00417388	RAINBOW TX US	197.5	32.26194	-97.70639	20070524	9999	9999	0	0	0
GHCND:USC00417388	RAINBOW TX US	197.5	32.26194	-97.70639	20070525	9999	9999	132	0	0
GHCND:USC00417388	RAINBOW TX US	197.5	32.26194	-97.70639	20070526	9999	9999	432	0	0
GHCND:USC00417388	RAINBOW TX US	197.5	32.26194	-97.70639	20070527	9999	9999	76	0	0
GHCND:USC00417388	RAINBOW TX US	197.5	32.26194	-97.70639	20070528	9999	9999	203	0	0
GHCND:USC00417388	RAINBOW TX US	197.5	32.26194	-97.70639	20070529	9999	9999	61	0	0
GHCND:USC00417388	RAINBOW TX US	197.5	32.26194	-97.70639	20070530	9999	9999	315	0	0
GHCND:USC00417388	RAINBOW TX US	197.5	32.26194	-97.70639	20070531	9999	9999	119	0	0
GHCND:USC00417388	RAINBOW TX US	197.5	32.26194	-97.70639	20070601	9999	9999	0	0	0
GHCND:USC00417388	RAINBOW TX US	197.5	32.26194	-97.70639	20070602	9999	9999	318	0	0
GHCND:USC00417388	RAINBOW TX US	197.5	32.26194	-97.70639	20070603	9999	9999	0	0	0
GHCND:USC00417388	RAINBOW TX US	197.5	32.26194	-97.70639	20070604	9999	9999	127	0	0
GHCND:USC00417388	RAINBOW TX US	197.5	32.26194	-97.70639	20070605	9999	9999	0	0	0
GHCND:USC00417388	RAINBOW TX US	197.5	32.26194	-97.70639	20070606	9999	9999	0	0	0
GHCND:USC00417388	RAINBOW TX US	197.5	32.26194	-97.70639	20070607	9999	9999	0	0	0
GHCND:USC00417388	RAINBOW TX US	197.5	32.26194	-97.70639	20070608	9999	9999	0	0	0
GHCND:USC00417388	RAINBOW TX US	197.5	32.26194	-97.70639	20070609	9999	9999	0	0	0
GHCND:USC00417388	RAINBOW TX US	197.5	32.26194	-97.70639	20070610	9999	9999	0	0	0
GHCND:USC00417388	RAINBOW TX US	197.5	32.26194	-97.70639	20070611	9999	9999	0	0	0
GHCND:USC00417388	RAINBOW TX US	197.5	32.26194	-97.70639	20070612	9999	9999	0	0	0
GHCND:USC00417388	RAINBOW TX US	197.5	32.26194	-97.70639	20070613	9999	9999	0	0	0
GHCND:USC00417388	RAINBOW TX US	197.5	32.26194	-97.70639	20070614	9999	9999	0	0	0
GHCND:USC00417388	RAINBOW TX US	197.5	32.26194	-97.70639	20070615	9999	9999	132	0	0
GHCND:USC00417388	RAINBOW TX US	197.5	32.26194	-97.70639	20070616	9999	9999	56	0	0
GHCND:USC00417388	RAINBOW TX US	197.5	32.26194	-97.70639	20070617	9999	9999	305	0	0
GHCND:USC00417388	RAINBOW TX US	197.5	32.26194	-97.70639	20070618	9999	9999	61	0	0
GHCND:USC00417388	RAINBOW TX US	197.5	32.26194	-97.70639	20070619	9999	9999	0	0	0
GHCND:USC00417388	RAINBOW TX US	197.5	32.26194	-97.70639	20070620	9999	9999	25	0	0
GHCND:USC00417388	RAINBOW TX US	197.5	32.26194	-97.70639	20070621	9999	9999	0	0	0
GHCND:USC00417388	RAINBOW TX US	197.5	32.26194	-97.70639	20070622	9999	9999	0	0	0
GHCND:USC00417388	RAINBOW TX US	197.5	32.26194	-97.70639	20070623	9999	9999	0	0	0
GHCND:USC00417388	RAINBOW TX US	197.5	32.26194	-97.70639	20070624	9999	9999	0	0	0
GHCND:USC00417388	RAINBOW TX US	197.5	32.26194	-97.70639	20070625	9999	9999	0	0	0
GHCND:USC00417388	RAINBOW TX US	197.5	32.26194	-97.70639	20070626	9999	9999	287	0	0
GHCND:USC00417388	RAINBOW TX US	197.5	32.26194	-97.70639	20070627	9999	9999	732	0	0
GHCND:USC00417388	RAINBOW TX US	197.5	32.26194	-97.70639	20070628	9999	9999	343	0	0
GHCND:USC00417388	RAINBOW TX US	197.5	32.26194	-97.70639	20070629	9999	9999	170	0	0
GHCND:USC00417388	RAINBOW TX US	197.5	32.26194	-97.70639	20070630	9999	9999	152	0	0
GHCND:USC00417388	RAINBOW TX US	197.5	32.26194	-97.70639	20070701	9999	9999	51	0	0
GHCND:USC00417388	RAINBOW TX US	197.5	32.26194	-97.70639	20070702	9999	9999	406	0	0

STATION	STATION_NAME	ELEVATION	LATITUDE	LONGITUDE	DATE	DAPR	MDPR	PRCP	SNOW	SNWD
GHCND:USC00417388	RAINBOW TX US	197.5	32.26194	-97.70639	20070703	9999	9999	13	0	0
GHCND:USC00417388	RAINBOW TX US	197.5	32.26194	-97.70639	20070704	9999	9999	30	0	0
GHCND:USC00417388	RAINBOW TX US	197.5	32.26194	-97.70639	20070705	9999	9999	13	0	0
GHCND:USC00417388	RAINBOW TX US	197.5	32.26194	-97.70639	20070706	9999	9999	15	0	0
GHCND:USC00417388	RAINBOW TX US	197.5	32.26194	-97.70639	20070707	9999	9999	0	0	0
GHCND:USC00417388	RAINBOW TX US	197.5	32.26194	-97.70639	20070708	9999	9999	0	0	0
GHCND:USC00417388	RAINBOW TX US	197.5	32.26194	-97.70639	20070709	9999	9999	541	0	0
GHCND:USC00417388	RAINBOW TX US	197.5	32.26194	-97.70639	20070710	9999	9999	0	0	0
GHCND:USC00417388	RAINBOW TX US	197.5	32.26194	-97.70639	20070711	9999	9999	0	0	0
GHCND:USC00417388	RAINBOW TX US	197.5	32.26194	-97.70639	20070712	9999	9999	0	0	0
GHCND:USC00417388	RAINBOW TX US	197.5	32.26194	-97.70639	20070713	9999	9999	0	0	0
GHCND:USC00417388	RAINBOW TX US	197.5	32.26194	-97.70639	20070714	9999	9999	0	0	0
GHCND:USC00417388	RAINBOW TX US	197.5	32.26194	-97.70639	20070715	9999	9999	0	0	0
GHCND:USC00417388	RAINBOW TX US	197.5	32.26194	-97.70639	20070716	9999	9999	0	0	0
GHCND:USC00417388	RAINBOW TX US	197.5	32.26194	-97.70639	20070717	9999	9999	0	0	0
GHCND:USC00417388	RAINBOW TX US	197.5	32.26194	-97.70639	20070718	9999	9999	0	0	0
GHCND:USC00417388	RAINBOW TX US	197.5	32.26194	-97.70639	20070719	9999	9999	0	0	0
GHCND:USC00417388	RAINBOW TX US	197.5	32.26194	-97.70639	20070720	9999	9999	0	0	0
GHCND:USC00417388	RAINBOW TX US	197.5	32.26194	-97.70639	20070721	9999	9999	20	0	0
GHCND:USC00417388	RAINBOW TX US	197.5	32.26194	-97.70639	20070722	9999	9999	76	0	0
GHCND:USC00417388	RAINBOW TX US	197.5	32.26194	-97.70639	20070723	9999	9999	0	0	0
GHCND:USC00417388	RAINBOW TX US	197.5	32.26194	-97.70639	20070724	9999	9999	340	0	0
GHCND:USC00417388	RAINBOW TX US	197.5	32.26194	-97.70639	20070725	9999	9999	0	0	0
GHCND:USC00417388	RAINBOW TX US	197.5	32.26194	-97.70639	20070726	9999	9999	0	0	0
GHCND:USC00417388	RAINBOW TX US	197.5	32.26194	-97.70639	20070727	9999	9999	56	0	0
GHCND:USC00417388	RAINBOW TX US	197.5	32.26194	-97.70639	20070728	9999	9999	0	0	0
GHCND:USC00417388	RAINBOW TX US	197.5	32.26194	-97.70639	20070729	9999	9999	0	0	0
GHCND:USC00417388	RAINBOW TX US	197.5	32.26194	-97.70639	20070730	9999	9999	0	0	0
GHCND:USC00417388	RAINBOW TX US	197.5	32.26194	-97.70639	20070731	9999	9999	10	0	0
GHCND:USC00417388	RAINBOW TX US	197.5	32.26194	-97.70639	20070801	9999	9999	5	0	0
GHCND:USC00417388	RAINBOW TX US	197.5	32.26194	-97.70639	20070802	9999	9999	8	0	0
GHCND:USC00417388	RAINBOW TX US	197.5	32.26194	-97.70639	20070803	9999	9999	358	0	0
GHCND:USC00417388	RAINBOW TX US	197.5	32.26194	-97.70639	20070804	9999	9999	0	0	0
GHCND:USC00417388	RAINBOW TX US	197.5	32.26194	-97.70639	20070805	9999	9999	0	0	0
GHCND:USC00417388	RAINBOW TX US	197.5	32.26194	-97.70639	20070806	9999	9999	0	0	0
GHCND:USC00417388	RAINBOW TX US	197.5	32.26194	-97.70639	20070807	9999	9999	0	0	0
GHCND:USC00417388	RAINBOW TX US	197.5	32.26194	-97.70639	20070808	9999	9999	0	0	0
GHCND:USC00417388	RAINBOW TX US	197.5	32.26194	-97.70639	20070809	9999	9999	0	0	0
GHCND:USC00417388	RAINBOW TX US	197.5	32.26194	-97.70639	20070810	9999	9999	0	0	0
GHCND:USC00417388	RAINBOW TX US	197.5	32.26194	-97.70639	20070811	9999	9999	0	0	0
GHCND:USC00417388	RAINBOW TX US	197.5	32.26194	-97.70639	20070812	9999	9999	0	0	0

STATION	STATION_NAME	ELEVATION	LATITUDE	LONGITUDE	DATE	DAPR	MDPR	PRCP	SNOW	SNWD
GHCND:USC00417388	RAINBOW TX US	197.5	32.26194	-97.70639	20070813	9999	9999	0	0	0
GHCND:USC00417388	RAINBOW TX US	197.5	32.26194	-97.70639	20070814	9999	9999	0	0	0
GHCND:USC00417388	RAINBOW TX US	197.5	32.26194	-97.70639	20070815	9999	9999	0	0	0
GHCND:USC00417388	RAINBOW TX US	197.5	32.26194	-97.70639	20070816	9999	9999	0	0	0
GHCND:USC00417388	RAINBOW TX US	197.5	32.26194	-97.70639	20070817	9999	9999	0	0	0
GHCND:USC00417388	RAINBOW TX US	197.5	32.26194	-97.70639	20070818	9999	9999	10	0	0
GHCND:USC00417388	RAINBOW TX US	197.5	32.26194	-97.70639	20070819	9999	9999	0	0	0
GHCND:USC00417388	RAINBOW TX US	197.5	32.26194	-97.70639	20070820	9999	9999	0	0	0
GHCND:USC00417388	RAINBOW TX US	197.5	32.26194	-97.70639	20070821	9999	9999	0	0	0
GHCND:USC00417388	RAINBOW TX US	197.5	32.26194	-97.70639	20070822	9999	9999	0	0	0
GHCND:USC00417388	RAINBOW TX US	197.5	32.26194	-97.70639	20070823	9999	9999	0	0	0
GHCND:USC00417388	RAINBOW TX US	197.5	32.26194	-97.70639	20070824	9999	9999	0	0	0
GHCND:USC00417388	RAINBOW TX US	197.5	32.26194	-97.70639	20070825	9999	9999	0	0	0
GHCND:USC00417388	RAINBOW TX US	197.5	32.26194	-97.70639	20070826	9999	9999	0	0	0
GHCND:USC00417388	RAINBOW TX US	197.5	32.26194	-97.70639	20070827	9999	9999	0	0	0
GHCND:USC00417388	RAINBOW TX US	197.5	32.26194	-97.70639	20070828	9999	9999	0	0	0
GHCND:USC00417388	RAINBOW TX US	197.5	32.26194	-97.70639	20070829	9999	9999	0	0	0
GHCND:USC00417388	RAINBOW TX US	197.5	32.26194	-97.70639	20070830	9999	9999	0	0	0
GHCND:USC00417388	RAINBOW TX US	197.5	32.26194	-97.70639	20070831	9999	9999	284	0	0
GHCND:USC00417388	RAINBOW TX US	197.5	32.26194	-97.70639	20070901	9999	9999	0	0	0
GHCND:USC00417388	RAINBOW TX US	197.5	32.26194	-97.70639	20070902	9999	9999	183	0	0
GHCND:USC00417388	RAINBOW TX US	197.5	32.26194	-97.70639	20070903	9999	9999	76	0	0
GHCND:USC00417388	RAINBOW TX US	197.5	32.26194	-97.70639	20070904	9999	9999	10	0	0
GHCND:USC00417388	RAINBOW TX US	197.5	32.26194	-97.70639	20070905	9999	9999	691	0	0
GHCND:USC00417388	RAINBOW TX US	197.5	32.26194	-97.70639	20070906	9999	9999	5	0	0
GHCND:USC00417388	RAINBOW TX US	197.5	32.26194	-97.70639	20070907	9999	9999	0	0	0
GHCND:USC00417388	RAINBOW TX US	197.5	32.26194	-97.70639	20070908	9999	9999	0	0	0
GHCND:USC00417388	RAINBOW TX US	197.5	32.26194	-97.70639	20070909	9999	9999	0	0	0
GHCND:USC00417388	RAINBOW TX US	197.5	32.26194	-97.70639	20070910	9999	9999	0	0	0
GHCND:USC00417388	RAINBOW TX US	197.5	32.26194	-97.70639	20070911	9999	9999	157	0	0
GHCND:USC00417388	RAINBOW TX US	197.5	32.26194	-97.70639	20070912	9999	9999	5	0	0
GHCND:USC00417388	RAINBOW TX US	197.5	32.26194	-97.70639	20070913	9999	9999	0	0	0
GHCND:USC00417388	RAINBOW TX US	197.5	32.26194	-97.70639	20070914	9999	9999	0	0	0
GHCND:USC00417388	RAINBOW TX US	197.5	32.26194	-97.70639	20070915	9999	9999	0	0	0
GHCND:USC00417388	RAINBOW TX US	197.5	32.26194	-97.70639	20070916	9999	9999	0	0	0
GHCND:USC00417388	RAINBOW TX US	197.5	32.26194	-97.70639	20070917	9999	9999	0	0	0
GHCND:USC00417388	RAINBOW TX US	197.5	32.26194	-97.70639	20070918	9999	9999	0	0	0
GHCND:USC00417388	RAINBOW TX US	197.5	32.26194	-97.70639	20070919	9999	9999	0	0	0
GHCND:USC00417388	RAINBOW TX US	197.5	32.26194	-97.70639	20070920	9999	9999	0	0	0
GHCND:USC00417388	RAINBOW TX US	197.5	32.26194	-97.70639	20070921	9999	9999	0	0	0
GHCND:USC00417388	RAINBOW TX US	197.5	32.26194	-97.70639	20070922	9999	9999	0	0	0

STATION	STATION_NAME	ELEVATION	LATITUDE	LONGITUDE	DATE	DAPR	MDPR	PRCP	SNOW	SNWD
GHCND:USC00417388	RAINBOW TX US	197.5	32.26194	-97.70639	20070923	9999	9999	0	0	0
GHCND:USC00417388	RAINBOW TX US	197.5	32.26194	-97.70639	20070924	9999	9999	0	0	0
GHCND:USC00417388	RAINBOW TX US	197.5	32.26194	-97.70639	20070925	9999	9999	0	0	0
GHCND:USC00417388	RAINBOW TX US	197.5	32.26194	-97.70639	20070926	9999	9999	0	0	0
GHCND:USC00417388	RAINBOW TX US	197.5	32.26194	-97.70639	20070927	9999	9999	0	0	0
GHCND:USC00417388	RAINBOW TX US	197.5	32.26194	-97.70639	20070928	9999	9999	0	0	0
GHCND:USC00417388	RAINBOW TX US	197.5	32.26194	-97.70639	20070929	9999	9999	0	0	0
GHCND:USC00417388	RAINBOW TX US	197.5	32.26194	-97.70639	20070930	9999	9999	0	0	0
GHCND:USC00417388	RAINBOW TX US	197.5	32.26194	-97.70639	20071001	9999	9999	0	0	0
GHCND:USC00417388	RAINBOW TX US	197.5	32.26194	-97.70639	20071002	9999	9999	0	0	0
GHCND:USC00417388	RAINBOW TX US	197.5	32.26194	-97.70639	20071003	9999	9999	0	0	0
GHCND:USC00417388	RAINBOW TX US	197.5	32.26194	-97.70639	20071004	9999	9999	69	0	0
GHCND:USC00417388	RAINBOW TX US	197.5	32.26194	-97.70639	20071005	9999	9999	0	0	0
GHCND:USC00417388	RAINBOW TX US	197.5	32.26194	-97.70639	20071006	9999	9999	0	0	0
GHCND:USC00417388	RAINBOW TX US	197.5	32.26194	-97.70639	20071007	9999	9999	0	0	0
GHCND:USC00417388	RAINBOW TX US	197.5	32.26194	-97.70639	20071008	9999	9999	0	0	0
GHCND:USC00417388	RAINBOW TX US	197.5	32.26194	-97.70639	20071009	9999	9999	180	0	0
GHCND:USC00417388	RAINBOW TX US	197.5	32.26194	-97.70639	20071010	9999	9999	0	0	0
GHCND:USC00417388	RAINBOW TX US	197.5	32.26194	-97.70639	20071011	9999	9999	0	0	0
GHCND:USC00417388	RAINBOW TX US	197.5	32.26194	-97.70639	20071012	9999	9999	0	0	0
GHCND:USC00417388	RAINBOW TX US	197.5	32.26194	-97.70639	20071013	9999	9999	0	0	0
GHCND:USC00417388	RAINBOW TX US	197.5	32.26194	-97.70639	20071014	9999	9999	0	0	0
GHCND:USC00417388	RAINBOW TX US	197.5	32.26194	-97.70639	20071015	9999	9999	419	0	0
GHCND:USC00417388	RAINBOW TX US	197.5	32.26194	-97.70639	20071016	9999	9999	91	0	0
GHCND:USC00417388	RAINBOW TX US	197.5	32.26194	-97.70639	20071017	9999	9999	5	0	0
GHCND:USC00417388	RAINBOW TX US	197.5	32.26194	-97.70639	20071018	9999	9999	0	0	0
GHCND:USC00417388	RAINBOW TX US	197.5	32.26194	-97.70639	20071019	9999	9999	0	0	0
GHCND:USC00417388	RAINBOW TX US	197.5	32.26194	-97.70639	20071020	9999	9999	0	0	0
GHCND:USC00417388	RAINBOW TX US	197.5	32.26194	-97.70639	20071021	9999	9999	0	0	0
GHCND:USC00417388	RAINBOW TX US	197.5	32.26194	-97.70639	20071022	9999	9999	91	0	0
GHCND:USC00417388	RAINBOW TX US	197.5	32.26194	-97.70639	20071023	9999	9999	53	0	0
GHCND:USC00417388	RAINBOW TX US	197.5	32.26194	-97.70639	20071024	9999	9999	0	0	0
GHCND:USC00417388	RAINBOW TX US	197.5	32.26194	-97.70639	20071025	9999	9999	0	0	0
GHCND:USC00417388	RAINBOW TX US	197.5	32.26194	-97.70639	20071026	9999	9999	0	0	0
GHCND:USC00417388	RAINBOW TX US	197.5	32.26194	-97.70639	20071027	9999	9999	0	0	0
GHCND:USC00417388	RAINBOW TX US	197.5	32.26194	-97.70639	20071028	9999	9999	0	0	0
GHCND:USC00417388	RAINBOW TX US	197.5	32.26194	-97.70639	20071029	9999	9999	0	0	0
GHCND:USC00417388	RAINBOW TX US	197.5	32.26194	-97.70639	20071030	9999	9999	0	0	0
GHCND:USC00417388	RAINBOW TX US	197.5	32.26194	-97.70639	20071031	9999	9999	0	0	0
GHCND:USC00417388	RAINBOW TX US	197.5	32.26194	-97.70639	20071101	9999	9999	0	0	0
GHCND:USC00417388	RAINBOW TX US	197.5	32.26194	-97.70639	20071102	9999	9999	0	0	0



STATION	STATION_NAME	ELEVATION	LATITUDE	LONGITUDE	DATE	DAPR	MDPR	PRCP	SNOW	SNWD
GHCND:USC00417388	RAINBOW TX US	197.5	32.26194	-97.70639	20071214	9999	9999	0	0	0
GHCND:USC00417388	RAINBOW TX US	197.5	32.26194	-97.70639	20071215	9999	9999	178	0	0
GHCND:USC00417388	RAINBOW TX US	197.5	32.26194	-97.70639	20071216	9999	9999	5	0	0
GHCND:USC00417388	RAINBOW TX US	197.5	32.26194	-97.70639	20071217	9999	9999	0	0	0
GHCND:USC00417388	RAINBOW TX US	197.5	32.26194	-97.70639	20071218	9999	9999	0	0	0
GHCND:USC00417388	RAINBOW TX US	197.5	32.26194	-97.70639	20071219	9999	9999	0	0	0
GHCND:USC00417388	RAINBOW TX US	197.5	32.26194	-97.70639	20071220	9999	9999	8	0	0
GHCND:USC00417388	RAINBOW TX US	197.5	32.26194	-97.70639	20071221	9999	9999	0	0	0
GHCND:USC00417388	RAINBOW TX US	197.5	32.26194	-97.70639	20071222	9999	9999	0	0	0
GHCND:USC00417388	RAINBOW TX US	197.5	32.26194	-97.70639	20071223	9999	9999	0	0	0
GHCND:USC00417388	RAINBOW TX US	197.5	32.26194	-97.70639	20071224	9999	9999	0	0	0
GHCND:USC00417388	RAINBOW TX US	197.5	32.26194	-97.70639	20071225	9999	9999	0	0	0
GHCND:USC00417388	RAINBOW TX US	197.5	32.26194	-97.70639	20071226	9999	9999	15	0	0
GHCND:USC00417388	RAINBOW TX US	197.5	32.26194	-97.70639	20071227	9999	9999	0	0	0
GHCND:USC00417388	RAINBOW TX US	197.5	32.26194	-97.70639	20071228	9999	9999	18	0	0
GHCND:USC00417388	RAINBOW TX US	197.5	32.26194	-97.70639	20071229	9999	9999	0	0	0
GHCND:USC00417388	RAINBOW TX US	197.5	32.26194	-97.70639	20071230	9999	9999	0	0	0
GHCND:USC00417388	RAINBOW TX US	197.5	32.26194	-97.70639	20071231	9999	9999	0	0	0
GHCND:USC00417388	RAINBOW TX US	197.5	32.26194	-97.70639	20080101	9999	9999	0	0	0
GHCND:USC00417388	RAINBOW TX US	197.5	32.26194	-97.70639	20080102	9999	9999	0	0	0
GHCND:USC00417388	RAINBOW TX US	197.5	32.26194	-97.70639	20080103	9999	9999	0	0	0
GHCND:USC00417388	RAINBOW TX US	197.5	32.26194	-97.70639	20080104	9999	9999	0	0	0
GHCND:USC00417388	RAINBOW TX US	197.5	32.26194	-97.70639	20080105	9999	9999	0	0	0
GHCND:USC00417388	RAINBOW TX US	197.5	32.26194	-97.70639	20080106	9999	9999	0	0	0
GHCND:USC00417388	RAINBOW TX US	197.5	32.26194	-97.70639	20080107	9999	9999	0	0	0
GHCND:USC00417388	RAINBOW TX US	197.5	32.26194	-97.70639	20080108	9999	9999	13	0	0
GHCND:USC00417388	RAINBOW TX US	197.5	32.26194	-97.70639	20080109	9999	9999	0	0	0
GHCND:USC00417388	RAINBOW TX US	197.5	32.26194	-97.70639	20080110	9999	9999	0	0	0
GHCND:USC00417388	RAINBOW TX US	197.5	32.26194	-97.70639	20080111	9999	9999	0	0	0
GHCND:USC00417388	RAINBOW TX US	197.5	32.26194	-97.70639	20080112	9999	9999	0	0	0
GHCND:USC00417388	RAINBOW TX US	197.5	32.26194	-97.70639	20080113	9999	9999	0	0	0
GHCND:USC00417388	RAINBOW TX US	197.5	32.26194	-97.70639	20080114	9999	9999	0	0	0
GHCND:USC00417388	RAINBOW TX US	197.5	32.26194	-97.70639	20080115	9999	9999	0	0	0
GHCND:USC00417388	RAINBOW TX US	197.5	32.26194	-97.70639	20080116	9999	9999	0	0	0
GHCND:USC00417388	RAINBOW TX US	197.5	32.26194	-97.70639	20080117	9999	9999	0	0	0
GHCND:USC00417388	RAINBOW TX US	197.5	32.26194	-97.70639	20080118	9999	9999	0	0	0
GHCND:USC00417388	RAINBOW TX US	197.5	32.26194	-97.70639	20080119	9999	9999	10	0	0
GHCND:USC00417388	RAINBOW TX US	197.5	32.26194	-97.70639	20080120	9999	9999	0	0	0
GHCND:USC00417388	RAINBOW TX US	197.5	32.26194	-97.70639	20080121	9999	9999	0	0	0
GHCND:USC00417388	RAINBOW TX US	197.5	32.26194	-97.70639	20080122	9999	9999	20	0	0
GHCND:USC00417388	RAINBOW TX US	197.5	32.26194	-97.70639	20080123	9999	9999	3	0	0

STATION	STATION_NAME	ELEVATION	LATITUDE	LONGITUDE	DATE	DAPR	MDPR	PRCP	SNOW	SNWD
GHCND:USC00417388	RAINBOW TX US	197.5	32.26194	-97.70639	20080124	9999	9999	0	0	0
GHCND:USC00417388	RAINBOW TX US	197.5	32.26194	-97.70639	20080125	9999	9999	86	0	0
GHCND:USC00417388	RAINBOW TX US	197.5	32.26194	-97.70639	20080126	9999	9999	130	0	0
GHCND:USC00417388	RAINBOW TX US	197.5	32.26194	-97.70639	20080127	9999	9999	3	0	0
GHCND:USC00417388	RAINBOW TX US	197.5	32.26194	-97.70639	20080128	9999	9999	0	0	0
GHCND:USC00417388	RAINBOW TX US	197.5	32.26194	-97.70639	20080129	9999	9999	0	0	0
GHCND:USC00417388	RAINBOW TX US	197.5	32.26194	-97.70639	20080130	9999	9999	0	0	0
GHCND:USC00417388	RAINBOW TX US	197.5	32.26194	-97.70639	20080131	9999	9999	0	0	0
GHCND:USC00417388	RAINBOW TX US	197.5	32.26194	-97.70639	20080201	9999	9999	0	0	0
GHCND:USC00417388	RAINBOW TX US	197.5	32.26194	-97.70639	20080202	9999	9999	0	0	0
GHCND:USC00417388	RAINBOW TX US	197.5	32.26194	-97.70639	20080203	9999	9999	0	0	0
GHCND:USC00417388	RAINBOW TX US	197.5	32.26194	-97.70639	20080204	9999	9999	0	0	0
GHCND:USC00417388	RAINBOW TX US	197.5	32.26194	-97.70639	20080205	9999	9999	46	0	0
GHCND:USC00417388	RAINBOW TX US	197.5	32.26194	-97.70639	20080206	9999	9999	0	0	0
GHCND:USC00417388	RAINBOW TX US	197.5	32.26194	-97.70639	20080207	9999	9999	0	0	0
GHCND:USC00417388	RAINBOW TX US	197.5	32.26194	-97.70639	20080208	9999	9999	0	0	0
GHCND:USC00417388	RAINBOW TX US	197.5	32.26194	-97.70639	20080209	9999	9999	0	0	0
GHCND:USC00417388	RAINBOW TX US	197.5	32.26194	-97.70639	20080210	9999	9999	0	0	0
GHCND:USC00417388	RAINBOW TX US	197.5	32.26194	-97.70639	20080211	9999	9999	0	0	0
GHCND:USC00417388	RAINBOW TX US	197.5	32.26194	-97.70639	20080212	9999	9999	104	0	0
GHCND:USC00417388	RAINBOW TX US	197.5	32.26194	-97.70639	20080213	9999	9999	0	0	0
GHCND:USC00417388	RAINBOW TX US	197.5	32.26194	-97.70639	20080214	9999	9999	0	0	0
GHCND:USC00417388	RAINBOW TX US	197.5	32.26194	-97.70639	20080215	9999	9999	0	0	0
GHCND:USC00417388	RAINBOW TX US	197.5	32.26194	-97.70639	20080216	9999	9999	51	0	0
GHCND:USC00417388	RAINBOW TX US	197.5	32.26194	-97.70639	20080217	9999	9999	25	0	0
GHCND:USC00417388	RAINBOW TX US	197.5	32.26194	-97.70639	20080218	9999	9999	0	0	0
GHCND:USC00417388	RAINBOW TX US	197.5	32.26194	-97.70639	20080219	9999	9999	0	0	0
GHCND:USC00417388	RAINBOW TX US	197.5	32.26194	-97.70639	20080220	9999	9999	0	0	0
GHCND:USC00417388	RAINBOW TX US	197.5	32.26194	-97.70639	20080221	9999	9999	8	0	0
GHCND:USC00417388	RAINBOW TX US	197.5	32.26194	-97.70639	20080222	9999	9999	0	0	0
GHCND:USC00417388	RAINBOW TX US	197.5	32.26194	-97.70639	20080223	9999	9999	0	0	0
GHCND:USC00417388	RAINBOW TX US	197.5	32.26194	-97.70639	20080224	9999	9999	0	0	0
GHCND:USC00417388	RAINBOW TX US	197.5	32.26194	-97.70639	20080225	9999	9999	0	0	0
GHCND:USC00417388	RAINBOW TX US	197.5	32.26194	-97.70639	20080226	9999	9999	0	0	0
GHCND:USC00417388	RAINBOW TX US	197.5	32.26194	-97.70639	20080227	9999	9999	0	0	0
GHCND:USC00417388	RAINBOW TX US	197.5	32.26194	-97.70639	20080228	9999	9999	0	0	0
GHCND:USC00417388	RAINBOW TX US	197.5	32.26194	-97.70639	20080229	9999	9999	0	0	0
GHCND:USC00417388	RAINBOW TX US	197.5	32.26194	-97.70639	20080301	9999	9999	0	0	0
GHCND:USC00417388	RAINBOW TX US	197.5	32.26194	-97.70639	20080302	9999	9999	0	0	0
GHCND:USC00417388	RAINBOW TX US	197.5	32.26194	-97.70639	20080303	9999	9999	218	0	0
GHCND:USC00417388	RAINBOW TX US	197.5	32.26194	-97.70639	20080304	9999	9999	28	0	0

STATION	STATION_NAME	ELEVATION	LATITUDE	LONGITUDE	DATE	DAPR	MDPR	PRCP	SNOW	SNWD
GHCND:USC00417388	RAINBOW TX US	197.5	32.26194	-97.70639	20080305	9999	9999	0	0	0
GHCND:USC00417388	RAINBOW TX US	197.5	32.26194	-97.70639	20080306	9999	9999	0	0	0
GHCND:USC00417388	RAINBOW TX US	197.5	32.26194	-97.70639	20080307	9999	9999	104	0	0
GHCND:USC00417388	RAINBOW TX US	197.5	32.26194	-97.70639	20080308	9999	9999	0	0	0
GHCND:USC00417388	RAINBOW TX US	197.5	32.26194	-97.70639	20080309	9999	9999	0	0	0
GHCND:USC00417388	RAINBOW TX US	197.5	32.26194	-97.70639	20080310	9999	9999	99	0	0
GHCND:USC00417388	RAINBOW TX US	197.5	32.26194	-97.70639	20080311	9999	9999	8	0	0
GHCND:USC00417388	RAINBOW TX US	197.5	32.26194	-97.70639	20080312	9999	9999	0	0	0
GHCND:USC00417388	RAINBOW TX US	197.5	32.26194	-97.70639	20080313	9999	9999	0	0	0
GHCND:USC00417388	RAINBOW TX US	197.5	32.26194	-97.70639	20080314	9999	9999	0	0	0
GHCND:USC00417388	RAINBOW TX US	197.5	32.26194	-97.70639	20080315	9999	9999	0	0	0
GHCND:USC00417388	RAINBOW TX US	197.5	32.26194	-97.70639	20080316	9999	9999	0	0	0
GHCND:USC00417388	RAINBOW TX US	197.5	32.26194	-97.70639	20080317	9999	9999	0	0	0
GHCND:USC00417388	RAINBOW TX US	197.5	32.26194	-97.70639	20080318	9999	9999	38	0	0
GHCND:USC00417388	RAINBOW TX US	197.5	32.26194	-97.70639	20080319	9999	9999	500	0	0
GHCND:USC00417388	RAINBOW TX US	197.5	32.26194	-97.70639	20080320	9999	9999	0	0	0
GHCND:USC00417388	RAINBOW TX US	197.5	32.26194	-97.70639	20080321	9999	9999	0	0	0
GHCND:USC00417388	RAINBOW TX US	197.5	32.26194	-97.70639	20080322	9999	9999	0	0	0
GHCND:USC00417388	RAINBOW TX US	197.5	32.26194	-97.70639	20080323	9999	9999	0	0	0
GHCND:USC00417388	RAINBOW TX US	197.5	32.26194	-97.70639	20080324	9999	9999	0	0	0
GHCND:USC00417388	RAINBOW TX US	197.5	32.26194	-97.70639	20080325	9999	9999	0	0	0
GHCND:USC00417388	RAINBOW TX US	197.5	32.26194	-97.70639	20080326	9999	9999	0	0	0
GHCND:USC00417388	RAINBOW TX US	197.5	32.26194	-97.70639	20080327	9999	9999	0	0	0
GHCND:USC00417388	RAINBOW TX US	197.5	32.26194	-97.70639	20080328	9999	9999	0	0	0
GHCND:USC00417388	RAINBOW TX US	197.5	32.26194	-97.70639	20080329	9999	9999	0	0	0
GHCND:USC00417388	RAINBOW TX US	197.5	32.26194	-97.70639	20080330	9999	9999	0	0	0
GHCND:USC00417388	RAINBOW TX US	197.5	32.26194	-97.70639	20080331	9999	9999	0	0	0
GHCND:USC00417388	RAINBOW TX US	197.5	32.26194	-97.70639	20080401	9999	9999	23	0	0
GHCND:USC00417388	RAINBOW TX US	197.5	32.26194	-97.70639	20080402	9999	9999	0	0	0
GHCND:USC00417388	RAINBOW TX US	197.5	32.26194	-97.70639	20080403	9999	9999	0	0	0
GHCND:USC00417388	RAINBOW TX US	197.5	32.26194	-97.70639	20080404	9999	9999	104	0	0
GHCND:USC00417388	RAINBOW TX US	197.5	32.26194	-97.70639	20080405	9999	9999	0	0	0
GHCND:USC00417388	RAINBOW TX US	197.5	32.26194	-97.70639	20080406	9999	9999	0	0	0
GHCND:USC00417388	RAINBOW TX US	197.5	32.26194	-97.70639	20080407	9999	9999	0	0	0
GHCND:USC00417388	RAINBOW TX US	197.5	32.26194	-97.70639	20080408	9999	9999	0	0	0
GHCND:USC00417388	RAINBOW TX US	197.5	32.26194	-97.70639	20080409	9999	9999	5	0	0
GHCND:USC00417388	RAINBOW TX US	197.5	32.26194	-97.70639	20080410	9999	9999	122	0	0
GHCND:USC00417388	RAINBOW TX US	197.5	32.26194	-97.70639	20080411	9999	9999	0	0	0
GHCND:USC00417388	RAINBOW TX US	197.5	32.26194	-97.70639	20080412	9999	9999	0	0	0
GHCND:USC00417388	RAINBOW TX US	197.5	32.26194	-97.70639	20080413	9999	9999	0	0	0
GHCND:USC00417388	RAINBOW TX US	197.5	32.26194	-97.70639	20080414	9999	9999	0	0	0



STATION	STATION_NAME	ELEVATION	LATITUDE	LONGITUDE	DATE	DAPR	MDPR	PRCP	SNOW	SNWD
GHCND:USC00417388	RAINBOW TX US	197.5	32.26194	-97.70639	20080415	9999	9999	0	0	0
GHCND:USC00417388	RAINBOW TX US	197.5	32.26194	-97.70639	20080416	9999	9999	0	0	0
GHCND:USC00417388	RAINBOW TX US	197.5	32.26194	-97.70639	20080417	9999	9999	0	0	0
GHCND:USC00417388	RAINBOW TX US	197.5	32.26194	-97.70639	20080418	9999	9999	152	0	0
GHCND:USC00417388	RAINBOW TX US	197.5	32.26194	-97.70639	20080419	9999	9999	0	0	0
GHCND:USC00417388	RAINBOW TX US	197.5	32.26194	-97.70639	20080420	9999	9999	0	0	0
GHCND:USC00417388	RAINBOW TX US	197.5	32.26194	-97.70639	20080421	9999	9999	0	0	0
GHCND:USC00417388	RAINBOW TX US	197.5	32.26194	-97.70639	20080422	9999	9999	0	0	0
GHCND:USC00417388	RAINBOW TX US	197.5	32.26194	-97.70639	20080423	9999	9999	0	0	0
GHCND:USC00417388	RAINBOW TX US	197.5	32.26194	-97.70639	20080424	9999	9999	831	0	0
GHCND:USC00417388	RAINBOW TX US	197.5	32.26194	-97.70639	20080425	9999	9999	0	0	0
GHCND:USC00417388	RAINBOW TX US	197.5	32.26194	-97.70639	20080426	9999	9999	0	0	0
GHCND:USC00417388	RAINBOW TX US	197.5	32.26194	-97.70639	20080427	9999	9999	234	0	0
GHCND:USC00417388	RAINBOW TX US	197.5	32.26194	-97.70639	20080428	9999	9999	0	0	0
GHCND:USC00417388	RAINBOW TX US	197.5	32.26194	-97.70639	20080429	9999	9999	0	0	0
GHCND:USC00417388	RAINBOW TX US	197.5	32.26194	-97.70639	20080430	9999	9999	0	0	0
GHCND:USC00417388	RAINBOW TX US	197.5	32.26194	-97.70639	20080501	9999	9999	0	0	0
GHCND:USC00417388	RAINBOW TX US	197.5	32.26194	-97.70639	20080502	9999	9999	0	0	0
GHCND:USC00417388	RAINBOW TX US	197.5	32.26194	-97.70639	20080503	9999	9999	0	0	0
GHCND:USC00417388	RAINBOW TX US	197.5	32.26194	-97.70639	20080504	9999	9999	0	0	0
GHCND:USC00417388	RAINBOW TX US	197.5	32.26194	-97.70639	20080505	9999	9999	0	0	0
GHCND:USC00417388	RAINBOW TX US	197.5	32.26194	-97.70639	20080506	9999	9999	79	0	0
GHCND:USC00417388	RAINBOW TX US	197.5	32.26194	-97.70639	20080507	9999	9999	23	0	0
GHCND:USC00417388	RAINBOW TX US	197.5	32.26194	-97.70639	20080508	9999	9999	0	0	0
GHCND:USC00417388	RAINBOW TX US	197.5	32.26194	-97.70639	20080509	9999	9999	0	0	0
GHCND:USC00417388	RAINBOW TX US	197.5	32.26194	-97.70639	20080510	9999	9999	0	0	0
GHCND:USC00417388	RAINBOW TX US	197.5	32.26194	-97.70639	20080511	9999	9999	0	0	0
GHCND:USC00417388	RAINBOW TX US	197.5	32.26194	-97.70639	20080512	9999	9999	0	0	0
GHCND:USC00417388	RAINBOW TX US	197.5	32.26194	-97.70639	20080513	9999	9999	0	0	0
GHCND:USC00417388	RAINBOW TX US	197.5	32.26194	-97.70639	20080514	9999	9999	160	0	0
GHCND:USC00417388	RAINBOW TX US	197.5	32.26194	-97.70639	20080515	9999	9999	5	0	0
GHCND:USC00417388	RAINBOW TX US	197.5	32.26194	-97.70639	20080516	9999	9999	0	0	0
GHCND:USC00417388	RAINBOW TX US	197.5	32.26194	-97.70639	20080517	9999	9999	0	0	0
GHCND:USC00417388	RAINBOW TX US	197.5	32.26194	-97.70639	20080518	9999	9999	0	0	0
GHCND:USC00417388	RAINBOW TX US	197.5	32.26194	-97.70639	20080519	9999	9999	0	0	0
GHCND:USC00417388	RAINBOW TX US	197.5	32.26194	-97.70639	20080520	9999	9999	0	0	0
GHCND:USC00417388	RAINBOW TX US	197.5	32.26194	-97.70639	20080521	9999	9999	0	0	0
GHCND:USC00417388	RAINBOW TX US	197.5	32.26194	-97.70639	20080522	9999	9999	0	0	0
GHCND:USC00417388	RAINBOW TX US	197.5	32.26194	-97.70639	20080523	9999	9999	0	0	0
GHCND:USC00417388	RAINBOW TX US	197.5	32.26194	-97.70639	20080524	9999	9999	0	0	0
GHCND:USC00417388	RAINBOW TX US	197.5	32.26194	-97.70639	20080525	9999	9999	38	0	0



STATION	STATION_NAME	ELEVATION	LATITUDE	LONGITUDE	DATE	DAPR	MDPR	PRCP	SNOW	SNWD
GHCND:USC00417388	RAINBOW TX US	197.5	32.26194	-97.70639	20080706	9999	9999	0	0	0
GHCND:USC00417388	RAINBOW TX US	197.5	32.26194	-97.70639	20080707	9999	9999	0	0	0
GHCND:USC00417388	RAINBOW TX US	197.5	32.26194	-97.70639	20080708	9999	9999	0	0	0
GHCND:USC00417388	RAINBOW TX US	197.5	32.26194	-97.70639	20080709	9999	9999	20	0	0
GHCND:USC00417388	RAINBOW TX US	197.5	32.26194	-97.70639	20080710	9999	9999	0	0	0
GHCND:USC00417388	RAINBOW TX US	197.5	32.26194	-97.70639	20080711	9999	9999	0	0	0
GHCND:USC00417388	RAINBOW TX US	197.5	32.26194	-97.70639	20080712	9999	9999	0	0	0
GHCND:USC00417388	RAINBOW TX US	197.5	32.26194	-97.70639	20080713	9999	9999	0	0	0
GHCND:USC00417388	RAINBOW TX US	197.5	32.26194	-97.70639	20080714	9999	9999	61	0	0
GHCND:USC00417388	RAINBOW TX US	197.5	32.26194	-97.70639	20080715	9999	9999	41	0	0
GHCND:USC00417388	RAINBOW TX US	197.5	32.26194	-97.70639	20080716	9999	9999	28	0	0
GHCND:USC00417388	RAINBOW TX US	197.5	32.26194	-97.70639	20080717	9999	9999	8	0	0
GHCND:USC00417388	RAINBOW TX US	197.5	32.26194	-97.70639	20080718	9999	9999	0	0	0
GHCND:USC00417388	RAINBOW TX US	197.5	32.26194	-97.70639	20080719	9999	9999	0	0	0
GHCND:USC00417388	RAINBOW TX US	197.5	32.26194	-97.70639	20080720	9999	9999	0	0	0
GHCND:USC00417388	RAINBOW TX US	197.5	32.26194	-97.70639	20080721	9999	9999	0	0	0
GHCND:USC00417388	RAINBOW TX US	197.5	32.26194	-97.70639	20080722	9999	9999	0	0	0
GHCND:USC00417388	RAINBOW TX US	197.5	32.26194	-97.70639	20080723	9999	9999	0	0	0
GHCND:USC00417388	RAINBOW TX US	197.5	32.26194	-97.70639	20080724	9999	9999	0	0	0
GHCND:USC00417388	RAINBOW TX US	197.5	32.26194	-97.70639	20080725	9999	9999	10	0	0
GHCND:USC00417388	RAINBOW TX US	197.5	32.26194	-97.70639	20080726	9999	9999	0	0	0
GHCND:USC00417388	RAINBOW TX US	197.5	32.26194	-97.70639	20080727	9999	9999	0	0	0
GHCND:USC00417388	RAINBOW TX US	197.5	32.26194	-97.70639	20080728	9999	9999	0	0	0
GHCND:USC00417388	RAINBOW TX US	197.5	32.26194	-97.70639	20080729	9999	9999	0	0	0
GHCND:USC00417388	RAINBOW TX US	197.5	32.26194	-97.70639	20080730	9999	9999	13	0	0
GHCND:USC00417388	RAINBOW TX US	197.5	32.26194	-97.70639	20080731	9999	9999	38	0	0
GHCND:USC00417388	RAINBOW TX US	197.5	32.26194	-97.70639	20080801	9999	9999	0	0	0
GHCND:USC00417388	RAINBOW TX US	197.5	32.26194	-97.70639	20080802	9999	9999	0	0	0
GHCND:USC00417388	RAINBOW TX US	197.5	32.26194	-97.70639	20080803	9999	9999	0	0	0
GHCND:USC00417388	RAINBOW TX US	197.5	32.26194	-97.70639	20080804	9999	9999	0	0	0
GHCND:USC00417388	RAINBOW TX US	197.5	32.26194	-97.70639	20080805	9999	9999	0	0	0
GHCND:USC00417388	RAINBOW TX US	197.5	32.26194	-97.70639	20080806	9999	9999	13	0	0
GHCND:USC00417388	RAINBOW TX US	197.5	32.26194	-97.70639	20080807	9999	9999	0	0	0
GHCND:USC00417388	RAINBOW TX US	197.5	32.26194	-97.70639	20080808	9999	9999	0	0	0
GHCND:USC00417388	RAINBOW TX US	197.5	32.26194	-97.70639	20080809	9999	9999	0	0	0
GHCND:USC00417388	RAINBOW TX US	197.5	32.26194	-97.70639	20080810	9999	9999	0	0	0
GHCND:USC00417388	RAINBOW TX US	197.5	32.26194	-97.70639	20080811	9999	9999	0	0	0
GHCND:USC00417388	RAINBOW TX US	197.5	32.26194	-97.70639	20080812	9999	9999	0	0	0
GHCND:USC00417388	RAINBOW TX US	197.5	32.26194	-97.70639	20080813	9999	9999	0	0	0
GHCND:USC00417388	RAINBOW TX US	197.5	32.26194	-97.70639	20080814	9999	9999	0	0	0
GHCND:USC00417388	RAINBOW TX US	197.5	32.26194	-97.70639	20080815	9999	9999	163	0	0

STATION	STATION_NAME	ELEVATION	LATITUDE	LONGITUDE	DATE	DAPR	MDPR	PRCP	SNOW	SNWD
GHCND:USC00417388	RAINBOW TX US	197.5	32.26194	-97.70639	20080816	9999	9999	20	0	0
GHCND:USC00417388	RAINBOW TX US	197.5	32.26194	-97.70639	20080817	9999	9999	8	0	0
GHCND:USC00417388	RAINBOW TX US	197.5	32.26194	-97.70639	20080818	9999	9999	33	0	0
GHCND:USC00417388	RAINBOW TX US	197.5	32.26194	-97.70639	20080819	9999	9999	902	0	0
GHCND:USC00417388	RAINBOW TX US	197.5	32.26194	-97.70639	20080820	9999	9999	51	0	0
GHCND:USC00417388	RAINBOW TX US	197.5	32.26194	-97.70639	20080821	9999	9999	8	0	0
GHCND:USC00417388	RAINBOW TX US	197.5	32.26194	-97.70639	20080822	9999	9999	0	0	0
GHCND:USC00417388	RAINBOW TX US	197.5	32.26194	-97.70639	20080823	9999	9999	0	0	0
GHCND:USC00417388	RAINBOW TX US	197.5	32.26194	-97.70639	20080824	9999	9999	0	0	0
GHCND:USC00417388	RAINBOW TX US	197.5	32.26194	-97.70639	20080825	9999	9999	0	0	0
GHCND:USC00417388	RAINBOW TX US	197.5	32.26194	-97.70639	20080826	9999	9999	0	0	0
GHCND:USC00417388	RAINBOW TX US	197.5	32.26194	-97.70639	20080827	9999	9999	0	0	0
GHCND:USC00417388	RAINBOW TX US	197.5	32.26194	-97.70639	20080828	9999	9999	0	0	0
GHCND:USC00417388	RAINBOW TX US	197.5	32.26194	-97.70639	20080829	9999	9999	0	0	0
GHCND:USC00417388	RAINBOW TX US	197.5	32.26194	-97.70639	20080830	9999	9999	0	0	0
GHCND:USC00417388	RAINBOW TX US	197.5	32.26194	-97.70639	20080831	9999	9999	142	0	0
GHCND:USC00417388	RAINBOW TX US	197.5	32.26194	-97.70639	20080901	9999	9999	5	0	0
GHCND:USC00417388	RAINBOW TX US	197.5	32.26194	-97.70639	20080902	9999	9999	0	0	0
GHCND:USC00417388	RAINBOW TX US	197.5	32.26194	-97.70639	20080903	9999	9999	0	0	0
GHCND:USC00417388	RAINBOW TX US	197.5	32.26194	-97.70639	20080904	9999	9999	0	0	0
GHCND:USC00417388	RAINBOW TX US	197.5	32.26194	-97.70639	20080905	9999	9999	0	0	0
GHCND:USC00417388	RAINBOW TX US	197.5	32.26194	-97.70639	20080906	9999	9999	0	0	0
GHCND:USC00417388	RAINBOW TX US	197.5	32.26194	-97.70639	20080907	9999	9999	0	0	0
GHCND:USC00417388	RAINBOW TX US	197.5	32.26194	-97.70639	20080908	9999	9999	0	0	0
GHCND:USC00417388	RAINBOW TX US	197.5	32.26194	-97.70639	20080909	9999	9999	244	0	0
GHCND:USC00417388	RAINBOW TX US	197.5	32.26194	-97.70639	20080910	9999	9999	267	0	0
GHCND:USC00417388	RAINBOW TX US	197.5	32.26194	-97.70639	20080911	9999	9999	8	0	0
GHCND:USC00417388	RAINBOW TX US	197.5	32.26194	-97.70639	20080912	9999	9999	0	0	0
GHCND:USC00417388	RAINBOW TX US	197.5	32.26194	-97.70639	20080913	9999	9999	0	0	0
GHCND:USC00417388	RAINBOW TX US	197.5	32.26194	-97.70639	20080914	9999	9999	86	0	0
GHCND:USC00417388	RAINBOW TX US	197.5	32.26194	-97.70639	20080915	9999	9999	0	0	0
GHCND:USC00417388	RAINBOW TX US	197.5	32.26194	-97.70639	20080916	9999	9999	0	0	0
GHCND:USC00417388	RAINBOW TX US	197.5	32.26194	-97.70639	20080917	9999	9999	0	0	0
GHCND:USC00417388	RAINBOW TX US	197.5	32.26194	-97.70639	20080918	9999	9999	0	0	0
GHCND:USC00417388	RAINBOW TX US	197.5	32.26194	-97.70639	20080919	9999	9999	0	0	0
GHCND:USC00417388	RAINBOW TX US	197.5	32.26194	-97.70639	20080920	9999	9999	0	0	0
GHCND:USC00417388	RAINBOW TX US	197.5	32.26194	-97.70639	20080921	9999	9999	0	0	0
GHCND:USC00417388	RAINBOW TX US	197.5	32.26194	-97.70639	20080922	9999	9999	0	0	0
GHCND:USC00417388	RAINBOW TX US	197.5	32.26194	-97.70639	20080923	9999	9999	0	0	0
GHCND:USC00417388	RAINBOW TX US	197.5	32.26194	-97.70639	20080924	9999	9999	0	0	0
GHCND:USC00417388	RAINBOW TX US	197.5	32.26194	-97.70639	20080925	9999	9999	0	0	0



STATION	STATION_NAME	ELEVATION	LATITUDE	LONGITUDE	DATE	DAPR	MDPR	PRCP	SNOW	SNWD
GHCND:USC00417388	RAINBOW TX US	197.5	32.26194	-97.70639	20081106	9999	9999	107	0	0
GHCND:USC00417388	RAINBOW TX US	197.5	32.26194	-97.70639	20081107	9999	9999	0	0	0
GHCND:USC00417388	RAINBOW TX US	197.5	32.26194	-97.70639	20081108	9999	9999	0	0	0
GHCND:USC00417388	RAINBOW TX US	197.5	32.26194	-97.70639	20081109	9999	9999	0	0	0
GHCND:USC00417388	RAINBOW TX US	197.5	32.26194	-97.70639	20081110	9999	9999	0	0	0
GHCND:USC00417388	RAINBOW TX US	197.5	32.26194	-97.70639	20081111	9999	9999	188	0	0
GHCND:USC00417388	RAINBOW TX US	197.5	32.26194	-97.70639	20081112	9999	9999	8	0	0
GHCND:USC00417388	RAINBOW TX US	197.5	32.26194	-97.70639	20081113	9999	9999	5	0	0
GHCND:USC00417388	RAINBOW TX US	197.5	32.26194	-97.70639	20081114	9999	9999	3	0	0
GHCND:USC00417388	RAINBOW TX US	197.5	32.26194	-97.70639	20081115	9999	9999	0	0	0
GHCND:USC00417388	RAINBOW TX US	197.5	32.26194	-97.70639	20081116	9999	9999	0	0	0
GHCND:USC00417388	RAINBOW TX US	197.5	32.26194	-97.70639	20081117	9999	9999	0	0	0
GHCND:USC00417388	RAINBOW TX US	197.5	32.26194	-97.70639	20081118	9999	9999	0	0	0
GHCND:USC00417388	RAINBOW TX US	197.5	32.26194	-97.70639	20081119	9999	9999	0	0	0
GHCND:USC00417388	RAINBOW TX US	197.5	32.26194	-97.70639	20081120	9999	9999	0	0	0
GHCND:USC00417388	RAINBOW TX US	197.5	32.26194	-97.70639	20081121	9999	9999	0	0	0
GHCND:USC00417388	RAINBOW TX US	197.5	32.26194	-97.70639	20081122	9999	9999	0	0	0
GHCND:USC00417388	RAINBOW TX US	197.5	32.26194	-97.70639	20081123	9999	9999	0	0	0
GHCND:USC00417388	RAINBOW TX US	197.5	32.26194	-97.70639	20081124	9999	9999	0	0	0
GHCND:USC00417388	RAINBOW TX US	197.5	32.26194	-97.70639	20081125	9999	9999	0	0	0
GHCND:USC00417388	RAINBOW TX US	197.5	32.26194	-97.70639	20081126	9999	9999	0	0	0
GHCND:USC00417388	RAINBOW TX US	197.5	32.26194	-97.70639	20081127	9999	9999	0	0	0
GHCND:USC00417388	RAINBOW TX US	197.5	32.26194	-97.70639	20081128	9999	9999	20	0	0
GHCND:USC00417388	RAINBOW TX US	197.5	32.26194	-97.70639	20081129	9999	9999	8	0	0
GHCND:USC00417388	RAINBOW TX US	197.5	32.26194	-97.70639	20081130	9999	9999	0	0	0
GHCND:USC00417388	RAINBOW TX US	197.5	32.26194	-97.70639	20081201	9999	9999	0	0	0
GHCND:USC00417388	RAINBOW TX US	197.5	32.26194	-97.70639	20081202	9999	9999	0	0	0
GHCND:USC00417388	RAINBOW TX US	197.5	32.26194	-97.70639	20081203	9999	9999	0	0	0
GHCND:USC00417388	RAINBOW TX US	197.5	32.26194	-97.70639	20081204	9999	9999	0	0	0
GHCND:USC00417388	RAINBOW TX US	197.5	32.26194	-97.70639	20081205	9999	9999	0	0	0
GHCND:USC00417388	RAINBOW TX US	197.5	32.26194	-97.70639	20081206	9999	9999	0	0	0
GHCND:USC00417388	RAINBOW TX US	197.5	32.26194	-97.70639	20081207	9999	9999	0	0	0
GHCND:USC00417388	RAINBOW TX US	197.5	32.26194	-97.70639	20081208	9999	9999	0	0	0
GHCND:USC00417388	RAINBOW TX US	197.5	32.26194	-97.70639	20081209	9999	9999	89	0	0
GHCND:USC00417388	RAINBOW TX US	197.5	32.26194	-97.70639	20081210	9999	9999	8	0	0
GHCND:USC00417388	RAINBOW TX US	197.5	32.26194	-97.70639	20081211	9999	9999	0	0	0
GHCND:USC00417388	RAINBOW TX US	197.5	32.26194	-97.70639	20081212	9999	9999	0	0	0
GHCND:USC00417388	RAINBOW TX US	197.5	32.26194	-97.70639	20081213	9999	9999	0	0	0
GHCND:USC00417388	RAINBOW TX US	197.5	32.26194	-97.70639	20081214	9999	9999	0	0	0
GHCND:USC00417388	RAINBOW TX US	197.5	32.26194	-97.70639	20081215	9999	9999	0	0	0
GHCND:USC00417388	RAINBOW TX US	197.5	32.26194	-97.70639	20081216	9999	9999	0	0	0







STATION	STATION_NAME	ELEVATION	LATITUDE	LONGITUDE	DATE	DAPR	MDPR	PRCP	SNOW	SNWD
GHCND:USC00417388	RAINBOW TX US	197.5	32.26194	-97.70639	20090311	9999	9999	262	0	0
GHCND:USC00417388	RAINBOW TX US	197.5	32.26194	-97.70639	20090312	9999	9999	445	0	0
GHCND:USC00417388	RAINBOW TX US	197.5	32.26194	-97.70639	20090313	9999	9999	23	0	0
GHCND:USC00417388	RAINBOW TX US	197.5	32.26194	-97.70639	20090314	9999	9999	160	0	0
GHCND:USC00417388	RAINBOW TX US	197.5	32.26194	-97.70639	20090315	9999	9999	0	0	0
GHCND:USC00417388	RAINBOW TX US	197.5	32.26194	-97.70639	20090316	9999	9999	0	0	0
GHCND:USC00417388	RAINBOW TX US	197.5	32.26194	-97.70639	20090317	9999	9999	0	0	0
GHCND:USC00417388	RAINBOW TX US	197.5	32.26194	-97.70639	20090318	9999	9999	0	0	0
GHCND:USC00417388	RAINBOW TX US	197.5	32.26194	-97.70639	20090319	9999	9999	0	0	0
GHCND:USC00417388	RAINBOW TX US	197.5	32.26194	-97.70639	20090320	9999	9999	0	0	0
GHCND:USC00417388	RAINBOW TX US	197.5	32.26194	-97.70639	20090321	9999	9999	0	0	0
GHCND:USC00417388	RAINBOW TX US	197.5	32.26194	-97.70639	20090322	9999	9999	0	0	0
GHCND:USC00417388	RAINBOW TX US	197.5	32.26194	-97.70639	20090323	9999	9999	0	0	0
GHCND:USC00417388	RAINBOW TX US	197.5	32.26194	-97.70639	20090324	9999	9999	0	0	0
GHCND:USC00417388	RAINBOW TX US	197.5	32.26194	-97.70639	20090325	9999	9999	0	0	0
GHCND:USC00417388	RAINBOW TX US	197.5	32.26194	-97.70639	20090326	9999	9999	119	0	0
GHCND:USC00417388	RAINBOW TX US	197.5	32.26194	-97.70639	20090327	9999	9999	5	0	0
GHCND:USC00417388	RAINBOW TX US	197.5	32.26194	-97.70639	20090328	9999	9999	0	0	0
GHCND:USC00417388	RAINBOW TX US	197.5	32.26194	-97.70639	20090329	9999	9999	0	0	0
GHCND:USC00417388	RAINBOW TX US	197.5	32.26194	-97.70639	20090330	9999	9999	0	0	0
GHCND:USC00417388	RAINBOW TX US	197.5	32.26194	-97.70639	20090331	9999	9999	64	0	0
GHCND:USC00417388	RAINBOW TX US	197.5	32.26194	-97.70639	20090401	9999	9999	0	0	0
GHCND:USC00417388	RAINBOW TX US	197.5	32.26194	-97.70639	20090402	9999	9999	18	0	0
GHCND:USC00417388	RAINBOW TX US	197.5	32.26194	-97.70639	20090403	9999	9999	0	0	0
GHCND:USC00417388	RAINBOW TX US	197.5	32.26194	-97.70639	20090404	9999	9999	0	0	0
GHCND:USC00417388	RAINBOW TX US	197.5	32.26194	-97.70639	20090405	9999	9999	0	0	0
GHCND:USC00417388	RAINBOW TX US	197.5	32.26194	-97.70639	20090406	9999	9999	0	0	0
GHCND:USC00417388	RAINBOW TX US	197.5	32.26194	-97.70639	20090407	9999	9999	0	0	0
GHCND:USC00417388	RAINBOW TX US	197.5	32.26194	-97.70639	20090408	9999	9999	0	0	0
GHCND:USC00417388	RAINBOW TX US	197.5	32.26194	-97.70639	20090409	9999	9999	0	0	0
GHCND:USC00417388	RAINBOW TX US	197.5	32.26194	-97.70639	20090410	9999	9999	0	0	0
GHCND:USC00417388	RAINBOW TX US	197.5	32.26194	-97.70639	20090411	9999	9999	0	0	0
GHCND:USC00417388	RAINBOW TX US	197.5	32.26194	-97.70639	20090412	9999	9999	254	0	0
GHCND:USC00417388	RAINBOW TX US	197.5	32.26194	-97.70639	20090413	9999	9999	10	0	0
GHCND:USC00417388	RAINBOW TX US	197.5	32.26194	-97.70639	20090414	9999	9999	0	0	0
GHCND:USC00417388	RAINBOW TX US	197.5	32.26194	-97.70639	20090415	9999	9999	0	0	0
GHCND:USC00417388	RAINBOW TX US	197.5	32.26194	-97.70639	20090416	9999	9999	0	0	0
GHCND:USC00417388	RAINBOW TX US	197.5	32.26194	-97.70639	20090417	9999	9999	10	0	0
GHCND:USC00417388	RAINBOW TX US	197.5	32.26194	-97.70639	20090418	9999	9999	279	0	0
GHCND:USC00417388	RAINBOW TX US	197.5	32.26194	-97.70639	20090419	9999	9999	15	0	0
GHCND:USC00417388	RAINBOW TX US	197.5	32.26194	-97.70639	20090420	9999	9999	0	0	0

STATION	STATION_NAME	ELEVATION	LATITUDE	LONGITUDE	DATE	DAPR	MDPR	PRCP	SNOW	SNWD
GHCND:USC00417388	RAINBOW TX US	197.5	32.26194	-97.70639	20090421	9999	9999	0	0	0
GHCND:USC00417388	RAINBOW TX US	197.5	32.26194	-97.70639	20090422	9999	9999	0	0	0
GHCND:USC00417388	RAINBOW TX US	197.5	32.26194	-97.70639	20090423	9999	9999	0	0	0
GHCND:USC00417388	RAINBOW TX US	197.5	32.26194	-97.70639	20090424	9999	9999	0	0	0
GHCND:USC00417388	RAINBOW TX US	197.5	32.26194	-97.70639	20090425	9999	9999	0	0	0
GHCND:USC00417388	RAINBOW TX US	197.5	32.26194	-97.70639	20090426	9999	9999	0	0	0
GHCND:USC00417388	RAINBOW TX US	197.5	32.26194	-97.70639	20090427	9999	9999	376	0	0
GHCND:USC00417388	RAINBOW TX US	197.5	32.26194	-97.70639	20090428	9999	9999	147	0	0
GHCND:USC00417388	RAINBOW TX US	197.5	32.26194	-97.70639	20090429	9999	9999	69	0	0
GHCND:USC00417388	RAINBOW TX US	197.5	32.26194	-97.70639	20090430	9999	9999	30	0	0
GHCND:USC00417388	RAINBOW TX US	197.5	32.26194	-97.70639	20090501	9999	9999	8	0	0
GHCND:USC00417388	RAINBOW TX US	197.5	32.26194	-97.70639	20090502	9999	9999	0	0	0
GHCND:USC00417388	RAINBOW TX US	197.5	32.26194	-97.70639	20090503	9999	9999	183	0	0
GHCND:USC00417388	RAINBOW TX US	197.5	32.26194	-97.70639	20090504	9999	9999	0	0	0
GHCND:USC00417388	RAINBOW TX US	197.5	32.26194	-97.70639	20090505	9999	9999	0	0	0
GHCND:USC00417388	RAINBOW TX US	197.5	32.26194	-97.70639	20090506	9999	9999	0	0	0
GHCND:USC00417388	RAINBOW TX US	197.5	32.26194	-97.70639	20090507	9999	9999	0	0	0
GHCND:USC00417388	RAINBOW TX US	197.5	32.26194	-97.70639	20090508	9999	9999	0	0	0
GHCND:USC00417388	RAINBOW TX US	197.5	32.26194	-97.70639	20090509	9999	9999	0	0	0
GHCND:USC00417388	RAINBOW TX US	197.5	32.26194	-97.70639	20090510	9999	9999	0	0	0
GHCND:USC00417388	RAINBOW TX US	197.5	32.26194	-97.70639	20090511	9999	9999	0	0	0
GHCND:USC00417388	RAINBOW TX US	197.5	32.26194	-97.70639	20090512	9999	9999	3	0	0
GHCND:USC00417388	RAINBOW TX US	197.5	32.26194	-97.70639	20090513	9999	9999	0	0	0
GHCND:USC00417388	RAINBOW TX US	197.5	32.26194	-97.70639	20090514	9999	9999	0	0	0
GHCND:USC00417388	RAINBOW TX US	197.5	32.26194	-97.70639	20090515	9999	9999	0	0	0
GHCND:USC00417388	RAINBOW TX US	197.5	32.26194	-97.70639	20090516	9999	9999	76	0	0
GHCND:USC00417388	RAINBOW TX US	197.5	32.26194	-97.70639	20090517	9999	9999	104	0	0
GHCND:USC00417388	RAINBOW TX US	197.5	32.26194	-97.70639	20090518	9999	9999	0	0	0
GHCND:USC00417388	RAINBOW TX US	197.5	32.26194	-97.70639	20090519	9999	9999	0	0	0
GHCND:USC00417388	RAINBOW TX US	197.5	32.26194	-97.70639	20090520	9999	9999	0	0	0
GHCND:USC00417388	RAINBOW TX US	197.5	32.26194	-97.70639	20090521	9999	9999	0	0	0
GHCND:USC00417388	RAINBOW TX US	197.5	32.26194	-97.70639	20090522	9999	9999	0	0	0
GHCND:USC00417388	RAINBOW TX US	197.5	32.26194	-97.70639	20090523	9999	9999	0	0	0
GHCND:USC00417388	RAINBOW TX US	197.5	32.26194	-97.70639	20090524	9999	9999	203	0	0
GHCND:USC00417388	RAINBOW TX US	197.5	32.26194	-97.70639	20090525	9999	9999	8	0	0
GHCND:USC00417388	RAINBOW TX US	197.5	32.26194	-97.70639	20090526	9999	9999	0	0	0
GHCND:USC00417388	RAINBOW TX US	197.5	32.26194	-97.70639	20090527	9999	9999	800	0	0
GHCND:USC00417388	RAINBOW TX US	197.5	32.26194	-97.70639	20090528	9999	9999	0	0	0
GHCND:USC00417388	RAINBOW TX US	197.5	32.26194	-97.70639	20090529	9999	9999	0	0	0
GHCND:USC00417388	RAINBOW TX US	197.5	32.26194	-97.70639	20090530	9999	9999	0	0	0
GHCND:USC00417388	RAINBOW TX US	197.5	32.26194	-97.70639	20090531	9999	9999	0	0	0

STATION	STATION_NAME	ELEVATION	LATITUDE	LONGITUDE	DATE	DAPR	MDPR	PRCP	SNOW	SNWD
GHCND:USC00417388	RAINBOW TX US	197.5	32.26194	-97.70639	20090601	9999	9999	0	0	9999
GHCND:USC00417388	RAINBOW TX US	197.5	32.26194	-97.70639	20090602	9999	9999	10	0	0
GHCND:USC00417388	RAINBOW TX US	197.5	32.26194	-97.70639	20090603	9999	9999	168	0	0
GHCND:USC00417388	RAINBOW TX US	197.5	32.26194	-97.70639	20090604	9999	9999	0	0	0
GHCND:USC00417388	RAINBOW TX US	197.5	32.26194	-97.70639	20090605	9999	9999	0	0	0
GHCND:USC00417388	RAINBOW TX US	197.5	32.26194	-97.70639	20090606	9999	9999	0	0	0
GHCND:USC00417388	RAINBOW TX US	197.5	32.26194	-97.70639	20090607	9999	9999	0	0	0
GHCND:USC00417388	RAINBOW TX US	197.5	32.26194	-97.70639	20090608	9999	9999	0	0	0
GHCND:USC00417388	RAINBOW TX US	197.5	32.26194	-97.70639	20090609	9999	9999	0	0	0
GHCND:USC00417388	RAINBOW TX US	197.5	32.26194	-97.70639	20090610	9999	9999	0	0	0
GHCND:USC00417388	RAINBOW TX US	197.5	32.26194	-97.70639	20090611	9999	9999	8	0	0
GHCND:USC00417388	RAINBOW TX US	197.5	32.26194	-97.70639	20090612	9999	9999	0	0	0
GHCND:USC00417388	RAINBOW TX US	197.5	32.26194	-97.70639	20090613	9999	9999	15	0	0
GHCND:USC00417388	RAINBOW TX US	197.5	32.26194	-97.70639	20090614	9999	9999	0	0	0
GHCND:USC00417388	RAINBOW TX US	197.5	32.26194	-97.70639	20090615	9999	9999	0	0	0
GHCND:USC00417388	RAINBOW TX US	197.5	32.26194	-97.70639	20090616	9999	9999	0	0	0
GHCND:USC00417388	RAINBOW TX US	197.5	32.26194	-97.70639	20090617	9999	9999	0	0	0
GHCND:USC00417388	RAINBOW TX US	197.5	32.26194	-97.70639	20090618	9999	9999	0	0	0
GHCND:USC00417388	RAINBOW TX US	197.5	32.26194	-97.70639	20090619	9999	9999	0	0	0
GHCND:USC00417388	RAINBOW TX US	197.5	32.26194	-97.70639	20090620	9999	9999	0	0	0
GHCND:USC00417388	RAINBOW TX US	197.5	32.26194	-97.70639	20090621	9999	9999	0	0	0
GHCND:USC00417388	RAINBOW TX US	197.5	32.26194	-97.70639	20090622	9999	9999	0	0	0
GHCND:USC00417388	RAINBOW TX US	197.5	32.26194	-97.70639	20090623	9999	9999	0	0	0
GHCND:USC00417388	RAINBOW TX US	197.5	32.26194	-97.70639	20090624	9999	9999	0	0	0
GHCND:USC00417388	RAINBOW TX US	197.5	32.26194	-97.70639	20090625	9999	9999	0	0	0
GHCND:USC00417388	RAINBOW TX US	197.5	32.26194	-97.70639	20090626	9999	9999	0	0	0
GHCND:USC00417388	RAINBOW TX US	197.5	32.26194	-97.70639	20090627	9999	9999	0	0	0
GHCND:USC00417388	RAINBOW TX US	197.5	32.26194	-97.70639	20090628	9999	9999	0	0	0
GHCND:USC00417388	RAINBOW TX US	197.5	32.26194	-97.70639	20090629	9999	9999	0	0	0
GHCND:USC00417388	RAINBOW TX US	197.5	32.26194	-97.70639	20090630	9999	9999	51	0	0
GHCND:USC00417388	RAINBOW TX US	197.5	32.26194	-97.70639	20090701	9999	9999	38	0	0
GHCND:USC00417388	RAINBOW TX US	197.5	32.26194	-97.70639	20090702	9999	9999	0	0	0
GHCND:USC00417388	RAINBOW TX US	197.5	32.26194	-97.70639	20090703	9999	9999	0	0	0
GHCND:USC00417388	RAINBOW TX US	197.5	32.26194	-97.70639	20090704	9999	9999	0	0	0
GHCND:USC00417388	RAINBOW TX US	197.5	32.26194	-97.70639	20090705	9999	9999	0	0	0
GHCND:USC00417388	RAINBOW TX US	197.5	32.26194	-97.70639	20090706	9999	9999	33	0	0
GHCND:USC00417388	RAINBOW TX US	197.5	32.26194	-97.70639	20090707	9999	9999	58	0	0
GHCND:USC00417388	RAINBOW TX US	197.5	32.26194	-97.70639	20090708	9999	9999	0	0	0
GHCND:USC00417388	RAINBOW TX US	197.5	32.26194	-97.70639	20090709	9999	9999	0	0	0
GHCND:USC00417388	RAINBOW TX US	197.5	32.26194	-97.70639	20090710	9999	9999	0	0	0
GHCND:USC00417388	RAINBOW TX US	197.5	32.26194	-97.70639	20090711	9999	9999	0	0	0

STATION	STATION_NAME	ELEVATION	LATITUDE	LONGITUDE	DATE	DAPR	MDPR	PRCP	SNOW	SNWD
GHCND:USC00417388	RAINBOW TX US	197.5	32.26194	-97.70639	20090712	9999	9999	0	0	0
GHCND:USC00417388	RAINBOW TX US	197.5	32.26194	-97.70639	20090713	9999	9999	0	0	0
GHCND:USC00417388	RAINBOW TX US	197.5	32.26194	-97.70639	20090714	9999	9999	0	0	0
GHCND:USC00417388	RAINBOW TX US	197.5	32.26194	-97.70639	20090715	9999	9999	0	0	0
GHCND:USC00417388	RAINBOW TX US	197.5	32.26194	-97.70639	20090716	9999	9999	0	0	0
GHCND:USC00417388	RAINBOW TX US	197.5	32.26194	-97.70639	20090717	9999	9999	10	0	0
GHCND:USC00417388	RAINBOW TX US	197.5	32.26194	-97.70639	20090718	9999	9999	0	0	0
GHCND:USC00417388	RAINBOW TX US	197.5	32.26194	-97.70639	20090719	9999	9999	0	0	0
GHCND:USC00417388	RAINBOW TX US	197.5	32.26194	-97.70639	20090720	9999	9999	0	0	0
GHCND:USC00417388	RAINBOW TX US	197.5	32.26194	-97.70639	20090721	9999	9999	109	0	0
GHCND:USC00417388	RAINBOW TX US	197.5	32.26194	-97.70639	20090722	9999	9999	20	0	0
GHCND:USC00417388	RAINBOW TX US	197.5	32.26194	-97.70639	20090723	9999	9999	0	0	0
GHCND:USC00417388	RAINBOW TX US	197.5	32.26194	-97.70639	20090724	9999	9999	3	0	0
GHCND:USC00417388	RAINBOW TX US	197.5	32.26194	-97.70639	20090725	9999	9999	0	0	0
GHCND:USC00417388	RAINBOW TX US	197.5	32.26194	-97.70639	20090726	9999	9999	0	0	0
GHCND:USC00417388	RAINBOW TX US	197.5	32.26194	-97.70639	20090727	9999	9999	51	0	0
GHCND:USC00417388	RAINBOW TX US	197.5	32.26194	-97.70639	20090728	9999	9999	213	0	0
GHCND:USC00417388	RAINBOW TX US	197.5	32.26194	-97.70639	20090729	9999	9999	8	0	0
GHCND:USC00417388	RAINBOW TX US	197.5	32.26194	-97.70639	20090730	9999	9999	157	0	0
GHCND:USC00417388	RAINBOW TX US	197.5	32.26194	-97.70639	20090731	9999	9999	0	0	0
GHCND:USC00417388	RAINBOW TX US	197.5	32.26194	-97.70639	20090801	9999	9999	64	0	0
GHCND:USC00417388	RAINBOW TX US	197.5	32.26194	-97.70639	20090802	9999	9999	490	0	0
GHCND:USC00417388	RAINBOW TX US	197.5	32.26194	-97.70639	20090803	9999	9999	0	0	0
GHCND:USC00417388	RAINBOW TX US	197.5	32.26194	-97.70639	20090804	9999	9999	0	0	0
GHCND:USC00417388	RAINBOW TX US	197.5	32.26194	-97.70639	20090805	9999	9999	0	0	0
GHCND:USC00417388	RAINBOW TX US	197.5	32.26194	-97.70639	20090806	9999	9999	0	0	0
GHCND:USC00417388	RAINBOW TX US	197.5	32.26194	-97.70639	20090807	9999	9999	0	0	0
GHCND:USC00417388	RAINBOW TX US	197.5	32.26194	-97.70639	20090808	9999	9999	0	0	0
GHCND:USC00417388	RAINBOW TX US	197.5	32.26194	-97.70639	20090809	9999	9999	0	0	0
GHCND:USC00417388	RAINBOW TX US	197.5	32.26194	-97.70639	20090810	9999	9999	0	0	0
GHCND:USC00417388	RAINBOW TX US	197.5	32.26194	-97.70639	20090811	9999	9999	0	0	0
GHCND:USC00417388	RAINBOW TX US	197.5	32.26194	-97.70639	20090812	9999	9999	0	0	0
GHCND:USC00417388	RAINBOW TX US	197.5	32.26194	-97.70639	20090813	9999	9999	0	0	0
GHCND:USC00417388	RAINBOW TX US	197.5	32.26194	-97.70639	20090814	9999	9999	23	0	0
GHCND:USC00417388	RAINBOW TX US	197.5	32.26194	-97.70639	20090815	9999	9999	0	0	0
GHCND:USC00417388	RAINBOW TX US	197.5	32.26194	-97.70639	20090816	9999	9999	0	0	0
GHCND:USC00417388	RAINBOW TX US	197.5	32.26194	-97.70639	20090817	9999	9999	0	0	0
GHCND:USC00417388	RAINBOW TX US	197.5	32.26194	-97.70639	20090818	9999	9999	0	0	0
GHCND:USC00417388	RAINBOW TX US	197.5	32.26194	-97.70639	20090819	9999	9999	0	0	0
GHCND:USC00417388	RAINBOW TX US	197.5	32.26194	-97.70639	20090820	9999	9999	0	0	0
GHCND:USC00417388	RAINBOW TX US	197.5	32.26194	-97.70639	20090821	9999	9999	0	0	0

STATION	STATION_NAME	ELEVATION	LATITUDE	LONGITUDE	DATE	DAPR	MDPR	PRCP	SNOW	SNWD
GHCND:USC00417388	RAINBOW TX US	197.5	32.26194	-97.70639	20090822	9999	9999	74	0	0
GHCND:USC00417388	RAINBOW TX US	197.5	32.26194	-97.70639	20090823	9999	9999	0	0	0
GHCND:USC00417388	RAINBOW TX US	197.5	32.26194	-97.70639	20090824	9999	9999	0	0	0
GHCND:USC00417388	RAINBOW TX US	197.5	32.26194	-97.70639	20090825	9999	9999	0	0	0
GHCND:USC00417388	RAINBOW TX US	197.5	32.26194	-97.70639	20090826	9999	9999	0	0	0
GHCND:USC00417388	RAINBOW TX US	197.5	32.26194	-97.70639	20090827	9999	9999	89	0	0
GHCND:USC00417388	RAINBOW TX US	197.5	32.26194	-97.70639	20090828	9999	9999	0	0	0
GHCND:USC00417388	RAINBOW TX US	197.5	32.26194	-97.70639	20090829	9999	9999	0	0	0
GHCND:USC00417388	RAINBOW TX US	197.5	32.26194	-97.70639	20090830	9999	9999	0	0	0
GHCND:USC00417388	RAINBOW TX US	197.5	32.26194	-97.70639	20090831	9999	9999	0	0	0
GHCND:USC00417388	RAINBOW TX US	197.5	32.26194	-97.70639	20090901	9999	9999	0	0	0
GHCND:USC00417388	RAINBOW TX US	197.5	32.26194	-97.70639	20090902	9999	9999	0	0	0
GHCND:USC00417388	RAINBOW TX US	197.5	32.26194	-97.70639	20090903	9999	9999	0	0	0
GHCND:USC00417388	RAINBOW TX US	197.5	32.26194	-97.70639	20090904	9999	9999	269	0	0
GHCND:USC00417388	RAINBOW TX US	197.5	32.26194	-97.70639	20090905	9999	9999	0	0	0
GHCND:USC00417388	RAINBOW TX US	197.5	32.26194	-97.70639	20090906	9999	9999	0	0	0
GHCND:USC00417388	RAINBOW TX US	197.5	32.26194	-97.70639	20090907	9999	9999	0	0	0
GHCND:USC00417388	RAINBOW TX US	197.5	32.26194	-97.70639	20090908	9999	9999	0	0	0
GHCND:USC00417388	RAINBOW TX US	197.5	32.26194	-97.70639	20090909	9999	9999	0	0	0
GHCND:USC00417388	RAINBOW TX US	197.5	32.26194	-97.70639	20090910	9999	9999	0	0	0
GHCND:USC00417388	RAINBOW TX US	197.5	32.26194	-97.70639	20090911	9999	9999	74	0	0
GHCND:USC00417388	RAINBOW TX US	197.5	32.26194	-97.70639	20090912	9999	9999	533	0	0
GHCND:USC00417388	RAINBOW TX US	197.5	32.26194	-97.70639	20090913	9999	9999	460	0	0
GHCND:USC00417388	RAINBOW TX US	197.5	32.26194	-97.70639	20090914	9999	9999	140	0	0
GHCND:USC00417388	RAINBOW TX US	197.5	32.26194	-97.70639	20090915	9999	9999	18	0	0
GHCND:USC00417388	RAINBOW TX US	197.5	32.26194	-97.70639	20090916	9999	9999	0	0	0
GHCND:USC00417388	RAINBOW TX US	197.5	32.26194	-97.70639	20090917	9999	9999	48	0	0
GHCND:USC00417388	RAINBOW TX US	197.5	32.26194	-97.70639	20090918	9999	9999	18	0	0
GHCND:USC00417388	RAINBOW TX US	197.5	32.26194	-97.70639	20090919	9999	9999	0	0	0
GHCND:USC00417388	RAINBOW TX US	197.5	32.26194	-97.70639	20090920	9999	9999	0	0	0
GHCND:USC00417388	RAINBOW TX US	197.5	32.26194	-97.70639	20090921	9999	9999	0	0	0
GHCND:USC00417388	RAINBOW TX US	197.5	32.26194	-97.70639	20090922	9999	9999	229	0	0
GHCND:USC00417388	RAINBOW TX US	197.5	32.26194	-97.70639	20090923	9999	9999	10	0	0
GHCND:USC00417388	RAINBOW TX US	197.5	32.26194	-97.70639	20090924	9999	9999	0	0	0
GHCND:USC00417388	RAINBOW TX US	197.5	32.26194	-97.70639	20090925	9999	9999	0	0	0
GHCND:USC00417388	RAINBOW TX US	197.5	32.26194	-97.70639	20090926	9999	9999	0	0	0
GHCND:USC00417388	RAINBOW TX US	197.5	32.26194	-97.70639	20090927	9999	9999	0	0	0
GHCND:USC00417388	RAINBOW TX US	197.5	32.26194	-97.70639	20090928	9999	9999	0	0	0
GHCND:USC00417388	RAINBOW TX US	197.5	32.26194	-97.70639	20090929	9999	9999	0	0	0
GHCND:USC00417388	RAINBOW TX US	197.5	32.26194	-97.70639	20090930	9999	9999	0	0	0
GHCND:USC00417388	RAINBOW TX US	197.5	32.26194	-97.70639	20091001	9999	9999	0	0	0

STATION	STATION_NAME	ELEVATION	LATITUDE	LONGITUDE	DATE	DAPR	MDPR	PRCP	SNOW	SNWD	
GHCND:USC00417388	RAINBOW TX US	197.5	32.26194	-97.70639	20091002	9999	9999	0	0	0	
GHCND:USC00417388	RAINBOW TX US	197.5	32.26194	-97.70639	20091003	9999	9999	0	0	0	
GHCND:USC00417388	RAINBOW TX US	197.5	32.26194	-97.70639	20091004	9999	9999	229	0	0	
GHCND:USC00417388	RAINBOW TX US	197.5	32.26194	-97.70639	20091005	9999	9999	8	0	0	
GHCND:USC00417388	RAINBOW TX US	197.5	32.26194	-97.70639	20091006	9999	9999	0	0	0	
GHCND:USC00417388	RAINBOW TX US	197.5	32.26194	-97.70639	20091007	9999	9999	0	0	0	
GHCND:USC00417388	RAINBOW TX US	197.5	32.26194	-97.70639	20091008	9999	9999	8	0	0	
GHCND:USC00417388	RAINBOW TX US	197.5	32.26194	-97.70639	20091009	9999	9999	282	0	0	
GHCND:USC00417388	RAINBOW TX US	197.5	32.26194	-97.70639	20091010	9999	9999	0	0	0	
GHCND:USC00417388	RAINBOW TX US	197.5	32.26194	-97.70639	20091011	9999	9999	20	0	0	
GHCND:USC00417388	RAINBOW TX US	197.5	32.26194	-97.70639	20091012	9999	9999	23	0	0	
GHCND:USC00417388	RAINBOW TX US	197.5	32.26194	-97.70639	20091013	9999	9999	13	0	0	
GHCND:USC00417388	RAINBOW TX US	197.5	32.26194	-97.70639	20091014	9999	9999	56	0	0	
GHCND:USC00417388	RAINBOW TX US	197.5	32.26194	-97.70639	20091015	9999	9999	0	0	0	
GHCND:USC00417388	RAINBOW TX US	197.5	32.26194	-97.70639	20091016	9999	9999	5	0	0	
GHCND:USC00417388	RAINBOW TX US	197.5	32.26194	-97.70639	20091017	9999	9999	0	0	0	
GHCND:USC00417388	RAINBOW TX US	197.5	32.26194	-97.70639	20091018	9999	9999	0	0	0	
GHCND:USC00417388	RAINBOW TX US	197.5	32.26194	-97.70639	20091019	9999	9999	0	0	0	
GHCND:USC00417388	RAINBOW TX US	197.5	32.26194	-97.70639	20091020	9999	9999	0	0	0	
GHCND:USC00417388	RAINBOW TX US	197.5	32.26194	-97.70639	20091021	9999	9999	102	0	0	
GHCND:USC00417388	RAINBOW TX US	197.5	32.26194	-97.70639	20091022	9999	9999	889	0	0	
GHCND:USC00417388	RAINBOW TX US	197.5	32.26194	-97.70639	20091023	9999	9999	0	0	0	
GHCND:USC00417388	RAINBOW TX US	197.5	32.26194	-97.70639	20091024	9999	9999	0	0	0	
GHCND:USC00417388	RAINBOW TX US	197.5	32.26194	-97.70639	20091025	9999	9999	0	0	0	
GHCND:USC00417388	RAINBOW TX US	197.5	32.26194	-97.70639	20091026	9999	9999	310	0	0	
GHCND:USC00417388	RAINBOW TX US	197.5	32.26194	-97.70639	20091027	9999	9999	10	0	0	
GHCND:USC00417388	RAINBOW TX US	197.5	32.26194	-97.70639	20091028	9999	9999	0	0	0	
GHCND:USC00417388	RAINBOW TX US	197.5	32.26194	-97.70639	20091029	9999	9999	3	0	0	
GHCND:USC00417388	RAINBOW TX US	197.5	32.26194	-97.70639	20091030	9999	9999	51	0	0	
GHCND:USC00417388	RAINBOW TX US	197.5	32.26194	-97.70639	20091031	9999	9999	0	0	0	
GHCND:USC00417388	RAINBOW TX US	197.5	32.26194	-97.70639	20091101	9999	9999	0	0	0	
GHCND:USC00417388	RAINBOW TX US	197.5	32.26194	-97.70639	20091102	9999	9999	0	0	0	
GHCND:USC00417388	RAINBOW TX US	197.5	32.26194	-97.70639	20091103	9999	9999	0	0	0	
GHCND:USC00417388	RAINBOW TX US	197.5	32.26194	-97.70639	20091104	9999	9999	0	0	0	
GHCND:USC00417388	RAINBOW TX US	197.5	32.26194	-97.70639	20091105	9999	9999	0	0	0	
GHCND:USC00417388	RAINBOW TX US	197.5	32.26194	-97.70639	20091106	9999	9999	0	0	0	
GHCND:USC00417388	RAINBOW TX US	197.5	32.26194	-97.70639	20091107	9999	9999	0	0	0	
GHCND:USC00417388	RAINBOW TX US	197.5	32.26194	-97.70639	20091108	9999	9999	0	0	0	
GHCND:USC00417388	RAINBOW TX US	197.5	32.26194	-97.70639	20091109	9999	9999	0	0	0	
GHCND:USC00417388	RAINBOW TX US	197.5	32.26194	-97.70639	20091110	9999	9999	0	0	0	
GHCND:USC00417388	RAINBOW TX US	197.5	32.26194	-97.70639	20091111	9999	9999	0	0	0	

STATION	STATION_NAME	ELEVATION	LATITUDE	LONGITUDE	DATE	DAPR	MDPR	PRCP	SNOW	SNWD
GHCND:USC00417388	RAINBOW TX US	197.5	32.26194	-97.70639	20091112	9999	9999	0	0	0
GHCND:USC00417388	RAINBOW TX US	197.5	32.26194	-97.70639	20091113	9999	9999	0	0	0
GHCND:USC00417388	RAINBOW TX US	197.5	32.26194	-97.70639	20091114	9999	9999	0	0	0
GHCND:USC00417388	RAINBOW TX US	197.5	32.26194	-97.70639	20091115	9999	9999	5	0	0
GHCND:USC00417388	RAINBOW TX US	197.5	32.26194	-97.70639	20091116	9999	9999	43	0	0
GHCND:USC00417388	RAINBOW TX US	197.5	32.26194	-97.70639	20091117	9999	9999	0	0	0
GHCND:USC00417388	RAINBOW TX US	197.5	32.26194	-97.70639	20091118	9999	9999	0	0	0
GHCND:USC00417388	RAINBOW TX US	197.5	32.26194	-97.70639	20091119	9999	9999	0	0	0
GHCND:USC00417388	RAINBOW TX US	197.5	32.26194	-97.70639	20091120	9999	9999	424	0	0
GHCND:USC00417388	RAINBOW TX US	197.5	32.26194	-97.70639	20091121	9999	9999	20	0	0
GHCND:USC00417388	RAINBOW TX US	197.5	32.26194	-97.70639	20091122	9999	9999	0	0	0
GHCND:USC00417388	RAINBOW TX US	197.5	32.26194	-97.70639	20091123	9999	9999	0	0	0
GHCND:USC00417388	RAINBOW TX US	197.5	32.26194	-97.70639	20091124	9999	9999	0	0	0
GHCND:USC00417388	RAINBOW TX US	197.5	32.26194	-97.70639	20091125	9999	9999	0	0	0
GHCND:USC00417388	RAINBOW TX US	197.5	32.26194	-97.70639	20091126	9999	9999	0	0	0
GHCND:USC00417388	RAINBOW TX US	197.5	32.26194	-97.70639	20091127	9999	9999	0	0	0
GHCND:USC00417388	RAINBOW TX US	197.5	32.26194	-97.70639	20091128	9999	9999	0	0	0
GHCND:USC00417388	RAINBOW TX US	197.5	32.26194	-97.70639	20091129	9999	9999	0	0	0
GHCND:USC00417388	RAINBOW TX US	197.5	32.26194	-97.70639	20091130	9999	9999	0	0	0
GHCND:USC00417388	RAINBOW TX US	197.5	32.26194	-97.70639	20091201	9999	9999	0	0	0
GHCND:USC00417388	RAINBOW TX US	197.5	32.26194	-97.70639	20091202	9999	9999	112	0	0
GHCND:USC00417388	RAINBOW TX US	197.5	32.26194	-97.70639	20091203	9999	9999	13	0	0
GHCND:USC00417388	RAINBOW TX US	197.5	32.26194	-97.70639	20091204	9999	9999	0	0	0
GHCND:USC00417388	RAINBOW TX US	197.5	32.26194	-97.70639	20091205	9999	9999	0	0	0
GHCND:USC00417388	RAINBOW TX US	197.5	32.26194	-97.70639	20091206	9999	9999	0	0	0
GHCND:USC00417388	RAINBOW TX US	197.5	32.26194	-97.70639	20091207	9999	9999	8	0	0
GHCND:USC00417388	RAINBOW TX US	197.5	32.26194	-97.70639	20091208	9999	9999	13	0	0
GHCND:USC00417388	RAINBOW TX US	197.5	32.26194	-97.70639	20091209	9999	9999	0	0	0
GHCND:USC00417388	RAINBOW TX US	197.5	32.26194	-97.70639	20091210	9999	9999	0	0	0
GHCND:USC00417388	RAINBOW TX US	197.5	32.26194	-97.70639	20091211	9999	9999	0	0	0
GHCND:USC00417388	RAINBOW TX US	197.5	32.26194	-97.70639	20091212	9999	9999	13	0	0
GHCND:USC00417388	RAINBOW TX US	197.5	32.26194	-97.70639	20091213	9999	9999	3	0	0
GHCND:USC00417388	RAINBOW TX US	197.5	32.26194	-97.70639	20091214	9999	9999	0	0	0
GHCND:USC00417388	RAINBOW TX US	197.5	32.26194	-97.70639	20091215	9999	9999	0	0	0
GHCND:USC00417388	RAINBOW TX US	197.5	32.26194	-97.70639	20091216	9999	9999	0	0	0
GHCND:USC00417388	RAINBOW TX US	197.5	32.26194	-97.70639	20091217	9999	9999	0	0	0
GHCND:USC00417388	RAINBOW TX US	197.5	32.26194	-97.70639	20091218	9999	9999	0	0	0
GHCND:USC00417388	RAINBOW TX US	197.5	32.26194	-97.70639	20091219	9999	9999	0	0	0
GHCND:USC00417388	RAINBOW TX US	197.5	32.26194	-97.70639	20091220	9999	9999	0	0	0
GHCND:USC00417388	RAINBOW TX US	197.5	32.26194	-97.70639	20091221	9999	9999	0	0	0
GHCND:USC00417388	RAINBOW TX US	197.5	32.26194	-97.70639	20091222	9999	9999	0	0	0

STATION	STATION_NAME	ELEVATION	LATITUDE	LONGITUDE	DATE	DAPR	MDPR	PRCP	SNOW	SNWD
GHCND:USC00417388	RAINBOW TX US	197.5	32.26194	-97.70639	20091223	9999	9999	0	0	0
GHCND:USC00417388	RAINBOW TX US	197.5	32.26194	-97.70639	20091224	9999	9999	38	0	0
GHCND:USC00417388	RAINBOW TX US	197.5	32.26194	-97.70639	20091225	9999	9999	381	0	0
GHCND:USC00417388	RAINBOW TX US	197.5	32.26194	-97.70639	20091226	9999	9999	0	0	0
GHCND:USC00417388	RAINBOW TX US	197.5	32.26194	-97.70639	20091227	9999	9999	0	0	0
GHCND:USC00417388	RAINBOW TX US	197.5	32.26194	-97.70639	20091228	9999	9999	0	0	0
GHCND:USC00417388	RAINBOW TX US	197.5	32.26194	-97.70639	20091229	9999	9999	0	0	0
GHCND:USC00417388	RAINBOW TX US	197.5	32.26194	-97.70639	20091230	9999	9999	81	0	0
GHCND:USC00417388	RAINBOW TX US	197.5	32.26194	-97.70639	20091231	9999	9999	0	0	0
GHCND:USC00417388	RAINBOW TX US	197.5	32.26194	-97.70639	20100101	9999	9999	10	0	0
GHCND:USC00417388	RAINBOW TX US	197.5	32.26194	-97.70639	20100102	9999	9999	0	0	0
GHCND:USC00417388	RAINBOW TX US	197.5	32.26194	-97.70639	20100103	9999	9999	0	0	0
GHCND:USC00417388	RAINBOW TX US	197.5	32.26194	-97.70639	20100104	9999	9999	0	0	0
GHCND:USC00417388	RAINBOW TX US	197.5	32.26194	-97.70639	20100105	9999	9999	0	0	0
GHCND:USC00417388	RAINBOW TX US	197.5	32.26194	-97.70639	20100106	9999	9999	0	0	0
GHCND:USC00417388	RAINBOW TX US	197.5	32.26194	-97.70639	20100107	9999	9999	8	0	0
GHCND:USC00417388	RAINBOW TX US	197.5	32.26194	-97.70639	20100108	9999	9999	0	0	0
GHCND:USC00417388	RAINBOW TX US	197.5	32.26194	-97.70639	20100109	9999	9999	0	0	0
GHCND:USC00417388	RAINBOW TX US	197.5	32.26194	-97.70639	20100110	9999	9999	0	0	0
GHCND:USC00417388	RAINBOW TX US	197.5	32.26194	-97.70639	20100111	9999	9999	0	0	0
GHCND:USC00417388	RAINBOW TX US	197.5	32.26194	-97.70639	20100112	9999	9999	0	0	0
GHCND:USC00417388	RAINBOW TX US	197.5	32.26194	-97.70639	20100113	9999	9999	0	0	0
GHCND:USC00417388	RAINBOW TX US	197.5	32.26194	-97.70639	20100114	9999	9999	0	0	0
GHCND:USC00417388	RAINBOW TX US	197.5	32.26194	-97.70639	20100115	9999	9999	13	0	0
GHCND:USC00417388	RAINBOW TX US	197.5	32.26194	-97.70639	20100116	9999	9999	137	0	0
GHCND:USC00417388	RAINBOW TX US	197.5	32.26194	-97.70639	20100117	9999	9999	0	0	0
GHCND:USC00417388	RAINBOW TX US	197.5	32.26194	-97.70639	20100118	9999	9999	0	0	0
GHCND:USC00417388	RAINBOW TX US	197.5	32.26194	-97.70639	20100119	9999	9999	0	0	0
GHCND:USC00417388	RAINBOW TX US	197.5	32.26194	-97.70639	20100120	9999	9999	5	0	0
GHCND:USC00417388	RAINBOW TX US	197.5	32.26194	-97.70639	20100121	9999	9999	0	0	0
GHCND:USC00417388	RAINBOW TX US	197.5	32.26194	-97.70639	20100122	9999	9999	0	0	0
GHCND:USC00417388	RAINBOW TX US	197.5	32.26194	-97.70639	20100123	9999	9999	0	0	0
GHCND:USC00417388	RAINBOW TX US	197.5	32.26194	-97.70639	20100124	9999	9999	25	0	0
GHCND:USC00417388	RAINBOW TX US	197.5	32.26194	-97.70639	20100125	9999	9999	0	0	0
GHCND:USC00417388	RAINBOW TX US	197.5	32.26194	-97.70639	20100126	9999	9999	0	0	0
GHCND:USC00417388	RAINBOW TX US	197.5	32.26194	-97.70639	20100127	9999	9999	0	0	0
GHCND:USC00417388	RAINBOW TX US	197.5	32.26194	-97.70639	20100128	9999	9999	0	0	0
GHCND:USC00417388	RAINBOW TX US	197.5	32.26194	-97.70639	20100129	9999	9999	818	0	0
GHCND:USC00417388	RAINBOW TX US	197.5	32.26194	-97.70639	20100130	9999	9999	25	0	0
GHCND:USC00417388	RAINBOW TX US	197.5	32.26194	-97.70639	20100131	9999	9999	0	0	0
GHCND:USC00417388	RAINBOW TX US	197.5	32.26194	-97.70639	20100201	9999	9999	0	0	0



STATION	STATION_NAME	ELEVATION	LATITUDE	LONGITUDE	DATE	DAPR	MDPR	PRCP	SNOW	SNWD
GHCND:USC00417388	RAINBOW TX US	197.5	32.26194	-97.70639	20100202	9999	9999	0	0	0
GHCND:USC00417388	RAINBOW TX US	197.5	32.26194	-97.70639	20100203	9999	9999	0	0	0
GHCND:USC00417388	RAINBOW TX US	197.5	32.26194	-97.70639	20100204	9999	9999	91	0	0
GHCND:USC00417388	RAINBOW TX US	197.5	32.26194	-97.70639	20100205	9999	9999	20	0	0
GHCND:USC00417388	RAINBOW TX US	197.5	32.26194	-97.70639	20100206	9999	9999	0	0	0
GHCND:USC00417388	RAINBOW TX US	197.5	32.26194	-97.70639	20100207	9999	9999	0	0	0
GHCND:USC00417388	RAINBOW TX US	197.5	32.26194	-97.70639	20100208	9999	9999	25	0	0
GHCND:USC00417388	RAINBOW TX US	197.5	32.26194	-97.70639	20100209	9999	9999	124	0	0
GHCND:USC00417388	RAINBOW TX US	197.5	32.26194	-97.70639	20100210	9999	9999	0	0	0
GHCND:USC00417388	RAINBOW TX US	197.5	32.26194	-97.70639	20100211	9999	9999	25	0	0
GHCND:USC00417388	RAINBOW TX US	197.5	32.26194	-97.70639	20100212	9999	9999	257	0	0
GHCND:USC00417388	RAINBOW TX US	197.5	32.26194	-97.70639	20100213	9999	9999	0	0	0
GHCND:USC00417388	RAINBOW TX US	197.5	32.26194	-97.70639	20100214	9999	9999	8	0	0
GHCND:USC00417388	RAINBOW TX US	197.5	32.26194	-97.70639	20100215	9999	9999	0	0	0
GHCND:USC00417388	RAINBOW TX US	197.5	32.26194	-97.70639	20100216	9999	9999	0	0	0
GHCND:USC00417388	RAINBOW TX US	197.5	32.26194	-97.70639	20100217	9999	9999	0	0	0
GHCND:USC00417388	RAINBOW TX US	197.5	32.26194	-97.70639	20100218	9999	9999	0	0	0
GHCND:USC00417388	RAINBOW TX US	197.5	32.26194	-97.70639	20100219	9999	9999	0	0	0
GHCND:USC00417388	RAINBOW TX US	197.5	32.26194	-97.70639	20100220	9999	9999	0	0	0
GHCND:USC00417388	RAINBOW TX US	197.5	32.26194	-97.70639	20100221	9999	9999	0	0	0
GHCND:USC00417388	RAINBOW TX US	197.5	32.26194	-97.70639	20100222	9999	9999	0	0	0
GHCND:USC00417388	RAINBOW TX US	197.5	32.26194	-97.70639	20100223	9999	9999	20	0	0
GHCND:USC00417388	RAINBOW TX US	197.5	32.26194	-97.70639	20100224	9999	9999	30	0	0
GHCND:USC00417388	RAINBOW TX US	197.5	32.26194	-97.70639	20100225	9999	9999	0	0	0
GHCND:USC00417388	RAINBOW TX US	197.5	32.26194	-97.70639	20100226	9999	9999	0	0	0
GHCND:USC00417388	RAINBOW TX US	197.5	32.26194	-97.70639	20100227	9999	9999	0	0	0
GHCND:USC00417388	RAINBOW TX US	197.5	32.26194	-97.70639	20100228	9999	9999	0	0	0
GHCND:USC00417388	RAINBOW TX US	197.5	32.26194	-97.70639	20100301	9999	9999	66	0	0
GHCND:USC00417388	RAINBOW TX US	197.5	32.26194	-97.70639	20100302	9999	9999	79	0	0
GHCND:USC00417388	RAINBOW TX US	197.5	32.26194	-97.70639	20100303	9999	9999	0	0	0
GHCND:USC00417388	RAINBOW TX US	197.5	32.26194	-97.70639	20100304	9999	9999	0	0	0
GHCND:USC00417388	RAINBOW TX US	197.5	32.26194	-97.70639	20100305	9999	9999	0	0	0
GHCND:USC00417388	RAINBOW TX US	197.5	32.26194	-97.70639	20100306	9999	9999	0	0	0
GHCND:USC00417388	RAINBOW TX US	197.5	32.26194	-97.70639	20100307	9999	9999	89	0	0
GHCND:USC00417388	RAINBOW TX US	197.5	32.26194	-97.70639	20100308	9999	9999	58	0	0
GHCND:USC00417388	RAINBOW TX US	197.5	32.26194	-97.70639	20100309	9999	9999	97	0	0
GHCND:USC00417388	RAINBOW TX US	197.5	32.26194	-97.70639	20100310	9999	9999	0	0	0
GHCND:USC00417388	RAINBOW TX US	197.5	32.26194	-97.70639	20100311	9999	9999	0	0	0
GHCND:USC00417388	RAINBOW TX US	197.5	32.26194	-97.70639	20100312	9999	9999	0	0	0
GHCND:USC00417388	RAINBOW TX US	197.5	32.26194	-97.70639	20100313	9999	9999	0	0	0
GHCND:USC00417388	RAINBOW TX US	197.5	32.26194	-97.70639	20100314	9999	9999	0	0	0

STATION	STATION_NAME	ELEVATION	LATITUDE	LONGITUDE	DATE	DAPR	MDPR	PRCP	SNOW	SNWD
GHCND:USC00417388	RAINBOW TX US	197.5	32.26194	-97.70639	20100315	9999	9999	0	0	0
GHCND:USC00417388	RAINBOW TX US	197.5	32.26194	-97.70639	20100316	9999	9999	89	0	0
GHCND:USC00417388	RAINBOW TX US	197.5	32.26194	-97.70639	20100317	9999	9999	18	0	0
GHCND:USC00417388	RAINBOW TX US	197.5	32.26194	-97.70639	20100318	9999	9999	0	0	0
GHCND:USC00417388	RAINBOW TX US	197.5	32.26194	-97.70639	20100319	9999	9999	0	0	0
GHCND:USC00417388	RAINBOW TX US	197.5	32.26194	-97.70639	20100320	9999	9999	292	0	0
GHCND:USC00417388	RAINBOW TX US	197.5	32.26194	-97.70639	20100321	9999	9999	0	0	0
GHCND:USC00417388	RAINBOW TX US	197.5	32.26194	-97.70639	20100322	9999	9999	0	0	0
GHCND:USC00417388	RAINBOW TX US	197.5	32.26194	-97.70639	20100323	9999	9999	0	0	0
GHCND:USC00417388	RAINBOW TX US	197.5	32.26194	-97.70639	20100324	9999	9999	0	0	0
GHCND:USC00417388	RAINBOW TX US	197.5	32.26194	-97.70639	20100325	9999	9999	127	0	0
GHCND:USC00417388	RAINBOW TX US	197.5	32.26194	-97.70639	20100326	9999	9999	0	0	0
GHCND:USC00417388	RAINBOW TX US	197.5	32.26194	-97.70639	20100327	9999	9999	0	0	0
GHCND:USC00417388	RAINBOW TX US	197.5	32.26194	-97.70639	20100328	9999	9999	0	0	0
GHCND:USC00417388	RAINBOW TX US	197.5	32.26194	-97.70639	20100329	9999	9999	0	0	0
GHCND:USC00417388	RAINBOW TX US	197.5	32.26194	-97.70639	20100330	9999	9999	0	0	0
GHCND:USC00417388	RAINBOW TX US	197.5	32.26194	-97.70639	20100331	9999	9999	0	0	0
GHCND:USC00417388	RAINBOW TX US	197.5	32.26194	-97.70639	20100401	9999	9999	0	0	0
GHCND:USC00417388	RAINBOW TX US	197.5	32.26194	-97.70639	20100402	9999	9999	0	0	0
GHCND:USC00417388	RAINBOW TX US	197.5	32.26194	-97.70639	20100403	9999	9999	0	0	0
GHCND:USC00417388	RAINBOW TX US	197.5	32.26194	-97.70639	20100404	9999	9999	0	0	0
GHCND:USC00417388	RAINBOW TX US	197.5	32.26194	-97.70639	20100405	9999	9999	0	0	0
GHCND:USC00417388	RAINBOW TX US	197.5	32.26194	-97.70639	20100406	9999	9999	0	0	0
GHCND:USC00417388	RAINBOW TX US	197.5	32.26194	-97.70639	20100407	9999	9999	0	0	0
GHCND:USC00417388	RAINBOW TX US	197.5	32.26194	-97.70639	20100408	9999	9999	0	0	0
GHCND:USC00417388	RAINBOW TX US	197.5	32.26194	-97.70639	20100409	9999	9999	0	0	0
GHCND:USC00417388	RAINBOW TX US	197.5	32.26194	-97.70639	20100410	9999	9999	0	0	0
GHCND:USC00417388	RAINBOW TX US	197.5	32.26194	-97.70639	20100411	9999	9999	0	0	0
GHCND:USC00417388	RAINBOW TX US	197.5	32.26194	-97.70639	20100412	9999	9999	0	0	0
GHCND:USC00417388	RAINBOW TX US	197.5	32.26194	-97.70639	20100413	9999	9999	0	0	0
GHCND:USC00417388	RAINBOW TX US	197.5	32.26194	-97.70639	20100414	9999	9999	0	0	0
GHCND:USC00417388	RAINBOW TX US	197.5	32.26194	-97.70639	20100415	9999	9999	0	0	0
GHCND:USC00417388	RAINBOW TX US	197.5	32.26194	-97.70639	20100416	9999	9999	0	0	0
GHCND:USC00417388	RAINBOW TX US	197.5	32.26194	-97.70639	20100417	9999	9999	79	0	0
GHCND:USC00417388	RAINBOW TX US	197.5	32.26194	-97.70639	20100418	9999	9999	577	0	0
GHCND:USC00417388	RAINBOW TX US	197.5	32.26194	-97.70639	20100419	9999	9999	15	0	0
GHCND:USC00417388	RAINBOW TX US	197.5	32.26194	-97.70639	20100420	9999	9999	0	0	0
GHCND:USC00417388	RAINBOW TX US	197.5	32.26194	-97.70639	20100421	9999	9999	0	0	0
GHCND:USC00417388	RAINBOW TX US	197.5	32.26194	-97.70639	20100422	9999	9999	0	0	0
GHCND:USC00417388	RAINBOW TX US	197.5	32.26194	-97.70639	20100423	9999	9999	36	0	0
GHCND:USC00417388	RAINBOW TX US	197.5	32.26194	-97.70639	20100424	9999	9999	117	0	0

STATION	STATION_NAME	ELEVATION	LATITUDE	LONGITUDE	DATE	DAPR	MDPR	PRCP	SNOW	SNWD
GHCND:USC00417388	RAINBOW TX US	197.5	32.26194	-97.70639	20100425	9999	9999	0	0	0
GHCND:USC00417388	RAINBOW TX US	197.5	32.26194	-97.70639	20100426	9999	9999	0	0	0
GHCND:USC00417388	RAINBOW TX US	197.5	32.26194	-97.70639	20100427	9999	9999	0	0	0
GHCND:USC00417388	RAINBOW TX US	197.5	32.26194	-97.70639	20100428	9999	9999	0	0	0
GHCND:USC00417388	RAINBOW TX US	197.5	32.26194	-97.70639	20100429	9999	9999	0	0	0
GHCND:USC00417388	RAINBOW TX US	197.5	32.26194	-97.70639	20100430	9999	9999	0	0	0
GHCND:USC00417388	RAINBOW TX US	197.5	32.26194	-97.70639	20100501	9999	9999	18	0	0
GHCND:USC00417388	RAINBOW TX US	197.5	32.26194	-97.70639	20100502	9999	9999	0	0	0
GHCND:USC00417388	RAINBOW TX US	197.5	32.26194	-97.70639	20100503	9999	9999	0	0	0
GHCND:USC00417388	RAINBOW TX US	197.5	32.26194	-97.70639	20100504	9999	9999	74	0	0
GHCND:USC00417388	RAINBOW TX US	197.5	32.26194	-97.70639	20100505	9999	9999	0	0	0
GHCND:USC00417388	RAINBOW TX US	197.5	32.26194	-97.70639	20100506	9999	9999	0	0	0
GHCND:USC00417388	RAINBOW TX US	197.5	32.26194	-97.70639	20100507	9999	9999	0	0	0
GHCND:USC00417388	RAINBOW TX US	197.5	32.26194	-97.70639	20100508	9999	9999	0	0	0
GHCND:USC00417388	RAINBOW TX US	197.5	32.26194	-97.70639	20100509	9999	9999	0	0	0
GHCND:USC00417388	RAINBOW TX US	197.5	32.26194	-97.70639	20100510	9999	9999	0	0	0
GHCND:USC00417388	RAINBOW TX US	197.5	32.26194	-97.70639	20100511	9999	9999	0	0	0
GHCND:USC00417388	RAINBOW TX US	197.5	32.26194	-97.70639	20100512	9999	9999	0	0	0
GHCND:USC00417388	RAINBOW TX US	197.5	32.26194	-97.70639	20100513	9999	9999	0	0	0
GHCND:USC00417388	RAINBOW TX US	197.5	32.26194	-97.70639	20100514	9999	9999	0	0	0
GHCND:USC00417388	RAINBOW TX US	197.5	32.26194	-97.70639	20100515	9999	9999	208	0	0
GHCND:USC00417388	RAINBOW TX US	197.5	32.26194	-97.70639	20100516	9999	9999	0	0	0
GHCND:USC00417388	RAINBOW TX US	197.5	32.26194	-97.70639	20100517	9999	9999	0	0	0
GHCND:USC00417388	RAINBOW TX US	197.5	32.26194	-97.70639	20100518	9999	9999	137	0	0
GHCND:USC00417388	RAINBOW TX US	197.5	32.26194	-97.70639	20100519	9999	9999	0	0	0
GHCND:USC00417388	RAINBOW TX US	197.5	32.26194	-97.70639	20100520	9999	9999	5	0	0
GHCND:USC00417388	RAINBOW TX US	197.5	32.26194	-97.70639	20100521	9999	9999	0	0	0
GHCND:USC00417388	RAINBOW TX US	197.5	32.26194	-97.70639	20100522	9999	9999	0	0	0
GHCND:USC00417388	RAINBOW TX US	197.5	32.26194	-97.70639	20100523	9999	9999	0	0	0
GHCND:USC00417388	RAINBOW TX US	197.5	32.26194	-97.70639	20100524	9999	9999	0	0	0
GHCND:USC00417388	RAINBOW TX US	197.5	32.26194	-97.70639	20100525	9999	9999	0	0	0
GHCND:USC00417388	RAINBOW TX US	197.5	32.26194	-97.70639	20100526	9999	9999	0	0	0
GHCND:USC00417388	RAINBOW TX US	197.5	32.26194	-97.70639	20100527	9999	9999	0	0	0
GHCND:USC00417388	RAINBOW TX US	197.5	32.26194	-97.70639	20100528	9999	9999	0	0	0
GHCND:USC00417388	RAINBOW TX US	197.5	32.26194	-97.70639	20100529	9999	9999	0	0	0
GHCND:USC00417388	RAINBOW TX US	197.5	32.26194	-97.70639	20100530	9999	9999	0	0	0
GHCND:USC00417388	RAINBOW TX US	197.5	32.26194	-97.70639	20100531	9999	9999	0	0	0
GHCND:USC00417388	RAINBOW TX US	197.5	32.26194	-97.70639	20100601	9999	9999	0	0	0
GHCND:USC00417388	RAINBOW TX US	197.5	32.26194	-97.70639	20100602	9999	9999	0	0	0
GHCND:USC00417388	RAINBOW TX US	197.5	32.26194	-97.70639	20100603	9999	9999	10	0	0
GHCND:USC00417388	RAINBOW TX US	197.5	32.26194	-97.70639	20100604	9999	9999	0	0	0

STATION	STATION_NAME	ELEVATION	LATITUDE	LONGITUDE	DATE	DAPR	MDPR	PRCP	SNOW	SNWD
GHCND:USC00417388	RAINBOW TX US	197.5	32.26194	-97.70639	20100605	9999	9999	0	0	0
GHCND:USC00417388	RAINBOW TX US	197.5	32.26194	-97.70639	20100606	9999	9999	0	0	0
GHCND:USC00417388	RAINBOW TX US	197.5	32.26194	-97.70639	20100607	9999	9999	0	0	0
GHCND:USC00417388	RAINBOW TX US	197.5	32.26194	-97.70639	20100608	9999	9999	0	0	0
GHCND:USC00417388	RAINBOW TX US	197.5	32.26194	-97.70639	20100609	9999	9999	0	0	0
GHCND:USC00417388	RAINBOW TX US	197.5	32.26194	-97.70639	20100610	9999	9999	0	0	0
GHCND:USC00417388	RAINBOW TX US	197.5	32.26194	-97.70639	20100611	9999	9999	0	0	0
GHCND:USC00417388	RAINBOW TX US	197.5	32.26194	-97.70639	20100612	9999	9999	0	0	0
GHCND:USC00417388	RAINBOW TX US	197.5	32.26194	-97.70639	20100613	9999	9999	0	0	0
GHCND:USC00417388	RAINBOW TX US	197.5	32.26194	-97.70639	20100614	9999	9999	0	0	0
GHCND:USC00417388	RAINBOW TX US	197.5	32.26194	-97.70639	20100615	9999	9999	0	0	0
GHCND:USC00417388	RAINBOW TX US	197.5	32.26194	-97.70639	20100616	9999	9999	0	0	0
GHCND:USC00417388	RAINBOW TX US	197.5	32.26194	-97.70639	20100617	9999	9999	0	0	0
GHCND:USC00417388	RAINBOW TX US	197.5	32.26194	-97.70639	20100618	9999	9999	0	0	0
GHCND:USC00417388	RAINBOW TX US	197.5	32.26194	-97.70639	20100619	9999	9999	0	0	0
GHCND:USC00417388	RAINBOW TX US	197.5	32.26194	-97.70639	20100620	9999	9999	0	0	0
GHCND:USC00417388	RAINBOW TX US	197.5	32.26194	-97.70639	20100621	9999	9999	0	0	0
GHCND:USC00417388	RAINBOW TX US	197.5	32.26194	-97.70639	20100622	9999	9999	0	0	0
GHCND:USC00417388	RAINBOW TX US	197.5	32.26194	-97.70639	20100623	9999	9999	0	0	0
GHCND:USC00417388	RAINBOW TX US	197.5	32.26194	-97.70639	20100624	9999	9999	0	0	0
GHCND:USC00417388	RAINBOW TX US	197.5	32.26194	-97.70639	20100625	9999	9999	0	0	0
GHCND:USC00417388	RAINBOW TX US	197.5	32.26194	-97.70639	20100626	9999	9999	53	0	0
GHCND:USC00417388	RAINBOW TX US	197.5	32.26194	-97.70639	20100627	9999	9999	0	0	0
GHCND:USC00417388	RAINBOW TX US	197.5	32.26194	-97.70639	20100628	9999	9999	0	0	0
GHCND:USC00417388	RAINBOW TX US	197.5	32.26194	-97.70639	20100629	9999	9999	25	0	0
GHCND:USC00417388	RAINBOW TX US	197.5	32.26194	-97.70639	20100630	9999	9999	30	0	0
GHCND:USC00417388	RAINBOW TX US	197.5	32.26194	-97.70639	20100701	9999	9999	109	0	0
GHCND:USC00417388	RAINBOW TX US	197.5	32.26194	-97.70639	20100702	9999	9999	135	0	0
GHCND:USC00417388	RAINBOW TX US	197.5	32.26194	-97.70639	20100703	9999	9999	76	0	0
GHCND:USC00417388	RAINBOW TX US	197.5	32.26194	-97.70639	20100704	9999	9999	8	0	0
GHCND:USC00417388	RAINBOW TX US	197.5	32.26194	-97.70639	20100705	9999	9999	0	0	0
GHCND:USC00417388	RAINBOW TX US	197.5	32.26194	-97.70639	20100706	9999	9999	0	0	0
GHCND:USC00417388	RAINBOW TX US	197.5	32.26194	-97.70639	20100707	9999	9999	0	0	0
GHCND:USC00417388	RAINBOW TX US	197.5	32.26194	-97.70639	20100708	9999	9999	0	0	0
GHCND:USC00417388	RAINBOW TX US	197.5	32.26194	-97.70639	20100709	9999	9999	71	0	0
GHCND:USC00417388	RAINBOW TX US	197.5	32.26194	-97.70639	20100710	9999	9999	173	0	0
GHCND:USC00417388	RAINBOW TX US	197.5	32.26194	-97.70639	20100711	9999	9999	0	0	0
GHCND:USC00417388	RAINBOW TX US	197.5	32.26194	-97.70639	20100712	9999	9999	0	0	0
GHCND:USC00417388	RAINBOW TX US	197.5	32.26194	-97.70639	20100713	9999	9999	0	0	0
GHCND:USC00417388	RAINBOW TX US	197.5	32.26194	-97.70639	20100714	9999	9999	0	0	0
GHCND:USC00417388	RAINBOW TX US	197.5	32.26194	-97.70639	20100715	9999	9999	0	0	0

STATION	STATION_NAME	ELEVATION	LATITUDE	LONGITUDE	DATE	DAPR	MDPR	PRCP	SNOW	SNWD
GHCND:USC00417388	RAINBOW TX US	197.5	32.26194	-97.70639	20100716	9999	9999	0	0	0
GHCND:USC00417388	RAINBOW TX US	197.5	32.26194	-97.70639	20100717	9999	9999	0	0	0
GHCND:USC00417388	RAINBOW TX US	197.5	32.26194	-97.70639	20100718	9999	9999	0	0	0
GHCND:USC00417388	RAINBOW TX US	197.5	32.26194	-97.70639	20100719	9999	9999	0	0	0
GHCND:USC00417388	RAINBOW TX US	197.5	32.26194	-97.70639	20100720	9999	9999	0	0	0
GHCND:USC00417388	RAINBOW TX US	197.5	32.26194	-97.70639	20100721	9999	9999	0	0	0
GHCND:USC00417388	RAINBOW TX US	197.5	32.26194	-97.70639	20100722	9999	9999	0	0	0
GHCND:USC00417388	RAINBOW TX US	197.5	32.26194	-97.70639	20100723	9999	9999	0	0	0
GHCND:USC00417388	RAINBOW TX US	197.5	32.26194	-97.70639	20100724	9999	9999	8	0	0
GHCND:USC00417388	RAINBOW TX US	197.5	32.26194	-97.70639	20100725	9999	9999	0	0	0
GHCND:USC00417388	RAINBOW TX US	197.5	32.26194	-97.70639	20100726	9999	9999	0	0	0
GHCND:USC00417388	RAINBOW TX US	197.5	32.26194	-97.70639	20100727	9999	9999	76	0	0
GHCND:USC00417388	RAINBOW TX US	197.5	32.26194	-97.70639	20100728	9999	9999	5	0	0
GHCND:USC00417388	RAINBOW TX US	197.5	32.26194	-97.70639	20100729	9999	9999	0	0	0
GHCND:USC00417388	RAINBOW TX US	197.5	32.26194	-97.70639	20100730	9999	9999	0	0	0
GHCND:USC00417388	RAINBOW TX US	197.5	32.26194	-97.70639	20100731	9999	9999	0	0	0
GHCND:USC00417388	RAINBOW TX US	197.5	32.26194	-97.70639	20100801	9999	9999	0	0	0
GHCND:USC00417388	RAINBOW TX US	197.5	32.26194	-97.70639	20100802	9999	9999	0	0	0
GHCND:USC00417388	RAINBOW TX US	197.5	32.26194	-97.70639	20100803	9999	9999	0	0	0
GHCND:USC00417388	RAINBOW TX US	197.5	32.26194	-97.70639	20100804	9999	9999	0	0	0
GHCND:USC00417388	RAINBOW TX US	197.5	32.26194	-97.70639	20100805	9999	9999	0	0	0
GHCND:USC00417388	RAINBOW TX US	197.5	32.26194	-97.70639	20100806	9999	9999	0	0	0
GHCND:USC00417388	RAINBOW TX US	197.5	32.26194	-97.70639	20100807	9999	9999	99	0	0
GHCND:USC00417388	RAINBOW TX US	197.5	32.26194	-97.70639	20100808	9999	9999	0	0	0
GHCND:USC00417388	RAINBOW TX US	197.5	32.26194	-97.70639	20100809	9999	9999	0	0	0
GHCND:USC00417388	RAINBOW TX US	197.5	32.26194	-97.70639	20100810	9999	9999	0	0	0
GHCND:USC00417388	RAINBOW TX US	197.5	32.26194	-97.70639	20100811	9999	9999	0	0	0
GHCND:USC00417388	RAINBOW TX US	197.5	32.26194	-97.70639	20100812	9999	9999	0	0	0
GHCND:USC00417388	RAINBOW TX US	197.5	32.26194	-97.70639	20100813	9999	9999	0	0	0
GHCND:USC00417388	RAINBOW TX US	197.5	32.26194	-97.70639	20100814	9999	9999	0	0	0
GHCND:USC00417388	RAINBOW TX US	197.5	32.26194	-97.70639	20100815	9999	9999	0	0	0
GHCND:USC00417388	RAINBOW TX US	197.5	32.26194	-97.70639	20100816	9999	9999	0	0	0
GHCND:USC00417388	RAINBOW TX US	197.5	32.26194	-97.70639	20100817	9999	9999	15	0	0
GHCND:USC00417388	RAINBOW TX US	197.5	32.26194	-97.70639	20100818	9999	9999	0	0	0
GHCND:USC00417388	RAINBOW TX US	197.5	32.26194	-97.70639	20100819	9999	9999	0	0	0
GHCND:USC00417388	RAINBOW TX US	197.5	32.26194	-97.70639	20100820	9999	9999	0	0	0
GHCND:USC00417388	RAINBOW TX US	197.5	32.26194	-97.70639	20100821	9999	9999	0	0	0
GHCND:USC00417388	RAINBOW TX US	197.5	32.26194	-97.70639	20100822	9999	9999	0	0	0
GHCND:USC00417388	RAINBOW TX US	197.5	32.26194	-97.70639	20100823	9999	9999	0	0	0
GHCND:USC00417388	RAINBOW TX US	197.5	32.26194	-97.70639	20100824	9999	9999	0	0	0
GHCND:USC00417388	RAINBOW TX US	197.5	32.26194	-97.70639	20100825	9999	9999	340	0	0

STATION	STATION_NAME	ELEVATION	LATITUDE	LONGITUDE	DATE	DAPR	MDPR	PRCP	SNOW	SNWD
GHCND:USC00417388	RAINBOW TX US	197.5	32.26194	-97.70639	20100826	9999	9999	0	0	0
GHCND:USC00417388	RAINBOW TX US	197.5	32.26194	-97.70639	20100827	9999	9999	0	0	0
GHCND:USC00417388	RAINBOW TX US	197.5	32.26194	-97.70639	20100828	9999	9999	0	0	0
GHCND:USC00417388	RAINBOW TX US	197.5	32.26194	-97.70639	20100829	9999	9999	0	0	0
GHCND:USC00417388	RAINBOW TX US	197.5	32.26194	-97.70639	20100830	9999	9999	0	0	0
GHCND:USC00417388	RAINBOW TX US	197.5	32.26194	-97.70639	20100831	9999	9999	0	0	0
GHCND:USC00417388	RAINBOW TX US	197.5	32.26194	-97.70639	20100901	9999	9999	0	0	0
GHCND:USC00417388	RAINBOW TX US	197.5	32.26194	-97.70639	20100902	9999	9999	772	0	0
GHCND:USC00417388	RAINBOW TX US	197.5	32.26194	-97.70639	20100903	9999	9999	264	0	0
GHCND:USC00417388	RAINBOW TX US	197.5	32.26194	-97.70639	20100904	9999	9999	0	0	0
GHCND:USC00417388	RAINBOW TX US	197.5	32.26194	-97.70639	20100905	9999	9999	0	0	0
GHCND:USC00417388	RAINBOW TX US	197.5	32.26194	-97.70639	20100906	9999	9999	0	0	0
GHCND:USC00417388	RAINBOW TX US	197.5	32.26194	-97.70639	20100907	9999	9999	208	0	0
GHCND:USC00417388	RAINBOW TX US	197.5	32.26194	-97.70639	20100908	9999	9999	1001	0	0
GHCND:USC00417388	RAINBOW TX US	197.5	32.26194	-97.70639	20100909	9999	9999	8	0	0
GHCND:USC00417388	RAINBOW TX US	197.5	32.26194	-97.70639	20100910	9999	9999	0	0	0
GHCND:USC00417388	RAINBOW TX US	197.5	32.26194	-97.70639	20100911	9999	9999	0	0	0
GHCND:USC00417388	RAINBOW TX US	197.5	32.26194	-97.70639	20100912	9999	9999	0	0	0
GHCND:USC00417388	RAINBOW TX US	197.5	32.26194	-97.70639	20100913	9999	9999	0	0	0
GHCND:USC00417388	RAINBOW TX US	197.5	32.26194	-97.70639	20100914	9999	9999	0	0	0
GHCND:USC00417388	RAINBOW TX US	197.5	32.26194	-97.70639	20100915	9999	9999	0	0	0
GHCND:USC00417388	RAINBOW TX US	197.5	32.26194	-97.70639	20100916	9999	9999	0	0	0
GHCND:USC00417388	RAINBOW TX US	197.5	32.26194	-97.70639	20100917	9999	9999	0	0	0
GHCND:USC00417388	RAINBOW TX US	197.5	32.26194	-97.70639	20100918	9999	9999	0	0	0
GHCND:USC00417388	RAINBOW TX US	197.5	32.26194	-97.70639	20100919	9999	9999	0	0	0
GHCND:USC00417388	RAINBOW TX US	197.5	32.26194	-97.70639	20100920	9999	9999	0	0	0
GHCND:USC00417388	RAINBOW TX US	197.5	32.26194	-97.70639	20100921	9999	9999	0	0	0
GHCND:USC00417388	RAINBOW TX US	197.5	32.26194	-97.70639	20100922	9999	9999	0	0	0
GHCND:USC00417388	RAINBOW TX US	197.5	32.26194	-97.70639	20100923	9999	9999	0	0	0
GHCND:USC00417388	RAINBOW TX US	197.5	32.26194	-97.70639	20100924	9999	9999	0	0	0
GHCND:USC00417388	RAINBOW TX US	197.5	32.26194	-97.70639	20100925	9999	9999	0	0	0
GHCND:USC00417388	RAINBOW TX US	197.5	32.26194	-97.70639	20100926	9999	9999	178	0	0
GHCND:USC00417388	RAINBOW TX US	197.5	32.26194	-97.70639	20100927	9999	9999	0	0	0
GHCND:USC00417388	RAINBOW TX US	197.5	32.26194	-97.70639	20100928	9999	9999	0	0	0
GHCND:USC00417388	RAINBOW TX US	197.5	32.26194	-97.70639	20100929	9999	9999	0	0	0
GHCND:USC00417388	RAINBOW TX US	197.5	32.26194	-97.70639	20100930	9999	9999	0	0	0
GHCND:USC00417388	RAINBOW TX US	197.5	32.26194	-97.70639	20101001	9999	9999	0	0	0
GHCND:USC00417388	RAINBOW TX US	197.5	32.26194	-97.70639	20101002	9999	9999	0	0	0
GHCND:USC00417388	RAINBOW TX US	197.5	32.26194	-97.70639	20101003	9999	9999	0	0	0
GHCND:USC00417388	RAINBOW TX US	197.5	32.26194	-97.70639	20101004	9999	9999	0	0	0
GHCND:USC00417388	RAINBOW TX US	197.5	32.26194	-97.70639	20101005	9999	9999	0	0	0







STATION	STATION_NAME	ELEVATION	LATITUDE	LONGITUDE	DATE	DAPR	MDPR	PRCP	SNOW	SNWD
GHCND:USC00417388	RAINBOW TX US	197.5	32.26194	-97.70639	20101227	9999	9999	0	0	0
GHCND:USC00417388	RAINBOW TX US	197.5	32.26194	-97.70639	20101228	9999	9999	0	0	0
GHCND:USC00417388	RAINBOW TX US	197.5	32.26194	-97.70639	20101229	9999	9999	198	0	0
GHCND:USC00417388	RAINBOW TX US	197.5	32.26194	-97.70639	20101230	9999	9999	3	0	0
GHCND:USC00417388	RAINBOW TX US	197.5	32.26194	-97.70639	20101231	9999	9999	0	0	0
GHCND:USC00417388	RAINBOW TX US	197.5	32.26194	-97.70639	20110101	9999	9999	0	9999	9999
GHCND:USC00417388	RAINBOW TX US	197.5	32.26194	-97.70639	20110102	9999	9999	0	9999	9999
GHCND:USC00417388	RAINBOW TX US	197.5	32.26194	-97.70639	20110103	9999	9999	0	9999	9999
GHCND:USC00417388	RAINBOW TX US	197.5	32.26194	-97.70639	20110104	9999	9999	0	9999	9999
GHCND:USC00417388	RAINBOW TX US	197.5	32.26194	-97.70639	20110105	9999	9999	0	9999	9999
GHCND:USC00417388	RAINBOW TX US	197.5	32.26194	-97.70639	20110106	9999	9999	0	9999	9999
GHCND:USC00417388	RAINBOW TX US	197.5	32.26194	-97.70639	20110107	9999	9999	0	9999	9999
GHCND:USC00417388	RAINBOW TX US	197.5	32.26194	-97.70639	20110108	9999	9999	0	9999	9999
GHCND:USC00417388	RAINBOW TX US	197.5	32.26194	-97.70639	20110109	9999	9999	284	9999	9999
GHCND:USC00417388	RAINBOW TX US	197.5	32.26194	-97.70639	20110110	9999	9999	56	9999	9999
GHCND:USC00417388	RAINBOW TX US	197.5	32.26194	-97.70639	20110111	9999	9999	0	9999	9999
GHCND:USC00417388	RAINBOW TX US	197.5	32.26194	-97.70639	20110112	9999	9999	0	9999	9999
GHCND:USC00417388	RAINBOW TX US	197.5	32.26194	-97.70639	20110113	9999	9999	0	9999	9999
GHCND:USC00417388	RAINBOW TX US	197.5	32.26194	-97.70639	20110114	9999	9999	0	9999	9999
GHCND:USC00417388	RAINBOW TX US	197.5	32.26194	-97.70639	20110115	9999	9999	10	9999	9999
GHCND:USC00417388	RAINBOW TX US	197.5	32.26194	-97.70639	20110116	9999	9999	71	9999	9999
GHCND:USC00417388	RAINBOW TX US	197.5	32.26194	-97.70639	20110117	9999	9999	0	9999	9999
GHCND:USC00417388	RAINBOW TX US	197.5	32.26194	-97.70639	20110118	9999	9999	5	9999	9999
GHCND:USC00417388	RAINBOW TX US	197.5	32.26194	-97.70639	20110119	9999	9999	0	9999	9999
GHCND:USC00417388	RAINBOW TX US	197.5	32.26194	-97.70639	20110120	9999	9999	0	9999	9999
GHCND:USC00417388	RAINBOW TX US	197.5	32.26194	-97.70639	20110121	9999	9999	0	9999	9999
GHCND:USC00417388	RAINBOW TX US	197.5	32.26194	-97.70639	20110122	9999	9999	0	9999	9999
GHCND:USC00417388	RAINBOW TX US	197.5	32.26194	-97.70639	20110123	9999	9999	0	9999	9999
GHCND:USC00417388	RAINBOW TX US	197.5	32.26194	-97.70639	20110124	9999	9999	0	9999	9999
GHCND:USC00417388	RAINBOW TX US	197.5	32.26194	-97.70639	20110125	9999	9999	0	9999	9999
GHCND:USC00417388	RAINBOW TX US	197.5	32.26194	-97.70639	20110126	9999	9999	0	9999	9999
GHCND:USC00417388	RAINBOW TX US	197.5	32.26194	-97.70639	20110127	9999	9999	0	9999	9999
GHCND:USC00417388	RAINBOW TX US	197.5	32.26194	-97.70639	20110128	9999	9999	0	9999	9999
GHCND:USC00417388	RAINBOW TX US	197.5	32.26194	-97.70639	20110129	9999	9999	0	9999	9999
GHCND:USC00417388	RAINBOW TX US	197.5	32.26194	-97.70639	20110130	9999	9999	20	9999	9999
GHCND:USC00417388	RAINBOW TX US	197.5	32.26194	-97.70639	20110131	9999	9999	0	9999	9999
GHCND:USC00417388	RAINBOW TX US	197.5	32.26194	-97.70639	20110201	9999	9999	84	9999	9999
GHCND:USC00417388	RAINBOW TX US	197.5	32.26194	-97.70639	20110202	9999	9999	0	9999	9999
GHCND:USC00417388	RAINBOW TX US	197.5	32.26194	-97.70639	20110203	9999	9999	0	9999	9999
GHCND:USC00417388	RAINBOW TX US	197.5	32.26194	-97.70639	20110204	9999	9999	46	9999	9999
GHCND:USC00417388	RAINBOW TX US	197.5	32.26194	-97.70639	20110205	9999	9999	0	9999	9999

















STATION	STATION_NAME	ELEVATION	LATITUDE	LONGITUDE	DATE	DAPR	MDPR	PRCP	SNOW	SNWD
GHCND:USC00417388	RAINBOW TX US	197.5	32.26194	-97.70639	20111120	9999	9999	0	9999	9999
GHCND:USC00417388	RAINBOW TX US	197.5	32.26194	-97.70639	20111121	9999	9999	13	9999	9999
GHCND:USC00417388	RAINBOW TX US	197.5	32.26194	-97.70639	20111122	9999	9999	203	9999	9999
GHCND:USC00417388	RAINBOW TX US	197.5	32.26194	-97.70639	20111123	9999	9999	0	9999	9999
GHCND:USC00417388	RAINBOW TX US	197.5	32.26194	-97.70639	20111124	9999	9999	0	9999	9999
GHCND:USC00417388	RAINBOW TX US	197.5	32.26194	-97.70639	20111125	9999	9999	0	9999	9999
GHCND:USC00417388	RAINBOW TX US	197.5	32.26194	-97.70639	20111126	9999	9999	15	9999	9999
GHCND:USC00417388	RAINBOW TX US	197.5	32.26194	-97.70639	20111127	9999	9999	0	9999	9999
GHCND:USC00417388	RAINBOW TX US	197.5	32.26194	-97.70639	20111128	9999	9999	0	9999	9999
GHCND:USC00417388	RAINBOW TX US	197.5	32.26194	-97.70639	20111129	9999	9999	0	9999	9999
GHCND:USC00417388	RAINBOW TX US	197.5	32.26194	-97.70639	20111130	9999	9999	0	9999	9999
GHCND:USC00417388	RAINBOW TX US	197.5	32.26194	-97.70639	20111201	9999	9999	0	9999	9999
GHCND:USC00417388	RAINBOW TX US	197.5	32.26194	-97.70639	20111202	9999	9999	25	9999	9999
GHCND:USC00417388	RAINBOW TX US	197.5	32.26194	-97.70639	20111203	9999	9999	28	9999	9999
GHCND:USC00417388	RAINBOW TX US	197.5	32.26194	-97.70639	20111204	9999	9999	500	9999	9999
GHCND:USC00417388	RAINBOW TX US	197.5	32.26194	-97.70639	20111205	9999	9999	269	9999	9999
GHCND:USC00417388	RAINBOW TX US	197.5	32.26194	-97.70639	20111206	9999	9999	0	9999	9999
GHCND:USC00417388	RAINBOW TX US	197.5	32.26194	-97.70639	20111207	9999	9999	0	9999	9999
GHCND:USC00417388	RAINBOW TX US	197.5	32.26194	-97.70639	20111208	9999	9999	0	9999	9999
GHCND:USC00417388	RAINBOW TX US	197.5	32.26194	-97.70639	20111209	9999	9999	0	9999	9999
GHCND:USC00417388	RAINBOW TX US	197.5	32.26194	-97.70639	20111210	9999	9999	0	9999	9999
GHCND:USC00417388	RAINBOW TX US	197.5	32.26194	-97.70639	20111211	9999	9999	0	9999	9999
GHCND:USC00417388	RAINBOW TX US	197.5	32.26194	-97.70639	20111212	9999	9999	0	9999	9999
GHCND:USC00417388	RAINBOW TX US	197.5	32.26194	-97.70639	20111213	9999	9999	0	9999	9999
GHCND:USC00417388	RAINBOW TX US	197.5	32.26194	-97.70639	20111214	9999	9999	41	9999	9999
GHCND:USC00417388	RAINBOW TX US	197.5	32.26194	-97.70639	20111215	9999	9999	53	9999	9999
GHCND:USC00417388	RAINBOW TX US	197.5	32.26194	-97.70639	20111216	9999	9999	97	9999	9999
GHCND:USC00417388	RAINBOW TX US	197.5	32.26194	-97.70639	20111217	9999	9999	0	9999	9999
GHCND:USC00417388	RAINBOW TX US	197.5	32.26194	-97.70639	20111218	9999	9999	0	9999	9999
GHCND:USC00417388	RAINBOW TX US	197.5	32.26194	-97.70639	20111219	9999	9999	0	9999	9999
GHCND:USC00417388	RAINBOW TX US	197.5	32.26194	-97.70639	20111220	9999	9999	86	9999	9999
GHCND:USC00417388	RAINBOW TX US	197.5	32.26194	-97.70639	20111221	9999	9999	0	9999	9999
GHCND:USC00417388	RAINBOW TX US	197.5	32.26194	-97.70639	20111222	9999	9999	0	9999	9999
GHCND:USC00417388	RAINBOW TX US	197.5	32.26194	-97.70639	20111223	9999	9999	0	9999	9999
GHCND:USC00417388	RAINBOW TX US	197.5	32.26194	-97.70639	20111224	9999	9999	0	9999	9999
GHCND:USC00417388	RAINBOW TX US	197.5	32.26194	-97.70639	20111225	9999	9999	43	9999	9999
GHCND:USC00417388	RAINBOW TX US	197.5	32.26194	-97.70639	20111226	9999	9999	0	9999	9999
GHCND:USC00417388	RAINBOW TX US	197.5	32.26194	-97.70639	20111227	9999	9999	0	9999	9999
GHCND:USC00417388	RAINBOW TX US	197.5	32.26194	-97.70639	20111228	9999	9999	0	9999	9999
GHCND:USC00417388	RAINBOW TX US	197.5	32.26194	-97.70639	20111229	9999	9999	0	9999	9999
GHCND:USC00417388	RAINBOW TX US	197.5	32.26194	-97.70639	20111230	9999	9999	0	9999	9999



STATION	STATION_NAME	ELEVATION	LATITUDE	LONGITUDE	DATE	DAPR	MDPR	PRCP	SNOW	SNWD
GHCND:USC00417388	RAINBOW TX US	197.5	32.26194	-97.70639	20120210	9999	9999	28	9999	9999
GHCND:USC00417388	RAINBOW TX US	197.5	32.26194	-97.70639	20120211	9999	9999	0	9999	9999
GHCND:USC00417388	RAINBOW TX US	197.5	32.26194	-97.70639	20120212	9999	9999	0	9999	9999
GHCND:USC00417388	RAINBOW TX US	197.5	32.26194	-97.70639	20120213	9999	9999	53	9999	9999
GHCND:USC00417388	RAINBOW TX US	197.5	32.26194	-97.70639	20120214	9999	9999	0	9999	9999
GHCND:USC00417388	RAINBOW TX US	197.5	32.26194	-97.70639	20120215	9999	9999	8	9999	9999
GHCND:USC00417388	RAINBOW TX US	197.5	32.26194	-97.70639	20120216	9999	9999	0	9999	9999
GHCND:USC00417388	RAINBOW TX US	197.5	32.26194	-97.70639	20120217	9999	9999	51	9999	9999
GHCND:USC00417388	RAINBOW TX US	197.5	32.26194	-97.70639	20120218	9999	9999	335	9999	9999
GHCND:USC00417388	RAINBOW TX US	197.5	32.26194	-97.70639	20120219	9999	9999	251	9999	9999
GHCND:USC00417388	RAINBOW TX US	197.5	32.26194	-97.70639	20120220	9999	9999	0	9999	9999
GHCND:USC00417388	RAINBOW TX US	197.5	32.26194	-97.70639	20120221	9999	9999	0	9999	9999
GHCND:USC00417388	RAINBOW TX US	197.5	32.26194	-97.70639	20120222	9999	9999	0	9999	9999
GHCND:USC00417388	RAINBOW TX US	197.5	32.26194	-97.70639	20120223	9999	9999	0	9999	9999
GHCND:USC00417388	RAINBOW TX US	197.5	32.26194	-97.70639	20120224	9999	9999	0	9999	9999
GHCND:USC00417388	RAINBOW TX US	197.5	32.26194	-97.70639	20120225	9999	9999	0	9999	9999
GHCND:USC00417388	RAINBOW TX US	197.5	32.26194	-97.70639	20120226	9999	9999	0	9999	9999
GHCND:USC00417388	RAINBOW TX US	197.5	32.26194	-97.70639	20120227	9999	9999	0	9999	9999
GHCND:USC00417388	RAINBOW TX US	197.5	32.26194	-97.70639	20120228	9999	9999	0	9999	9999
GHCND:USC00417388	RAINBOW TX US	197.5	32.26194	-97.70639	20120229	9999	9999	0	9999	9999
GHCND:USC00417388	RAINBOW TX US	197.5	32.26194	-97.70639	20120301	9999	9999	0	9999	9999
GHCND:USC00417388	RAINBOW TX US	197.5	32.26194	-97.70639	20120302	9999	9999	0	9999	9999
GHCND:USC00417388	RAINBOW TX US	197.5	32.26194	-97.70639	20120303	9999	9999	0	9999	9999
GHCND:USC00417388	RAINBOW TX US	197.5	32.26194	-97.70639	20120304	9999	9999	0	9999	9999
GHCND:USC00417388	RAINBOW TX US	197.5	32.26194	-97.70639	20120305	9999	9999	0	9999	9999
GHCND:USC00417388	RAINBOW TX US	197.5	32.26194	-97.70639	20120306	9999	9999	0	9999	9999
GHCND:USC00417388	RAINBOW TX US	197.5	32.26194	-97.70639	20120307	9999	9999	0	9999	9999
GHCND:USC00417388	RAINBOW TX US	197.5	32.26194	-97.70639	20120308	9999	9999	0	9999	9999
GHCND:USC00417388	RAINBOW TX US	197.5	32.26194	-97.70639	20120309	9999	9999	20	9999	9999
GHCND:USC00417388	RAINBOW TX US	197.5	32.26194	-97.70639	20120310	9999	9999	102	9999	9999
GHCND:USC00417388	RAINBOW TX US	197.5	32.26194	-97.70639	20120311	9999	9999	279	9999	9999
GHCND:USC00417388	RAINBOW TX US	197.5	32.26194	-97.70639	20120312	9999	9999	0	9999	9999
GHCND:USC00417388	RAINBOW TX US	197.5	32.26194	-97.70639	20120313	9999	9999	0	9999	9999
GHCND:USC00417388	RAINBOW TX US	197.5	32.26194	-97.70639	20120314	9999	9999	0	9999	9999
GHCND:USC00417388	RAINBOW TX US	197.5	32.26194	-97.70639	20120315	9999	9999	0	9999	9999
GHCND:USC00417388	RAINBOW TX US	197.5	32.26194	-97.70639	20120316	9999	9999	0	9999	9999
GHCND:USC00417388	RAINBOW TX US	197.5	32.26194	-97.70639	20120317	9999	9999	0	9999	9999
GHCND:USC00417388	RAINBOW TX US	197.5	32.26194	-97.70639	20120318	9999	9999	0	9999	9999
GHCND:USC00417388	RAINBOW TX US	197.5	32.26194	-97.70639	20120319	9999	9999	0	9999	9999
GHCND:USC00417388	RAINBOW TX US	197.5	32.26194	-97.70639	20120320	9999	9999	825	9999	9999
GHCND:USC00417388	RAINBOW TX US	197.5	32.26194	-97.70639	20120321	9999	9999	8	9999	9999









STATION	STATION_NAME	ELEVATION	LATITUDE	LONGITUDE	DATE	DAPR	MDPR	PRCP	SNOW	SNWD
GHCND:USC00417388	RAINBOW TX US	197.5	32.26194	-97.70639	20120902	9999	9999	0	9999	9999
GHCND:USC00417388	RAINBOW TX US	197.5	32.26194	-97.70639	20120903	9999	9999	0	9999	9999
GHCND:USC00417388	RAINBOW TX US	197.5	32.26194	-97.70639	20120904	9999	9999	0	9999	9999
GHCND:USC00417388	RAINBOW TX US	197.5	32.26194	-97.70639	20120905	9999	9999	0	9999	9999
GHCND:USC00417388	RAINBOW TX US	197.5	32.26194	-97.70639	20120906	9999	9999	0	9999	9999
GHCND:USC00417388	RAINBOW TX US	197.5	32.26194	-97.70639	20120907	9999	9999	0	9999	9999
GHCND:USC00417388	RAINBOW TX US	197.5	32.26194	-97.70639	20120908	9999	9999	0	9999	9999
GHCND:USC00417388	RAINBOW TX US	197.5	32.26194	-97.70639	20120909	9999	9999	0	9999	9999
GHCND:USC00417388	RAINBOW TX US	197.5	32.26194	-97.70639	20120910	9999	9999	0	9999	9999
GHCND:USC00417388	RAINBOW TX US	197.5	32.26194	-97.70639	20120911	9999	9999	0	9999	9999
GHCND:USC00417388	RAINBOW TX US	197.5	32.26194	-97.70639	20120912	9999	9999	0	9999	9999
GHCND:USC00417388	RAINBOW TX US	197.5	32.26194	-97.70639	20120913	9999	9999	0	9999	9999
GHCND:USC00417388	RAINBOW TX US	197.5	32.26194	-97.70639	20120914	9999	9999	56	9999	9999
GHCND:USC00417388	RAINBOW TX US	197.5	32.26194	-97.70639	20120915	9999	9999	0	9999	9999
GHCND:USC00417388	RAINBOW TX US	197.5	32.26194	-97.70639	20120916	9999	9999	81	9999	9999
GHCND:USC00417388	RAINBOW TX US	197.5	32.26194	-97.70639	20120917	9999	9999	3	9999	9999
GHCND:USC00417388	RAINBOW TX US	197.5	32.26194	-97.70639	20120918	9999	9999	0	9999	9999
GHCND:USC00417388	RAINBOW TX US	197.5	32.26194	-97.70639	20120919	9999	9999	0	9999	9999
GHCND:USC00417388	RAINBOW TX US	197.5	32.26194	-97.70639	20120920	9999	9999	0	9999	9999
GHCND:USC00417388	RAINBOW TX US	197.5	32.26194	-97.70639	20120921	9999	9999	0	9999	9999
GHCND:USC00417388	RAINBOW TX US	197.5	32.26194	-97.70639	20120922	9999	9999	0	9999	9999
GHCND:USC00417388	RAINBOW TX US	197.5	32.26194	-97.70639	20120923	9999	9999	0	9999	9999
GHCND:USC00417388	RAINBOW TX US	197.5	32.26194	-97.70639	20120924	9999	9999	0	9999	9999
GHCND:USC00417388	RAINBOW TX US	197.5	32.26194	-97.70639	20120925	9999	9999	0	9999	9999
GHCND:USC00417388	RAINBOW TX US	197.5	32.26194	-97.70639	20120926	9999	9999	0	9999	9999
GHCND:USC00417388	RAINBOW TX US	197.5	32.26194	-97.70639	20120927	9999	9999	0	9999	9999
GHCND:USC00417388	RAINBOW TX US	197.5	32.26194	-97.70639	20120928	9999	9999	0	9999	9999
GHCND:USC00417388	RAINBOW TX US	197.5	32.26194	-97.70639	20120929	9999	9999	76	9999	9999
GHCND:USC00417388	RAINBOW TX US	197.5	32.2619	-97.7063	20120930	9999	9999	546	9999	9999
GHCND:USC00417388	RAINBOW TX US	197.5	32.2619	-97.7063	20121017	9999	9999	0	9999	9999
GHCND:USC00417388	RAINBOW TX US	197.5	32.2619	-97.7063	20121018	9999	9999	0	9999	9999
GHCND:USC00417388	RAINBOW TX US	197.5	32.2619	-97.7063	20121019	9999	9999	0	9999	9999
GHCND:USC00417388	RAINBOW TX US	197.5	32.2619	-97.7063	20121020	9999	9999	0	9999	9999
GHCND:USC00417388	RAINBOW TX US	197.5	32.2619	-97.7063	20121029	9999	9999	0	9999	9999
GHCND:USC00417388	RAINBOW TX US	197.5	32.2619	-97.7063	20121030	9999	9999	0	9999	9999
GHCND:USC00417388	RAINBOW TX US	197.5	32.2619	-97.7063	20121031	9999	9999	0	9999	9999



## Randall Lantz

**From:** NCDC CDO [noreply@noaa.gov]  
**Sent:** Tuesday, November 20, 2012 9:23 AM  
**To:** Randall Lantz  
**Subject:** Climate Data Online request 107212 complete

You are receiving this email because a request was made using this email address at the NCDC Climate Data Online website. This email is automatically created and distributed; please do not reply to this email.  
To ensure you receive emails from NCDC, please add [noreply@noaa.gov](mailto:noreply@noaa.gov) to your address book.

Having issues reading this email?  
[Click here to view in your browser.](#)



**Your data request is complete and ready to download**  
<http://www1.ncdc.noaa.gov/pub/orders/107212.csv>

### Order Summary

**Order Number:** 107212

**Order Status:** Complete

**Requested Format:** Custom GHCN-Daily CSV

**Email Address:** [rlantz@enercon.com](mailto:rlantz@enercon.com)

**Date Submitted:** 2012-11-20 10:12 EST

**Date Completed:** 2012-11-20 10:22 EST

### Period of Request

**Start Date:** 9/1/1977

**End Date:** 11/15/2012

### Documentation

**Link:** [View Documentation for ordered data](#)

### Requested Data

**Custom Options:** Station name, Geographic location

**Stations:** **GHCND:USC00412096** - CRESSON 3 NW, TX US

**Data Types:** **DAPR** - Number of days included in the multiday precipitation total (MDPR)  
**SNWD** - Snow depth (mm)  
**MDPR** - Multiday precipitation total (tenths of mm; use with DAPR and DWPR, if available)  
**SNOW** - Snowfall (mm)  
**PRCP** - Precipitation (tenths of mm)

### CERTIFICATION

Certain data sets can be certified for court cases or insurance claims. Certification fees vary based on the amount of data requested. [Learn more about certification.](#)

### HELPFUL LINKS

[Track your request online](#)

[View the documentation for the data you ordered](#)

[Climate Data Online website](#)

[Report a problem](#)

### DID YOU KNOW?

The easiest way to download the files from this email is via right-click (Windows/Linux) or Command-Click (Mac)

Orders only reside on the server for up to 40 days

Data downloads are offered in multiple formats including Adobe PDF, fixed-width ASCII Text (.dat), and comma-separated value (.csv) files.

[NCDC](#) | [Climate Data Online](#) | [Check request status](#) | [CDO Help](#) | [FAQs](#) | [Data samples & documentation](#) | [Contact Us](#)

**Mailing Address:** National Climatic Data Center, Federal Building, 151 Patton Avenue, Asheville NC 28801-5001  
**Phone:** 828-271-4800 **Fax:** 828-271-4876







STATION	STATION_NAME	ELEVATION	LATITUDE	LONGITUDE	DATE	DAPR	MDPR	PRCP	SNOW	SNWD
GHCND:USC00412096	CRESSON 3 NW TX US	320	32.53333	-97.61667	19780102	9999	9999	0	0	0
GHCND:USC00412096	CRESSON 3 NW TX US	320	32.53333	-97.61667	19780103	9999	9999	0	0	0
GHCND:USC00412096	CRESSON 3 NW TX US	320	32.53333	-97.61667	19780104	9999	9999	0	0	0
GHCND:USC00412096	CRESSON 3 NW TX US	320	32.53333	-97.61667	19780105	9999	9999	0	0	0
GHCND:USC00412096	CRESSON 3 NW TX US	320	32.53333	-97.61667	19780106	9999	9999	0	0	0
GHCND:USC00412096	CRESSON 3 NW TX US	320	32.53333	-97.61667	19780107	9999	9999	0	0	0
GHCND:USC00412096	CRESSON 3 NW TX US	320	32.53333	-97.61667	19780108	9999	9999	0	0	0
GHCND:USC00412096	CRESSON 3 NW TX US	320	32.53333	-97.61667	19780109	9999	9999	0	0	0
GHCND:USC00412096	CRESSON 3 NW TX US	320	32.53333	-97.61667	19780110	9999	9999	0	0	0
GHCND:USC00412096	CRESSON 3 NW TX US	320	32.53333	-97.61667	19780111	9999	9999	0	0	0
GHCND:USC00412096	CRESSON 3 NW TX US	320	32.53333	-97.61667	19780112	9999	9999	140	51	9999
GHCND:USC00412096	CRESSON 3 NW TX US	320	32.53333	-97.61667	19780113	9999	9999	0	0	9999
GHCND:USC00412096	CRESSON 3 NW TX US	320	32.53333	-97.61667	19780114	9999	9999	0	0	9999
GHCND:USC00412096	CRESSON 3 NW TX US	320	32.53333	-97.61667	19780115	9999	9999	0	0	9999
GHCND:USC00412096	CRESSON 3 NW TX US	320	32.53333	-97.61667	19780116	9999	9999	43	0	9999
GHCND:USC00412096	CRESSON 3 NW TX US	320	32.53333	-97.61667	19780117	9999	9999	0	0	9999
GHCND:USC00412096	CRESSON 3 NW TX US	320	32.53333	-97.61667	19780118	9999	9999	0	0	9999
GHCND:USC00412096	CRESSON 3 NW TX US	320	32.53333	-97.61667	19780119	9999	9999	25	0	9999
GHCND:USC00412096	CRESSON 3 NW TX US	320	32.53333	-97.61667	19780120	9999	9999	0	0	9999
GHCND:USC00412096	CRESSON 3 NW TX US	320	32.53333	-97.61667	19780121	9999	9999	0	0	9999
GHCND:USC00412096	CRESSON 3 NW TX US	320	32.53333	-97.61667	19780122	9999	9999	51	86	9999
GHCND:USC00412096	CRESSON 3 NW TX US	320	32.53333	-97.61667	19780123	9999	9999	0	0	9999
GHCND:USC00412096	CRESSON 3 NW TX US	320	32.53333	-97.61667	19780124	9999	9999	0	0	0
GHCND:USC00412096	CRESSON 3 NW TX US	320	32.53333	-97.61667	19780125	9999	9999	0	0	0
GHCND:USC00412096	CRESSON 3 NW TX US	320	32.53333	-97.61667	19780126	9999	9999	0	0	0
GHCND:USC00412096	CRESSON 3 NW TX US	320	32.53333	-97.61667	19780127	9999	9999	0	0	0
GHCND:USC00412096	CRESSON 3 NW TX US	320	32.53333	-97.61667	19780128	9999	9999	0	0	0
GHCND:USC00412096	CRESSON 3 NW TX US	320	32.53333	-97.61667	19780129	9999	9999	0	0	0
GHCND:USC00412096	CRESSON 3 NW TX US	320	32.53333	-97.61667	19780130	9999	9999	0	0	0
GHCND:USC00412096	CRESSON 3 NW TX US	320	32.53333	-97.61667	19780131	9999	9999	0	0	0
GHCND:USC00412096	CRESSON 3 NW TX US	320	32.53333	-97.61667	19780201	9999	9999	127	0	9999
GHCND:USC00412096	CRESSON 3 NW TX US	320	32.53333	-97.61667	19780202	9999	9999	25	0	9999
GHCND:USC00412096	CRESSON 3 NW TX US	320	32.53333	-97.61667	19780203	9999	9999	0	0	9999
GHCND:USC00412096	CRESSON 3 NW TX US	320	32.53333	-97.61667	19780204	9999	9999	0	0	9999
GHCND:USC00412096	CRESSON 3 NW TX US	320	32.53333	-97.61667	19780205	9999	9999	0	0	9999
GHCND:USC00412096	CRESSON 3 NW TX US	320	32.53333	-97.61667	19780206	9999	9999	0	0	9999
GHCND:USC00412096	CRESSON 3 NW TX US	320	32.53333	-97.61667	19780207	9999	9999	69	25	9999
GHCND:USC00412096	CRESSON 3 NW TX US	320	32.53333	-97.61667	19780212	5	191	9999	9999	9999
GHCND:USC00412096	CRESSON 3 NW TX US	320	32.53333	-97.61667	19780213	9999	9999	198	0	9999
GHCND:USC00412096	CRESSON 3 NW TX US	320	32.53333	-97.61667	19780214	9999	9999	0	0	9999
GHCND:USC00412096	CRESSON 3 NW TX US	320	32.53333	-97.61667	19780215	9999	9999	0	9999	76

STATION	STATION_NAME	ELEVATION	LATITUDE	LONGITUDE	DATE	DAPR	MDPR	PRCP	SNOW	SNWD
GHCND:USC00412096	CRESSON 3 NW TX US	320	32.53333	-97.61667	19780216	9999	9999	51	0	0
GHCND:USC00412096	CRESSON 3 NW TX US	320	32.53333	-97.61667	19780217	9999	9999	20	9999	127
GHCND:USC00412096	CRESSON 3 NW TX US	320	32.53333	-97.61667	19780218	9999	9999	25	0	9999
GHCND:USC00412096	CRESSON 3 NW TX US	320	32.53333	-97.61667	19780219	9999	9999	18	0	9999
GHCND:USC00412096	CRESSON 3 NW TX US	320	32.53333	-97.61667	19780220	9999	9999	0	0	9999
GHCND:USC00412096	CRESSON 3 NW TX US	320	32.53333	-97.61667	19780221	9999	9999	0	0	9999
GHCND:USC00412096	CRESSON 3 NW TX US	320	32.53333	-97.61667	19780222	9999	9999	0	0	9999
GHCND:USC00412096	CRESSON 3 NW TX US	320	32.53333	-97.61667	19780223	9999	9999	0	0	9999
GHCND:USC00412096	CRESSON 3 NW TX US	320	32.53333	-97.61667	19780224	9999	9999	0	0	9999
GHCND:USC00412096	CRESSON 3 NW TX US	320	32.53333	-97.61667	19780225	9999	9999	0	0	9999
GHCND:USC00412096	CRESSON 3 NW TX US	320	32.53333	-97.61667	19780226	9999	9999	0	0	9999
GHCND:USC00412096	CRESSON 3 NW TX US	320	32.53333	-97.61667	19780227	9999	9999	0	0	9999
GHCND:USC00412096	CRESSON 3 NW TX US	320	32.53333	-97.61667	19780228	9999	9999	0	0	9999
GHCND:USC00412096	CRESSON 3 NW TX US	320	32.53333	-97.61667	19780301	9999	9999	0	0	0
GHCND:USC00412096	CRESSON 3 NW TX US	320	32.53333	-97.61667	19780302	9999	9999	0	0	0
GHCND:USC00412096	CRESSON 3 NW TX US	320	32.53333	-97.61667	19780303	9999	9999	0	0	0
GHCND:USC00412096	CRESSON 3 NW TX US	320	32.53333	-97.61667	19780304	9999	9999	25	25	9999
GHCND:USC00412096	CRESSON 3 NW TX US	320	32.53333	-97.61667	19780305	9999	9999	13	0	0
GHCND:USC00412096	CRESSON 3 NW TX US	320	32.53333	-97.61667	19780306	9999	9999	0	0	0
GHCND:USC00412096	CRESSON 3 NW TX US	320	32.53333	-97.61667	19780307	9999	9999	165	0	0
GHCND:USC00412096	CRESSON 3 NW TX US	320	32.53333	-97.61667	19780308	9999	9999	0	0	0
GHCND:USC00412096	CRESSON 3 NW TX US	320	32.53333	-97.61667	19780309	9999	9999	0	0	0
GHCND:USC00412096	CRESSON 3 NW TX US	320	32.53333	-97.61667	19780310	9999	9999	0	0	0
GHCND:USC00412096	CRESSON 3 NW TX US	320	32.53333	-97.61667	19780311	9999	9999	0	0	0
GHCND:USC00412096	CRESSON 3 NW TX US	320	32.53333	-97.61667	19780312	9999	9999	0	0	0
GHCND:USC00412096	CRESSON 3 NW TX US	320	32.53333	-97.61667	19780313	9999	9999	0	0	0
GHCND:USC00412096	CRESSON 3 NW TX US	320	32.53333	-97.61667	19780314	9999	9999	0	0	0
GHCND:USC00412096	CRESSON 3 NW TX US	320	32.53333	-97.61667	19780315	9999	9999	0	0	0
GHCND:USC00412096	CRESSON 3 NW TX US	320	32.53333	-97.61667	19780316	9999	9999	0	0	0
GHCND:USC00412096	CRESSON 3 NW TX US	320	32.53333	-97.61667	19780317	9999	9999	0	0	0
GHCND:USC00412096	CRESSON 3 NW TX US	320	32.53333	-97.61667	19780318	9999	9999	0	0	0
GHCND:USC00412096	CRESSON 3 NW TX US	320	32.53333	-97.61667	19780319	9999	9999	0	0	0
GHCND:USC00412096	CRESSON 3 NW TX US	320	32.53333	-97.61667	19780320	9999	9999	0	0	0
GHCND:USC00412096	CRESSON 3 NW TX US	320	32.53333	-97.61667	19780321	9999	9999	0	0	0
GHCND:USC00412096	CRESSON 3 NW TX US	320	32.53333	-97.61667	19780322	9999	9999	0	0	0
GHCND:USC00412096	CRESSON 3 NW TX US	320	32.53333	-97.61667	19780323	9999	9999	0	0	0
GHCND:USC00412096	CRESSON 3 NW TX US	320	32.53333	-97.61667	19780324	9999	9999	140	0	0
GHCND:USC00412096	CRESSON 3 NW TX US	320	32.53333	-97.61667	19780325	9999	9999	0	0	0
GHCND:USC00412096	CRESSON 3 NW TX US	320	32.53333	-97.61667	19780326	9999	9999	0	0	0
GHCND:USC00412096	CRESSON 3 NW TX US	320	32.53333	-97.61667	19780327	9999	9999	0	0	0
GHCND:USC00412096	CRESSON 3 NW TX US	320	32.53333	-97.61667	19780328	9999	9999	0	0	0



STATION	STATION_NAME	ELEVATION	LATITUDE	LONGITUDE	DATE	DAPR	MDPR	PRCP	SNOW	SNWD	
GHCND:USC00412096	CRESSON 3 NW TX US	320	32.53333	-97.61667	19780509	9999	9999	0	0	0	
GHCND:USC00412096	CRESSON 3 NW TX US	320	32.53333	-97.61667	19780510	9999	9999	0	0	0	
GHCND:USC00412096	CRESSON 3 NW TX US	320	32.53333	-97.61667	19780511	9999	9999	0	0	0	
GHCND:USC00412096	CRESSON 3 NW TX US	320	32.53333	-97.61667	19780512	9999	9999	198	0	0	
GHCND:USC00412096	CRESSON 3 NW TX US	320	32.53333	-97.61667	19780513	9999	9999	0	0	0	
GHCND:USC00412096	CRESSON 3 NW TX US	320	32.53333	-97.61667	19780514	9999	9999	0	0	0	
GHCND:USC00412096	CRESSON 3 NW TX US	320	32.53333	-97.61667	19780515	9999	9999	0	0	0	
GHCND:USC00412096	CRESSON 3 NW TX US	320	32.53333	-97.61667	19780516	9999	9999	0	0	0	
GHCND:USC00412096	CRESSON 3 NW TX US	320	32.53333	-97.61667	19780517	9999	9999	0	0	0	
GHCND:USC00412096	CRESSON 3 NW TX US	320	32.53333	-97.61667	19780518	9999	9999	0	0	0	
GHCND:USC00412096	CRESSON 3 NW TX US	320	32.53333	-97.61667	19780519	9999	9999	0	0	0	
GHCND:USC00412096	CRESSON 3 NW TX US	320	32.53333	-97.61667	19780520	9999	9999	0	0	0	
GHCND:USC00412096	CRESSON 3 NW TX US	320	32.53333	-97.61667	19780521	9999	9999	76	0	0	
GHCND:USC00412096	CRESSON 3 NW TX US	320	32.53333	-97.61667	19780522	9999	9999	0	0	0	
GHCND:USC00412096	CRESSON 3 NW TX US	320	32.53333	-97.61667	19780523	9999	9999	0	0	0	
GHCND:USC00412096	CRESSON 3 NW TX US	320	32.53333	-97.61667	19780524	9999	9999	0	0	0	
GHCND:USC00412096	CRESSON 3 NW TX US	320	32.53333	-97.61667	19780525	9999	9999	0	0	0	
GHCND:USC00412096	CRESSON 3 NW TX US	320	32.53333	-97.61667	19780526	9999	9999	0	0	0	
GHCND:USC00412096	CRESSON 3 NW TX US	320	32.53333	-97.61667	19780527	9999	9999	0	0	0	
GHCND:USC00412096	CRESSON 3 NW TX US	320	32.53333	-97.61667	19780528	9999	9999	0	0	0	
GHCND:USC00412096	CRESSON 3 NW TX US	320	32.53333	-97.61667	19780529	9999	9999	315	0	0	
GHCND:USC00412096	CRESSON 3 NW TX US	320	32.53333	-97.61667	19780530	9999	9999	0	0	0	
GHCND:USC00412096	CRESSON 3 NW TX US	320	32.53333	-97.61667	19780531	9999	9999	0	0	0	
GHCND:USC00412096	CRESSON 3 NW TX US	320	32.53333	-97.61667	19780601	9999	9999	0	0	0	
GHCND:USC00412096	CRESSON 3 NW TX US	320	32.53333	-97.61667	19780602	9999	9999	0	0	0	
GHCND:USC00412096	CRESSON 3 NW TX US	320	32.53333	-97.61667	19780603	9999	9999	0	0	0	
GHCND:USC00412096	CRESSON 3 NW TX US	320	32.53333	-97.61667	19780604	9999	9999	25	0	0	
GHCND:USC00412096	CRESSON 3 NW TX US	320	32.53333	-97.61667	19780605	9999	9999	0	0	0	
GHCND:USC00412096	CRESSON 3 NW TX US	320	32.53333	-97.61667	19780606	9999	9999	0	0	0	
GHCND:USC00412096	CRESSON 3 NW TX US	320	32.53333	-97.61667	19780607	9999	9999	241	0	0	
GHCND:USC00412096	CRESSON 3 NW TX US	320	32.53333	-97.61667	19780608	9999	9999	0	0	0	
GHCND:USC00412096	CRESSON 3 NW TX US	320	32.53333	-97.61667	19780609	9999	9999	0	0	0	
GHCND:USC00412096	CRESSON 3 NW TX US	320	32.53333	-97.61667	19780610	9999	9999	0	0	0	
GHCND:USC00412096	CRESSON 3 NW TX US	320	32.53333	-97.61667	19780611	9999	9999	0	0	0	
GHCND:USC00412096	CRESSON 3 NW TX US	320	32.53333	-97.61667	19780612	9999	9999	0	0	0	
GHCND:USC00412096	CRESSON 3 NW TX US	320	32.53333	-97.61667	19780613	9999	9999	0	0	0	
GHCND:USC00412096	CRESSON 3 NW TX US	320	32.53333	-97.61667	19780614	9999	9999	0	0	0	
GHCND:USC00412096	CRESSON 3 NW TX US	320	32.53333	-97.61667	19780615	9999	9999	0	0	0	
GHCND:USC00412096	CRESSON 3 NW TX US	320	32.53333	-97.61667	19780616	9999	9999	0	0	0	
GHCND:USC00412096	CRESSON 3 NW TX US	320	32.53333	-97.61667	19780617	9999	9999	0	0	0	
GHCND:USC00412096	CRESSON 3 NW TX US	320	32.53333	-97.61667	19780618	9999	9999	0	0	0	





STATION	STATION_NAME	ELEVATION	LATITUDE	LONGITUDE	DATE	DAPR	MDPR	PRCP	SNOW	SNWD	
GHCND:USC00412096	CRESSON 3 NW TX US	320	32.53333	-97.61667	19780730	9999	9999	0	0	0	
GHCND:USC00412096	CRESSON 3 NW TX US	320	32.53333	-97.61667	19780731	9999	9999	0	0	0	
GHCND:USC00412096	CRESSON 3 NW TX US	320	32.53333	-97.61667	19780801	9999	9999	20	0	0	
GHCND:USC00412096	CRESSON 3 NW TX US	320	32.53333	-97.61667	19780802	9999	9999	0	0	0	
GHCND:USC00412096	CRESSON 3 NW TX US	320	32.53333	-97.61667	19780803	9999	9999	0	0	0	
GHCND:USC00412096	CRESSON 3 NW TX US	320	32.53333	-97.61667	19780804	9999	9999	0	0	0	
GHCND:USC00412096	CRESSON 3 NW TX US	320	32.53333	-97.61667	19780805	9999	9999	0	0	0	
GHCND:USC00412096	CRESSON 3 NW TX US	320	32.53333	-97.61667	19780806	9999	9999	173	0	0	
GHCND:USC00412096	CRESSON 3 NW TX US	320	32.53333	-97.61667	19780807	9999	9999	0	0	0	
GHCND:USC00412096	CRESSON 3 NW TX US	320	32.53333	-97.61667	19780808	9999	9999	0	0	0	
GHCND:USC00412096	CRESSON 3 NW TX US	320	32.53333	-97.61667	19780809	9999	9999	0	0	0	
GHCND:USC00412096	CRESSON 3 NW TX US	320	32.53333	-97.61667	19780810	9999	9999	0	0	0	
GHCND:USC00412096	CRESSON 3 NW TX US	320	32.53333	-97.61667	19780811	9999	9999	0	0	0	
GHCND:USC00412096	CRESSON 3 NW TX US	320	32.53333	-97.61667	19780812	9999	9999	0	0	0	
GHCND:USC00412096	CRESSON 3 NW TX US	320	32.53333	-97.61667	19780813	9999	9999	0	0	0	
GHCND:USC00412096	CRESSON 3 NW TX US	320	32.53333	-97.61667	19780814	9999	9999	0	0	0	
GHCND:USC00412096	CRESSON 3 NW TX US	320	32.53333	-97.61667	19780815	9999	9999	0	0	0	
GHCND:USC00412096	CRESSON 3 NW TX US	320	32.53333	-97.61667	19780816	9999	9999	0	0	0	
GHCND:USC00412096	CRESSON 3 NW TX US	320	32.53333	-97.61667	19780817	9999	9999	0	0	0	
GHCND:USC00412096	CRESSON 3 NW TX US	320	32.53333	-97.61667	19780818	9999	9999	0	0	0	
GHCND:USC00412096	CRESSON 3 NW TX US	320	32.53333	-97.61667	19780819	9999	9999	0	0	0	
GHCND:USC00412096	CRESSON 3 NW TX US	320	32.53333	-97.61667	19780820	9999	9999	0	0	0	
GHCND:USC00412096	CRESSON 3 NW TX US	320	32.53333	-97.61667	19780821	9999	9999	66	0	0	
GHCND:USC00412096	CRESSON 3 NW TX US	320	32.53333	-97.61667	19780822	9999	9999	165	0	0	
GHCND:USC00412096	CRESSON 3 NW TX US	320	32.53333	-97.61667	19780823	9999	9999	0	0	0	
GHCND:USC00412096	CRESSON 3 NW TX US	320	32.53333	-97.61667	19780824	9999	9999	0	0	0	
GHCND:USC00412096	CRESSON 3 NW TX US	320	32.53333	-97.61667	19780825	9999	9999	0	0	0	
GHCND:USC00412096	CRESSON 3 NW TX US	320	32.53333	-97.61667	19780826	9999	9999	0	0	0	
GHCND:USC00412096	CRESSON 3 NW TX US	320	32.53333	-97.61667	19780827	9999	9999	0	0	0	
GHCND:USC00412096	CRESSON 3 NW TX US	320	32.53333	-97.61667	19780828	9999	9999	0	0	0	
GHCND:USC00412096	CRESSON 3 NW TX US	320	32.53333	-97.61667	19780829	9999	9999	41	0	0	
GHCND:USC00412096	CRESSON 3 NW TX US	320	32.53333	-97.61667	19780830	9999	9999	41	0	0	
GHCND:USC00412096	CRESSON 3 NW TX US	320	32.53333	-97.61667	19780831	9999	9999	0	0	0	
GHCND:USC00412096	CRESSON 3 NW TX US	320	32.53333	-97.61667	19780901	9999	9999	0	0	0	
GHCND:USC00412096	CRESSON 3 NW TX US	320	32.53333	-97.61667	19780902	9999	9999	127	0	0	
GHCND:USC00412096	CRESSON 3 NW TX US	320	32.53333	-97.61667	19780903	9999	9999	0	0	0	
GHCND:USC00412096	CRESSON 3 NW TX US	320	32.53333	-97.61667	19780904	9999	9999	0	0	0	
GHCND:USC00412096	CRESSON 3 NW TX US	320	32.53333	-97.61667	19780905	9999	9999	38	0	0	
GHCND:USC00412096	CRESSON 3 NW TX US	320	32.53333	-97.61667	19780906	9999	9999	0	0	0	
GHCND:USC00412096	CRESSON 3 NW TX US	320	32.53333	-97.61667	19780907	9999	9999	0	0	0	
GHCND:USC00412096	CRESSON 3 NW TX US	320	32.53333	-97.61667	19780908	9999	9999	0	0	0	



STATION	STATION_NAME	ELEVATION	LATITUDE	LONGITUDE	DATE	DAPR	MDPR	PRCP	SNOW	SNWD	
GHCND:USC00412096	CRESSON 3 NW TX US	320	32.53333	-97.61667	19781020	9999	9999	0	0	0	
GHCND:USC00412096	CRESSON 3 NW TX US	320	32.53333	-97.61667	19781021	9999	9999	0	0	0	
GHCND:USC00412096	CRESSON 3 NW TX US	320	32.53333	-97.61667	19781022	9999	9999	0	0	0	
GHCND:USC00412096	CRESSON 3 NW TX US	320	32.53333	-97.61667	19781023	9999	9999	0	0	0	
GHCND:USC00412096	CRESSON 3 NW TX US	320	32.53333	-97.61667	19781024	9999	9999	0	0	0	
GHCND:USC00412096	CRESSON 3 NW TX US	320	32.53333	-97.61667	19781025	9999	9999	0	0	0	
GHCND:USC00412096	CRESSON 3 NW TX US	320	32.53333	-97.61667	19781026	9999	9999	0	0	0	
GHCND:USC00412096	CRESSON 3 NW TX US	320	32.53333	-97.61667	19781027	9999	9999	0	0	0	
GHCND:USC00412096	CRESSON 3 NW TX US	320	32.53333	-97.61667	19781028	9999	9999	0	0	0	
GHCND:USC00412096	CRESSON 3 NW TX US	320	32.53333	-97.61667	19781029	9999	9999	0	0	0	
GHCND:USC00412096	CRESSON 3 NW TX US	320	32.53333	-97.61667	19781030	9999	9999	0	0	0	
GHCND:USC00412096	CRESSON 3 NW TX US	320	32.53333	-97.61667	19781031	9999	9999	0	0	0	
GHCND:USC00412096	CRESSON 3 NW TX US	320	32.53333	-97.61667	19781101	9999	9999	0	0	0	
GHCND:USC00412096	CRESSON 3 NW TX US	320	32.53333	-97.61667	19781102	9999	9999	0	0	0	
GHCND:USC00412096	CRESSON 3 NW TX US	320	32.53333	-97.61667	19781103	9999	9999	0	0	0	
GHCND:USC00412096	CRESSON 3 NW TX US	320	32.53333	-97.61667	19781104	9999	9999	0	0	0	
GHCND:USC00412096	CRESSON 3 NW TX US	320	32.53333	-97.61667	19781105	9999	9999	0	0	0	
GHCND:USC00412096	CRESSON 3 NW TX US	320	32.53333	-97.61667	19781106	9999	9999	160	0	0	
GHCND:USC00412096	CRESSON 3 NW TX US	320	32.53333	-97.61667	19781107	9999	9999	13	0	0	
GHCND:USC00412096	CRESSON 3 NW TX US	320	32.53333	-97.61667	19781108	9999	9999	0	0	0	
GHCND:USC00412096	CRESSON 3 NW TX US	320	32.53333	-97.61667	19781109	9999	9999	0	0	0	
GHCND:USC00412096	CRESSON 3 NW TX US	320	32.53333	-97.61667	19781110	9999	9999	0	0	0	
GHCND:USC00412096	CRESSON 3 NW TX US	320	32.53333	-97.61667	19781111	9999	9999	0	0	0	
GHCND:USC00412096	CRESSON 3 NW TX US	320	32.53333	-97.61667	19781112	9999	9999	0	0	0	
GHCND:USC00412096	CRESSON 3 NW TX US	320	32.53333	-97.61667	19781113	9999	9999	0	0	0	
GHCND:USC00412096	CRESSON 3 NW TX US	320	32.53333	-97.61667	19781114	9999	9999	0	0	0	
GHCND:USC00412096	CRESSON 3 NW TX US	320	32.53333	-97.61667	19781115	9999	9999	13	0	0	
GHCND:USC00412096	CRESSON 3 NW TX US	320	32.53333	-97.61667	19781116	9999	9999	257	0	0	
GHCND:USC00412096	CRESSON 3 NW TX US	320	32.53333	-97.61667	19781117	9999	9999	79	0	0	
GHCND:USC00412096	CRESSON 3 NW TX US	320	32.53333	-97.61667	19781118	9999	9999	0	0	0	
GHCND:USC00412096	CRESSON 3 NW TX US	320	32.53333	-97.61667	19781119	9999	9999	0	0	0	
GHCND:USC00412096	CRESSON 3 NW TX US	320	32.53333	-97.61667	19781120	9999	9999	28	0	0	
GHCND:USC00412096	CRESSON 3 NW TX US	320	32.53333	-97.61667	19781121	9999	9999	102	0	0	
GHCND:USC00412096	CRESSON 3 NW TX US	320	32.53333	-97.61667	19781122	9999	9999	0	0	0	
GHCND:USC00412096	CRESSON 3 NW TX US	320	32.53333	-97.61667	19781123	9999	9999	0	0	0	
GHCND:USC00412096	CRESSON 3 NW TX US	320	32.53333	-97.61667	19781124	9999	9999	0	0	0	
GHCND:USC00412096	CRESSON 3 NW TX US	320	32.53333	-97.61667	19781125	9999	9999	0	0	0	
GHCND:USC00412096	CRESSON 3 NW TX US	320	32.53333	-97.61667	19781126	9999	9999	28	0	0	
GHCND:USC00412096	CRESSON 3 NW TX US	320	32.53333	-97.61667	19781127	9999	9999	0	0	0	
GHCND:USC00412096	CRESSON 3 NW TX US	320	32.53333	-97.61667	19781128	9999	9999	0	0	0	
GHCND:USC00412096	CRESSON 3 NW TX US	320	32.53333	-97.61667	19781129	9999	9999	0	0	0	





STATION	STATION_NAME	ELEVATION	LATITUDE	LONGITUDE	DATE	DAPR	MDPR	PRCP	SNOW	SNWD
GHCND:USC00412096	CRESSON 3 NW TX US	320	32.53333	-97.61667	19790220	9999	9999	0	9999	9999
GHCND:USC00412096	CRESSON 3 NW TX US	320	32.53333	-97.61667	19790221	9999	9999	0	9999	9999
GHCND:USC00412096	CRESSON 3 NW TX US	320	32.53333	-97.61667	19790222	9999	9999	0	9999	9999
GHCND:USC00412096	CRESSON 3 NW TX US	320	32.53333	-97.61667	19790223	9999	9999	0	9999	9999
GHCND:USC00412096	CRESSON 3 NW TX US	320	32.53333	-97.61667	19790224	9999	9999	0	9999	9999
GHCND:USC00412096	CRESSON 3 NW TX US	320	32.53333	-97.61667	19790225	9999	9999	152	9999	9999
GHCND:USC00412096	CRESSON 3 NW TX US	320	32.53333	-97.61667	19790226	9999	9999	0	9999	9999
GHCND:USC00412096	CRESSON 3 NW TX US	320	32.53333	-97.61667	19790227	9999	9999	0	9999	9999
GHCND:USC00412096	CRESSON 3 NW TX US	320	32.53333	-97.61667	19790228	9999	9999	64	9999	9999
GHCND:USC00412096	CRESSON 3 NW TX US	320	32.53333	-97.61667	19790301	9999	9999	0	0	0
GHCND:USC00412096	CRESSON 3 NW TX US	320	32.53333	-97.61667	19790302	9999	9999	0	0	0
GHCND:USC00412096	CRESSON 3 NW TX US	320	32.53333	-97.61667	19790303	9999	9999	150	0	0
GHCND:USC00412096	CRESSON 3 NW TX US	320	32.53333	-97.61667	19790304	9999	9999	0	0	0
GHCND:USC00412096	CRESSON 3 NW TX US	320	32.53333	-97.61667	19790305	9999	9999	0	0	0
GHCND:USC00412096	CRESSON 3 NW TX US	320	32.53333	-97.61667	19790306	9999	9999	0	0	0
GHCND:USC00412096	CRESSON 3 NW TX US	320	32.53333	-97.61667	19790307	9999	9999	0	0	0
GHCND:USC00412096	CRESSON 3 NW TX US	320	32.53333	-97.61667	19790308	9999	9999	0	0	0
GHCND:USC00412096	CRESSON 3 NW TX US	320	32.53333	-97.61667	19790309	9999	9999	0	0	0
GHCND:USC00412096	CRESSON 3 NW TX US	320	32.53333	-97.61667	19790310	9999	9999	0	0	0
GHCND:USC00412096	CRESSON 3 NW TX US	320	32.53333	-97.61667	19790311	9999	9999	0	0	0
GHCND:USC00412096	CRESSON 3 NW TX US	320	32.53333	-97.61667	19790312	9999	9999	0	0	0
GHCND:USC00412096	CRESSON 3 NW TX US	320	32.53333	-97.61667	19790313	9999	9999	0	0	0
GHCND:USC00412096	CRESSON 3 NW TX US	320	32.53333	-97.61667	19790314	9999	9999	0	0	0
GHCND:USC00412096	CRESSON 3 NW TX US	320	32.53333	-97.61667	19790315	9999	9999	0	0	0
GHCND:USC00412096	CRESSON 3 NW TX US	320	32.53333	-97.61667	19790316	9999	9999	345	0	0
GHCND:USC00412096	CRESSON 3 NW TX US	320	32.53333	-97.61667	19790317	9999	9999	56	0	0
GHCND:USC00412096	CRESSON 3 NW TX US	320	32.53333	-97.61667	19790318	9999	9999	5	0	0
GHCND:USC00412096	CRESSON 3 NW TX US	320	32.53333	-97.61667	19790319	9999	9999	94	0	0
GHCND:USC00412096	CRESSON 3 NW TX US	320	32.53333	-97.61667	19790320	9999	9999	358	0	0
GHCND:USC00412096	CRESSON 3 NW TX US	320	32.53333	-97.61667	19790321	9999	9999	0	0	0
GHCND:USC00412096	CRESSON 3 NW TX US	320	32.53333	-97.61667	19790322	9999	9999	99	0	0
GHCND:USC00412096	CRESSON 3 NW TX US	320	32.53333	-97.61667	19790323	9999	9999	0	0	0
GHCND:USC00412096	CRESSON 3 NW TX US	320	32.53333	-97.61667	19790324	9999	9999	0	0	0
GHCND:USC00412096	CRESSON 3 NW TX US	320	32.53333	-97.61667	19790325	9999	9999	0	0	0
GHCND:USC00412096	CRESSON 3 NW TX US	320	32.53333	-97.61667	19790326	9999	9999	0	0	0
GHCND:USC00412096	CRESSON 3 NW TX US	320	32.53333	-97.61667	19790327	9999	9999	130	0	0
GHCND:USC00412096	CRESSON 3 NW TX US	320	32.53333	-97.61667	19790328	9999	9999	0	0	0
GHCND:USC00412096	CRESSON 3 NW TX US	320	32.53333	-97.61667	19790329	9999	9999	5	0	0
GHCND:USC00412096	CRESSON 3 NW TX US	320	32.53333	-97.61667	19790330	9999	9999	241	0	0
GHCND:USC00412096	CRESSON 3 NW TX US	320	32.53333	-97.61667	19790331	9999	9999	0	0	0
GHCND:USC00412096	CRESSON 3 NW TX US	320	32.53333	-97.61667	19790401	9999	9999	25	0	0

STATION	STATION_NAME	ELEVATION	LATITUDE	LONGITUDE	DATE	DAPR	MDPR	PRCP	SNOW	SNWD	
GHCND:USC00412096	CRESSON 3 NW TX US	320	32.53333	-97.61667	19790402	9999	9999	0	0	0	
GHCND:USC00412096	CRESSON 3 NW TX US	320	32.53333	-97.61667	19790403	9999	9999	0	0	0	
GHCND:USC00412096	CRESSON 3 NW TX US	320	32.53333	-97.61667	19790404	9999	9999	15	0	0	
GHCND:USC00412096	CRESSON 3 NW TX US	320	32.53333	-97.61667	19790405	9999	9999	0	0	0	
GHCND:USC00412096	CRESSON 3 NW TX US	320	32.53333	-97.61667	19790406	9999	9999	0	0	0	
GHCND:USC00412096	CRESSON 3 NW TX US	320	32.53333	-97.61667	19790407	9999	9999	0	0	0	
GHCND:USC00412096	CRESSON 3 NW TX US	320	32.53333	-97.61667	19790408	9999	9999	0	0	0	
GHCND:USC00412096	CRESSON 3 NW TX US	320	32.53333	-97.61667	19790409	9999	9999	0	0	0	
GHCND:USC00412096	CRESSON 3 NW TX US	320	32.53333	-97.61667	19790410	9999	9999	64	0	0	
GHCND:USC00412096	CRESSON 3 NW TX US	320	32.53333	-97.61667	19790411	9999	9999	305	0	0	
GHCND:USC00412096	CRESSON 3 NW TX US	320	32.53333	-97.61667	19790412	9999	9999	0	0	0	
GHCND:USC00412096	CRESSON 3 NW TX US	320	32.53333	-97.61667	19790413	9999	9999	0	0	0	
GHCND:USC00412096	CRESSON 3 NW TX US	320	32.53333	-97.61667	19790414	9999	9999	0	0	0	
GHCND:USC00412096	CRESSON 3 NW TX US	320	32.53333	-97.61667	19790415	9999	9999	0	0	0	
GHCND:USC00412096	CRESSON 3 NW TX US	320	32.53333	-97.61667	19790416	9999	9999	0	0	0	
GHCND:USC00412096	CRESSON 3 NW TX US	320	32.53333	-97.61667	19790417	9999	9999	0	0	0	
GHCND:USC00412096	CRESSON 3 NW TX US	320	32.53333	-97.61667	19790418	9999	9999	533	0	0	
GHCND:USC00412096	CRESSON 3 NW TX US	320	32.53333	-97.61667	19790419	9999	9999	0	0	0	
GHCND:USC00412096	CRESSON 3 NW TX US	320	32.53333	-97.61667	19790420	9999	9999	193	0	0	
GHCND:USC00412096	CRESSON 3 NW TX US	320	32.53333	-97.61667	19790421	9999	9999	0	0	0	
GHCND:USC00412096	CRESSON 3 NW TX US	320	32.53333	-97.61667	19790422	9999	9999	0	0	0	
GHCND:USC00412096	CRESSON 3 NW TX US	320	32.53333	-97.61667	19790423	9999	9999	0	0	0	
GHCND:USC00412096	CRESSON 3 NW TX US	320	32.53333	-97.61667	19790424	9999	9999	0	0	0	
GHCND:USC00412096	CRESSON 3 NW TX US	320	32.53333	-97.61667	19790425	9999	9999	0	0	0	
GHCND:USC00412096	CRESSON 3 NW TX US	320	32.53333	-97.61667	19790426	9999	9999	0	0	0	
GHCND:USC00412096	CRESSON 3 NW TX US	320	32.53333	-97.61667	19790427	9999	9999	10	0	0	
GHCND:USC00412096	CRESSON 3 NW TX US	320	32.53333	-97.61667	19790428	9999	9999	0	0	0	
GHCND:USC00412096	CRESSON 3 NW TX US	320	32.53333	-97.61667	19790429	9999	9999	51	0	0	
GHCND:USC00412096	CRESSON 3 NW TX US	320	32.53333	-97.61667	19790430	9999	9999	0	0	0	
GHCND:USC00412096	CRESSON 3 NW TX US	320	32.53333	-97.61667	19790501	9999	9999	218	0	0	
GHCND:USC00412096	CRESSON 3 NW TX US	320	32.53333	-97.61667	19790502	9999	9999	94	0	0	
GHCND:USC00412096	CRESSON 3 NW TX US	320	32.53333	-97.61667	19790503	9999	9999	0	0	0	
GHCND:USC00412096	CRESSON 3 NW TX US	320	32.53333	-97.61667	19790504	9999	9999	1242	0	0	
GHCND:USC00412096	CRESSON 3 NW TX US	320	32.53333	-97.61667	19790505	9999	9999	0	0	0	
GHCND:USC00412096	CRESSON 3 NW TX US	320	32.53333	-97.61667	19790506	9999	9999	0	0	0	
GHCND:USC00412096	CRESSON 3 NW TX US	320	32.53333	-97.61667	19790507	9999	9999	0	0	0	
GHCND:USC00412096	CRESSON 3 NW TX US	320	32.53333	-97.61667	19790508	9999	9999	0	0	0	
GHCND:USC00412096	CRESSON 3 NW TX US	320	32.53333	-97.61667	19790509	9999	9999	0	0	0	
GHCND:USC00412096	CRESSON 3 NW TX US	320	32.53333	-97.61667	19790510	9999	9999	0	0	0	
GHCND:USC00412096	CRESSON 3 NW TX US	320	32.53333	-97.61667	19790511	9999	9999	325	0	0	
GHCND:USC00412096	CRESSON 3 NW TX US	320	32.53333	-97.61667	19790512	9999	9999	20	0	0	



STATION	STATION_NAME	ELEVATION	LATITUDE	LONGITUDE	DATE	DAPR	MDPR	PRCP	SNOW	SNWD	
GHCND:USC00412096	CRESSON 3 NW TX US	320	32.53333	-97.61667	19790513	9999	9999	0	0	0	
GHCND:USC00412096	CRESSON 3 NW TX US	320	32.53333	-97.61667	19790514	9999	9999	0	0	0	
GHCND:USC00412096	CRESSON 3 NW TX US	320	32.53333	-97.61667	19790515	9999	9999	0	0	0	
GHCND:USC00412096	CRESSON 3 NW TX US	320	32.53333	-97.61667	19790516	9999	9999	0	0	0	
GHCND:USC00412096	CRESSON 3 NW TX US	320	32.53333	-97.61667	19790517	9999	9999	0	0	0	
GHCND:USC00412096	CRESSON 3 NW TX US	320	32.53333	-97.61667	19790518	9999	9999	0	0	0	
GHCND:USC00412096	CRESSON 3 NW TX US	320	32.53333	-97.61667	19790519	9999	9999	0	0	0	
GHCND:USC00412096	CRESSON 3 NW TX US	320	32.53333	-97.61667	19790520	9999	9999	0	0	0	
GHCND:USC00412096	CRESSON 3 NW TX US	320	32.53333	-97.61667	19790521	9999	9999	25	0	0	
GHCND:USC00412096	CRESSON 3 NW TX US	320	32.53333	-97.61667	19790522	9999	9999	102	0	0	
GHCND:USC00412096	CRESSON 3 NW TX US	320	32.53333	-97.61667	19790523	9999	9999	53	0	0	
GHCND:USC00412096	CRESSON 3 NW TX US	320	32.53333	-97.61667	19790524	9999	9999	0	0	0	
GHCND:USC00412096	CRESSON 3 NW TX US	320	32.53333	-97.61667	19790525	9999	9999	0	0	0	
GHCND:USC00412096	CRESSON 3 NW TX US	320	32.53333	-97.61667	19790526	9999	9999	0	0	0	
GHCND:USC00412096	CRESSON 3 NW TX US	320	32.53333	-97.61667	19790527	9999	9999	0	0	0	
GHCND:USC00412096	CRESSON 3 NW TX US	320	32.53333	-97.61667	19790528	9999	9999	0	0	0	
GHCND:USC00412096	CRESSON 3 NW TX US	320	32.53333	-97.61667	19790529	9999	9999	508	0	0	
GHCND:USC00412096	CRESSON 3 NW TX US	320	32.53333	-97.61667	19790530	9999	9999	15	0	0	
GHCND:USC00412096	CRESSON 3 NW TX US	320	32.53333	-97.61667	19790531	9999	9999	0	0	0	
GHCND:USC00412096	CRESSON 3 NW TX US	320	32.53333	-97.61667	19790601	9999	9999	0	0	0	
GHCND:USC00412096	CRESSON 3 NW TX US	320	32.53333	-97.61667	19790602	9999	9999	183	0	0	
GHCND:USC00412096	CRESSON 3 NW TX US	320	32.53333	-97.61667	19790603	9999	9999	0	0	0	
GHCND:USC00412096	CRESSON 3 NW TX US	320	32.53333	-97.61667	19790604	9999	9999	0	0	0	
GHCND:USC00412096	CRESSON 3 NW TX US	320	32.53333	-97.61667	19790605	9999	9999	127	0	0	
GHCND:USC00412096	CRESSON 3 NW TX US	320	32.53333	-97.61667	19790606	9999	9999	13	0	0	
GHCND:USC00412096	CRESSON 3 NW TX US	320	32.53333	-97.61667	19790607	9999	9999	0	0	0	
GHCND:USC00412096	CRESSON 3 NW TX US	320	32.53333	-97.61667	19790608	9999	9999	0	0	0	
GHCND:USC00412096	CRESSON 3 NW TX US	320	32.53333	-97.61667	19790609	9999	9999	28	0	0	
GHCND:USC00412096	CRESSON 3 NW TX US	320	32.53333	-97.61667	19790610	9999	9999	0	0	0	
GHCND:USC00412096	CRESSON 3 NW TX US	320	32.53333	-97.61667	19790611	9999	9999	0	0	0	
GHCND:USC00412096	CRESSON 3 NW TX US	320	32.53333	-97.61667	19790612	9999	9999	0	0	0	
GHCND:USC00412096	CRESSON 3 NW TX US	320	32.53333	-97.61667	19790613	9999	9999	0	0	0	
GHCND:USC00412096	CRESSON 3 NW TX US	320	32.53333	-97.61667	19790614	9999	9999	0	0	0	
GHCND:USC00412096	CRESSON 3 NW TX US	320	32.53333	-97.61667	19790615	9999	9999	0	0	0	
GHCND:USC00412096	CRESSON 3 NW TX US	320	32.53333	-97.61667	19790616	9999	9999	0	0	0	
GHCND:USC00412096	CRESSON 3 NW TX US	320	32.53333	-97.61667	19790617	9999	9999	0	0	0	
GHCND:USC00412096	CRESSON 3 NW TX US	320	32.53333	-97.61667	19790618	9999	9999	0	0	0	
GHCND:USC00412096	CRESSON 3 NW TX US	320	32.53333	-97.61667	19790619	9999	9999	0	0	0	
GHCND:USC00412096	CRESSON 3 NW TX US	320	32.53333	-97.61667	19790620	9999	9999	0	0	0	
GHCND:USC00412096	CRESSON 3 NW TX US	320	32.53333	-97.61667	19790621	9999	9999	0	0	0	
GHCND:USC00412096	CRESSON 3 NW TX US	320	32.53333	-97.61667	19790622	9999	9999	0	0	0	











STATION	STATION_NAME	ELEVATION	LATITUDE	LONGITUDE	DATE	DAPR	MDPR	PRCP	SNOW	SNWD
GHCND:USC00412096	CRESSON 3 NW TX US	320	32.53333	-97.61667	19800114	9999	9999	0	0	0
GHCND:USC00412096	CRESSON 3 NW TX US	320	32.53333	-97.61667	19800115	9999	9999	0	0	0
GHCND:USC00412096	CRESSON 3 NW TX US	320	32.53333	-97.61667	19800116	9999	9999	0	0	0
GHCND:USC00412096	CRESSON 3 NW TX US	320	32.53333	-97.61667	19800117	9999	9999	0	0	0
GHCND:USC00412096	CRESSON 3 NW TX US	320	32.53333	-97.61667	19800118	9999	9999	0	0	0
GHCND:USC00412096	CRESSON 3 NW TX US	320	32.53333	-97.61667	19800119	9999	9999	0	0	0
GHCND:USC00412096	CRESSON 3 NW TX US	320	32.53333	-97.61667	19800120	9999	9999	0	0	0
GHCND:USC00412096	CRESSON 3 NW TX US	320	32.53333	-97.61667	19800121	9999	9999	244	0	0
GHCND:USC00412096	CRESSON 3 NW TX US	320	32.53333	-97.61667	19800122	9999	9999	277	0	0
GHCND:USC00412096	CRESSON 3 NW TX US	320	32.53333	-97.61667	19800123	9999	9999	0	0	0
GHCND:USC00412096	CRESSON 3 NW TX US	320	32.53333	-97.61667	19800124	9999	9999	0	0	0
GHCND:USC00412096	CRESSON 3 NW TX US	320	32.53333	-97.61667	19800125	9999	9999	0	0	0
GHCND:USC00412096	CRESSON 3 NW TX US	320	32.53333	-97.61667	19800126	9999	9999	0	0	0
GHCND:USC00412096	CRESSON 3 NW TX US	320	32.53333	-97.61667	19800127	9999	9999	0	0	0
GHCND:USC00412096	CRESSON 3 NW TX US	320	32.53333	-97.61667	19800128	9999	9999	0	0	0
GHCND:USC00412096	CRESSON 3 NW TX US	320	32.53333	-97.61667	19800129	9999	9999	0	0	0
GHCND:USC00412096	CRESSON 3 NW TX US	320	32.53333	-97.61667	19800130	9999	9999	25	9999	9999
GHCND:USC00412096	CRESSON 3 NW TX US	320	32.53333	-97.61667	19800131	9999	9999	0	0	9999
GHCND:USC00412096	CRESSON 3 NW TX US	320	32.53333	-97.61667	19800201	9999	9999	0	0	0
GHCND:USC00412096	CRESSON 3 NW TX US	320	32.53333	-97.61667	19800202	9999	9999	0	0	0
GHCND:USC00412096	CRESSON 3 NW TX US	320	32.53333	-97.61667	19800203	9999	9999	0	0	0
GHCND:USC00412096	CRESSON 3 NW TX US	320	32.53333	-97.61667	19800204	9999	9999	0	0	0
GHCND:USC00412096	CRESSON 3 NW TX US	320	32.53333	-97.61667	19800205	9999	9999	0	0	0
GHCND:USC00412096	CRESSON 3 NW TX US	320	32.53333	-97.61667	19800206	9999	9999	0	0	0
GHCND:USC00412096	CRESSON 3 NW TX US	320	32.53333	-97.61667	19800207	9999	9999	0	0	0
GHCND:USC00412096	CRESSON 3 NW TX US	320	32.53333	-97.61667	19800208	9999	9999	25	0	0
GHCND:USC00412096	CRESSON 3 NW TX US	320	32.53333	-97.61667	19800209	9999	9999	102	0	0
GHCND:USC00412096	CRESSON 3 NW TX US	320	32.53333	-97.61667	19800210	9999	9999	38	0	0
GHCND:USC00412096	CRESSON 3 NW TX US	320	32.53333	-97.61667	19800211	9999	9999	0	0	0
GHCND:USC00412096	CRESSON 3 NW TX US	320	32.53333	-97.61667	19800212	9999	9999	0	0	0
GHCND:USC00412096	CRESSON 3 NW TX US	320	32.53333	-97.61667	19800213	9999	9999	0	0	0
GHCND:USC00412096	CRESSON 3 NW TX US	320	32.53333	-97.61667	19800214	9999	9999	0	0	0
GHCND:USC00412096	CRESSON 3 NW TX US	320	32.53333	-97.61667	19800215	9999	9999	0	0	0
GHCND:USC00412096	CRESSON 3 NW TX US	320	32.53333	-97.61667	19800216	9999	9999	0	0	0
GHCND:USC00412096	CRESSON 3 NW TX US	320	32.53333	-97.61667	19800217	9999	9999	25	25	9999
GHCND:USC00412096	CRESSON 3 NW TX US	320	32.53333	-97.61667	19800218	9999	9999	0	0	0
GHCND:USC00412096	CRESSON 3 NW TX US	320	32.53333	-97.61667	19800219	9999	9999	0	0	0
GHCND:USC00412096	CRESSON 3 NW TX US	320	32.53333	-97.61667	19800220	9999	9999	0	0	0
GHCND:USC00412096	CRESSON 3 NW TX US	320	32.53333	-97.61667	19800221	9999	9999	0	0	0
GHCND:USC00412096	CRESSON 3 NW TX US	320	32.53333	-97.61667	19800222	9999	9999	0	0	0
GHCND:USC00412096	CRESSON 3 NW TX US	320	32.53333	-97.61667	19800223	9999	9999	0	0	0





STATION	STATION_NAME	ELEVATION	LATITUDE	LONGITUDE	DATE	DAPR	MDPR	PRCP	SNOW	SNWD	
GHCND:USC00412096	CRESSON 3 NW TX US	320	32.53333	-97.61667	19800405	9999	9999	0	0	0	
GHCND:USC00412096	CRESSON 3 NW TX US	320	32.53333	-97.61667	19800406	9999	9999	0	0	0	
GHCND:USC00412096	CRESSON 3 NW TX US	320	32.53333	-97.61667	19800407	9999	9999	0	0	0	
GHCND:USC00412096	CRESSON 3 NW TX US	320	32.53333	-97.61667	19800408	9999	9999	0	0	0	
GHCND:USC00412096	CRESSON 3 NW TX US	320	32.53333	-97.61667	19800409	9999	9999	0	0	0	
GHCND:USC00412096	CRESSON 3 NW TX US	320	32.53333	-97.61667	19800410	9999	9999	0	0	0	
GHCND:USC00412096	CRESSON 3 NW TX US	320	32.53333	-97.61667	19800411	9999	9999	0	0	0	
GHCND:USC00412096	CRESSON 3 NW TX US	320	32.53333	-97.61667	19800412	9999	9999	0	0	0	
GHCND:USC00412096	CRESSON 3 NW TX US	320	32.53333	-97.61667	19800413	9999	9999	249	0	0	
GHCND:USC00412096	CRESSON 3 NW TX US	320	32.53333	-97.61667	19800414	9999	9999	0	0	0	
GHCND:USC00412096	CRESSON 3 NW TX US	320	32.53333	-97.61667	19800415	9999	9999	0	0	0	
GHCND:USC00412096	CRESSON 3 NW TX US	320	32.53333	-97.61667	19800416	9999	9999	0	0	0	
GHCND:USC00412096	CRESSON 3 NW TX US	320	32.53333	-97.61667	19800417	9999	9999	0	0	0	
GHCND:USC00412096	CRESSON 3 NW TX US	320	32.53333	-97.61667	19800418	9999	9999	0	0	0	
GHCND:USC00412096	CRESSON 3 NW TX US	320	32.53333	-97.61667	19800419	9999	9999	0	0	0	
GHCND:USC00412096	CRESSON 3 NW TX US	320	32.53333	-97.61667	19800420	9999	9999	0	0	0	
GHCND:USC00412096	CRESSON 3 NW TX US	320	32.53333	-97.61667	19800421	9999	9999	0	0	0	
GHCND:USC00412096	CRESSON 3 NW TX US	320	32.53333	-97.61667	19800422	9999	9999	0	0	0	
GHCND:USC00412096	CRESSON 3 NW TX US	320	32.53333	-97.61667	19800423	9999	9999	0	0	0	
GHCND:USC00412096	CRESSON 3 NW TX US	320	32.53333	-97.61667	19800424	9999	9999	0	0	0	
GHCND:USC00412096	CRESSON 3 NW TX US	320	32.53333	-97.61667	19800425	9999	9999	206	0	0	
GHCND:USC00412096	CRESSON 3 NW TX US	320	32.53333	-97.61667	19800426	9999	9999	0	0	0	
GHCND:USC00412096	CRESSON 3 NW TX US	320	32.53333	-97.61667	19800427	9999	9999	0	0	0	
GHCND:USC00412096	CRESSON 3 NW TX US	320	32.53333	-97.61667	19800428	9999	9999	0	0	0	
GHCND:USC00412096	CRESSON 3 NW TX US	320	32.53333	-97.61667	19800429	9999	9999	0	0	0	
GHCND:USC00412096	CRESSON 3 NW TX US	320	32.53333	-97.61667	19800430	9999	9999	5	0	0	
GHCND:USC00412096	CRESSON 3 NW TX US	320	32.53333	-97.61667	19800501	9999	9999	0	0	0	
GHCND:USC00412096	CRESSON 3 NW TX US	320	32.53333	-97.61667	19800502	9999	9999	89	0	0	
GHCND:USC00412096	CRESSON 3 NW TX US	320	32.53333	-97.61667	19800503	9999	9999	0	0	0	
GHCND:USC00412096	CRESSON 3 NW TX US	320	32.53333	-97.61667	19800504	9999	9999	0	0	0	
GHCND:USC00412096	CRESSON 3 NW TX US	320	32.53333	-97.61667	19800505	9999	9999	0	0	0	
GHCND:USC00412096	CRESSON 3 NW TX US	320	32.53333	-97.61667	19800506	9999	9999	0	0	0	
GHCND:USC00412096	CRESSON 3 NW TX US	320	32.53333	-97.61667	19800507	9999	9999	132	0	0	
GHCND:USC00412096	CRESSON 3 NW TX US	320	32.53333	-97.61667	19800508	9999	9999	269	0	0	
GHCND:USC00412096	CRESSON 3 NW TX US	320	32.53333	-97.61667	19800509	9999	9999	0	0	0	
GHCND:USC00412096	CRESSON 3 NW TX US	320	32.53333	-97.61667	19800510	9999	9999	0	0	0	
GHCND:USC00412096	CRESSON 3 NW TX US	320	32.53333	-97.61667	19800511	9999	9999	0	0	0	
GHCND:USC00412096	CRESSON 3 NW TX US	320	32.53333	-97.61667	19800512	9999	9999	38	0	0	
GHCND:USC00412096	CRESSON 3 NW TX US	320	32.53333	-97.61667	19800513	9999	9999	28	0	0	
GHCND:USC00412096	CRESSON 3 NW TX US	320	32.53333	-97.61667	19800514	9999	9999	0	0	0	
GHCND:USC00412096	CRESSON 3 NW TX US	320	32.53333	-97.61667	19800515	9999	9999	142	0	0	

STATION	STATION_NAME	ELEVATION	LATITUDE	LONGITUDE	DATE	DAPR	MDPR	PRCP	SNOW	SNWD
GHCND:USC00412096	CRESSON 3 NW TX US	320	32.53333	-97.61667	19800516	9999	9999	127	0	0
GHCND:USC00412096	CRESSON 3 NW TX US	320	32.53333	-97.61667	19800517	9999	9999	0	0	0
GHCND:USC00412096	CRESSON 3 NW TX US	320	32.53333	-97.61667	19800518	9999	9999	0	0	0
GHCND:USC00412096	CRESSON 3 NW TX US	320	32.53333	-97.61667	19800519	9999	9999	25	0	0
GHCND:USC00412096	CRESSON 3 NW TX US	320	32.53333	-97.61667	19800520	9999	9999	0	0	0
GHCND:USC00412096	CRESSON 3 NW TX US	320	32.53333	-97.61667	19800521	9999	9999	188	0	0
GHCND:USC00412096	CRESSON 3 NW TX US	320	32.53333	-97.61667	19800522	9999	9999	5	0	0
GHCND:USC00412096	CRESSON 3 NW TX US	320	32.53333	-97.61667	19800523	9999	9999	0	0	0
GHCND:USC00412096	CRESSON 3 NW TX US	320	32.53333	-97.61667	19800524	9999	9999	0	0	0
GHCND:USC00412096	CRESSON 3 NW TX US	320	32.53333	-97.61667	19800525	9999	9999	0	0	0
GHCND:USC00412096	CRESSON 3 NW TX US	320	32.53333	-97.61667	19800526	9999	9999	0	0	0
GHCND:USC00412096	CRESSON 3 NW TX US	320	32.53333	-97.61667	19800527	9999	9999	0	0	0
GHCND:USC00412096	CRESSON 3 NW TX US	320	32.53333	-97.61667	19800528	9999	9999	20	0	0
GHCND:USC00412096	CRESSON 3 NW TX US	320	32.53333	-97.61667	19800529	9999	9999	0	0	0
GHCND:USC00412096	CRESSON 3 NW TX US	320	32.53333	-97.61667	19800530	9999	9999	0	0	0
GHCND:USC00412096	CRESSON 3 NW TX US	320	32.53333	-97.61667	19800531	9999	9999	0	0	0
GHCND:USC00412096	CRESSON 3 NW TX US	320	32.53333	-97.61667	19800601	9999	9999	5	0	0
GHCND:USC00412096	CRESSON 3 NW TX US	320	32.53333	-97.61667	19800602	9999	9999	0	0	0
GHCND:USC00412096	CRESSON 3 NW TX US	320	32.53333	-97.61667	19800603	9999	9999	0	0	0
GHCND:USC00412096	CRESSON 3 NW TX US	320	32.53333	-97.61667	19800604	9999	9999	0	0	0
GHCND:USC00412096	CRESSON 3 NW TX US	320	32.53333	-97.61667	19800605	9999	9999	0	0	0
GHCND:USC00412096	CRESSON 3 NW TX US	320	32.53333	-97.61667	19800606	9999	9999	0	0	0
GHCND:USC00412096	CRESSON 3 NW TX US	320	32.53333	-97.61667	19800607	9999	9999	0	0	0
GHCND:USC00412096	CRESSON 3 NW TX US	320	32.53333	-97.61667	19800608	9999	9999	0	0	0
GHCND:USC00412096	CRESSON 3 NW TX US	320	32.53333	-97.61667	19800609	9999	9999	0	0	0
GHCND:USC00412096	CRESSON 3 NW TX US	320	32.53333	-97.61667	19800610	9999	9999	0	0	0
GHCND:USC00412096	CRESSON 3 NW TX US	320	32.53333	-97.61667	19800611	9999	9999	0	0	0
GHCND:USC00412096	CRESSON 3 NW TX US	320	32.53333	-97.61667	19800612	9999	9999	0	0	0
GHCND:USC00412096	CRESSON 3 NW TX US	320	32.53333	-97.61667	19800613	9999	9999	0	0	0
GHCND:USC00412096	CRESSON 3 NW TX US	320	32.53333	-97.61667	19800614	9999	9999	0	0	0
GHCND:USC00412096	CRESSON 3 NW TX US	320	32.53333	-97.61667	19800615	9999	9999	0	0	0
GHCND:USC00412096	CRESSON 3 NW TX US	320	32.53333	-97.61667	19800616	9999	9999	0	0	0
GHCND:USC00412096	CRESSON 3 NW TX US	320	32.53333	-97.61667	19800617	9999	9999	0	0	0
GHCND:USC00412096	CRESSON 3 NW TX US	320	32.53333	-97.61667	19800618	9999	9999	0	0	0
GHCND:USC00412096	CRESSON 3 NW TX US	320	32.53333	-97.61667	19800619	9999	9999	0	0	0
GHCND:USC00412096	CRESSON 3 NW TX US	320	32.53333	-97.61667	19800620	9999	9999	0	0	0
GHCND:USC00412096	CRESSON 3 NW TX US	320	32.53333	-97.61667	19800621	9999	9999	13	0	0
GHCND:USC00412096	CRESSON 3 NW TX US	320	32.53333	-97.61667	19800622	9999	9999	0	0	0
GHCND:USC00412096	CRESSON 3 NW TX US	320	32.53333	-97.61667	19800623	9999	9999	0	0	0
GHCND:USC00412096	CRESSON 3 NW TX US	320	32.53333	-97.61667	19800624	9999	9999	0	0	0
GHCND:USC00412096	CRESSON 3 NW TX US	320	32.53333	-97.61667	19800625	9999	9999	0	0	0





STATION	STATION_NAME	ELEVATION	LATITUDE	LONGITUDE	DATE	DAPR	MDPR	PRCP	SNOW	SNWD	
GHCND:USC00412096	CRESSON 3 NW TX US	320	32.53333	-97.61667	19800916	9999	9999	0	0	0	
GHCND:USC00412096	CRESSON 3 NW TX US	320	32.53333	-97.61667	19800917	9999	9999	0	0	0	
GHCND:USC00412096	CRESSON 3 NW TX US	320	32.53333	-97.61667	19800918	9999	9999	0	0	0	
GHCND:USC00412096	CRESSON 3 NW TX US	320	32.53333	-97.61667	19800919	9999	9999	0	0	0	
GHCND:USC00412096	CRESSON 3 NW TX US	320	32.53333	-97.61667	19800920	9999	9999	0	0	0	
GHCND:USC00412096	CRESSON 3 NW TX US	320	32.53333	-97.61667	19800921	9999	9999	0	0	0	
GHCND:USC00412096	CRESSON 3 NW TX US	320	32.53333	-97.61667	19800922	9999	9999	0	0	0	
GHCND:USC00412096	CRESSON 3 NW TX US	320	32.53333	-97.61667	19800923	9999	9999	0	0	0	
GHCND:USC00412096	CRESSON 3 NW TX US	320	32.53333	-97.61667	19800924	9999	9999	0	0	0	
GHCND:USC00412096	CRESSON 3 NW TX US	320	32.53333	-97.61667	19800925	9999	9999	33	0	0	
GHCND:USC00412096	CRESSON 3 NW TX US	320	32.53333	-97.61667	19800926	9999	9999	13	0	0	
GHCND:USC00412096	CRESSON 3 NW TX US	320	32.53333	-97.61667	19800927	9999	9999	368	0	0	
GHCND:USC00412096	CRESSON 3 NW TX US	320	32.53333	-97.61667	19800928	9999	9999	163	0	0	
GHCND:USC00412096	CRESSON 3 NW TX US	320	32.53333	-97.61667	19800929	9999	9999	368	0	0	
GHCND:USC00412096	CRESSON 3 NW TX US	320	32.53333	-97.61667	19800930	9999	9999	610	0	0	
GHCND:USC00412096	CRESSON 3 NW TX US	320	32.53333	-97.61667	19801001	9999	9999	0	0	0	
GHCND:USC00412096	CRESSON 3 NW TX US	320	32.53333	-97.61667	19801002	9999	9999	0	0	0	
GHCND:USC00412096	CRESSON 3 NW TX US	320	32.53333	-97.61667	19801003	9999	9999	0	0	0	
GHCND:USC00412096	CRESSON 3 NW TX US	320	32.53333	-97.61667	19801004	9999	9999	0	0	0	
GHCND:USC00412096	CRESSON 3 NW TX US	320	32.53333	-97.61667	19801005	9999	9999	0	0	0	
GHCND:USC00412096	CRESSON 3 NW TX US	320	32.53333	-97.61667	19801006	9999	9999	0	0	0	
GHCND:USC00412096	CRESSON 3 NW TX US	320	32.53333	-97.61667	19801007	9999	9999	0	0	0	
GHCND:USC00412096	CRESSON 3 NW TX US	320	32.53333	-97.61667	19801008	9999	9999	0	0	0	
GHCND:USC00412096	CRESSON 3 NW TX US	320	32.53333	-97.61667	19801009	9999	9999	0	0	0	
GHCND:USC00412096	CRESSON 3 NW TX US	320	32.53333	-97.61667	19801010	9999	9999	0	0	0	
GHCND:USC00412096	CRESSON 3 NW TX US	320	32.53333	-97.61667	19801011	9999	9999	0	0	0	
GHCND:USC00412096	CRESSON 3 NW TX US	320	32.53333	-97.61667	19801012	9999	9999	0	0	0	
GHCND:USC00412096	CRESSON 3 NW TX US	320	32.53333	-97.61667	19801013	9999	9999	0	0	0	
GHCND:USC00412096	CRESSON 3 NW TX US	320	32.53333	-97.61667	19801014	9999	9999	0	0	0	
GHCND:USC00412096	CRESSON 3 NW TX US	320	32.53333	-97.61667	19801015	9999	9999	0	0	0	
GHCND:USC00412096	CRESSON 3 NW TX US	320	32.53333	-97.61667	19801016	9999	9999	0	0	0	
GHCND:USC00412096	CRESSON 3 NW TX US	320	32.53333	-97.61667	19801017	9999	9999	74	0	0	
GHCND:USC00412096	CRESSON 3 NW TX US	320	32.53333	-97.61667	19801018	9999	9999	0	0	0	
GHCND:USC00412096	CRESSON 3 NW TX US	320	32.53333	-97.61667	19801019	9999	9999	0	0	0	
GHCND:USC00412096	CRESSON 3 NW TX US	320	32.53333	-97.61667	19801020	9999	9999	0	0	0	
GHCND:USC00412096	CRESSON 3 NW TX US	320	32.53333	-97.61667	19801021	9999	9999	0	0	0	
GHCND:USC00412096	CRESSON 3 NW TX US	320	32.53333	-97.61667	19801022	9999	9999	0	0	0	
GHCND:USC00412096	CRESSON 3 NW TX US	320	32.53333	-97.61667	19801023	9999	9999	0	0	0	
GHCND:USC00412096	CRESSON 3 NW TX US	320	32.53333	-97.61667	19801024	9999	9999	56	0	0	
GHCND:USC00412096	CRESSON 3 NW TX US	320	32.53333	-97.61667	19801025	9999	9999	0	0	0	
GHCND:USC00412096	CRESSON 3 NW TX US	320	32.53333	-97.61667	19801026	9999	9999	20	0	0	









STATION	STATION_NAME	ELEVATION	LATITUDE	LONGITUDE	DATE	DAPR	MDPR	PRCP	SNOW	SNWD
GHCND:USC00412096	CRESSON 3 NW TX US	320	32.53333	-97.61667	19810227	9999	9999	0	0	0
GHCND:USC00412096	CRESSON 3 NW TX US	320	32.53333	-97.61667	19810228	9999	9999	38	0	0
GHCND:USC00412096	CRESSON 3 NW TX US	320	32.53333	-97.61667	19810301	9999	9999	216	0	0
GHCND:USC00412096	CRESSON 3 NW TX US	320	32.53333	-97.61667	19810302	9999	9999	0	0	0
GHCND:USC00412096	CRESSON 3 NW TX US	320	32.53333	-97.61667	19810303	9999	9999	23	0	0
GHCND:USC00412096	CRESSON 3 NW TX US	320	32.53333	-97.61667	19810304	9999	9999	371	0	0
GHCND:USC00412096	CRESSON 3 NW TX US	320	32.53333	-97.61667	19810305	9999	9999	0	0	0
GHCND:USC00412096	CRESSON 3 NW TX US	320	32.53333	-97.61667	19810306	9999	9999	0	0	0
GHCND:USC00412096	CRESSON 3 NW TX US	320	32.53333	-97.61667	19810307	9999	9999	0	0	0
GHCND:USC00412096	CRESSON 3 NW TX US	320	32.53333	-97.61667	19810308	9999	9999	0	0	0
GHCND:USC00412096	CRESSON 3 NW TX US	320	32.53333	-97.61667	19810309	9999	9999	0	0	0
GHCND:USC00412096	CRESSON 3 NW TX US	320	32.53333	-97.61667	19810310	9999	9999	0	0	0
GHCND:USC00412096	CRESSON 3 NW TX US	320	32.53333	-97.61667	19810311	9999	9999	0	0	0
GHCND:USC00412096	CRESSON 3 NW TX US	320	32.53333	-97.61667	19810312	9999	9999	0	0	0
GHCND:USC00412096	CRESSON 3 NW TX US	320	32.53333	-97.61667	19810313	9999	9999	0	0	0
GHCND:USC00412096	CRESSON 3 NW TX US	320	32.53333	-97.61667	19810314	9999	9999	0	0	0
GHCND:USC00412096	CRESSON 3 NW TX US	320	32.53333	-97.61667	19810315	9999	9999	0	0	0
GHCND:USC00412096	CRESSON 3 NW TX US	320	32.53333	-97.61667	19810316	9999	9999	0	0	0
GHCND:USC00412096	CRESSON 3 NW TX US	320	32.53333	-97.61667	19810317	9999	9999	0	0	0
GHCND:USC00412096	CRESSON 3 NW TX US	320	32.53333	-97.61667	19810318	9999	9999	0	0	0
GHCND:USC00412096	CRESSON 3 NW TX US	320	32.53333	-97.61667	19810319	9999	9999	0	0	0
GHCND:USC00412096	CRESSON 3 NW TX US	320	32.53333	-97.61667	19810320	9999	9999	0	0	0
GHCND:USC00412096	CRESSON 3 NW TX US	320	32.53333	-97.61667	19810321	9999	9999	0	0	0
GHCND:USC00412096	CRESSON 3 NW TX US	320	32.53333	-97.61667	19810322	9999	9999	0	0	0
GHCND:USC00412096	CRESSON 3 NW TX US	320	32.53333	-97.61667	19810323	9999	9999	0	0	0
GHCND:USC00412096	CRESSON 3 NW TX US	320	32.53333	-97.61667	19810324	9999	9999	0	0	0
GHCND:USC00412096	CRESSON 3 NW TX US	320	32.53333	-97.61667	19810325	9999	9999	0	0	0
GHCND:USC00412096	CRESSON 3 NW TX US	320	32.53333	-97.61667	19810326	9999	9999	23	0	0
GHCND:USC00412096	CRESSON 3 NW TX US	320	32.53333	-97.61667	19810327	9999	9999	0	0	0
GHCND:USC00412096	CRESSON 3 NW TX US	320	32.53333	-97.61667	19810328	9999	9999	0	0	0
GHCND:USC00412096	CRESSON 3 NW TX US	320	32.53333	-97.61667	19810329	9999	9999	102	0	0
GHCND:USC00412096	CRESSON 3 NW TX US	320	32.53333	-97.61667	19810330	9999	9999	0	0	0
GHCND:USC00412096	CRESSON 3 NW TX US	320	32.53333	-97.61667	19810331	9999	9999	0	0	0
GHCND:USC00412096	CRESSON 3 NW TX US	320	32.53333	-97.61667	19810401	9999	9999	0	0	0
GHCND:USC00412096	CRESSON 3 NW TX US	320	32.53333	-97.61667	19810402	9999	9999	0	0	0
GHCND:USC00412096	CRESSON 3 NW TX US	320	32.53333	-97.61667	19810403	9999	9999	0	0	0
GHCND:USC00412096	CRESSON 3 NW TX US	320	32.53333	-97.61667	19810404	9999	9999	140	0	0
GHCND:USC00412096	CRESSON 3 NW TX US	320	32.53333	-97.61667	19810405	9999	9999	0	0	0
GHCND:USC00412096	CRESSON 3 NW TX US	320	32.53333	-97.61667	19810406	9999	9999	0	0	0
GHCND:USC00412096	CRESSON 3 NW TX US	320	32.53333	-97.61667	19810407	9999	9999	0	0	0
GHCND:USC00412096	CRESSON 3 NW TX US	320	32.53333	-97.61667	19810408	9999	9999	0	0	0

STATION	STATION_NAME	ELEVATION	LATITUDE	LONGITUDE	DATE	DAPR	MDPR	PRCP	SNOW	SNWD
GHCND:USC00412096	CRESSON 3 NW TX US	320	32.53333	-97.61667	19810409	9999	9999	0	0	0
GHCND:USC00412096	CRESSON 3 NW TX US	320	32.53333	-97.61667	19810410	9999	9999	0	0	0
GHCND:USC00412096	CRESSON 3 NW TX US	320	32.53333	-97.61667	19810411	9999	9999	0	0	0
GHCND:USC00412096	CRESSON 3 NW TX US	320	32.53333	-97.61667	19810412	9999	9999	0	0	0
GHCND:USC00412096	CRESSON 3 NW TX US	320	32.53333	-97.61667	19810413	9999	9999	0	0	0
GHCND:USC00412096	CRESSON 3 NW TX US	320	32.53333	-97.61667	19810414	9999	9999	0	0	0
GHCND:USC00412096	CRESSON 3 NW TX US	320	32.53333	-97.61667	19810415	9999	9999	0	0	0
GHCND:USC00412096	CRESSON 3 NW TX US	320	32.53333	-97.61667	19810416	9999	9999	0	0	0
GHCND:USC00412096	CRESSON 3 NW TX US	320	32.53333	-97.61667	19810417	9999	9999	0	0	0
GHCND:USC00412096	CRESSON 3 NW TX US	320	32.53333	-97.61667	19810418	9999	9999	0	0	0
GHCND:USC00412096	CRESSON 3 NW TX US	320	32.53333	-97.61667	19810419	9999	9999	114	0	0
GHCND:USC00412096	CRESSON 3 NW TX US	320	32.53333	-97.61667	19810420	9999	9999	0	0	0
GHCND:USC00412096	CRESSON 3 NW TX US	320	32.53333	-97.61667	19810421	9999	9999	0	0	0
GHCND:USC00412096	CRESSON 3 NW TX US	320	32.53333	-97.61667	19810422	9999	9999	0	0	0
GHCND:USC00412096	CRESSON 3 NW TX US	320	32.53333	-97.61667	19810423	9999	9999	239	0	0
GHCND:USC00412096	CRESSON 3 NW TX US	320	32.53333	-97.61667	19810424	9999	9999	10	0	0
GHCND:USC00412096	CRESSON 3 NW TX US	320	32.53333	-97.61667	19810425	9999	9999	0	0	0
GHCND:USC00412096	CRESSON 3 NW TX US	320	32.53333	-97.61667	19810426	9999	9999	0	0	0
GHCND:USC00412096	CRESSON 3 NW TX US	320	32.53333	-97.61667	19810427	9999	9999	0	0	0
GHCND:USC00412096	CRESSON 3 NW TX US	320	32.53333	-97.61667	19810428	9999	9999	0	0	0
GHCND:USC00412096	CRESSON 3 NW TX US	320	32.53333	-97.61667	19810429	9999	9999	0	0	0
GHCND:USC00412096	CRESSON 3 NW TX US	320	32.53333	-97.61667	19810430	9999	9999	0	0	0
GHCND:USC00412096	CRESSON 3 NW TX US	320	32.53333	-97.61667	19810501	9999	9999	0	0	0
GHCND:USC00412096	CRESSON 3 NW TX US	320	32.53333	-97.61667	19810502	9999	9999	5	0	0
GHCND:USC00412096	CRESSON 3 NW TX US	320	32.53333	-97.61667	19810503	9999	9999	10	0	0
GHCND:USC00412096	CRESSON 3 NW TX US	320	32.53333	-97.61667	19810504	9999	9999	25	0	0
GHCND:USC00412096	CRESSON 3 NW TX US	320	32.53333	-97.61667	19810505	9999	9999	13	0	0
GHCND:USC00412096	CRESSON 3 NW TX US	320	32.53333	-97.61667	19810506	9999	9999	0	0	0
GHCND:USC00412096	CRESSON 3 NW TX US	320	32.53333	-97.61667	19810507	9999	9999	0	0	0
GHCND:USC00412096	CRESSON 3 NW TX US	320	32.53333	-97.61667	19810508	9999	9999	30	0	0
GHCND:USC00412096	CRESSON 3 NW TX US	320	32.53333	-97.61667	19810509	9999	9999	5	0	0
GHCND:USC00412096	CRESSON 3 NW TX US	320	32.53333	-97.61667	19810510	9999	9999	0	0	0
GHCND:USC00412096	CRESSON 3 NW TX US	320	32.53333	-97.61667	19810511	9999	9999	0	0	0
GHCND:USC00412096	CRESSON 3 NW TX US	320	32.53333	-97.61667	19810512	9999	9999	0	0	0
GHCND:USC00412096	CRESSON 3 NW TX US	320	32.53333	-97.61667	19810513	9999	9999	0	0	0
GHCND:USC00412096	CRESSON 3 NW TX US	320	32.53333	-97.61667	19810514	9999	9999	0	0	0
GHCND:USC00412096	CRESSON 3 NW TX US	320	32.53333	-97.61667	19810515	9999	9999	0	0	0
GHCND:USC00412096	CRESSON 3 NW TX US	320	32.53333	-97.61667	19810516	9999	9999	229	0	0
GHCND:USC00412096	CRESSON 3 NW TX US	320	32.53333	-97.61667	19810517	9999	9999	0	0	0
GHCND:USC00412096	CRESSON 3 NW TX US	320	32.53333	-97.61667	19810518	9999	9999	3	0	0
GHCND:USC00412096	CRESSON 3 NW TX US	320	32.53333	-97.61667	19810519	9999	9999	0	0	0

STATION	STATION_NAME	ELEVATION	LATITUDE	LONGITUDE	DATE	DAPR	MDPR	PRCP	SNOW	SNWD
GHCND:USC00412096	CRESSON 3 NW TX US	320	32.53333	-97.61667	19810520	9999	9999	0	0	0
GHCND:USC00412096	CRESSON 3 NW TX US	320	32.53333	-97.61667	19810521	9999	9999	0	0	0
GHCND:USC00412096	CRESSON 3 NW TX US	320	32.53333	-97.61667	19810522	9999	9999	0	0	0
GHCND:USC00412096	CRESSON 3 NW TX US	320	32.53333	-97.61667	19810523	9999	9999	0	0	0
GHCND:USC00412096	CRESSON 3 NW TX US	320	32.53333	-97.61667	19810524	9999	9999	46	0	0
GHCND:USC00412096	CRESSON 3 NW TX US	320	32.53333	-97.61667	19810525	9999	9999	0	0	0
GHCND:USC00412096	CRESSON 3 NW TX US	320	32.53333	-97.61667	19810526	9999	9999	0	0	0
GHCND:USC00412096	CRESSON 3 NW TX US	320	32.53333	-97.61667	19810527	9999	9999	0	0	0
GHCND:USC00412096	CRESSON 3 NW TX US	320	32.53333	-97.61667	19810528	9999	9999	0	0	0
GHCND:USC00412096	CRESSON 3 NW TX US	320	32.53333	-97.61667	19810529	9999	9999	0	0	0
GHCND:USC00412096	CRESSON 3 NW TX US	320	32.53333	-97.61667	19810530	9999	9999	15	0	0
GHCND:USC00412096	CRESSON 3 NW TX US	320	32.53333	-97.61667	19810531	9999	9999	0	0	0
GHCND:USC00412096	CRESSON 3 NW TX US	320	32.53333	-97.61667	19810601	9999	9999	71	0	0
GHCND:USC00412096	CRESSON 3 NW TX US	320	32.53333	-97.61667	19810602	9999	9999	20	0	0
GHCND:USC00412096	CRESSON 3 NW TX US	320	32.53333	-97.61667	19810603	9999	9999	30	0	0
GHCND:USC00412096	CRESSON 3 NW TX US	320	32.53333	-97.61667	19810604	9999	9999	249	0	0
GHCND:USC00412096	CRESSON 3 NW TX US	320	32.53333	-97.61667	19810605	9999	9999	56	0	0
GHCND:USC00412096	CRESSON 3 NW TX US	320	32.53333	-97.61667	19810606	9999	9999	15	0	0
GHCND:USC00412096	CRESSON 3 NW TX US	320	32.53333	-97.61667	19810607	9999	9999	43	0	0
GHCND:USC00412096	CRESSON 3 NW TX US	320	32.53333	-97.61667	19810608	9999	9999	0	0	0
GHCND:USC00412096	CRESSON 3 NW TX US	320	32.53333	-97.61667	19810609	9999	9999	0	0	0
GHCND:USC00412096	CRESSON 3 NW TX US	320	32.53333	-97.61667	19810610	9999	9999	0	0	0
GHCND:USC00412096	CRESSON 3 NW TX US	320	32.53333	-97.61667	19810611	9999	9999	0	0	0
GHCND:USC00412096	CRESSON 3 NW TX US	320	32.53333	-97.61667	19810612	9999	9999	0	0	0
GHCND:USC00412096	CRESSON 3 NW TX US	320	32.53333	-97.61667	19810613	9999	9999	0	0	0
GHCND:USC00412096	CRESSON 3 NW TX US	320	32.53333	-97.61667	19810614	9999	9999	41	0	0
GHCND:USC00412096	CRESSON 3 NW TX US	320	32.53333	-97.61667	19810615	9999	9999	0	0	0
GHCND:USC00412096	CRESSON 3 NW TX US	320	32.53333	-97.61667	19810616	9999	9999	432	0	0
GHCND:USC00412096	CRESSON 3 NW TX US	320	32.53333	-97.61667	19810617	9999	9999	0	0	0
GHCND:USC00412096	CRESSON 3 NW TX US	320	32.53333	-97.61667	19810618	9999	9999	0	0	0
GHCND:USC00412096	CRESSON 3 NW TX US	320	32.53333	-97.61667	19810619	9999	9999	0	0	0
GHCND:USC00412096	CRESSON 3 NW TX US	320	32.53333	-97.61667	19810620	9999	9999	0	0	0
GHCND:USC00412096	CRESSON 3 NW TX US	320	32.53333	-97.61667	19810621	9999	9999	0	0	0
GHCND:USC00412096	CRESSON 3 NW TX US	320	32.53333	-97.61667	19810622	9999	9999	0	0	0
GHCND:USC00412096	CRESSON 3 NW TX US	320	32.53333	-97.61667	19810623	9999	9999	0	0	0
GHCND:USC00412096	CRESSON 3 NW TX US	320	32.53333	-97.61667	19810624	9999	9999	0	0	0
GHCND:USC00412096	CRESSON 3 NW TX US	320	32.53333	-97.61667	19810625	9999	9999	0	0	0
GHCND:USC00412096	CRESSON 3 NW TX US	320	32.53333	-97.61667	19810626	9999	9999	0	0	0
GHCND:USC00412096	CRESSON 3 NW TX US	320	32.53333	-97.61667	19810627	9999	9999	0	0	0
GHCND:USC00412096	CRESSON 3 NW TX US	320	32.53333	-97.61667	19810628	9999	9999	0	0	0
GHCND:USC00412096	CRESSON 3 NW TX US	320	32.53333	-97.61667	19810629	9999	9999	0	0	0



STATION	STATION_NAME	ELEVATION	LATITUDE	LONGITUDE	DATE	DAPR	MDPR	PRCP	SNOW	SNWD	
GHCND:USC00412096	CRESSON 3 NW TX US	320	32.53333	-97.61667	19810810	9999	9999	0	0	0	
GHCND:USC00412096	CRESSON 3 NW TX US	320	32.53333	-97.61667	19810811	9999	9999	0	0	0	
GHCND:USC00412096	CRESSON 3 NW TX US	320	32.53333	-97.61667	19810812	9999	9999	0	0	0	
GHCND:USC00412096	CRESSON 3 NW TX US	320	32.53333	-97.61667	19810813	9999	9999	0	0	0	
GHCND:USC00412096	CRESSON 3 NW TX US	320	32.53333	-97.61667	19810814	9999	9999	0	0	0	
GHCND:USC00412096	CRESSON 3 NW TX US	320	32.53333	-97.61667	19810815	9999	9999	0	0	0	
GHCND:USC00412096	CRESSON 3 NW TX US	320	32.53333	-97.61667	19810816	9999	9999	0	0	0	
GHCND:USC00412096	CRESSON 3 NW TX US	320	32.53333	-97.61667	19810817	9999	9999	244	0	0	
GHCND:USC00412096	CRESSON 3 NW TX US	320	32.53333	-97.61667	19810818	9999	9999	277	0	0	
GHCND:USC00412096	CRESSON 3 NW TX US	320	32.53333	-97.61667	19810819	9999	9999	0	0	0	
GHCND:USC00412096	CRESSON 3 NW TX US	320	32.53333	-97.61667	19810820	9999	9999	0	0	0	
GHCND:USC00412096	CRESSON 3 NW TX US	320	32.53333	-97.61667	19810821	9999	9999	0	0	0	
GHCND:USC00412096	CRESSON 3 NW TX US	320	32.53333	-97.61667	19810822	9999	9999	0	0	0	
GHCND:USC00412096	CRESSON 3 NW TX US	320	32.53333	-97.61667	19810823	9999	9999	0	0	0	
GHCND:USC00412096	CRESSON 3 NW TX US	320	32.53333	-97.61667	19810824	9999	9999	0	0	0	
GHCND:USC00412096	CRESSON 3 NW TX US	320	32.53333	-97.61667	19810825	9999	9999	0	0	0	
GHCND:USC00412096	CRESSON 3 NW TX US	320	32.53333	-97.61667	19810826	9999	9999	0	0	0	
GHCND:USC00412096	CRESSON 3 NW TX US	320	32.53333	-97.61667	19810827	9999	9999	48	0	0	
GHCND:USC00412096	CRESSON 3 NW TX US	320	32.53333	-97.61667	19810828	9999	9999	0	0	0	
GHCND:USC00412096	CRESSON 3 NW TX US	320	32.53333	-97.61667	19810829	9999	9999	0	0	0	
GHCND:USC00412096	CRESSON 3 NW TX US	320	32.53333	-97.61667	19810830	9999	9999	0	0	0	
GHCND:USC00412096	CRESSON 3 NW TX US	320	32.53333	-97.61667	19810831	9999	9999	0	0	0	
GHCND:USC00412096	CRESSON 3 NW TX US	320	32.53333	-97.61667	19810901	9999	9999	0	0	0	
GHCND:USC00412096	CRESSON 3 NW TX US	320	32.53333	-97.61667	19810902	9999	9999	173	0	0	
GHCND:USC00412096	CRESSON 3 NW TX US	320	32.53333	-97.61667	19810903	9999	9999	130	0	0	
GHCND:USC00412096	CRESSON 3 NW TX US	320	32.53333	-97.61667	19810904	9999	9999	0	0	0	
GHCND:USC00412096	CRESSON 3 NW TX US	320	32.53333	-97.61667	19810905	9999	9999	0	0	0	
GHCND:USC00412096	CRESSON 3 NW TX US	320	32.53333	-97.61667	19810906	9999	9999	0	0	0	
GHCND:USC00412096	CRESSON 3 NW TX US	320	32.53333	-97.61667	19810907	9999	9999	0	0	0	
GHCND:USC00412096	CRESSON 3 NW TX US	320	32.53333	-97.61667	19810908	9999	9999	5	0	0	
GHCND:USC00412096	CRESSON 3 NW TX US	320	32.53333	-97.61667	19810909	9999	9999	0	0	0	
GHCND:USC00412096	CRESSON 3 NW TX US	320	32.53333	-97.61667	19810910	9999	9999	0	0	0	
GHCND:USC00412096	CRESSON 3 NW TX US	320	32.53333	-97.61667	19810911	9999	9999	0	0	0	
GHCND:USC00412096	CRESSON 3 NW TX US	320	32.53333	-97.61667	19810912	9999	9999	0	0	0	
GHCND:USC00412096	CRESSON 3 NW TX US	320	32.53333	-97.61667	19810913	9999	9999	0	0	0	
GHCND:USC00412096	CRESSON 3 NW TX US	320	32.53333	-97.61667	19810914	9999	9999	0	0	0	
GHCND:USC00412096	CRESSON 3 NW TX US	320	32.53333	-97.61667	19810915	9999	9999	38	0	0	
GHCND:USC00412096	CRESSON 3 NW TX US	320	32.53333	-97.61667	19810916	9999	9999	0	0	0	
GHCND:USC00412096	CRESSON 3 NW TX US	320	32.53333	-97.61667	19810917	9999	9999	0	0	0	
GHCND:USC00412096	CRESSON 3 NW TX US	320	32.53333	-97.61667	19810918	9999	9999	0	0	0	
GHCND:USC00412096	CRESSON 3 NW TX US	320	32.53333	-97.61667	19810919	9999	9999	0	0	0	

STATION	STATION_NAME	ELEVATION	LATITUDE	LONGITUDE	DATE	DAPR	MDPR	PRCP	SNOW	SNWD	
GHCND:USC00412096	CRESSON 3 NW TX US	320	32.53333	-97.61667	19810920	9999	9999	0	0	0	
GHCND:USC00412096	CRESSON 3 NW TX US	320	32.53333	-97.61667	19810921	9999	9999	0	0	0	
GHCND:USC00412096	CRESSON 3 NW TX US	320	32.53333	-97.61667	19810922	9999	9999	0	0	0	
GHCND:USC00412096	CRESSON 3 NW TX US	320	32.53333	-97.61667	19810923	9999	9999	0	0	0	
GHCND:USC00412096	CRESSON 3 NW TX US	320	32.53333	-97.61667	19810924	9999	9999	0	0	0	
GHCND:USC00412096	CRESSON 3 NW TX US	320	32.53333	-97.61667	19810925	9999	9999	0	0	0	
GHCND:USC00412096	CRESSON 3 NW TX US	320	32.53333	-97.61667	19810926	9999	9999	0	0	0	
GHCND:USC00412096	CRESSON 3 NW TX US	320	32.53333	-97.61667	19810927	9999	9999	0	0	0	
GHCND:USC00412096	CRESSON 3 NW TX US	320	32.53333	-97.61667	19810928	9999	9999	0	0	0	
GHCND:USC00412096	CRESSON 3 NW TX US	320	32.53333	-97.61667	19810929	9999	9999	0	0	0	
GHCND:USC00412096	CRESSON 3 NW TX US	320	32.53333	-97.61667	19810930	9999	9999	0	0	0	
GHCND:USC00412096	CRESSON 3 NW TX US	320	32.53333	-97.61667	19811001	9999	9999	0	0	0	
GHCND:USC00412096	CRESSON 3 NW TX US	320	32.53333	-97.61667	19811002	9999	9999	0	0	0	
GHCND:USC00412096	CRESSON 3 NW TX US	320	32.53333	-97.61667	19811003	9999	9999	0	0	0	
GHCND:USC00412096	CRESSON 3 NW TX US	320	32.53333	-97.61667	19811004	9999	9999	0	0	0	
GHCND:USC00412096	CRESSON 3 NW TX US	320	32.53333	-97.61667	19811005	9999	9999	0	0	0	
GHCND:USC00412096	CRESSON 3 NW TX US	320	32.53333	-97.61667	19811006	9999	9999	0	0	0	
GHCND:USC00412096	CRESSON 3 NW TX US	320	32.53333	-97.61667	19811007	9999	9999	533	0	0	
GHCND:USC00412096	CRESSON 3 NW TX US	320	32.53333	-97.61667	19811008	9999	9999	130	0	0	
GHCND:USC00412096	CRESSON 3 NW TX US	320	32.53333	-97.61667	19811009	9999	9999	0	0	0	
GHCND:USC00412096	CRESSON 3 NW TX US	320	32.53333	-97.61667	19811010	9999	9999	0	0	0	
GHCND:USC00412096	CRESSON 3 NW TX US	320	32.53333	-97.61667	19811011	9999	9999	0	0	0	
GHCND:USC00412096	CRESSON 3 NW TX US	320	32.53333	-97.61667	19811012	9999	9999	0	0	0	
GHCND:USC00412096	CRESSON 3 NW TX US	320	32.53333	-97.61667	19811013	9999	9999	371	0	0	
GHCND:USC00412096	CRESSON 3 NW TX US	320	32.53333	-97.61667	19811014	9999	9999	780	0	0	
GHCND:USC00412096	CRESSON 3 NW TX US	320	32.53333	-97.61667	19811015	9999	9999	0	0	0	
GHCND:USC00412096	CRESSON 3 NW TX US	320	32.53333	-97.61667	19811016	9999	9999	127	0	0	
GHCND:USC00412096	CRESSON 3 NW TX US	320	32.53333	-97.61667	19811017	9999	9999	0	0	0	
GHCND:USC00412096	CRESSON 3 NW TX US	320	32.53333	-97.61667	19811018	9999	9999	140	0	0	
GHCND:USC00412096	CRESSON 3 NW TX US	320	32.53333	-97.61667	19811019	9999	9999	0	0	0	
GHCND:USC00412096	CRESSON 3 NW TX US	320	32.53333	-97.61667	19811020	9999	9999	0	0	0	
GHCND:USC00412096	CRESSON 3 NW TX US	320	32.53333	-97.61667	19811021	9999	9999	0	0	0	
GHCND:USC00412096	CRESSON 3 NW TX US	320	32.53333	-97.61667	19811022	9999	9999	226	0	0	
GHCND:USC00412096	CRESSON 3 NW TX US	320	32.53333	-97.61667	19811023	9999	9999	140	0	0	
GHCND:USC00412096	CRESSON 3 NW TX US	320	32.53333	-97.61667	19811024	9999	9999	0	0	0	
GHCND:USC00412096	CRESSON 3 NW TX US	320	32.53333	-97.61667	19811025	9999	9999	0	0	0	
GHCND:USC00412096	CRESSON 3 NW TX US	320	32.53333	-97.61667	19811026	9999	9999	0	0	0	
GHCND:USC00412096	CRESSON 3 NW TX US	320	32.53333	-97.61667	19811027	9999	9999	0	0	0	
GHCND:USC00412096	CRESSON 3 NW TX US	320	32.53333	-97.61667	19811028	9999	9999	0	0	0	
GHCND:USC00412096	CRESSON 3 NW TX US	320	32.53333	-97.61667	19811029	9999	9999	0	0	0	
GHCND:USC00412096	CRESSON 3 NW TX US	320	32.53333	-97.61667	19811030	9999	9999	23	0	0	







STATION	STATION_NAME	ELEVATION	LATITUDE	LONGITUDE	DATE	DAPR	MDPR	PRCP	SNOW	SNWD
GHCND:USC00412096	CRESSON 3 NW TX US	320	32.53333	-97.61667	19820121	9999	9999	3	0	0
GHCND:USC00412096	CRESSON 3 NW TX US	320	32.53333	-97.61667	19820122	9999	9999	41	0	0
GHCND:USC00412096	CRESSON 3 NW TX US	320	32.53333	-97.61667	19820123	9999	9999	0	0	0
GHCND:USC00412096	CRESSON 3 NW TX US	320	32.53333	-97.61667	19820124	9999	9999	0	0	0
GHCND:USC00412096	CRESSON 3 NW TX US	320	32.53333	-97.61667	19820125	9999	9999	0	0	0
GHCND:USC00412096	CRESSON 3 NW TX US	320	32.53333	-97.61667	19820126	9999	9999	0	0	0
GHCND:USC00412096	CRESSON 3 NW TX US	320	32.53333	-97.61667	19820127	9999	9999	0	0	0
GHCND:USC00412096	CRESSON 3 NW TX US	320	32.53333	-97.61667	19820128	9999	9999	0	0	0
GHCND:USC00412096	CRESSON 3 NW TX US	320	32.53333	-97.61667	19820129	9999	9999	0	0	0
GHCND:USC00412096	CRESSON 3 NW TX US	320	32.53333	-97.61667	19820130	9999	9999	122	0	0
GHCND:USC00412096	CRESSON 3 NW TX US	320	32.53333	-97.61667	19820131	9999	9999	328	9999	51
GHCND:USC00412096	CRESSON 3 NW TX US	320	32.53333	-97.61667	19820201	9999	9999	0	0	0
GHCND:USC00412096	CRESSON 3 NW TX US	320	32.53333	-97.61667	19820202	9999	9999	56	0	0
GHCND:USC00412096	CRESSON 3 NW TX US	320	32.53333	-97.61667	19820203	9999	9999	0	0	0
GHCND:USC00412096	CRESSON 3 NW TX US	320	32.53333	-97.61667	19820204	9999	9999	0	0	0
GHCND:USC00412096	CRESSON 3 NW TX US	320	32.53333	-97.61667	19820205	9999	9999	0	0	0
GHCND:USC00412096	CRESSON 3 NW TX US	320	32.53333	-97.61667	19820206	9999	9999	0	0	0
GHCND:USC00412096	CRESSON 3 NW TX US	320	32.53333	-97.61667	19820207	9999	9999	0	0	0
GHCND:USC00412096	CRESSON 3 NW TX US	320	32.53333	-97.61667	19820208	9999	9999	0	0	0
GHCND:USC00412096	CRESSON 3 NW TX US	320	32.53333	-97.61667	19820209	9999	9999	0	0	0
GHCND:USC00412096	CRESSON 3 NW TX US	320	32.53333	-97.61667	19820210	9999	9999	0	0	0
GHCND:USC00412096	CRESSON 3 NW TX US	320	32.53333	-97.61667	19820211	9999	9999	0	0	0
GHCND:USC00412096	CRESSON 3 NW TX US	320	32.53333	-97.61667	19820212	9999	9999	0	0	0
GHCND:USC00412096	CRESSON 3 NW TX US	320	32.53333	-97.61667	19820213	9999	9999	0	0	0
GHCND:USC00412096	CRESSON 3 NW TX US	320	32.53333	-97.61667	19820214	9999	9999	0	0	0
GHCND:USC00412096	CRESSON 3 NW TX US	320	32.53333	-97.61667	19820215	9999	9999	0	0	0
GHCND:USC00412096	CRESSON 3 NW TX US	320	32.53333	-97.61667	19820216	9999	9999	0	0	0
GHCND:USC00412096	CRESSON 3 NW TX US	320	32.53333	-97.61667	19820217	9999	9999	0	0	0
GHCND:USC00412096	CRESSON 3 NW TX US	320	32.53333	-97.61667	19820218	9999	9999	0	0	0
GHCND:USC00412096	CRESSON 3 NW TX US	320	32.53333	-97.61667	19820219	9999	9999	0	0	0
GHCND:USC00412096	CRESSON 3 NW TX US	320	32.53333	-97.61667	19820220	9999	9999	0	0	0
GHCND:USC00412096	CRESSON 3 NW TX US	320	32.53333	-97.61667	19820221	9999	9999	0	0	0
GHCND:USC00412096	CRESSON 3 NW TX US	320	32.53333	-97.61667	19820222	9999	9999	0	0	0
GHCND:USC00412096	CRESSON 3 NW TX US	320	32.53333	-97.61667	19820223	9999	9999	0	0	0
GHCND:USC00412096	CRESSON 3 NW TX US	320	32.53333	-97.61667	19820224	9999	9999	0	0	0
GHCND:USC00412096	CRESSON 3 NW TX US	320	32.53333	-97.61667	19820225	9999	9999	246	0	0
GHCND:USC00412096	CRESSON 3 NW TX US	320	32.53333	-97.61667	19820226	9999	9999	132	13	9999
GHCND:USC00412096	CRESSON 3 NW TX US	320	32.53333	-97.61667	19820227	9999	9999	0	0	0
GHCND:USC00412096	CRESSON 3 NW TX US	320	32.53333	-97.61667	19820228	9999	9999	0	0	0
GHCND:USC00412096	CRESSON 3 NW TX US	320	32.53333	-97.61667	19820301	9999	9999	0	0	0
GHCND:USC00412096	CRESSON 3 NW TX US	320	32.53333	-97.61667	19820302	9999	9999	0	0	0

STATION	STATION_NAME	ELEVATION	LATITUDE	LONGITUDE	DATE	DAPR	MDPR	PRCP	SNOW	SNWD	
GHCND:USC00412096	CRESSON 3 NW TX US	320	32.53333	-97.61667	19820303	9999	9999	0	0	0	
GHCND:USC00412096	CRESSON 3 NW TX US	320	32.53333	-97.61667	19820304	9999	9999	0	0	0	
GHCND:USC00412096	CRESSON 3 NW TX US	320	32.53333	-97.61667	19820305	9999	9999	0	0	0	
GHCND:USC00412096	CRESSON 3 NW TX US	320	32.53333	-97.61667	19820306	9999	9999	0	0	0	
GHCND:USC00412096	CRESSON 3 NW TX US	320	32.53333	-97.61667	19820307	9999	9999	0	0	0	
GHCND:USC00412096	CRESSON 3 NW TX US	320	32.53333	-97.61667	19820308	9999	9999	0	0	0	
GHCND:USC00412096	CRESSON 3 NW TX US	320	32.53333	-97.61667	19820309	9999	9999	0	0	0	
GHCND:USC00412096	CRESSON 3 NW TX US	320	32.53333	-97.61667	19820310	9999	9999	0	0	0	
GHCND:USC00412096	CRESSON 3 NW TX US	320	32.53333	-97.61667	19820311	9999	9999	0	0	0	
GHCND:USC00412096	CRESSON 3 NW TX US	320	32.53333	-97.61667	19820312	9999	9999	0	0	0	
GHCND:USC00412096	CRESSON 3 NW TX US	320	32.53333	-97.61667	19820313	9999	9999	0	0	0	
GHCND:USC00412096	CRESSON 3 NW TX US	320	32.53333	-97.61667	19820314	9999	9999	201	0	0	
GHCND:USC00412096	CRESSON 3 NW TX US	320	32.53333	-97.61667	19820315	9999	9999	0	0	0	
GHCND:USC00412096	CRESSON 3 NW TX US	320	32.53333	-97.61667	19820316	9999	9999	5	0	0	
GHCND:USC00412096	CRESSON 3 NW TX US	320	32.53333	-97.61667	19820317	9999	9999	0	0	0	
GHCND:USC00412096	CRESSON 3 NW TX US	320	32.53333	-97.61667	19820318	9999	9999	0	0	0	
GHCND:USC00412096	CRESSON 3 NW TX US	320	32.53333	-97.61667	19820319	9999	9999	0	0	0	
GHCND:USC00412096	CRESSON 3 NW TX US	320	32.53333	-97.61667	19820320	9999	9999	0	0	0	
GHCND:USC00412096	CRESSON 3 NW TX US	320	32.53333	-97.61667	19820321	9999	9999	0	0	0	
GHCND:USC00412096	CRESSON 3 NW TX US	320	32.53333	-97.61667	19820322	9999	9999	193	0	0	
GHCND:USC00412096	CRESSON 3 NW TX US	320	32.53333	-97.61667	19820323	9999	9999	0	0	0	
GHCND:USC00412096	CRESSON 3 NW TX US	320	32.53333	-97.61667	19820324	9999	9999	0	0	0	
GHCND:USC00412096	CRESSON 3 NW TX US	320	32.53333	-97.61667	19820325	9999	9999	0	0	0	
GHCND:USC00412096	CRESSON 3 NW TX US	320	32.53333	-97.61667	19820326	9999	9999	0	0	0	
GHCND:USC00412096	CRESSON 3 NW TX US	320	32.53333	-97.61667	19820327	9999	9999	163	0	0	
GHCND:USC00412096	CRESSON 3 NW TX US	320	32.53333	-97.61667	19820328	9999	9999	61	0	0	
GHCND:USC00412096	CRESSON 3 NW TX US	320	32.53333	-97.61667	19820329	9999	9999	0	0	0	
GHCND:USC00412096	CRESSON 3 NW TX US	320	32.53333	-97.61667	19820330	9999	9999	13	0	0	
GHCND:USC00412096	CRESSON 3 NW TX US	320	32.53333	-97.61667	19820331	9999	9999	0	0	0	
GHCND:USC00412096	CRESSON 3 NW TX US	320	32.53333	-97.61667	19820401	9999	9999	0	0	0	
GHCND:USC00412096	CRESSON 3 NW TX US	320	32.53333	-97.61667	19820402	9999	9999	89	0	0	
GHCND:USC00412096	CRESSON 3 NW TX US	320	32.53333	-97.61667	19820403	9999	9999	0	0	0	
GHCND:USC00412096	CRESSON 3 NW TX US	320	32.53333	-97.61667	19820404	9999	9999	0	0	0	
GHCND:USC00412096	CRESSON 3 NW TX US	320	32.53333	-97.61667	19820405	9999	9999	0	0	0	
GHCND:USC00412096	CRESSON 3 NW TX US	320	32.53333	-97.61667	19820406	9999	9999	0	0	0	
GHCND:USC00412096	CRESSON 3 NW TX US	320	32.53333	-97.61667	19820407	9999	9999	0	0	0	
GHCND:USC00412096	CRESSON 3 NW TX US	320	32.53333	-97.61667	19820408	9999	9999	0	0	0	
GHCND:USC00412096	CRESSON 3 NW TX US	320	32.53333	-97.61667	19820409	9999	9999	0	0	0	
GHCND:USC00412096	CRESSON 3 NW TX US	320	32.53333	-97.61667	19820410	9999	9999	69	0	0	
GHCND:USC00412096	CRESSON 3 NW TX US	320	32.53333	-97.61667	19820411	9999	9999	20	0	0	
GHCND:USC00412096	CRESSON 3 NW TX US	320	32.53333	-97.61667	19820412	9999	9999	0	0	0	

STATION	STATION_NAME	ELEVATION	LATITUDE	LONGITUDE	DATE	DAPR	MDPR	PRCP	SNOW	SNWD	
GHCND:USC00412096	CRESSON 3 NW TX US	320	32.53333	-97.61667	19820413	9999	9999	0	0	0	
GHCND:USC00412096	CRESSON 3 NW TX US	320	32.53333	-97.61667	19820414	9999	9999	0	0	0	
GHCND:USC00412096	CRESSON 3 NW TX US	320	32.53333	-97.61667	19820415	9999	9999	0	0	0	
GHCND:USC00412096	CRESSON 3 NW TX US	320	32.53333	-97.61667	19820416	9999	9999	0	0	0	
GHCND:USC00412096	CRESSON 3 NW TX US	320	32.53333	-97.61667	19820417	9999	9999	0	0	0	
GHCND:USC00412096	CRESSON 3 NW TX US	320	32.53333	-97.61667	19820418	9999	9999	0	0	0	
GHCND:USC00412096	CRESSON 3 NW TX US	320	32.53333	-97.61667	19820419	9999	9999	0	0	0	
GHCND:USC00412096	CRESSON 3 NW TX US	320	32.53333	-97.61667	19820420	9999	9999	0	0	0	
GHCND:USC00412096	CRESSON 3 NW TX US	320	32.53333	-97.61667	19820421	9999	9999	0	0	0	
GHCND:USC00412096	CRESSON 3 NW TX US	320	32.53333	-97.61667	19820422	9999	9999	104	0	0	
GHCND:USC00412096	CRESSON 3 NW TX US	320	32.53333	-97.61667	19820423	9999	9999	23	0	0	
GHCND:USC00412096	CRESSON 3 NW TX US	320	32.53333	-97.61667	19820424	9999	9999	38	0	0	
GHCND:USC00412096	CRESSON 3 NW TX US	320	32.53333	-97.61667	19820425	9999	9999	41	0	0	
GHCND:USC00412096	CRESSON 3 NW TX US	320	32.53333	-97.61667	19820426	9999	9999	0	0	0	
GHCND:USC00412096	CRESSON 3 NW TX US	320	32.53333	-97.61667	19820427	9999	9999	0	0	0	
GHCND:USC00412096	CRESSON 3 NW TX US	320	32.53333	-97.61667	19820428	9999	9999	0	0	0	
GHCND:USC00412096	CRESSON 3 NW TX US	320	32.53333	-97.61667	19820429	9999	9999	135	0	0	
GHCND:USC00412096	CRESSON 3 NW TX US	320	32.53333	-97.61667	19820430	9999	9999	0	0	0	
GHCND:USC00412096	CRESSON 3 NW TX US	320	32.53333	-97.61667	19820501	9999	9999	38	0	0	
GHCND:USC00412096	CRESSON 3 NW TX US	320	32.53333	-97.61667	19820502	9999	9999	0	0	0	
GHCND:USC00412096	CRESSON 3 NW TX US	320	32.53333	-97.61667	19820503	9999	9999	10	0	0	
GHCND:USC00412096	CRESSON 3 NW TX US	320	32.53333	-97.61667	19820504	9999	9999	0	0	0	
GHCND:USC00412096	CRESSON 3 NW TX US	320	32.53333	-97.61667	19820505	9999	9999	0	0	0	
GHCND:USC00412096	CRESSON 3 NW TX US	320	32.53333	-97.61667	19820506	9999	9999	409	0	0	
GHCND:USC00412096	CRESSON 3 NW TX US	320	32.53333	-97.61667	19820507	9999	9999	0	0	0	
GHCND:USC00412096	CRESSON 3 NW TX US	320	32.53333	-97.61667	19820508	9999	9999	0	0	0	
GHCND:USC00412096	CRESSON 3 NW TX US	320	32.53333	-97.61667	19820509	9999	9999	0	0	0	
GHCND:USC00412096	CRESSON 3 NW TX US	320	32.53333	-97.61667	19820510	9999	9999	0	0	0	
GHCND:USC00412096	CRESSON 3 NW TX US	320	32.53333	-97.61667	19820511	9999	9999	5	0	0	
GHCND:USC00412096	CRESSON 3 NW TX US	320	32.53333	-97.61667	19820512	9999	9999	51	0	0	
GHCND:USC00412096	CRESSON 3 NW TX US	320	32.53333	-97.61667	19820513	9999	9999	447	0	0	
GHCND:USC00412096	CRESSON 3 NW TX US	320	32.53333	-97.61667	19820514	9999	9999	0	0	0	
GHCND:USC00412096	CRESSON 3 NW TX US	320	32.53333	-97.61667	19820515	9999	9999	0	0	0	
GHCND:USC00412096	CRESSON 3 NW TX US	320	32.53333	-97.61667	19820516	9999	9999	0	0	0	
GHCND:USC00412096	CRESSON 3 NW TX US	320	32.53333	-97.61667	19820517	9999	9999	155	0	0	
GHCND:USC00412096	CRESSON 3 NW TX US	320	32.53333	-97.61667	19820518	9999	9999	3	0	0	
GHCND:USC00412096	CRESSON 3 NW TX US	320	32.53333	-97.61667	19820519	9999	9999	51	0	0	
GHCND:USC00412096	CRESSON 3 NW TX US	320	32.53333	-97.61667	19820520	9999	9999	0	0	0	
GHCND:USC00412096	CRESSON 3 NW TX US	320	32.53333	-97.61667	19820521	9999	9999	84	0	0	
GHCND:USC00412096	CRESSON 3 NW TX US	320	32.53333	-97.61667	19820522	9999	9999	38	0	0	
GHCND:USC00412096	CRESSON 3 NW TX US	320	32.53333	-97.61667	19820523	9999	9999	0	0	0	

STATION	STATION_NAME	ELEVATION	LATITUDE	LONGITUDE	DATE	DAPR	MDPR	PRCP	SNOW	SNWD
GHCND:USC00412096	CRESSON 3 NW TX US	320	32.53333	-97.61667	19820524	9999	9999	163	0	0
GHCND:USC00412096	CRESSON 3 NW TX US	320	32.53333	-97.61667	19820525	9999	9999	97	0	0
GHCND:USC00412096	CRESSON 3 NW TX US	320	32.53333	-97.61667	19820526	9999	9999	272	0	0
GHCND:USC00412096	CRESSON 3 NW TX US	320	32.53333	-97.61667	19820527	9999	9999	51	0	0
GHCND:USC00412096	CRESSON 3 NW TX US	320	32.53333	-97.61667	19820528	9999	9999	28	0	0
GHCND:USC00412096	CRESSON 3 NW TX US	320	32.53333	-97.61667	19820529	9999	9999	33	0	0
GHCND:USC00412096	CRESSON 3 NW TX US	320	32.53333	-97.61667	19820530	9999	9999	0	0	0
GHCND:USC00412096	CRESSON 3 NW TX US	320	32.53333	-97.61667	19820531	9999	9999	0	0	0
GHCND:USC00412096	CRESSON 3 NW TX US	320	32.53333	-97.61667	19820601	9999	9999	0	0	0
GHCND:USC00412096	CRESSON 3 NW TX US	320	32.53333	-97.61667	19820602	9999	9999	0	0	0
GHCND:USC00412096	CRESSON 3 NW TX US	320	32.53333	-97.61667	19820603	9999	9999	0	0	0
GHCND:USC00412096	CRESSON 3 NW TX US	320	32.53333	-97.61667	19820604	9999	9999	211	0	0
GHCND:USC00412096	CRESSON 3 NW TX US	320	32.53333	-97.61667	19820605	9999	9999	0	0	0
GHCND:USC00412096	CRESSON 3 NW TX US	320	32.53333	-97.61667	19820606	9999	9999	0	0	0
GHCND:USC00412096	CRESSON 3 NW TX US	320	32.53333	-97.61667	19820607	9999	9999	0	0	0
GHCND:USC00412096	CRESSON 3 NW TX US	320	32.53333	-97.61667	19820608	9999	9999	0	0	0
GHCND:USC00412096	CRESSON 3 NW TX US	320	32.53333	-97.61667	19820609	9999	9999	0	0	0
GHCND:USC00412096	CRESSON 3 NW TX US	320	32.53333	-97.61667	19820610	9999	9999	0	0	0
GHCND:USC00412096	CRESSON 3 NW TX US	320	32.53333	-97.61667	19820611	9999	9999	0	0	0
GHCND:USC00412096	CRESSON 3 NW TX US	320	32.53333	-97.61667	19820612	9999	9999	371	0	0
GHCND:USC00412096	CRESSON 3 NW TX US	320	32.53333	-97.61667	19820613	9999	9999	0	0	0
GHCND:USC00412096	CRESSON 3 NW TX US	320	32.53333	-97.61667	19820614	9999	9999	0	0	0
GHCND:USC00412096	CRESSON 3 NW TX US	320	32.53333	-97.61667	19820615	9999	9999	0	0	0
GHCND:USC00412096	CRESSON 3 NW TX US	320	32.53333	-97.61667	19820616	9999	9999	203	0	0
GHCND:USC00412096	CRESSON 3 NW TX US	320	32.53333	-97.61667	19820617	9999	9999	0	0	0
GHCND:USC00412096	CRESSON 3 NW TX US	320	32.53333	-97.61667	19820618	9999	9999	419	0	0
GHCND:USC00412096	CRESSON 3 NW TX US	320	32.53333	-97.61667	19820619	9999	9999	46	0	0
GHCND:USC00412096	CRESSON 3 NW TX US	320	32.53333	-97.61667	19820620	9999	9999	0	0	0
GHCND:USC00412096	CRESSON 3 NW TX US	320	32.53333	-97.61667	19820621	9999	9999	297	0	0
GHCND:USC00412096	CRESSON 3 NW TX US	320	32.53333	-97.61667	19820622	9999	9999	0	0	0
GHCND:USC00412096	CRESSON 3 NW TX US	320	32.53333	-97.61667	19820623	9999	9999	0	0	0
GHCND:USC00412096	CRESSON 3 NW TX US	320	32.53333	-97.61667	19820624	9999	9999	305	0	0
GHCND:USC00412096	CRESSON 3 NW TX US	320	32.53333	-97.61667	19820625	9999	9999	127	0	0
GHCND:USC00412096	CRESSON 3 NW TX US	320	32.53333	-97.61667	19820626	9999	9999	0	0	0
GHCND:USC00412096	CRESSON 3 NW TX US	320	32.53333	-97.61667	19820627	9999	9999	99	0	0
GHCND:USC00412096	CRESSON 3 NW TX US	320	32.53333	-97.61667	19820628	9999	9999	0	0	0
GHCND:USC00412096	CRESSON 3 NW TX US	320	32.53333	-97.61667	19820629	9999	9999	0	0	0
GHCND:USC00412096	CRESSON 3 NW TX US	320	32.53333	-97.61667	19820630	9999	9999	0	0	0
GHCND:USC00412096	CRESSON 3 NW TX US	320	32.53333	-97.61667	19820701	9999	9999	0	0	0
GHCND:USC00412096	CRESSON 3 NW TX US	320	32.53333	-97.61667	19820702	9999	9999	0	0	0
GHCND:USC00412096	CRESSON 3 NW TX US	320	32.53333	-97.61667	19820703	9999	9999	0	0	0

STATION	STATION_NAME	ELEVATION	LATITUDE	LONGITUDE	DATE	DAPR	MDPR	PRCP	SNOW	SNWD
GHCND:USC00412096	CRESSON 3 NW TX US	320	32.53333	-97.61667	19820704	9999	9999	0	0	0
GHCND:USC00412096	CRESSON 3 NW TX US	320	32.53333	-97.61667	19820705	9999	9999	0	0	0
GHCND:USC00412096	CRESSON 3 NW TX US	320	32.53333	-97.61667	19820706	9999	9999	61	0	0
GHCND:USC00412096	CRESSON 3 NW TX US	320	32.53333	-97.61667	19820707	9999	9999	0	0	0
GHCND:USC00412096	CRESSON 3 NW TX US	320	32.53333	-97.61667	19820708	9999	9999	610	0	0
GHCND:USC00412096	CRESSON 3 NW TX US	320	32.53333	-97.61667	19820709	9999	9999	0	0	0
GHCND:USC00412096	CRESSON 3 NW TX US	320	32.53333	-97.61667	19820710	9999	9999	0	0	0
GHCND:USC00412096	CRESSON 3 NW TX US	320	32.53333	-97.61667	19820711	9999	9999	0	0	0
GHCND:USC00412096	CRESSON 3 NW TX US	320	32.53333	-97.61667	19820712	9999	9999	61	0	0
GHCND:USC00412096	CRESSON 3 NW TX US	320	32.53333	-97.61667	19820713	9999	9999	0	0	0
GHCND:USC00412096	CRESSON 3 NW TX US	320	32.53333	-97.61667	19820714	9999	9999	0	0	0
GHCND:USC00412096	CRESSON 3 NW TX US	320	32.53333	-97.61667	19820715	9999	9999	0	0	0
GHCND:USC00412096	CRESSON 3 NW TX US	320	32.53333	-97.61667	19820716	9999	9999	0	0	0
GHCND:USC00412096	CRESSON 3 NW TX US	320	32.53333	-97.61667	19820717	9999	9999	0	0	0
GHCND:USC00412096	CRESSON 3 NW TX US	320	32.53333	-97.61667	19820718	9999	9999	0	0	0
GHCND:USC00412096	CRESSON 3 NW TX US	320	32.53333	-97.61667	19820719	9999	9999	0	0	0
GHCND:USC00412096	CRESSON 3 NW TX US	320	32.53333	-97.61667	19820720	9999	9999	0	0	0
GHCND:USC00412096	CRESSON 3 NW TX US	320	32.53333	-97.61667	19820721	9999	9999	0	0	0
GHCND:USC00412096	CRESSON 3 NW TX US	320	32.53333	-97.61667	19820722	9999	9999	0	0	0
GHCND:USC00412096	CRESSON 3 NW TX US	320	32.53333	-97.61667	19820723	9999	9999	0	0	0
GHCND:USC00412096	CRESSON 3 NW TX US	320	32.53333	-97.61667	19820724	9999	9999	0	0	0
GHCND:USC00412096	CRESSON 3 NW TX US	320	32.53333	-97.61667	19820725	9999	9999	0	0	0
GHCND:USC00412096	CRESSON 3 NW TX US	320	32.53333	-97.61667	19820726	9999	9999	64	0	0
GHCND:USC00412096	CRESSON 3 NW TX US	320	32.53333	-97.61667	19820727	9999	9999	0	0	0
GHCND:USC00412096	CRESSON 3 NW TX US	320	32.53333	-97.61667	19820728	9999	9999	0	0	0
GHCND:USC00412096	CRESSON 3 NW TX US	320	32.53333	-97.61667	19820729	9999	9999	0	0	0
GHCND:USC00412096	CRESSON 3 NW TX US	320	32.53333	-97.61667	19820730	9999	9999	13	0	0
GHCND:USC00412096	CRESSON 3 NW TX US	320	32.53333	-97.61667	19820731	9999	9999	5	0	0
GHCND:USC00412096	CRESSON 3 NW TX US	320	32.53333	-97.61667	19820801	9999	9999	0	0	0
GHCND:USC00412096	CRESSON 3 NW TX US	320	32.53333	-97.61667	19820802	9999	9999	0	0	0
GHCND:USC00412096	CRESSON 3 NW TX US	320	32.53333	-97.61667	19820803	9999	9999	0	0	0
GHCND:USC00412096	CRESSON 3 NW TX US	320	32.53333	-97.61667	19820804	9999	9999	0	0	0
GHCND:USC00412096	CRESSON 3 NW TX US	320	32.53333	-97.61667	19820805	9999	9999	0	0	0
GHCND:USC00412096	CRESSON 3 NW TX US	320	32.53333	-97.61667	19820806	9999	9999	0	0	0
GHCND:USC00412096	CRESSON 3 NW TX US	320	32.53333	-97.61667	19820807	9999	9999	0	0	0
GHCND:USC00412096	CRESSON 3 NW TX US	320	32.53333	-97.61667	19820808	9999	9999	0	0	0
GHCND:USC00412096	CRESSON 3 NW TX US	320	32.53333	-97.61667	19820809	9999	9999	0	0	0
GHCND:USC00412096	CRESSON 3 NW TX US	320	32.53333	-97.61667	19820810	9999	9999	0	0	0
GHCND:USC00412096	CRESSON 3 NW TX US	320	32.53333	-97.61667	19820811	9999	9999	0	0	0
GHCND:USC00412096	CRESSON 3 NW TX US	320	32.53333	-97.61667	19820812	9999	9999	0	0	0
GHCND:USC00412096	CRESSON 3 NW TX US	320	32.53333	-97.61667	19820813	9999	9999	0	0	0



STATION	STATION_NAME	ELEVATION	LATITUDE	LONGITUDE	DATE	DAPR	MDPR	PRCP	SNOW	SNWD	
GHCND:USC00412096	CRESSON 3 NW TX US	320	32.53333	-97.61667	19820924	9999	9999	0	0	0	
GHCND:USC00412096	CRESSON 3 NW TX US	320	32.53333	-97.61667	19820925	9999	9999	0	0	0	
GHCND:USC00412096	CRESSON 3 NW TX US	320	32.53333	-97.61667	19820926	9999	9999	0	0	0	
GHCND:USC00412096	CRESSON 3 NW TX US	320	32.53333	-97.61667	19820927	9999	9999	0	0	0	
GHCND:USC00412096	CRESSON 3 NW TX US	320	32.53333	-97.61667	19820928	9999	9999	0	0	0	
GHCND:USC00412096	CRESSON 3 NW TX US	320	32.53333	-97.61667	19820929	9999	9999	0	0	0	
GHCND:USC00412096	CRESSON 3 NW TX US	320	32.53333	-97.61667	19820930	9999	9999	0	0	0	
GHCND:USC00412096	CRESSON 3 NW TX US	320	32.53333	-97.61667	19821001	9999	9999	0	0	0	
GHCND:USC00412096	CRESSON 3 NW TX US	320	32.53333	-97.61667	19821002	9999	9999	0	0	0	
GHCND:USC00412096	CRESSON 3 NW TX US	320	32.53333	-97.61667	19821003	9999	9999	0	0	0	
GHCND:USC00412096	CRESSON 3 NW TX US	320	32.53333	-97.61667	19821004	9999	9999	0	0	0	
GHCND:USC00412096	CRESSON 3 NW TX US	320	32.53333	-97.61667	19821005	9999	9999	0	0	0	
GHCND:USC00412096	CRESSON 3 NW TX US	320	32.53333	-97.61667	19821006	9999	9999	0	0	0	
GHCND:USC00412096	CRESSON 3 NW TX US	320	32.53333	-97.61667	19821007	9999	9999	5	0	0	
GHCND:USC00412096	CRESSON 3 NW TX US	320	32.53333	-97.61667	19821008	9999	9999	127	0	0	
GHCND:USC00412096	CRESSON 3 NW TX US	320	32.53333	-97.61667	19821009	9999	9999	0	0	0	
GHCND:USC00412096	CRESSON 3 NW TX US	320	32.53333	-97.61667	19821010	9999	9999	0	0	0	
GHCND:USC00412096	CRESSON 3 NW TX US	320	32.53333	-97.61667	19821011	9999	9999	0	0	0	
GHCND:USC00412096	CRESSON 3 NW TX US	320	32.53333	-97.61667	19821012	9999	9999	5	0	0	
GHCND:USC00412096	CRESSON 3 NW TX US	320	32.53333	-97.61667	19821013	9999	9999	152	0	0	
GHCND:USC00412096	CRESSON 3 NW TX US	320	32.53333	-97.61667	19821014	9999	9999	0	0	0	
GHCND:USC00412096	CRESSON 3 NW TX US	320	32.53333	-97.61667	19821015	9999	9999	0	0	0	
GHCND:USC00412096	CRESSON 3 NW TX US	320	32.53333	-97.61667	19821016	9999	9999	0	0	0	
GHCND:USC00412096	CRESSON 3 NW TX US	320	32.53333	-97.61667	19821017	9999	9999	0	0	0	
GHCND:USC00412096	CRESSON 3 NW TX US	320	32.53333	-97.61667	19821018	9999	9999	0	0	0	
GHCND:USC00412096	CRESSON 3 NW TX US	320	32.53333	-97.61667	19821019	9999	9999	0	0	0	
GHCND:USC00412096	CRESSON 3 NW TX US	320	32.53333	-97.61667	19821020	9999	9999	28	0	0	
GHCND:USC00412096	CRESSON 3 NW TX US	320	32.53333	-97.61667	19821021	9999	9999	25	0	0	
GHCND:USC00412096	CRESSON 3 NW TX US	320	32.53333	-97.61667	19821022	9999	9999	51	0	0	
GHCND:USC00412096	CRESSON 3 NW TX US	320	32.53333	-97.61667	19821023	9999	9999	0	0	0	
GHCND:USC00412096	CRESSON 3 NW TX US	320	32.53333	-97.61667	19821024	9999	9999	0	0	0	
GHCND:USC00412096	CRESSON 3 NW TX US	320	32.53333	-97.61667	19821025	9999	9999	0	0	0	
GHCND:USC00412096	CRESSON 3 NW TX US	320	32.53333	-97.61667	19821026	9999	9999	0	0	0	
GHCND:USC00412096	CRESSON 3 NW TX US	320	32.53333	-97.61667	19821027	9999	9999	0	0	0	
GHCND:USC00412096	CRESSON 3 NW TX US	320	32.53333	-97.61667	19821028	9999	9999	0	0	0	
GHCND:USC00412096	CRESSON 3 NW TX US	320	32.53333	-97.61667	19821029	9999	9999	0	0	0	
GHCND:USC00412096	CRESSON 3 NW TX US	320	32.53333	-97.61667	19821030	9999	9999	0	0	0	
GHCND:USC00412096	CRESSON 3 NW TX US	320	32.53333	-97.61667	19821031	9999	9999	0	0	0	
GHCND:USC00412096	CRESSON 3 NW TX US	320	32.53333	-97.61667	19821101	9999	9999	0	0	0	
GHCND:USC00412096	CRESSON 3 NW TX US	320	32.53333	-97.61667	19821102	9999	9999	3	0	0	
GHCND:USC00412096	CRESSON 3 NW TX US	320	32.53333	-97.61667	19821103	9999	9999	0	0	0	

STATION	STATION_NAME	ELEVATION	LATITUDE	LONGITUDE	DATE	DAPR	MDPR	PRCP	SNOW	SNWD	
GHCND:USC00412096	CRESSON 3 NW TX US	320	32.53333	-97.61667	19821104	9999	9999	0	0	0	
GHCND:USC00412096	CRESSON 3 NW TX US	320	32.53333	-97.61667	19821105	9999	9999	0	0	0	
GHCND:USC00412096	CRESSON 3 NW TX US	320	32.53333	-97.61667	19821106	9999	9999	0	0	0	
GHCND:USC00412096	CRESSON 3 NW TX US	320	32.53333	-97.61667	19821107	9999	9999	0	0	0	
GHCND:USC00412096	CRESSON 3 NW TX US	320	32.53333	-97.61667	19821108	9999	9999	0	0	0	
GHCND:USC00412096	CRESSON 3 NW TX US	320	32.53333	-97.61667	19821109	9999	9999	0	0	0	
GHCND:USC00412096	CRESSON 3 NW TX US	320	32.53333	-97.61667	19821110	9999	9999	0	0	0	
GHCND:USC00412096	CRESSON 3 NW TX US	320	32.53333	-97.61667	19821111	9999	9999	56	0	0	
GHCND:USC00412096	CRESSON 3 NW TX US	320	32.53333	-97.61667	19821112	9999	9999	0	0	0	
GHCND:USC00412096	CRESSON 3 NW TX US	320	32.53333	-97.61667	19821113	9999	9999	0	0	0	
GHCND:USC00412096	CRESSON 3 NW TX US	320	32.53333	-97.61667	19821114	9999	9999	0	0	0	
GHCND:USC00412096	CRESSON 3 NW TX US	320	32.53333	-97.61667	19821115	9999	9999	0	0	0	
GHCND:USC00412096	CRESSON 3 NW TX US	320	32.53333	-97.61667	19821116	9999	9999	0	0	0	
GHCND:USC00412096	CRESSON 3 NW TX US	320	32.53333	-97.61667	19821117	9999	9999	0	0	0	
GHCND:USC00412096	CRESSON 3 NW TX US	320	32.53333	-97.61667	19821118	9999	9999	0	0	0	
GHCND:USC00412096	CRESSON 3 NW TX US	320	32.53333	-97.61667	19821119	9999	9999	0	0	0	
GHCND:USC00412096	CRESSON 3 NW TX US	320	32.53333	-97.61667	19821120	9999	9999	0	0	0	
GHCND:USC00412096	CRESSON 3 NW TX US	320	32.53333	-97.61667	19821121	9999	9999	0	0	0	
GHCND:USC00412096	CRESSON 3 NW TX US	320	32.53333	-97.61667	19821123	9999	9999	0	0	9999	
GHCND:USC00412096	CRESSON 3 NW TX US	320	32.53333	-97.61667	19821124	9999	9999	0	0	9999	
GHCND:USC00412096	CRESSON 3 NW TX US	320	32.53333	-97.61667	19821125	9999	9999	0	0	9999	
GHCND:USC00412096	CRESSON 3 NW TX US	320	32.53333	-97.61667	19821126	9999	9999	284	0	9999	
GHCND:USC00412096	CRESSON 3 NW TX US	320	32.53333	-97.61667	19821127	9999	9999	386	0	9999	
GHCND:USC00412096	CRESSON 3 NW TX US	320	32.53333	-97.61667	19821128	9999	9999	0	0	9999	
GHCND:USC00412096	CRESSON 3 NW TX US	320	32.53333	-97.61667	19821129	9999	9999	0	0	9999	
GHCND:USC00412096	CRESSON 3 NW TX US	320	32.53333	-97.61667	19821130	9999	9999	0	0	9999	
GHCND:USC00412096	CRESSON 3 NW TX US	320	32.53333	-97.61667	19821201	9999	9999	0	0	0	
GHCND:USC00412096	CRESSON 3 NW TX US	320	32.53333	-97.61667	19821202	9999	9999	0	0	0	
GHCND:USC00412096	CRESSON 3 NW TX US	320	32.53333	-97.61667	19821203	9999	9999	15	0	0	
GHCND:USC00412096	CRESSON 3 NW TX US	320	32.53333	-97.61667	19821204	9999	9999	0	0	0	
GHCND:USC00412096	CRESSON 3 NW TX US	320	32.53333	-97.61667	19821205	9999	9999	0	0	0	
GHCND:USC00412096	CRESSON 3 NW TX US	320	32.53333	-97.61667	19821206	9999	9999	0	0	0	
GHCND:USC00412096	CRESSON 3 NW TX US	320	32.53333	-97.61667	19821207	9999	9999	0	0	0	
GHCND:USC00412096	CRESSON 3 NW TX US	320	32.53333	-97.61667	19821208	9999	9999	0	0	0	
GHCND:USC00412096	CRESSON 3 NW TX US	320	32.53333	-97.61667	19821209	9999	9999	0	0	0	
GHCND:USC00412096	CRESSON 3 NW TX US	320	32.53333	-97.61667	19821210	9999	9999	107	0	0	
GHCND:USC00412096	CRESSON 3 NW TX US	320	32.53333	-97.61667	19821211	9999	9999	142	0	0	
GHCND:USC00412096	CRESSON 3 NW TX US	320	32.53333	-97.61667	19821212	9999	9999	61	0	0	
GHCND:USC00412096	CRESSON 3 NW TX US	320	32.53333	-97.61667	19821213	9999	9999	0	0	0	
GHCND:USC00412096	CRESSON 3 NW TX US	320	32.53333	-97.61667	19821214	9999	9999	0	0	0	
GHCND:USC00412096	CRESSON 3 NW TX US	320	32.53333	-97.61667	19821215	9999	9999	0	0	0	



STATION	STATION_NAME	ELEVATION	LATITUDE	LONGITUDE	DATE	DAPR	MDPR	PRCP	SNOW	SNWD	
GHCND:USC00412096	CRESSON 3 NW TX US	320	32.53333	-97.61667	19821216	9999	9999	0	0	0	
GHCND:USC00412096	CRESSON 3 NW TX US	320	32.53333	-97.61667	19821217	9999	9999	0	0	0	
GHCND:USC00412096	CRESSON 3 NW TX US	320	32.53333	-97.61667	19821218	9999	9999	0	0	0	
GHCND:USC00412096	CRESSON 3 NW TX US	320	32.53333	-97.61667	19821219	9999	9999	0	0	0	
GHCND:USC00412096	CRESSON 3 NW TX US	320	32.53333	-97.61667	19821220	9999	9999	0	0	0	
GHCND:USC00412096	CRESSON 3 NW TX US	320	32.53333	-97.61667	19821221	9999	9999	0	0	0	
GHCND:USC00412096	CRESSON 3 NW TX US	320	32.53333	-97.61667	19821222	9999	9999	0	0	0	
GHCND:USC00412096	CRESSON 3 NW TX US	320	32.53333	-97.61667	19821223	9999	9999	0	0	0	
GHCND:USC00412096	CRESSON 3 NW TX US	320	32.53333	-97.61667	19821224	9999	9999	0	0	0	
GHCND:USC00412096	CRESSON 3 NW TX US	320	32.53333	-97.61667	19821225	9999	9999	0	0	0	
GHCND:USC00412096	CRESSON 3 NW TX US	320	32.53333	-97.61667	19821226	9999	9999	79	0	0	
GHCND:USC00412096	CRESSON 3 NW TX US	320	32.53333	-97.61667	19821227	9999	9999	168	0	0	
GHCND:USC00412096	CRESSON 3 NW TX US	320	32.53333	-97.61667	19821228	9999	9999	8	0	0	
GHCND:USC00412096	CRESSON 3 NW TX US	320	32.53333	-97.61667	19821229	9999	9999	0	0	0	
GHCND:USC00412096	CRESSON 3 NW TX US	320	32.53333	-97.61667	19821230	9999	9999	0	0	0	
GHCND:USC00412096	CRESSON 3 NW TX US	320	32.53333	-97.61667	19821231	9999	9999	0	0	0	
GHCND:USC00412096	CRESSON 3 NW TX US	320	32.53333	-97.61667	19830101	9999	9999	64	0	0	
GHCND:USC00412096	CRESSON 3 NW TX US	320	32.53333	-97.61667	19830102	9999	9999	33	0	0	
GHCND:USC00412096	CRESSON 3 NW TX US	320	32.53333	-97.61667	19830103	9999	9999	5	0	0	
GHCND:USC00412096	CRESSON 3 NW TX US	320	32.53333	-97.61667	19830104	9999	9999	0	0	0	
GHCND:USC00412096	CRESSON 3 NW TX US	320	32.53333	-97.61667	19830105	9999	9999	0	0	0	
GHCND:USC00412096	CRESSON 3 NW TX US	320	32.53333	-97.61667	19830106	9999	9999	0	0	0	
GHCND:USC00412096	CRESSON 3 NW TX US	320	32.53333	-97.61667	19830107	9999	9999	0	0	0	
GHCND:USC00412096	CRESSON 3 NW TX US	320	32.53333	-97.61667	19830108	9999	9999	0	0	0	
GHCND:USC00412096	CRESSON 3 NW TX US	320	32.53333	-97.61667	19830109	9999	9999	0	0	0	
GHCND:USC00412096	CRESSON 3 NW TX US	320	32.53333	-97.61667	19830110	9999	9999	0	0	0	
GHCND:USC00412096	CRESSON 3 NW TX US	320	32.53333	-97.61667	19830111	9999	9999	0	0	0	
GHCND:USC00412096	CRESSON 3 NW TX US	320	32.53333	-97.61667	19830112	9999	9999	0	0	0	
GHCND:USC00412096	CRESSON 3 NW TX US	320	32.53333	-97.61667	19830113	9999	9999	0	0	0	
GHCND:USC00412096	CRESSON 3 NW TX US	320	32.53333	-97.61667	19830114	9999	9999	0	0	0	
GHCND:USC00412096	CRESSON 3 NW TX US	320	32.53333	-97.61667	19830115	9999	9999	0	0	0	
GHCND:USC00412096	CRESSON 3 NW TX US	320	32.53333	-97.61667	19830116	9999	9999	0	0	0	
GHCND:USC00412096	CRESSON 3 NW TX US	320	32.53333	-97.61667	19830117	9999	9999	0	0	0	
GHCND:USC00412096	CRESSON 3 NW TX US	320	32.53333	-97.61667	19830118	9999	9999	10	0	0	
GHCND:USC00412096	CRESSON 3 NW TX US	320	32.53333	-97.61667	19830119	9999	9999	69	0	0	
GHCND:USC00412096	CRESSON 3 NW TX US	320	32.53333	-97.61667	19830120	9999	9999	0	0	0	
GHCND:USC00412096	CRESSON 3 NW TX US	320	32.53333	-97.61667	19830121	9999	9999	0	0	0	
GHCND:USC00412096	CRESSON 3 NW TX US	320	32.53333	-97.61667	19830122	9999	9999	20	0	0	
GHCND:USC00412096	CRESSON 3 NW TX US	320	32.53333	-97.61667	19830123	9999	9999	0	0	0	
GHCND:USC00412096	CRESSON 3 NW TX US	320	32.53333	-97.61667	19830124	9999	9999	0	0	0	
GHCND:USC00412096	CRESSON 3 NW TX US	320	32.53333	-97.61667	19830125	9999	9999	0	0	0	

STATION	STATION_NAME	ELEVATION	LATITUDE	LONGITUDE	DATE	DAPR	MDPR	PRCP	SNOW	SNWD	
GHCND:USC00412096	CRESSON 3 NW TX US	320	32.53333	-97.61667	19830126	9999	9999	0	0	0	
GHCND:USC00412096	CRESSON 3 NW TX US	320	32.53333	-97.61667	19830127	9999	9999	0	0	0	
GHCND:USC00412096	CRESSON 3 NW TX US	320	32.53333	-97.61667	19830128	9999	9999	0	0	0	
GHCND:USC00412096	CRESSON 3 NW TX US	320	32.53333	-97.61667	19830129	9999	9999	0	0	0	
GHCND:USC00412096	CRESSON 3 NW TX US	320	32.53333	-97.61667	19830130	9999	9999	0	0	0	
GHCND:USC00412096	CRESSON 3 NW TX US	320	32.53333	-97.61667	19830131	9999	9999	5	0	0	
GHCND:USC00412096	CRESSON 3 NW TX US	320	32.53333	-97.61667	19830201	9999	9999	150	0	0	
GHCND:USC00412096	CRESSON 3 NW TX US	320	32.53333	-97.61667	19830202	9999	9999	0	0	0	
GHCND:USC00412096	CRESSON 3 NW TX US	320	32.53333	-97.61667	19830203	9999	9999	0	0	0	
GHCND:USC00412096	CRESSON 3 NW TX US	320	32.53333	-97.61667	19830204	9999	9999	0	0	0	
GHCND:USC00412096	CRESSON 3 NW TX US	320	32.53333	-97.61667	19830205	9999	9999	94	0	0	
GHCND:USC00412096	CRESSON 3 NW TX US	320	32.53333	-97.61667	19830206	9999	9999	0	0	0	
GHCND:USC00412096	CRESSON 3 NW TX US	320	32.53333	-97.61667	19830207	9999	9999	0	0	0	
GHCND:USC00412096	CRESSON 3 NW TX US	320	32.53333	-97.61667	19830208	9999	9999	0	0	0	
GHCND:USC00412096	CRESSON 3 NW TX US	320	32.53333	-97.61667	19830209	9999	9999	0	0	0	
GHCND:USC00412096	CRESSON 3 NW TX US	320	32.53333	-97.61667	19830210	9999	9999	0	0	0	
GHCND:USC00412096	CRESSON 3 NW TX US	320	32.53333	-97.61667	19830211	9999	9999	0	0	0	
GHCND:USC00412096	CRESSON 3 NW TX US	320	32.53333	-97.61667	19830212	9999	9999	0	0	0	
GHCND:USC00412096	CRESSON 3 NW TX US	320	32.53333	-97.61667	19830213	9999	9999	0	0	0	
GHCND:USC00412096	CRESSON 3 NW TX US	320	32.53333	-97.61667	19830214	9999	9999	0	0	0	
GHCND:USC00412096	CRESSON 3 NW TX US	320	32.53333	-97.61667	19830215	9999	9999	0	0	0	
GHCND:USC00412096	CRESSON 3 NW TX US	320	32.53333	-97.61667	19830216	9999	9999	0	0	0	
GHCND:USC00412096	CRESSON 3 NW TX US	320	32.53333	-97.61667	19830217	9999	9999	0	0	0	
GHCND:USC00412096	CRESSON 3 NW TX US	320	32.53333	-97.61667	19830218	9999	9999	25	0	0	
GHCND:USC00412096	CRESSON 3 NW TX US	320	32.53333	-97.61667	19830219	9999	9999	0	0	0	
GHCND:USC00412096	CRESSON 3 NW TX US	320	32.53333	-97.61667	19830220	9999	9999	0	0	0	
GHCND:USC00412096	CRESSON 3 NW TX US	320	32.53333	-97.61667	19830221	9999	9999	0	0	0	
GHCND:USC00412096	CRESSON 3 NW TX US	320	32.53333	-97.61667	19830222	9999	9999	18	0	0	
GHCND:USC00412096	CRESSON 3 NW TX US	320	32.53333	-97.61667	19830223	9999	9999	0	0	0	
GHCND:USC00412096	CRESSON 3 NW TX US	320	32.53333	-97.61667	19830224	9999	9999	0	0	0	
GHCND:USC00412096	CRESSON 3 NW TX US	320	32.53333	-97.61667	19830225	9999	9999	0	0	0	
GHCND:USC00412096	CRESSON 3 NW TX US	320	32.53333	-97.61667	19830226	9999	9999	0	0	0	
GHCND:USC00412096	CRESSON 3 NW TX US	320	32.53333	-97.61667	19830227	9999	9999	0	0	0	
GHCND:USC00412096	CRESSON 3 NW TX US	320	32.53333	-97.61667	19830228	9999	9999	0	0	0	
GHCND:USC00412096	CRESSON 3 NW TX US	320	32.53333	-97.61667	19830301	9999	9999	0	0	0	
GHCND:USC00412096	CRESSON 3 NW TX US	320	32.53333	-97.61667	19830302	9999	9999	76	0	0	
GHCND:USC00412096	CRESSON 3 NW TX US	320	32.53333	-97.61667	19830303	9999	9999	89	0	0	
GHCND:USC00412096	CRESSON 3 NW TX US	320	32.53333	-97.61667	19830304	9999	9999	112	0	0	
GHCND:USC00412096	CRESSON 3 NW TX US	320	32.53333	-97.61667	19830305	9999	9999	0	0	0	
GHCND:USC00412096	CRESSON 3 NW TX US	320	32.53333	-97.61667	19830306	9999	9999	0	0	0	
GHCND:USC00412096	CRESSON 3 NW TX US	320	32.53333	-97.61667	19830307	9999	9999	0	0	0	



STATION	STATION_NAME	ELEVATION	LATITUDE	LONGITUDE	DATE	DAPR	MDPR	PRCP	SNOW	SNWD
GHCND:USC00412096	CRESSON 3 NW TX US	320	32.53333	-97.61667	19830418	9999	9999	0	0	0
GHCND:USC00412096	CRESSON 3 NW TX US	320	32.53333	-97.61667	19830419	9999	9999	0	0	0
GHCND:USC00412096	CRESSON 3 NW TX US	320	32.53333	-97.61667	19830420	9999	9999	0	0	0
GHCND:USC00412096	CRESSON 3 NW TX US	320	32.53333	-97.61667	19830421	9999	9999	15	0	0
GHCND:USC00412096	CRESSON 3 NW TX US	320	32.53333	-97.61667	19830422	9999	9999	0	0	0
GHCND:USC00412096	CRESSON 3 NW TX US	320	32.53333	-97.61667	19830423	9999	9999	157	0	0
GHCND:USC00412096	CRESSON 3 NW TX US	320	32.53333	-97.61667	19830424	9999	9999	0	0	0
GHCND:USC00412096	CRESSON 3 NW TX US	320	32.53333	-97.61667	19830425	9999	9999	0	0	0
GHCND:USC00412096	CRESSON 3 NW TX US	320	32.53333	-97.61667	19830426	9999	9999	0	0	0
GHCND:USC00412096	CRESSON 3 NW TX US	320	32.53333	-97.61667	19830427	9999	9999	0	0	0
GHCND:USC00412096	CRESSON 3 NW TX US	320	32.53333	-97.61667	19830428	9999	9999	0	0	0
GHCND:USC00412096	CRESSON 3 NW TX US	320	32.53333	-97.61667	19830429	9999	9999	0	0	0
GHCND:USC00412096	CRESSON 3 NW TX US	320	32.53333	-97.61667	19830430	9999	9999	8	0	0
GHCND:USC00412096	CRESSON 3 NW TX US	320	32.53333	-97.61667	19830501	9999	9999	0	0	0
GHCND:USC00412096	CRESSON 3 NW TX US	320	32.53333	-97.61667	19830502	9999	9999	0	0	0
GHCND:USC00412096	CRESSON 3 NW TX US	320	32.53333	-97.61667	19830503	9999	9999	89	0	0
GHCND:USC00412096	CRESSON 3 NW TX US	320	32.53333	-97.61667	19830504	9999	9999	0	0	0
GHCND:USC00412096	CRESSON 3 NW TX US	320	32.53333	-97.61667	19830505	9999	9999	0	0	0
GHCND:USC00412096	CRESSON 3 NW TX US	320	32.53333	-97.61667	19830506	9999	9999	0	0	0
GHCND:USC00412096	CRESSON 3 NW TX US	320	32.53333	-97.61667	19830507	9999	9999	0	0	0
GHCND:USC00412096	CRESSON 3 NW TX US	320	32.53333	-97.61667	19830508	9999	9999	0	0	0
GHCND:USC00412096	CRESSON 3 NW TX US	320	32.53333	-97.61667	19830509	9999	9999	0	0	0
GHCND:USC00412096	CRESSON 3 NW TX US	320	32.53333	-97.61667	19830510	9999	9999	51	0	0
GHCND:USC00412096	CRESSON 3 NW TX US	320	32.53333	-97.61667	19830511	9999	9999	203	0	0
GHCND:USC00412096	CRESSON 3 NW TX US	320	32.53333	-97.61667	19830512	9999	9999	5	0	0
GHCND:USC00412096	CRESSON 3 NW TX US	320	32.53333	-97.61667	19830513	9999	9999	0	0	0
GHCND:USC00412096	CRESSON 3 NW TX US	320	32.53333	-97.61667	19830514	9999	9999	0	0	0
GHCND:USC00412096	CRESSON 3 NW TX US	320	32.53333	-97.61667	19830515	9999	9999	25	0	0
GHCND:USC00412096	CRESSON 3 NW TX US	320	32.53333	-97.61667	19830516	9999	9999	0	0	0
GHCND:USC00412096	CRESSON 3 NW TX US	320	32.53333	-97.61667	19830517	9999	9999	0	0	0
GHCND:USC00412096	CRESSON 3 NW TX US	320	32.53333	-97.61667	19830518	9999	9999	76	0	0
GHCND:USC00412096	CRESSON 3 NW TX US	320	32.53333	-97.61667	19830519	9999	9999	0	0	0
GHCND:USC00412096	CRESSON 3 NW TX US	320	32.53333	-97.61667	19830520	9999	9999	97	0	0
GHCND:USC00412096	CRESSON 3 NW TX US	320	32.53333	-97.61667	19830521	9999	9999	226	0	0
GHCND:USC00412096	CRESSON 3 NW TX US	320	32.53333	-97.61667	19830522	9999	9999	25	0	0
GHCND:USC00412096	CRESSON 3 NW TX US	320	32.53333	-97.61667	19830523	9999	9999	427	0	0
GHCND:USC00412096	CRESSON 3 NW TX US	320	32.53333	-97.61667	19830524	9999	9999	0	0	0
GHCND:USC00412096	CRESSON 3 NW TX US	320	32.53333	-97.61667	19830525	9999	9999	0	0	0
GHCND:USC00412096	CRESSON 3 NW TX US	320	32.53333	-97.61667	19830526	9999	9999	0	0	0
GHCND:USC00412096	CRESSON 3 NW TX US	320	32.53333	-97.61667	19830527	9999	9999	0	0	0
GHCND:USC00412096	CRESSON 3 NW TX US	320	32.53333	-97.61667	19830528	9999	9999	0	0	0

STATION	STATION_NAME	ELEVATION	LATITUDE	LONGITUDE	DATE	DAPR	MDPR	PRCP	SNOW	SNWD	
GHCND:USC00412096	CRESSON 3 NW TX US	320	32.53333	-97.61667	19830529	9999	9999	0	0	0	
GHCND:USC00412096	CRESSON 3 NW TX US	320	32.53333	-97.61667	19830530	9999	9999	0	0	0	
GHCND:USC00412096	CRESSON 3 NW TX US	320	32.53333	-97.61667	19830531	9999	9999	211	0	0	
GHCND:USC00412096	CRESSON 3 NW TX US	320	32.53333	-97.61667	19830601	9999	9999	0	0	0	
GHCND:USC00412096	CRESSON 3 NW TX US	320	32.53333	-97.61667	19830602	9999	9999	0	0	0	
GHCND:USC00412096	CRESSON 3 NW TX US	320	32.53333	-97.61667	19830603	9999	9999	0	0	0	
GHCND:USC00412096	CRESSON 3 NW TX US	320	32.53333	-97.61667	19830604	9999	9999	191	0	0	
GHCND:USC00412096	CRESSON 3 NW TX US	320	32.53333	-97.61667	19830605	9999	9999	0	0	0	
GHCND:USC00412096	CRESSON 3 NW TX US	320	32.53333	-97.61667	19830606	9999	9999	46	0	0	
GHCND:USC00412096	CRESSON 3 NW TX US	320	32.53333	-97.61667	19830607	9999	9999	0	0	0	
GHCND:USC00412096	CRESSON 3 NW TX US	320	32.53333	-97.61667	19830608	9999	9999	0	0	0	
GHCND:USC00412096	CRESSON 3 NW TX US	320	32.53333	-97.61667	19830609	9999	9999	0	0	0	
GHCND:USC00412096	CRESSON 3 NW TX US	320	32.53333	-97.61667	19830610	9999	9999	0	0	0	
GHCND:USC00412096	CRESSON 3 NW TX US	320	32.53333	-97.61667	19830611	9999	9999	0	0	0	
GHCND:USC00412096	CRESSON 3 NW TX US	320	32.53333	-97.61667	19830612	9999	9999	0	0	0	
GHCND:USC00412096	CRESSON 3 NW TX US	320	32.53333	-97.61667	19830613	9999	9999	0	0	0	
GHCND:USC00412096	CRESSON 3 NW TX US	320	32.53333	-97.61667	19830614	9999	9999	46	0	0	
GHCND:USC00412096	CRESSON 3 NW TX US	320	32.53333	-97.61667	19830615	9999	9999	0	0	0	
GHCND:USC00412096	CRESSON 3 NW TX US	320	32.53333	-97.61667	19830616	9999	9999	0	0	0	
GHCND:USC00412096	CRESSON 3 NW TX US	320	32.53333	-97.61667	19830617	9999	9999	0	0	0	
GHCND:USC00412096	CRESSON 3 NW TX US	320	32.53333	-97.61667	19830618	9999	9999	0	0	0	
GHCND:USC00412096	CRESSON 3 NW TX US	320	32.53333	-97.61667	19830619	9999	9999	0	0	0	
GHCND:USC00412096	CRESSON 3 NW TX US	320	32.53333	-97.61667	19830620	9999	9999	0	0	0	
GHCND:USC00412096	CRESSON 3 NW TX US	320	32.53333	-97.61667	19830621	9999	9999	0	0	0	
GHCND:USC00412096	CRESSON 3 NW TX US	320	32.53333	-97.61667	19830622	9999	9999	0	9999	9999	
GHCND:USC00412096	CRESSON 3 NW TX US	320	32.53333	-97.61667	19830623	9999	9999	0	0	9999	
GHCND:USC00412096	CRESSON 3 NW TX US	320	32.53333	-97.61667	19830624	9999	9999	5	0	9999	
GHCND:USC00412096	CRESSON 3 NW TX US	320	32.53333	-97.61667	19830625	9999	9999	0	0	9999	
GHCND:USC00412096	CRESSON 3 NW TX US	320	32.53333	-97.61667	19830626	9999	9999	348	0	9999	
GHCND:USC00412096	CRESSON 3 NW TX US	320	32.53333	-97.61667	19830627	9999	9999	251	0	9999	
GHCND:USC00412096	CRESSON 3 NW TX US	320	32.53333	-97.61667	19830628	9999	9999	127	0	9999	
GHCND:USC00412096	CRESSON 3 NW TX US	320	32.53333	-97.61667	19830629	9999	9999	0	0	9999	
GHCND:USC00412096	CRESSON 3 NW TX US	320	32.53333	-97.61667	19830630	9999	9999	0	0	9999	
GHCND:USC00412096	CRESSON 3 NW TX US	320	32.53333	-97.61667	19830701	9999	9999	0	0	0	
GHCND:USC00412096	CRESSON 3 NW TX US	320	32.53333	-97.61667	19830702	9999	9999	0	0	0	
GHCND:USC00412096	CRESSON 3 NW TX US	320	32.53333	-97.61667	19830703	9999	9999	0	0	0	
GHCND:USC00412096	CRESSON 3 NW TX US	320	32.53333	-97.61667	19830704	9999	9999	0	0	0	
GHCND:USC00412096	CRESSON 3 NW TX US	320	32.53333	-97.61667	19830705	9999	9999	0	0	0	
GHCND:USC00412096	CRESSON 3 NW TX US	320	32.53333	-97.61667	19830706	9999	9999	0	0	0	
GHCND:USC00412096	CRESSON 3 NW TX US	320	32.53333	-97.61667	19830707	9999	9999	0	0	0	
GHCND:USC00412096	CRESSON 3 NW TX US	320	32.53333	-97.61667	19830708	9999	9999	0	0	0	





STATION	STATION_NAME	ELEVATION	LATITUDE	LONGITUDE	DATE	DAPR	MDPR	PRCP	SNOW	SNWD	
GHCND:USC00412096	CRESSON 3 NW TX US	320	32.53333	-97.61667	19830930	9999	9999	0	0	0	
GHCND:USC00412096	CRESSON 3 NW TX US	320	32.53333	-97.61667	19831001	9999	9999	0	0	0	
GHCND:USC00412096	CRESSON 3 NW TX US	320	32.53333	-97.61667	19831002	9999	9999	0	0	0	
GHCND:USC00412096	CRESSON 3 NW TX US	320	32.53333	-97.61667	19831003	9999	9999	0	0	0	
GHCND:USC00412096	CRESSON 3 NW TX US	320	32.53333	-97.61667	19831004	9999	9999	0	0	0	
GHCND:USC00412096	CRESSON 3 NW TX US	320	32.53333	-97.61667	19831005	9999	9999	0	0	0	
GHCND:USC00412096	CRESSON 3 NW TX US	320	32.53333	-97.61667	19831006	9999	9999	0	0	0	
GHCND:USC00412096	CRESSON 3 NW TX US	320	32.53333	-97.61667	19831007	9999	9999	0	0	0	
GHCND:USC00412096	CRESSON 3 NW TX US	320	32.53333	-97.61667	19831008	9999	9999	310	0	0	
GHCND:USC00412096	CRESSON 3 NW TX US	320	32.53333	-97.61667	19831009	9999	9999	13	0	0	
GHCND:USC00412096	CRESSON 3 NW TX US	320	32.53333	-97.61667	19831010	9999	9999	38	0	0	
GHCND:USC00412096	CRESSON 3 NW TX US	320	32.53333	-97.61667	19831011	9999	9999	0	0	0	
GHCND:USC00412096	CRESSON 3 NW TX US	320	32.53333	-97.61667	19831012	9999	9999	15	0	0	
GHCND:USC00412096	CRESSON 3 NW TX US	320	32.53333	-97.61667	19831013	9999	9999	0	0	0	
GHCND:USC00412096	CRESSON 3 NW TX US	320	32.53333	-97.61667	19831014	9999	9999	0	0	0	
GHCND:USC00412096	CRESSON 3 NW TX US	320	32.53333	-97.61667	19831015	9999	9999	0	0	0	
GHCND:USC00412096	CRESSON 3 NW TX US	320	32.53333	-97.61667	19831016	9999	9999	0	0	0	
GHCND:USC00412096	CRESSON 3 NW TX US	320	32.53333	-97.61667	19831017	9999	9999	0	0	0	
GHCND:USC00412096	CRESSON 3 NW TX US	320	32.53333	-97.61667	19831018	9999	9999	0	0	0	
GHCND:USC00412096	CRESSON 3 NW TX US	320	32.53333	-97.61667	19831019	9999	9999	23	0	0	
GHCND:USC00412096	CRESSON 3 NW TX US	320	32.53333	-97.61667	19831020	9999	9999	0	0	0	
GHCND:USC00412096	CRESSON 3 NW TX US	320	32.53333	-97.61667	19831021	9999	9999	0	0	0	
GHCND:USC00412096	CRESSON 3 NW TX US	320	32.53333	-97.61667	19831022	9999	9999	0	0	0	
GHCND:USC00412096	CRESSON 3 NW TX US	320	32.53333	-97.61667	19831023	9999	9999	0	0	0	
GHCND:USC00412096	CRESSON 3 NW TX US	320	32.53333	-97.61667	19831024	9999	9999	0	0	0	
GHCND:USC00412096	CRESSON 3 NW TX US	320	32.53333	-97.61667	19831025	9999	9999	0	0	0	
GHCND:USC00412096	CRESSON 3 NW TX US	320	32.53333	-97.61667	19831026	9999	9999	0	0	0	
GHCND:USC00412096	CRESSON 3 NW TX US	320	32.53333	-97.61667	19831027	9999	9999	0	0	0	
GHCND:USC00412096	CRESSON 3 NW TX US	320	32.53333	-97.61667	19831028	9999	9999	0	0	0	
GHCND:USC00412096	CRESSON 3 NW TX US	320	32.53333	-97.61667	19831029	9999	9999	0	0	0	
GHCND:USC00412096	CRESSON 3 NW TX US	320	32.53333	-97.61667	19831030	9999	9999	0	0	0	
GHCND:USC00412096	CRESSON 3 NW TX US	320	32.53333	-97.61667	19831031	9999	9999	0	0	0	
GHCND:USC00412096	CRESSON 3 NW TX US	320	32.53333	-97.61667	19831101	9999	9999	0	0	0	
GHCND:USC00412096	CRESSON 3 NW TX US	320	32.53333	-97.61667	19831102	9999	9999	0	0	0	
GHCND:USC00412096	CRESSON 3 NW TX US	320	32.53333	-97.61667	19831103	9999	9999	0	0	0	
GHCND:USC00412096	CRESSON 3 NW TX US	320	32.53333	-97.61667	19831104	9999	9999	0	0	0	
GHCND:USC00412096	CRESSON 3 NW TX US	320	32.53333	-97.61667	19831105	9999	9999	221	0	0	
GHCND:USC00412096	CRESSON 3 NW TX US	320	32.53333	-97.61667	19831106	9999	9999	38	0	0	
GHCND:USC00412096	CRESSON 3 NW TX US	320	32.53333	-97.61667	19831107	9999	9999	5	0	0	
GHCND:USC00412096	CRESSON 3 NW TX US	320	32.53333	-97.61667	19831108	9999	9999	0	0	0	
GHCND:USC00412096	CRESSON 3 NW TX US	320	32.53333	-97.61667	19831109	9999	9999	0	0	0	









STATION	STATION_NAME	ELEVATION	LATITUDE	LONGITUDE	DATE	DAPR	MDPR	PRCP	SNOW	SNWD
GHCND:USC00412096	CRESSON 3 NW TX US	320	32.53333	-97.61667	19840312	9999	9999	508	0	9999
GHCND:USC00412096	CRESSON 3 NW TX US	320	32.53333	-97.61667	19840313	9999	9999	0	0	9999
GHCND:USC00412096	CRESSON 3 NW TX US	320	32.53333	-97.61667	19840314	9999	9999	0	0	9999
GHCND:USC00412096	CRESSON 3 NW TX US	320	32.53333	-97.61667	19840315	9999	9999	0	0	9999
GHCND:USC00412096	CRESSON 3 NW TX US	320	32.53333	-97.61667	19840316	9999	9999	0	0	9999
GHCND:USC00412096	CRESSON 3 NW TX US	320	32.53333	-97.61667	19840317	9999	9999	0	0	9999
GHCND:USC00412096	CRESSON 3 NW TX US	320	32.53333	-97.61667	19840318	9999	9999	0	0	9999
GHCND:USC00412096	CRESSON 3 NW TX US	320	32.53333	-97.61667	19840319	9999	9999	20	0	9999
GHCND:USC00412096	CRESSON 3 NW TX US	320	32.53333	-97.61667	19840320	9999	9999	0	0	9999
GHCND:USC00412096	CRESSON 3 NW TX US	320	32.53333	-97.61667	19840321	9999	9999	0	0	9999
GHCND:USC00412096	CRESSON 3 NW TX US	320	32.53333	-97.61667	19840322	9999	9999	0	0	9999
GHCND:USC00412096	CRESSON 3 NW TX US	320	32.53333	-97.61667	19840323	9999	9999	610	0	9999
GHCND:USC00412096	CRESSON 3 NW TX US	320	32.53333	-97.61667	19840324	9999	9999	30	0	9999
GHCND:USC00412096	CRESSON 3 NW TX US	320	32.53333	-97.61667	19840325	9999	9999	0	0	9999
GHCND:USC00412096	CRESSON 3 NW TX US	320	32.53333	-97.61667	19840326	9999	9999	0	0	9999
GHCND:USC00412096	CRESSON 3 NW TX US	320	32.53333	-97.61667	19840327	9999	9999	10	0	9999
GHCND:USC00412096	CRESSON 3 NW TX US	320	32.53333	-97.61667	19840328	9999	9999	0	0	9999
GHCND:USC00412096	CRESSON 3 NW TX US	320	32.53333	-97.61667	19840329	9999	9999	0	0	9999
GHCND:USC00412096	CRESSON 3 NW TX US	320	32.53333	-97.61667	19840330	9999	9999	0	0	9999
GHCND:USC00412096	CRESSON 3 NW TX US	320	32.53333	-97.61667	19840331	9999	9999	5	0	9999
GHCND:USC00412096	CRESSON 3 NW TX US	320	32.53333	-97.61667	19840401	9999	9999	23	0	9999
GHCND:USC00412096	CRESSON 3 NW TX US	320	32.53333	-97.61667	19840402	9999	9999	0	0	9999
GHCND:USC00412096	CRESSON 3 NW TX US	320	32.53333	-97.61667	19840403	9999	9999	127	0	9999
GHCND:USC00412096	CRESSON 3 NW TX US	320	32.53333	-97.61667	19840404	9999	9999	0	0	9999
GHCND:USC00412096	CRESSON 3 NW TX US	320	32.53333	-97.61667	19840405	9999	9999	0	0	9999
GHCND:USC00412096	CRESSON 3 NW TX US	320	32.53333	-97.61667	19840406	9999	9999	0	0	9999
GHCND:USC00412096	CRESSON 3 NW TX US	320	32.53333	-97.61667	19840407	9999	9999	0	0	9999
GHCND:USC00412096	CRESSON 3 NW TX US	320	32.53333	-97.61667	19840408	9999	9999	185	0	9999
GHCND:USC00412096	CRESSON 3 NW TX US	320	32.53333	-97.61667	19840409	9999	9999	0	0	9999
GHCND:USC00412096	CRESSON 3 NW TX US	320	32.53333	-97.61667	19840410	9999	9999	0	0	9999
GHCND:USC00412096	CRESSON 3 NW TX US	320	32.53333	-97.61667	19840411	9999	9999	0	0	9999
GHCND:USC00412096	CRESSON 3 NW TX US	320	32.53333	-97.61667	19840412	9999	9999	0	0	9999
GHCND:USC00412096	CRESSON 3 NW TX US	320	32.53333	-97.61667	19840413	9999	9999	0	0	9999
GHCND:USC00412096	CRESSON 3 NW TX US	320	32.53333	-97.61667	19840414	9999	9999	0	0	9999
GHCND:USC00412096	CRESSON 3 NW TX US	320	32.53333	-97.61667	19840415	9999	9999	0	0	9999
GHCND:USC00412096	CRESSON 3 NW TX US	320	32.53333	-97.61667	19840416	9999	9999	0	0	9999
GHCND:USC00412096	CRESSON 3 NW TX US	320	32.53333	-97.61667	19840417	9999	9999	0	0	9999
GHCND:USC00412096	CRESSON 3 NW TX US	320	32.53333	-97.61667	19840418	9999	9999	0	0	9999
GHCND:USC00412096	CRESSON 3 NW TX US	320	32.53333	-97.61667	19840419	9999	9999	0	0	9999
GHCND:USC00412096	CRESSON 3 NW TX US	320	32.53333	-97.61667	19840420	9999	9999	0	0	9999
GHCND:USC00412096	CRESSON 3 NW TX US	320	32.53333	-97.61667	19840421	9999	9999	0	0	9999







STATION	STATION_NAME	ELEVATION	LATITUDE	LONGITUDE	DATE	DAPR	MDPR	PRCP	SNOW	SNWD	
GHCND:USC00412096	CRESSON 3 NW TX US	320	32.53333	-97.61667	19840823	9999	9999	0	0	0	
GHCND:USC00412096	CRESSON 3 NW TX US	320	32.53333	-97.61667	19840824	9999	9999	0	0	0	
GHCND:USC00412096	CRESSON 3 NW TX US	320	32.53333	-97.61667	19840825	9999	9999	0	0	0	
GHCND:USC00412096	CRESSON 3 NW TX US	320	32.53333	-97.61667	19840826	9999	9999	0	0	0	
GHCND:USC00412096	CRESSON 3 NW TX US	320	32.53333	-97.61667	19840827	9999	9999	0	0	0	
GHCND:USC00412096	CRESSON 3 NW TX US	320	32.53333	-97.61667	19840828	9999	9999	0	0	0	
GHCND:USC00412096	CRESSON 3 NW TX US	320	32.53333	-97.61667	19840829	9999	9999	0	0	0	
GHCND:USC00412096	CRESSON 3 NW TX US	320	32.53333	-97.61667	19840830	9999	9999	0	0	0	
GHCND:USC00412096	CRESSON 3 NW TX US	320	32.53333	-97.61667	19840831	9999	9999	0	0	0	
GHCND:USC00412096	CRESSON 3 NW TX US	320	32.53333	-97.61667	19840901	9999	9999	0	0	0	
GHCND:USC00412096	CRESSON 3 NW TX US	320	32.53333	-97.61667	19840902	9999	9999	0	0	0	
GHCND:USC00412096	CRESSON 3 NW TX US	320	32.53333	-97.61667	19840903	9999	9999	163	0	0	
GHCND:USC00412096	CRESSON 3 NW TX US	320	32.53333	-97.61667	19840904	9999	9999	0	0	0	
GHCND:USC00412096	CRESSON 3 NW TX US	320	32.53333	-97.61667	19840905	9999	9999	0	0	0	
GHCND:USC00412096	CRESSON 3 NW TX US	320	32.53333	-97.61667	19840906	9999	9999	0	0	0	
GHCND:USC00412096	CRESSON 3 NW TX US	320	32.53333	-97.61667	19840907	9999	9999	0	0	0	
GHCND:USC00412096	CRESSON 3 NW TX US	320	32.53333	-97.61667	19840908	9999	9999	0	0	0	
GHCND:USC00412096	CRESSON 3 NW TX US	320	32.53333	-97.61667	19840909	9999	9999	0	0	0	
GHCND:USC00412096	CRESSON 3 NW TX US	320	32.53333	-97.61667	19840910	9999	9999	0	0	0	
GHCND:USC00412096	CRESSON 3 NW TX US	320	32.53333	-97.61667	19840911	9999	9999	0	0	0	
GHCND:USC00412096	CRESSON 3 NW TX US	320	32.53333	-97.61667	19840912	9999	9999	0	0	0	
GHCND:USC00412096	CRESSON 3 NW TX US	320	32.53333	-97.61667	19840913	9999	9999	0	0	0	
GHCND:USC00412096	CRESSON 3 NW TX US	320	32.53333	-97.61667	19840914	9999	9999	0	0	0	
GHCND:USC00412096	CRESSON 3 NW TX US	320	32.53333	-97.61667	19840915	9999	9999	0	0	0	
GHCND:USC00412096	CRESSON 3 NW TX US	320	32.53333	-97.61667	19840916	9999	9999	0	0	0	
GHCND:USC00412096	CRESSON 3 NW TX US	320	32.53333	-97.61667	19840917	9999	9999	0	0	0	
GHCND:USC00412096	CRESSON 3 NW TX US	320	32.53333	-97.61667	19840918	9999	9999	0	0	0	
GHCND:USC00412096	CRESSON 3 NW TX US	320	32.53333	-97.61667	19840919	9999	9999	0	0	0	
GHCND:USC00412096	CRESSON 3 NW TX US	320	32.53333	-97.61667	19840920	9999	9999	0	0	0	
GHCND:USC00412096	CRESSON 3 NW TX US	320	32.53333	-97.61667	19840921	9999	9999	13	0	0	
GHCND:USC00412096	CRESSON 3 NW TX US	320	32.53333	-97.61667	19840922	9999	9999	8	0	0	
GHCND:USC00412096	CRESSON 3 NW TX US	320	32.53333	-97.61667	19840923	9999	9999	0	0	0	
GHCND:USC00412096	CRESSON 3 NW TX US	320	32.53333	-97.61667	19840924	9999	9999	0	0	0	
GHCND:USC00412096	CRESSON 3 NW TX US	320	32.53333	-97.61667	19840925	9999	9999	0	0	0	
GHCND:USC00412096	CRESSON 3 NW TX US	320	32.53333	-97.61667	19840926	9999	9999	28	0	0	
GHCND:USC00412096	CRESSON 3 NW TX US	320	32.53333	-97.61667	19840927	9999	9999	0	0	0	
GHCND:USC00412096	CRESSON 3 NW TX US	320	32.53333	-97.61667	19840928	9999	9999	76	0	0	
GHCND:USC00412096	CRESSON 3 NW TX US	320	32.53333	-97.61667	19840929	9999	9999	20	0	0	
GHCND:USC00412096	CRESSON 3 NW TX US	320	32.53333	-97.61667	19840930	9999	9999	0	0	0	
GHCND:USC00412096	CRESSON 3 NW TX US	320	32.53333	-97.61667	19841001	9999	9999	0	0	0	
GHCND:USC00412096	CRESSON 3 NW TX US	320	32.53333	-97.61667	19841002	9999	9999	0	0	0	



STATION	STATION_NAME	ELEVATION	LATITUDE	LONGITUDE	DATE	DAPR	MDPR	PRCP	SNOW	SNWD
GHCND:USC00412096	CRESSON 3 NW TX US	320	32.53333	-97.61667	19841003	9999	9999	0	0	0
GHCND:USC00412096	CRESSON 3 NW TX US	320	32.53333	-97.61667	19841004	9999	9999	30	0	0
GHCND:USC00412096	CRESSON 3 NW TX US	320	32.53333	-97.61667	19841005	9999	9999	0	0	0
GHCND:USC00412096	CRESSON 3 NW TX US	320	32.53333	-97.61667	19841006	9999	9999	0	0	0
GHCND:USC00412096	CRESSON 3 NW TX US	320	32.53333	-97.61667	19841007	9999	9999	127	0	0
GHCND:USC00412096	CRESSON 3 NW TX US	320	32.53333	-97.61667	19841008	9999	9999	0	0	0
GHCND:USC00412096	CRESSON 3 NW TX US	320	32.53333	-97.61667	19841009	9999	9999	0	0	0
GHCND:USC00412096	CRESSON 3 NW TX US	320	32.53333	-97.61667	19841010	9999	9999	0	0	0
GHCND:USC00412096	CRESSON 3 NW TX US	320	32.53333	-97.61667	19841011	9999	9999	0	0	0
GHCND:USC00412096	CRESSON 3 NW TX US	320	32.53333	-97.61667	19841012	9999	9999	373	0	0
GHCND:USC00412096	CRESSON 3 NW TX US	320	32.53333	-97.61667	19841013	9999	9999	178	0	0
GHCND:USC00412096	CRESSON 3 NW TX US	320	32.53333	-97.61667	19841014	9999	9999	198	0	0
GHCND:USC00412096	CRESSON 3 NW TX US	320	32.53333	-97.61667	19841015	9999	9999	0	0	0
GHCND:USC00412096	CRESSON 3 NW TX US	320	32.53333	-97.61667	19841016	9999	9999	0	0	0
GHCND:USC00412096	CRESSON 3 NW TX US	320	32.53333	-97.61667	19841017	9999	9999	0	0	0
GHCND:USC00412096	CRESSON 3 NW TX US	320	32.53333	-97.61667	19841018	9999	9999	0	0	0
GHCND:USC00412096	CRESSON 3 NW TX US	320	32.53333	-97.61667	19841019	9999	9999	66	0	0
GHCND:USC00412096	CRESSON 3 NW TX US	320	32.53333	-97.61667	19841020	9999	9999	0	0	0
GHCND:USC00412096	CRESSON 3 NW TX US	320	32.53333	-97.61667	19841021	9999	9999	800	0	0
GHCND:USC00412096	CRESSON 3 NW TX US	320	32.53333	-97.61667	19841022	9999	9999	20	0	0
GHCND:USC00412096	CRESSON 3 NW TX US	320	32.53333	-97.61667	19841023	9999	9999	130	0	0
GHCND:USC00412096	CRESSON 3 NW TX US	320	32.53333	-97.61667	19841024	9999	9999	0	0	0
GHCND:USC00412096	CRESSON 3 NW TX US	320	32.53333	-97.61667	19841025	9999	9999	180	0	0
GHCND:USC00412096	CRESSON 3 NW TX US	320	32.53333	-97.61667	19841026	9999	9999	127	0	0
GHCND:USC00412096	CRESSON 3 NW TX US	320	32.53333	-97.61667	19841027	9999	9999	117	0	0
GHCND:USC00412096	CRESSON 3 NW TX US	320	32.53333	-97.61667	19841028	9999	9999	0	0	0
GHCND:USC00412096	CRESSON 3 NW TX US	320	32.53333	-97.61667	19841029	9999	9999	76	0	0
GHCND:USC00412096	CRESSON 3 NW TX US	320	32.53333	-97.61667	19841030	9999	9999	8	0	0
GHCND:USC00412096	CRESSON 3 NW TX US	320	32.53333	-97.61667	19841031	9999	9999	41	0	0
GHCND:USC00412096	CRESSON 3 NW TX US	320	32.53333	-97.61667	19841101	9999	9999	0	0	0
GHCND:USC00412096	CRESSON 3 NW TX US	320	32.53333	-97.61667	19841102	9999	9999	127	0	0
GHCND:USC00412096	CRESSON 3 NW TX US	320	32.53333	-97.61667	19841103	9999	9999	0	0	0
GHCND:USC00412096	CRESSON 3 NW TX US	320	32.53333	-97.61667	19841104	9999	9999	0	0	0
GHCND:USC00412096	CRESSON 3 NW TX US	320	32.53333	-97.61667	19841105	9999	9999	0	0	0
GHCND:USC00412096	CRESSON 3 NW TX US	320	32.53333	-97.61667	19841106	9999	9999	0	0	0
GHCND:USC00412096	CRESSON 3 NW TX US	320	32.53333	-97.61667	19841107	9999	9999	0	0	0
GHCND:USC00412096	CRESSON 3 NW TX US	320	32.53333	-97.61667	19841108	9999	9999	0	0	0
GHCND:USC00412096	CRESSON 3 NW TX US	320	32.53333	-97.61667	19841109	9999	9999	0	0	0
GHCND:USC00412096	CRESSON 3 NW TX US	320	32.53333	-97.61667	19841110	9999	9999	0	0	0
GHCND:USC00412096	CRESSON 3 NW TX US	320	32.53333	-97.61667	19841111	9999	9999	0	0	0
GHCND:USC00412096	CRESSON 3 NW TX US	320	32.53333	-97.61667	19841112	9999	9999	0	0	0

STATION	STATION_NAME	ELEVATION	LATITUDE	LONGITUDE	DATE	DAPR	MDPR	PRCP	SNOW	SNWD
GHCND:USC00412096	CRESSON 3 NW TX US	320	32.53333	-97.61667	19841113	9999	9999	0	0	0
GHCND:USC00412096	CRESSON 3 NW TX US	320	32.53333	-97.61667	19841114	9999	9999	0	0	0
GHCND:USC00412096	CRESSON 3 NW TX US	320	32.53333	-97.61667	19841115	9999	9999	0	0	0
GHCND:USC00412096	CRESSON 3 NW TX US	320	32.53333	-97.61667	19841116	9999	9999	0	0	0
GHCND:USC00412096	CRESSON 3 NW TX US	320	32.53333	-97.61667	19841117	9999	9999	0	0	0
GHCND:USC00412096	CRESSON 3 NW TX US	320	32.53333	-97.61667	19841118	9999	9999	254	0	0
GHCND:USC00412096	CRESSON 3 NW TX US	320	32.53333	-97.61667	19841119	9999	9999	0	0	0
GHCND:USC00412096	CRESSON 3 NW TX US	320	32.53333	-97.61667	19841120	9999	9999	0	0	0
GHCND:USC00412096	CRESSON 3 NW TX US	320	32.53333	-97.61667	19841121	9999	9999	0	0	0
GHCND:USC00412096	CRESSON 3 NW TX US	320	32.53333	-97.61667	19841122	9999	9999	0	0	0
GHCND:USC00412096	CRESSON 3 NW TX US	320	32.53333	-97.61667	19841123	9999	9999	0	0	0
GHCND:USC00412096	CRESSON 3 NW TX US	320	32.53333	-97.61667	19841124	9999	9999	0	0	0
GHCND:USC00412096	CRESSON 3 NW TX US	320	32.53333	-97.61667	19841125	9999	9999	91	0	0
GHCND:USC00412096	CRESSON 3 NW TX US	320	32.53333	-97.61667	19841126	9999	9999	0	0	0
GHCND:USC00412096	CRESSON 3 NW TX US	320	32.53333	-97.61667	19841127	9999	9999	25	0	0
GHCND:USC00412096	CRESSON 3 NW TX US	320	32.53333	-97.61667	19841128	9999	9999	0	0	0
GHCND:USC00412096	CRESSON 3 NW TX US	320	32.53333	-97.61667	19841129	9999	9999	0	0	0
GHCND:USC00412096	CRESSON 3 NW TX US	320	32.53333	-97.61667	19841130	9999	9999	0	0	0
GHCND:USC00412096	CRESSON 3 NW TX US	320	32.53333	-97.61667	19841201	9999	9999	0	0	0
GHCND:USC00412096	CRESSON 3 NW TX US	320	32.53333	-97.61667	19841202	9999	9999	0	0	0
GHCND:USC00412096	CRESSON 3 NW TX US	320	32.53333	-97.61667	19841203	9999	9999	0	0	0
GHCND:USC00412096	CRESSON 3 NW TX US	320	32.53333	-97.61667	19841204	9999	9999	13	0	0
GHCND:USC00412096	CRESSON 3 NW TX US	320	32.53333	-97.61667	19841205	9999	9999	155	0	0
GHCND:USC00412096	CRESSON 3 NW TX US	320	32.53333	-97.61667	19841206	9999	9999	0	0	0
GHCND:USC00412096	CRESSON 3 NW TX US	320	32.53333	-97.61667	19841207	9999	9999	0	0	0
GHCND:USC00412096	CRESSON 3 NW TX US	320	32.53333	-97.61667	19841208	9999	9999	0	0	0
GHCND:USC00412096	CRESSON 3 NW TX US	320	32.53333	-97.61667	19841209	9999	9999	0	0	0
GHCND:USC00412096	CRESSON 3 NW TX US	320	32.53333	-97.61667	19841210	9999	9999	0	0	0
GHCND:USC00412096	CRESSON 3 NW TX US	320	32.53333	-97.61667	19841211	9999	9999	0	0	0
GHCND:USC00412096	CRESSON 3 NW TX US	320	32.53333	-97.61667	19841212	9999	9999	0	0	0
GHCND:USC00412096	CRESSON 3 NW TX US	320	32.53333	-97.61667	19841213	9999	9999	0	0	0
GHCND:USC00412096	CRESSON 3 NW TX US	320	32.53333	-97.61667	19841214	9999	9999	51	0	0
GHCND:USC00412096	CRESSON 3 NW TX US	320	32.53333	-97.61667	19841215	9999	9999	46	0	0
GHCND:USC00412096	CRESSON 3 NW TX US	320	32.53333	-97.61667	19841216	9999	9999	208	0	0
GHCND:USC00412096	CRESSON 3 NW TX US	320	32.53333	-97.61667	19841217	9999	9999	0	0	0
GHCND:USC00412096	CRESSON 3 NW TX US	320	32.53333	-97.61667	19841218	9999	9999	178	0	0
GHCND:USC00412096	CRESSON 3 NW TX US	320	32.53333	-97.61667	19841219	9999	9999	13	0	0
GHCND:USC00412096	CRESSON 3 NW TX US	320	32.53333	-97.61667	19841220	9999	9999	0	0	0
GHCND:USC00412096	CRESSON 3 NW TX US	320	32.53333	-97.61667	19841221	9999	9999	0	0	0
GHCND:USC00412096	CRESSON 3 NW TX US	320	32.53333	-97.61667	19841222	9999	9999	0	0	0
GHCND:USC00412096	CRESSON 3 NW TX US	320	32.53333	-97.61667	19841223	9999	9999	0	0	0

STATION	STATION_NAME	ELEVATION	LATITUDE	LONGITUDE	DATE	DAPR	MDPR	PRCP	SNOW	SNWD
GHCND:USC00412096	CRESSON 3 NW TX US	320	32.53333	-97.61667	19841224	9999	9999	0	0	0
GHCND:USC00412096	CRESSON 3 NW TX US	320	32.53333	-97.61667	19841225	9999	9999	0	0	0
GHCND:USC00412096	CRESSON 3 NW TX US	320	32.53333	-97.61667	19841226	9999	9999	0	0	0
GHCND:USC00412096	CRESSON 3 NW TX US	320	32.53333	-97.61667	19841227	9999	9999	0	0	0
GHCND:USC00412096	CRESSON 3 NW TX US	320	32.53333	-97.61667	19841228	9999	9999	8	0	0
GHCND:USC00412096	CRESSON 3 NW TX US	320	32.53333	-97.61667	19841229	9999	9999	0	0	0
GHCND:USC00412096	CRESSON 3 NW TX US	320	32.53333	-97.61667	19841230	9999	9999	170	0	0
GHCND:USC00412096	CRESSON 3 NW TX US	320	32.53333	-97.61667	19841231	9999	9999	203	0	0
GHCND:USC00412096	CRESSON 3 NW TX US	320	32.53333	-97.61667	19850101	9999	9999	81	0	0
GHCND:USC00412096	CRESSON 3 NW TX US	320	32.53333	-97.61667	19850102	9999	9999	10	76	9999
GHCND:USC00412096	CRESSON 3 NW TX US	320	32.53333	-97.61667	19850103	9999	9999	0	0	9999
GHCND:USC00412096	CRESSON 3 NW TX US	320	32.53333	-97.61667	19850104	9999	9999	0	0	9999
GHCND:USC00412096	CRESSON 3 NW TX US	320	32.53333	-97.61667	19850105	9999	9999	0	0	9999
GHCND:USC00412096	CRESSON 3 NW TX US	320	32.53333	-97.61667	19850106	9999	9999	0	0	0
GHCND:USC00412096	CRESSON 3 NW TX US	320	32.53333	-97.61667	19850107	9999	9999	0	0	9999
GHCND:USC00412096	CRESSON 3 NW TX US	320	32.53333	-97.61667	19850108	9999	9999	0	0	9999
GHCND:USC00412096	CRESSON 3 NW TX US	320	32.53333	-97.61667	19850109	9999	9999	0	0	9999
GHCND:USC00412096	CRESSON 3 NW TX US	320	32.53333	-97.61667	19850110	9999	9999	0	0	9999
GHCND:USC00412096	CRESSON 3 NW TX US	320	32.53333	-97.61667	19850111	9999	9999	0	0	9999
GHCND:USC00412096	CRESSON 3 NW TX US	320	32.53333	-97.61667	19850112	9999	9999	0	0	9999
GHCND:USC00412096	CRESSON 3 NW TX US	320	32.53333	-97.61667	19850113	9999	9999	0	0	9999
GHCND:USC00412096	CRESSON 3 NW TX US	320	32.53333	-97.61667	19850114	9999	9999	0	0	9999
GHCND:USC00412096	CRESSON 3 NW TX US	320	32.53333	-97.61667	19850115	9999	9999	0	0	9999
GHCND:USC00412096	CRESSON 3 NW TX US	320	32.53333	-97.61667	19850116	9999	9999	127	0	9999
GHCND:USC00412096	CRESSON 3 NW TX US	320	32.53333	-97.61667	19850117	9999	9999	0	0	9999
GHCND:USC00412096	CRESSON 3 NW TX US	320	32.53333	-97.61667	19850118	9999	9999	0	0	9999
GHCND:USC00412096	CRESSON 3 NW TX US	320	32.53333	-97.61667	19850119	9999	9999	0	0	9999
GHCND:USC00412096	CRESSON 3 NW TX US	320	32.53333	-97.61667	19850120	9999	9999	0	0	9999
GHCND:USC00412096	CRESSON 3 NW TX US	320	32.53333	-97.61667	19850121	9999	9999	0	0	9999
GHCND:USC00412096	CRESSON 3 NW TX US	320	32.53333	-97.61667	19850122	9999	9999	0	0	9999
GHCND:USC00412096	CRESSON 3 NW TX US	320	32.53333	-97.61667	19850123	9999	9999	0	0	9999
GHCND:USC00412096	CRESSON 3 NW TX US	320	32.53333	-97.61667	19850124	9999	9999	0	0	9999
GHCND:USC00412096	CRESSON 3 NW TX US	320	32.53333	-97.61667	19850125	9999	9999	0	0	9999
GHCND:USC00412096	CRESSON 3 NW TX US	320	32.53333	-97.61667	19850126	9999	9999	0	0	9999
GHCND:USC00412096	CRESSON 3 NW TX US	320	32.53333	-97.61667	19850127	9999	9999	0	0	9999
GHCND:USC00412096	CRESSON 3 NW TX US	320	32.53333	-97.61667	19850128	9999	9999	0	0	9999
GHCND:USC00412096	CRESSON 3 NW TX US	320	32.53333	-97.61667	19850129	9999	9999	0	0	9999
GHCND:USC00412096	CRESSON 3 NW TX US	320	32.53333	-97.61667	19850130	9999	9999	0	0	9999
GHCND:USC00412096	CRESSON 3 NW TX US	320	32.53333	-97.61667	19850131	9999	9999	3	0	9999
GHCND:USC00412096	CRESSON 3 NW TX US	320	32.53333	-97.61667	19850201	9999	9999	0	0	0
GHCND:USC00412096	CRESSON 3 NW TX US	320	32.53333	-97.61667	19850202	9999	9999	13	51	9999





STATION	STATION_NAME	ELEVATION	LATITUDE	LONGITUDE	DATE	DAPR	MDPR	PRCP	SNOW	SNWD
GHCND:USC00412096	CRESSON 3 NW TX US	320	32.53333	-97.61667	19850426	9999	9999	0	0	0
GHCND:USC00412096	CRESSON 3 NW TX US	320	32.53333	-97.61667	19850427	9999	9999	0	0	0
GHCND:USC00412096	CRESSON 3 NW TX US	320	32.53333	-97.61667	19850428	9999	9999	836	0	0
GHCND:USC00412096	CRESSON 3 NW TX US	320	32.53333	-97.61667	19850429	9999	9999	0	0	0
GHCND:USC00412096	CRESSON 3 NW TX US	320	32.53333	-97.61667	19850430	9999	9999	114	0	0
GHCND:USC00412096	CRESSON 3 NW TX US	320	32.53333	-97.61667	19850501	9999	9999	0	0	0
GHCND:USC00412096	CRESSON 3 NW TX US	320	32.53333	-97.61667	19850502	9999	9999	0	0	0
GHCND:USC00412096	CRESSON 3 NW TX US	320	32.53333	-97.61667	19850503	9999	9999	0	0	0
GHCND:USC00412096	CRESSON 3 NW TX US	320	32.53333	-97.61667	19850504	9999	9999	0	0	0
GHCND:USC00412096	CRESSON 3 NW TX US	320	32.53333	-97.61667	19850505	9999	9999	0	0	0
GHCND:USC00412096	CRESSON 3 NW TX US	320	32.53333	-97.61667	19850506	9999	9999	0	0	0
GHCND:USC00412096	CRESSON 3 NW TX US	320	32.53333	-97.61667	19850507	9999	9999	0	0	0
GHCND:USC00412096	CRESSON 3 NW TX US	320	32.53333	-97.61667	19850508	9999	9999	28	0	0
GHCND:USC00412096	CRESSON 3 NW TX US	320	32.53333	-97.61667	19850509	9999	9999	0	0	0
GHCND:USC00412096	CRESSON 3 NW TX US	320	32.53333	-97.61667	19850510	9999	9999	0	0	0
GHCND:USC00412096	CRESSON 3 NW TX US	320	32.53333	-97.61667	19850511	9999	9999	0	0	0
GHCND:USC00412096	CRESSON 3 NW TX US	320	32.53333	-97.61667	19850512	9999	9999	196	0	0
GHCND:USC00412096	CRESSON 3 NW TX US	320	32.53333	-97.61667	19850513	9999	9999	0	0	0
GHCND:USC00412096	CRESSON 3 NW TX US	320	32.53333	-97.61667	19850514	9999	9999	0	0	0
GHCND:USC00412096	CRESSON 3 NW TX US	320	32.53333	-97.61667	19850515	9999	9999	0	0	0
GHCND:USC00412096	CRESSON 3 NW TX US	320	32.53333	-97.61667	19850516	9999	9999	0	0	0
GHCND:USC00412096	CRESSON 3 NW TX US	320	32.53333	-97.61667	19850517	9999	9999	15	0	0
GHCND:USC00412096	CRESSON 3 NW TX US	320	32.53333	-97.61667	19850518	9999	9999	0	0	0
GHCND:USC00412096	CRESSON 3 NW TX US	320	32.53333	-97.61667	19850519	9999	9999	0	0	0
GHCND:USC00412096	CRESSON 3 NW TX US	320	32.53333	-97.61667	19850520	9999	9999	0	0	0
GHCND:USC00412096	CRESSON 3 NW TX US	320	32.53333	-97.61667	19850521	9999	9999	559	0	0
GHCND:USC00412096	CRESSON 3 NW TX US	320	32.53333	-97.61667	19850522	9999	9999	0	0	0
GHCND:USC00412096	CRESSON 3 NW TX US	320	32.53333	-97.61667	19850523	9999	9999	28	0	0
GHCND:USC00412096	CRESSON 3 NW TX US	320	32.53333	-97.61667	19850524	9999	9999	0	0	0
GHCND:USC00412096	CRESSON 3 NW TX US	320	32.53333	-97.61667	19850525	9999	9999	0	0	0
GHCND:USC00412096	CRESSON 3 NW TX US	320	32.53333	-97.61667	19850526	9999	9999	0	0	0
GHCND:USC00412096	CRESSON 3 NW TX US	320	32.53333	-97.61667	19850527	9999	9999	0	0	0
GHCND:USC00412096	CRESSON 3 NW TX US	320	32.53333	-97.61667	19850528	9999	9999	0	0	0
GHCND:USC00412096	CRESSON 3 NW TX US	320	32.53333	-97.61667	19850529	9999	9999	0	0	0
GHCND:USC00412096	CRESSON 3 NW TX US	320	32.53333	-97.61667	19850530	9999	9999	0	0	0
GHCND:USC00412096	CRESSON 3 NW TX US	320	32.53333	-97.61667	19850531	9999	9999	0	0	0
GHCND:USC00412096	CRESSON 3 NW TX US	320	32.53333	-97.61667	19850601	9999	9999	0	0	0
GHCND:USC00412096	CRESSON 3 NW TX US	320	32.53333	-97.61667	19850602	9999	9999	0	0	0
GHCND:USC00412096	CRESSON 3 NW TX US	320	32.53333	-97.61667	19850603	9999	9999	0	0	0
GHCND:USC00412096	CRESSON 3 NW TX US	320	32.53333	-97.61667	19850604	9999	9999	0	0	0
GHCND:USC00412096	CRESSON 3 NW TX US	320	32.53333	-97.61667	19850605	9999	9999	0	0	0









STATION	STATION_NAME	ELEVATION	LATITUDE	LONGITUDE	DATE	DAPR	MDPR	PRCP	SNOW	SNWD
GHCND:USC00412096	CRESSON 3 NW TX US	320	32.53333	-97.61667	19851007	9999	9999	0	0	0
GHCND:USC00412096	CRESSON 3 NW TX US	320	32.53333	-97.61667	19851008	9999	9999	0	0	0
GHCND:USC00412096	CRESSON 3 NW TX US	320	32.53333	-97.61667	19851009	9999	9999	0	0	0
GHCND:USC00412096	CRESSON 3 NW TX US	320	32.53333	-97.61667	19851010	9999	9999	0	0	0
GHCND:USC00412096	CRESSON 3 NW TX US	320	32.53333	-97.61667	19851011	9999	9999	112	0	0
GHCND:USC00412096	CRESSON 3 NW TX US	320	32.53333	-97.61667	19851012	9999	9999	0	0	0
GHCND:USC00412096	CRESSON 3 NW TX US	320	32.53333	-97.61667	19851013	9999	9999	0	0	0
GHCND:USC00412096	CRESSON 3 NW TX US	320	32.53333	-97.61667	19851014	9999	9999	0	0	0
GHCND:USC00412096	CRESSON 3 NW TX US	320	32.53333	-97.61667	19851015	9999	9999	0	0	0
GHCND:USC00412096	CRESSON 3 NW TX US	320	32.53333	-97.61667	19851016	9999	9999	0	0	0
GHCND:USC00412096	CRESSON 3 NW TX US	320	32.53333	-97.61667	19851017	9999	9999	0	0	0
GHCND:USC00412096	CRESSON 3 NW TX US	320	32.53333	-97.61667	19851018	9999	9999	434	0	0
GHCND:USC00412096	CRESSON 3 NW TX US	320	32.53333	-97.61667	19851019	9999	9999	635	0	0
GHCND:USC00412096	CRESSON 3 NW TX US	320	32.53333	-97.61667	19851020	9999	9999	127	0	0
GHCND:USC00412096	CRESSON 3 NW TX US	320	32.53333	-97.61667	19851021	9999	9999	0	0	0
GHCND:USC00412096	CRESSON 3 NW TX US	320	32.53333	-97.61667	19851022	9999	9999	0	0	0
GHCND:USC00412096	CRESSON 3 NW TX US	320	32.53333	-97.61667	19851023	9999	9999	0	0	0
GHCND:USC00412096	CRESSON 3 NW TX US	320	32.53333	-97.61667	19851024	9999	9999	0	0	0
GHCND:USC00412096	CRESSON 3 NW TX US	320	32.53333	-97.61667	19851025	9999	9999	0	0	0
GHCND:USC00412096	CRESSON 3 NW TX US	320	32.53333	-97.61667	19851026	9999	9999	0	0	0
GHCND:USC00412096	CRESSON 3 NW TX US	320	32.53333	-97.61667	19851027	9999	9999	0	0	0
GHCND:USC00412096	CRESSON 3 NW TX US	320	32.53333	-97.61667	19851028	9999	9999	0	0	0
GHCND:USC00412096	CRESSON 3 NW TX US	320	32.53333	-97.61667	19851029	9999	9999	5	0	0
GHCND:USC00412096	CRESSON 3 NW TX US	320	32.53333	-97.61667	19851030	9999	9999	20	0	0
GHCND:USC00412096	CRESSON 3 NW TX US	320	32.53333	-97.61667	19851031	9999	9999	0	0	0
GHCND:USC00412096	CRESSON 3 NW TX US	320	32.53333	-97.61667	19851101	9999	9999	0	0	0
GHCND:USC00412096	CRESSON 3 NW TX US	320	32.53333	-97.61667	19851102	9999	9999	64	0	0
GHCND:USC00412096	CRESSON 3 NW TX US	320	32.53333	-97.61667	19851103	9999	9999	0	0	0
GHCND:USC00412096	CRESSON 3 NW TX US	320	32.53333	-97.61667	19851104	9999	9999	0	0	0
GHCND:USC00412096	CRESSON 3 NW TX US	320	32.53333	-97.61667	19851105	9999	9999	0	0	0
GHCND:USC00412096	CRESSON 3 NW TX US	320	32.53333	-97.61667	19851106	9999	9999	0	0	0
GHCND:USC00412096	CRESSON 3 NW TX US	320	32.53333	-97.61667	19851107	9999	9999	0	0	0
GHCND:USC00412096	CRESSON 3 NW TX US	320	32.53333	-97.61667	19851108	9999	9999	0	0	0
GHCND:USC00412096	CRESSON 3 NW TX US	320	32.53333	-97.61667	19851109	9999	9999	0	0	0
GHCND:USC00412096	CRESSON 3 NW TX US	320	32.53333	-97.61667	19851110	9999	9999	0	0	0
GHCND:USC00412096	CRESSON 3 NW TX US	320	32.53333	-97.61667	19851111	9999	9999	0	0	0
GHCND:USC00412096	CRESSON 3 NW TX US	320	32.53333	-97.61667	19851112	9999	9999	0	0	0
GHCND:USC00412096	CRESSON 3 NW TX US	320	32.53333	-97.61667	19851113	9999	9999	0	0	0
GHCND:USC00412096	CRESSON 3 NW TX US	320	32.53333	-97.61667	19851114	9999	9999	0	0	0
GHCND:USC00412096	CRESSON 3 NW TX US	320	32.53333	-97.61667	19851115	9999	9999	130	0	0
GHCND:USC00412096	CRESSON 3 NW TX US	320	32.53333	-97.61667	19851116	9999	9999	8	0	0

STATION	STATION_NAME	ELEVATION	LATITUDE	LONGITUDE	DATE	DAPR	MDPR	PRCP	SNOW	SNWD
GHCND:USC00412096	CRESSON 3 NW TX US	320	32.53333	-97.61667	19851117	9999	9999	5	0	0
GHCND:USC00412096	CRESSON 3 NW TX US	320	32.53333	-97.61667	19851118	9999	9999	0	0	0
GHCND:USC00412096	CRESSON 3 NW TX US	320	32.53333	-97.61667	19851119	9999	9999	41	0	0
GHCND:USC00412096	CRESSON 3 NW TX US	320	32.53333	-97.61667	19851120	9999	9999	0	0	0
GHCND:USC00412096	CRESSON 3 NW TX US	320	32.53333	-97.61667	19851121	9999	9999	0	0	0
GHCND:USC00412096	CRESSON 3 NW TX US	320	32.53333	-97.61667	19851122	9999	9999	0	0	0
GHCND:USC00412096	CRESSON 3 NW TX US	320	32.53333	-97.61667	19851123	9999	9999	0	0	0
GHCND:USC00412096	CRESSON 3 NW TX US	320	32.53333	-97.61667	19851124	9999	9999	0	0	0
GHCND:USC00412096	CRESSON 3 NW TX US	320	32.53333	-97.61667	19851125	9999	9999	0	0	0
GHCND:USC00412096	CRESSON 3 NW TX US	320	32.53333	-97.61667	19851126	9999	9999	0	0	0
GHCND:USC00412096	CRESSON 3 NW TX US	320	32.53333	-97.61667	19851127	9999	9999	76	0	0
GHCND:USC00412096	CRESSON 3 NW TX US	320	32.53333	-97.61667	19851128	9999	9999	0	0	0
GHCND:USC00412096	CRESSON 3 NW TX US	320	32.53333	-97.61667	19851129	9999	9999	0	0	0
GHCND:USC00412096	CRESSON 3 NW TX US	320	32.53333	-97.61667	19851130	9999	9999	76	0	0
GHCND:USC00412096	CRESSON 3 NW TX US	320	32.53333	-97.61667	19851201	9999	9999	0	0	0
GHCND:USC00412096	CRESSON 3 NW TX US	320	32.53333	-97.61667	19851202	9999	9999	0	0	0
GHCND:USC00412096	CRESSON 3 NW TX US	320	32.53333	-97.61667	19851203	9999	9999	0	0	0
GHCND:USC00412096	CRESSON 3 NW TX US	320	32.53333	-97.61667	19851204	9999	9999	0	0	0
GHCND:USC00412096	CRESSON 3 NW TX US	320	32.53333	-97.61667	19851205	9999	9999	0	0	0
GHCND:USC00412096	CRESSON 3 NW TX US	320	32.53333	-97.61667	19851206	9999	9999	0	0	0
GHCND:USC00412096	CRESSON 3 NW TX US	320	32.53333	-97.61667	19851207	9999	9999	0	0	0
GHCND:USC00412096	CRESSON 3 NW TX US	320	32.53333	-97.61667	19851208	9999	9999	0	0	0
GHCND:USC00412096	CRESSON 3 NW TX US	320	32.53333	-97.61667	19851209	9999	9999	0	0	0
GHCND:USC00412096	CRESSON 3 NW TX US	320	32.53333	-97.61667	19851210	9999	9999	0	0	0
GHCND:USC00412096	CRESSON 3 NW TX US	320	32.53333	-97.61667	19851211	9999	9999	211	0	0
GHCND:USC00412096	CRESSON 3 NW TX US	320	32.53333	-97.61667	19851212	9999	9999	0	0	0
GHCND:USC00412096	CRESSON 3 NW TX US	320	32.53333	-97.61667	19851213	9999	9999	71	0	0
GHCND:USC00412096	CRESSON 3 NW TX US	320	32.53333	-97.61667	19851214	9999	9999	0	0	0
GHCND:USC00412096	CRESSON 3 NW TX US	320	32.53333	-97.61667	19851215	9999	9999	0	0	0
GHCND:USC00412096	CRESSON 3 NW TX US	320	32.53333	-97.61667	19851216	9999	9999	0	0	0
GHCND:USC00412096	CRESSON 3 NW TX US	320	32.53333	-97.61667	19851217	9999	9999	0	0	0
GHCND:USC00412096	CRESSON 3 NW TX US	320	32.53333	-97.61667	19851218	9999	9999	0	0	0
GHCND:USC00412096	CRESSON 3 NW TX US	320	32.53333	-97.61667	19851219	9999	9999	0	0	0
GHCND:USC00412096	CRESSON 3 NW TX US	320	32.53333	-97.61667	19851220	9999	9999	0	0	0
GHCND:USC00412096	CRESSON 3 NW TX US	320	32.53333	-97.61667	19851221	9999	9999	0	0	0
GHCND:USC00412096	CRESSON 3 NW TX US	320	32.53333	-97.61667	19851222	9999	9999	0	0	0
GHCND:USC00412096	CRESSON 3 NW TX US	320	32.53333	-97.61667	19851223	9999	9999	0	0	0
GHCND:USC00412096	CRESSON 3 NW TX US	320	32.53333	-97.61667	19851224	9999	9999	0	0	0
GHCND:USC00412096	CRESSON 3 NW TX US	320	32.53333	-97.61667	19851225	9999	9999	0	0	0
GHCND:USC00412096	CRESSON 3 NW TX US	320	32.53333	-97.61667	19851226	9999	9999	0	0	0
GHCND:USC00412096	CRESSON 3 NW TX US	320	32.53333	-97.61667	19851227	9999	9999	0	0	0







STATION	STATION_NAME	ELEVATION	LATITUDE	LONGITUDE	DATE	DAPR	MDPR	PRCP	SNOW	SNWD
GHCND:USC00412096	CRESSON 3 NW TX US	320	32.53333	-97.61667	19860430	9999	9999	0	0	0
GHCND:USC00412096	CRESSON 3 NW TX US	320	32.53333	-97.61667	19860501	9999	9999	406	0	0
GHCND:USC00412096	CRESSON 3 NW TX US	320	32.53333	-97.61667	19860502	9999	9999	18	0	0
GHCND:USC00412096	CRESSON 3 NW TX US	320	32.53333	-97.61667	19860503	9999	9999	0	0	0
GHCND:USC00412096	CRESSON 3 NW TX US	320	32.53333	-97.61667	19860504	9999	9999	0	0	0
GHCND:USC00412096	CRESSON 3 NW TX US	320	32.53333	-97.61667	19860505	9999	9999	0	0	0
GHCND:USC00412096	CRESSON 3 NW TX US	320	32.53333	-97.61667	19860506	9999	9999	0	0	0
GHCND:USC00412096	CRESSON 3 NW TX US	320	32.53333	-97.61667	19860507	9999	9999	0	0	0
GHCND:USC00412096	CRESSON 3 NW TX US	320	32.53333	-97.61667	19860508	9999	9999	0	0	0
GHCND:USC00412096	CRESSON 3 NW TX US	320	32.53333	-97.61667	19860509	9999	9999	465	0	0
GHCND:USC00412096	CRESSON 3 NW TX US	320	32.53333	-97.61667	19860510	9999	9999	488	0	0
GHCND:USC00412096	CRESSON 3 NW TX US	320	32.53333	-97.61667	19860511	9999	9999	0	0	0
GHCND:USC00412096	CRESSON 3 NW TX US	320	32.53333	-97.61667	19860512	9999	9999	0	0	0
GHCND:USC00412096	CRESSON 3 NW TX US	320	32.53333	-97.61667	19860513	9999	9999	0	0	0
GHCND:USC00412096	CRESSON 3 NW TX US	320	32.53333	-97.61667	19860514	9999	9999	0	0	0
GHCND:USC00412096	CRESSON 3 NW TX US	320	32.53333	-97.61667	19860515	9999	9999	0	0	0
GHCND:USC00412096	CRESSON 3 NW TX US	320	32.53333	-97.61667	19860516	9999	9999	0	0	0
GHCND:USC00412096	CRESSON 3 NW TX US	320	32.53333	-97.61667	19860517	9999	9999	8	0	0
GHCND:USC00412096	CRESSON 3 NW TX US	320	32.53333	-97.61667	19860518	9999	9999	457	0	0
GHCND:USC00412096	CRESSON 3 NW TX US	320	32.53333	-97.61667	19860519	9999	9999	0	0	0
GHCND:USC00412096	CRESSON 3 NW TX US	320	32.53333	-97.61667	19860520	9999	9999	0	0	0
GHCND:USC00412096	CRESSON 3 NW TX US	320	32.53333	-97.61667	19860521	9999	9999	0	0	0
GHCND:USC00412096	CRESSON 3 NW TX US	320	32.53333	-97.61667	19860522	9999	9999	0	0	0
GHCND:USC00412096	CRESSON 3 NW TX US	320	32.53333	-97.61667	19860523	9999	9999	0	0	0
GHCND:USC00412096	CRESSON 3 NW TX US	320	32.53333	-97.61667	19860524	9999	9999	0	0	0
GHCND:USC00412096	CRESSON 3 NW TX US	320	32.53333	-97.61667	19860525	9999	9999	0	0	0
GHCND:USC00412096	CRESSON 3 NW TX US	320	32.53333	-97.61667	19860526	9999	9999	203	0	0
GHCND:USC00412096	CRESSON 3 NW TX US	320	32.53333	-97.61667	19860527	9999	9999	206	0	0
GHCND:USC00412096	CRESSON 3 NW TX US	320	32.53333	-97.61667	19860528	9999	9999	0	0	0
GHCND:USC00412096	CRESSON 3 NW TX US	320	32.53333	-97.61667	19860529	9999	9999	0	0	0
GHCND:USC00412096	CRESSON 3 NW TX US	320	32.53333	-97.61667	19860530	9999	9999	0	0	0
GHCND:USC00412096	CRESSON 3 NW TX US	320	32.53333	-97.61667	19860531	9999	9999	15	0	0
GHCND:USC00412096	CRESSON 3 NW TX US	320	32.53333	-97.61667	19860601	9999	9999	109	0	0
GHCND:USC00412096	CRESSON 3 NW TX US	320	32.53333	-97.61667	19860602	9999	9999	427	0	0
GHCND:USC00412096	CRESSON 3 NW TX US	320	32.53333	-97.61667	19860603	9999	9999	531	0	0
GHCND:USC00412096	CRESSON 3 NW TX US	320	32.53333	-97.61667	19860604	9999	9999	15	0	0
GHCND:USC00412096	CRESSON 3 NW TX US	320	32.53333	-97.61667	19860605	9999	9999	208	0	0
GHCND:USC00412096	CRESSON 3 NW TX US	320	32.53333	-97.61667	19860606	9999	9999	109	0	0
GHCND:USC00412096	CRESSON 3 NW TX US	320	32.53333	-97.61667	19860607	9999	9999	8	0	0
GHCND:USC00412096	CRESSON 3 NW TX US	320	32.53333	-97.61667	19860608	9999	9999	0	0	0
GHCND:USC00412096	CRESSON 3 NW TX US	320	32.53333	-97.61667	19860609	9999	9999	64	0	0







STATION	STATION_NAME	ELEVATION	LATITUDE	LONGITUDE	DATE	DAPR	MDPR	PRCP	SNOW	SNWD
GHCND:USC00412096	CRESSON 3 NW TX US	320	32.53333	-97.61667	19860831	9999	9999	0	0	0
GHCND:USC00412096	CRESSON 3 NW TX US	320	32.53333	-97.61667	19860901	9999	9999	122	0	0
GHCND:USC00412096	CRESSON 3 NW TX US	320	32.53333	-97.61667	19860902	9999	9999	808	0	0
GHCND:USC00412096	CRESSON 3 NW TX US	320	32.53333	-97.61667	19860903	9999	9999	112	0	0
GHCND:USC00412096	CRESSON 3 NW TX US	320	32.53333	-97.61667	19860904	9999	9999	0	0	0
GHCND:USC00412096	CRESSON 3 NW TX US	320	32.53333	-97.61667	19860905	9999	9999	0	0	0
GHCND:USC00412096	CRESSON 3 NW TX US	320	32.53333	-97.61667	19860906	9999	9999	226	0	0
GHCND:USC00412096	CRESSON 3 NW TX US	320	32.53333	-97.61667	19860907	9999	9999	86	0	0
GHCND:USC00412096	CRESSON 3 NW TX US	320	32.53333	-97.61667	19860908	9999	9999	51	0	0
GHCND:USC00412096	CRESSON 3 NW TX US	320	32.53333	-97.61667	19860909	9999	9999	0	0	0
GHCND:USC00412096	CRESSON 3 NW TX US	320	32.53333	-97.61667	19860910	9999	9999	0	0	0
GHCND:USC00412096	CRESSON 3 NW TX US	320	32.53333	-97.61667	19860911	9999	9999	0	0	0
GHCND:USC00412096	CRESSON 3 NW TX US	320	32.53333	-97.61667	19860912	9999	9999	0	0	0
GHCND:USC00412096	CRESSON 3 NW TX US	320	32.53333	-97.61667	19860913	9999	9999	0	0	0
GHCND:USC00412096	CRESSON 3 NW TX US	320	32.53333	-97.61667	19860914	9999	9999	0	0	0
GHCND:USC00412096	CRESSON 3 NW TX US	320	32.53333	-97.61667	19860915	9999	9999	0	0	0
GHCND:USC00412096	CRESSON 3 NW TX US	320	32.53333	-97.61667	19860916	9999	9999	0	0	0
GHCND:USC00412096	CRESSON 3 NW TX US	320	32.53333	-97.61667	19860917	9999	9999	0	0	0
GHCND:USC00412096	CRESSON 3 NW TX US	320	32.53333	-97.61667	19860918	9999	9999	0	0	0
GHCND:USC00412096	CRESSON 3 NW TX US	320	32.53333	-97.61667	19860919	9999	9999	0	0	0
GHCND:USC00412096	CRESSON 3 NW TX US	320	32.53333	-97.61667	19860920	9999	9999	0	0	0
GHCND:USC00412096	CRESSON 3 NW TX US	320	32.53333	-97.61667	19860921	9999	9999	0	0	0
GHCND:USC00412096	CRESSON 3 NW TX US	320	32.53333	-97.61667	19860922	9999	9999	0	0	0
GHCND:USC00412096	CRESSON 3 NW TX US	320	32.53333	-97.61667	19860923	9999	9999	0	0	0
GHCND:USC00412096	CRESSON 3 NW TX US	320	32.53333	-97.61667	19860924	9999	9999	0	0	0
GHCND:USC00412096	CRESSON 3 NW TX US	320	32.53333	-97.61667	19860925	9999	9999	0	0	0
GHCND:USC00412096	CRESSON 3 NW TX US	320	32.53333	-97.61667	19860926	9999	9999	0	0	0
GHCND:USC00412096	CRESSON 3 NW TX US	320	32.53333	-97.61667	19860927	9999	9999	0	0	0
GHCND:USC00412096	CRESSON 3 NW TX US	320	32.53333	-97.61667	19860928	9999	9999	0	0	0
GHCND:USC00412096	CRESSON 3 NW TX US	320	32.53333	-97.61667	19860929	9999	9999	10	0	0
GHCND:USC00412096	CRESSON 3 NW TX US	320	32.53333	-97.61667	19860930	9999	9999	0	0	0
GHCND:USC00412096	CRESSON 3 NW TX US	320	32.53333	-97.61667	19861001	9999	9999	0	0	0
GHCND:USC00412096	CRESSON 3 NW TX US	320	32.53333	-97.61667	19861002	9999	9999	0	0	0
GHCND:USC00412096	CRESSON 3 NW TX US	320	32.53333	-97.61667	19861003	9999	9999	0	0	0
GHCND:USC00412096	CRESSON 3 NW TX US	320	32.53333	-97.61667	19861004	9999	9999	0	0	0
GHCND:USC00412096	CRESSON 3 NW TX US	320	32.53333	-97.61667	19861005	9999	9999	333	0	0
GHCND:USC00412096	CRESSON 3 NW TX US	320	32.53333	-97.61667	19861006	9999	9999	221	0	0
GHCND:USC00412096	CRESSON 3 NW TX US	320	32.53333	-97.61667	19861007	9999	9999	20	0	0
GHCND:USC00412096	CRESSON 3 NW TX US	320	32.53333	-97.61667	19861008	9999	9999	0	9999	9999
GHCND:USC00412096	CRESSON 3 NW TX US	320	32.53333	-97.61667	19861009	9999	9999	0	0	9999
GHCND:USC00412096	CRESSON 3 NW TX US	320	32.53333	-97.61667	19861010	9999	9999	0	0	9999



STATION	STATION_NAME	ELEVATION	LATITUDE	LONGITUDE	DATE	DAPR	MDPR	PRCP	SNOW	SNWD	
GHCND:USC00412096	CRESSON 3 NW TX US	320	32.53333	-97.61667	19861121	9999	9999	0	0	0	
GHCND:USC00412096	CRESSON 3 NW TX US	320	32.53333	-97.61667	19861122	9999	9999	0	0	0	
GHCND:USC00412096	CRESSON 3 NW TX US	320	32.53333	-97.61667	19861123	9999	9999	0	0	0	
GHCND:USC00412096	CRESSON 3 NW TX US	320	32.53333	-97.61667	19861124	9999	9999	0	0	0	
GHCND:USC00412096	CRESSON 3 NW TX US	320	32.53333	-97.61667	19861125	9999	9999	330	0	0	
GHCND:USC00412096	CRESSON 3 NW TX US	320	32.53333	-97.61667	19861126	9999	9999	13	0	0	
GHCND:USC00412096	CRESSON 3 NW TX US	320	32.53333	-97.61667	19861127	9999	9999	0	0	0	
GHCND:USC00412096	CRESSON 3 NW TX US	320	32.53333	-97.61667	19861128	9999	9999	0	0	0	
GHCND:USC00412096	CRESSON 3 NW TX US	320	32.53333	-97.61667	19861129	9999	9999	0	0	0	
GHCND:USC00412096	CRESSON 3 NW TX US	320	32.53333	-97.61667	19861130	9999	9999	0	0	0	
GHCND:USC00412096	CRESSON 3 NW TX US	320	32.53333	-97.61667	19861201	9999	9999	0	0	0	
GHCND:USC00412096	CRESSON 3 NW TX US	320	32.53333	-97.61667	19861202	9999	9999	0	0	0	
GHCND:USC00412096	CRESSON 3 NW TX US	320	32.53333	-97.61667	19861203	9999	9999	0	0	0	
GHCND:USC00412096	CRESSON 3 NW TX US	320	32.53333	-97.61667	19861204	9999	9999	0	0	0	
GHCND:USC00412096	CRESSON 3 NW TX US	320	32.53333	-97.61667	19861205	9999	9999	0	0	0	
GHCND:USC00412096	CRESSON 3 NW TX US	320	32.53333	-97.61667	19861206	9999	9999	0	0	0	
GHCND:USC00412096	CRESSON 3 NW TX US	320	32.53333	-97.61667	19861207	9999	9999	152	0	0	
GHCND:USC00412096	CRESSON 3 NW TX US	320	32.53333	-97.61667	19861208	9999	9999	5	0	0	
GHCND:USC00412096	CRESSON 3 NW TX US	320	32.53333	-97.61667	19861209	9999	9999	5	0	0	
GHCND:USC00412096	CRESSON 3 NW TX US	320	32.53333	-97.61667	19861210	9999	9999	0	0	0	
GHCND:USC00412096	CRESSON 3 NW TX US	320	32.53333	-97.61667	19861211	9999	9999	0	0	0	
GHCND:USC00412096	CRESSON 3 NW TX US	320	32.53333	-97.61667	19861212	9999	9999	147	9999	76	
GHCND:USC00412096	CRESSON 3 NW TX US	320	32.53333	-97.61667	19861213	9999	9999	0	0	9999	
GHCND:USC00412096	CRESSON 3 NW TX US	320	32.53333	-97.61667	19861214	9999	9999	0	0	0	
GHCND:USC00412096	CRESSON 3 NW TX US	320	32.53333	-97.61667	19861215	9999	9999	122	0	0	
GHCND:USC00412096	CRESSON 3 NW TX US	320	32.53333	-97.61667	19861216	9999	9999	0	0	0	
GHCND:USC00412096	CRESSON 3 NW TX US	320	32.53333	-97.61667	19861217	9999	9999	0	0	0	
GHCND:USC00412096	CRESSON 3 NW TX US	320	32.53333	-97.61667	19861218	9999	9999	264	0	0	
GHCND:USC00412096	CRESSON 3 NW TX US	320	32.53333	-97.61667	19861219	9999	9999	5	0	0	
GHCND:USC00412096	CRESSON 3 NW TX US	320	32.53333	-97.61667	19861220	9999	9999	0	0	0	
GHCND:USC00412096	CRESSON 3 NW TX US	320	32.53333	-97.61667	19861221	9999	9999	0	0	0	
GHCND:USC00412096	CRESSON 3 NW TX US	320	32.53333	-97.61667	19861222	9999	9999	38	0	0	
GHCND:USC00412096	CRESSON 3 NW TX US	320	32.53333	-97.61667	19861223	9999	9999	51	0	0	
GHCND:USC00412096	CRESSON 3 NW TX US	320	32.53333	-97.61667	19861224	9999	9999	0	0	0	
GHCND:USC00412096	CRESSON 3 NW TX US	320	32.53333	-97.61667	19861225	9999	9999	0	0	0	
GHCND:USC00412096	CRESSON 3 NW TX US	320	32.53333	-97.61667	19861226	9999	9999	0	0	0	
GHCND:USC00412096	CRESSON 3 NW TX US	320	32.53333	-97.61667	19861227	9999	9999	0	0	0	
GHCND:USC00412096	CRESSON 3 NW TX US	320	32.53333	-97.61667	19861228	9999	9999	0	0	0	
GHCND:USC00412096	CRESSON 3 NW TX US	320	32.53333	-97.61667	19861229	9999	9999	0	0	0	
GHCND:USC00412096	CRESSON 3 NW TX US	320	32.53333	-97.61667	19861230	9999	9999	0	0	0	
GHCND:USC00412096	CRESSON 3 NW TX US	320	32.53333	-97.61667	19861231	9999	9999	0	0	0	



STATION	STATION_NAME	ELEVATION	LATITUDE	LONGITUDE	DATE	DAPR	MDPR	PRCP	SNOW	SNWD	
GHCND:USC00412096	CRESSON 3 NW TX US	320	32.53333	-97.61667	19870211	9999	9999	0	0	0	
GHCND:USC00412096	CRESSON 3 NW TX US	320	32.53333	-97.61667	19870212	9999	9999	0	0	0	
GHCND:USC00412096	CRESSON 3 NW TX US	320	32.53333	-97.61667	19870213	9999	9999	0	0	0	
GHCND:USC00412096	CRESSON 3 NW TX US	320	32.53333	-97.61667	19870214	9999	9999	0	0	0	
GHCND:USC00412096	CRESSON 3 NW TX US	320	32.53333	-97.61667	19870215	9999	9999	46	0	0	
GHCND:USC00412096	CRESSON 3 NW TX US	320	32.53333	-97.61667	19870216	9999	9999	0	0	0	
GHCND:USC00412096	CRESSON 3 NW TX US	320	32.53333	-97.61667	19870217	9999	9999	0	0	0	
GHCND:USC00412096	CRESSON 3 NW TX US	320	32.53333	-97.61667	19870218	9999	9999	0	0	0	
GHCND:USC00412096	CRESSON 3 NW TX US	320	32.53333	-97.61667	19870219	9999	9999	0	0	0	
GHCND:USC00412096	CRESSON 3 NW TX US	320	32.53333	-97.61667	19870220	9999	9999	300	0	0	
GHCND:USC00412096	CRESSON 3 NW TX US	320	32.53333	-97.61667	19870221	9999	9999	13	0	0	
GHCND:USC00412096	CRESSON 3 NW TX US	320	32.53333	-97.61667	19870222	9999	9999	5	0	0	
GHCND:USC00412096	CRESSON 3 NW TX US	320	32.53333	-97.61667	19870223	9999	9999	0	0	0	
GHCND:USC00412096	CRESSON 3 NW TX US	320	32.53333	-97.61667	19870224	9999	9999	102	0	0	
GHCND:USC00412096	CRESSON 3 NW TX US	320	32.53333	-97.61667	19870225	9999	9999	5	0	0	
GHCND:USC00412096	CRESSON 3 NW TX US	320	32.53333	-97.61667	19870226	9999	9999	140	0	0	
GHCND:USC00412096	CRESSON 3 NW TX US	320	32.53333	-97.61667	19870227	9999	9999	61	0	0	
GHCND:USC00412096	CRESSON 3 NW TX US	320	32.53333	-97.61667	19870228	9999	9999	284	0	0	
GHCND:USC00412096	CRESSON 3 NW TX US	320	32.53333	-97.61667	19870301	9999	9999	0	0	0	
GHCND:USC00412096	CRESSON 3 NW TX US	320	32.53333	-97.61667	19870302	9999	9999	0	0	0	
GHCND:USC00412096	CRESSON 3 NW TX US	320	32.53333	-97.61667	19870303	9999	9999	0	0	0	
GHCND:USC00412096	CRESSON 3 NW TX US	320	32.53333	-97.61667	19870304	9999	9999	0	0	0	
GHCND:USC00412096	CRESSON 3 NW TX US	320	32.53333	-97.61667	19870305	9999	9999	0	0	0	
GHCND:USC00412096	CRESSON 3 NW TX US	320	32.53333	-97.61667	19870306	9999	9999	0	0	0	
GHCND:USC00412096	CRESSON 3 NW TX US	320	32.53333	-97.61667	19870307	9999	9999	0	0	0	
GHCND:USC00412096	CRESSON 3 NW TX US	320	32.53333	-97.61667	19870308	9999	9999	0	0	0	
GHCND:USC00412096	CRESSON 3 NW TX US	320	32.53333	-97.61667	19870309	9999	9999	0	0	0	
GHCND:USC00412096	CRESSON 3 NW TX US	320	32.53333	-97.61667	19870310	9999	9999	0	0	0	
GHCND:USC00412096	CRESSON 3 NW TX US	320	32.53333	-97.61667	19870311	9999	9999	0	0	0	
GHCND:USC00412096	CRESSON 3 NW TX US	320	32.53333	-97.61667	19870312	9999	9999	0	0	0	
GHCND:USC00412096	CRESSON 3 NW TX US	320	32.53333	-97.61667	19870313	9999	9999	0	0	0	
GHCND:USC00412096	CRESSON 3 NW TX US	320	32.53333	-97.61667	19870314	9999	9999	0	0	0	
GHCND:USC00412096	CRESSON 3 NW TX US	320	32.53333	-97.61667	19870315	9999	9999	0	0	0	
GHCND:USC00412096	CRESSON 3 NW TX US	320	32.53333	-97.61667	19870316	9999	9999	0	0	0	
GHCND:USC00412096	CRESSON 3 NW TX US	320	32.53333	-97.61667	19870317	9999	9999	224	0	0	
GHCND:USC00412096	CRESSON 3 NW TX US	320	32.53333	-97.61667	19870318	9999	9999	0	0	0	
GHCND:USC00412096	CRESSON 3 NW TX US	320	32.53333	-97.61667	19870319	9999	9999	0	0	0	
GHCND:USC00412096	CRESSON 3 NW TX US	320	32.53333	-97.61667	19870320	9999	9999	0	0	0	
GHCND:USC00412096	CRESSON 3 NW TX US	320	32.53333	-97.61667	19870321	9999	9999	0	0	0	
GHCND:USC00412096	CRESSON 3 NW TX US	320	32.53333	-97.61667	19870322	9999	9999	0	0	0	
GHCND:USC00412096	CRESSON 3 NW TX US	320	32.53333	-97.61667	19870323	9999	9999	36	0	0	



STATION	STATION_NAME	ELEVATION	LATITUDE	LONGITUDE	DATE	DAPR	MDPR	PRCP	SNOW	SNWD
GHCND:USC00412096	CRESSON 3 NW TX US	320	32.53333	-97.61667	19870504	9999	9999	396	0	0
GHCND:USC00412096	CRESSON 3 NW TX US	320	32.53333	-97.61667	19870505	9999	9999	0	0	0
GHCND:USC00412096	CRESSON 3 NW TX US	320	32.53333	-97.61667	19870506	9999	9999	0	0	0
GHCND:USC00412096	CRESSON 3 NW TX US	320	32.53333	-97.61667	19870507	9999	9999	0	0	0
GHCND:USC00412096	CRESSON 3 NW TX US	320	32.53333	-97.61667	19870508	9999	9999	0	0	0
GHCND:USC00412096	CRESSON 3 NW TX US	320	32.53333	-97.61667	19870509	9999	9999	64	0	0
GHCND:USC00412096	CRESSON 3 NW TX US	320	32.53333	-97.61667	19870510	9999	9999	0	0	0
GHCND:USC00412096	CRESSON 3 NW TX US	320	32.53333	-97.61667	19870511	9999	9999	0	0	0
GHCND:USC00412096	CRESSON 3 NW TX US	320	32.53333	-97.61667	19870512	9999	9999	0	0	0
GHCND:USC00412096	CRESSON 3 NW TX US	320	32.53333	-97.61667	19870513	9999	9999	0	0	0
GHCND:USC00412096	CRESSON 3 NW TX US	320	32.53333	-97.61667	19870514	9999	9999	0	0	0
GHCND:USC00412096	CRESSON 3 NW TX US	320	32.53333	-97.61667	19870515	9999	9999	71	0	0
GHCND:USC00412096	CRESSON 3 NW TX US	320	32.53333	-97.61667	19870516	9999	9999	193	0	0
GHCND:USC00412096	CRESSON 3 NW TX US	320	32.53333	-97.61667	19870517	9999	9999	0	0	0
GHCND:USC00412096	CRESSON 3 NW TX US	320	32.53333	-97.61667	19870518	9999	9999	0	0	0
GHCND:USC00412096	CRESSON 3 NW TX US	320	32.53333	-97.61667	19870519	9999	9999	0	0	0
GHCND:USC00412096	CRESSON 3 NW TX US	320	32.53333	-97.61667	19870520	9999	9999	114	0	0
GHCND:USC00412096	CRESSON 3 NW TX US	320	32.53333	-97.61667	19870521	9999	9999	0	0	0
GHCND:USC00412096	CRESSON 3 NW TX US	320	32.53333	-97.61667	19870522	9999	9999	25	0	0
GHCND:USC00412096	CRESSON 3 NW TX US	320	32.53333	-97.61667	19870523	9999	9999	0	0	0
GHCND:USC00412096	CRESSON 3 NW TX US	320	32.53333	-97.61667	19870524	9999	9999	224	0	0
GHCND:USC00412096	CRESSON 3 NW TX US	320	32.53333	-97.61667	19870525	9999	9999	5	0	0
GHCND:USC00412096	CRESSON 3 NW TX US	320	32.53333	-97.61667	19870526	9999	9999	0	0	0
GHCND:USC00412096	CRESSON 3 NW TX US	320	32.53333	-97.61667	19870527	9999	9999	0	0	0
GHCND:USC00412096	CRESSON 3 NW TX US	320	32.53333	-97.61667	19870528	9999	9999	0	0	0
GHCND:USC00412096	CRESSON 3 NW TX US	320	32.53333	-97.61667	19870529	9999	9999	663	0	0
GHCND:USC00412096	CRESSON 3 NW TX US	320	32.53333	-97.61667	19870530	9999	9999	5	0	0
GHCND:USC00412096	CRESSON 3 NW TX US	320	32.53333	-97.61667	19870531	9999	9999	0	0	0
GHCND:USC00412096	CRESSON 3 NW TX US	320	32.53333	-97.61667	19870601	9999	9999	0	0	0
GHCND:USC00412096	CRESSON 3 NW TX US	320	32.53333	-97.61667	19870602	9999	9999	0	0	0
GHCND:USC00412096	CRESSON 3 NW TX US	320	32.53333	-97.61667	19870603	9999	9999	30	0	0
GHCND:USC00412096	CRESSON 3 NW TX US	320	32.53333	-97.61667	19870604	9999	9999	25	0	0
GHCND:USC00412096	CRESSON 3 NW TX US	320	32.53333	-97.61667	19870605	9999	9999	0	0	0
GHCND:USC00412096	CRESSON 3 NW TX US	320	32.53333	-97.61667	19870606	9999	9999	0	0	0
GHCND:USC00412096	CRESSON 3 NW TX US	320	32.53333	-97.61667	19870607	9999	9999	0	0	0
GHCND:USC00412096	CRESSON 3 NW TX US	320	32.53333	-97.61667	19870608	9999	9999	0	0	0
GHCND:USC00412096	CRESSON 3 NW TX US	320	32.53333	-97.61667	19870609	9999	9999	56	0	0
GHCND:USC00412096	CRESSON 3 NW TX US	320	32.53333	-97.61667	19870610	9999	9999	284	0	0
GHCND:USC00412096	CRESSON 3 NW TX US	320	32.53333	-97.61667	19870611	9999	9999	0	0	0
GHCND:USC00412096	CRESSON 3 NW TX US	320	32.53333	-97.61667	19870612	9999	9999	163	0	0
GHCND:USC00412096	CRESSON 3 NW TX US	320	32.53333	-97.61667	19870613	9999	9999	196	0	0



STATION	STATION_NAME	ELEVATION	LATITUDE	LONGITUDE	DATE	DAPR	MDPR	PRCP	SNOW	SNWD	
GHCND:USC00412096	CRESSON 3 NW TX US	320	32.53333	-97.61667	19870614	9999	9999	0	0	0	
GHCND:USC00412096	CRESSON 3 NW TX US	320	32.53333	-97.61667	19870615	9999	9999	0	0	0	
GHCND:USC00412096	CRESSON 3 NW TX US	320	32.53333	-97.61667	19870616	9999	9999	0	0	0	
GHCND:USC00412096	CRESSON 3 NW TX US	320	32.53333	-97.61667	19870617	9999	9999	5	0	0	
GHCND:USC00412096	CRESSON 3 NW TX US	320	32.53333	-97.61667	19870618	9999	9999	0	0	0	
GHCND:USC00412096	CRESSON 3 NW TX US	320	32.53333	-97.61667	19870619	9999	9999	0	0	0	
GHCND:USC00412096	CRESSON 3 NW TX US	320	32.53333	-97.61667	19870620	9999	9999	114	0	0	
GHCND:USC00412096	CRESSON 3 NW TX US	320	32.53333	-97.61667	19870621	9999	9999	25	0	0	
GHCND:USC00412096	CRESSON 3 NW TX US	320	32.53333	-97.61667	19870622	9999	9999	0	0	0	
GHCND:USC00412096	CRESSON 3 NW TX US	320	32.53333	-97.61667	19870623	9999	9999	0	0	0	
GHCND:USC00412096	CRESSON 3 NW TX US	320	32.53333	-97.61667	19870624	9999	9999	0	0	0	
GHCND:USC00412096	CRESSON 3 NW TX US	320	32.53333	-97.61667	19870625	9999	9999	0	0	0	
GHCND:USC00412096	CRESSON 3 NW TX US	320	32.53333	-97.61667	19870626	9999	9999	0	0	0	
GHCND:USC00412096	CRESSON 3 NW TX US	320	32.53333	-97.61667	19870627	9999	9999	0	0	0	
GHCND:USC00412096	CRESSON 3 NW TX US	320	32.53333	-97.61667	19870628	9999	9999	0	0	0	
GHCND:USC00412096	CRESSON 3 NW TX US	320	32.53333	-97.61667	19870629	9999	9999	0	0	0	
GHCND:USC00412096	CRESSON 3 NW TX US	320	32.53333	-97.61667	19870630	9999	9999	89	0	0	
GHCND:USC00412096	CRESSON 3 NW TX US	320	32.53333	-97.61667	19870701	9999	9999	0	0	0	
GHCND:USC00412096	CRESSON 3 NW TX US	320	32.53333	-97.61667	19870702	9999	9999	0	0	0	
GHCND:USC00412096	CRESSON 3 NW TX US	320	32.53333	-97.61667	19870703	9999	9999	206	0	0	
GHCND:USC00412096	CRESSON 3 NW TX US	320	32.53333	-97.61667	19870704	9999	9999	0	0	0	
GHCND:USC00412096	CRESSON 3 NW TX US	320	32.53333	-97.61667	19870705	9999	9999	0	0	0	
GHCND:USC00412096	CRESSON 3 NW TX US	320	32.53333	-97.61667	19870706	9999	9999	0	0	0	
GHCND:USC00412096	CRESSON 3 NW TX US	320	32.53333	-97.61667	19870707	9999	9999	0	0	0	
GHCND:USC00412096	CRESSON 3 NW TX US	320	32.53333	-97.61667	19870708	9999	9999	0	0	0	
GHCND:USC00412096	CRESSON 3 NW TX US	320	32.53333	-97.61667	19870709	9999	9999	0	0	0	
GHCND:USC00412096	CRESSON 3 NW TX US	320	32.53333	-97.61667	19870710	9999	9999	0	0	0	
GHCND:USC00412096	CRESSON 3 NW TX US	320	32.53333	-97.61667	19870711	9999	9999	0	0	0	
GHCND:USC00412096	CRESSON 3 NW TX US	320	32.53333	-97.61667	19870712	9999	9999	0	0	0	
GHCND:USC00412096	CRESSON 3 NW TX US	320	32.53333	-97.61667	19870713	9999	9999	0	0	0	
GHCND:USC00412096	CRESSON 3 NW TX US	320	32.53333	-97.61667	19870714	9999	9999	0	0	0	
GHCND:USC00412096	CRESSON 3 NW TX US	320	32.53333	-97.61667	19870715	9999	9999	0	0	0	
GHCND:USC00412096	CRESSON 3 NW TX US	320	32.53333	-97.61667	19870716	9999	9999	0	0	0	
GHCND:USC00412096	CRESSON 3 NW TX US	320	32.53333	-97.61667	19870717	9999	9999	97	0	0	
GHCND:USC00412096	CRESSON 3 NW TX US	320	32.53333	-97.61667	19870718	9999	9999	0	0	0	
GHCND:USC00412096	CRESSON 3 NW TX US	320	32.53333	-97.61667	19870719	9999	9999	0	0	0	
GHCND:USC00412096	CRESSON 3 NW TX US	320	32.53333	-97.61667	19870720	9999	9999	0	0	0	
GHCND:USC00412096	CRESSON 3 NW TX US	320	32.53333	-97.61667	19870721	9999	9999	0	0	0	
GHCND:USC00412096	CRESSON 3 NW TX US	320	32.53333	-97.61667	19870722	9999	9999	0	0	0	
GHCND:USC00412096	CRESSON 3 NW TX US	320	32.53333	-97.61667	19870723	9999	9999	0	0	0	
GHCND:USC00412096	CRESSON 3 NW TX US	320	32.53333	-97.61667	19870724	9999	9999	0	0	0	







STATION	STATION_NAME	ELEVATION	LATITUDE	LONGITUDE	DATE	DAPR	MDPR	PRCP	SNOW	SNWD
GHCND:USC00412096	CRESSON 3 NW TX US	320	32.53333	-97.61667	19871125	9999	9999	127	0	0
GHCND:USC00412096	CRESSON 3 NW TX US	320	32.53333	-97.61667	19871126	9999	9999	0	0	0
GHCND:USC00412096	CRESSON 3 NW TX US	320	32.53333	-97.61667	19871127	9999	9999	56	0	0
GHCND:USC00412096	CRESSON 3 NW TX US	320	32.53333	-97.61667	19871128	9999	9999	0	0	0
GHCND:USC00412096	CRESSON 3 NW TX US	320	32.53333	-97.61667	19871129	9999	9999	0	0	0
GHCND:USC00412096	CRESSON 3 NW TX US	320	32.53333	-97.61667	19871130	9999	9999	0	0	0
GHCND:USC00412096	CRESSON 3 NW TX US	320	32.53333	-97.61667	19871201	9999	9999	0	0	0
GHCND:USC00412096	CRESSON 3 NW TX US	320	32.53333	-97.61667	19871202	9999	9999	0	0	0
GHCND:USC00412096	CRESSON 3 NW TX US	320	32.53333	-97.61667	19871203	9999	9999	0	0	0
GHCND:USC00412096	CRESSON 3 NW TX US	320	32.53333	-97.61667	19871204	9999	9999	0	0	0
GHCND:USC00412096	CRESSON 3 NW TX US	320	32.53333	-97.61667	19871205	9999	9999	0	0	0
GHCND:USC00412096	CRESSON 3 NW TX US	320	32.53333	-97.61667	19871206	9999	9999	15	0	0
GHCND:USC00412096	CRESSON 3 NW TX US	320	32.53333	-97.61667	19871207	9999	9999	0	0	0
GHCND:USC00412096	CRESSON 3 NW TX US	320	32.53333	-97.61667	19871208	9999	9999	0	0	0
GHCND:USC00412096	CRESSON 3 NW TX US	320	32.53333	-97.61667	19871209	9999	9999	0	0	0
GHCND:USC00412096	CRESSON 3 NW TX US	320	32.53333	-97.61667	19871210	9999	9999	0	0	0
GHCND:USC00412096	CRESSON 3 NW TX US	320	32.53333	-97.61667	19871211	9999	9999	0	0	0
GHCND:USC00412096	CRESSON 3 NW TX US	320	32.53333	-97.61667	19871212	9999	9999	0	0	0
GHCND:USC00412096	CRESSON 3 NW TX US	320	32.53333	-97.61667	19871213	9999	9999	0	0	0
GHCND:USC00412096	CRESSON 3 NW TX US	320	32.53333	-97.61667	19871214	9999	9999	84	0	0
GHCND:USC00412096	CRESSON 3 NW TX US	320	32.53333	-97.61667	19871215	9999	9999	0	0	0
GHCND:USC00412096	CRESSON 3 NW TX US	320	32.53333	-97.61667	19871216	9999	9999	0	0	0
GHCND:USC00412096	CRESSON 3 NW TX US	320	32.53333	-97.61667	19871217	9999	9999	0	0	0
GHCND:USC00412096	CRESSON 3 NW TX US	320	32.53333	-97.61667	19871218	9999	9999	5	0	0
GHCND:USC00412096	CRESSON 3 NW TX US	320	32.53333	-97.61667	19871219	9999	9999	117	0	0
GHCND:USC00412096	CRESSON 3 NW TX US	320	32.53333	-97.61667	19871220	9999	9999	173	0	0
GHCND:USC00412096	CRESSON 3 NW TX US	320	32.53333	-97.61667	19871221	9999	9999	0	0	0
GHCND:USC00412096	CRESSON 3 NW TX US	320	32.53333	-97.61667	19871222	9999	9999	0	0	0
GHCND:USC00412096	CRESSON 3 NW TX US	320	32.53333	-97.61667	19871223	9999	9999	0	0	0
GHCND:USC00412096	CRESSON 3 NW TX US	320	32.53333	-97.61667	19871224	9999	9999	20	0	0
GHCND:USC00412096	CRESSON 3 NW TX US	320	32.53333	-97.61667	19871225	9999	9999	28	0	0
GHCND:USC00412096	CRESSON 3 NW TX US	320	32.53333	-97.61667	19871226	9999	9999	279	0	0
GHCND:USC00412096	CRESSON 3 NW TX US	320	32.53333	-97.61667	19871227	9999	9999	5	0	0
GHCND:USC00412096	CRESSON 3 NW TX US	320	32.53333	-97.61667	19871228	9999	9999	0	0	0
GHCND:USC00412096	CRESSON 3 NW TX US	320	32.53333	-97.61667	19871229	9999	9999	0	0	0
GHCND:USC00412096	CRESSON 3 NW TX US	320	32.53333	-97.61667	19871230	9999	9999	0	0	0
GHCND:USC00412096	CRESSON 3 NW TX US	320	32.53333	-97.61667	19871231	9999	9999	0	0	0
GHCND:USC00412096	CRESSON 3 NW TX US	320	32.53333	-97.61667	19880101	9999	9999	0	0	0
GHCND:USC00412096	CRESSON 3 NW TX US	320	32.53333	-97.61667	19880102	9999	9999	0	0	0
GHCND:USC00412096	CRESSON 3 NW TX US	320	32.53333	-97.61667	19880103	9999	9999	0	0	0
GHCND:USC00412096	CRESSON 3 NW TX US	320	32.53333	-97.61667	19880104	9999	9999	0	0	0





STATION	STATION_NAME	ELEVATION	LATITUDE	LONGITUDE	DATE	DAPR	MDPR	PRCP	SNOW	SNWD	
GHCND:USC00412096	CRESSON 3 NW TX US	320	32.53333	-97.61667	19880327	9999	9999	0	0	0	
GHCND:USC00412096	CRESSON 3 NW TX US	320	32.53333	-97.61667	19880328	9999	9999	0	0	0	
GHCND:USC00412096	CRESSON 3 NW TX US	320	32.53333	-97.61667	19880329	9999	9999	0	0	0	
GHCND:USC00412096	CRESSON 3 NW TX US	320	32.53333	-97.61667	19880330	9999	9999	25	0	0	
GHCND:USC00412096	CRESSON 3 NW TX US	320	32.53333	-97.61667	19880331	9999	9999	0	0	0	
GHCND:USC00412096	CRESSON 3 NW TX US	320	32.53333	-97.61667	19880401	9999	9999	25	0	0	
GHCND:USC00412096	CRESSON 3 NW TX US	320	32.53333	-97.61667	19880402	9999	9999	28	0	0	
GHCND:USC00412096	CRESSON 3 NW TX US	320	32.53333	-97.61667	19880403	9999	9999	0	0	0	
GHCND:USC00412096	CRESSON 3 NW TX US	320	32.53333	-97.61667	19880404	9999	9999	0	0	0	
GHCND:USC00412096	CRESSON 3 NW TX US	320	32.53333	-97.61667	19880405	9999	9999	0	0	0	
GHCND:USC00412096	CRESSON 3 NW TX US	320	32.53333	-97.61667	19880406	9999	9999	0	0	0	
GHCND:USC00412096	CRESSON 3 NW TX US	320	32.53333	-97.61667	19880407	9999	9999	0	0	0	
GHCND:USC00412096	CRESSON 3 NW TX US	320	32.53333	-97.61667	19880408	9999	9999	0	0	0	
GHCND:USC00412096	CRESSON 3 NW TX US	320	32.53333	-97.61667	19880409	9999	9999	0	0	0	
GHCND:USC00412096	CRESSON 3 NW TX US	320	32.53333	-97.61667	19880410	9999	9999	25	0	0	
GHCND:USC00412096	CRESSON 3 NW TX US	320	32.53333	-97.61667	19880411	9999	9999	0	0	0	
GHCND:USC00412096	CRESSON 3 NW TX US	320	32.53333	-97.61667	19880412	9999	9999	0	0	0	
GHCND:USC00412096	CRESSON 3 NW TX US	320	32.53333	-97.61667	19880413	9999	9999	0	0	0	
GHCND:USC00412096	CRESSON 3 NW TX US	320	32.53333	-97.61667	19880414	9999	9999	0	0	0	
GHCND:USC00412096	CRESSON 3 NW TX US	320	32.53333	-97.61667	19880415	9999	9999	0	0	0	
GHCND:USC00412096	CRESSON 3 NW TX US	320	32.53333	-97.61667	19880416	9999	9999	0	0	0	
GHCND:USC00412096	CRESSON 3 NW TX US	320	32.53333	-97.61667	19880417	9999	9999	0	0	0	
GHCND:USC00412096	CRESSON 3 NW TX US	320	32.53333	-97.61667	19880418	9999	9999	140	0	0	
GHCND:USC00412096	CRESSON 3 NW TX US	320	32.53333	-97.61667	19880419	9999	9999	0	0	0	
GHCND:USC00412096	CRESSON 3 NW TX US	320	32.53333	-97.61667	19880420	9999	9999	0	0	0	
GHCND:USC00412096	CRESSON 3 NW TX US	320	32.53333	-97.61667	19880421	9999	9999	0	0	0	
GHCND:USC00412096	CRESSON 3 NW TX US	320	32.53333	-97.61667	19880422	9999	9999	0	0	0	
GHCND:USC00412096	CRESSON 3 NW TX US	320	32.53333	-97.61667	19880423	9999	9999	18	0	0	
GHCND:USC00412096	CRESSON 3 NW TX US	320	32.53333	-97.61667	19880424	9999	9999	0	0	0	
GHCND:USC00412096	CRESSON 3 NW TX US	320	32.53333	-97.61667	19880425	9999	9999	43	0	0	
GHCND:USC00412096	CRESSON 3 NW TX US	320	32.53333	-97.61667	19880426	9999	9999	0	0	0	
GHCND:USC00412096	CRESSON 3 NW TX US	320	32.53333	-97.61667	19880427	9999	9999	0	0	0	
GHCND:USC00412096	CRESSON 3 NW TX US	320	32.53333	-97.61667	19880428	9999	9999	0	0	0	
GHCND:USC00412096	CRESSON 3 NW TX US	320	32.53333	-97.61667	19880429	9999	9999	41	0	0	
GHCND:USC00412096	CRESSON 3 NW TX US	320	32.53333	-97.61667	19880430	9999	9999	10	0	0	
GHCND:USC00412096	CRESSON 3 NW TX US	320	32.53333	-97.61667	19880501	9999	9999	0	0	0	
GHCND:USC00412096	CRESSON 3 NW TX US	320	32.53333	-97.61667	19880502	9999	9999	0	0	0	
GHCND:USC00412096	CRESSON 3 NW TX US	320	32.53333	-97.61667	19880503	9999	9999	0	0	0	
GHCND:USC00412096	CRESSON 3 NW TX US	320	32.53333	-97.61667	19880504	9999	9999	0	0	0	
GHCND:USC00412096	CRESSON 3 NW TX US	320	32.53333	-97.61667	19880505	9999	9999	0	0	0	
GHCND:USC00412096	CRESSON 3 NW TX US	320	32.53333	-97.61667	19880506	9999	9999	0	0	0	



STATION	STATION_NAME	ELEVATION	LATITUDE	LONGITUDE	DATE	DAPR	MDPR	PRCP	SNOW	SNWD	
GHCND:USC00412096	CRESSON 3 NW TX US	320	32.53333	-97.61667	19880507	9999	9999	0	0	0	
GHCND:USC00412096	CRESSON 3 NW TX US	320	32.53333	-97.61667	19880508	9999	9999	86	0	0	
GHCND:USC00412096	CRESSON 3 NW TX US	320	32.53333	-97.61667	19880509	9999	9999	0	0	0	
GHCND:USC00412096	CRESSON 3 NW TX US	320	32.53333	-97.61667	19880510	9999	9999	0	0	0	
GHCND:USC00412096	CRESSON 3 NW TX US	320	32.53333	-97.61667	19880511	9999	9999	0	0	0	
GHCND:USC00412096	CRESSON 3 NW TX US	320	32.53333	-97.61667	19880512	9999	9999	0	0	0	
GHCND:USC00412096	CRESSON 3 NW TX US	320	32.53333	-97.61667	19880513	9999	9999	0	0	0	
GHCND:USC00412096	CRESSON 3 NW TX US	320	32.53333	-97.61667	19880514	9999	9999	0	0	0	
GHCND:USC00412096	CRESSON 3 NW TX US	320	32.53333	-97.61667	19880515	9999	9999	0	0	0	
GHCND:USC00412096	CRESSON 3 NW TX US	320	32.53333	-97.61667	19880516	9999	9999	81	0	0	
GHCND:USC00412096	CRESSON 3 NW TX US	320	32.53333	-97.61667	19880517	9999	9999	0	0	0	
GHCND:USC00412096	CRESSON 3 NW TX US	320	32.53333	-97.61667	19880518	9999	9999	0	0	0	
GHCND:USC00412096	CRESSON 3 NW TX US	320	32.53333	-97.61667	19880519	9999	9999	0	0	0	
GHCND:USC00412096	CRESSON 3 NW TX US	320	32.53333	-97.61667	19880520	9999	9999	0	0	0	
GHCND:USC00412096	CRESSON 3 NW TX US	320	32.53333	-97.61667	19880521	9999	9999	206	0	0	
GHCND:USC00412096	CRESSON 3 NW TX US	320	32.53333	-97.61667	19880522	9999	9999	0	0	0	
GHCND:USC00412096	CRESSON 3 NW TX US	320	32.53333	-97.61667	19880523	9999	9999	0	0	0	
GHCND:USC00412096	CRESSON 3 NW TX US	320	32.53333	-97.61667	19880524	9999	9999	0	0	0	
GHCND:USC00412096	CRESSON 3 NW TX US	320	32.53333	-97.61667	19880525	9999	9999	0	0	0	
GHCND:USC00412096	CRESSON 3 NW TX US	320	32.53333	-97.61667	19880526	9999	9999	0	0	0	
GHCND:USC00412096	CRESSON 3 NW TX US	320	32.53333	-97.61667	19880527	9999	9999	0	0	0	
GHCND:USC00412096	CRESSON 3 NW TX US	320	32.53333	-97.61667	19880528	9999	9999	0	0	0	
GHCND:USC00412096	CRESSON 3 NW TX US	320	32.53333	-97.61667	19880529	9999	9999	0	0	0	
GHCND:USC00412096	CRESSON 3 NW TX US	320	32.53333	-97.61667	19880530	9999	9999	0	0	0	
GHCND:USC00412096	CRESSON 3 NW TX US	320	32.53333	-97.61667	19880531	9999	9999	33	0	0	
GHCND:USC00412096	CRESSON 3 NW TX US	320	32.53333	-97.61667	19880601	9999	9999	686	0	0	
GHCND:USC00412096	CRESSON 3 NW TX US	320	32.53333	-97.61667	19880602	9999	9999	10	0	0	
GHCND:USC00412096	CRESSON 3 NW TX US	320	32.53333	-97.61667	19880603	9999	9999	450	0	0	
GHCND:USC00412096	CRESSON 3 NW TX US	320	32.53333	-97.61667	19880604	9999	9999	0	0	0	
GHCND:USC00412096	CRESSON 3 NW TX US	320	32.53333	-97.61667	19880605	9999	9999	0	0	0	
GHCND:USC00412096	CRESSON 3 NW TX US	320	32.53333	-97.61667	19880606	9999	9999	0	0	0	
GHCND:USC00412096	CRESSON 3 NW TX US	320	32.53333	-97.61667	19880607	9999	9999	0	0	0	
GHCND:USC00412096	CRESSON 3 NW TX US	320	32.53333	-97.61667	19880608	9999	9999	0	0	0	
GHCND:USC00412096	CRESSON 3 NW TX US	320	32.53333	-97.61667	19880609	9999	9999	0	0	0	
GHCND:USC00412096	CRESSON 3 NW TX US	320	32.53333	-97.61667	19880610	9999	9999	0	0	0	
GHCND:USC00412096	CRESSON 3 NW TX US	320	32.53333	-97.61667	19880611	9999	9999	0	0	0	
GHCND:USC00412096	CRESSON 3 NW TX US	320	32.53333	-97.61667	19880612	9999	9999	0	0	0	
GHCND:USC00412096	CRESSON 3 NW TX US	320	32.53333	-97.61667	19880613	9999	9999	0	0	0	
GHCND:USC00412096	CRESSON 3 NW TX US	320	32.53333	-97.61667	19880614	9999	9999	0	0	0	
GHCND:USC00412096	CRESSON 3 NW TX US	320	32.53333	-97.61667	19880615	9999	9999	0	0	0	
GHCND:USC00412096	CRESSON 3 NW TX US	320	32.53333	-97.61667	19880616	9999	9999	0	0	0	

STATION	STATION_NAME	ELEVATION	LATITUDE	LONGITUDE	DATE	DAPR	MDPR	PRCP	SNOW	SNWD
GHCND:USC00412096	CRESSON 3 NW TX US	320	32.53333	-97.61667	19880617	9999	9999	36	0	0
GHCND:USC00412096	CRESSON 3 NW TX US	320	32.53333	-97.61667	19880618	9999	9999	0	0	0
GHCND:USC00412096	CRESSON 3 NW TX US	320	32.53333	-97.61667	19880619	9999	9999	0	0	0
GHCND:USC00412096	CRESSON 3 NW TX US	320	32.53333	-97.61667	19880620	9999	9999	0	0	0
GHCND:USC00412096	CRESSON 3 NW TX US	320	32.53333	-97.61667	19880621	9999	9999	0	0	0
GHCND:USC00412096	CRESSON 3 NW TX US	320	32.53333	-97.61667	19880622	9999	9999	0	0	0
GHCND:USC00412096	CRESSON 3 NW TX US	320	32.53333	-97.61667	19880623	9999	9999	0	0	0
GHCND:USC00412096	CRESSON 3 NW TX US	320	32.53333	-97.61667	19880624	9999	9999	0	0	0
GHCND:USC00412096	CRESSON 3 NW TX US	320	32.53333	-97.61667	19880625	9999	9999	0	0	0
GHCND:USC00412096	CRESSON 3 NW TX US	320	32.53333	-97.61667	19880626	9999	9999	38	0	0
GHCND:USC00412096	CRESSON 3 NW TX US	320	32.53333	-97.61667	19880627	9999	9999	0	0	0
GHCND:USC00412096	CRESSON 3 NW TX US	320	32.53333	-97.61667	19880628	9999	9999	0	0	0
GHCND:USC00412096	CRESSON 3 NW TX US	320	32.53333	-97.61667	19880629	9999	9999	76	0	0
GHCND:USC00412096	CRESSON 3 NW TX US	320	32.53333	-97.61667	19880630	9999	9999	0	0	0
GHCND:USC00412096	CRESSON 3 NW TX US	320	32.53333	-97.61667	19880701	9999	9999	0	0	0
GHCND:USC00412096	CRESSON 3 NW TX US	320	32.53333	-97.61667	19880702	9999	9999	0	0	0
GHCND:USC00412096	CRESSON 3 NW TX US	320	32.53333	-97.61667	19880703	9999	9999	0	0	0
GHCND:USC00412096	CRESSON 3 NW TX US	320	32.53333	-97.61667	19880704	9999	9999	8	0	0
GHCND:USC00412096	CRESSON 3 NW TX US	320	32.53333	-97.61667	19880705	9999	9999	43	0	0
GHCND:USC00412096	CRESSON 3 NW TX US	320	32.53333	-97.61667	19880706	9999	9999	18	0	0
GHCND:USC00412096	CRESSON 3 NW TX US	320	32.53333	-97.61667	19880707	9999	9999	0	0	0
GHCND:USC00412096	CRESSON 3 NW TX US	320	32.53333	-97.61667	19880708	9999	9999	0	0	0
GHCND:USC00412096	CRESSON 3 NW TX US	320	32.53333	-97.61667	19880709	9999	9999	0	0	0
GHCND:USC00412096	CRESSON 3 NW TX US	320	32.53333	-97.61667	19880710	9999	9999	0	0	0
GHCND:USC00412096	CRESSON 3 NW TX US	320	32.53333	-97.61667	19880711	9999	9999	51	0	0
GHCND:USC00412096	CRESSON 3 NW TX US	320	32.53333	-97.61667	19880712	9999	9999	160	0	0
GHCND:USC00412096	CRESSON 3 NW TX US	320	32.53333	-97.61667	19880713	9999	9999	38	0	0
GHCND:USC00412096	CRESSON 3 NW TX US	320	32.53333	-97.61667	19880714	9999	9999	0	0	0
GHCND:USC00412096	CRESSON 3 NW TX US	320	32.53333	-97.61667	19880715	9999	9999	0	0	0
GHCND:USC00412096	CRESSON 3 NW TX US	320	32.53333	-97.61667	19880716	9999	9999	0	0	0
GHCND:USC00412096	CRESSON 3 NW TX US	320	32.53333	-97.61667	19880717	9999	9999	0	0	0
GHCND:USC00412096	CRESSON 3 NW TX US	320	32.53333	-97.61667	19880718	9999	9999	0	0	0
GHCND:USC00412096	CRESSON 3 NW TX US	320	32.53333	-97.61667	19880719	9999	9999	0	0	0
GHCND:USC00412096	CRESSON 3 NW TX US	320	32.53333	-97.61667	19880720	9999	9999	5	0	0
GHCND:USC00412096	CRESSON 3 NW TX US	320	32.53333	-97.61667	19880721	9999	9999	0	0	0
GHCND:USC00412096	CRESSON 3 NW TX US	320	32.53333	-97.61667	19880722	9999	9999	0	0	0
GHCND:USC00412096	CRESSON 3 NW TX US	320	32.53333	-97.61667	19880723	9999	9999	0	0	0
GHCND:USC00412096	CRESSON 3 NW TX US	320	32.53333	-97.61667	19880724	9999	9999	0	0	0
GHCND:USC00412096	CRESSON 3 NW TX US	320	32.53333	-97.61667	19880725	9999	9999	0	0	0
GHCND:USC00412096	CRESSON 3 NW TX US	320	32.53333	-97.61667	19880726	9999	9999	0	0	0
GHCND:USC00412096	CRESSON 3 NW TX US	320	32.53333	-97.61667	19880727	9999	9999	0	0	0









STATION	STATION_NAME	ELEVATION	LATITUDE	LONGITUDE	DATE	DAPR	MDPR	PRCP	SNOW	SNWD	
GHCND:USC00412096	CRESSON 3 NW TX US	320	32.53333	-97.61667	19890108	9999	9999	0	0	0	
GHCND:USC00412096	CRESSON 3 NW TX US	320	32.53333	-97.61667	19890109	9999	9999	15	0	0	
GHCND:USC00412096	CRESSON 3 NW TX US	320	32.53333	-97.61667	19890110	9999	9999	0	0	0	
GHCND:USC00412096	CRESSON 3 NW TX US	320	32.53333	-97.61667	19890111	9999	9999	0	0	0	
GHCND:USC00412096	CRESSON 3 NW TX US	320	32.53333	-97.61667	19890112	9999	9999	0	0	0	
GHCND:USC00412096	CRESSON 3 NW TX US	320	32.53333	-97.61667	19890113	9999	9999	41	0	0	
GHCND:USC00412096	CRESSON 3 NW TX US	320	32.53333	-97.61667	19890114	9999	9999	23	0	0	
GHCND:USC00412096	CRESSON 3 NW TX US	320	32.53333	-97.61667	19890115	9999	9999	3	0	0	
GHCND:USC00412096	CRESSON 3 NW TX US	320	32.53333	-97.61667	19890116	9999	9999	0	0	0	
GHCND:USC00412096	CRESSON 3 NW TX US	320	32.53333	-97.61667	19890117	9999	9999	0	0	0	
GHCND:USC00412096	CRESSON 3 NW TX US	320	32.53333	-97.61667	19890118	9999	9999	0	0	0	
GHCND:USC00412096	CRESSON 3 NW TX US	320	32.53333	-97.61667	19890119	9999	9999	0	0	0	
GHCND:USC00412096	CRESSON 3 NW TX US	320	32.53333	-97.61667	19890120	9999	9999	0	0	0	
GHCND:USC00412096	CRESSON 3 NW TX US	320	32.53333	-97.61667	19890121	9999	9999	0	0	0	
GHCND:USC00412096	CRESSON 3 NW TX US	320	32.53333	-97.61667	19890122	9999	9999	0	0	0	
GHCND:USC00412096	CRESSON 3 NW TX US	320	32.53333	-97.61667	19890123	9999	9999	0	0	0	
GHCND:USC00412096	CRESSON 3 NW TX US	320	32.53333	-97.61667	19890124	9999	9999	0	0	0	
GHCND:USC00412096	CRESSON 3 NW TX US	320	32.53333	-97.61667	19890125	9999	9999	0	0	0	
GHCND:USC00412096	CRESSON 3 NW TX US	320	32.53333	-97.61667	19890126	9999	9999	196	0	0	
GHCND:USC00412096	CRESSON 3 NW TX US	320	32.53333	-97.61667	19890127	9999	9999	0	0	0	
GHCND:USC00412096	CRESSON 3 NW TX US	320	32.53333	-97.61667	19890128	9999	9999	259	0	0	
GHCND:USC00412096	CRESSON 3 NW TX US	320	32.53333	-97.61667	19890129	9999	9999	114	0	0	
GHCND:USC00412096	CRESSON 3 NW TX US	320	32.53333	-97.61667	19890130	9999	9999	3	0	0	
GHCND:USC00412096	CRESSON 3 NW TX US	320	32.53333	-97.61667	19890131	9999	9999	0	0	0	
GHCND:USC00412096	CRESSON 3 NW TX US	320	32.53333	-97.61667	19890201	9999	9999	0	0	0	
GHCND:USC00412096	CRESSON 3 NW TX US	320	32.53333	-97.61667	19890202	9999	9999	3	0	0	
GHCND:USC00412096	CRESSON 3 NW TX US	320	32.53333	-97.61667	19890203	9999	9999	119	9999	9999	
GHCND:USC00412096	CRESSON 3 NW TX US	320	32.53333	-97.61667	19890204	9999	9999	0	0	9999	
GHCND:USC00412096	CRESSON 3 NW TX US	320	32.53333	-97.61667	19890205	9999	9999	0	0	9999	
GHCND:USC00412096	CRESSON 3 NW TX US	320	32.53333	-97.61667	19890206	9999	9999	0	0	0	
GHCND:USC00412096	CRESSON 3 NW TX US	320	32.53333	-97.61667	19890207	9999	9999	0	0	0	
GHCND:USC00412096	CRESSON 3 NW TX US	320	32.53333	-97.61667	19890208	9999	9999	0	0	0	
GHCND:USC00412096	CRESSON 3 NW TX US	320	32.53333	-97.61667	19890209	9999	9999	0	0	0	
GHCND:USC00412096	CRESSON 3 NW TX US	320	32.53333	-97.61667	19890210	9999	9999	0	0	0	
GHCND:USC00412096	CRESSON 3 NW TX US	320	32.53333	-97.61667	19890211	9999	9999	0	0	0	
GHCND:USC00412096	CRESSON 3 NW TX US	320	32.53333	-97.61667	19890212	9999	9999	5	0	0	
GHCND:USC00412096	CRESSON 3 NW TX US	320	32.53333	-97.61667	19890213	9999	9999	33	0	0	
GHCND:USC00412096	CRESSON 3 NW TX US	320	32.53333	-97.61667	19890214	9999	9999	0	0	0	
GHCND:USC00412096	CRESSON 3 NW TX US	320	32.53333	-97.61667	19890215	9999	9999	124	0	0	
GHCND:USC00412096	CRESSON 3 NW TX US	320	32.53333	-97.61667	19890216	9999	9999	74	0	0	
GHCND:USC00412096	CRESSON 3 NW TX US	320	32.53333	-97.61667	19890217	9999	9999	343	0	0	

STATION	STATION_NAME	ELEVATION	LATITUDE	LONGITUDE	DATE	DAPR	MDPR	PRCP	SNOW	SNWD
GHCND:USC00412096	CRESSON 3 NW TX US	320	32.53333	-97.61667	19890218	9999	9999	160	0	0
GHCND:USC00412096	CRESSON 3 NW TX US	320	32.53333	-97.61667	19890219	9999	9999	0	0	0
GHCND:USC00412096	CRESSON 3 NW TX US	320	32.53333	-97.61667	19890220	9999	9999	8	0	0
GHCND:USC00412096	CRESSON 3 NW TX US	320	32.53333	-97.61667	19890221	9999	9999	0	0	0
GHCND:USC00412096	CRESSON 3 NW TX US	320	32.53333	-97.61667	19890222	9999	9999	0	0	0
GHCND:USC00412096	CRESSON 3 NW TX US	320	32.53333	-97.61667	19890223	9999	9999	0	0	0
GHCND:USC00412096	CRESSON 3 NW TX US	320	32.53333	-97.61667	19890224	9999	9999	0	0	0
GHCND:USC00412096	CRESSON 3 NW TX US	320	32.53333	-97.61667	19890225	9999	9999	0	0	0
GHCND:USC00412096	CRESSON 3 NW TX US	320	32.53333	-97.61667	19890226	9999	9999	0	0	0
GHCND:USC00412096	CRESSON 3 NW TX US	320	32.53333	-97.61667	19890227	9999	9999	0	0	0
GHCND:USC00412096	CRESSON 3 NW TX US	320	32.53333	-97.61667	19890228	9999	9999	0	0	0
GHCND:USC00412096	CRESSON 3 NW TX US	320	32.53333	-97.61667	19890301	9999	9999	0	0	0
GHCND:USC00412096	CRESSON 3 NW TX US	320	32.53333	-97.61667	19890302	9999	9999	0	0	0
GHCND:USC00412096	CRESSON 3 NW TX US	320	32.53333	-97.61667	19890303	9999	9999	0	0	0
GHCND:USC00412096	CRESSON 3 NW TX US	320	32.53333	-97.61667	19890304	9999	9999	8	0	0
GHCND:USC00412096	CRESSON 3 NW TX US	320	32.53333	-97.61667	19890305	9999	9999	272	0	0
GHCND:USC00412096	CRESSON 3 NW TX US	320	32.53333	-97.61667	19890306	9999	9999	0	0	0
GHCND:USC00412096	CRESSON 3 NW TX US	320	32.53333	-97.61667	19890307	9999	9999	0	0	0
GHCND:USC00412096	CRESSON 3 NW TX US	320	32.53333	-97.61667	19890308	9999	9999	0	0	0
GHCND:USC00412096	CRESSON 3 NW TX US	320	32.53333	-97.61667	19890309	9999	9999	0	0	0
GHCND:USC00412096	CRESSON 3 NW TX US	320	32.53333	-97.61667	19890310	9999	9999	0	0	0
GHCND:USC00412096	CRESSON 3 NW TX US	320	32.53333	-97.61667	19890311	9999	9999	0	0	0
GHCND:USC00412096	CRESSON 3 NW TX US	320	32.53333	-97.61667	19890312	9999	9999	0	0	0
GHCND:USC00412096	CRESSON 3 NW TX US	320	32.53333	-97.61667	19890313	9999	9999	0	0	0
GHCND:USC00412096	CRESSON 3 NW TX US	320	32.53333	-97.61667	19890314	9999	9999	0	0	0
GHCND:USC00412096	CRESSON 3 NW TX US	320	32.53333	-97.61667	19890315	9999	9999	0	0	0
GHCND:USC00412096	CRESSON 3 NW TX US	320	32.53333	-97.61667	19890316	9999	9999	0	0	0
GHCND:USC00412096	CRESSON 3 NW TX US	320	32.53333	-97.61667	19890317	9999	9999	0	0	0
GHCND:USC00412096	CRESSON 3 NW TX US	320	32.53333	-97.61667	19890318	9999	9999	0	0	0
GHCND:USC00412096	CRESSON 3 NW TX US	320	32.53333	-97.61667	19890319	9999	9999	0	0	0
GHCND:USC00412096	CRESSON 3 NW TX US	320	32.53333	-97.61667	19890320	9999	9999	0	0	0
GHCND:USC00412096	CRESSON 3 NW TX US	320	32.53333	-97.61667	19890321	9999	9999	43	0	0
GHCND:USC00412096	CRESSON 3 NW TX US	320	32.53333	-97.61667	19890322	9999	9999	46	0	0
GHCND:USC00412096	CRESSON 3 NW TX US	320	32.53333	-97.61667	19890323	9999	9999	0	0	0
GHCND:USC00412096	CRESSON 3 NW TX US	320	32.53333	-97.61667	19890324	9999	9999	0	0	0
GHCND:USC00412096	CRESSON 3 NW TX US	320	32.53333	-97.61667	19890325	9999	9999	0	0	0
GHCND:USC00412096	CRESSON 3 NW TX US	320	32.53333	-97.61667	19890326	9999	9999	0	0	0
GHCND:USC00412096	CRESSON 3 NW TX US	320	32.53333	-97.61667	19890327	9999	9999	0	0	0
GHCND:USC00412096	CRESSON 3 NW TX US	320	32.53333	-97.61667	19890328	9999	9999	1019	0	0
GHCND:USC00412096	CRESSON 3 NW TX US	320	32.53333	-97.61667	19890329	9999	9999	185	0	0
GHCND:USC00412096	CRESSON 3 NW TX US	320	32.53333	-97.61667	19890330	9999	9999	5	0	0





STATION	STATION_NAME	ELEVATION	LATITUDE	LONGITUDE	DATE	DAPR	MDPR	PRCP	SNOW	SNWD
GHCND:USC00412096	CRESSON 3 NW TX US	320	32.53333	-97.61667	19890511	9999	9999	0	0	0
GHCND:USC00412096	CRESSON 3 NW TX US	320	32.53333	-97.61667	19890512	9999	9999	0	0	0
GHCND:USC00412096	CRESSON 3 NW TX US	320	32.53333	-97.61667	19890513	9999	9999	127	0	0
GHCND:USC00412096	CRESSON 3 NW TX US	320	32.53333	-97.61667	19890514	9999	9999	8	0	0
GHCND:USC00412096	CRESSON 3 NW TX US	320	32.53333	-97.61667	19890515	9999	9999	0	0	0
GHCND:USC00412096	CRESSON 3 NW TX US	320	32.53333	-97.61667	19890516	9999	9999	56	0	0
GHCND:USC00412096	CRESSON 3 NW TX US	320	32.53333	-97.61667	19890517	9999	9999	1430	0	0
GHCND:USC00412096	CRESSON 3 NW TX US	320	32.53333	-97.61667	19890518	9999	9999	23	0	0
GHCND:USC00412096	CRESSON 3 NW TX US	320	32.53333	-97.61667	19890519	9999	9999	0	0	0
GHCND:USC00412096	CRESSON 3 NW TX US	320	32.53333	-97.61667	19890520	9999	9999	0	0	0
GHCND:USC00412096	CRESSON 3 NW TX US	320	32.53333	-97.61667	19890521	9999	9999	0	0	0
GHCND:USC00412096	CRESSON 3 NW TX US	320	32.53333	-97.61667	19890522	9999	9999	0	0	0
GHCND:USC00412096	CRESSON 3 NW TX US	320	32.53333	-97.61667	19890523	9999	9999	0	0	0
GHCND:USC00412096	CRESSON 3 NW TX US	320	32.53333	-97.61667	19890524	9999	9999	0	0	0
GHCND:USC00412096	CRESSON 3 NW TX US	320	32.53333	-97.61667	19890525	9999	9999	0	0	0
GHCND:USC00412096	CRESSON 3 NW TX US	320	32.53333	-97.61667	19890526	9999	9999	0	0	0
GHCND:USC00412096	CRESSON 3 NW TX US	320	32.53333	-97.61667	19890527	9999	9999	0	0	0
GHCND:USC00412096	CRESSON 3 NW TX US	320	32.53333	-97.61667	19890528	9999	9999	0	0	0
GHCND:USC00412096	CRESSON 3 NW TX US	320	32.53333	-97.61667	19890529	9999	9999	0	0	0
GHCND:USC00412096	CRESSON 3 NW TX US	320	32.53333	-97.61667	19890530	9999	9999	0	0	0
GHCND:USC00412096	CRESSON 3 NW TX US	320	32.53333	-97.61667	19890531	9999	9999	0	0	0
GHCND:USC00412096	CRESSON 3 NW TX US	320	32.53333	-97.61667	19890601	9999	9999	0	0	0
GHCND:USC00412096	CRESSON 3 NW TX US	320	32.53333	-97.61667	19890602	9999	9999	0	0	0
GHCND:USC00412096	CRESSON 3 NW TX US	320	32.53333	-97.61667	19890603	9999	9999	142	0	0
GHCND:USC00412096	CRESSON 3 NW TX US	320	32.53333	-97.61667	19890604	9999	9999	475	0	0
GHCND:USC00412096	CRESSON 3 NW TX US	320	32.53333	-97.61667	19890605	9999	9999	155	0	0
GHCND:USC00412096	CRESSON 3 NW TX US	320	32.53333	-97.61667	19890606	9999	9999	0	0	0
GHCND:USC00412096	CRESSON 3 NW TX US	320	32.53333	-97.61667	19890607	9999	9999	183	0	0
GHCND:USC00412096	CRESSON 3 NW TX US	320	32.53333	-97.61667	19890608	9999	9999	218	0	0
GHCND:USC00412096	CRESSON 3 NW TX US	320	32.53333	-97.61667	19890609	9999	9999	0	0	0
GHCND:USC00412096	CRESSON 3 NW TX US	320	32.53333	-97.61667	19890610	9999	9999	13	0	0
GHCND:USC00412096	CRESSON 3 NW TX US	320	32.53333	-97.61667	19890611	9999	9999	277	0	0
GHCND:USC00412096	CRESSON 3 NW TX US	320	32.53333	-97.61667	19890612	9999	9999	302	0	0
GHCND:USC00412096	CRESSON 3 NW TX US	320	32.53333	-97.61667	19890613	9999	9999	437	0	0
GHCND:USC00412096	CRESSON 3 NW TX US	320	32.53333	-97.61667	19890614	9999	9999	259	0	0
GHCND:USC00412096	CRESSON 3 NW TX US	320	32.53333	-97.61667	19890615	9999	9999	74	0	0
GHCND:USC00412096	CRESSON 3 NW TX US	320	32.53333	-97.61667	19890616	9999	9999	0	0	0
GHCND:USC00412096	CRESSON 3 NW TX US	320	32.53333	-97.61667	19890617	9999	9999	0	0	0
GHCND:USC00412096	CRESSON 3 NW TX US	320	32.53333	-97.61667	19890618	9999	9999	0	0	0
GHCND:USC00412096	CRESSON 3 NW TX US	320	32.53333	-97.61667	19890619	9999	9999	0	0	0
GHCND:USC00412096	CRESSON 3 NW TX US	320	32.53333	-97.61667	19890620	9999	9999	0	0	0



STATION	STATION_NAME	ELEVATION	LATITUDE	LONGITUDE	DATE	DAPR	MDPR	PRCP	SNOW	SNWD
GHCND:USC00412096	CRESSON 3 NW TX US	320	32.53333	-97.61667	19890801	9999	9999	0	0	0
GHCND:USC00412096	CRESSON 3 NW TX US	320	32.53333	-97.61667	19890802	9999	9999	140	0	0
GHCND:USC00412096	CRESSON 3 NW TX US	320	32.53333	-97.61667	19890803	9999	9999	84	0	0
GHCND:USC00412096	CRESSON 3 NW TX US	320	32.53333	-97.61667	19890804	9999	9999	0	0	0
GHCND:USC00412096	CRESSON 3 NW TX US	320	32.53333	-97.61667	19890805	9999	9999	0	0	0
GHCND:USC00412096	CRESSON 3 NW TX US	320	32.53333	-97.61667	19890806	9999	9999	0	0	0
GHCND:USC00412096	CRESSON 3 NW TX US	320	32.53333	-97.61667	19890807	9999	9999	46	0	0
GHCND:USC00412096	CRESSON 3 NW TX US	320	32.53333	-97.61667	19890808	9999	9999	274	0	0
GHCND:USC00412096	CRESSON 3 NW TX US	320	32.53333	-97.61667	19890809	9999	9999	0	0	0
GHCND:USC00412096	CRESSON 3 NW TX US	320	32.53333	-97.61667	19890810	9999	9999	8	0	0
GHCND:USC00412096	CRESSON 3 NW TX US	320	32.53333	-97.61667	19890811	9999	9999	0	0	0
GHCND:USC00412096	CRESSON 3 NW TX US	320	32.53333	-97.61667	19890812	9999	9999	0	0	0
GHCND:USC00412096	CRESSON 3 NW TX US	320	32.53333	-97.61667	19890813	9999	9999	0	0	0
GHCND:USC00412096	CRESSON 3 NW TX US	320	32.53333	-97.61667	19890814	9999	9999	46	0	0
GHCND:USC00412096	CRESSON 3 NW TX US	320	32.53333	-97.61667	19890815	9999	9999	56	0	0
GHCND:USC00412096	CRESSON 3 NW TX US	320	32.53333	-97.61667	19890816	9999	9999	51	0	0
GHCND:USC00412096	CRESSON 3 NW TX US	320	32.53333	-97.61667	19890817	9999	9999	13	0	0
GHCND:USC00412096	CRESSON 3 NW TX US	320	32.53333	-97.61667	19890818	9999	9999	3	0	0
GHCND:USC00412096	CRESSON 3 NW TX US	320	32.53333	-97.61667	19890819	9999	9999	0	0	0
GHCND:USC00412096	CRESSON 3 NW TX US	320	32.53333	-97.61667	19890820	9999	9999	0	0	0
GHCND:USC00412096	CRESSON 3 NW TX US	320	32.53333	-97.61667	19890821	9999	9999	0	0	0
GHCND:USC00412096	CRESSON 3 NW TX US	320	32.53333	-97.61667	19890822	9999	9999	0	0	0
GHCND:USC00412096	CRESSON 3 NW TX US	320	32.53333	-97.61667	19890823	9999	9999	0	0	0
GHCND:USC00412096	CRESSON 3 NW TX US	320	32.53333	-97.61667	19890824	9999	9999	0	0	0
GHCND:USC00412096	CRESSON 3 NW TX US	320	32.53333	-97.61667	19890825	9999	9999	0	0	0
GHCND:USC00412096	CRESSON 3 NW TX US	320	32.53333	-97.61667	19890826	9999	9999	0	0	0
GHCND:USC00412096	CRESSON 3 NW TX US	320	32.53333	-97.61667	19890827	9999	9999	0	0	0
GHCND:USC00412096	CRESSON 3 NW TX US	320	32.53333	-97.61667	19890828	9999	9999	0	0	0
GHCND:USC00412096	CRESSON 3 NW TX US	320	32.53333	-97.61667	19890829	9999	9999	0	0	0
GHCND:USC00412096	CRESSON 3 NW TX US	320	32.53333	-97.61667	19890830	9999	9999	0	0	0
GHCND:USC00412096	CRESSON 3 NW TX US	320	32.53333	-97.61667	19890831	9999	9999	0	0	0
GHCND:USC00412096	CRESSON 3 NW TX US	320	32.53333	-97.61667	19890901	9999	9999	0	0	0
GHCND:USC00412096	CRESSON 3 NW TX US	320	32.53333	-97.61667	19890902	9999	9999	0	0	0
GHCND:USC00412096	CRESSON 3 NW TX US	320	32.53333	-97.61667	19890903	9999	9999	0	0	0
GHCND:USC00412096	CRESSON 3 NW TX US	320	32.53333	-97.61667	19890904	9999	9999	0	0	0
GHCND:USC00412096	CRESSON 3 NW TX US	320	32.53333	-97.61667	19890905	9999	9999	0	0	0
GHCND:USC00412096	CRESSON 3 NW TX US	320	32.53333	-97.61667	19890906	9999	9999	0	0	0
GHCND:USC00412096	CRESSON 3 NW TX US	320	32.53333	-97.61667	19890907	9999	9999	0	0	0
GHCND:USC00412096	CRESSON 3 NW TX US	320	32.53333	-97.61667	19890908	9999	9999	0	0	0
GHCND:USC00412096	CRESSON 3 NW TX US	320	32.53333	-97.61667	19890909	9999	9999	0	0	0
GHCND:USC00412096	CRESSON 3 NW TX US	320	32.53333	-97.61667	19890910	9999	9999	38	0	0







STATION	STATION_NAME	ELEVATION	LATITUDE	LONGITUDE	DATE	DAPR	MDPR	PRCP	SNOW	SNWD	
GHCND:USC00412096	CRESSON 3 NW TX US	320	32.53333	-97.61667	19900112	9999	9999	0	0	0	
GHCND:USC00412096	CRESSON 3 NW TX US	320	32.53333	-97.61667	19900113	9999	9999	0	0	0	
GHCND:USC00412096	CRESSON 3 NW TX US	320	32.53333	-97.61667	19900114	9999	9999	0	0	0	
GHCND:USC00412096	CRESSON 3 NW TX US	320	32.53333	-97.61667	19900115	9999	9999	0	0	0	
GHCND:USC00412096	CRESSON 3 NW TX US	320	32.53333	-97.61667	19900116	9999	9999	0	0	0	
GHCND:USC00412096	CRESSON 3 NW TX US	320	32.53333	-97.61667	19900117	9999	9999	206	0	0	
GHCND:USC00412096	CRESSON 3 NW TX US	320	32.53333	-97.61667	19900118	9999	9999	218	0	0	
GHCND:USC00412096	CRESSON 3 NW TX US	320	32.53333	-97.61667	19900119	9999	9999	422	0	0	
GHCND:USC00412096	CRESSON 3 NW TX US	320	32.53333	-97.61667	19900120	9999	9999	76	0	0	
GHCND:USC00412096	CRESSON 3 NW TX US	320	32.53333	-97.61667	19900121	9999	9999	0	0	0	
GHCND:USC00412096	CRESSON 3 NW TX US	320	32.53333	-97.61667	19900122	9999	9999	0	0	0	
GHCND:USC00412096	CRESSON 3 NW TX US	320	32.53333	-97.61667	19900123	9999	9999	0	0	0	
GHCND:USC00412096	CRESSON 3 NW TX US	320	32.53333	-97.61667	19900124	9999	9999	0	0	0	
GHCND:USC00412096	CRESSON 3 NW TX US	320	32.53333	-97.61667	19900125	9999	9999	0	0	0	
GHCND:USC00412096	CRESSON 3 NW TX US	320	32.53333	-97.61667	19900126	9999	9999	0	0	0	
GHCND:USC00412096	CRESSON 3 NW TX US	320	32.53333	-97.61667	19900127	9999	9999	0	0	0	
GHCND:USC00412096	CRESSON 3 NW TX US	320	32.53333	-97.61667	19900128	9999	9999	0	0	0	
GHCND:USC00412096	CRESSON 3 NW TX US	320	32.53333	-97.61667	19900129	9999	9999	28	0	0	
GHCND:USC00412096	CRESSON 3 NW TX US	320	32.53333	-97.61667	19900130	9999	9999	0	0	0	
GHCND:USC00412096	CRESSON 3 NW TX US	320	32.53333	-97.61667	19900131	9999	9999	0	0	0	
GHCND:USC00412096	CRESSON 3 NW TX US	320	32.53333	-97.61667	19900201	9999	9999	419	0	0	
GHCND:USC00412096	CRESSON 3 NW TX US	320	32.53333	-97.61667	19900202	9999	9999	104	0	0	
GHCND:USC00412096	CRESSON 3 NW TX US	320	32.53333	-97.61667	19900203	9999	9999	13	0	0	
GHCND:USC00412096	CRESSON 3 NW TX US	320	32.53333	-97.61667	19900204	9999	9999	0	0	0	
GHCND:USC00412096	CRESSON 3 NW TX US	320	32.53333	-97.61667	19900205	9999	9999	0	0	0	
GHCND:USC00412096	CRESSON 3 NW TX US	320	32.53333	-97.61667	19900206	9999	9999	0	0	0	
GHCND:USC00412096	CRESSON 3 NW TX US	320	32.53333	-97.61667	19900207	9999	9999	0	0	0	
GHCND:USC00412096	CRESSON 3 NW TX US	320	32.53333	-97.61667	19900208	9999	9999	0	0	0	
GHCND:USC00412096	CRESSON 3 NW TX US	320	32.53333	-97.61667	19900209	9999	9999	0	0	0	
GHCND:USC00412096	CRESSON 3 NW TX US	320	32.53333	-97.61667	19900210	9999	9999	221	0	0	
GHCND:USC00412096	CRESSON 3 NW TX US	320	32.53333	-97.61667	19900211	9999	9999	0	0	0	
GHCND:USC00412096	CRESSON 3 NW TX US	320	32.53333	-97.61667	19900212	9999	9999	0	0	0	
GHCND:USC00412096	CRESSON 3 NW TX US	320	32.53333	-97.61667	19900213	9999	9999	0	0	0	
GHCND:USC00412096	CRESSON 3 NW TX US	320	32.53333	-97.61667	19900214	9999	9999	0	0	0	
GHCND:USC00412096	CRESSON 3 NW TX US	320	32.53333	-97.61667	19900215	9999	9999	13	0	0	
GHCND:USC00412096	CRESSON 3 NW TX US	320	32.53333	-97.61667	19900216	9999	9999	0	0	0	
GHCND:USC00412096	CRESSON 3 NW TX US	320	32.53333	-97.61667	19900217	9999	9999	0	0	0	
GHCND:USC00412096	CRESSON 3 NW TX US	320	32.53333	-97.61667	19900218	9999	9999	0	0	0	
GHCND:USC00412096	CRESSON 3 NW TX US	320	32.53333	-97.61667	19900219	9999	9999	0	0	0	
GHCND:USC00412096	CRESSON 3 NW TX US	320	32.53333	-97.61667	19900220	9999	9999	3	0	0	
GHCND:USC00412096	CRESSON 3 NW TX US	320	32.53333	-97.61667	19900221	9999	9999	33	0	0	



STATION	STATION_NAME	ELEVATION	LATITUDE	LONGITUDE	DATE	DAPR	MDPR	PRCP	SNOW	SNWD
GHCND:USC00412096	CRESSON 3 NW TX US	320	32.53333	-97.61667	19900222	9999	9999	226	0	0
GHCND:USC00412096	CRESSON 3 NW TX US	320	32.53333	-97.61667	19900223	9999	9999	0	0	0
GHCND:USC00412096	CRESSON 3 NW TX US	320	32.53333	-97.61667	19900224	9999	9999	0	0	0
GHCND:USC00412096	CRESSON 3 NW TX US	320	32.53333	-97.61667	19900225	9999	9999	0	0	0
GHCND:USC00412096	CRESSON 3 NW TX US	320	32.53333	-97.61667	19900226	9999	9999	0	0	0
GHCND:USC00412096	CRESSON 3 NW TX US	320	32.53333	-97.61667	19900227	9999	9999	0	0	0
GHCND:USC00412096	CRESSON 3 NW TX US	320	32.53333	-97.61667	19900228	9999	9999	140	0	0
GHCND:USC00412096	CRESSON 3 NW TX US	320	32.53333	-97.61667	19900301	9999	9999	10	0	0
GHCND:USC00412096	CRESSON 3 NW TX US	320	32.53333	-97.61667	19900302	9999	9999	0	0	0
GHCND:USC00412096	CRESSON 3 NW TX US	320	32.53333	-97.61667	19900303	9999	9999	0	0	0
GHCND:USC00412096	CRESSON 3 NW TX US	320	32.53333	-97.61667	19900304	9999	9999	0	0	0
GHCND:USC00412096	CRESSON 3 NW TX US	320	32.53333	-97.61667	19900305	9999	9999	0	0	0
GHCND:USC00412096	CRESSON 3 NW TX US	320	32.53333	-97.61667	19900306	9999	9999	0	0	0
GHCND:USC00412096	CRESSON 3 NW TX US	320	32.53333	-97.61667	19900307	9999	9999	137	0	0
GHCND:USC00412096	CRESSON 3 NW TX US	320	32.53333	-97.61667	19900308	9999	9999	10	0	0
GHCND:USC00412096	CRESSON 3 NW TX US	320	32.53333	-97.61667	19900309	9999	9999	0	0	0
GHCND:USC00412096	CRESSON 3 NW TX US	320	32.53333	-97.61667	19900310	9999	9999	0	0	0
GHCND:USC00412096	CRESSON 3 NW TX US	320	32.53333	-97.61667	19900311	9999	9999	922	0	0
GHCND:USC00412096	CRESSON 3 NW TX US	320	32.53333	-97.61667	19900312	9999	9999	79	0	0
GHCND:USC00412096	CRESSON 3 NW TX US	320	32.53333	-97.61667	19900313	9999	9999	0	0	0
GHCND:USC00412096	CRESSON 3 NW TX US	320	32.53333	-97.61667	19900314	9999	9999	13	0	0
GHCND:USC00412096	CRESSON 3 NW TX US	320	32.53333	-97.61667	19900315	9999	9999	64	0	0
GHCND:USC00412096	CRESSON 3 NW TX US	320	32.53333	-97.61667	19900316	9999	9999	0	0	0
GHCND:USC00412096	CRESSON 3 NW TX US	320	32.53333	-97.61667	19900317	9999	9999	0	0	0
GHCND:USC00412096	CRESSON 3 NW TX US	320	32.53333	-97.61667	19900318	9999	9999	0	0	0
GHCND:USC00412096	CRESSON 3 NW TX US	320	32.53333	-97.61667	19900319	9999	9999	0	0	0
GHCND:USC00412096	CRESSON 3 NW TX US	320	32.53333	-97.61667	19900320	9999	9999	0	0	0
GHCND:USC00412096	CRESSON 3 NW TX US	320	32.53333	-97.61667	19900321	9999	9999	0	0	0
GHCND:USC00412096	CRESSON 3 NW TX US	320	32.53333	-97.61667	19900322	9999	9999	0	0	0
GHCND:USC00412096	CRESSON 3 NW TX US	320	32.53333	-97.61667	19900323	9999	9999	0	0	0
GHCND:USC00412096	CRESSON 3 NW TX US	320	32.53333	-97.61667	19900324	9999	9999	0	0	0
GHCND:USC00412096	CRESSON 3 NW TX US	320	32.53333	-97.61667	19900325	9999	9999	51	0	0
GHCND:USC00412096	CRESSON 3 NW TX US	320	32.53333	-97.61667	19900326	9999	9999	99	0	0
GHCND:USC00412096	CRESSON 3 NW TX US	320	32.53333	-97.61667	19900327	9999	9999	3	0	0
GHCND:USC00412096	CRESSON 3 NW TX US	320	32.53333	-97.61667	19900328	9999	9999	211	0	0
GHCND:USC00412096	CRESSON 3 NW TX US	320	32.53333	-97.61667	19900329	9999	9999	8	0	0
GHCND:USC00412096	CRESSON 3 NW TX US	320	32.53333	-97.61667	19900330	9999	9999	102	0	0
GHCND:USC00412096	CRESSON 3 NW TX US	320	32.53333	-97.61667	19900331	9999	9999	10	0	0
GHCND:USC00412096	CRESSON 3 NW TX US	320	32.53333	-97.61667	19900401	9999	9999	0	0	0
GHCND:USC00412096	CRESSON 3 NW TX US	320	32.53333	-97.61667	19900402	9999	9999	3	0	0
GHCND:USC00412096	CRESSON 3 NW TX US	320	32.53333	-97.61667	19900403	9999	9999	0	0	0

STATION	STATION_NAME	ELEVATION	LATITUDE	LONGITUDE	DATE	DAPR	MDPR	PRCP	SNOW	SNWD	
GHCND:USC00412096	CRESSON 3 NW TX US	320	32.53333	-97.61667	19900404	9999	9999	0	0	0	
GHCND:USC00412096	CRESSON 3 NW TX US	320	32.53333	-97.61667	19900405	9999	9999	0	0	0	
GHCND:USC00412096	CRESSON 3 NW TX US	320	32.53333	-97.61667	19900406	9999	9999	152	0	0	
GHCND:USC00412096	CRESSON 3 NW TX US	320	32.53333	-97.61667	19900407	9999	9999	3	0	0	
GHCND:USC00412096	CRESSON 3 NW TX US	320	32.53333	-97.61667	19900408	9999	9999	0	0	0	
GHCND:USC00412096	CRESSON 3 NW TX US	320	32.53333	-97.61667	19900409	9999	9999	0	0	0	
GHCND:USC00412096	CRESSON 3 NW TX US	320	32.53333	-97.61667	19900410	9999	9999	23	0	0	
GHCND:USC00412096	CRESSON 3 NW TX US	320	32.53333	-97.61667	19900411	9999	9999	0	0	0	
GHCND:USC00412096	CRESSON 3 NW TX US	320	32.53333	-97.61667	19900412	9999	9999	0	0	0	
GHCND:USC00412096	CRESSON 3 NW TX US	320	32.53333	-97.61667	19900413	9999	9999	0	0	0	
GHCND:USC00412096	CRESSON 3 NW TX US	320	32.53333	-97.61667	19900414	9999	9999	363	0	0	
GHCND:USC00412096	CRESSON 3 NW TX US	320	32.53333	-97.61667	19900415	9999	9999	3	0	0	
GHCND:USC00412096	CRESSON 3 NW TX US	320	32.53333	-97.61667	19900416	9999	9999	0	0	0	
GHCND:USC00412096	CRESSON 3 NW TX US	320	32.53333	-97.61667	19900417	9999	9999	46	0	0	
GHCND:USC00412096	CRESSON 3 NW TX US	320	32.53333	-97.61667	19900418	9999	9999	0	0	0	
GHCND:USC00412096	CRESSON 3 NW TX US	320	32.53333	-97.61667	19900419	9999	9999	69	0	0	
GHCND:USC00412096	CRESSON 3 NW TX US	320	32.53333	-97.61667	19900420	9999	9999	28	0	0	
GHCND:USC00412096	CRESSON 3 NW TX US	320	32.53333	-97.61667	19900421	9999	9999	183	0	0	
GHCND:USC00412096	CRESSON 3 NW TX US	320	32.53333	-97.61667	19900422	9999	9999	0	0	0	
GHCND:USC00412096	CRESSON 3 NW TX US	320	32.53333	-97.61667	19900423	9999	9999	0	0	0	
GHCND:USC00412096	CRESSON 3 NW TX US	320	32.53333	-97.61667	19900424	9999	9999	8	0	0	
GHCND:USC00412096	CRESSON 3 NW TX US	320	32.53333	-97.61667	19900425	9999	9999	0	0	0	
GHCND:USC00412096	CRESSON 3 NW TX US	320	32.53333	-97.61667	19900426	9999	9999	500	0	0	
GHCND:USC00412096	CRESSON 3 NW TX US	320	32.53333	-97.61667	19900427	9999	9999	290	0	0	
GHCND:USC00412096	CRESSON 3 NW TX US	320	32.53333	-97.61667	19900428	9999	9999	0	0	0	
GHCND:USC00412096	CRESSON 3 NW TX US	320	32.53333	-97.61667	19900429	9999	9999	0	0	0	
GHCND:USC00412096	CRESSON 3 NW TX US	320	32.53333	-97.61667	19900430	9999	9999	0	0	0	
GHCND:USC00412096	CRESSON 3 NW TX US	320	32.53333	-97.61667	19900501	9999	9999	0	0	0	
GHCND:USC00412096	CRESSON 3 NW TX US	320	32.53333	-97.61667	19900502	9999	9999	914	0	0	
GHCND:USC00412096	CRESSON 3 NW TX US	320	32.53333	-97.61667	19900503	9999	9999	513	0	0	
GHCND:USC00412096	CRESSON 3 NW TX US	320	32.53333	-97.61667	19900504	9999	9999	0	0	0	
GHCND:USC00412096	CRESSON 3 NW TX US	320	32.53333	-97.61667	19900505	9999	9999	0	0	0	
GHCND:USC00412096	CRESSON 3 NW TX US	320	32.53333	-97.61667	19900506	9999	9999	0	0	0	
GHCND:USC00412096	CRESSON 3 NW TX US	320	32.53333	-97.61667	19900507	9999	9999	0	0	0	
GHCND:USC00412096	CRESSON 3 NW TX US	320	32.53333	-97.61667	19900508	9999	9999	0	0	0	
GHCND:USC00412096	CRESSON 3 NW TX US	320	32.53333	-97.61667	19900509	9999	9999	0	0	0	
GHCND:USC00412096	CRESSON 3 NW TX US	320	32.53333	-97.61667	19900510	9999	9999	0	0	0	
GHCND:USC00412096	CRESSON 3 NW TX US	320	32.53333	-97.61667	19900511	9999	9999	3	0	0	
GHCND:USC00412096	CRESSON 3 NW TX US	320	32.53333	-97.61667	19900512	9999	9999	81	0	0	
GHCND:USC00412096	CRESSON 3 NW TX US	320	32.53333	-97.61667	19900513	9999	9999	0	0	0	
GHCND:USC00412096	CRESSON 3 NW TX US	320	32.53333	-97.61667	19900514	9999	9999	0	0	0	

STATION	STATION_NAME	ELEVATION	LATITUDE	LONGITUDE	DATE	DAPR	MDPR	PRCP	SNOW	SNWD	
GHCND:USC00412096	CRESSON 3 NW TX US	320	32.53333	-97.61667	19900515	9999	9999	0	0	0	
GHCND:USC00412096	CRESSON 3 NW TX US	320	32.53333	-97.61667	19900516	9999	9999	0	0	0	
GHCND:USC00412096	CRESSON 3 NW TX US	320	32.53333	-97.61667	19900517	9999	9999	76	0	0	
GHCND:USC00412096	CRESSON 3 NW TX US	320	32.53333	-97.61667	19900518	9999	9999	0	0	0	
GHCND:USC00412096	CRESSON 3 NW TX US	320	32.53333	-97.61667	19900519	9999	9999	18	0	0	
GHCND:USC00412096	CRESSON 3 NW TX US	320	32.53333	-97.61667	19900520	9999	9999	0	0	0	
GHCND:USC00412096	CRESSON 3 NW TX US	320	32.53333	-97.61667	19900521	9999	9999	8	0	0	
GHCND:USC00412096	CRESSON 3 NW TX US	320	32.53333	-97.61667	19900522	9999	9999	0	0	0	
GHCND:USC00412096	CRESSON 3 NW TX US	320	32.53333	-97.61667	19900523	9999	9999	0	0	0	
GHCND:USC00412096	CRESSON 3 NW TX US	320	32.53333	-97.61667	19900524	9999	9999	0	0	0	
GHCND:USC00412096	CRESSON 3 NW TX US	320	32.53333	-97.61667	19900525	9999	9999	0	0	0	
GHCND:USC00412096	CRESSON 3 NW TX US	320	32.53333	-97.61667	19900526	9999	9999	0	0	0	
GHCND:USC00412096	CRESSON 3 NW TX US	320	32.53333	-97.61667	19900527	9999	9999	0	0	0	
GHCND:USC00412096	CRESSON 3 NW TX US	320	32.53333	-97.61667	19900528	9999	9999	28	0	0	
GHCND:USC00412096	CRESSON 3 NW TX US	320	32.53333	-97.61667	19900529	9999	9999	0	0	0	
GHCND:USC00412096	CRESSON 3 NW TX US	320	32.53333	-97.61667	19900530	9999	9999	503	0	0	
GHCND:USC00412096	CRESSON 3 NW TX US	320	32.53333	-97.61667	19900531	9999	9999	13	0	0	
GHCND:USC00412096	CRESSON 3 NW TX US	320	32.53333	-97.61667	19900601	9999	9999	218	0	0	
GHCND:USC00412096	CRESSON 3 NW TX US	320	32.53333	-97.61667	19900602	9999	9999	259	0	0	
GHCND:USC00412096	CRESSON 3 NW TX US	320	32.53333	-97.61667	19900603	9999	9999	0	0	0	
GHCND:USC00412096	CRESSON 3 NW TX US	320	32.53333	-97.61667	19900604	9999	9999	99	0	0	
GHCND:USC00412096	CRESSON 3 NW TX US	320	32.53333	-97.61667	19900605	9999	9999	0	0	0	
GHCND:USC00412096	CRESSON 3 NW TX US	320	32.53333	-97.61667	19900606	9999	9999	0	0	0	
GHCND:USC00412096	CRESSON 3 NW TX US	320	32.53333	-97.61667	19900607	9999	9999	0	0	0	
GHCND:USC00412096	CRESSON 3 NW TX US	320	32.53333	-97.61667	19900608	9999	9999	0	0	0	
GHCND:USC00412096	CRESSON 3 NW TX US	320	32.53333	-97.61667	19900609	9999	9999	0	0	0	
GHCND:USC00412096	CRESSON 3 NW TX US	320	32.53333	-97.61667	19900610	9999	9999	0	0	0	
GHCND:USC00412096	CRESSON 3 NW TX US	320	32.53333	-97.61667	19900611	9999	9999	0	0	0	
GHCND:USC00412096	CRESSON 3 NW TX US	320	32.53333	-97.61667	19900612	9999	9999	0	0	0	
GHCND:USC00412096	CRESSON 3 NW TX US	320	32.53333	-97.61667	19900613	9999	9999	0	0	0	
GHCND:USC00412096	CRESSON 3 NW TX US	320	32.53333	-97.61667	19900614	9999	9999	0	0	0	
GHCND:USC00412096	CRESSON 3 NW TX US	320	32.53333	-97.61667	19900615	9999	9999	0	0	0	
GHCND:USC00412096	CRESSON 3 NW TX US	320	32.53333	-97.61667	19900616	9999	9999	0	0	0	
GHCND:USC00412096	CRESSON 3 NW TX US	320	32.53333	-97.61667	19900617	9999	9999	0	0	0	
GHCND:USC00412096	CRESSON 3 NW TX US	320	32.53333	-97.61667	19900618	9999	9999	0	0	0	
GHCND:USC00412096	CRESSON 3 NW TX US	320	32.53333	-97.61667	19900619	9999	9999	0	0	0	
GHCND:USC00412096	CRESSON 3 NW TX US	320	32.53333	-97.61667	19900620	9999	9999	0	0	0	
GHCND:USC00412096	CRESSON 3 NW TX US	320	32.53333	-97.61667	19900621	9999	9999	0	0	0	
GHCND:USC00412096	CRESSON 3 NW TX US	320	32.53333	-97.61667	19900622	9999	9999	0	0	0	
GHCND:USC00412096	CRESSON 3 NW TX US	320	32.53333	-97.61667	19900623	9999	9999	0	0	0	
GHCND:USC00412096	CRESSON 3 NW TX US	320	32.53333	-97.61667	19900624	9999	9999	28	0	0	

STATION	STATION_NAME	ELEVATION	LATITUDE	LONGITUDE	DATE	DAPR	MDPR	PRCP	SNOW	SNWD
GHCND:USC00412096	CRESSON 3 NW TX US	320	32.53333	-97.61667	19900625	9999	9999	51	0	0
GHCND:USC00412096	CRESSON 3 NW TX US	320	32.53333	-97.61667	19900626	9999	9999	0	0	0
GHCND:USC00412096	CRESSON 3 NW TX US	320	32.53333	-97.61667	19900627	9999	9999	0	0	0
GHCND:USC00412096	CRESSON 3 NW TX US	320	32.53333	-97.61667	19900628	9999	9999	0	0	0
GHCND:USC00412096	CRESSON 3 NW TX US	320	32.53333	-97.61667	19900629	9999	9999	0	0	0
GHCND:USC00412096	CRESSON 3 NW TX US	320	32.53333	-97.61667	19900630	9999	9999	0	0	0
GHCND:USC00412096	CRESSON 3 NW TX US	320	32.53333	-97.61667	19900701	9999	9999	0	0	0
GHCND:USC00412096	CRESSON 3 NW TX US	320	32.53333	-97.61667	19900702	9999	9999	0	0	0
GHCND:USC00412096	CRESSON 3 NW TX US	320	32.53333	-97.61667	19900703	9999	9999	0	0	0
GHCND:USC00412096	CRESSON 3 NW TX US	320	32.53333	-97.61667	19900704	9999	9999	0	0	0
GHCND:USC00412096	CRESSON 3 NW TX US	320	32.53333	-97.61667	19900705	9999	9999	0	0	0
GHCND:USC00412096	CRESSON 3 NW TX US	320	32.53333	-97.61667	19900706	9999	9999	3	0	0
GHCND:USC00412096	CRESSON 3 NW TX US	320	32.53333	-97.61667	19900707	9999	9999	0	0	0
GHCND:USC00412096	CRESSON 3 NW TX US	320	32.53333	-97.61667	19900708	9999	9999	0	0	0
GHCND:USC00412096	CRESSON 3 NW TX US	320	32.53333	-97.61667	19900709	9999	9999	0	0	0
GHCND:USC00412096	CRESSON 3 NW TX US	320	32.53333	-97.61667	19900710	9999	9999	0	0	0
GHCND:USC00412096	CRESSON 3 NW TX US	320	32.53333	-97.61667	19900711	9999	9999	0	0	0
GHCND:USC00412096	CRESSON 3 NW TX US	320	32.53333	-97.61667	19900712	9999	9999	0	0	0
GHCND:USC00412096	CRESSON 3 NW TX US	320	32.53333	-97.61667	19900713	9999	9999	48	0	0
GHCND:USC00412096	CRESSON 3 NW TX US	320	32.53333	-97.61667	19900714	9999	9999	0	0	0
GHCND:USC00412096	CRESSON 3 NW TX US	320	32.53333	-97.61667	19900715	9999	9999	0	0	0
GHCND:USC00412096	CRESSON 3 NW TX US	320	32.53333	-97.61667	19900716	9999	9999	10	0	0
GHCND:USC00412096	CRESSON 3 NW TX US	320	32.53333	-97.61667	19900717	9999	9999	10	0	0
GHCND:USC00412096	CRESSON 3 NW TX US	320	32.53333	-97.61667	19900718	9999	9999	99	0	0
GHCND:USC00412096	CRESSON 3 NW TX US	320	32.53333	-97.61667	19900719	9999	9999	13	0	0
GHCND:USC00412096	CRESSON 3 NW TX US	320	32.53333	-97.61667	19900720	9999	9999	0	0	0
GHCND:USC00412096	CRESSON 3 NW TX US	320	32.53333	-97.61667	19900721	9999	9999	0	0	0
GHCND:USC00412096	CRESSON 3 NW TX US	320	32.53333	-97.61667	19900722	9999	9999	0	0	0
GHCND:USC00412096	CRESSON 3 NW TX US	320	32.53333	-97.61667	19900723	9999	9999	112	0	0
GHCND:USC00412096	CRESSON 3 NW TX US	320	32.53333	-97.61667	19900724	9999	9999	41	0	0
GHCND:USC00412096	CRESSON 3 NW TX US	320	32.53333	-97.61667	19900725	9999	9999	221	0	0
GHCND:USC00412096	CRESSON 3 NW TX US	320	32.53333	-97.61667	19900726	9999	9999	0	0	0
GHCND:USC00412096	CRESSON 3 NW TX US	320	32.53333	-97.61667	19900727	9999	9999	0	0	0
GHCND:USC00412096	CRESSON 3 NW TX US	320	32.53333	-97.61667	19900728	9999	9999	0	0	0
GHCND:USC00412096	CRESSON 3 NW TX US	320	32.53333	-97.61667	19900729	9999	9999	0	0	0
GHCND:USC00412096	CRESSON 3 NW TX US	320	32.53333	-97.61667	19900730	9999	9999	0	0	0
GHCND:USC00412096	CRESSON 3 NW TX US	320	32.53333	-97.61667	19900731	9999	9999	0	0	0
GHCND:USC00412096	CRESSON 3 NW TX US	320	32.53333	-97.61667	19900801	9999	9999	0	0	0
GHCND:USC00412096	CRESSON 3 NW TX US	320	32.53333	-97.61667	19900802	9999	9999	15	0	0
GHCND:USC00412096	CRESSON 3 NW TX US	320	32.53333	-97.61667	19900803	9999	9999	0	0	0
GHCND:USC00412096	CRESSON 3 NW TX US	320	32.53333	-97.61667	19900804	9999	9999	236	0	0



STATION	STATION_NAME	ELEVATION	LATITUDE	LONGITUDE	DATE	DAPR	MDPR	PRCP	SNOW	SNWD	
GHCND:USC00412096	CRESSON 3 NW TX US	320	32.53333	-97.61667	19900915	9999	9999	0	0	0	
GHCND:USC00412096	CRESSON 3 NW TX US	320	32.53333	-97.61667	19900916	9999	9999	0	0	0	
GHCND:USC00412096	CRESSON 3 NW TX US	320	32.53333	-97.61667	19900917	9999	9999	20	0	0	
GHCND:USC00412096	CRESSON 3 NW TX US	320	32.53333	-97.61667	19900918	9999	9999	8	0	0	
GHCND:USC00412096	CRESSON 3 NW TX US	320	32.53333	-97.61667	19900919	9999	9999	0	0	0	
GHCND:USC00412096	CRESSON 3 NW TX US	320	32.53333	-97.61667	19900920	9999	9999	0	0	0	
GHCND:USC00412096	CRESSON 3 NW TX US	320	32.53333	-97.61667	19900921	9999	9999	119	0	0	
GHCND:USC00412096	CRESSON 3 NW TX US	320	32.53333	-97.61667	19900922	9999	9999	102	0	0	
GHCND:USC00412096	CRESSON 3 NW TX US	320	32.53333	-97.61667	19900923	9999	9999	0	0	0	
GHCND:USC00412096	CRESSON 3 NW TX US	320	32.53333	-97.61667	19900924	9999	9999	0	0	0	
GHCND:USC00412096	CRESSON 3 NW TX US	320	32.53333	-97.61667	19900925	9999	9999	0	0	0	
GHCND:USC00412096	CRESSON 3 NW TX US	320	32.53333	-97.61667	19900926	9999	9999	0	0	0	
GHCND:USC00412096	CRESSON 3 NW TX US	320	32.53333	-97.61667	19900927	9999	9999	0	0	0	
GHCND:USC00412096	CRESSON 3 NW TX US	320	32.53333	-97.61667	19900928	9999	9999	0	0	0	
GHCND:USC00412096	CRESSON 3 NW TX US	320	32.53333	-97.61667	19900929	9999	9999	0	0	0	
GHCND:USC00412096	CRESSON 3 NW TX US	320	32.53333	-97.61667	19900930	9999	9999	0	0	0	
GHCND:USC00412096	CRESSON 3 NW TX US	320	32.53333	-97.61667	19901001	9999	9999	0	0	0	
GHCND:USC00412096	CRESSON 3 NW TX US	320	32.53333	-97.61667	19901002	9999	9999	0	0	0	
GHCND:USC00412096	CRESSON 3 NW TX US	320	32.53333	-97.61667	19901003	9999	9999	8	0	0	
GHCND:USC00412096	CRESSON 3 NW TX US	320	32.53333	-97.61667	19901004	9999	9999	69	0	0	
GHCND:USC00412096	CRESSON 3 NW TX US	320	32.53333	-97.61667	19901005	9999	9999	0	0	0	
GHCND:USC00412096	CRESSON 3 NW TX US	320	32.53333	-97.61667	19901006	9999	9999	0	0	0	
GHCND:USC00412096	CRESSON 3 NW TX US	320	32.53333	-97.61667	19901007	9999	9999	0	0	0	
GHCND:USC00412096	CRESSON 3 NW TX US	320	32.53333	-97.61667	19901008	9999	9999	0	0	0	
GHCND:USC00412096	CRESSON 3 NW TX US	320	32.53333	-97.61667	19901009	9999	9999	503	0	0	
GHCND:USC00412096	CRESSON 3 NW TX US	320	32.53333	-97.61667	19901010	9999	9999	51	0	0	
GHCND:USC00412096	CRESSON 3 NW TX US	320	32.53333	-97.61667	19901011	9999	9999	0	0	0	
GHCND:USC00412096	CRESSON 3 NW TX US	320	32.53333	-97.61667	19901012	9999	9999	0	0	0	
GHCND:USC00412096	CRESSON 3 NW TX US	320	32.53333	-97.61667	19901013	9999	9999	0	0	0	
GHCND:USC00412096	CRESSON 3 NW TX US	320	32.53333	-97.61667	19901014	9999	9999	0	0	0	
GHCND:USC00412096	CRESSON 3 NW TX US	320	32.53333	-97.61667	19901015	9999	9999	0	0	0	
GHCND:USC00412096	CRESSON 3 NW TX US	320	32.53333	-97.61667	19901016	9999	9999	0	0	0	
GHCND:USC00412096	CRESSON 3 NW TX US	320	32.53333	-97.61667	19901017	9999	9999	0	0	0	
GHCND:USC00412096	CRESSON 3 NW TX US	320	32.53333	-97.61667	19901018	9999	9999	117	0	0	
GHCND:USC00412096	CRESSON 3 NW TX US	320	32.53333	-97.61667	19901019	9999	9999	0	0	0	
GHCND:USC00412096	CRESSON 3 NW TX US	320	32.53333	-97.61667	19901020	9999	9999	0	0	0	
GHCND:USC00412096	CRESSON 3 NW TX US	320	32.53333	-97.61667	19901021	9999	9999	13	0	0	
GHCND:USC00412096	CRESSON 3 NW TX US	320	32.53333	-97.61667	19901022	9999	9999	38	0	0	
GHCND:USC00412096	CRESSON 3 NW TX US	320	32.53333	-97.61667	19901023	9999	9999	0	0	0	
GHCND:USC00412096	CRESSON 3 NW TX US	320	32.53333	-97.61667	19901024	9999	9999	0	0	0	
GHCND:USC00412096	CRESSON 3 NW TX US	320	32.53333	-97.61667	19901025	9999	9999	0	0	0	

STATION	STATION_NAME	ELEVATION	LATITUDE	LONGITUDE	DATE	DAPR	MDPR	PRCP	SNOW	SNWD	
GHCND:USC00412096	CRESSON 3 NW TX US	320	32.53333	-97.61667	19901026	9999	9999	0	0	0	
GHCND:USC00412096	CRESSON 3 NW TX US	320	32.53333	-97.61667	19901027	9999	9999	0	0	0	
GHCND:USC00412096	CRESSON 3 NW TX US	320	32.53333	-97.61667	19901028	9999	9999	0	0	0	
GHCND:USC00412096	CRESSON 3 NW TX US	320	32.53333	-97.61667	19901029	9999	9999	0	0	0	
GHCND:USC00412096	CRESSON 3 NW TX US	320	32.53333	-97.61667	19901030	9999	9999	0	0	0	
GHCND:USC00412096	CRESSON 3 NW TX US	320	32.53333	-97.61667	19901031	9999	9999	0	0	0	
GHCND:USC00412096	CRESSON 3 NW TX US	320	32.53333	-97.61667	19901101	9999	9999	0	0	0	
GHCND:USC00412096	CRESSON 3 NW TX US	320	32.53333	-97.61667	19901102	9999	9999	0	0	0	
GHCND:USC00412096	CRESSON 3 NW TX US	320	32.53333	-97.61667	19901103	9999	9999	0	0	0	
GHCND:USC00412096	CRESSON 3 NW TX US	320	32.53333	-97.61667	19901104	9999	9999	229	0	0	
GHCND:USC00412096	CRESSON 3 NW TX US	320	32.53333	-97.61667	19901105	9999	9999	20	0	0	
GHCND:USC00412096	CRESSON 3 NW TX US	320	32.53333	-97.61667	19901106	9999	9999	0	0	0	
GHCND:USC00412096	CRESSON 3 NW TX US	320	32.53333	-97.61667	19901107	9999	9999	0	0	0	
GHCND:USC00412096	CRESSON 3 NW TX US	320	32.53333	-97.61667	19901108	9999	9999	168	0	0	
GHCND:USC00412096	CRESSON 3 NW TX US	320	32.53333	-97.61667	19901109	9999	9999	366	0	0	
GHCND:USC00412096	CRESSON 3 NW TX US	320	32.53333	-97.61667	19901110	9999	9999	0	0	0	
GHCND:USC00412096	CRESSON 3 NW TX US	320	32.53333	-97.61667	19901111	9999	9999	0	0	0	
GHCND:USC00412096	CRESSON 3 NW TX US	320	32.53333	-97.61667	19901112	9999	9999	0	0	0	
GHCND:USC00412096	CRESSON 3 NW TX US	320	32.53333	-97.61667	19901113	9999	9999	0	0	0	
GHCND:USC00412096	CRESSON 3 NW TX US	320	32.53333	-97.61667	19901114	9999	9999	0	0	0	
GHCND:USC00412096	CRESSON 3 NW TX US	320	32.53333	-97.61667	19901115	9999	9999	0	0	0	
GHCND:USC00412096	CRESSON 3 NW TX US	320	32.53333	-97.61667	19901116	9999	9999	0	0	0	
GHCND:USC00412096	CRESSON 3 NW TX US	320	32.53333	-97.61667	19901117	9999	9999	0	0	0	
GHCND:USC00412096	CRESSON 3 NW TX US	320	32.53333	-97.61667	19901118	9999	9999	0	0	0	
GHCND:USC00412096	CRESSON 3 NW TX US	320	32.53333	-97.61667	19901119	9999	9999	0	0	0	
GHCND:USC00412096	CRESSON 3 NW TX US	320	32.53333	-97.61667	19901120	9999	9999	0	0	0	
GHCND:USC00412096	CRESSON 3 NW TX US	320	32.53333	-97.61667	19901121	9999	9999	13	0	0	
GHCND:USC00412096	CRESSON 3 NW TX US	320	32.53333	-97.61667	19901122	9999	9999	97	0	0	
GHCND:USC00412096	CRESSON 3 NW TX US	320	32.53333	-97.61667	19901123	9999	9999	140	0	0	
GHCND:USC00412096	CRESSON 3 NW TX US	320	32.53333	-97.61667	19901124	9999	9999	0	0	0	
GHCND:USC00412096	CRESSON 3 NW TX US	320	32.53333	-97.61667	19901125	9999	9999	0	0	0	
GHCND:USC00412096	CRESSON 3 NW TX US	320	32.53333	-97.61667	19901126	9999	9999	0	0	0	
GHCND:USC00412096	CRESSON 3 NW TX US	320	32.53333	-97.61667	19901127	9999	9999	10	0	0	
GHCND:USC00412096	CRESSON 3 NW TX US	320	32.53333	-97.61667	19901128	9999	9999	53	0	0	
GHCND:USC00412096	CRESSON 3 NW TX US	320	32.53333	-97.61667	19901129	9999	9999	0	0	0	
GHCND:USC00412096	CRESSON 3 NW TX US	320	32.53333	-97.61667	19901130	9999	9999	0	0	0	
GHCND:USC00412096	CRESSON 3 NW TX US	320	32.53333	-97.61667	19901201	9999	9999	0	0	0	
GHCND:USC00412096	CRESSON 3 NW TX US	320	32.53333	-97.61667	19901202	9999	9999	0	0	0	
GHCND:USC00412096	CRESSON 3 NW TX US	320	32.53333	-97.61667	19901203	9999	9999	58	0	0	
GHCND:USC00412096	CRESSON 3 NW TX US	320	32.53333	-97.61667	19901204	9999	9999	0	0	0	
GHCND:USC00412096	CRESSON 3 NW TX US	320	32.53333	-97.61667	19901205	9999	9999	0	0	0	

STATION	STATION_NAME	ELEVATION	LATITUDE	LONGITUDE	DATE	DAPR	MDPR	PRCP	SNOW	SNWD	
GHCND:USC00412096	CRESSON 3 NW TX US	320	32.53333	-97.61667	19901206	9999	9999	0	0	0	
GHCND:USC00412096	CRESSON 3 NW TX US	320	32.53333	-97.61667	19901207	9999	9999	0	0	0	
GHCND:USC00412096	CRESSON 3 NW TX US	320	32.53333	-97.61667	19901208	9999	9999	0	0	0	
GHCND:USC00412096	CRESSON 3 NW TX US	320	32.53333	-97.61667	19901209	9999	9999	0	0	0	
GHCND:USC00412096	CRESSON 3 NW TX US	320	32.53333	-97.61667	19901210	9999	9999	0	0	0	
GHCND:USC00412096	CRESSON 3 NW TX US	320	32.53333	-97.61667	19901211	9999	9999	0	0	0	
GHCND:USC00412096	CRESSON 3 NW TX US	320	32.53333	-97.61667	19901212	9999	9999	0	0	0	
GHCND:USC00412096	CRESSON 3 NW TX US	320	32.53333	-97.61667	19901213	9999	9999	0	0	0	
GHCND:USC00412096	CRESSON 3 NW TX US	320	32.53333	-97.61667	19901214	9999	9999	0	0	0	
GHCND:USC00412096	CRESSON 3 NW TX US	320	32.53333	-97.61667	19901215	9999	9999	0	0	0	
GHCND:USC00412096	CRESSON 3 NW TX US	320	32.53333	-97.61667	19901216	9999	9999	20	0	0	
GHCND:USC00412096	CRESSON 3 NW TX US	320	32.53333	-97.61667	19901217	9999	9999	18	0	0	
GHCND:USC00412096	CRESSON 3 NW TX US	320	32.53333	-97.61667	19901218	9999	9999	43	0	0	
GHCND:USC00412096	CRESSON 3 NW TX US	320	32.53333	-97.61667	19901219	9999	9999	0	0	0	
GHCND:USC00412096	CRESSON 3 NW TX US	320	32.53333	-97.61667	19901220	9999	9999	0	0	0	
GHCND:USC00412096	CRESSON 3 NW TX US	320	32.53333	-97.61667	19901221	9999	9999	0	0	0	
GHCND:USC00412096	CRESSON 3 NW TX US	320	32.53333	-97.61667	19901222	9999	9999	0	0	0	
GHCND:USC00412096	CRESSON 3 NW TX US	320	32.53333	-97.61667	19901223	9999	9999	0	0	0	
GHCND:USC00412096	CRESSON 3 NW TX US	320	32.53333	-97.61667	19901224	9999	9999	0	0	0	
GHCND:USC00412096	CRESSON 3 NW TX US	320	32.53333	-97.61667	19901225	9999	9999	0	0	0	
GHCND:USC00412096	CRESSON 3 NW TX US	320	32.53333	-97.61667	19901226	9999	9999	0	0	0	
GHCND:USC00412096	CRESSON 3 NW TX US	320	32.53333	-97.61667	19901227	9999	9999	48	0	0	
GHCND:USC00412096	CRESSON 3 NW TX US	320	32.53333	-97.61667	19901228	9999	9999	8	0	0	
GHCND:USC00412096	CRESSON 3 NW TX US	320	32.53333	-97.61667	19901229	9999	9999	64	0	0	
GHCND:USC00412096	CRESSON 3 NW TX US	320	32.53333	-97.61667	19901230	9999	9999	0	0	0	
GHCND:USC00412096	CRESSON 3 NW TX US	320	32.53333	-97.61667	19901231	9999	9999	0	0	0	
GHCND:USC00412096	CRESSON 3 NW TX US	320	32.53333	-97.61667	19910101	9999	9999	0	0	0	
GHCND:USC00412096	CRESSON 3 NW TX US	320	32.53333	-97.61667	19910102	9999	9999	0	0	0	
GHCND:USC00412096	CRESSON 3 NW TX US	320	32.53333	-97.61667	19910103	9999	9999	5	0	0	
GHCND:USC00412096	CRESSON 3 NW TX US	320	32.53333	-97.61667	19910104	9999	9999	15	0	0	
GHCND:USC00412096	CRESSON 3 NW TX US	320	32.53333	-97.61667	19910105	9999	9999	18	0	0	
GHCND:USC00412096	CRESSON 3 NW TX US	320	32.53333	-97.61667	19910106	9999	9999	46	0	0	
GHCND:USC00412096	CRESSON 3 NW TX US	320	32.53333	-97.61667	19910107	9999	9999	33	0	0	
GHCND:USC00412096	CRESSON 3 NW TX US	320	32.53333	-97.61667	19910108	9999	9999	0	0	0	
GHCND:USC00412096	CRESSON 3 NW TX US	320	32.53333	-97.61667	19910109	9999	9999	0	0	0	
GHCND:USC00412096	CRESSON 3 NW TX US	320	32.53333	-97.61667	19910110	9999	9999	246	0	0	
GHCND:USC00412096	CRESSON 3 NW TX US	320	32.53333	-97.61667	19910111	9999	9999	8	0	0	
GHCND:USC00412096	CRESSON 3 NW TX US	320	32.53333	-97.61667	19910112	9999	9999	0	0	0	
GHCND:USC00412096	CRESSON 3 NW TX US	320	32.53333	-97.61667	19910113	9999	9999	0	0	0	
GHCND:USC00412096	CRESSON 3 NW TX US	320	32.53333	-97.61667	19910114	9999	9999	0	0	0	
GHCND:USC00412096	CRESSON 3 NW TX US	320	32.53333	-97.61667	19910115	9999	9999	28	0	0	



STATION	STATION_NAME	ELEVATION	LATITUDE	LONGITUDE	DATE	DAPR	MDPR	PRCP	SNOW	SNWD
GHCND:USC00412096	CRESSON 3 NW TX US	320	32.53333	-97.61667	19910116	9999	9999	0	0	0
GHCND:USC00412096	CRESSON 3 NW TX US	320	32.53333	-97.61667	19910117	9999	9999	0	0	0
GHCND:USC00412096	CRESSON 3 NW TX US	320	32.53333	-97.61667	19910118	9999	9999	163	0	0
GHCND:USC00412096	CRESSON 3 NW TX US	320	32.53333	-97.61667	19910119	9999	9999	109	0	0
GHCND:USC00412096	CRESSON 3 NW TX US	320	32.53333	-97.61667	19910120	9999	9999	0	0	0
GHCND:USC00412096	CRESSON 3 NW TX US	320	32.53333	-97.61667	19910121	9999	9999	0	0	0
GHCND:USC00412096	CRESSON 3 NW TX US	320	32.53333	-97.61667	19910122	9999	9999	0	0	0
GHCND:USC00412096	CRESSON 3 NW TX US	320	32.53333	-97.61667	19910123	9999	9999	0	0	0
GHCND:USC00412096	CRESSON 3 NW TX US	320	32.53333	-97.61667	19910124	9999	9999	0	0	0
GHCND:USC00412096	CRESSON 3 NW TX US	320	32.53333	-97.61667	19910125	9999	9999	0	0	0
GHCND:USC00412096	CRESSON 3 NW TX US	320	32.53333	-97.61667	19910126	9999	9999	0	0	0
GHCND:USC00412096	CRESSON 3 NW TX US	320	32.53333	-97.61667	19910127	9999	9999	0	0	0
GHCND:USC00412096	CRESSON 3 NW TX US	320	32.53333	-97.61667	19910128	9999	9999	0	0	0
GHCND:USC00412096	CRESSON 3 NW TX US	320	32.53333	-97.61667	19910129	9999	9999	0	0	0
GHCND:USC00412096	CRESSON 3 NW TX US	320	32.53333	-97.61667	19910130	9999	9999	86	0	0
GHCND:USC00412096	CRESSON 3 NW TX US	320	32.53333	-97.61667	19910131	9999	9999	0	0	0
GHCND:USC00412096	CRESSON 3 NW TX US	320	32.53333	-97.61667	19910201	9999	9999	0	0	0
GHCND:USC00412096	CRESSON 3 NW TX US	320	32.53333	-97.61667	19910202	9999	9999	0	0	0
GHCND:USC00412096	CRESSON 3 NW TX US	320	32.53333	-97.61667	19910203	9999	9999	0	0	0
GHCND:USC00412096	CRESSON 3 NW TX US	320	32.53333	-97.61667	19910204	9999	9999	0	0	0
GHCND:USC00412096	CRESSON 3 NW TX US	320	32.53333	-97.61667	19910205	9999	9999	122	0	0
GHCND:USC00412096	CRESSON 3 NW TX US	320	32.53333	-97.61667	19910206	9999	9999	20	0	0
GHCND:USC00412096	CRESSON 3 NW TX US	320	32.53333	-97.61667	19910207	9999	9999	0	0	0
GHCND:USC00412096	CRESSON 3 NW TX US	320	32.53333	-97.61667	19910208	9999	9999	0	0	0
GHCND:USC00412096	CRESSON 3 NW TX US	320	32.53333	-97.61667	19910209	9999	9999	0	0	0
GHCND:USC00412096	CRESSON 3 NW TX US	320	32.53333	-97.61667	19910210	9999	9999	0	0	0
GHCND:USC00412096	CRESSON 3 NW TX US	320	32.53333	-97.61667	19910211	9999	9999	0	0	0
GHCND:USC00412096	CRESSON 3 NW TX US	320	32.53333	-97.61667	19910212	9999	9999	0	0	0
GHCND:USC00412096	CRESSON 3 NW TX US	320	32.53333	-97.61667	19910213	9999	9999	0	0	0
GHCND:USC00412096	CRESSON 3 NW TX US	320	32.53333	-97.61667	19910214	9999	9999	0	0	0
GHCND:USC00412096	CRESSON 3 NW TX US	320	32.53333	-97.61667	19910215	9999	9999	0	0	0
GHCND:USC00412096	CRESSON 3 NW TX US	320	32.53333	-97.61667	19910216	9999	9999	0	0	0
GHCND:USC00412096	CRESSON 3 NW TX US	320	32.53333	-97.61667	19910217	9999	9999	0	0	0
GHCND:USC00412096	CRESSON 3 NW TX US	320	32.53333	-97.61667	19910218	9999	9999	0	0	0
GHCND:USC00412096	CRESSON 3 NW TX US	320	32.53333	-97.61667	19910219	9999	9999	0	0	0
GHCND:USC00412096	CRESSON 3 NW TX US	320	32.53333	-97.61667	19910220	9999	9999	0	0	0
GHCND:USC00412096	CRESSON 3 NW TX US	320	32.53333	-97.61667	19910221	9999	9999	0	0	0
GHCND:USC00412096	CRESSON 3 NW TX US	320	32.53333	-97.61667	19910222	9999	9999	74	0	0
GHCND:USC00412096	CRESSON 3 NW TX US	320	32.53333	-97.61667	19910223	9999	9999	0	0	0
GHCND:USC00412096	CRESSON 3 NW TX US	320	32.53333	-97.61667	19910224	9999	9999	0	0	0
GHCND:USC00412096	CRESSON 3 NW TX US	320	32.53333	-97.61667	19910225	9999	9999	0	0	0



STATION	STATION_NAME	ELEVATION	LATITUDE	LONGITUDE	DATE	DAPR	MDPR	PRCP	SNOW	SNWD	
GHCND:USC00412096	CRESSON 3 NW TX US	320	32.53333	-97.61667	19910408	9999	9999	0	0	0	
GHCND:USC00412096	CRESSON 3 NW TX US	320	32.53333	-97.61667	19910409	9999	9999	0	0	0	
GHCND:USC00412096	CRESSON 3 NW TX US	320	32.53333	-97.61667	19910410	9999	9999	0	0	0	
GHCND:USC00412096	CRESSON 3 NW TX US	320	32.53333	-97.61667	19910411	9999	9999	0	0	0	
GHCND:USC00412096	CRESSON 3 NW TX US	320	32.53333	-97.61667	19910412	9999	9999	414	0	0	
GHCND:USC00412096	CRESSON 3 NW TX US	320	32.53333	-97.61667	19910413	9999	9999	28	0	0	
GHCND:USC00412096	CRESSON 3 NW TX US	320	32.53333	-97.61667	19910414	9999	9999	74	0	0	
GHCND:USC00412096	CRESSON 3 NW TX US	320	32.53333	-97.61667	19910415	9999	9999	0	0	0	
GHCND:USC00412096	CRESSON 3 NW TX US	320	32.53333	-97.61667	19910416	9999	9999	0	0	0	
GHCND:USC00412096	CRESSON 3 NW TX US	320	32.53333	-97.61667	19910417	9999	9999	0	0	0	
GHCND:USC00412096	CRESSON 3 NW TX US	320	32.53333	-97.61667	19910418	9999	9999	224	0	0	
GHCND:USC00412096	CRESSON 3 NW TX US	320	32.53333	-97.61667	19910419	9999	9999	3	0	0	
GHCND:USC00412096	CRESSON 3 NW TX US	320	32.53333	-97.61667	19910420	9999	9999	0	0	0	
GHCND:USC00412096	CRESSON 3 NW TX US	320	32.53333	-97.61667	19910421	9999	9999	0	0	0	
GHCND:USC00412096	CRESSON 3 NW TX US	320	32.53333	-97.61667	19910422	9999	9999	0	0	0	
GHCND:USC00412096	CRESSON 3 NW TX US	320	32.53333	-97.61667	19910423	9999	9999	0	0	0	
GHCND:USC00412096	CRESSON 3 NW TX US	320	32.53333	-97.61667	19910424	9999	9999	0	0	0	
GHCND:USC00412096	CRESSON 3 NW TX US	320	32.53333	-97.61667	19910425	9999	9999	66	0	0	
GHCND:USC00412096	CRESSON 3 NW TX US	320	32.53333	-97.61667	19910426	9999	9999	0	0	0	
GHCND:USC00412096	CRESSON 3 NW TX US	320	32.53333	-97.61667	19910427	9999	9999	0	0	0	
GHCND:USC00412096	CRESSON 3 NW TX US	320	32.53333	-97.61667	19910428	9999	9999	0	0	0	
GHCND:USC00412096	CRESSON 3 NW TX US	320	32.53333	-97.61667	19910429	9999	9999	53	0	0	
GHCND:USC00412096	CRESSON 3 NW TX US	320	32.53333	-97.61667	19910430	9999	9999	0	0	0	
GHCND:USC00412096	CRESSON 3 NW TX US	320	32.53333	-97.61667	19910501	9999	9999	0	0	0	
GHCND:USC00412096	CRESSON 3 NW TX US	320	32.53333	-97.61667	19910502	9999	9999	0	0	0	
GHCND:USC00412096	CRESSON 3 NW TX US	320	32.53333	-97.61667	19910503	9999	9999	51	0	0	
GHCND:USC00412096	CRESSON 3 NW TX US	320	32.53333	-97.61667	19910504	9999	9999	0	0	0	
GHCND:USC00412096	CRESSON 3 NW TX US	320	32.53333	-97.61667	19910505	9999	9999	74	0	0	
GHCND:USC00412096	CRESSON 3 NW TX US	320	32.53333	-97.61667	19910506	9999	9999	0	0	0	
GHCND:USC00412096	CRESSON 3 NW TX US	320	32.53333	-97.61667	19910507	9999	9999	0	0	0	
GHCND:USC00412096	CRESSON 3 NW TX US	320	32.53333	-97.61667	19910508	9999	9999	368	0	0	
GHCND:USC00412096	CRESSON 3 NW TX US	320	32.53333	-97.61667	19910509	9999	9999	5	0	0	
GHCND:USC00412096	CRESSON 3 NW TX US	320	32.53333	-97.61667	19910510	9999	9999	0	0	0	
GHCND:USC00412096	CRESSON 3 NW TX US	320	32.53333	-97.61667	19910511	9999	9999	0	0	0	
GHCND:USC00412096	CRESSON 3 NW TX US	320	32.53333	-97.61667	19910512	9999	9999	0	0	0	
GHCND:USC00412096	CRESSON 3 NW TX US	320	32.53333	-97.61667	19910513	9999	9999	0	0	0	
GHCND:USC00412096	CRESSON 3 NW TX US	320	32.53333	-97.61667	19910514	9999	9999	15	0	0	
GHCND:USC00412096	CRESSON 3 NW TX US	320	32.53333	-97.61667	19910515	9999	9999	69	0	0	
GHCND:USC00412096	CRESSON 3 NW TX US	320	32.53333	-97.61667	19910516	9999	9999	0	0	0	
GHCND:USC00412096	CRESSON 3 NW TX US	320	32.53333	-97.61667	19910517	9999	9999	0	0	0	
GHCND:USC00412096	CRESSON 3 NW TX US	320	32.53333	-97.61667	19910518	9999	9999	0	0	0	

STATION	STATION_NAME	ELEVATION	LATITUDE	LONGITUDE	DATE	DAPR	MDPR	PRCP	SNOW	SNWD
GHCND:USC00412096	CRESSON 3 NW TX US	320	32.53333	-97.61667	19910519	9999	9999	0	0	0
GHCND:USC00412096	CRESSON 3 NW TX US	320	32.53333	-97.61667	19910520	9999	9999	0	0	0
GHCND:USC00412096	CRESSON 3 NW TX US	320	32.53333	-97.61667	19910521	9999	9999	117	0	0
GHCND:USC00412096	CRESSON 3 NW TX US	320	32.53333	-97.61667	19910522	9999	9999	5	0	0
GHCND:USC00412096	CRESSON 3 NW TX US	320	32.53333	-97.61667	19910523	9999	9999	0	0	0
GHCND:USC00412096	CRESSON 3 NW TX US	320	32.53333	-97.61667	19910524	9999	9999	0	0	0
GHCND:USC00412096	CRESSON 3 NW TX US	320	32.53333	-97.61667	19910525	9999	9999	211	0	0
GHCND:USC00412096	CRESSON 3 NW TX US	320	32.53333	-97.61667	19910526	9999	9999	0	0	0
GHCND:USC00412096	CRESSON 3 NW TX US	320	32.53333	-97.61667	19910527	9999	9999	0	0	0
GHCND:USC00412096	CRESSON 3 NW TX US	320	32.53333	-97.61667	19910528	9999	9999	0	0	0
GHCND:USC00412096	CRESSON 3 NW TX US	320	32.53333	-97.61667	19910529	9999	9999	0	0	0
GHCND:USC00412096	CRESSON 3 NW TX US	320	32.53333	-97.61667	19910530	9999	9999	0	0	0
GHCND:USC00412096	CRESSON 3 NW TX US	320	32.53333	-97.61667	19910531	9999	9999	0	0	0
GHCND:USC00412096	CRESSON 3 NW TX US	320	32.53333	-97.61667	19910601	9999	9999	0	0	0
GHCND:USC00412096	CRESSON 3 NW TX US	320	32.53333	-97.61667	19910602	9999	9999	0	0	0
GHCND:USC00412096	CRESSON 3 NW TX US	320	32.53333	-97.61667	19910603	9999	9999	658	0	0
GHCND:USC00412096	CRESSON 3 NW TX US	320	32.53333	-97.61667	19910604	9999	9999	30	0	0
GHCND:USC00412096	CRESSON 3 NW TX US	320	32.53333	-97.61667	19910605	9999	9999	0	0	0
GHCND:USC00412096	CRESSON 3 NW TX US	320	32.53333	-97.61667	19910606	9999	9999	23	0	0
GHCND:USC00412096	CRESSON 3 NW TX US	320	32.53333	-97.61667	19910607	9999	9999	114	0	0
GHCND:USC00412096	CRESSON 3 NW TX US	320	32.53333	-97.61667	19910608	9999	9999	15	0	0
GHCND:USC00412096	CRESSON 3 NW TX US	320	32.53333	-97.61667	19910609	9999	9999	0	0	0
GHCND:USC00412096	CRESSON 3 NW TX US	320	32.53333	-97.61667	19910610	9999	9999	0	0	0
GHCND:USC00412096	CRESSON 3 NW TX US	320	32.53333	-97.61667	19910611	9999	9999	0	0	0
GHCND:USC00412096	CRESSON 3 NW TX US	320	32.53333	-97.61667	19910612	9999	9999	0	0	0
GHCND:USC00412096	CRESSON 3 NW TX US	320	32.53333	-97.61667	19910613	9999	9999	0	0	0
GHCND:USC00412096	CRESSON 3 NW TX US	320	32.53333	-97.61667	19910614	9999	9999	0	0	0
GHCND:USC00412096	CRESSON 3 NW TX US	320	32.53333	-97.61667	19910615	9999	9999	124	0	0
GHCND:USC00412096	CRESSON 3 NW TX US	320	32.53333	-97.61667	19910616	9999	9999	13	0	0
GHCND:USC00412096	CRESSON 3 NW TX US	320	32.53333	-97.61667	19910617	9999	9999	391	0	0
GHCND:USC00412096	CRESSON 3 NW TX US	320	32.53333	-97.61667	19910618	9999	9999	0	0	0
GHCND:USC00412096	CRESSON 3 NW TX US	320	32.53333	-97.61667	19910619	9999	9999	0	0	0
GHCND:USC00412096	CRESSON 3 NW TX US	320	32.53333	-97.61667	19910620	9999	9999	0	0	0
GHCND:USC00412096	CRESSON 3 NW TX US	320	32.53333	-97.61667	19910621	9999	9999	0	0	0
GHCND:USC00412096	CRESSON 3 NW TX US	320	32.53333	-97.61667	19910622	9999	9999	0	0	0
GHCND:USC00412096	CRESSON 3 NW TX US	320	32.53333	-97.61667	19910623	9999	9999	5	0	0
GHCND:USC00412096	CRESSON 3 NW TX US	320	32.53333	-97.61667	19910624	9999	9999	0	0	0
GHCND:USC00412096	CRESSON 3 NW TX US	320	32.53333	-97.61667	19910625	9999	9999	0	0	0
GHCND:USC00412096	CRESSON 3 NW TX US	320	32.53333	-97.61667	19910626	9999	9999	0	0	0
GHCND:USC00412096	CRESSON 3 NW TX US	320	32.53333	-97.61667	19910627	9999	9999	0	0	0
GHCND:USC00412096	CRESSON 3 NW TX US	320	32.53333	-97.61667	19910628	9999	9999	0	0	0



STATION	STATION_NAME	ELEVATION	LATITUDE	LONGITUDE	DATE	DAPR	MDPR	PRCP	SNOW	SNWD	
GHCND:USC00412096	CRESSON 3 NW TX US	320	32.53333	-97.61667	19910809	9999	9999	0	0	0	
GHCND:USC00412096	CRESSON 3 NW TX US	320	32.53333	-97.61667	19910810	9999	9999	0	0	0	
GHCND:USC00412096	CRESSON 3 NW TX US	320	32.53333	-97.61667	19910811	9999	9999	25	0	0	
GHCND:USC00412096	CRESSON 3 NW TX US	320	32.53333	-97.61667	19910812	9999	9999	28	0	0	
GHCND:USC00412096	CRESSON 3 NW TX US	320	32.53333	-97.61667	19910813	9999	9999	787	0	0	
GHCND:USC00412096	CRESSON 3 NW TX US	320	32.53333	-97.61667	19910814	9999	9999	58	0	0	
GHCND:USC00412096	CRESSON 3 NW TX US	320	32.53333	-97.61667	19910815	9999	9999	3	0	0	
GHCND:USC00412096	CRESSON 3 NW TX US	320	32.53333	-97.61667	19910816	9999	9999	0	0	0	
GHCND:USC00412096	CRESSON 3 NW TX US	320	32.53333	-97.61667	19910817	9999	9999	0	0	0	
GHCND:USC00412096	CRESSON 3 NW TX US	320	32.53333	-97.61667	19910818	9999	9999	0	0	0	
GHCND:USC00412096	CRESSON 3 NW TX US	320	32.53333	-97.61667	19910819	9999	9999	0	0	0	
GHCND:USC00412096	CRESSON 3 NW TX US	320	32.53333	-97.61667	19910820	9999	9999	0	0	0	
GHCND:USC00412096	CRESSON 3 NW TX US	320	32.53333	-97.61667	19910821	9999	9999	0	0	0	
GHCND:USC00412096	CRESSON 3 NW TX US	320	32.53333	-97.61667	19910822	9999	9999	41	0	0	
GHCND:USC00412096	CRESSON 3 NW TX US	320	32.53333	-97.61667	19910823	9999	9999	0	0	0	
GHCND:USC00412096	CRESSON 3 NW TX US	320	32.53333	-97.61667	19910824	9999	9999	0	0	0	
GHCND:USC00412096	CRESSON 3 NW TX US	320	32.53333	-97.61667	19910825	9999	9999	0	0	0	
GHCND:USC00412096	CRESSON 3 NW TX US	320	32.53333	-97.61667	19910826	9999	9999	0	0	0	
GHCND:USC00412096	CRESSON 3 NW TX US	320	32.53333	-97.61667	19910827	9999	9999	0	0	0	
GHCND:USC00412096	CRESSON 3 NW TX US	320	32.53333	-97.61667	19910828	9999	9999	0	0	0	
GHCND:USC00412096	CRESSON 3 NW TX US	320	32.53333	-97.61667	19910829	9999	9999	0	0	0	
GHCND:USC00412096	CRESSON 3 NW TX US	320	32.53333	-97.61667	19910830	9999	9999	117	0	0	
GHCND:USC00412096	CRESSON 3 NW TX US	320	32.53333	-97.61667	19910831	9999	9999	18	0	0	
GHCND:USC00412096	CRESSON 3 NW TX US	320	32.53333	-97.61667	19910901	9999	9999	0	0	0	
GHCND:USC00412096	CRESSON 3 NW TX US	320	32.53333	-97.61667	19910902	9999	9999	0	0	0	
GHCND:USC00412096	CRESSON 3 NW TX US	320	32.53333	-97.61667	19910903	9999	9999	269	0	0	
GHCND:USC00412096	CRESSON 3 NW TX US	320	32.53333	-97.61667	19910904	9999	9999	0	0	0	
GHCND:USC00412096	CRESSON 3 NW TX US	320	32.53333	-97.61667	19910905	9999	9999	0	0	0	
GHCND:USC00412096	CRESSON 3 NW TX US	320	32.53333	-97.61667	19910906	9999	9999	0	0	0	
GHCND:USC00412096	CRESSON 3 NW TX US	320	32.53333	-97.61667	19910907	9999	9999	51	0	0	
GHCND:USC00412096	CRESSON 3 NW TX US	320	32.53333	-97.61667	19910908	9999	9999	178	0	0	
GHCND:USC00412096	CRESSON 3 NW TX US	320	32.53333	-97.61667	19910909	9999	9999	3	0	0	
GHCND:USC00412096	CRESSON 3 NW TX US	320	32.53333	-97.61667	19910910	9999	9999	0	0	0	
GHCND:USC00412096	CRESSON 3 NW TX US	320	32.53333	-97.61667	19910911	9999	9999	0	0	0	
GHCND:USC00412096	CRESSON 3 NW TX US	320	32.53333	-97.61667	19910912	9999	9999	0	0	0	
GHCND:USC00412096	CRESSON 3 NW TX US	320	32.53333	-97.61667	19910913	9999	9999	0	0	0	
GHCND:USC00412096	CRESSON 3 NW TX US	320	32.53333	-97.61667	19910914	9999	9999	20	0	0	
GHCND:USC00412096	CRESSON 3 NW TX US	320	32.53333	-97.61667	19910915	9999	9999	0	0	0	
GHCND:USC00412096	CRESSON 3 NW TX US	320	32.53333	-97.61667	19910916	9999	9999	0	0	0	
GHCND:USC00412096	CRESSON 3 NW TX US	320	32.53333	-97.61667	19910917	9999	9999	485	0	0	
GHCND:USC00412096	CRESSON 3 NW TX US	320	32.53333	-97.61667	19910918	9999	9999	8	0	0	



STATION	STATION_NAME	ELEVATION	LATITUDE	LONGITUDE	DATE	DAPR	MDPR	PRCP	SNOW	SNWD
GHCND:USC00412096	CRESSON 3 NW TX US	320	32.53333	-97.61667	19911030	9999	9999	538	0	0
GHCND:USC00412096	CRESSON 3 NW TX US	320	32.53333	-97.61667	19911031	9999	9999	254	0	0
GHCND:USC00412096	CRESSON 3 NW TX US	320	32.53333	-97.61667	19911101	9999	9999	86	0	0
GHCND:USC00412096	CRESSON 3 NW TX US	320	32.53333	-97.61667	19911102	9999	9999	0	0	0
GHCND:USC00412096	CRESSON 3 NW TX US	320	32.53333	-97.61667	19911103	9999	9999	0	0	0
GHCND:USC00412096	CRESSON 3 NW TX US	320	32.53333	-97.61667	19911104	9999	9999	0	0	0
GHCND:USC00412096	CRESSON 3 NW TX US	320	32.53333	-97.61667	19911105	9999	9999	0	0	0
GHCND:USC00412096	CRESSON 3 NW TX US	320	32.53333	-97.61667	19911106	9999	9999	0	0	0
GHCND:USC00412096	CRESSON 3 NW TX US	320	32.53333	-97.61667	19911107	9999	9999	0	0	0
GHCND:USC00412096	CRESSON 3 NW TX US	320	32.53333	-97.61667	19911108	9999	9999	0	0	0
GHCND:USC00412096	CRESSON 3 NW TX US	320	32.53333	-97.61667	19911109	9999	9999	0	0	0
GHCND:USC00412096	CRESSON 3 NW TX US	320	32.53333	-97.61667	19911110	9999	9999	0	0	0
GHCND:USC00412096	CRESSON 3 NW TX US	320	32.53333	-97.61667	19911111	9999	9999	0	0	0
GHCND:USC00412096	CRESSON 3 NW TX US	320	32.53333	-97.61667	19911112	9999	9999	0	0	0
GHCND:USC00412096	CRESSON 3 NW TX US	320	32.53333	-97.61667	19911113	9999	9999	0	0	0
GHCND:USC00412096	CRESSON 3 NW TX US	320	32.53333	-97.61667	19911114	9999	9999	0	0	0
GHCND:USC00412096	CRESSON 3 NW TX US	320	32.53333	-97.61667	19911115	9999	9999	5	0	0
GHCND:USC00412096	CRESSON 3 NW TX US	320	32.53333	-97.61667	19911116	9999	9999	0	0	0
GHCND:USC00412096	CRESSON 3 NW TX US	320	32.53333	-97.61667	19911117	9999	9999	114	0	0
GHCND:USC00412096	CRESSON 3 NW TX US	320	32.53333	-97.61667	19911118	9999	9999	10	0	0
GHCND:USC00412096	CRESSON 3 NW TX US	320	32.53333	-97.61667	19911119	9999	9999	18	0	0
GHCND:USC00412096	CRESSON 3 NW TX US	320	32.53333	-97.61667	19911120	9999	9999	130	0	0
GHCND:USC00412096	CRESSON 3 NW TX US	320	32.53333	-97.61667	19911121	9999	9999	0	0	0
GHCND:USC00412096	CRESSON 3 NW TX US	320	32.53333	-97.61667	19911122	9999	9999	0	0	0
GHCND:USC00412096	CRESSON 3 NW TX US	320	32.53333	-97.61667	19911123	9999	9999	0	0	0
GHCND:USC00412096	CRESSON 3 NW TX US	320	32.53333	-97.61667	19911124	9999	9999	0	0	0
GHCND:USC00412096	CRESSON 3 NW TX US	320	32.53333	-97.61667	19911125	9999	9999	0	0	0
GHCND:USC00412096	CRESSON 3 NW TX US	320	32.53333	-97.61667	19911126	9999	9999	0	0	0
GHCND:USC00412096	CRESSON 3 NW TX US	320	32.53333	-97.61667	19911127	9999	9999	0	0	0
GHCND:USC00412096	CRESSON 3 NW TX US	320	32.53333	-97.61667	19911128	9999	9999	0	0	0
GHCND:USC00412096	CRESSON 3 NW TX US	320	32.53333	-97.61667	19911129	9999	9999	0	0	0
GHCND:USC00412096	CRESSON 3 NW TX US	320	32.53333	-97.61667	19911130	9999	9999	0	0	0
GHCND:USC00412096	CRESSON 3 NW TX US	320	32.53333	-97.61667	19911201	9999	9999	53	0	0
GHCND:USC00412096	CRESSON 3 NW TX US	320	32.53333	-97.61667	19911202	9999	9999	109	0	0
GHCND:USC00412096	CRESSON 3 NW TX US	320	32.53333	-97.61667	19911203	9999	9999	0	0	0
GHCND:USC00412096	CRESSON 3 NW TX US	320	32.53333	-97.61667	19911204	9999	9999	0	0	0
GHCND:USC00412096	CRESSON 3 NW TX US	320	32.53333	-97.61667	19911205	9999	9999	0	0	0
GHCND:USC00412096	CRESSON 3 NW TX US	320	32.53333	-97.61667	19911206	9999	9999	0	0	0
GHCND:USC00412096	CRESSON 3 NW TX US	320	32.53333	-97.61667	19911207	9999	9999	0	0	0
GHCND:USC00412096	CRESSON 3 NW TX US	320	32.53333	-97.61667	19911208	9999	9999	0	0	0
GHCND:USC00412096	CRESSON 3 NW TX US	320	32.53333	-97.61667	19911209	9999	9999	61	0	0



STATION	STATION_NAME	ELEVATION	LATITUDE	LONGITUDE	DATE	DAPR	MDPR	PRCP	SNOW	SNWD
GHCND:USC00412096	CRESSON 3 NW TX US	320	32.53333	-97.61667	19911210	9999	9999	0	0	0
GHCND:USC00412096	CRESSON 3 NW TX US	320	32.53333	-97.61667	19911211	9999	9999	20	0	0
GHCND:USC00412096	CRESSON 3 NW TX US	320	32.53333	-97.61667	19911212	9999	9999	135	0	0
GHCND:USC00412096	CRESSON 3 NW TX US	320	32.53333	-97.61667	19911213	9999	9999	0	0	0
GHCND:USC00412096	CRESSON 3 NW TX US	320	32.53333	-97.61667	19911214	9999	9999	0	0	0
GHCND:USC00412096	CRESSON 3 NW TX US	320	32.53333	-97.61667	19911215	9999	9999	0	0	0
GHCND:USC00412096	CRESSON 3 NW TX US	320	32.53333	-97.61667	19911216	9999	9999	0	0	0
GHCND:USC00412096	CRESSON 3 NW TX US	320	32.53333	-97.61667	19911217	9999	9999	0	0	0
GHCND:USC00412096	CRESSON 3 NW TX US	320	32.53333	-97.61667	19911218	9999	9999	13	0	0
GHCND:USC00412096	CRESSON 3 NW TX US	320	32.53333	-97.61667	19911219	9999	9999	274	0	0
GHCND:USC00412096	CRESSON 3 NW TX US	320	32.53333	-97.61667	19911220	9999	9999	399	0	0
GHCND:USC00412096	CRESSON 3 NW TX US	320	32.53333	-97.61667	19911221	9999	9999	1133	0	0
GHCND:USC00412096	CRESSON 3 NW TX US	320	32.53333	-97.61667	19911222	9999	9999	135	0	0
GHCND:USC00412096	CRESSON 3 NW TX US	320	32.53333	-97.61667	19911223	9999	9999	71	0	0
GHCND:USC00412096	CRESSON 3 NW TX US	320	32.53333	-97.61667	19911224	9999	9999	0	0	0
GHCND:USC00412096	CRESSON 3 NW TX US	320	32.53333	-97.61667	19911225	9999	9999	0	0	0
GHCND:USC00412096	CRESSON 3 NW TX US	320	32.53333	-97.61667	19911226	9999	9999	41	0	0
GHCND:USC00412096	CRESSON 3 NW TX US	320	32.53333	-97.61667	19911227	9999	9999	5	0	0
GHCND:USC00412096	CRESSON 3 NW TX US	320	32.53333	-97.61667	19911228	9999	9999	0	0	0
GHCND:USC00412096	CRESSON 3 NW TX US	320	32.53333	-97.61667	19911229	9999	9999	0	0	0
GHCND:USC00412096	CRESSON 3 NW TX US	320	32.53333	-97.61667	19911230	9999	9999	0	0	0
GHCND:USC00412096	CRESSON 3 NW TX US	320	32.53333	-97.61667	19911231	9999	9999	0	0	0
GHCND:USC00412096	CRESSON 3 NW TX US	320	32.53333	-97.61667	19920101	9999	9999	84	0	0
GHCND:USC00412096	CRESSON 3 NW TX US	320	32.53333	-97.61667	19920102	9999	9999	5	0	0
GHCND:USC00412096	CRESSON 3 NW TX US	320	32.53333	-97.61667	19920103	9999	9999	0	0	0
GHCND:USC00412096	CRESSON 3 NW TX US	320	32.53333	-97.61667	19920104	9999	9999	0	0	0
GHCND:USC00412096	CRESSON 3 NW TX US	320	32.53333	-97.61667	19920105	9999	9999	15	0	0
GHCND:USC00412096	CRESSON 3 NW TX US	320	32.53333	-97.61667	19920106	9999	9999	0	0	0
GHCND:USC00412096	CRESSON 3 NW TX US	320	32.53333	-97.61667	19920107	9999	9999	0	0	0
GHCND:USC00412096	CRESSON 3 NW TX US	320	32.53333	-97.61667	19920108	9999	9999	0	0	0
GHCND:USC00412096	CRESSON 3 NW TX US	320	32.53333	-97.61667	19920109	9999	9999	0	0	0
GHCND:USC00412096	CRESSON 3 NW TX US	320	32.53333	-97.61667	19920110	9999	9999	0	0	0
GHCND:USC00412096	CRESSON 3 NW TX US	320	32.53333	-97.61667	19920111	9999	9999	0	0	0
GHCND:USC00412096	CRESSON 3 NW TX US	320	32.53333	-97.61667	19920112	9999	9999	36	0	0
GHCND:USC00412096	CRESSON 3 NW TX US	320	32.53333	-97.61667	19920113	9999	9999	3	0	0
GHCND:USC00412096	CRESSON 3 NW TX US	320	32.53333	-97.61667	19920114	9999	9999	3	9999	9999
GHCND:USC00412096	CRESSON 3 NW TX US	320	32.53333	-97.61667	19920116	9999	9999	0	0	0
GHCND:USC00412096	CRESSON 3 NW TX US	320	32.53333	-97.61667	19920117	9999	9999	0	0	0
GHCND:USC00412096	CRESSON 3 NW TX US	320	32.53333	-97.61667	19920118	9999	9999	203	9999	9999
GHCND:USC00412096	CRESSON 3 NW TX US	320	32.53333	-97.61667	19920119	9999	9999	20	9999	9999
GHCND:USC00412096	CRESSON 3 NW TX US	320	32.53333	-97.61667	19920120	9999	9999	0	0	9999

STATION	STATION_NAME	ELEVATION	LATITUDE	LONGITUDE	DATE	DAPR	MDPR	PRCP	SNOW	SNWD
GHCND:USC00412096	CRESSON 3 NW TX US	320	32.53333	-97.61667	19920121	9999	9999	0	0	9999
GHCND:USC00412096	CRESSON 3 NW TX US	320	32.53333	-97.61667	19920122	9999	9999	79	0	9999
GHCND:USC00412096	CRESSON 3 NW TX US	320	32.53333	-97.61667	19920123	9999	9999	0	0	9999
GHCND:USC00412096	CRESSON 3 NW TX US	320	32.53333	-97.61667	19920124	9999	9999	0	0	9999
GHCND:USC00412096	CRESSON 3 NW TX US	320	32.53333	-97.61667	19920125	9999	9999	0	0	9999
GHCND:USC00412096	CRESSON 3 NW TX US	320	32.53333	-97.61667	19920126	9999	9999	13	0	9999
GHCND:USC00412096	CRESSON 3 NW TX US	320	32.53333	-97.61667	19920127	9999	9999	302	0	9999
GHCND:USC00412096	CRESSON 3 NW TX US	320	32.53333	-97.61667	19920128	9999	9999	25	0	9999
GHCND:USC00412096	CRESSON 3 NW TX US	320	32.53333	-97.61667	19920129	9999	9999	28	0	9999
GHCND:USC00412096	CRESSON 3 NW TX US	320	32.53333	-97.61667	19920130	9999	9999	0	0	9999
GHCND:USC00412096	CRESSON 3 NW TX US	320	32.53333	-97.61667	19920131	9999	9999	0	0	9999
GHCND:USC00412096	CRESSON 3 NW TX US	320	32.53333	-97.61667	19920201	9999	9999	0	0	0
GHCND:USC00412096	CRESSON 3 NW TX US	320	32.53333	-97.61667	19920202	9999	9999	0	0	0
GHCND:USC00412096	CRESSON 3 NW TX US	320	32.53333	-97.61667	19920203	9999	9999	33	0	0
GHCND:USC00412096	CRESSON 3 NW TX US	320	32.53333	-97.61667	19920204	9999	9999	356	0	0
GHCND:USC00412096	CRESSON 3 NW TX US	320	32.53333	-97.61667	19920205	9999	9999	3	0	0
GHCND:USC00412096	CRESSON 3 NW TX US	320	32.53333	-97.61667	19920206	9999	9999	0	0	0
GHCND:USC00412096	CRESSON 3 NW TX US	320	32.53333	-97.61667	19920207	9999	9999	0	0	0
GHCND:USC00412096	CRESSON 3 NW TX US	320	32.53333	-97.61667	19920208	9999	9999	0	0	0
GHCND:USC00412096	CRESSON 3 NW TX US	320	32.53333	-97.61667	19920209	9999	9999	0	0	0
GHCND:USC00412096	CRESSON 3 NW TX US	320	32.53333	-97.61667	19920210	9999	9999	0	0	0
GHCND:USC00412096	CRESSON 3 NW TX US	320	32.53333	-97.61667	19920211	9999	9999	0	0	0
GHCND:USC00412096	CRESSON 3 NW TX US	320	32.53333	-97.61667	19920212	9999	9999	0	0	0
GHCND:USC00412096	CRESSON 3 NW TX US	320	32.53333	-97.61667	19920213	9999	9999	25	0	0
GHCND:USC00412096	CRESSON 3 NW TX US	320	32.53333	-97.61667	19920214	9999	9999	8	0	0
GHCND:USC00412096	CRESSON 3 NW TX US	320	32.53333	-97.61667	19920215	9999	9999	0	0	0
GHCND:USC00412096	CRESSON 3 NW TX US	320	32.53333	-97.61667	19920216	9999	9999	0	0	0
GHCND:USC00412096	CRESSON 3 NW TX US	320	32.53333	-97.61667	19920217	9999	9999	18	0	0
GHCND:USC00412096	CRESSON 3 NW TX US	320	32.53333	-97.61667	19920218	9999	9999	0	0	0
GHCND:USC00412096	CRESSON 3 NW TX US	320	32.53333	-97.61667	19920219	9999	9999	0	0	0
GHCND:USC00412096	CRESSON 3 NW TX US	320	32.53333	-97.61667	19920220	9999	9999	0	0	0
GHCND:USC00412096	CRESSON 3 NW TX US	320	32.53333	-97.61667	19920221	9999	9999	0	0	0
GHCND:USC00412096	CRESSON 3 NW TX US	320	32.53333	-97.61667	19920222	9999	9999	3	0	0
GHCND:USC00412096	CRESSON 3 NW TX US	320	32.53333	-97.61667	19920223	9999	9999	51	0	0
GHCND:USC00412096	CRESSON 3 NW TX US	320	32.53333	-97.61667	19920224	9999	9999	3	0	0
GHCND:USC00412096	CRESSON 3 NW TX US	320	32.53333	-97.61667	19920225	9999	9999	460	0	0
GHCND:USC00412096	CRESSON 3 NW TX US	320	32.53333	-97.61667	19920226	9999	9999	33	0	0
GHCND:USC00412096	CRESSON 3 NW TX US	320	32.53333	-97.61667	19920227	9999	9999	0	0	0
GHCND:USC00412096	CRESSON 3 NW TX US	320	32.53333	-97.61667	19920228	9999	9999	0	0	0
GHCND:USC00412096	CRESSON 3 NW TX US	320	32.53333	-97.61667	19920229	9999	9999	0	0	0
GHCND:USC00412096	CRESSON 3 NW TX US	320	32.53333	-97.61667	19920301	9999	9999	0	0	0

STATION	STATION_NAME	ELEVATION	LATITUDE	LONGITUDE	DATE	DAPR	MDPR	PRCP	SNOW	SNWD	
GHCND:USC00412096	CRESSON 3 NW TX US	320	32.53333	-97.61667	19920302	9999	9999	0	0	0	
GHCND:USC00412096	CRESSON 3 NW TX US	320	32.53333	-97.61667	19920303	9999	9999	0	0	0	
GHCND:USC00412096	CRESSON 3 NW TX US	320	32.53333	-97.61667	19920304	9999	9999	188	0	0	
GHCND:USC00412096	CRESSON 3 NW TX US	320	32.53333	-97.61667	19920305	9999	9999	53	0	0	
GHCND:USC00412096	CRESSON 3 NW TX US	320	32.53333	-97.61667	19920306	9999	9999	0	0	0	
GHCND:USC00412096	CRESSON 3 NW TX US	320	32.53333	-97.61667	19920307	9999	9999	0	0	0	
GHCND:USC00412096	CRESSON 3 NW TX US	320	32.53333	-97.61667	19920308	9999	9999	0	0	0	
GHCND:USC00412096	CRESSON 3 NW TX US	320	32.53333	-97.61667	19920309	9999	9999	203	0	0	
GHCND:USC00412096	CRESSON 3 NW TX US	320	32.53333	-97.61667	19920310	9999	9999	0	0	0	
GHCND:USC00412096	CRESSON 3 NW TX US	320	32.53333	-97.61667	19920311	9999	9999	0	0	0	
GHCND:USC00412096	CRESSON 3 NW TX US	320	32.53333	-97.61667	19920312	9999	9999	0	0	0	
GHCND:USC00412096	CRESSON 3 NW TX US	320	32.53333	-97.61667	19920313	9999	9999	0	0	0	
GHCND:USC00412096	CRESSON 3 NW TX US	320	32.53333	-97.61667	19920314	9999	9999	0	0	0	
GHCND:USC00412096	CRESSON 3 NW TX US	320	32.53333	-97.61667	19920315	9999	9999	0	0	0	
GHCND:USC00412096	CRESSON 3 NW TX US	320	32.53333	-97.61667	19920316	9999	9999	0	0	0	
GHCND:USC00412096	CRESSON 3 NW TX US	320	32.53333	-97.61667	19920317	9999	9999	0	0	0	
GHCND:USC00412096	CRESSON 3 NW TX US	320	32.53333	-97.61667	19920318	9999	9999	61	0	0	
GHCND:USC00412096	CRESSON 3 NW TX US	320	32.53333	-97.61667	19920319	9999	9999	3	0	0	
GHCND:USC00412096	CRESSON 3 NW TX US	320	32.53333	-97.61667	19920320	9999	9999	0	0	0	
GHCND:USC00412096	CRESSON 3 NW TX US	320	32.53333	-97.61667	19920321	9999	9999	0	0	0	
GHCND:USC00412096	CRESSON 3 NW TX US	320	32.53333	-97.61667	19920322	9999	9999	0	0	0	
GHCND:USC00412096	CRESSON 3 NW TX US	320	32.53333	-97.61667	19920323	9999	9999	0	0	0	
GHCND:USC00412096	CRESSON 3 NW TX US	320	32.53333	-97.61667	19920324	9999	9999	0	0	0	
GHCND:USC00412096	CRESSON 3 NW TX US	320	32.53333	-97.61667	19920325	9999	9999	0	0	0	
GHCND:USC00412096	CRESSON 3 NW TX US	320	32.53333	-97.61667	19920326	9999	9999	0	0	0	
GHCND:USC00412096	CRESSON 3 NW TX US	320	32.53333	-97.61667	19920327	9999	9999	0	0	0	
GHCND:USC00412096	CRESSON 3 NW TX US	320	32.53333	-97.61667	19920328	9999	9999	25	0	0	
GHCND:USC00412096	CRESSON 3 NW TX US	320	32.53333	-97.61667	19920329	9999	9999	0	0	0	
GHCND:USC00412096	CRESSON 3 NW TX US	320	32.53333	-97.61667	19920330	9999	9999	0	0	0	
GHCND:USC00412096	CRESSON 3 NW TX US	320	32.53333	-97.61667	19920331	9999	9999	0	0	0	
GHCND:USC00412096	CRESSON 3 NW TX US	320	32.53333	-97.61667	19920401	9999	9999	0	0	0	
GHCND:USC00412096	CRESSON 3 NW TX US	320	32.53333	-97.61667	19920402	9999	9999	0	0	0	
GHCND:USC00412096	CRESSON 3 NW TX US	320	32.53333	-97.61667	19920403	9999	9999	25	0	0	
GHCND:USC00412096	CRESSON 3 NW TX US	320	32.53333	-97.61667	19920404	9999	9999	0	0	0	
GHCND:USC00412096	CRESSON 3 NW TX US	320	32.53333	-97.61667	19920405	9999	9999	0	0	0	
GHCND:USC00412096	CRESSON 3 NW TX US	320	32.53333	-97.61667	19920406	9999	9999	140	0	0	
GHCND:USC00412096	CRESSON 3 NW TX US	320	32.53333	-97.61667	19920407	9999	9999	5	0	0	
GHCND:USC00412096	CRESSON 3 NW TX US	320	32.53333	-97.61667	19920408	9999	9999	0	0	0	
GHCND:USC00412096	CRESSON 3 NW TX US	320	32.53333	-97.61667	19920409	9999	9999	0	0	0	
GHCND:USC00412096	CRESSON 3 NW TX US	320	32.53333	-97.61667	19920410	9999	9999	0	0	0	
GHCND:USC00412096	CRESSON 3 NW TX US	320	32.53333	-97.61667	19920411	9999	9999	0	0	0	

STATION	STATION_NAME	ELEVATION	LATITUDE	LONGITUDE	DATE	DAPR	MDPR	PRCP	SNOW	SNWD	
GHCND:USC00412096	CRESSON 3 NW TX US	320	32.53333	-97.61667	19920412	9999	9999	0	0	0	
GHCND:USC00412096	CRESSON 3 NW TX US	320	32.53333	-97.61667	19920413	9999	9999	0	0	0	
GHCND:USC00412096	CRESSON 3 NW TX US	320	32.53333	-97.61667	19920414	9999	9999	0	0	0	
GHCND:USC00412096	CRESSON 3 NW TX US	320	32.53333	-97.61667	19920415	9999	9999	0	0	0	
GHCND:USC00412096	CRESSON 3 NW TX US	320	32.53333	-97.61667	19920416	9999	9999	0	0	0	
GHCND:USC00412096	CRESSON 3 NW TX US	320	32.53333	-97.61667	19920417	9999	9999	140	0	0	
GHCND:USC00412096	CRESSON 3 NW TX US	320	32.53333	-97.61667	19920418	9999	9999	15	0	0	
GHCND:USC00412096	CRESSON 3 NW TX US	320	32.53333	-97.61667	19920419	9999	9999	5	0	0	
GHCND:USC00412096	CRESSON 3 NW TX US	320	32.53333	-97.61667	19920420	9999	9999	175	0	0	
GHCND:USC00412096	CRESSON 3 NW TX US	320	32.53333	-97.61667	19920421	9999	9999	0	0	0	
GHCND:USC00412096	CRESSON 3 NW TX US	320	32.53333	-97.61667	19920422	9999	9999	0	0	0	
GHCND:USC00412096	CRESSON 3 NW TX US	320	32.53333	-97.61667	19920423	9999	9999	0	0	0	
GHCND:USC00412096	CRESSON 3 NW TX US	320	32.53333	-97.61667	19920424	9999	9999	0	0	0	
GHCND:USC00412096	CRESSON 3 NW TX US	320	32.53333	-97.61667	19920425	9999	9999	0	0	0	
GHCND:USC00412096	CRESSON 3 NW TX US	320	32.53333	-97.61667	19920426	9999	9999	0	0	0	
GHCND:USC00412096	CRESSON 3 NW TX US	320	32.53333	-97.61667	19920427	9999	9999	5	0	0	
GHCND:USC00412096	CRESSON 3 NW TX US	320	32.53333	-97.61667	19920428	9999	9999	0	0	0	
GHCND:USC00412096	CRESSON 3 NW TX US	320	32.53333	-97.61667	19920429	9999	9999	53	0	0	
GHCND:USC00412096	CRESSON 3 NW TX US	320	32.53333	-97.61667	19920430	9999	9999	0	0	0	
GHCND:USC00412096	CRESSON 3 NW TX US	320	32.53333	-97.61667	19920501	9999	9999	0	0	0	
GHCND:USC00412096	CRESSON 3 NW TX US	320	32.53333	-97.61667	19920502	9999	9999	0	0	0	
GHCND:USC00412096	CRESSON 3 NW TX US	320	32.53333	-97.61667	19920503	9999	9999	0	0	0	
GHCND:USC00412096	CRESSON 3 NW TX US	320	32.53333	-97.61667	19920504	9999	9999	198	0	0	
GHCND:USC00412096	CRESSON 3 NW TX US	320	32.53333	-97.61667	19920505	9999	9999	0	0	0	
GHCND:USC00412096	CRESSON 3 NW TX US	320	32.53333	-97.61667	19920506	9999	9999	0	0	0	
GHCND:USC00412096	CRESSON 3 NW TX US	320	32.53333	-97.61667	19920507	9999	9999	0	0	0	
GHCND:USC00412096	CRESSON 3 NW TX US	320	32.53333	-97.61667	19920508	9999	9999	0	0	0	
GHCND:USC00412096	CRESSON 3 NW TX US	320	32.53333	-97.61667	19920509	9999	9999	0	0	0	
GHCND:USC00412096	CRESSON 3 NW TX US	320	32.53333	-97.61667	19920510	9999	9999	0	0	0	
GHCND:USC00412096	CRESSON 3 NW TX US	320	32.53333	-97.61667	19920511	9999	9999	0	0	0	
GHCND:USC00412096	CRESSON 3 NW TX US	320	32.53333	-97.61667	19920512	9999	9999	0	0	0	
GHCND:USC00412096	CRESSON 3 NW TX US	320	32.53333	-97.61667	19920513	9999	9999	15	0	0	
GHCND:USC00412096	CRESSON 3 NW TX US	320	32.53333	-97.61667	19920514	9999	9999	0	0	0	
GHCND:USC00412096	CRESSON 3 NW TX US	320	32.53333	-97.61667	19920515	9999	9999	0	0	0	
GHCND:USC00412096	CRESSON 3 NW TX US	320	32.53333	-97.61667	19920516	9999	9999	0	0	0	
GHCND:USC00412096	CRESSON 3 NW TX US	320	32.53333	-97.61667	19920517	9999	9999	137	0	0	
GHCND:USC00412096	CRESSON 3 NW TX US	320	32.53333	-97.61667	19920518	9999	9999	30	0	0	
GHCND:USC00412096	CRESSON 3 NW TX US	320	32.53333	-97.61667	19920519	9999	9999	61	0	0	
GHCND:USC00412096	CRESSON 3 NW TX US	320	32.53333	-97.61667	19920520	9999	9999	224	0	0	
GHCND:USC00412096	CRESSON 3 NW TX US	320	32.53333	-97.61667	19920521	9999	9999	23	0	0	
GHCND:USC00412096	CRESSON 3 NW TX US	320	32.53333	-97.61667	19920522	9999	9999	216	0	0	

STATION	STATION_NAME	ELEVATION	LATITUDE	LONGITUDE	DATE	DAPR	MDPR	PRCP	SNOW	SNWD	
GHCND:USC00412096	CRESSON 3 NW TX US	320	32.53333	-97.61667	19920523	9999	9999	0	0	0	
GHCND:USC00412096	CRESSON 3 NW TX US	320	32.53333	-97.61667	19920524	9999	9999	0	0	0	
GHCND:USC00412096	CRESSON 3 NW TX US	320	32.53333	-97.61667	19920525	9999	9999	0	0	0	
GHCND:USC00412096	CRESSON 3 NW TX US	320	32.53333	-97.61667	19920526	9999	9999	267	0	0	
GHCND:USC00412096	CRESSON 3 NW TX US	320	32.53333	-97.61667	19920527	9999	9999	0	0	0	
GHCND:USC00412096	CRESSON 3 NW TX US	320	32.53333	-97.61667	19920528	9999	9999	119	0	0	
GHCND:USC00412096	CRESSON 3 NW TX US	320	32.53333	-97.61667	19920529	9999	9999	25	0	0	
GHCND:USC00412096	CRESSON 3 NW TX US	320	32.53333	-97.61667	19920530	9999	9999	0	0	0	
GHCND:USC00412096	CRESSON 3 NW TX US	320	32.53333	-97.61667	19920531	9999	9999	5	0	0	
GHCND:USC00412096	CRESSON 3 NW TX US	320	32.53333	-97.61667	19920601	9999	9999	53	0	0	
GHCND:USC00412096	CRESSON 3 NW TX US	320	32.53333	-97.61667	19920602	9999	9999	117	0	0	
GHCND:USC00412096	CRESSON 3 NW TX US	320	32.53333	-97.61667	19920603	9999	9999	0	0	0	
GHCND:USC00412096	CRESSON 3 NW TX US	320	32.53333	-97.61667	19920604	9999	9999	0	0	0	
GHCND:USC00412096	CRESSON 3 NW TX US	320	32.53333	-97.61667	19920605	9999	9999	0	0	0	
GHCND:USC00412096	CRESSON 3 NW TX US	320	32.53333	-97.61667	19920606	9999	9999	61	0	0	
GHCND:USC00412096	CRESSON 3 NW TX US	320	32.53333	-97.61667	19920607	9999	9999	0	0	0	
GHCND:USC00412096	CRESSON 3 NW TX US	320	32.53333	-97.61667	19920608	9999	9999	5	0	0	
GHCND:USC00412096	CRESSON 3 NW TX US	320	32.53333	-97.61667	19920609	9999	9999	10	0	0	
GHCND:USC00412096	CRESSON 3 NW TX US	320	32.53333	-97.61667	19920610	9999	9999	0	0	0	
GHCND:USC00412096	CRESSON 3 NW TX US	320	32.53333	-97.61667	19920611	9999	9999	8	0	0	
GHCND:USC00412096	CRESSON 3 NW TX US	320	32.53333	-97.61667	19920612	9999	9999	0	0	0	
GHCND:USC00412096	CRESSON 3 NW TX US	320	32.53333	-97.61667	19920613	9999	9999	0	0	0	
GHCND:USC00412096	CRESSON 3 NW TX US	320	32.53333	-97.61667	19920614	9999	9999	0	0	0	
GHCND:USC00412096	CRESSON 3 NW TX US	320	32.53333	-97.61667	19920615	9999	9999	0	0	0	
GHCND:USC00412096	CRESSON 3 NW TX US	320	32.53333	-97.61667	19920616	9999	9999	0	0	0	
GHCND:USC00412096	CRESSON 3 NW TX US	320	32.53333	-97.61667	19920617	9999	9999	0	0	0	
GHCND:USC00412096	CRESSON 3 NW TX US	320	32.53333	-97.61667	19920618	9999	9999	0	0	0	
GHCND:USC00412096	CRESSON 3 NW TX US	320	32.53333	-97.61667	19920619	9999	9999	0	0	0	
GHCND:USC00412096	CRESSON 3 NW TX US	320	32.53333	-97.61667	19920620	9999	9999	0	0	0	
GHCND:USC00412096	CRESSON 3 NW TX US	320	32.53333	-97.61667	19920621	9999	9999	0	0	0	
GHCND:USC00412096	CRESSON 3 NW TX US	320	32.53333	-97.61667	19920622	9999	9999	267	0	0	
GHCND:USC00412096	CRESSON 3 NW TX US	320	32.53333	-97.61667	19920623	9999	9999	3	0	0	
GHCND:USC00412096	CRESSON 3 NW TX US	320	32.53333	-97.61667	19920624	9999	9999	86	0	0	
GHCND:USC00412096	CRESSON 3 NW TX US	320	32.53333	-97.61667	19920625	9999	9999	0	0	0	
GHCND:USC00412096	CRESSON 3 NW TX US	320	32.53333	-97.61667	19920626	9999	9999	208	0	0	
GHCND:USC00412096	CRESSON 3 NW TX US	320	32.53333	-97.61667	19920627	9999	9999	5	0	0	
GHCND:USC00412096	CRESSON 3 NW TX US	320	32.53333	-97.61667	19920628	9999	9999	71	0	0	
GHCND:USC00412096	CRESSON 3 NW TX US	320	32.53333	-97.61667	19920629	9999	9999	58	0	0	
GHCND:USC00412096	CRESSON 3 NW TX US	320	32.53333	-97.61667	19920630	9999	9999	0	0	0	
GHCND:USC00412096	CRESSON 3 NW TX US	320	32.53333	-97.61667	19920701	9999	9999	0	0	0	
GHCND:USC00412096	CRESSON 3 NW TX US	320	32.53333	-97.61667	19920702	9999	9999	0	0	0	

STATION	STATION_NAME	ELEVATION	LATITUDE	LONGITUDE	DATE	DAPR	MDPR	PRCP	SNOW	SNWD
GHCND:USC00412096	CRESSON 3 NW TX US	320	32.53333	-97.61667	19920703	9999	9999	5	0	0
GHCND:USC00412096	CRESSON 3 NW TX US	320	32.53333	-97.61667	19920704	9999	9999	0	0	0
GHCND:USC00412096	CRESSON 3 NW TX US	320	32.53333	-97.61667	19920705	9999	9999	0	0	0
GHCND:USC00412096	CRESSON 3 NW TX US	320	32.53333	-97.61667	19920706	9999	9999	0	0	0
GHCND:USC00412096	CRESSON 3 NW TX US	320	32.53333	-97.61667	19920707	9999	9999	0	0	0
GHCND:USC00412096	CRESSON 3 NW TX US	320	32.53333	-97.61667	19920708	9999	9999	0	0	0
GHCND:USC00412096	CRESSON 3 NW TX US	320	32.53333	-97.61667	19920709	9999	9999	0	0	0
GHCND:USC00412096	CRESSON 3 NW TX US	320	32.53333	-97.61667	19920710	9999	9999	0	0	0
GHCND:USC00412096	CRESSON 3 NW TX US	320	32.53333	-97.61667	19920711	9999	9999	0	0	0
GHCND:USC00412096	CRESSON 3 NW TX US	320	32.53333	-97.61667	19920712	9999	9999	0	0	0
GHCND:USC00412096	CRESSON 3 NW TX US	320	32.53333	-97.61667	19920713	9999	9999	0	0	0
GHCND:USC00412096	CRESSON 3 NW TX US	320	32.53333	-97.61667	19920714	9999	9999	0	0	0
GHCND:USC00412096	CRESSON 3 NW TX US	320	32.53333	-97.61667	19920715	9999	9999	36	0	0
GHCND:USC00412096	CRESSON 3 NW TX US	320	32.53333	-97.61667	19920716	9999	9999	0	0	0
GHCND:USC00412096	CRESSON 3 NW TX US	320	32.53333	-97.61667	19920717	9999	9999	10	0	0
GHCND:USC00412096	CRESSON 3 NW TX US	320	32.53333	-97.61667	19920718	9999	9999	0	0	0
GHCND:USC00412096	CRESSON 3 NW TX US	320	32.53333	-97.61667	19920719	9999	9999	15	0	0
GHCND:USC00412096	CRESSON 3 NW TX US	320	32.53333	-97.61667	19920720	9999	9999	0	0	0
GHCND:USC00412096	CRESSON 3 NW TX US	320	32.53333	-97.61667	19920721	9999	9999	185	0	0
GHCND:USC00412096	CRESSON 3 NW TX US	320	32.53333	-97.61667	19920722	9999	9999	0	0	0
GHCND:USC00412096	CRESSON 3 NW TX US	320	32.53333	-97.61667	19920723	9999	9999	0	0	0
GHCND:USC00412096	CRESSON 3 NW TX US	320	32.53333	-97.61667	19920724	9999	9999	0	0	0
GHCND:USC00412096	CRESSON 3 NW TX US	320	32.53333	-97.61667	19920725	9999	9999	0	0	0
GHCND:USC00412096	CRESSON 3 NW TX US	320	32.53333	-97.61667	19920726	9999	9999	0	0	0
GHCND:USC00412096	CRESSON 3 NW TX US	320	32.53333	-97.61667	19920727	9999	9999	0	0	0
GHCND:USC00412096	CRESSON 3 NW TX US	320	32.53333	-97.61667	19920728	9999	9999	180	0	0
GHCND:USC00412096	CRESSON 3 NW TX US	320	32.53333	-97.61667	19920729	9999	9999	13	0	0
GHCND:USC00412096	CRESSON 3 NW TX US	320	32.53333	-97.61667	19920730	9999	9999	13	0	0
GHCND:USC00412096	CRESSON 3 NW TX US	320	32.53333	-97.61667	19920731	9999	9999	76	0	0
GHCND:USC00412096	CRESSON 3 NW TX US	320	32.53333	-97.61667	19920801	9999	9999	0	0	0
GHCND:USC00412096	CRESSON 3 NW TX US	320	32.53333	-97.61667	19920802	9999	9999	0	0	0
GHCND:USC00412096	CRESSON 3 NW TX US	320	32.53333	-97.61667	19920803	9999	9999	218	0	0
GHCND:USC00412096	CRESSON 3 NW TX US	320	32.53333	-97.61667	19920804	9999	9999	0	0	0
GHCND:USC00412096	CRESSON 3 NW TX US	320	32.53333	-97.61667	19920805	9999	9999	0	0	0
GHCND:USC00412096	CRESSON 3 NW TX US	320	32.53333	-97.61667	19920806	9999	9999	0	0	0
GHCND:USC00412096	CRESSON 3 NW TX US	320	32.53333	-97.61667	19920807	9999	9999	0	0	0
GHCND:USC00412096	CRESSON 3 NW TX US	320	32.53333	-97.61667	19920808	9999	9999	0	0	0
GHCND:USC00412096	CRESSON 3 NW TX US	320	32.53333	-97.61667	19920809	9999	9999	0	0	0
GHCND:USC00412096	CRESSON 3 NW TX US	320	32.53333	-97.61667	19920810	9999	9999	0	0	0
GHCND:USC00412096	CRESSON 3 NW TX US	320	32.53333	-97.61667	19920811	9999	9999	0	0	0
GHCND:USC00412096	CRESSON 3 NW TX US	320	32.53333	-97.61667	19920812	9999	9999	0	0	0

STATION	STATION_NAME	ELEVATION	LATITUDE	LONGITUDE	DATE	DAPR	MDPR	PRCP	SNOW	SNWD
GHCND:USC00412096	CRESSON 3 NW TX US	320	32.53333	-97.61667	19920813	9999	9999	124	0	0
GHCND:USC00412096	CRESSON 3 NW TX US	320	32.53333	-97.61667	19920814	9999	9999	0	0	0
GHCND:USC00412096	CRESSON 3 NW TX US	320	32.53333	-97.61667	19920815	9999	9999	0	0	0
GHCND:USC00412096	CRESSON 3 NW TX US	320	32.53333	-97.61667	19920816	9999	9999	0	0	0
GHCND:USC00412096	CRESSON 3 NW TX US	320	32.53333	-97.61667	19920817	9999	9999	0	0	0
GHCND:USC00412096	CRESSON 3 NW TX US	320	32.53333	-97.61667	19920818	9999	9999	0	0	0
GHCND:USC00412096	CRESSON 3 NW TX US	320	32.53333	-97.61667	19920819	9999	9999	371	0	0
GHCND:USC00412096	CRESSON 3 NW TX US	320	32.53333	-97.61667	19920820	9999	9999	13	0	0
GHCND:USC00412096	CRESSON 3 NW TX US	320	32.53333	-97.61667	19920821	9999	9999	0	0	0
GHCND:USC00412096	CRESSON 3 NW TX US	320	32.53333	-97.61667	19920822	9999	9999	0	0	0
GHCND:USC00412096	CRESSON 3 NW TX US	320	32.53333	-97.61667	19920823	9999	9999	0	0	0
GHCND:USC00412096	CRESSON 3 NW TX US	320	32.53333	-97.61667	19920824	9999	9999	0	0	0
GHCND:USC00412096	CRESSON 3 NW TX US	320	32.53333	-97.61667	19920825	9999	9999	0	0	0
GHCND:USC00412096	CRESSON 3 NW TX US	320	32.53333	-97.61667	19920826	9999	9999	0	0	0
GHCND:USC00412096	CRESSON 3 NW TX US	320	32.53333	-97.61667	19920827	9999	9999	0	0	0
GHCND:USC00412096	CRESSON 3 NW TX US	320	32.53333	-97.61667	19920828	9999	9999	0	0	0
GHCND:USC00412096	CRESSON 3 NW TX US	320	32.53333	-97.61667	19920829	9999	9999	0	0	0
GHCND:USC00412096	CRESSON 3 NW TX US	320	32.53333	-97.61667	19920830	9999	9999	0	0	0
GHCND:USC00412096	CRESSON 3 NW TX US	320	32.53333	-97.61667	19920831	9999	9999	0	0	0
GHCND:USC00412096	CRESSON 3 NW TX US	320	32.53333	-97.61667	19920901	9999	9999	66	0	0
GHCND:USC00412096	CRESSON 3 NW TX US	320	32.53333	-97.61667	19920902	9999	9999	56	0	0
GHCND:USC00412096	CRESSON 3 NW TX US	320	32.53333	-97.61667	19920903	9999	9999	0	0	0
GHCND:USC00412096	CRESSON 3 NW TX US	320	32.53333	-97.61667	19920904	9999	9999	0	0	0
GHCND:USC00412096	CRESSON 3 NW TX US	320	32.53333	-97.61667	19920905	9999	9999	0	0	0
GHCND:USC00412096	CRESSON 3 NW TX US	320	32.53333	-97.61667	19920906	9999	9999	0	0	0
GHCND:USC00412096	CRESSON 3 NW TX US	320	32.53333	-97.61667	19920907	9999	9999	0	0	0
GHCND:USC00412096	CRESSON 3 NW TX US	320	32.53333	-97.61667	19920908	9999	9999	0	0	0
GHCND:USC00412096	CRESSON 3 NW TX US	320	32.53333	-97.61667	19920909	9999	9999	0	0	0
GHCND:USC00412096	CRESSON 3 NW TX US	320	32.53333	-97.61667	19920910	9999	9999	0	0	0
GHCND:USC00412096	CRESSON 3 NW TX US	320	32.53333	-97.61667	19920911	9999	9999	236	0	0
GHCND:USC00412096	CRESSON 3 NW TX US	320	32.53333	-97.61667	19920912	9999	9999	0	0	0
GHCND:USC00412096	CRESSON 3 NW TX US	320	32.53333	-97.61667	19920913	9999	9999	0	0	0
GHCND:USC00412096	CRESSON 3 NW TX US	320	32.53333	-97.61667	19920914	9999	9999	0	0	0
GHCND:USC00412096	CRESSON 3 NW TX US	320	32.53333	-97.61667	19920915	9999	9999	0	0	0
GHCND:USC00412096	CRESSON 3 NW TX US	320	32.53333	-97.61667	19920916	9999	9999	0	0	0
GHCND:USC00412096	CRESSON 3 NW TX US	320	32.53333	-97.61667	19920917	9999	9999	0	0	0
GHCND:USC00412096	CRESSON 3 NW TX US	320	32.53333	-97.61667	19920918	9999	9999	0	0	0
GHCND:USC00412096	CRESSON 3 NW TX US	320	32.53333	-97.61667	19920919	9999	9999	0	0	0
GHCND:USC00412096	CRESSON 3 NW TX US	320	32.53333	-97.61667	19920920	9999	9999	0	0	0
GHCND:USC00412096	CRESSON 3 NW TX US	320	32.53333	-97.61667	19920921	9999	9999	61	0	0
GHCND:USC00412096	CRESSON 3 NW TX US	320	32.53333	-97.61667	19920922	9999	9999	0	0	0





STATION	STATION_NAME	ELEVATION	LATITUDE	LONGITUDE	DATE	DAPR	MDPR	PRCP	SNOW	SNWD	
GHCND:USC00412096	CRESSON 3 NW TX US	320	32.53333	-97.61667	19921103	9999	9999	0	0	0	
GHCND:USC00412096	CRESSON 3 NW TX US	320	32.53333	-97.61667	19921104	9999	9999	0	0	0	
GHCND:USC00412096	CRESSON 3 NW TX US	320	32.53333	-97.61667	19921105	9999	9999	0	0	0	
GHCND:USC00412096	CRESSON 3 NW TX US	320	32.53333	-97.61667	19921106	9999	9999	0	0	0	
GHCND:USC00412096	CRESSON 3 NW TX US	320	32.53333	-97.61667	19921107	9999	9999	0	0	0	
GHCND:USC00412096	CRESSON 3 NW TX US	320	32.53333	-97.61667	19921108	9999	9999	0	0	0	
GHCND:USC00412096	CRESSON 3 NW TX US	320	32.53333	-97.61667	19921109	9999	9999	0	0	0	
GHCND:USC00412096	CRESSON 3 NW TX US	320	32.53333	-97.61667	19921110	9999	9999	8	0	0	
GHCND:USC00412096	CRESSON 3 NW TX US	320	32.53333	-97.61667	19921111	9999	9999	36	0	0	
GHCND:USC00412096	CRESSON 3 NW TX US	320	32.53333	-97.61667	19921112	9999	9999	71	0	0	
GHCND:USC00412096	CRESSON 3 NW TX US	320	32.53333	-97.61667	19921113	9999	9999	0	0	0	
GHCND:USC00412096	CRESSON 3 NW TX US	320	32.53333	-97.61667	19921114	9999	9999	0	0	0	
GHCND:USC00412096	CRESSON 3 NW TX US	320	32.53333	-97.61667	19921115	9999	9999	0	0	0	
GHCND:USC00412096	CRESSON 3 NW TX US	320	32.53333	-97.61667	19921116	9999	9999	0	0	0	
GHCND:USC00412096	CRESSON 3 NW TX US	320	32.53333	-97.61667	19921117	9999	9999	0	0	0	
GHCND:USC00412096	CRESSON 3 NW TX US	320	32.53333	-97.61667	19921118	9999	9999	0	0	0	
GHCND:USC00412096	CRESSON 3 NW TX US	320	32.53333	-97.61667	19921119	9999	9999	282	0	0	
GHCND:USC00412096	CRESSON 3 NW TX US	320	32.53333	-97.61667	19921120	9999	9999	51	0	0	
GHCND:USC00412096	CRESSON 3 NW TX US	320	32.53333	-97.61667	19921121	9999	9999	0	0	0	
GHCND:USC00412096	CRESSON 3 NW TX US	320	32.53333	-97.61667	19921122	9999	9999	112	0	0	
GHCND:USC00412096	CRESSON 3 NW TX US	320	32.53333	-97.61667	19921123	9999	9999	0	0	0	
GHCND:USC00412096	CRESSON 3 NW TX US	320	32.53333	-97.61667	19921124	9999	9999	91	0	0	
GHCND:USC00412096	CRESSON 3 NW TX US	320	32.53333	-97.61667	19921125	9999	9999	23	0	0	
GHCND:USC00412096	CRESSON 3 NW TX US	320	32.53333	-97.61667	19921126	9999	9999	0	0	0	
GHCND:USC00412096	CRESSON 3 NW TX US	320	32.53333	-97.61667	19921127	9999	9999	0	0	0	
GHCND:USC00412096	CRESSON 3 NW TX US	320	32.53333	-97.61667	19921128	9999	9999	0	0	0	
GHCND:USC00412096	CRESSON 3 NW TX US	320	32.53333	-97.61667	19921129	9999	9999	0	0	0	
GHCND:USC00412096	CRESSON 3 NW TX US	320	32.53333	-97.61667	19921130	9999	9999	0	0	0	
GHCND:USC00412096	CRESSON 3 NW TX US	320	32.53333	-97.61667	19921201	9999	9999	0	0	0	
GHCND:USC00412096	CRESSON 3 NW TX US	320	32.53333	-97.61667	19921202	9999	9999	0	0	0	
GHCND:USC00412096	CRESSON 3 NW TX US	320	32.53333	-97.61667	19921203	9999	9999	0	0	0	
GHCND:USC00412096	CRESSON 3 NW TX US	320	32.53333	-97.61667	19921204	9999	9999	0	0	0	
GHCND:USC00412096	CRESSON 3 NW TX US	320	32.53333	-97.61667	19921205	9999	9999	0	0	0	
GHCND:USC00412096	CRESSON 3 NW TX US	320	32.53333	-97.61667	19921206	9999	9999	0	0	0	
GHCND:USC00412096	CRESSON 3 NW TX US	320	32.53333	-97.61667	19921207	9999	9999	0	0	0	
GHCND:USC00412096	CRESSON 3 NW TX US	320	32.53333	-97.61667	19921208	9999	9999	5	0	0	
GHCND:USC00412096	CRESSON 3 NW TX US	320	32.53333	-97.61667	19921209	9999	9999	102	0	0	
GHCND:USC00412096	CRESSON 3 NW TX US	320	32.53333	-97.61667	19921210	9999	9999	0	0	0	
GHCND:USC00412096	CRESSON 3 NW TX US	320	32.53333	-97.61667	19921211	9999	9999	0	0	0	
GHCND:USC00412096	CRESSON 3 NW TX US	320	32.53333	-97.61667	19921212	9999	9999	0	0	0	
GHCND:USC00412096	CRESSON 3 NW TX US	320	32.53333	-97.61667	19921213	9999	9999	5	0	0	

STATION	STATION_NAME	ELEVATION	LATITUDE	LONGITUDE	DATE	DAPR	MDPR	PRCP	SNOW	SNWD
GHCND:USC00412096	CRESSON 3 NW TX US	320	32.53333	-97.61667	19921214	9999	9999	452	0	0
GHCND:USC00412096	CRESSON 3 NW TX US	320	32.53333	-97.61667	19921215	9999	9999	208	9999	9999
GHCND:USC00412096	CRESSON 3 NW TX US	320	32.53333	-97.61667	19921216	9999	9999	13	0	0
GHCND:USC00412096	CRESSON 3 NW TX US	320	32.53333	-97.61667	19921217	9999	9999	15	0	0
GHCND:USC00412096	CRESSON 3 NW TX US	320	32.53333	-97.61667	19921218	9999	9999	0	0	0
GHCND:USC00412096	CRESSON 3 NW TX US	320	32.53333	-97.61667	19921219	9999	9999	0	0	0
GHCND:USC00412096	CRESSON 3 NW TX US	320	32.53333	-97.61667	19921220	9999	9999	0	0	0
GHCND:USC00412096	CRESSON 3 NW TX US	320	32.53333	-97.61667	19921221	9999	9999	0	0	0
GHCND:USC00412096	CRESSON 3 NW TX US	320	32.53333	-97.61667	19921222	9999	9999	0	0	0
GHCND:USC00412096	CRESSON 3 NW TX US	320	32.53333	-97.61667	19921223	9999	9999	0	0	0
GHCND:USC00412096	CRESSON 3 NW TX US	320	32.53333	-97.61667	19921224	9999	9999	0	0	0
GHCND:USC00412096	CRESSON 3 NW TX US	320	32.53333	-97.61667	19921225	9999	9999	0	0	0
GHCND:USC00412096	CRESSON 3 NW TX US	320	32.53333	-97.61667	19921226	9999	9999	0	0	0
GHCND:USC00412096	CRESSON 3 NW TX US	320	32.53333	-97.61667	19921227	9999	9999	0	0	0
GHCND:USC00412096	CRESSON 3 NW TX US	320	32.53333	-97.61667	19921228	9999	9999	0	0	0
GHCND:USC00412096	CRESSON 3 NW TX US	320	32.53333	-97.61667	19921229	9999	9999	3	0	0
GHCND:USC00412096	CRESSON 3 NW TX US	320	32.53333	-97.61667	19921230	9999	9999	0	0	0
GHCND:USC00412096	CRESSON 3 NW TX US	320	32.53333	-97.61667	19921231	9999	9999	0	0	0
GHCND:USC00412096	CRESSON 3 NW TX US	320	32.53333	-97.61667	19930101	9999	9999	58	0	0
GHCND:USC00412096	CRESSON 3 NW TX US	320	32.53333	-97.61667	19930102	9999	9999	0	0	0
GHCND:USC00412096	CRESSON 3 NW TX US	320	32.53333	-97.61667	19930103	9999	9999	0	0	0
GHCND:USC00412096	CRESSON 3 NW TX US	320	32.53333	-97.61667	19930104	9999	9999	8	0	0
GHCND:USC00412096	CRESSON 3 NW TX US	320	32.53333	-97.61667	19930105	9999	9999	0	0	0
GHCND:USC00412096	CRESSON 3 NW TX US	320	32.53333	-97.61667	19930106	9999	9999	5	0	0
GHCND:USC00412096	CRESSON 3 NW TX US	320	32.53333	-97.61667	19930107	9999	9999	28	0	0
GHCND:USC00412096	CRESSON 3 NW TX US	320	32.53333	-97.61667	19930108	9999	9999	0	0	0
GHCND:USC00412096	CRESSON 3 NW TX US	320	32.53333	-97.61667	19930109	9999	9999	61	0	0
GHCND:USC00412096	CRESSON 3 NW TX US	320	32.53333	-97.61667	19930110	9999	9999	5	0	0
GHCND:USC00412096	CRESSON 3 NW TX US	320	32.53333	-97.61667	19930111	9999	9999	18	0	0
GHCND:USC00412096	CRESSON 3 NW TX US	320	32.53333	-97.61667	19930112	9999	9999	0	0	0
GHCND:USC00412096	CRESSON 3 NW TX US	320	32.53333	-97.61667	19930113	9999	9999	0	0	0
GHCND:USC00412096	CRESSON 3 NW TX US	320	32.53333	-97.61667	19930114	9999	9999	0	0	0
GHCND:USC00412096	CRESSON 3 NW TX US	320	32.53333	-97.61667	19930115	9999	9999	0	0	0
GHCND:USC00412096	CRESSON 3 NW TX US	320	32.53333	-97.61667	19930116	9999	9999	0	0	0
GHCND:USC00412096	CRESSON 3 NW TX US	320	32.53333	-97.61667	19930117	9999	9999	0	0	0
GHCND:USC00412096	CRESSON 3 NW TX US	320	32.53333	-97.61667	19930118	9999	9999	0	0	0
GHCND:USC00412096	CRESSON 3 NW TX US	320	32.53333	-97.61667	19930119	9999	9999	38	0	0
GHCND:USC00412096	CRESSON 3 NW TX US	320	32.53333	-97.61667	19930120	9999	9999	229	0	0
GHCND:USC00412096	CRESSON 3 NW TX US	320	32.53333	-97.61667	19930121	9999	9999	0	0	0
GHCND:USC00412096	CRESSON 3 NW TX US	320	32.53333	-97.61667	19930122	9999	9999	0	0	0
GHCND:USC00412096	CRESSON 3 NW TX US	320	32.53333	-97.61667	19930123	9999	9999	0	0	0

STATION	STATION_NAME	ELEVATION	LATITUDE	LONGITUDE	DATE	DAPR	MDPR	PRCP	SNOW	SNWD	
GHCND:USC00412096	CRESSON 3 NW TX US	320	32.53333	-97.61667	19930124	9999	9999	0	0	0	
GHCND:USC00412096	CRESSON 3 NW TX US	320	32.53333	-97.61667	19930125	9999	9999	0	0	0	
GHCND:USC00412096	CRESSON 3 NW TX US	320	32.53333	-97.61667	19930126	9999	9999	0	0	0	
GHCND:USC00412096	CRESSON 3 NW TX US	320	32.53333	-97.61667	19930127	9999	9999	0	0	0	
GHCND:USC00412096	CRESSON 3 NW TX US	320	32.53333	-97.61667	19930128	9999	9999	0	0	0	
GHCND:USC00412096	CRESSON 3 NW TX US	320	32.53333	-97.61667	19930129	9999	9999	79	0	0	
GHCND:USC00412096	CRESSON 3 NW TX US	320	32.53333	-97.61667	19930130	9999	9999	66	0	0	
GHCND:USC00412096	CRESSON 3 NW TX US	320	32.53333	-97.61667	19930131	9999	9999	0	0	0	
GHCND:USC00412096	CRESSON 3 NW TX US	320	32.53333	-97.61667	19930201	9999	9999	0	0	0	
GHCND:USC00412096	CRESSON 3 NW TX US	320	32.53333	-97.61667	19930202	9999	9999	0	0	0	
GHCND:USC00412096	CRESSON 3 NW TX US	320	32.53333	-97.61667	19930203	9999	9999	0	0	0	
GHCND:USC00412096	CRESSON 3 NW TX US	320	32.53333	-97.61667	19930204	9999	9999	201	0	0	
GHCND:USC00412096	CRESSON 3 NW TX US	320	32.53333	-97.61667	19930205	9999	9999	0	0	0	
GHCND:USC00412096	CRESSON 3 NW TX US	320	32.53333	-97.61667	19930206	9999	9999	0	0	0	
GHCND:USC00412096	CRESSON 3 NW TX US	320	32.53333	-97.61667	19930207	9999	9999	0	0	0	
GHCND:USC00412096	CRESSON 3 NW TX US	320	32.53333	-97.61667	19930208	9999	9999	0	0	0	
GHCND:USC00412096	CRESSON 3 NW TX US	320	32.53333	-97.61667	19930209	9999	9999	0	0	0	
GHCND:USC00412096	CRESSON 3 NW TX US	320	32.53333	-97.61667	19930210	9999	9999	132	0	0	
GHCND:USC00412096	CRESSON 3 NW TX US	320	32.53333	-97.61667	19930211	9999	9999	3	0	0	
GHCND:USC00412096	CRESSON 3 NW TX US	320	32.53333	-97.61667	19930212	9999	9999	0	0	0	
GHCND:USC00412096	CRESSON 3 NW TX US	320	32.53333	-97.61667	19930213	9999	9999	0	0	0	
GHCND:USC00412096	CRESSON 3 NW TX US	320	32.53333	-97.61667	19930214	9999	9999	0	0	0	
GHCND:USC00412096	CRESSON 3 NW TX US	320	32.53333	-97.61667	19930215	9999	9999	104	0	0	
GHCND:USC00412096	CRESSON 3 NW TX US	320	32.53333	-97.61667	19930216	9999	9999	135	0	0	
GHCND:USC00412096	CRESSON 3 NW TX US	320	32.53333	-97.61667	19930217	9999	9999	0	0	0	
GHCND:USC00412096	CRESSON 3 NW TX US	320	32.53333	-97.61667	19930218	9999	9999	0	0	0	
GHCND:USC00412096	CRESSON 3 NW TX US	320	32.53333	-97.61667	19930219	9999	9999	0	0	0	
GHCND:USC00412096	CRESSON 3 NW TX US	320	32.53333	-97.61667	19930220	9999	9999	0	0	0	
GHCND:USC00412096	CRESSON 3 NW TX US	320	32.53333	-97.61667	19930221	9999	9999	0	0	0	
GHCND:USC00412096	CRESSON 3 NW TX US	320	32.53333	-97.61667	19930222	9999	9999	0	0	0	
GHCND:USC00412096	CRESSON 3 NW TX US	320	32.53333	-97.61667	19930223	9999	9999	0	0	0	
GHCND:USC00412096	CRESSON 3 NW TX US	320	32.53333	-97.61667	19930224	9999	9999	0	0	0	
GHCND:USC00412096	CRESSON 3 NW TX US	320	32.53333	-97.61667	19930225	9999	9999	521	0	0	
GHCND:USC00412096	CRESSON 3 NW TX US	320	32.53333	-97.61667	19930226	9999	9999	0	0	0	
GHCND:USC00412096	CRESSON 3 NW TX US	320	32.53333	-97.61667	19930227	9999	9999	0	0	0	
GHCND:USC00412096	CRESSON 3 NW TX US	320	32.53333	-97.61667	19930228	9999	9999	0	0	0	
GHCND:USC00412096	CRESSON 3 NW TX US	320	32.53333	-97.61667	19930301	9999	9999	61	0	0	
GHCND:USC00412096	CRESSON 3 NW TX US	320	32.53333	-97.61667	19930302	9999	9999	64	0	0	
GHCND:USC00412096	CRESSON 3 NW TX US	320	32.53333	-97.61667	19930303	9999	9999	0	0	0	
GHCND:USC00412096	CRESSON 3 NW TX US	320	32.53333	-97.61667	19930304	9999	9999	0	0	0	
GHCND:USC00412096	CRESSON 3 NW TX US	320	32.53333	-97.61667	19930305	9999	9999	0	0	0	

STATION	STATION_NAME	ELEVATION	LATITUDE	LONGITUDE	DATE	DAPR	MDPR	PRCP	SNOW	SNWD	
GHCND:USC00412096	CRESSON 3 NW TX US	320	32.53333	-97.61667	19930306	9999	9999	0	0	0	
GHCND:USC00412096	CRESSON 3 NW TX US	320	32.53333	-97.61667	19930307	9999	9999	0	0	0	
GHCND:USC00412096	CRESSON 3 NW TX US	320	32.53333	-97.61667	19930308	9999	9999	0	0	0	
GHCND:USC00412096	CRESSON 3 NW TX US	320	32.53333	-97.61667	19930309	9999	9999	0	0	0	
GHCND:USC00412096	CRESSON 3 NW TX US	320	32.53333	-97.61667	19930310	9999	9999	0	0	0	
GHCND:USC00412096	CRESSON 3 NW TX US	320	32.53333	-97.61667	19930311	9999	9999	0	0	0	
GHCND:USC00412096	CRESSON 3 NW TX US	320	32.53333	-97.61667	19930312	9999	9999	135	9999	0	
GHCND:USC00412096	CRESSON 3 NW TX US	320	32.53333	-97.61667	19930313	9999	9999	0	0	0	
GHCND:USC00412096	CRESSON 3 NW TX US	320	32.53333	-97.61667	19930314	9999	9999	0	0	0	
GHCND:USC00412096	CRESSON 3 NW TX US	320	32.53333	-97.61667	19930315	9999	9999	0	0	0	
GHCND:USC00412096	CRESSON 3 NW TX US	320	32.53333	-97.61667	19930316	9999	9999	23	0	0	
GHCND:USC00412096	CRESSON 3 NW TX US	320	32.53333	-97.61667	19930317	9999	9999	0	0	0	
GHCND:USC00412096	CRESSON 3 NW TX US	320	32.53333	-97.61667	19930318	9999	9999	0	0	0	
GHCND:USC00412096	CRESSON 3 NW TX US	320	32.53333	-97.61667	19930319	9999	9999	20	0	0	
GHCND:USC00412096	CRESSON 3 NW TX US	320	32.53333	-97.61667	19930320	9999	9999	152	0	0	
GHCND:USC00412096	CRESSON 3 NW TX US	320	32.53333	-97.61667	19930321	9999	9999	3	0	0	
GHCND:USC00412096	CRESSON 3 NW TX US	320	32.53333	-97.61667	19930322	9999	9999	137	0	0	
GHCND:USC00412096	CRESSON 3 NW TX US	320	32.53333	-97.61667	19930323	9999	9999	97	0	0	
GHCND:USC00412096	CRESSON 3 NW TX US	320	32.53333	-97.61667	19930324	9999	9999	0	0	0	
GHCND:USC00412096	CRESSON 3 NW TX US	320	32.53333	-97.61667	19930325	9999	9999	0	0	0	
GHCND:USC00412096	CRESSON 3 NW TX US	320	32.53333	-97.61667	19930326	9999	9999	0	0	0	
GHCND:USC00412096	CRESSON 3 NW TX US	320	32.53333	-97.61667	19930327	9999	9999	0	0	0	
GHCND:USC00412096	CRESSON 3 NW TX US	320	32.53333	-97.61667	19930328	9999	9999	0	0	0	
GHCND:USC00412096	CRESSON 3 NW TX US	320	32.53333	-97.61667	19930329	9999	9999	165	0	0	
GHCND:USC00412096	CRESSON 3 NW TX US	320	32.53333	-97.61667	19930330	9999	9999	0	0	0	
GHCND:USC00412096	CRESSON 3 NW TX US	320	32.53333	-97.61667	19930331	9999	9999	0	0	0	
GHCND:USC00412096	CRESSON 3 NW TX US	320	32.53333	-97.61667	19930401	9999	9999	0	0	0	
GHCND:USC00412096	CRESSON 3 NW TX US	320	32.53333	-97.61667	19930402	9999	9999	0	0	0	
GHCND:USC00412096	CRESSON 3 NW TX US	320	32.53333	-97.61667	19930403	9999	9999	0	0	0	
GHCND:USC00412096	CRESSON 3 NW TX US	320	32.53333	-97.61667	19930404	9999	9999	74	0	0	
GHCND:USC00412096	CRESSON 3 NW TX US	320	32.53333	-97.61667	19930405	9999	9999	20	0	0	
GHCND:USC00412096	CRESSON 3 NW TX US	320	32.53333	-97.61667	19930406	9999	9999	0	0	0	
GHCND:USC00412096	CRESSON 3 NW TX US	320	32.53333	-97.61667	19930407	9999	9999	112	0	0	
GHCND:USC00412096	CRESSON 3 NW TX US	320	32.53333	-97.61667	19930408	9999	9999	23	0	0	
GHCND:USC00412096	CRESSON 3 NW TX US	320	32.53333	-97.61667	19930409	9999	9999	0	0	0	
GHCND:USC00412096	CRESSON 3 NW TX US	320	32.53333	-97.61667	19930410	9999	9999	0	0	0	
GHCND:USC00412096	CRESSON 3 NW TX US	320	32.53333	-97.61667	19930411	9999	9999	0	0	0	
GHCND:USC00412096	CRESSON 3 NW TX US	320	32.53333	-97.61667	19930412	9999	9999	0	0	0	
GHCND:USC00412096	CRESSON 3 NW TX US	320	32.53333	-97.61667	19930413	9999	9999	0	0	0	
GHCND:USC00412096	CRESSON 3 NW TX US	320	32.53333	-97.61667	19930414	9999	9999	175	0	0	
GHCND:USC00412096	CRESSON 3 NW TX US	320	32.53333	-97.61667	19930415	9999	9999	64	0	0	

STATION	STATION_NAME	ELEVATION	LATITUDE	LONGITUDE	DATE	DAPR	MDPR	PRCP	SNOW	SNWD	
GHCND:USC00412096	CRESSON 3 NW TX US	320	32.53333	-97.61667	19930416	9999	9999	0	0	0	
GHCND:USC00412096	CRESSON 3 NW TX US	320	32.53333	-97.61667	19930417	9999	9999	0	0	0	
GHCND:USC00412096	CRESSON 3 NW TX US	320	32.53333	-97.61667	19930418	9999	9999	15	0	0	
GHCND:USC00412096	CRESSON 3 NW TX US	320	32.53333	-97.61667	19930419	9999	9999	0	0	0	
GHCND:USC00412096	CRESSON 3 NW TX US	320	32.53333	-97.61667	19930420	9999	9999	0	0	0	
GHCND:USC00412096	CRESSON 3 NW TX US	320	32.53333	-97.61667	19930421	9999	9999	0	0	0	
GHCND:USC00412096	CRESSON 3 NW TX US	320	32.53333	-97.61667	19930422	9999	9999	0	0	0	
GHCND:USC00412096	CRESSON 3 NW TX US	320	32.53333	-97.61667	19930423	9999	9999	0	0	0	
GHCND:USC00412096	CRESSON 3 NW TX US	320	32.53333	-97.61667	19930424	9999	9999	0	0	0	
GHCND:USC00412096	CRESSON 3 NW TX US	320	32.53333	-97.61667	19930425	9999	9999	0	0	0	
GHCND:USC00412096	CRESSON 3 NW TX US	320	32.53333	-97.61667	19930426	9999	9999	0	0	0	
GHCND:USC00412096	CRESSON 3 NW TX US	320	32.53333	-97.61667	19930427	9999	9999	0	0	0	
GHCND:USC00412096	CRESSON 3 NW TX US	320	32.53333	-97.61667	19930428	9999	9999	0	0	0	
GHCND:USC00412096	CRESSON 3 NW TX US	320	32.53333	-97.61667	19930429	9999	9999	287	0	0	
GHCND:USC00412096	CRESSON 3 NW TX US	320	32.53333	-97.61667	19930430	9999	9999	0	0	0	
GHCND:USC00412096	CRESSON 3 NW TX US	320	32.53333	-97.61667	19930501	9999	9999	0	0	0	
GHCND:USC00412096	CRESSON 3 NW TX US	320	32.53333	-97.61667	19930502	9999	9999	229	0	0	
GHCND:USC00412096	CRESSON 3 NW TX US	320	32.53333	-97.61667	19930503	9999	9999	0	0	0	
GHCND:USC00412096	CRESSON 3 NW TX US	320	32.53333	-97.61667	19930504	9999	9999	0	0	0	
GHCND:USC00412096	CRESSON 3 NW TX US	320	32.53333	-97.61667	19930505	9999	9999	0	0	0	
GHCND:USC00412096	CRESSON 3 NW TX US	320	32.53333	-97.61667	19930506	9999	9999	74	0	0	
GHCND:USC00412096	CRESSON 3 NW TX US	320	32.53333	-97.61667	19930507	9999	9999	0	0	0	
GHCND:USC00412096	CRESSON 3 NW TX US	320	32.53333	-97.61667	19930508	9999	9999	0	0	0	
GHCND:USC00412096	CRESSON 3 NW TX US	320	32.53333	-97.61667	19930509	9999	9999	5	0	0	
GHCND:USC00412096	CRESSON 3 NW TX US	320	32.53333	-97.61667	19930510	9999	9999	30	0	0	
GHCND:USC00412096	CRESSON 3 NW TX US	320	32.53333	-97.61667	19930511	9999	9999	0	0	0	
GHCND:USC00412096	CRESSON 3 NW TX US	320	32.53333	-97.61667	19930512	9999	9999	0	0	0	
GHCND:USC00412096	CRESSON 3 NW TX US	320	32.53333	-97.61667	19930513	9999	9999	0	0	0	
GHCND:USC00412096	CRESSON 3 NW TX US	320	32.53333	-97.61667	19930514	9999	9999	0	0	0	
GHCND:USC00412096	CRESSON 3 NW TX US	320	32.53333	-97.61667	19930515	9999	9999	0	0	0	
GHCND:USC00412096	CRESSON 3 NW TX US	320	32.53333	-97.61667	19930516	9999	9999	0	0	0	
GHCND:USC00412096	CRESSON 3 NW TX US	320	32.53333	-97.61667	19930517	9999	9999	0	0	0	
GHCND:USC00412096	CRESSON 3 NW TX US	320	32.53333	-97.61667	19930518	9999	9999	0	0	0	
GHCND:USC00412096	CRESSON 3 NW TX US	320	32.53333	-97.61667	19930519	9999	9999	0	0	0	
GHCND:USC00412096	CRESSON 3 NW TX US	320	32.53333	-97.61667	19930520	9999	9999	0	0	0	
GHCND:USC00412096	CRESSON 3 NW TX US	320	32.53333	-97.61667	19930521	9999	9999	0	0	0	
GHCND:USC00412096	CRESSON 3 NW TX US	320	32.53333	-97.61667	19930522	9999	9999	0	0	0	
GHCND:USC00412096	CRESSON 3 NW TX US	320	32.53333	-97.61667	19930523	9999	9999	0	0	0	
GHCND:USC00412096	CRESSON 3 NW TX US	320	32.53333	-97.61667	19930524	9999	9999	38	0	0	
GHCND:USC00412096	CRESSON 3 NW TX US	320	32.53333	-97.61667	19930525	9999	9999	0	0	0	
GHCND:USC00412096	CRESSON 3 NW TX US	320	32.53333	-97.61667	19930526	9999	9999	0	0	0	

STATION	STATION_NAME	ELEVATION	LATITUDE	LONGITUDE	DATE	DAPR	MDPR	PRCP	SNOW	SNWD	
GHCND:USC00412096	CRESSON 3 NW TX US	320	32.53333	-97.61667	19930527	9999	9999	0	0	0	
GHCND:USC00412096	CRESSON 3 NW TX US	320	32.53333	-97.61667	19930528	9999	9999	0	0	0	
GHCND:USC00412096	CRESSON 3 NW TX US	320	32.53333	-97.61667	19930529	9999	9999	109	0	0	
GHCND:USC00412096	CRESSON 3 NW TX US	320	32.53333	-97.61667	19930530	9999	9999	25	0	0	
GHCND:USC00412096	CRESSON 3 NW TX US	320	32.53333	-97.61667	19930531	9999	9999	28	0	0	
GHCND:USC00412096	CRESSON 3 NW TX US	320	32.53333	-97.61667	19930601	9999	9999	0	0	0	
GHCND:USC00412096	CRESSON 3 NW TX US	320	32.53333	-97.61667	19930602	9999	9999	0	0	0	
GHCND:USC00412096	CRESSON 3 NW TX US	320	32.53333	-97.61667	19930603	9999	9999	0	0	0	
GHCND:USC00412096	CRESSON 3 NW TX US	320	32.53333	-97.61667	19930604	9999	9999	0	0	0	
GHCND:USC00412096	CRESSON 3 NW TX US	320	32.53333	-97.61667	19930605	9999	9999	0	0	0	
GHCND:USC00412096	CRESSON 3 NW TX US	320	32.53333	-97.61667	19930606	9999	9999	0	0	0	
GHCND:USC00412096	CRESSON 3 NW TX US	320	32.53333	-97.61667	19930607	9999	9999	0	0	0	
GHCND:USC00412096	CRESSON 3 NW TX US	320	32.53333	-97.61667	19930608	9999	9999	0	0	0	
GHCND:USC00412096	CRESSON 3 NW TX US	320	32.53333	-97.61667	19930609	9999	9999	0	0	0	
GHCND:USC00412096	CRESSON 3 NW TX US	320	32.53333	-97.61667	19930610	9999	9999	307	0	0	
GHCND:USC00412096	CRESSON 3 NW TX US	320	32.53333	-97.61667	19930611	9999	9999	0	0	0	
GHCND:USC00412096	CRESSON 3 NW TX US	320	32.53333	-97.61667	19930612	9999	9999	0	0	0	
GHCND:USC00412096	CRESSON 3 NW TX US	320	32.53333	-97.61667	19930613	9999	9999	0	0	0	
GHCND:USC00412096	CRESSON 3 NW TX US	320	32.53333	-97.61667	19930614	9999	9999	0	0	0	
GHCND:USC00412096	CRESSON 3 NW TX US	320	32.53333	-97.61667	19930615	9999	9999	0	0	0	
GHCND:USC00412096	CRESSON 3 NW TX US	320	32.53333	-97.61667	19930616	9999	9999	0	0	0	
GHCND:USC00412096	CRESSON 3 NW TX US	320	32.53333	-97.61667	19930617	9999	9999	58	0	0	
GHCND:USC00412096	CRESSON 3 NW TX US	320	32.53333	-97.61667	19930618	9999	9999	8	0	0	
GHCND:USC00412096	CRESSON 3 NW TX US	320	32.53333	-97.61667	19930619	9999	9999	20	0	0	
GHCND:USC00412096	CRESSON 3 NW TX US	320	32.53333	-97.61667	19930620	9999	9999	0	0	0	
GHCND:USC00412096	CRESSON 3 NW TX US	320	32.53333	-97.61667	19930621	9999	9999	0	0	0	
GHCND:USC00412096	CRESSON 3 NW TX US	320	32.53333	-97.61667	19930622	9999	9999	0	0	0	
GHCND:USC00412096	CRESSON 3 NW TX US	320	32.53333	-97.61667	19930623	9999	9999	15	0	0	
GHCND:USC00412096	CRESSON 3 NW TX US	320	32.53333	-97.61667	19930624	9999	9999	0	0	0	
GHCND:USC00412096	CRESSON 3 NW TX US	320	32.53333	-97.61667	19930625	9999	9999	0	0	0	
GHCND:USC00412096	CRESSON 3 NW TX US	320	32.53333	-97.61667	19930626	9999	9999	460	0	0	
GHCND:USC00412096	CRESSON 3 NW TX US	320	32.53333	-97.61667	19930627	9999	9999	0	0	0	
GHCND:USC00412096	CRESSON 3 NW TX US	320	32.53333	-97.61667	19930628	9999	9999	0	0	0	
GHCND:USC00412096	CRESSON 3 NW TX US	320	32.53333	-97.61667	19930629	9999	9999	0	0	0	
GHCND:USC00412096	CRESSON 3 NW TX US	320	32.53333	-97.61667	19930630	9999	9999	0	0	0	
GHCND:USC00412096	CRESSON 3 NW TX US	320	32.53333	-97.61667	19930701	9999	9999	0	0	0	
GHCND:USC00412096	CRESSON 3 NW TX US	320	32.53333	-97.61667	19930702	9999	9999	0	0	0	
GHCND:USC00412096	CRESSON 3 NW TX US	320	32.53333	-97.61667	19930703	9999	9999	0	0	0	
GHCND:USC00412096	CRESSON 3 NW TX US	320	32.53333	-97.61667	19930704	9999	9999	0	0	0	
GHCND:USC00412096	CRESSON 3 NW TX US	320	32.53333	-97.61667	19930705	9999	9999	0	0	0	
GHCND:USC00412096	CRESSON 3 NW TX US	320	32.53333	-97.61667	19930706	9999	9999	0	0	0	







STATION	STATION_NAME	ELEVATION	LATITUDE	LONGITUDE	DATE	DAPR	MDPR	PRCP	SNOW	SNWD	
GHCND:USC00412096	CRESSON 3 NW TX US	320	32.53333	-97.61667	19930927	9999	9999	0	0	0	
GHCND:USC00412096	CRESSON 3 NW TX US	320	32.53333	-97.61667	19930928	9999	9999	0	0	0	
GHCND:USC00412096	CRESSON 3 NW TX US	320	32.53333	-97.61667	19930929	9999	9999	0	0	0	
GHCND:USC00412096	CRESSON 3 NW TX US	320	32.53333	-97.61667	19930930	9999	9999	0	0	0	
GHCND:USC00412096	CRESSON 3 NW TX US	320	32.53333	-97.61667	19931001	9999	9999	0	0	0	
GHCND:USC00412096	CRESSON 3 NW TX US	320	32.53333	-97.61667	19931002	9999	9999	0	0	0	
GHCND:USC00412096	CRESSON 3 NW TX US	320	32.53333	-97.61667	19931003	9999	9999	38	0	0	
GHCND:USC00412096	CRESSON 3 NW TX US	320	32.53333	-97.61667	19931004	9999	9999	30	0	0	
GHCND:USC00412096	CRESSON 3 NW TX US	320	32.53333	-97.61667	19931005	9999	9999	0	0	0	
GHCND:USC00412096	CRESSON 3 NW TX US	320	32.53333	-97.61667	19931006	9999	9999	0	0	0	
GHCND:USC00412096	CRESSON 3 NW TX US	320	32.53333	-97.61667	19931007	9999	9999	0	0	0	
GHCND:USC00412096	CRESSON 3 NW TX US	320	32.53333	-97.61667	19931008	9999	9999	30	0	0	
GHCND:USC00412096	CRESSON 3 NW TX US	320	32.53333	-97.61667	19931009	9999	9999	25	0	0	
GHCND:USC00412096	CRESSON 3 NW TX US	320	32.53333	-97.61667	19931010	9999	9999	0	0	0	
GHCND:USC00412096	CRESSON 3 NW TX US	320	32.53333	-97.61667	19931011	9999	9999	0	0	0	
GHCND:USC00412096	CRESSON 3 NW TX US	320	32.53333	-97.61667	19931012	9999	9999	28	0	0	
GHCND:USC00412096	CRESSON 3 NW TX US	320	32.53333	-97.61667	19931013	9999	9999	302	0	0	
GHCND:USC00412096	CRESSON 3 NW TX US	320	32.53333	-97.61667	19931014	9999	9999	0	0	0	
GHCND:USC00412096	CRESSON 3 NW TX US	320	32.53333	-97.61667	19931015	9999	9999	0	0	0	
GHCND:USC00412096	CRESSON 3 NW TX US	320	32.53333	-97.61667	19931016	9999	9999	0	0	0	
GHCND:USC00412096	CRESSON 3 NW TX US	320	32.53333	-97.61667	19931017	9999	9999	0	0	0	
GHCND:USC00412096	CRESSON 3 NW TX US	320	32.53333	-97.61667	19931018	9999	9999	498	0	0	
GHCND:USC00412096	CRESSON 3 NW TX US	320	32.53333	-97.61667	19931019	9999	9999	729	0	0	
GHCND:USC00412096	CRESSON 3 NW TX US	320	32.53333	-97.61667	19931020	9999	9999	163	0	0	
GHCND:USC00412096	CRESSON 3 NW TX US	320	32.53333	-97.61667	19931021	9999	9999	8	0	0	
GHCND:USC00412096	CRESSON 3 NW TX US	320	32.53333	-97.61667	19931022	9999	9999	0	0	0	
GHCND:USC00412096	CRESSON 3 NW TX US	320	32.53333	-97.61667	19931023	9999	9999	0	0	0	
GHCND:USC00412096	CRESSON 3 NW TX US	320	32.53333	-97.61667	19931024	9999	9999	0	0	0	
GHCND:USC00412096	CRESSON 3 NW TX US	320	32.53333	-97.61667	19931025	9999	9999	0	0	0	
GHCND:USC00412096	CRESSON 3 NW TX US	320	32.53333	-97.61667	19931026	9999	9999	0	0	0	
GHCND:USC00412096	CRESSON 3 NW TX US	320	32.53333	-97.61667	19931027	9999	9999	0	0	0	
GHCND:USC00412096	CRESSON 3 NW TX US	320	32.53333	-97.61667	19931028	9999	9999	0	0	0	
GHCND:USC00412096	CRESSON 3 NW TX US	320	32.53333	-97.61667	19931029	9999	9999	0	0	0	
GHCND:USC00412096	CRESSON 3 NW TX US	320	32.53333	-97.61667	19931030	9999	9999	13	0	0	
GHCND:USC00412096	CRESSON 3 NW TX US	320	32.53333	-97.61667	19931031	9999	9999	0	0	0	
GHCND:USC00412096	CRESSON 3 NW TX US	320	32.53333	-97.61667	19931101	9999	9999	0	0	0	
GHCND:USC00412096	CRESSON 3 NW TX US	320	32.53333	-97.61667	19931102	9999	9999	18	0	0	
GHCND:USC00412096	CRESSON 3 NW TX US	320	32.53333	-97.61667	19931103	9999	9999	8	0	0	
GHCND:USC00412096	CRESSON 3 NW TX US	320	32.53333	-97.61667	19931104	9999	9999	0	0	0	
GHCND:USC00412096	CRESSON 3 NW TX US	320	32.53333	-97.61667	19931105	9999	9999	0	0	0	
GHCND:USC00412096	CRESSON 3 NW TX US	320	32.53333	-97.61667	19931106	9999	9999	0	0	0	

STATION	STATION_NAME	ELEVATION	LATITUDE	LONGITUDE	DATE	DAPR	MDPR	PRCP	SNOW	SNWD	
GHCND:USC00412096	CRESSON 3 NW TX US	320	32.53333	-97.61667	19931107	9999	9999	0	0	0	
GHCND:USC00412096	CRESSON 3 NW TX US	320	32.53333	-97.61667	19931108	9999	9999	0	0	0	
GHCND:USC00412096	CRESSON 3 NW TX US	320	32.53333	-97.61667	19931109	9999	9999	0	0	0	
GHCND:USC00412096	CRESSON 3 NW TX US	320	32.53333	-97.61667	19931110	9999	9999	8	0	0	
GHCND:USC00412096	CRESSON 3 NW TX US	320	32.53333	-97.61667	19931111	9999	9999	0	0	0	
GHCND:USC00412096	CRESSON 3 NW TX US	320	32.53333	-97.61667	19931112	9999	9999	10	0	0	
GHCND:USC00412096	CRESSON 3 NW TX US	320	32.53333	-97.61667	19931113	9999	9999	0	0	0	
GHCND:USC00412096	CRESSON 3 NW TX US	320	32.53333	-97.61667	19931114	9999	9999	76	0	0	
GHCND:USC00412096	CRESSON 3 NW TX US	320	32.53333	-97.61667	19931115	9999	9999	0	0	0	
GHCND:USC00412096	CRESSON 3 NW TX US	320	32.53333	-97.61667	19931116	9999	9999	53	0	0	
GHCND:USC00412096	CRESSON 3 NW TX US	320	32.53333	-97.61667	19931117	9999	9999	94	0	0	
GHCND:USC00412096	CRESSON 3 NW TX US	320	32.53333	-97.61667	19931118	9999	9999	0	0	0	
GHCND:USC00412096	CRESSON 3 NW TX US	320	32.53333	-97.61667	19931119	9999	9999	0	0	0	
GHCND:USC00412096	CRESSON 3 NW TX US	320	32.53333	-97.61667	19931120	9999	9999	0	0	0	
GHCND:USC00412096	CRESSON 3 NW TX US	320	32.53333	-97.61667	19931121	9999	9999	0	0	0	
GHCND:USC00412096	CRESSON 3 NW TX US	320	32.53333	-97.61667	19931122	9999	9999	0	0	0	
GHCND:USC00412096	CRESSON 3 NW TX US	320	32.53333	-97.61667	19931123	9999	9999	0	0	0	
GHCND:USC00412096	CRESSON 3 NW TX US	320	32.53333	-97.61667	19931124	9999	9999	0	0	0	
GHCND:USC00412096	CRESSON 3 NW TX US	320	32.53333	-97.61667	19931125	9999	9999	0	0	0	
GHCND:USC00412096	CRESSON 3 NW TX US	320	32.53333	-97.61667	19931126	9999	9999	58	0	0	
GHCND:USC00412096	CRESSON 3 NW TX US	320	32.53333	-97.61667	19931127	9999	9999	0	0	0	
GHCND:USC00412096	CRESSON 3 NW TX US	320	32.53333	-97.61667	19931128	9999	9999	0	0	0	
GHCND:USC00412096	CRESSON 3 NW TX US	320	32.53333	-97.61667	19931129	9999	9999	0	0	0	
GHCND:USC00412096	CRESSON 3 NW TX US	320	32.53333	-97.61667	19931130	9999	9999	0	0	0	
GHCND:USC00412096	CRESSON 3 NW TX US	320	32.53333	-97.61667	19931201	9999	9999	0	0	0	
GHCND:USC00412096	CRESSON 3 NW TX US	320	32.53333	-97.61667	19931202	9999	9999	23	0	0	
GHCND:USC00412096	CRESSON 3 NW TX US	320	32.53333	-97.61667	19931203	9999	9999	196	0	0	
GHCND:USC00412096	CRESSON 3 NW TX US	320	32.53333	-97.61667	19931204	9999	9999	23	0	0	
GHCND:USC00412096	CRESSON 3 NW TX US	320	32.53333	-97.61667	19931205	9999	9999	0	0	0	
GHCND:USC00412096	CRESSON 3 NW TX US	320	32.53333	-97.61667	19931206	9999	9999	0	0	0	
GHCND:USC00412096	CRESSON 3 NW TX US	320	32.53333	-97.61667	19931207	9999	9999	0	0	0	
GHCND:USC00412096	CRESSON 3 NW TX US	320	32.53333	-97.61667	19931208	9999	9999	0	0	0	
GHCND:USC00412096	CRESSON 3 NW TX US	320	32.53333	-97.61667	19931209	9999	9999	0	0	0	
GHCND:USC00412096	CRESSON 3 NW TX US	320	32.53333	-97.61667	19931210	9999	9999	0	0	0	
GHCND:USC00412096	CRESSON 3 NW TX US	320	32.53333	-97.61667	19931211	9999	9999	0	0	0	
GHCND:USC00412096	CRESSON 3 NW TX US	320	32.53333	-97.61667	19931212	9999	9999	0	0	0	
GHCND:USC00412096	CRESSON 3 NW TX US	320	32.53333	-97.61667	19931213	9999	9999	137	0	0	
GHCND:USC00412096	CRESSON 3 NW TX US	320	32.53333	-97.61667	19931214	9999	9999	0	0	0	
GHCND:USC00412096	CRESSON 3 NW TX US	320	32.53333	-97.61667	19931215	9999	9999	0	0	0	
GHCND:USC00412096	CRESSON 3 NW TX US	320	32.53333	-97.61667	19931216	9999	9999	0	0	0	
GHCND:USC00412096	CRESSON 3 NW TX US	320	32.53333	-97.61667	19931217	9999	9999	0	0	0	

STATION	STATION_NAME	ELEVATION	LATITUDE	LONGITUDE	DATE	DAPR	MDPR	PRCP	SNOW	SNWD	
GHCND:USC00412096	CRESSON 3 NW TX US	320	32.53333	-97.61667	19931218	9999	9999	0	0	0	
GHCND:USC00412096	CRESSON 3 NW TX US	320	32.53333	-97.61667	19931219	9999	9999	0	0	0	
GHCND:USC00412096	CRESSON 3 NW TX US	320	32.53333	-97.61667	19931220	9999	9999	0	0	0	
GHCND:USC00412096	CRESSON 3 NW TX US	320	32.53333	-97.61667	19931221	9999	9999	0	0	0	
GHCND:USC00412096	CRESSON 3 NW TX US	320	32.53333	-97.61667	19931222	9999	9999	91	5	9999	
GHCND:USC00412096	CRESSON 3 NW TX US	320	32.53333	-97.61667	19931223	9999	9999	41	0	0	
GHCND:USC00412096	CRESSON 3 NW TX US	320	32.53333	-97.61667	19931224	9999	9999	0	0	0	
GHCND:USC00412096	CRESSON 3 NW TX US	320	32.53333	-97.61667	19931225	9999	9999	0	0	0	
GHCND:USC00412096	CRESSON 3 NW TX US	320	32.53333	-97.61667	19931226	9999	9999	0	0	0	
GHCND:USC00412096	CRESSON 3 NW TX US	320	32.53333	-97.61667	19931227	9999	9999	0	0	0	
GHCND:USC00412096	CRESSON 3 NW TX US	320	32.53333	-97.61667	19931228	9999	9999	0	0	0	
GHCND:USC00412096	CRESSON 3 NW TX US	320	32.53333	-97.61667	19931229	9999	9999	0	0	0	
GHCND:USC00412096	CRESSON 3 NW TX US	320	32.53333	-97.61667	19931230	9999	9999	0	0	0	
GHCND:USC00412096	CRESSON 3 NW TX US	320	32.53333	-97.61667	19931231	9999	9999	0	0	0	
GHCND:USC00412096	CRESSON 3 NW TX US	320	32.53333	-97.61667	19940101	9999	9999	0	0	0	
GHCND:USC00412096	CRESSON 3 NW TX US	320	32.53333	-97.61667	19940102	9999	9999	0	0	0	
GHCND:USC00412096	CRESSON 3 NW TX US	320	32.53333	-97.61667	19940103	9999	9999	0	0	0	
GHCND:USC00412096	CRESSON 3 NW TX US	320	32.53333	-97.61667	19940104	9999	9999	0	0	0	
GHCND:USC00412096	CRESSON 3 NW TX US	320	32.53333	-97.61667	19940105	9999	9999	0	0	0	
GHCND:USC00412096	CRESSON 3 NW TX US	320	32.53333	-97.61667	19940106	9999	9999	0	0	0	
GHCND:USC00412096	CRESSON 3 NW TX US	320	32.53333	-97.61667	19940107	9999	9999	0	0	0	
GHCND:USC00412096	CRESSON 3 NW TX US	320	32.53333	-97.61667	19940108	9999	9999	0	0	0	
GHCND:USC00412096	CRESSON 3 NW TX US	320	32.53333	-97.61667	19940109	9999	9999	0	0	0	
GHCND:USC00412096	CRESSON 3 NW TX US	320	32.53333	-97.61667	19940110	9999	9999	0	0	0	
GHCND:USC00412096	CRESSON 3 NW TX US	320	32.53333	-97.61667	19940111	9999	9999	23	0	0	
GHCND:USC00412096	CRESSON 3 NW TX US	320	32.53333	-97.61667	19940112	9999	9999	0	0	0	
GHCND:USC00412096	CRESSON 3 NW TX US	320	32.53333	-97.61667	19940113	9999	9999	0	0	0	
GHCND:USC00412096	CRESSON 3 NW TX US	320	32.53333	-97.61667	19940114	9999	9999	0	0	0	
GHCND:USC00412096	CRESSON 3 NW TX US	320	32.53333	-97.61667	19940115	9999	9999	0	0	0	
GHCND:USC00412096	CRESSON 3 NW TX US	320	32.53333	-97.61667	19940116	9999	9999	0	0	0	
GHCND:USC00412096	CRESSON 3 NW TX US	320	32.53333	-97.61667	19940117	9999	9999	23	0	0	
GHCND:USC00412096	CRESSON 3 NW TX US	320	32.53333	-97.61667	19940118	9999	9999	0	0	0	
GHCND:USC00412096	CRESSON 3 NW TX US	320	32.53333	-97.61667	19940119	9999	9999	0	0	0	
GHCND:USC00412096	CRESSON 3 NW TX US	320	32.53333	-97.61667	19940120	9999	9999	0	0	0	
GHCND:USC00412096	CRESSON 3 NW TX US	320	32.53333	-97.61667	19940121	9999	9999	97	0	0	
GHCND:USC00412096	CRESSON 3 NW TX US	320	32.53333	-97.61667	19940122	9999	9999	10	0	0	
GHCND:USC00412096	CRESSON 3 NW TX US	320	32.53333	-97.61667	19940123	9999	9999	127	0	0	
GHCND:USC00412096	CRESSON 3 NW TX US	320	32.53333	-97.61667	19940124	9999	9999	13	0	0	
GHCND:USC00412096	CRESSON 3 NW TX US	320	32.53333	-97.61667	19940125	9999	9999	10	0	0	
GHCND:USC00412096	CRESSON 3 NW TX US	320	32.53333	-97.61667	19940126	9999	9999	3	0	0	
GHCND:USC00412096	CRESSON 3 NW TX US	320	32.53333	-97.61667	19940127	9999	9999	0	0	0	

STATION	STATION_NAME	ELEVATION	LATITUDE	LONGITUDE	DATE	DAPR	MDPR	PRCP	SNOW	SNWD
GHCND:USC00412096	CRESSON 3 NW TX US	320	32.53333	-97.61667	19940128	9999	9999	0	0	0
GHCND:USC00412096	CRESSON 3 NW TX US	320	32.53333	-97.61667	19940129	9999	9999	0	0	0
GHCND:USC00412096	CRESSON 3 NW TX US	320	32.53333	-97.61667	19940130	9999	9999	3	0	0
GHCND:USC00412096	CRESSON 3 NW TX US	320	32.53333	-97.61667	19940131	9999	9999	0	0	0
GHCND:USC00412096	CRESSON 3 NW TX US	320	32.53333	-97.61667	19940201	9999	9999	0	0	0
GHCND:USC00412096	CRESSON 3 NW TX US	320	32.53333	-97.61667	19940202	9999	9999	0	0	0
GHCND:USC00412096	CRESSON 3 NW TX US	320	32.53333	-97.61667	19940203	9999	9999	0	0	0
GHCND:USC00412096	CRESSON 3 NW TX US	320	32.53333	-97.61667	19940204	9999	9999	0	0	0
GHCND:USC00412096	CRESSON 3 NW TX US	320	32.53333	-97.61667	19940205	9999	9999	0	0	0
GHCND:USC00412096	CRESSON 3 NW TX US	320	32.53333	-97.61667	19940206	9999	9999	0	0	0
GHCND:USC00412096	CRESSON 3 NW TX US	320	32.53333	-97.61667	19940207	9999	9999	0	0	0
GHCND:USC00412096	CRESSON 3 NW TX US	320	32.53333	-97.61667	19940208	9999	9999	0	0	0
GHCND:USC00412096	CRESSON 3 NW TX US	320	32.53333	-97.61667	19940209	9999	9999	0	0	0
GHCND:USC00412096	CRESSON 3 NW TX US	320	32.53333	-97.61667	19940210	9999	9999	0	0	0
GHCND:USC00412096	CRESSON 3 NW TX US	320	32.53333	-97.61667	19940211	9999	9999	3	0	0
GHCND:USC00412096	CRESSON 3 NW TX US	320	32.53333	-97.61667	19940212	9999	9999	0	0	0
GHCND:USC00412096	CRESSON 3 NW TX US	320	32.53333	-97.61667	19940213	9999	9999	0	0	0
GHCND:USC00412096	CRESSON 3 NW TX US	320	32.53333	-97.61667	19940214	9999	9999	0	0	0
GHCND:USC00412096	CRESSON 3 NW TX US	320	32.53333	-97.61667	19940215	9999	9999	0	0	0
GHCND:USC00412096	CRESSON 3 NW TX US	320	32.53333	-97.61667	19940216	9999	9999	0	0	0
GHCND:USC00412096	CRESSON 3 NW TX US	320	32.53333	-97.61667	19940217	9999	9999	0	0	0
GHCND:USC00412096	CRESSON 3 NW TX US	320	32.53333	-97.61667	19940218	9999	9999	0	0	0
GHCND:USC00412096	CRESSON 3 NW TX US	320	32.53333	-97.61667	19940219	9999	9999	0	0	0
GHCND:USC00412096	CRESSON 3 NW TX US	320	32.53333	-97.61667	19940220	9999	9999	18	0	0
GHCND:USC00412096	CRESSON 3 NW TX US	320	32.53333	-97.61667	19940221	9999	9999	0	0	0
GHCND:USC00412096	CRESSON 3 NW TX US	320	32.53333	-97.61667	19940222	9999	9999	193	0	0
GHCND:USC00412096	CRESSON 3 NW TX US	320	32.53333	-97.61667	19940223	9999	9999	5	0	0
GHCND:USC00412096	CRESSON 3 NW TX US	320	32.53333	-97.61667	19940224	9999	9999	0	0	0
GHCND:USC00412096	CRESSON 3 NW TX US	320	32.53333	-97.61667	19940225	9999	9999	0	0	0
GHCND:USC00412096	CRESSON 3 NW TX US	320	32.53333	-97.61667	19940226	9999	9999	0	0	0
GHCND:USC00412096	CRESSON 3 NW TX US	320	32.53333	-97.61667	19940227	9999	9999	0	0	0
GHCND:USC00412096	CRESSON 3 NW TX US	320	32.53333	-97.61667	19940228	9999	9999	0	0	0
GHCND:USC00412096	CRESSON 3 NW TX US	320	32.53333	-97.61667	19940301	9999	9999	208	0	0
GHCND:USC00412096	CRESSON 3 NW TX US	320	32.53333	-97.61667	19940302	9999	9999	36	0	0
GHCND:USC00412096	CRESSON 3 NW TX US	320	32.53333	-97.61667	19940303	9999	9999	0	0	0
GHCND:USC00412096	CRESSON 3 NW TX US	320	32.53333	-97.61667	19940304	9999	9999	0	0	0
GHCND:USC00412096	CRESSON 3 NW TX US	320	32.53333	-97.61667	19940305	9999	9999	0	0	0
GHCND:USC00412096	CRESSON 3 NW TX US	320	32.53333	-97.61667	19940306	9999	9999	0	0	0
GHCND:USC00412096	CRESSON 3 NW TX US	320	32.53333	-97.61667	19940307	9999	9999	0	0	0
GHCND:USC00412096	CRESSON 3 NW TX US	320	32.53333	-97.61667	19940308	9999	9999	0	0	0
GHCND:USC00412096	CRESSON 3 NW TX US	320	32.53333	-97.61667	19940309	9999	9999	23	9999	9999



STATION	STATION_NAME	ELEVATION	LATITUDE	LONGITUDE	DATE	DAPR	MDPR	PRCP	SNOW	SNWD	
GHCND:USC00412096	CRESSON 3 NW TX US	320	32.53333	-97.61667	19940420	9999	9999	0	0	0	
GHCND:USC00412096	CRESSON 3 NW TX US	320	32.53333	-97.61667	19940421	9999	9999	61	0	0	
GHCND:USC00412096	CRESSON 3 NW TX US	320	32.53333	-97.61667	19940422	9999	9999	0	0	0	
GHCND:USC00412096	CRESSON 3 NW TX US	320	32.53333	-97.61667	19940423	9999	9999	0	0	0	
GHCND:USC00412096	CRESSON 3 NW TX US	320	32.53333	-97.61667	19940424	9999	9999	0	0	0	
GHCND:USC00412096	CRESSON 3 NW TX US	320	32.53333	-97.61667	19940425	9999	9999	0	0	0	
GHCND:USC00412096	CRESSON 3 NW TX US	320	32.53333	-97.61667	19940426	9999	9999	8	0	0	
GHCND:USC00412096	CRESSON 3 NW TX US	320	32.53333	-97.61667	19940427	9999	9999	0	0	0	
GHCND:USC00412096	CRESSON 3 NW TX US	320	32.53333	-97.61667	19940428	9999	9999	0	0	0	
GHCND:USC00412096	CRESSON 3 NW TX US	320	32.53333	-97.61667	19940429	9999	9999	140	0	0	
GHCND:USC00412096	CRESSON 3 NW TX US	320	32.53333	-97.61667	19940430	9999	9999	180	0	0	
GHCND:USC00412096	CRESSON 3 NW TX US	320	32.53333	-97.61667	19940501	9999	9999	0	0	0	
GHCND:USC00412096	CRESSON 3 NW TX US	320	32.53333	-97.61667	19940502	9999	9999	0	0	0	
GHCND:USC00412096	CRESSON 3 NW TX US	320	32.53333	-97.61667	19940503	9999	9999	76	0	0	
GHCND:USC00412096	CRESSON 3 NW TX US	320	32.53333	-97.61667	19940504	9999	9999	0	0	0	
GHCND:USC00412096	CRESSON 3 NW TX US	320	32.53333	-97.61667	19940505	9999	9999	0	0	0	
GHCND:USC00412096	CRESSON 3 NW TX US	320	32.53333	-97.61667	19940506	9999	9999	0	0	0	
GHCND:USC00412096	CRESSON 3 NW TX US	320	32.53333	-97.61667	19940507	9999	9999	0	0	0	
GHCND:USC00412096	CRESSON 3 NW TX US	320	32.53333	-97.61667	19940508	9999	9999	0	0	0	
GHCND:USC00412096	CRESSON 3 NW TX US	320	32.53333	-97.61667	19940509	9999	9999	0	0	0	
GHCND:USC00412096	CRESSON 3 NW TX US	320	32.53333	-97.61667	19940510	9999	9999	183	0	0	
GHCND:USC00412096	CRESSON 3 NW TX US	320	32.53333	-97.61667	19940511	9999	9999	97	0	0	
GHCND:USC00412096	CRESSON 3 NW TX US	320	32.53333	-97.61667	19940512	9999	9999	353	0	0	
GHCND:USC00412096	CRESSON 3 NW TX US	320	32.53333	-97.61667	19940513	9999	9999	142	0	0	
GHCND:USC00412096	CRESSON 3 NW TX US	320	32.53333	-97.61667	19940514	9999	9999	30	0	0	
GHCND:USC00412096	CRESSON 3 NW TX US	320	32.53333	-97.61667	19940515	9999	9999	0	0	0	
GHCND:USC00412096	CRESSON 3 NW TX US	320	32.53333	-97.61667	19940516	9999	9999	0	0	0	
GHCND:USC00412096	CRESSON 3 NW TX US	320	32.53333	-97.61667	19940517	9999	9999	8	0	0	
GHCND:USC00412096	CRESSON 3 NW TX US	320	32.53333	-97.61667	19940518	9999	9999	0	0	0	
GHCND:USC00412096	CRESSON 3 NW TX US	320	32.53333	-97.61667	19940519	9999	9999	0	0	0	
GHCND:USC00412096	CRESSON 3 NW TX US	320	32.53333	-97.61667	19940520	9999	9999	0	0	0	
GHCND:USC00412096	CRESSON 3 NW TX US	320	32.53333	-97.61667	19940521	9999	9999	0	0	0	
GHCND:USC00412096	CRESSON 3 NW TX US	320	32.53333	-97.61667	19940522	9999	9999	0	0	0	
GHCND:USC00412096	CRESSON 3 NW TX US	320	32.53333	-97.61667	19940523	9999	9999	0	0	0	
GHCND:USC00412096	CRESSON 3 NW TX US	320	32.53333	-97.61667	19940524	9999	9999	0	0	0	
GHCND:USC00412096	CRESSON 3 NW TX US	320	32.53333	-97.61667	19940525	9999	9999	394	0	0	
GHCND:USC00412096	CRESSON 3 NW TX US	320	32.53333	-97.61667	19940526	9999	9999	99	0	0	
GHCND:USC00412096	CRESSON 3 NW TX US	320	32.53333	-97.61667	19940527	9999	9999	150	0	0	
GHCND:USC00412096	CRESSON 3 NW TX US	320	32.53333	-97.61667	19940528	9999	9999	0	0	0	
GHCND:USC00412096	CRESSON 3 NW TX US	320	32.53333	-97.61667	19940529	9999	9999	0	0	0	
GHCND:USC00412096	CRESSON 3 NW TX US	320	32.53333	-97.61667	19940530	9999	9999	5	0	0	







STATION	STATION_NAME	ELEVATION	LATITUDE	LONGITUDE	DATE	DAPR	MDPR	PRCP	SNOW	SNWD
GHCND:USC00412096	CRESSON 3 NW TX US	320	32.53333	-97.61667	19940821	9999	9999	371	0	0
GHCND:USC00412096	CRESSON 3 NW TX US	320	32.53333	-97.61667	19940822	9999	9999	0	0	0
GHCND:USC00412096	CRESSON 3 NW TX US	320	32.53333	-97.61667	19940823	9999	9999	0	0	0
GHCND:USC00412096	CRESSON 3 NW TX US	320	32.53333	-97.61667	19940824	9999	9999	0	0	0
GHCND:USC00412096	CRESSON 3 NW TX US	320	32.53333	-97.61667	19940825	9999	9999	0	0	0
GHCND:USC00412096	CRESSON 3 NW TX US	320	32.53333	-97.61667	19940826	9999	9999	0	0	0
GHCND:USC00412096	CRESSON 3 NW TX US	320	32.53333	-97.61667	19940827	9999	9999	0	0	0
GHCND:USC00412096	CRESSON 3 NW TX US	320	32.53333	-97.61667	19940828	9999	9999	0	0	0
GHCND:USC00412096	CRESSON 3 NW TX US	320	32.53333	-97.61667	19940829	9999	9999	0	0	0
GHCND:USC00412096	CRESSON 3 NW TX US	320	32.53333	-97.61667	19940830	9999	9999	0	0	0
GHCND:USC00412096	CRESSON 3 NW TX US	320	32.53333	-97.61667	19940831	9999	9999	0	0	0
GHCND:USC00412096	CRESSON 3 NW TX US	320	32.53333	-97.61667	19940901	9999	9999	411	0	0
GHCND:USC00412096	CRESSON 3 NW TX US	320	32.53333	-97.61667	19940902	9999	9999	58	0	0
GHCND:USC00412096	CRESSON 3 NW TX US	320	32.53333	-97.61667	19940903	9999	9999	213	0	0
GHCND:USC00412096	CRESSON 3 NW TX US	320	32.53333	-97.61667	19940904	9999	9999	0	0	0
GHCND:USC00412096	CRESSON 3 NW TX US	320	32.53333	-97.61667	19940905	9999	9999	0	0	0
GHCND:USC00412096	CRESSON 3 NW TX US	320	32.53333	-97.61667	19940906	9999	9999	0	0	0
GHCND:USC00412096	CRESSON 3 NW TX US	320	32.53333	-97.61667	19940907	9999	9999	0	0	0
GHCND:USC00412096	CRESSON 3 NW TX US	320	32.53333	-97.61667	19940908	9999	9999	38	0	0
GHCND:USC00412096	CRESSON 3 NW TX US	320	32.53333	-97.61667	19940909	9999	9999	310	0	0
GHCND:USC00412096	CRESSON 3 NW TX US	320	32.53333	-97.61667	19940910	9999	9999	10	0	0
GHCND:USC00412096	CRESSON 3 NW TX US	320	32.53333	-97.61667	19940911	9999	9999	0	0	0
GHCND:USC00412096	CRESSON 3 NW TX US	320	32.53333	-97.61667	19940912	9999	9999	0	0	0
GHCND:USC00412096	CRESSON 3 NW TX US	320	32.53333	-97.61667	19940913	9999	9999	0	0	0
GHCND:USC00412096	CRESSON 3 NW TX US	320	32.53333	-97.61667	19940914	9999	9999	5	0	0
GHCND:USC00412096	CRESSON 3 NW TX US	320	32.53333	-97.61667	19940915	9999	9999	323	0	0
GHCND:USC00412096	CRESSON 3 NW TX US	320	32.53333	-97.61667	19940916	9999	9999	127	0	0
GHCND:USC00412096	CRESSON 3 NW TX US	320	32.53333	-97.61667	19940917	9999	9999	76	0	0
GHCND:USC00412096	CRESSON 3 NW TX US	320	32.53333	-97.61667	19940918	9999	9999	0	0	0
GHCND:USC00412096	CRESSON 3 NW TX US	320	32.53333	-97.61667	19940919	9999	9999	0	0	0
GHCND:USC00412096	CRESSON 3 NW TX US	320	32.53333	-97.61667	19940920	9999	9999	0	0	0
GHCND:USC00412096	CRESSON 3 NW TX US	320	32.53333	-97.61667	19940921	9999	9999	0	0	0
GHCND:USC00412096	CRESSON 3 NW TX US	320	32.53333	-97.61667	19940922	9999	9999	0	0	0
GHCND:USC00412096	CRESSON 3 NW TX US	320	32.53333	-97.61667	19940923	9999	9999	25	0	0
GHCND:USC00412096	CRESSON 3 NW TX US	320	32.53333	-97.61667	19940924	9999	9999	0	0	0
GHCND:USC00412096	CRESSON 3 NW TX US	320	32.53333	-97.61667	19940925	9999	9999	0	0	0
GHCND:USC00412096	CRESSON 3 NW TX US	320	32.53333	-97.61667	19940926	9999	9999	0	0	0
GHCND:USC00412096	CRESSON 3 NW TX US	320	32.53333	-97.61667	19940927	9999	9999	0	0	0
GHCND:USC00412096	CRESSON 3 NW TX US	320	32.53333	-97.61667	19940928	9999	9999	0	0	0
GHCND:USC00412096	CRESSON 3 NW TX US	320	32.53333	-97.61667	19940929	9999	9999	0	0	0
GHCND:USC00412096	CRESSON 3 NW TX US	320	32.53333	-97.61667	19940930	9999	9999	0	0	0

STATION	STATION_NAME	ELEVATION	LATITUDE	LONGITUDE	DATE	DAPR	MDPR	PRCP	SNOW	SNWD	
GHCND:USC00412096	CRESSON 3 NW TX US	320	32.53333	-97.61667	19941001	9999	9999	0	0	0	
GHCND:USC00412096	CRESSON 3 NW TX US	320	32.53333	-97.61667	19941002	9999	9999	0	0	0	
GHCND:USC00412096	CRESSON 3 NW TX US	320	32.53333	-97.61667	19941003	9999	9999	0	0	0	
GHCND:USC00412096	CRESSON 3 NW TX US	320	32.53333	-97.61667	19941004	9999	9999	135	0	0	
GHCND:USC00412096	CRESSON 3 NW TX US	320	32.53333	-97.61667	19941005	9999	9999	0	0	0	
GHCND:USC00412096	CRESSON 3 NW TX US	320	32.53333	-97.61667	19941006	9999	9999	0	0	0	
GHCND:USC00412096	CRESSON 3 NW TX US	320	32.53333	-97.61667	19941007	9999	9999	0	0	0	
GHCND:USC00412096	CRESSON 3 NW TX US	320	32.53333	-97.61667	19941008	9999	9999	137	0	0	
GHCND:USC00412096	CRESSON 3 NW TX US	320	32.53333	-97.61667	19941009	9999	9999	0	0	0	
GHCND:USC00412096	CRESSON 3 NW TX US	320	32.53333	-97.61667	19941010	9999	9999	0	0	0	
GHCND:USC00412096	CRESSON 3 NW TX US	320	32.53333	-97.61667	19941011	9999	9999	0	0	0	
GHCND:USC00412096	CRESSON 3 NW TX US	320	32.53333	-97.61667	19941012	9999	9999	0	0	0	
GHCND:USC00412096	CRESSON 3 NW TX US	320	32.53333	-97.61667	19941013	9999	9999	0	0	0	
GHCND:USC00412096	CRESSON 3 NW TX US	320	32.53333	-97.61667	19941014	9999	9999	0	0	0	
GHCND:USC00412096	CRESSON 3 NW TX US	320	32.53333	-97.61667	19941015	9999	9999	56	0	0	
GHCND:USC00412096	CRESSON 3 NW TX US	320	32.53333	-97.61667	19941016	9999	9999	23	0	0	
GHCND:USC00412096	CRESSON 3 NW TX US	320	32.53333	-97.61667	19941017	9999	9999	10	0	0	
GHCND:USC00412096	CRESSON 3 NW TX US	320	32.53333	-97.61667	19941018	9999	9999	191	0	0	
GHCND:USC00412096	CRESSON 3 NW TX US	320	32.53333	-97.61667	19941019	9999	9999	320	0	0	
GHCND:USC00412096	CRESSON 3 NW TX US	320	32.53333	-97.61667	19941020	9999	9999	0	0	0	
GHCND:USC00412096	CRESSON 3 NW TX US	320	32.53333	-97.61667	19941021	9999	9999	140	0	0	
GHCND:USC00412096	CRESSON 3 NW TX US	320	32.53333	-97.61667	19941022	9999	9999	0	0	0	
GHCND:USC00412096	CRESSON 3 NW TX US	320	32.53333	-97.61667	19941023	9999	9999	0	0	0	
GHCND:USC00412096	CRESSON 3 NW TX US	320	32.53333	-97.61667	19941024	9999	9999	0	0	0	
GHCND:USC00412096	CRESSON 3 NW TX US	320	32.53333	-97.61667	19941025	9999	9999	25	0	0	
GHCND:USC00412096	CRESSON 3 NW TX US	320	32.53333	-97.61667	19941026	9999	9999	76	0	0	
GHCND:USC00412096	CRESSON 3 NW TX US	320	32.53333	-97.61667	19941027	9999	9999	0	0	0	
GHCND:USC00412096	CRESSON 3 NW TX US	320	32.53333	-97.61667	19941028	9999	9999	0	0	0	
GHCND:USC00412096	CRESSON 3 NW TX US	320	32.53333	-97.61667	19941029	9999	9999	0	0	0	
GHCND:USC00412096	CRESSON 3 NW TX US	320	32.53333	-97.61667	19941030	9999	9999	0	0	0	
GHCND:USC00412096	CRESSON 3 NW TX US	320	32.53333	-97.61667	19941031	9999	9999	0	0	0	
GHCND:USC00412096	CRESSON 3 NW TX US	320	32.53333	-97.61667	19941101	9999	9999	0	0	0	
GHCND:USC00412096	CRESSON 3 NW TX US	320	32.53333	-97.61667	19941102	9999	9999	0	0	0	
GHCND:USC00412096	CRESSON 3 NW TX US	320	32.53333	-97.61667	19941103	9999	9999	30	0	0	
GHCND:USC00412096	CRESSON 3 NW TX US	320	32.53333	-97.61667	19941104	9999	9999	0	0	0	
GHCND:USC00412096	CRESSON 3 NW TX US	320	32.53333	-97.61667	19941105	9999	9999	361	0	0	
GHCND:USC00412096	CRESSON 3 NW TX US	320	32.53333	-97.61667	19941106	9999	9999	0	0	0	
GHCND:USC00412096	CRESSON 3 NW TX US	320	32.53333	-97.61667	19941107	9999	9999	0	0	0	
GHCND:USC00412096	CRESSON 3 NW TX US	320	32.53333	-97.61667	19941108	9999	9999	0	0	0	
GHCND:USC00412096	CRESSON 3 NW TX US	320	32.53333	-97.61667	19941109	9999	9999	53	0	0	
GHCND:USC00412096	CRESSON 3 NW TX US	320	32.53333	-97.61667	19941110	9999	9999	66	0	0	

STATION	STATION_NAME	ELEVATION	LATITUDE	LONGITUDE	DATE	DAPR	MDPR	PRCP	SNOW	SNWD
GHCND:USC00412096	CRESSON 3 NW TX US	320	32.53333	-97.61667	19941111	9999	9999	0	0	0
GHCND:USC00412096	CRESSON 3 NW TX US	320	32.53333	-97.61667	19941112	9999	9999	0	0	0
GHCND:USC00412096	CRESSON 3 NW TX US	320	32.53333	-97.61667	19941113	9999	9999	0	0	0
GHCND:USC00412096	CRESSON 3 NW TX US	320	32.53333	-97.61667	19941114	9999	9999	5	0	0
GHCND:USC00412096	CRESSON 3 NW TX US	320	32.53333	-97.61667	19941115	9999	9999	475	0	0
GHCND:USC00412096	CRESSON 3 NW TX US	320	32.53333	-97.61667	19941116	9999	9999	5	0	0
GHCND:USC00412096	CRESSON 3 NW TX US	320	32.53333	-97.61667	19941117	9999	9999	0	0	0
GHCND:USC00412096	CRESSON 3 NW TX US	320	32.53333	-97.61667	19941118	9999	9999	0	0	0
GHCND:USC00412096	CRESSON 3 NW TX US	320	32.53333	-97.61667	19941119	9999	9999	13	0	0
GHCND:USC00412096	CRESSON 3 NW TX US	320	32.53333	-97.61667	19941120	9999	9999	290	0	0
GHCND:USC00412096	CRESSON 3 NW TX US	320	32.53333	-97.61667	19941121	9999	9999	3	0	0
GHCND:USC00412096	CRESSON 3 NW TX US	320	32.53333	-97.61667	19941122	9999	9999	0	0	0
GHCND:USC00412096	CRESSON 3 NW TX US	320	32.53333	-97.61667	19941123	9999	9999	0	0	0
GHCND:USC00412096	CRESSON 3 NW TX US	320	32.53333	-97.61667	19941124	9999	9999	74	0	0
GHCND:USC00412096	CRESSON 3 NW TX US	320	32.53333	-97.61667	19941125	9999	9999	0	0	0
GHCND:USC00412096	CRESSON 3 NW TX US	320	32.53333	-97.61667	19941126	9999	9999	0	0	0
GHCND:USC00412096	CRESSON 3 NW TX US	320	32.53333	-97.61667	19941127	9999	9999	0	0	0
GHCND:USC00412096	CRESSON 3 NW TX US	320	32.53333	-97.61667	19941128	9999	9999	0	0	0
GHCND:USC00412096	CRESSON 3 NW TX US	320	32.53333	-97.61667	19941129	9999	9999	0	0	0
GHCND:USC00412096	CRESSON 3 NW TX US	320	32.53333	-97.61667	19941130	9999	9999	0	0	0
GHCND:USC00412096	CRESSON 3 NW TX US	320	32.53333	-97.61667	19941201	9999	9999	0	0	0
GHCND:USC00412096	CRESSON 3 NW TX US	320	32.53333	-97.61667	19941202	9999	9999	0	0	0
GHCND:USC00412096	CRESSON 3 NW TX US	320	32.53333	-97.61667	19941203	9999	9999	25	0	0
GHCND:USC00412096	CRESSON 3 NW TX US	320	32.53333	-97.61667	19941204	9999	9999	0	0	0
GHCND:USC00412096	CRESSON 3 NW TX US	320	32.53333	-97.61667	19941205	9999	9999	0	0	0
GHCND:USC00412096	CRESSON 3 NW TX US	320	32.53333	-97.61667	19941206	9999	9999	0	0	0
GHCND:USC00412096	CRESSON 3 NW TX US	320	32.53333	-97.61667	19941207	9999	9999	0	0	0
GHCND:USC00412096	CRESSON 3 NW TX US	320	32.53333	-97.61667	19941208	9999	9999	53	0	0
GHCND:USC00412096	CRESSON 3 NW TX US	320	32.53333	-97.61667	19941209	9999	9999	46	0	0
GHCND:USC00412096	CRESSON 3 NW TX US	320	32.53333	-97.61667	19941210	9999	9999	132	0	0
GHCND:USC00412096	CRESSON 3 NW TX US	320	32.53333	-97.61667	19941211	9999	9999	0	0	0
GHCND:USC00412096	CRESSON 3 NW TX US	320	32.53333	-97.61667	19941212	9999	9999	0	0	0
GHCND:USC00412096	CRESSON 3 NW TX US	320	32.53333	-97.61667	19941213	9999	9999	0	0	0
GHCND:USC00412096	CRESSON 3 NW TX US	320	32.53333	-97.61667	19941214	9999	9999	28	0	0
GHCND:USC00412096	CRESSON 3 NW TX US	320	32.53333	-97.61667	19941215	9999	9999	10	0	0
GHCND:USC00412096	CRESSON 3 NW TX US	320	32.53333	-97.61667	19941216	9999	9999	5	0	0
GHCND:USC00412096	CRESSON 3 NW TX US	320	32.53333	-97.61667	19941217	9999	9999	0	0	0
GHCND:USC00412096	CRESSON 3 NW TX US	320	32.53333	-97.61667	19941218	9999	9999	0	0	0
GHCND:USC00412096	CRESSON 3 NW TX US	320	32.53333	-97.61667	19941219	9999	9999	0	0	0
GHCND:USC00412096	CRESSON 3 NW TX US	320	32.53333	-97.61667	19941220	9999	9999	0	0	0
GHCND:USC00412096	CRESSON 3 NW TX US	320	32.53333	-97.61667	19941221	9999	9999	0	0	0

STATION	STATION_NAME	ELEVATION	LATITUDE	LONGITUDE	DATE	DAPR	MDPR	PRCP	SNOW	SNWD	
GHCND:USC00412096	CRESSON 3 NW TX US	320	32.53333	-97.61667	19941222	9999	9999	0	0	0	
GHCND:USC00412096	CRESSON 3 NW TX US	320	32.53333	-97.61667	19941223	9999	9999	0	0	0	
GHCND:USC00412096	CRESSON 3 NW TX US	320	32.53333	-97.61667	19941224	9999	9999	0	0	0	
GHCND:USC00412096	CRESSON 3 NW TX US	320	32.53333	-97.61667	19941225	9999	9999	0	0	0	
GHCND:USC00412096	CRESSON 3 NW TX US	320	32.53333	-97.61667	19941226	9999	9999	0	0	0	
GHCND:USC00412096	CRESSON 3 NW TX US	320	32.53333	-97.61667	19941227	9999	9999	0	0	0	
GHCND:USC00412096	CRESSON 3 NW TX US	320	32.53333	-97.61667	19941228	9999	9999	81	0	0	
GHCND:USC00412096	CRESSON 3 NW TX US	320	32.53333	-97.61667	19941229	9999	9999	137	0	0	
GHCND:USC00412096	CRESSON 3 NW TX US	320	32.53333	-97.61667	19941230	9999	9999	0	0	0	
GHCND:USC00412096	CRESSON 3 NW TX US	320	32.53333	-97.61667	19941231	9999	9999	0	0	0	
GHCND:USC00412096	CRESSON 3 NW TX US	320	32.53333	-97.61667	19950101	9999	9999	69	0	0	
GHCND:USC00412096	CRESSON 3 NW TX US	320	32.53333	-97.61667	19950102	9999	9999	0	0	0	
GHCND:USC00412096	CRESSON 3 NW TX US	320	32.53333	-97.61667	19950103	9999	9999	38	9999	9999	
GHCND:USC00412096	CRESSON 3 NW TX US	320	32.53333	-97.61667	19950104	9999	9999	0	0	0	
GHCND:USC00412096	CRESSON 3 NW TX US	320	32.53333	-97.61667	19950105	9999	9999	0	0	0	
GHCND:USC00412096	CRESSON 3 NW TX US	320	32.53333	-97.61667	19950106	9999	9999	3	0	0	
GHCND:USC00412096	CRESSON 3 NW TX US	320	32.53333	-97.61667	19950107	9999	9999	0	0	0	
GHCND:USC00412096	CRESSON 3 NW TX US	320	32.53333	-97.61667	19950108	9999	9999	0	0	0	
GHCND:USC00412096	CRESSON 3 NW TX US	320	32.53333	-97.61667	19950109	9999	9999	0	0	0	
GHCND:USC00412096	CRESSON 3 NW TX US	320	32.53333	-97.61667	19950110	9999	9999	0	0	0	
GHCND:USC00412096	CRESSON 3 NW TX US	320	32.53333	-97.61667	19950111	9999	9999	0	0	0	
GHCND:USC00412096	CRESSON 3 NW TX US	320	32.53333	-97.61667	19950112	9999	9999	0	0	0	
GHCND:USC00412096	CRESSON 3 NW TX US	320	32.53333	-97.61667	19950113	9999	9999	0	0	0	
GHCND:USC00412096	CRESSON 3 NW TX US	320	32.53333	-97.61667	19950114	9999	9999	0	0	0	
GHCND:USC00412096	CRESSON 3 NW TX US	320	32.53333	-97.61667	19950115	9999	9999	0	0	0	
GHCND:USC00412096	CRESSON 3 NW TX US	320	32.53333	-97.61667	19950116	9999	9999	0	0	0	
GHCND:USC00412096	CRESSON 3 NW TX US	320	32.53333	-97.61667	19950117	9999	9999	51	0	0	
GHCND:USC00412096	CRESSON 3 NW TX US	320	32.53333	-97.61667	19950118	9999	9999	89	0	0	
GHCND:USC00412096	CRESSON 3 NW TX US	320	32.53333	-97.61667	19950119	9999	9999	122	0	0	
GHCND:USC00412096	CRESSON 3 NW TX US	320	32.53333	-97.61667	19950120	9999	9999	0	0	0	
GHCND:USC00412096	CRESSON 3 NW TX US	320	32.53333	-97.61667	19950121	9999	9999	0	0	0	
GHCND:USC00412096	CRESSON 3 NW TX US	320	32.53333	-97.61667	19950122	9999	9999	0	0	0	
GHCND:USC00412096	CRESSON 3 NW TX US	320	32.53333	-97.61667	19950123	9999	9999	23	0	0	
GHCND:USC00412096	CRESSON 3 NW TX US	320	32.53333	-97.61667	19950124	9999	9999	0	0	0	
GHCND:USC00412096	CRESSON 3 NW TX US	320	32.53333	-97.61667	19950125	9999	9999	0	0	0	
GHCND:USC00412096	CRESSON 3 NW TX US	320	32.53333	-97.61667	19950126	9999	9999	0	0	0	
GHCND:USC00412096	CRESSON 3 NW TX US	320	32.53333	-97.61667	19950127	9999	9999	84	0	0	
GHCND:USC00412096	CRESSON 3 NW TX US	320	32.53333	-97.61667	19950128	9999	9999	0	0	0	
GHCND:USC00412096	CRESSON 3 NW TX US	320	32.53333	-97.61667	19950129	9999	9999	0	0	0	
GHCND:USC00412096	CRESSON 3 NW TX US	320	32.53333	-97.61667	19950130	9999	9999	0	0	0	
GHCND:USC00412096	CRESSON 3 NW TX US	320	32.53333	-97.61667	19950131	9999	9999	0	0	0	

STATION	STATION_NAME	ELEVATION	LATITUDE	LONGITUDE	DATE	DAPR	MDPR	PRCP	SNOW	SNWD	
GHCND:USC00412096	CRESSON 3 NW TX US	320	32.53333	-97.61667	19950201	9999	9999	0	0	0	
GHCND:USC00412096	CRESSON 3 NW TX US	320	32.53333	-97.61667	19950202	9999	9999	0	0	0	
GHCND:USC00412096	CRESSON 3 NW TX US	320	32.53333	-97.61667	19950203	9999	9999	0	0	0	
GHCND:USC00412096	CRESSON 3 NW TX US	320	32.53333	-97.61667	19950204	9999	9999	0	0	0	
GHCND:USC00412096	CRESSON 3 NW TX US	320	32.53333	-97.61667	19950205	9999	9999	0	0	0	
GHCND:USC00412096	CRESSON 3 NW TX US	320	32.53333	-97.61667	19950206	9999	9999	0	0	0	
GHCND:USC00412096	CRESSON 3 NW TX US	320	32.53333	-97.61667	19950207	9999	9999	0	0	0	
GHCND:USC00412096	CRESSON 3 NW TX US	320	32.53333	-97.61667	19950208	9999	9999	0	0	0	
GHCND:USC00412096	CRESSON 3 NW TX US	320	32.53333	-97.61667	19950209	9999	9999	0	0	0	
GHCND:USC00412096	CRESSON 3 NW TX US	320	32.53333	-97.61667	19950210	9999	9999	0	0	0	
GHCND:USC00412096	CRESSON 3 NW TX US	320	32.53333	-97.61667	19950211	9999	9999	25	0	0	
GHCND:USC00412096	CRESSON 3 NW TX US	320	32.53333	-97.61667	19950212	9999	9999	5	0	0	
GHCND:USC00412096	CRESSON 3 NW TX US	320	32.53333	-97.61667	19950213	9999	9999	15	0	0	
GHCND:USC00412096	CRESSON 3 NW TX US	320	32.53333	-97.61667	19950214	9999	9999	15	0	0	
GHCND:USC00412096	CRESSON 3 NW TX US	320	32.53333	-97.61667	19950215	9999	9999	3	0	0	
GHCND:USC00412096	CRESSON 3 NW TX US	320	32.53333	-97.61667	19950216	9999	9999	38	0	0	
GHCND:USC00412096	CRESSON 3 NW TX US	320	32.53333	-97.61667	19950217	9999	9999	0	0	0	
GHCND:USC00412096	CRESSON 3 NW TX US	320	32.53333	-97.61667	19950218	9999	9999	0	0	0	
GHCND:USC00412096	CRESSON 3 NW TX US	320	32.53333	-97.61667	19950219	9999	9999	0	0	0	
GHCND:USC00412096	CRESSON 3 NW TX US	320	32.53333	-97.61667	19950220	9999	9999	0	0	0	
GHCND:USC00412096	CRESSON 3 NW TX US	320	32.53333	-97.61667	19950221	9999	9999	0	0	0	
GHCND:USC00412096	CRESSON 3 NW TX US	320	32.53333	-97.61667	19950222	9999	9999	0	0	0	
GHCND:USC00412096	CRESSON 3 NW TX US	320	32.53333	-97.61667	19950223	9999	9999	0	0	0	
GHCND:USC00412096	CRESSON 3 NW TX US	320	32.53333	-97.61667	19950224	9999	9999	0	0	0	
GHCND:USC00412096	CRESSON 3 NW TX US	320	32.53333	-97.61667	19950225	9999	9999	0	0	0	
GHCND:USC00412096	CRESSON 3 NW TX US	320	32.53333	-97.61667	19950226	9999	9999	58	0	0	
GHCND:USC00412096	CRESSON 3 NW TX US	320	32.53333	-97.61667	19950227	9999	9999	3	0	0	
GHCND:USC00412096	CRESSON 3 NW TX US	320	32.53333	-97.61667	19950228	9999	9999	0	0	0	
GHCND:USC00412096	CRESSON 3 NW TX US	320	32.53333	-97.61667	19950301	9999	9999	3	0	0	
GHCND:USC00412096	CRESSON 3 NW TX US	320	32.53333	-97.61667	19950302	9999	9999	25	0	0	
GHCND:USC00412096	CRESSON 3 NW TX US	320	32.53333	-97.61667	19950303	9999	9999	13	0	0	
GHCND:USC00412096	CRESSON 3 NW TX US	320	32.53333	-97.61667	19950304	9999	9999	0	0	0	
GHCND:USC00412096	CRESSON 3 NW TX US	320	32.53333	-97.61667	19950305	9999	9999	0	0	0	
GHCND:USC00412096	CRESSON 3 NW TX US	320	32.53333	-97.61667	19950306	9999	9999	0	0	0	
GHCND:USC00412096	CRESSON 3 NW TX US	320	32.53333	-97.61667	19950307	9999	9999	122	0	0	
GHCND:USC00412096	CRESSON 3 NW TX US	320	32.53333	-97.61667	19950308	9999	9999	0	0	0	
GHCND:USC00412096	CRESSON 3 NW TX US	320	32.53333	-97.61667	19950309	9999	9999	0	0	0	
GHCND:USC00412096	CRESSON 3 NW TX US	320	32.53333	-97.61667	19950310	9999	9999	0	0	0	
GHCND:USC00412096	CRESSON 3 NW TX US	320	32.53333	-97.61667	19950311	9999	9999	0	0	0	
GHCND:USC00412096	CRESSON 3 NW TX US	320	32.53333	-97.61667	19950312	9999	9999	0	0	0	
GHCND:USC00412096	CRESSON 3 NW TX US	320	32.53333	-97.61667	19950313	9999	9999	394	0	0	

STATION	STATION_NAME	ELEVATION	LATITUDE	LONGITUDE	DATE	DAPR	MDPR	PRCP	SNOW	SNWD
GHCND:USC00412096	CRESSON 3 NW TX US	320	32.53333	-97.61667	19950314	9999	9999	147	0	0
GHCND:USC00412096	CRESSON 3 NW TX US	320	32.53333	-97.61667	19950315	9999	9999	38	0	0
GHCND:USC00412096	CRESSON 3 NW TX US	320	32.53333	-97.61667	19950316	9999	9999	53	0	0
GHCND:USC00412096	CRESSON 3 NW TX US	320	32.53333	-97.61667	19950317	9999	9999	0	0	0
GHCND:USC00412096	CRESSON 3 NW TX US	320	32.53333	-97.61667	19950318	9999	9999	0	0	0
GHCND:USC00412096	CRESSON 3 NW TX US	320	32.53333	-97.61667	19950319	9999	9999	0	0	0
GHCND:USC00412096	CRESSON 3 NW TX US	320	32.53333	-97.61667	19950320	9999	9999	0	0	0
GHCND:USC00412096	CRESSON 3 NW TX US	320	32.53333	-97.61667	19950321	9999	9999	0	0	0
GHCND:USC00412096	CRESSON 3 NW TX US	320	32.53333	-97.61667	19950322	9999	9999	0	0	0
GHCND:USC00412096	CRESSON 3 NW TX US	320	32.53333	-97.61667	19950323	9999	9999	0	0	0
GHCND:USC00412096	CRESSON 3 NW TX US	320	32.53333	-97.61667	19950324	9999	9999	0	0	0
GHCND:USC00412096	CRESSON 3 NW TX US	320	32.53333	-97.61667	19950325	9999	9999	0	0	0
GHCND:USC00412096	CRESSON 3 NW TX US	320	32.53333	-97.61667	19950326	9999	9999	66	0	0
GHCND:USC00412096	CRESSON 3 NW TX US	320	32.53333	-97.61667	19950327	9999	9999	114	0	0
GHCND:USC00412096	CRESSON 3 NW TX US	320	32.53333	-97.61667	19950328	9999	9999	0	0	0
GHCND:USC00412096	CRESSON 3 NW TX US	320	32.53333	-97.61667	19950329	9999	9999	84	0	0
GHCND:USC00412096	CRESSON 3 NW TX US	320	32.53333	-97.61667	19950330	9999	9999	0	0	0
GHCND:USC00412096	CRESSON 3 NW TX US	320	32.53333	-97.61667	19950331	9999	9999	0	0	0
GHCND:USC00412096	CRESSON 3 NW TX US	320	32.53333	-97.61667	19950401	9999	9999	0	0	0
GHCND:USC00412096	CRESSON 3 NW TX US	320	32.53333	-97.61667	19950402	9999	9999	0	0	0
GHCND:USC00412096	CRESSON 3 NW TX US	320	32.53333	-97.61667	19950403	9999	9999	0	0	0
GHCND:USC00412096	CRESSON 3 NW TX US	320	32.53333	-97.61667	19950404	9999	9999	79	0	0
GHCND:USC00412096	CRESSON 3 NW TX US	320	32.53333	-97.61667	19950405	9999	9999	272	0	0
GHCND:USC00412096	CRESSON 3 NW TX US	320	32.53333	-97.61667	19950406	9999	9999	51	0	0
GHCND:USC00412096	CRESSON 3 NW TX US	320	32.53333	-97.61667	19950407	9999	9999	0	0	0
GHCND:USC00412096	CRESSON 3 NW TX US	320	32.53333	-97.61667	19950408	9999	9999	0	0	0
GHCND:USC00412096	CRESSON 3 NW TX US	320	32.53333	-97.61667	19950409	9999	9999	0	0	0
GHCND:USC00412096	CRESSON 3 NW TX US	320	32.53333	-97.61667	19950410	9999	9999	0	0	0
GHCND:USC00412096	CRESSON 3 NW TX US	320	32.53333	-97.61667	19950411	9999	9999	20	0	0
GHCND:USC00412096	CRESSON 3 NW TX US	320	32.53333	-97.61667	19950412	9999	9999	0	0	0
GHCND:USC00412096	CRESSON 3 NW TX US	320	32.53333	-97.61667	19950413	9999	9999	0	0	0
GHCND:USC00412096	CRESSON 3 NW TX US	320	32.53333	-97.61667	19950414	9999	9999	0	0	0
GHCND:USC00412096	CRESSON 3 NW TX US	320	32.53333	-97.61667	19950415	9999	9999	0	0	0
GHCND:USC00412096	CRESSON 3 NW TX US	320	32.53333	-97.61667	19950416	9999	9999	0	0	0
GHCND:USC00412096	CRESSON 3 NW TX US	320	32.53333	-97.61667	19950417	9999	9999	0	0	0
GHCND:USC00412096	CRESSON 3 NW TX US	320	32.53333	-97.61667	19950418	9999	9999	119	0	0
GHCND:USC00412096	CRESSON 3 NW TX US	320	32.53333	-97.61667	19950419	9999	9999	0	0	0
GHCND:USC00412096	CRESSON 3 NW TX US	320	32.53333	-97.61667	19950420	9999	9999	132	0	0
GHCND:USC00412096	CRESSON 3 NW TX US	320	32.53333	-97.61667	19950421	9999	9999	0	0	0
GHCND:USC00412096	CRESSON 3 NW TX US	320	32.53333	-97.61667	19950422	9999	9999	0	0	0
GHCND:USC00412096	CRESSON 3 NW TX US	320	32.53333	-97.61667	19950423	9999	9999	3	0	0

STATION	STATION_NAME	ELEVATION	LATITUDE	LONGITUDE	DATE	DAPR	MDPR	PRCP	SNOW	SNWD	
GHCND:USC00412096	CRESSON 3 NW TX US	320	32.53333	-97.61667	19950424	9999	9999	0	0	0	
GHCND:USC00412096	CRESSON 3 NW TX US	320	32.53333	-97.61667	19950425	9999	9999	0	0	0	
GHCND:USC00412096	CRESSON 3 NW TX US	320	32.53333	-97.61667	19950426	9999	9999	0	0	0	
GHCND:USC00412096	CRESSON 3 NW TX US	320	32.53333	-97.61667	19950427	9999	9999	94	0	0	
GHCND:USC00412096	CRESSON 3 NW TX US	320	32.53333	-97.61667	19950428	9999	9999	0	0	0	
GHCND:USC00412096	CRESSON 3 NW TX US	320	32.53333	-97.61667	19950429	9999	9999	0	0	0	
GHCND:USC00412096	CRESSON 3 NW TX US	320	32.53333	-97.61667	19950430	9999	9999	5	0	0	
GHCND:USC00412096	CRESSON 3 NW TX US	320	32.53333	-97.61667	19950501	9999	9999	0	0	0	
GHCND:USC00412096	CRESSON 3 NW TX US	320	32.53333	-97.61667	19950502	9999	9999	0	0	0	
GHCND:USC00412096	CRESSON 3 NW TX US	320	32.53333	-97.61667	19950503	9999	9999	178	0	0	
GHCND:USC00412096	CRESSON 3 NW TX US	320	32.53333	-97.61667	19950504	9999	9999	10	0	0	
GHCND:USC00412096	CRESSON 3 NW TX US	320	32.53333	-97.61667	19950505	9999	9999	0	0	0	
GHCND:USC00412096	CRESSON 3 NW TX US	320	32.53333	-97.61667	19950506	9999	9999	348	0	0	
GHCND:USC00412096	CRESSON 3 NW TX US	320	32.53333	-97.61667	19950507	9999	9999	0	0	0	
GHCND:USC00412096	CRESSON 3 NW TX US	320	32.53333	-97.61667	19950508	9999	9999	528	0	0	
GHCND:USC00412096	CRESSON 3 NW TX US	320	32.53333	-97.61667	19950509	9999	9999	0	0	0	
GHCND:USC00412096	CRESSON 3 NW TX US	320	32.53333	-97.61667	19950510	9999	9999	0	0	0	
GHCND:USC00412096	CRESSON 3 NW TX US	320	32.53333	-97.61667	19950511	9999	9999	0	0	0	
GHCND:USC00412096	CRESSON 3 NW TX US	320	32.53333	-97.61667	19950512	9999	9999	0	0	0	
GHCND:USC00412096	CRESSON 3 NW TX US	320	32.53333	-97.61667	19950513	9999	9999	0	0	0	
GHCND:USC00412096	CRESSON 3 NW TX US	320	32.53333	-97.61667	19950514	9999	9999	0	0	0	
GHCND:USC00412096	CRESSON 3 NW TX US	320	32.53333	-97.61667	19950515	9999	9999	0	0	0	
GHCND:USC00412096	CRESSON 3 NW TX US	320	32.53333	-97.61667	19950516	9999	9999	0	0	0	
GHCND:USC00412096	CRESSON 3 NW TX US	320	32.53333	-97.61667	19950517	9999	9999	0	0	0	
GHCND:USC00412096	CRESSON 3 NW TX US	320	32.53333	-97.61667	19950518	9999	9999	0	0	0	
GHCND:USC00412096	CRESSON 3 NW TX US	320	32.53333	-97.61667	19950519	9999	9999	0	0	0	
GHCND:USC00412096	CRESSON 3 NW TX US	320	32.53333	-97.61667	19950520	9999	9999	0	0	0	
GHCND:USC00412096	CRESSON 3 NW TX US	320	32.53333	-97.61667	19950521	9999	9999	0	0	0	
GHCND:USC00412096	CRESSON 3 NW TX US	320	32.53333	-97.61667	19950522	9999	9999	0	0	0	
GHCND:USC00412096	CRESSON 3 NW TX US	320	32.53333	-97.61667	19950523	9999	9999	0	0	0	
GHCND:USC00412096	CRESSON 3 NW TX US	320	32.53333	-97.61667	19950524	9999	9999	30	0	0	
GHCND:USC00412096	CRESSON 3 NW TX US	320	32.53333	-97.61667	19950525	9999	9999	36	0	0	
GHCND:USC00412096	CRESSON 3 NW TX US	320	32.53333	-97.61667	19950526	9999	9999	0	0	0	
GHCND:USC00412096	CRESSON 3 NW TX US	320	32.53333	-97.61667	19950527	9999	9999	66	0	0	
GHCND:USC00412096	CRESSON 3 NW TX US	320	32.53333	-97.61667	19950528	9999	9999	0	0	0	
GHCND:USC00412096	CRESSON 3 NW TX US	320	32.53333	-97.61667	19950529	9999	9999	3	0	0	
GHCND:USC00412096	CRESSON 3 NW TX US	320	32.53333	-97.61667	19950530	9999	9999	38	0	0	
GHCND:USC00412096	CRESSON 3 NW TX US	320	32.53333	-97.61667	19950531	9999	9999	0	0	0	
GHCND:USC00412096	CRESSON 3 NW TX US	320	32.53333	-97.61667	19950601	9999	9999	170	0	0	
GHCND:USC00412096	CRESSON 3 NW TX US	320	32.53333	-97.61667	19950602	9999	9999	0	0	0	
GHCND:USC00412096	CRESSON 3 NW TX US	320	32.53333	-97.61667	19950603	9999	9999	0	0	0	

STATION	STATION_NAME	ELEVATION	LATITUDE	LONGITUDE	DATE	DAPR	MDPR	PRCP	SNOW	SNWD	
GHCND:USC00412096	CRESSON 3 NW TX US	320	32.53333	-97.61667	19950604	9999	9999	0	0	0	
GHCND:USC00412096	CRESSON 3 NW TX US	320	32.53333	-97.61667	19950605	9999	9999	0	0	0	
GHCND:USC00412096	CRESSON 3 NW TX US	320	32.53333	-97.61667	19950606	9999	9999	33	0	0	
GHCND:USC00412096	CRESSON 3 NW TX US	320	32.53333	-97.61667	19950607	9999	9999	0	0	0	
GHCND:USC00412096	CRESSON 3 NW TX US	320	32.53333	-97.61667	19950608	9999	9999	0	0	0	
GHCND:USC00412096	CRESSON 3 NW TX US	320	32.53333	-97.61667	19950609	9999	9999	0	0	0	
GHCND:USC00412096	CRESSON 3 NW TX US	320	32.53333	-97.61667	19950610	9999	9999	0	0	0	
GHCND:USC00412096	CRESSON 3 NW TX US	320	32.53333	-97.61667	19950611	9999	9999	564	0	0	
GHCND:USC00412096	CRESSON 3 NW TX US	320	32.53333	-97.61667	19950612	9999	9999	0	0	0	
GHCND:USC00412096	CRESSON 3 NW TX US	320	32.53333	-97.61667	19950613	9999	9999	0	0	0	
GHCND:USC00412096	CRESSON 3 NW TX US	320	32.53333	-97.61667	19950614	9999	9999	0	0	0	
GHCND:USC00412096	CRESSON 3 NW TX US	320	32.53333	-97.61667	19950615	9999	9999	0	0	0	
GHCND:USC00412096	CRESSON 3 NW TX US	320	32.53333	-97.61667	19950616	9999	9999	0	0	0	
GHCND:USC00412096	CRESSON 3 NW TX US	320	32.53333	-97.61667	19950617	9999	9999	0	0	0	
GHCND:USC00412096	CRESSON 3 NW TX US	320	32.53333	-97.61667	19950618	9999	9999	0	0	0	
GHCND:USC00412096	CRESSON 3 NW TX US	320	32.53333	-97.61667	19950619	9999	9999	0	0	0	
GHCND:USC00412096	CRESSON 3 NW TX US	320	32.53333	-97.61667	19950620	9999	9999	0	0	0	
GHCND:USC00412096	CRESSON 3 NW TX US	320	32.53333	-97.61667	19950621	9999	9999	0	0	0	
GHCND:USC00412096	CRESSON 3 NW TX US	320	32.53333	-97.61667	19950622	9999	9999	0	0	0	
GHCND:USC00412096	CRESSON 3 NW TX US	320	32.53333	-97.61667	19950623	9999	9999	0	0	0	
GHCND:USC00412096	CRESSON 3 NW TX US	320	32.53333	-97.61667	19950624	9999	9999	0	0	0	
GHCND:USC00412096	CRESSON 3 NW TX US	320	32.53333	-97.61667	19950625	9999	9999	0	0	0	
GHCND:USC00412096	CRESSON 3 NW TX US	320	32.53333	-97.61667	19950626	9999	9999	0	0	0	
GHCND:USC00412096	CRESSON 3 NW TX US	320	32.53333	-97.61667	19950627	9999	9999	0	0	0	
GHCND:USC00412096	CRESSON 3 NW TX US	320	32.53333	-97.61667	19950628	9999	9999	13	0	0	
GHCND:USC00412096	CRESSON 3 NW TX US	320	32.53333	-97.61667	19950629	9999	9999	0	0	0	
GHCND:USC00412096	CRESSON 3 NW TX US	320	32.53333	-97.61667	19950630	9999	9999	3	0	0	
GHCND:USC00412096	CRESSON 3 NW TX US	320	32.53333	-97.61667	19950701	9999	9999	0	0	0	
GHCND:USC00412096	CRESSON 3 NW TX US	320	32.53333	-97.61667	19950702	9999	9999	0	0	0	
GHCND:USC00412096	CRESSON 3 NW TX US	320	32.53333	-97.61667	19950703	9999	9999	10	0	0	
GHCND:USC00412096	CRESSON 3 NW TX US	320	32.53333	-97.61667	19950704	9999	9999	0	0	0	
GHCND:USC00412096	CRESSON 3 NW TX US	320	32.53333	-97.61667	19950705	9999	9999	142	0	0	
GHCND:USC00412096	CRESSON 3 NW TX US	320	32.53333	-97.61667	19950706	9999	9999	61	0	0	
GHCND:USC00412096	CRESSON 3 NW TX US	320	32.53333	-97.61667	19950707	9999	9999	0	0	0	
GHCND:USC00412096	CRESSON 3 NW TX US	320	32.53333	-97.61667	19950708	9999	9999	0	0	0	
GHCND:USC00412096	CRESSON 3 NW TX US	320	32.53333	-97.61667	19950709	9999	9999	0	0	0	
GHCND:USC00412096	CRESSON 3 NW TX US	320	32.53333	-97.61667	19950710	9999	9999	0	0	0	
GHCND:USC00412096	CRESSON 3 NW TX US	320	32.53333	-97.61667	19950711	9999	9999	0	0	0	
GHCND:USC00412096	CRESSON 3 NW TX US	320	32.53333	-97.61667	19950712	9999	9999	0	0	0	
GHCND:USC00412096	CRESSON 3 NW TX US	320	32.53333	-97.61667	19950713	9999	9999	0	0	0	
GHCND:USC00412096	CRESSON 3 NW TX US	320	32.53333	-97.61667	19950714	9999	9999	0	0	0	



STATION	STATION_NAME	ELEVATION	LATITUDE	LONGITUDE	DATE	DAPR	MDPR	PRCP	SNOW	SNWD	
GHCND:USC00412096	CRESSON 3 NW TX US	320	32.53333	-97.61667	19950715	9999	9999	0	0	0	
GHCND:USC00412096	CRESSON 3 NW TX US	320	32.53333	-97.61667	19950716	9999	9999	3	0	0	
GHCND:USC00412096	CRESSON 3 NW TX US	320	32.53333	-97.61667	19950717	9999	9999	0	0	0	
GHCND:USC00412096	CRESSON 3 NW TX US	320	32.53333	-97.61667	19950718	9999	9999	0	0	0	
GHCND:USC00412096	CRESSON 3 NW TX US	320	32.53333	-97.61667	19950719	9999	9999	8	0	0	
GHCND:USC00412096	CRESSON 3 NW TX US	320	32.53333	-97.61667	19950720	9999	9999	0	0	0	
GHCND:USC00412096	CRESSON 3 NW TX US	320	32.53333	-97.61667	19950721	9999	9999	0	0	0	
GHCND:USC00412096	CRESSON 3 NW TX US	320	32.53333	-97.61667	19950722	9999	9999	0	0	0	
GHCND:USC00412096	CRESSON 3 NW TX US	320	32.53333	-97.61667	19950723	9999	9999	0	0	0	
GHCND:USC00412096	CRESSON 3 NW TX US	320	32.53333	-97.61667	19950724	9999	9999	150	0	0	
GHCND:USC00412096	CRESSON 3 NW TX US	320	32.53333	-97.61667	19950725	9999	9999	5	0	0	
GHCND:USC00412096	CRESSON 3 NW TX US	320	32.53333	-97.61667	19950726	9999	9999	0	0	0	
GHCND:USC00412096	CRESSON 3 NW TX US	320	32.53333	-97.61667	19950727	9999	9999	0	0	0	
GHCND:USC00412096	CRESSON 3 NW TX US	320	32.53333	-97.61667	19950728	9999	9999	0	0	0	
GHCND:USC00412096	CRESSON 3 NW TX US	320	32.53333	-97.61667	19950729	9999	9999	0	0	0	
GHCND:USC00412096	CRESSON 3 NW TX US	320	32.53333	-97.61667	19950730	9999	9999	0	0	0	
GHCND:USC00412096	CRESSON 3 NW TX US	320	32.53333	-97.61667	19950731	9999	9999	137	0	0	
GHCND:USC00412096	CRESSON 3 NW TX US	320	32.53333	-97.61667	19950801	9999	9999	772	0	0	
GHCND:USC00412096	CRESSON 3 NW TX US	320	32.53333	-97.61667	19950802	9999	9999	889	0	0	
GHCND:USC00412096	CRESSON 3 NW TX US	320	32.53333	-97.61667	19950803	9999	9999	173	0	0	
GHCND:USC00412096	CRESSON 3 NW TX US	320	32.53333	-97.61667	19950804	9999	9999	5	0	0	
GHCND:USC00412096	CRESSON 3 NW TX US	320	32.53333	-97.61667	19950805	9999	9999	0	0	0	
GHCND:USC00412096	CRESSON 3 NW TX US	320	32.53333	-97.61667	19950806	9999	9999	0	0	0	
GHCND:USC00412096	CRESSON 3 NW TX US	320	32.53333	-97.61667	19950807	9999	9999	0	0	0	
GHCND:USC00412096	CRESSON 3 NW TX US	320	32.53333	-97.61667	19950808	9999	9999	0	0	0	
GHCND:USC00412096	CRESSON 3 NW TX US	320	32.53333	-97.61667	19950809	9999	9999	0	0	0	
GHCND:USC00412096	CRESSON 3 NW TX US	320	32.53333	-97.61667	19950810	9999	9999	0	0	0	
GHCND:USC00412096	CRESSON 3 NW TX US	320	32.53333	-97.61667	19950811	9999	9999	0	0	0	
GHCND:USC00412096	CRESSON 3 NW TX US	320	32.53333	-97.61667	19950812	9999	9999	0	0	0	
GHCND:USC00412096	CRESSON 3 NW TX US	320	32.53333	-97.61667	19950813	9999	9999	0	0	0	
GHCND:USC00412096	CRESSON 3 NW TX US	320	32.53333	-97.61667	19950814	9999	9999	0	0	0	
GHCND:USC00412096	CRESSON 3 NW TX US	320	32.53333	-97.61667	19950815	9999	9999	0	0	0	
GHCND:USC00412096	CRESSON 3 NW TX US	320	32.53333	-97.61667	19950816	9999	9999	0	0	0	
GHCND:USC00412096	CRESSON 3 NW TX US	320	32.53333	-97.61667	19950817	9999	9999	0	0	0	
GHCND:USC00412096	CRESSON 3 NW TX US	320	32.53333	-97.61667	19950818	9999	9999	0	0	0	
GHCND:USC00412096	CRESSON 3 NW TX US	320	32.53333	-97.61667	19950819	9999	9999	0	0	0	
GHCND:USC00412096	CRESSON 3 NW TX US	320	32.53333	-97.61667	19950820	9999	9999	0	0	0	
GHCND:USC00412096	CRESSON 3 NW TX US	320	32.53333	-97.61667	19950821	9999	9999	43	0	0	
GHCND:USC00412096	CRESSON 3 NW TX US	320	32.53333	-97.61667	19950822	9999	9999	0	0	0	
GHCND:USC00412096	CRESSON 3 NW TX US	320	32.53333	-97.61667	19950822	9999	9999	0	0	0	
GHCND:USC00412096	CRESSON 3 NW TX US	320	32.53333	-97.61667	19950823	9999	9999	0	0	0	
GHCND:USC00412096	CRESSON 3 NW TX US	320	32.53333	-97.61667	19950824	9999	9999	0	0	0	

STATION	STATION_NAME	ELEVATION	LATITUDE	LONGITUDE	DATE	DAPR	MDPR	PRCP	SNOW	SNWD	
GHCND:USC00412096	CRESSON 3 NW TX US	320	32.53333	-97.61667	19950825	9999	9999	0	0	0	
GHCND:USC00412096	CRESSON 3 NW TX US	320	32.53333	-97.61667	19950826	9999	9999	0	0	0	
GHCND:USC00412096	CRESSON 3 NW TX US	320	32.53333	-97.61667	19950827	9999	9999	0	0	0	
GHCND:USC00412096	CRESSON 3 NW TX US	320	32.53333	-97.61667	19950828	9999	9999	0	0	0	
GHCND:USC00412096	CRESSON 3 NW TX US	320	32.53333	-97.61667	19950829	9999	9999	0	0	0	
GHCND:USC00412096	CRESSON 3 NW TX US	320	32.53333	-97.61667	19950830	9999	9999	84	0	0	
GHCND:USC00412096	CRESSON 3 NW TX US	320	32.53333	-97.61667	19950831	9999	9999	0	0	0	
GHCND:USC00412096	CRESSON 3 NW TX US	320	32.53333	-97.61667	19950901	9999	9999	0	0	0	
GHCND:USC00412096	CRESSON 3 NW TX US	320	32.53333	-97.61667	19950902	9999	9999	0	0	0	
GHCND:USC00412096	CRESSON 3 NW TX US	320	32.53333	-97.61667	19950903	9999	9999	0	0	0	
GHCND:USC00412096	CRESSON 3 NW TX US	320	32.53333	-97.61667	19950904	9999	9999	0	0	0	
GHCND:USC00412096	CRESSON 3 NW TX US	320	32.53333	-97.61667	19950905	9999	9999	0	0	0	
GHCND:USC00412096	CRESSON 3 NW TX US	320	32.53333	-97.61667	19950906	9999	9999	8	0	0	
GHCND:USC00412096	CRESSON 3 NW TX US	320	32.53333	-97.61667	19950907	9999	9999	0	0	0	
GHCND:USC00412096	CRESSON 3 NW TX US	320	32.53333	-97.61667	19950908	9999	9999	0	0	0	
GHCND:USC00412096	CRESSON 3 NW TX US	320	32.53333	-97.61667	19950909	9999	9999	0	0	0	
GHCND:USC00412096	CRESSON 3 NW TX US	320	32.53333	-97.61667	19950910	9999	9999	0	0	0	
GHCND:USC00412096	CRESSON 3 NW TX US	320	32.53333	-97.61667	19950911	9999	9999	0	0	0	
GHCND:USC00412096	CRESSON 3 NW TX US	320	32.53333	-97.61667	19950912	9999	9999	0	0	0	
GHCND:USC00412096	CRESSON 3 NW TX US	320	32.53333	-97.61667	19950913	9999	9999	462	0	0	
GHCND:USC00412096	CRESSON 3 NW TX US	320	32.53333	-97.61667	19950914	9999	9999	5	0	0	
GHCND:USC00412096	CRESSON 3 NW TX US	320	32.53333	-97.61667	19950915	9999	9999	0	0	0	
GHCND:USC00412096	CRESSON 3 NW TX US	320	32.53333	-97.61667	19950916	9999	9999	0	0	0	
GHCND:USC00412096	CRESSON 3 NW TX US	320	32.53333	-97.61667	19950917	9999	9999	0	0	0	
GHCND:USC00412096	CRESSON 3 NW TX US	320	32.53333	-97.61667	19950918	9999	9999	193	0	0	
GHCND:USC00412096	CRESSON 3 NW TX US	320	32.53333	-97.61667	19950919	9999	9999	191	0	0	
GHCND:USC00412096	CRESSON 3 NW TX US	320	32.53333	-97.61667	19950920	9999	9999	36	0	0	
GHCND:USC00412096	CRESSON 3 NW TX US	320	32.53333	-97.61667	19950921	9999	9999	0	0	0	
GHCND:USC00412096	CRESSON 3 NW TX US	320	32.53333	-97.61667	19950922	9999	9999	30	0	0	
GHCND:USC00412096	CRESSON 3 NW TX US	320	32.53333	-97.61667	19950923	9999	9999	0	0	0	
GHCND:USC00412096	CRESSON 3 NW TX US	320	32.53333	-97.61667	19950924	9999	9999	0	0	0	
GHCND:USC00412096	CRESSON 3 NW TX US	320	32.53333	-97.61667	19950925	9999	9999	0	0	0	
GHCND:USC00412096	CRESSON 3 NW TX US	320	32.53333	-97.61667	19950926	9999	9999	0	0	0	
GHCND:USC00412096	CRESSON 3 NW TX US	320	32.53333	-97.61667	19950927	9999	9999	0	0	0	
GHCND:USC00412096	CRESSON 3 NW TX US	320	32.53333	-97.61667	19950928	9999	9999	0	0	0	
GHCND:USC00412096	CRESSON 3 NW TX US	320	32.53333	-97.61667	19950929	9999	9999	0	0	0	
GHCND:USC00412096	CRESSON 3 NW TX US	320	32.53333	-97.61667	19950930	9999	9999	0	0	0	
GHCND:USC00412096	CRESSON 3 NW TX US	320	32.53333	-97.61667	19951001	9999	9999	0	0	0	
GHCND:USC00412096	CRESSON 3 NW TX US	320	32.53333	-97.61667	19951002	9999	9999	0	0	0	
GHCND:USC00412096	CRESSON 3 NW TX US	320	32.53333	-97.61667	19951003	9999	9999	183	0	0	
GHCND:USC00412096	CRESSON 3 NW TX US	320	32.53333	-97.61667	19951004	9999	9999	0	0	0	



STATION	STATION_NAME	ELEVATION	LATITUDE	LONGITUDE	DATE	DAPR	MDPR	PRCP	SNOW	SNWD	
GHCND:USC00412096	CRESSON 3 NW TX US	320	32.53333	-97.61667	19951115	9999	9999	0	0	0	
GHCND:USC00412096	CRESSON 3 NW TX US	320	32.53333	-97.61667	19951116	9999	9999	0	0	0	
GHCND:USC00412096	CRESSON 3 NW TX US	320	32.53333	-97.61667	19951117	9999	9999	0	0	0	
GHCND:USC00412096	CRESSON 3 NW TX US	320	32.53333	-97.61667	19951118	9999	9999	3	0	0	
GHCND:USC00412096	CRESSON 3 NW TX US	320	32.53333	-97.61667	19951119	9999	9999	0	0	0	
GHCND:USC00412096	CRESSON 3 NW TX US	320	32.53333	-97.61667	19951120	9999	9999	0	0	0	
GHCND:USC00412096	CRESSON 3 NW TX US	320	32.53333	-97.61667	19951121	9999	9999	23	0	0	
GHCND:USC00412096	CRESSON 3 NW TX US	320	32.53333	-97.61667	19951122	9999	9999	0	0	0	
GHCND:USC00412096	CRESSON 3 NW TX US	320	32.53333	-97.61667	19951123	9999	9999	0	0	0	
GHCND:USC00412096	CRESSON 3 NW TX US	320	32.53333	-97.61667	19951124	9999	9999	0	0	0	
GHCND:USC00412096	CRESSON 3 NW TX US	320	32.53333	-97.61667	19951125	9999	9999	0	0	0	
GHCND:USC00412096	CRESSON 3 NW TX US	320	32.53333	-97.61667	19951126	9999	9999	0	0	0	
GHCND:USC00412096	CRESSON 3 NW TX US	320	32.53333	-97.61667	19951127	9999	9999	0	0	0	
GHCND:USC00412096	CRESSON 3 NW TX US	320	32.53333	-97.61667	19951128	9999	9999	0	0	0	
GHCND:USC00412096	CRESSON 3 NW TX US	320	32.53333	-97.61667	19951129	9999	9999	13	9999	9999	
GHCND:USC00412096	CRESSON 3 NW TX US	320	32.53333	-97.61667	19951130	9999	9999	0	0	9999	
GHCND:USC00412096	CRESSON 3 NW TX US	320	32.53333	-97.61667	19951201	9999	9999	0	0	0	
GHCND:USC00412096	CRESSON 3 NW TX US	320	32.53333	-97.61667	19951202	9999	9999	0	0	0	
GHCND:USC00412096	CRESSON 3 NW TX US	320	32.53333	-97.61667	19951203	9999	9999	0	0	0	
GHCND:USC00412096	CRESSON 3 NW TX US	320	32.53333	-97.61667	19951204	9999	9999	0	0	0	
GHCND:USC00412096	CRESSON 3 NW TX US	320	32.53333	-97.61667	19951205	9999	9999	0	0	0	
GHCND:USC00412096	CRESSON 3 NW TX US	320	32.53333	-97.61667	19951206	9999	9999	0	0	0	
GHCND:USC00412096	CRESSON 3 NW TX US	320	32.53333	-97.61667	19951207	9999	9999	0	0	0	
GHCND:USC00412096	CRESSON 3 NW TX US	320	32.53333	-97.61667	19951208	9999	9999	25	0	0	
GHCND:USC00412096	CRESSON 3 NW TX US	320	32.53333	-97.61667	19951209	9999	9999	0	0	0	
GHCND:USC00412096	CRESSON 3 NW TX US	320	32.53333	-97.61667	19951210	9999	9999	0	0	0	
GHCND:USC00412096	CRESSON 3 NW TX US	320	32.53333	-97.61667	19951211	9999	9999	0	0	0	
GHCND:USC00412096	CRESSON 3 NW TX US	320	32.53333	-97.61667	19951212	9999	9999	0	0	0	
GHCND:USC00412096	CRESSON 3 NW TX US	320	32.53333	-97.61667	19951213	9999	9999	0	0	0	
GHCND:USC00412096	CRESSON 3 NW TX US	320	32.53333	-97.61667	19951214	9999	9999	0	0	0	
GHCND:USC00412096	CRESSON 3 NW TX US	320	32.53333	-97.61667	19951215	9999	9999	0	0	0	
GHCND:USC00412096	CRESSON 3 NW TX US	320	32.53333	-97.61667	19951216	9999	9999	3	0	0	
GHCND:USC00412096	CRESSON 3 NW TX US	320	32.53333	-97.61667	19951217	9999	9999	18	0	0	
GHCND:USC00412096	CRESSON 3 NW TX US	320	32.53333	-97.61667	19951218	9999	9999	203	0	0	
GHCND:USC00412096	CRESSON 3 NW TX US	320	32.53333	-97.61667	19951219	9999	9999	5	0	0	
GHCND:USC00412096	CRESSON 3 NW TX US	320	32.53333	-97.61667	19951220	9999	9999	0	0	0	
GHCND:USC00412096	CRESSON 3 NW TX US	320	32.53333	-97.61667	19951221	9999	9999	0	0	0	
GHCND:USC00412096	CRESSON 3 NW TX US	320	32.53333	-97.61667	19951222	9999	9999	0	0	0	
GHCND:USC00412096	CRESSON 3 NW TX US	320	32.53333	-97.61667	19951223	9999	9999	0	0	0	
GHCND:USC00412096	CRESSON 3 NW TX US	320	32.53333	-97.61667	19951224	9999	9999	0	0	0	
GHCND:USC00412096	CRESSON 3 NW TX US	320	32.53333	-97.61667	19951225	9999	9999	0	0	0	





STATION	STATION_NAME	ELEVATION	LATITUDE	LONGITUDE	DATE	DAPR	MDPR	PRCP	SNOW	SNWD	
GHCND:USC00412096	CRESSON 3 NW TX US	320	32.53333	-97.61667	19960317	9999	9999	0	0	0	
GHCND:USC00412096	CRESSON 3 NW TX US	320	32.53333	-97.61667	19960318	9999	9999	23	0	0	
GHCND:USC00412096	CRESSON 3 NW TX US	320	32.53333	-97.61667	19960319	9999	9999	0	0	0	
GHCND:USC00412096	CRESSON 3 NW TX US	320	32.53333	-97.61667	19960320	9999	9999	0	0	0	
GHCND:USC00412096	CRESSON 3 NW TX US	320	32.53333	-97.61667	19960321	9999	9999	0	0	0	
GHCND:USC00412096	CRESSON 3 NW TX US	320	32.53333	-97.61667	19960322	9999	9999	0	0	0	
GHCND:USC00412096	CRESSON 3 NW TX US	320	32.53333	-97.61667	19960323	9999	9999	0	0	0	
GHCND:USC00412096	CRESSON 3 NW TX US	320	32.53333	-97.61667	19960324	9999	9999	0	0	0	
GHCND:USC00412096	CRESSON 3 NW TX US	320	32.53333	-97.61667	19960325	9999	9999	0	0	0	
GHCND:USC00412096	CRESSON 3 NW TX US	320	32.53333	-97.61667	19960326	9999	9999	3	9999	0	
GHCND:USC00412096	CRESSON 3 NW TX US	320	32.53333	-97.61667	19960327	9999	9999	71	9999	0	
GHCND:USC00412096	CRESSON 3 NW TX US	320	32.53333	-97.61667	19960328	9999	9999	224	0	0	
GHCND:USC00412096	CRESSON 3 NW TX US	320	32.53333	-97.61667	19960329	9999	9999	0	0	0	
GHCND:USC00412096	CRESSON 3 NW TX US	320	32.53333	-97.61667	19960330	9999	9999	0	0	0	
GHCND:USC00412096	CRESSON 3 NW TX US	320	32.53333	-97.61667	19960331	9999	9999	0	0	0	
GHCND:USC00412096	CRESSON 3 NW TX US	320	32.53333	-97.61667	19960401	9999	9999	0	0	0	
GHCND:USC00412096	CRESSON 3 NW TX US	320	32.53333	-97.61667	19960402	9999	9999	0	0	0	
GHCND:USC00412096	CRESSON 3 NW TX US	320	32.53333	-97.61667	19960403	9999	9999	0	0	0	
GHCND:USC00412096	CRESSON 3 NW TX US	320	32.53333	-97.61667	19960404	9999	9999	0	0	0	
GHCND:USC00412096	CRESSON 3 NW TX US	320	32.53333	-97.61667	19960405	9999	9999	282	9999	0	
GHCND:USC00412096	CRESSON 3 NW TX US	320	32.53333	-97.61667	19960406	9999	9999	229	9999	0	
GHCND:USC00412096	CRESSON 3 NW TX US	320	32.53333	-97.61667	19960407	9999	9999	0	0	0	
GHCND:USC00412096	CRESSON 3 NW TX US	320	32.53333	-97.61667	19960408	9999	9999	0	0	0	
GHCND:USC00412096	CRESSON 3 NW TX US	320	32.53333	-97.61667	19960409	9999	9999	0	0	0	
GHCND:USC00412096	CRESSON 3 NW TX US	320	32.53333	-97.61667	19960410	9999	9999	0	0	0	
GHCND:USC00412096	CRESSON 3 NW TX US	320	32.53333	-97.61667	19960411	9999	9999	0	0	0	
GHCND:USC00412096	CRESSON 3 NW TX US	320	32.53333	-97.61667	19960412	9999	9999	0	0	0	
GHCND:USC00412096	CRESSON 3 NW TX US	320	32.53333	-97.61667	19960413	9999	9999	58	0	0	
GHCND:USC00412096	CRESSON 3 NW TX US	320	32.53333	-97.61667	19960414	9999	9999	0	0	0	
GHCND:USC00412096	CRESSON 3 NW TX US	320	32.53333	-97.61667	19960415	9999	9999	0	0	0	
GHCND:USC00412096	CRESSON 3 NW TX US	320	32.53333	-97.61667	19960416	9999	9999	0	0	0	
GHCND:USC00412096	CRESSON 3 NW TX US	320	32.53333	-97.61667	19960417	9999	9999	0	0	0	
GHCND:USC00412096	CRESSON 3 NW TX US	320	32.53333	-97.61667	19960418	9999	9999	0	0	0	
GHCND:USC00412096	CRESSON 3 NW TX US	320	32.53333	-97.61667	19960419	9999	9999	0	0	0	
GHCND:USC00412096	CRESSON 3 NW TX US	320	32.53333	-97.61667	19960420	9999	9999	0	0	0	
GHCND:USC00412096	CRESSON 3 NW TX US	320	32.53333	-97.61667	19960421	9999	9999	0	0	0	
GHCND:USC00412096	CRESSON 3 NW TX US	320	32.53333	-97.61667	19960422	9999	9999	0	0	0	
GHCND:USC00412096	CRESSON 3 NW TX US	320	32.53333	-97.61667	19960423	9999	9999	211	0	0	
GHCND:USC00412096	CRESSON 3 NW TX US	320	32.53333	-97.61667	19960424	9999	9999	0	0	0	
GHCND:USC00412096	CRESSON 3 NW TX US	320	32.53333	-97.61667	19960425	9999	9999	0	0	0	
GHCND:USC00412096	CRESSON 3 NW TX US	320	32.53333	-97.61667	19960426	9999	9999	0	0	0	





STATION	STATION_NAME	ELEVATION	LATITUDE	LONGITUDE	DATE	DAPR	MDPR	PRCP	SNOW	SNWD
GHCND:USC00412096	CRESSON 3 NW TX US	320	32.53333	-97.61667	19960607	9999	9999	61	0	0
GHCND:USC00412096	CRESSON 3 NW TX US	320	32.53333	-97.61667	19960608	9999	9999	0	0	0
GHCND:USC00412096	CRESSON 3 NW TX US	320	32.53333	-97.61667	19960609	9999	9999	0	0	0
GHCND:USC00412096	CRESSON 3 NW TX US	320	32.53333	-97.61667	19960610	9999	9999	66	0	0
GHCND:USC00412096	CRESSON 3 NW TX US	320	32.53333	-97.61667	19960611	9999	9999	66	0	0
GHCND:USC00412096	CRESSON 3 NW TX US	320	32.53333	-97.61667	19960612	9999	9999	0	0	0
GHCND:USC00412096	CRESSON 3 NW TX US	320	32.53333	-97.61667	19960613	9999	9999	56	0	0
GHCND:USC00412096	CRESSON 3 NW TX US	320	32.53333	-97.61667	19960614	9999	9999	0	0	0
GHCND:USC00412096	CRESSON 3 NW TX US	320	32.53333	-97.61667	19960615	9999	9999	5	0	0
GHCND:USC00412096	CRESSON 3 NW TX US	320	32.53333	-97.61667	19960616	9999	9999	0	0	0
GHCND:USC00412096	CRESSON 3 NW TX US	320	32.53333	-97.61667	19960617	9999	9999	0	0	0
GHCND:USC00412096	CRESSON 3 NW TX US	320	32.53333	-97.61667	19960618	9999	9999	0	0	0
GHCND:USC00412096	CRESSON 3 NW TX US	320	32.53333	-97.61667	19960619	9999	9999	0	0	0
GHCND:USC00412096	CRESSON 3 NW TX US	320	32.53333	-97.61667	19960620	9999	9999	0	0	0
GHCND:USC00412096	CRESSON 3 NW TX US	320	32.53333	-97.61667	19960621	9999	9999	0	0	0
GHCND:USC00412096	CRESSON 3 NW TX US	320	32.53333	-97.61667	19960622	9999	9999	0	0	0
GHCND:USC00412096	CRESSON 3 NW TX US	320	32.53333	-97.61667	19960623	9999	9999	0	0	0
GHCND:USC00412096	CRESSON 3 NW TX US	320	32.53333	-97.61667	19960624	9999	9999	0	0	0
GHCND:USC00412096	CRESSON 3 NW TX US	320	32.53333	-97.61667	19960625	9999	9999	0	0	0
GHCND:USC00412096	CRESSON 3 NW TX US	320	32.53333	-97.61667	19960626	9999	9999	74	0	0
GHCND:USC00412096	CRESSON 3 NW TX US	320	32.53333	-97.61667	19960627	9999	9999	0	0	0
GHCND:USC00412096	CRESSON 3 NW TX US	320	32.53333	-97.61667	19960628	9999	9999	0	0	0
GHCND:USC00412096	CRESSON 3 NW TX US	320	32.53333	-97.61667	19960629	9999	9999	0	0	0
GHCND:USC00412096	CRESSON 3 NW TX US	320	32.53333	-97.61667	19960630	9999	9999	0	0	0
GHCND:USC00412096	CRESSON 3 NW TX US	320	32.53333	-97.61667	19960701	9999	9999	0	0	0
GHCND:USC00412096	CRESSON 3 NW TX US	320	32.53333	-97.61667	19960702	9999	9999	0	0	0
GHCND:USC00412096	CRESSON 3 NW TX US	320	32.53333	-97.61667	19960703	9999	9999	0	0	0
GHCND:USC00412096	CRESSON 3 NW TX US	320	32.53333	-97.61667	19960704	9999	9999	0	0	0
GHCND:USC00412096	CRESSON 3 NW TX US	320	32.53333	-97.61667	19960705	9999	9999	0	0	0
GHCND:USC00412096	CRESSON 3 NW TX US	320	32.53333	-97.61667	19960706	9999	9999	0	0	0
GHCND:USC00412096	CRESSON 3 NW TX US	320	32.53333	-97.61667	19960707	9999	9999	0	0	0
GHCND:USC00412096	CRESSON 3 NW TX US	320	32.53333	-97.61667	19960708	9999	9999	0	0	0
GHCND:USC00412096	CRESSON 3 NW TX US	320	32.53333	-97.61667	19960709	9999	9999	0	0	0
GHCND:USC00412096	CRESSON 3 NW TX US	320	32.53333	-97.61667	19960710	9999	9999	0	0	0
GHCND:USC00412096	CRESSON 3 NW TX US	320	32.53333	-97.61667	19960711	9999	9999	478	0	0
GHCND:USC00412096	CRESSON 3 NW TX US	320	32.53333	-97.61667	19960712	9999	9999	79	0	0
GHCND:USC00412096	CRESSON 3 NW TX US	320	32.53333	-97.61667	19960713	9999	9999	38	0	0
GHCND:USC00412096	CRESSON 3 NW TX US	320	32.53333	-97.61667	19960714	9999	9999	33	0	0
GHCND:USC00412096	CRESSON 3 NW TX US	320	32.53333	-97.61667	19960715	9999	9999	127	0	0
GHCND:USC00412096	CRESSON 3 NW TX US	320	32.53333	-97.61667	19960716	9999	9999	61	0	0
GHCND:USC00412096	CRESSON 3 NW TX US	320	32.53333	-97.61667	19960717	9999	9999	0	0	0

STATION	STATION_NAME	ELEVATION	LATITUDE	LONGITUDE	DATE	DAPR	MDPR	PRCP	SNOW	SNWD	
GHCND:USC00412096	CRESSON 3 NW TX US	320	32.53333	-97.61667	19960718	9999	9999	0	0	0	
GHCND:USC00412096	CRESSON 3 NW TX US	320	32.53333	-97.61667	19960719	9999	9999	0	0	0	
GHCND:USC00412096	CRESSON 3 NW TX US	320	32.53333	-97.61667	19960720	9999	9999	0	0	0	
GHCND:USC00412096	CRESSON 3 NW TX US	320	32.53333	-97.61667	19960721	9999	9999	0	0	0	
GHCND:USC00412096	CRESSON 3 NW TX US	320	32.53333	-97.61667	19960722	9999	9999	0	0	0	
GHCND:USC00412096	CRESSON 3 NW TX US	320	32.53333	-97.61667	19960723	9999	9999	0	0	0	
GHCND:USC00412096	CRESSON 3 NW TX US	320	32.53333	-97.61667	19960724	9999	9999	20	0	0	
GHCND:USC00412096	CRESSON 3 NW TX US	320	32.53333	-97.61667	19960725	9999	9999	0	0	0	
GHCND:USC00412096	CRESSON 3 NW TX US	320	32.53333	-97.61667	19960726	9999	9999	0	0	0	
GHCND:USC00412096	CRESSON 3 NW TX US	320	32.53333	-97.61667	19960727	9999	9999	297	0	0	
GHCND:USC00412096	CRESSON 3 NW TX US	320	32.53333	-97.61667	19960728	9999	9999	13	0	0	
GHCND:USC00412096	CRESSON 3 NW TX US	320	32.53333	-97.61667	19960729	9999	9999	0	0	0	
GHCND:USC00412096	CRESSON 3 NW TX US	320	32.53333	-97.61667	19960730	9999	9999	0	0	0	
GHCND:USC00412096	CRESSON 3 NW TX US	320	32.53333	-97.61667	19960731	9999	9999	38	0	0	
GHCND:USC00412096	CRESSON 3 NW TX US	320	32.53333	-97.61667	19960801	9999	9999	0	0	0	
GHCND:USC00412096	CRESSON 3 NW TX US	320	32.53333	-97.61667	19960802	9999	9999	0	0	0	
GHCND:USC00412096	CRESSON 3 NW TX US	320	32.53333	-97.61667	19960803	9999	9999	160	0	0	
GHCND:USC00412096	CRESSON 3 NW TX US	320	32.53333	-97.61667	19960804	9999	9999	0	0	0	
GHCND:USC00412096	CRESSON 3 NW TX US	320	32.53333	-97.61667	19960805	9999	9999	0	0	0	
GHCND:USC00412096	CRESSON 3 NW TX US	320	32.53333	-97.61667	19960806	9999	9999	0	0	0	
GHCND:USC00412096	CRESSON 3 NW TX US	320	32.53333	-97.61667	19960807	9999	9999	0	0	0	
GHCND:USC00412096	CRESSON 3 NW TX US	320	32.53333	-97.61667	19960808	9999	9999	0	0	0	
GHCND:USC00412096	CRESSON 3 NW TX US	320	32.53333	-97.61667	19960809	9999	9999	28	0	0	
GHCND:USC00412096	CRESSON 3 NW TX US	320	32.53333	-97.61667	19960810	9999	9999	0	0	0	
GHCND:USC00412096	CRESSON 3 NW TX US	320	32.53333	-97.61667	19960811	9999	9999	183	0	0	
GHCND:USC00412096	CRESSON 3 NW TX US	320	32.53333	-97.61667	19960812	9999	9999	0	0	0	
GHCND:USC00412096	CRESSON 3 NW TX US	320	32.53333	-97.61667	19960813	9999	9999	0	0	0	
GHCND:USC00412096	CRESSON 3 NW TX US	320	32.53333	-97.61667	19960814	9999	9999	0	0	0	
GHCND:USC00412096	CRESSON 3 NW TX US	320	32.53333	-97.61667	19960815	9999	9999	0	0	0	
GHCND:USC00412096	CRESSON 3 NW TX US	320	32.53333	-97.61667	19960816	9999	9999	0	0	0	
GHCND:USC00412096	CRESSON 3 NW TX US	320	32.53333	-97.61667	19960817	9999	9999	0	0	0	
GHCND:USC00412096	CRESSON 3 NW TX US	320	32.53333	-97.61667	19960818	9999	9999	0	0	0	
GHCND:USC00412096	CRESSON 3 NW TX US	320	32.53333	-97.61667	19960819	9999	9999	0	0	0	
GHCND:USC00412096	CRESSON 3 NW TX US	320	32.53333	-97.61667	19960820	9999	9999	8	0	0	
GHCND:USC00412096	CRESSON 3 NW TX US	320	32.53333	-97.61667	19960821	9999	9999	0	0	0	
GHCND:USC00412096	CRESSON 3 NW TX US	320	32.53333	-97.61667	19960822	9999	9999	0	0	0	
GHCND:USC00412096	CRESSON 3 NW TX US	320	32.53333	-97.61667	19960823	9999	9999	23	0	0	
GHCND:USC00412096	CRESSON 3 NW TX US	320	32.53333	-97.61667	19960824	9999	9999	175	0	0	
GHCND:USC00412096	CRESSON 3 NW TX US	320	32.53333	-97.61667	19960825	9999	9999	3	0	0	
GHCND:USC00412096	CRESSON 3 NW TX US	320	32.53333	-97.61667	19960826	9999	9999	0	0	0	
GHCND:USC00412096	CRESSON 3 NW TX US	320	32.53333	-97.61667	19960827	9999	9999	0	0	0	

STATION	STATION_NAME	ELEVATION	LATITUDE	LONGITUDE	DATE	DAPR	MDPR	PRCP	SNOW	SNWD
GHCND:USC00412096	CRESSON 3 NW TX US	320	32.53333	-97.61667	19960828	9999	9999	257	0	0
GHCND:USC00412096	CRESSON 3 NW TX US	320	32.53333	-97.61667	19960829	9999	9999	678	0	0
GHCND:USC00412096	CRESSON 3 NW TX US	320	32.53333	-97.61667	19960830	9999	9999	168	0	0
GHCND:USC00412096	CRESSON 3 NW TX US	320	32.53333	-97.61667	19960831	9999	9999	3	0	0
GHCND:USC00412096	CRESSON 3 NW TX US	320	32.53333	-97.61667	19960901	9999	9999	66	0	0
GHCND:USC00412096	CRESSON 3 NW TX US	320	32.53333	-97.61667	19960902	9999	9999	33	0	0
GHCND:USC00412096	CRESSON 3 NW TX US	320	32.53333	-97.61667	19960903	9999	9999	0	0	0
GHCND:USC00412096	CRESSON 3 NW TX US	320	32.53333	-97.61667	19960904	9999	9999	13	0	0
GHCND:USC00412096	CRESSON 3 NW TX US	320	32.53333	-97.61667	19960905	9999	9999	0	0	0
GHCND:USC00412096	CRESSON 3 NW TX US	320	32.53333	-97.61667	19960906	9999	9999	0	0	0
GHCND:USC00412096	CRESSON 3 NW TX US	320	32.53333	-97.61667	19960907	9999	9999	0	0	0
GHCND:USC00412096	CRESSON 3 NW TX US	320	32.53333	-97.61667	19960908	9999	9999	0	0	0
GHCND:USC00412096	CRESSON 3 NW TX US	320	32.53333	-97.61667	19960909	9999	9999	30	0	0
GHCND:USC00412096	CRESSON 3 NW TX US	320	32.53333	-97.61667	19960910	9999	9999	0	0	0
GHCND:USC00412096	CRESSON 3 NW TX US	320	32.53333	-97.61667	19960911	9999	9999	0	0	0
GHCND:USC00412096	CRESSON 3 NW TX US	320	32.53333	-97.61667	19960912	9999	9999	0	0	0
GHCND:USC00412096	CRESSON 3 NW TX US	320	32.53333	-97.61667	19960913	9999	9999	0	0	0
GHCND:USC00412096	CRESSON 3 NW TX US	320	32.53333	-97.61667	19960914	9999	9999	0	0	0
GHCND:USC00412096	CRESSON 3 NW TX US	320	32.53333	-97.61667	19960915	9999	9999	76	0	0
GHCND:USC00412096	CRESSON 3 NW TX US	320	32.53333	-97.61667	19960916	9999	9999	5	0	0
GHCND:USC00412096	CRESSON 3 NW TX US	320	32.53333	-97.61667	19960917	9999	9999	0	0	0
GHCND:USC00412096	CRESSON 3 NW TX US	320	32.53333	-97.61667	19960918	9999	9999	0	0	0
GHCND:USC00412096	CRESSON 3 NW TX US	320	32.53333	-97.61667	19960919	9999	9999	99	0	0
GHCND:USC00412096	CRESSON 3 NW TX US	320	32.53333	-97.61667	19960920	9999	9999	185	0	0
GHCND:USC00412096	CRESSON 3 NW TX US	320	32.53333	-97.61667	19960921	9999	9999	23	0	0
GHCND:USC00412096	CRESSON 3 NW TX US	320	32.53333	-97.61667	19960922	9999	9999	0	0	0
GHCND:USC00412096	CRESSON 3 NW TX US	320	32.53333	-97.61667	19960923	9999	9999	0	0	0
GHCND:USC00412096	CRESSON 3 NW TX US	320	32.53333	-97.61667	19960924	9999	9999	0	0	0
GHCND:USC00412096	CRESSON 3 NW TX US	320	32.53333	-97.61667	19960925	9999	9999	0	0	0
GHCND:USC00412096	CRESSON 3 NW TX US	320	32.53333	-97.61667	19960926	9999	9999	0	0	0
GHCND:USC00412096	CRESSON 3 NW TX US	320	32.53333	-97.61667	19960927	9999	9999	23	0	0
GHCND:USC00412096	CRESSON 3 NW TX US	320	32.53333	-97.61667	19960928	9999	9999	0	0	0
GHCND:USC00412096	CRESSON 3 NW TX US	320	32.53333	-97.61667	19960929	9999	9999	0	0	0
GHCND:USC00412096	CRESSON 3 NW TX US	320	32.53333	-97.61667	19960930	9999	9999	0	0	0
GHCND:USC00412096	CRESSON 3 NW TX US	320	32.53333	-97.61667	19961001	9999	9999	0	0	0
GHCND:USC00412096	CRESSON 3 NW TX US	320	32.53333	-97.61667	19961002	9999	9999	0	0	0
GHCND:USC00412096	CRESSON 3 NW TX US	320	32.53333	-97.61667	19961003	9999	9999	0	0	0
GHCND:USC00412096	CRESSON 3 NW TX US	320	32.53333	-97.61667	19961004	9999	9999	0	0	0
GHCND:USC00412096	CRESSON 3 NW TX US	320	32.53333	-97.61667	19961005	9999	9999	0	0	0
GHCND:USC00412096	CRESSON 3 NW TX US	320	32.53333	-97.61667	19961006	9999	9999	0	0	0
GHCND:USC00412096	CRESSON 3 NW TX US	320	32.53333	-97.61667	19961007	9999	9999	0	0	0

STATION	STATION_NAME	ELEVATION	LATITUDE	LONGITUDE	DATE	DAPR	MDPR	PRCP	SNOW	SNWD	
GHCND:USC00412096	CRESSON 3 NW TX US	320	32.53333	-97.61667	19961008	9999	9999	0	0	0	
GHCND:USC00412096	CRESSON 3 NW TX US	320	32.53333	-97.61667	19961009	9999	9999	0	0	0	
GHCND:USC00412096	CRESSON 3 NW TX US	320	32.53333	-97.61667	19961010	9999	9999	0	0	0	
GHCND:USC00412096	CRESSON 3 NW TX US	320	32.53333	-97.61667	19961011	9999	9999	0	0	0	
GHCND:USC00412096	CRESSON 3 NW TX US	320	32.53333	-97.61667	19961012	9999	9999	0	0	0	
GHCND:USC00412096	CRESSON 3 NW TX US	320	32.53333	-97.61667	19961013	9999	9999	0	0	0	
GHCND:USC00412096	CRESSON 3 NW TX US	320	32.53333	-97.61667	19961014	9999	9999	0	0	0	
GHCND:USC00412096	CRESSON 3 NW TX US	320	32.53333	-97.61667	19961015	9999	9999	0	0	0	
GHCND:USC00412096	CRESSON 3 NW TX US	320	32.53333	-97.61667	19961016	9999	9999	0	0	0	
GHCND:USC00412096	CRESSON 3 NW TX US	320	32.53333	-97.61667	19961017	9999	9999	0	0	0	
GHCND:USC00412096	CRESSON 3 NW TX US	320	32.53333	-97.61667	19961018	9999	9999	0	0	0	
GHCND:USC00412096	CRESSON 3 NW TX US	320	32.53333	-97.61667	19961019	9999	9999	0	0	0	
GHCND:USC00412096	CRESSON 3 NW TX US	320	32.53333	-97.61667	19961020	9999	9999	0	0	0	
GHCND:USC00412096	CRESSON 3 NW TX US	320	32.53333	-97.61667	19961021	9999	9999	0	0	0	
GHCND:USC00412096	CRESSON 3 NW TX US	320	32.53333	-97.61667	19961022	9999	9999	290	0	0	
GHCND:USC00412096	CRESSON 3 NW TX US	320	32.53333	-97.61667	19961023	9999	9999	10	0	0	
GHCND:USC00412096	CRESSON 3 NW TX US	320	32.53333	-97.61667	19961024	9999	9999	0	0	0	
GHCND:USC00412096	CRESSON 3 NW TX US	320	32.53333	-97.61667	19961025	9999	9999	10	0	0	
GHCND:USC00412096	CRESSON 3 NW TX US	320	32.53333	-97.61667	19961026	9999	9999	0	0	0	
GHCND:USC00412096	CRESSON 3 NW TX US	320	32.53333	-97.61667	19961027	9999	9999	0	0	0	
GHCND:USC00412096	CRESSON 3 NW TX US	320	32.53333	-97.61667	19961028	9999	9999	749	0	0	
GHCND:USC00412096	CRESSON 3 NW TX US	320	32.53333	-97.61667	19961029	9999	9999	28	0	0	
GHCND:USC00412096	CRESSON 3 NW TX US	320	32.53333	-97.61667	19961030	9999	9999	18	0	0	
GHCND:USC00412096	CRESSON 3 NW TX US	320	32.53333	-97.61667	19961031	9999	9999	0	0	0	
GHCND:USC00412096	CRESSON 3 NW TX US	320	32.53333	-97.61667	19961101	9999	9999	8	0	0	
GHCND:USC00412096	CRESSON 3 NW TX US	320	32.53333	-97.61667	19961102	9999	9999	0	0	0	
GHCND:USC00412096	CRESSON 3 NW TX US	320	32.53333	-97.61667	19961103	9999	9999	0	0	0	
GHCND:USC00412096	CRESSON 3 NW TX US	320	32.53333	-97.61667	19961104	9999	9999	0	0	0	
GHCND:USC00412096	CRESSON 3 NW TX US	320	32.53333	-97.61667	19961105	9999	9999	0	0	0	
GHCND:USC00412096	CRESSON 3 NW TX US	320	32.53333	-97.61667	19961106	9999	9999	0	0	0	
GHCND:USC00412096	CRESSON 3 NW TX US	320	32.53333	-97.61667	19961107	9999	9999	320	0	0	
GHCND:USC00412096	CRESSON 3 NW TX US	320	32.53333	-97.61667	19961108	9999	9999	0	0	0	
GHCND:USC00412096	CRESSON 3 NW TX US	320	32.53333	-97.61667	19961109	9999	9999	0	0	0	
GHCND:USC00412096	CRESSON 3 NW TX US	320	32.53333	-97.61667	19961110	9999	9999	0	0	0	
GHCND:USC00412096	CRESSON 3 NW TX US	320	32.53333	-97.61667	19961111	9999	9999	0	0	0	
GHCND:USC00412096	CRESSON 3 NW TX US	320	32.53333	-97.61667	19961112	9999	9999	0	0	0	
GHCND:USC00412096	CRESSON 3 NW TX US	320	32.53333	-97.61667	19961113	9999	9999	0	0	0	
GHCND:USC00412096	CRESSON 3 NW TX US	320	32.53333	-97.61667	19961114	9999	9999	0	0	0	
GHCND:USC00412096	CRESSON 3 NW TX US	320	32.53333	-97.61667	19961115	9999	9999	0	0	0	
GHCND:USC00412096	CRESSON 3 NW TX US	320	32.53333	-97.61667	19961116	9999	9999	18	0	0	
GHCND:USC00412096	CRESSON 3 NW TX US	320	32.53333	-97.61667	19961117	9999	9999	124	0	0	

STATION	STATION_NAME	ELEVATION	LATITUDE	LONGITUDE	DATE	DAPR	MDPR	PRCP	SNOW	SNWD	
GHCND:USC00412096	CRESSON 3 NW TX US	320	32.53333	-97.61667	19961118	9999	9999	0	0	0	
GHCND:USC00412096	CRESSON 3 NW TX US	320	32.53333	-97.61667	19961119	9999	9999	0	0	0	
GHCND:USC00412096	CRESSON 3 NW TX US	320	32.53333	-97.61667	19961120	9999	9999	0	0	0	
GHCND:USC00412096	CRESSON 3 NW TX US	320	32.53333	-97.61667	19961121	9999	9999	0	0	0	
GHCND:USC00412096	CRESSON 3 NW TX US	320	32.53333	-97.61667	19961122	9999	9999	0	0	0	
GHCND:USC00412096	CRESSON 3 NW TX US	320	32.53333	-97.61667	19961123	9999	9999	10	0	0	
GHCND:USC00412096	CRESSON 3 NW TX US	320	32.53333	-97.61667	19961124	9999	9999	424	9999	0	
GHCND:USC00412096	CRESSON 3 NW TX US	320	32.53333	-97.61667	19961125	9999	9999	150	9999	0	
GHCND:USC00412096	CRESSON 3 NW TX US	320	32.53333	-97.61667	19961126	9999	9999	0	0	0	
GHCND:USC00412096	CRESSON 3 NW TX US	320	32.53333	-97.61667	19961127	9999	9999	0	0	0	
GHCND:USC00412096	CRESSON 3 NW TX US	320	32.53333	-97.61667	19961128	9999	9999	0	0	0	
GHCND:USC00412096	CRESSON 3 NW TX US	320	32.53333	-97.61667	19961129	9999	9999	224	0	0	
GHCND:USC00412096	CRESSON 3 NW TX US	320	32.53333	-97.61667	19961130	9999	9999	30	0	0	
GHCND:USC00412096	CRESSON 3 NW TX US	320	32.53333	-97.61667	19961201	9999	9999	0	0	0	
GHCND:USC00412096	CRESSON 3 NW TX US	320	32.53333	-97.61667	19961202	9999	9999	0	0	0	
GHCND:USC00412096	CRESSON 3 NW TX US	320	32.53333	-97.61667	19961203	9999	9999	0	0	0	
GHCND:USC00412096	CRESSON 3 NW TX US	320	32.53333	-97.61667	19961204	9999	9999	0	0	0	
GHCND:USC00412096	CRESSON 3 NW TX US	320	32.53333	-97.61667	19961205	9999	9999	3	0	0	
GHCND:USC00412096	CRESSON 3 NW TX US	320	32.53333	-97.61667	19961206	9999	9999	0	0	0	
GHCND:USC00412096	CRESSON 3 NW TX US	320	32.53333	-97.61667	19961207	9999	9999	0	0	0	
GHCND:USC00412096	CRESSON 3 NW TX US	320	32.53333	-97.61667	19961208	9999	9999	0	0	0	
GHCND:USC00412096	CRESSON 3 NW TX US	320	32.53333	-97.61667	19961209	9999	9999	0	0	0	
GHCND:USC00412096	CRESSON 3 NW TX US	320	32.53333	-97.61667	19961210	9999	9999	0	0	0	
GHCND:USC00412096	CRESSON 3 NW TX US	320	32.53333	-97.61667	19961211	9999	9999	0	0	0	
GHCND:USC00412096	CRESSON 3 NW TX US	320	32.53333	-97.61667	19961212	9999	9999	0	0	0	
GHCND:USC00412096	CRESSON 3 NW TX US	320	32.53333	-97.61667	19961213	9999	9999	0	0	0	
GHCND:USC00412096	CRESSON 3 NW TX US	320	32.53333	-97.61667	19961214	9999	9999	0	0	0	
GHCND:USC00412096	CRESSON 3 NW TX US	320	32.53333	-97.61667	19961215	9999	9999	51	9999	0	
GHCND:USC00412096	CRESSON 3 NW TX US	320	32.53333	-97.61667	19961216	9999	9999	23	9999	0	
GHCND:USC00412096	CRESSON 3 NW TX US	320	32.53333	-97.61667	19961217	9999	9999	0	0	0	
GHCND:USC00412096	CRESSON 3 NW TX US	320	32.53333	-97.61667	19961218	9999	9999	0	0	0	
GHCND:USC00412096	CRESSON 3 NW TX US	320	32.53333	-97.61667	19961219	9999	9999	0	0	0	
GHCND:USC00412096	CRESSON 3 NW TX US	320	32.53333	-97.61667	19961220	9999	9999	0	0	0	
GHCND:USC00412096	CRESSON 3 NW TX US	320	32.53333	-97.61667	19961221	9999	9999	0	0	0	
GHCND:USC00412096	CRESSON 3 NW TX US	320	32.53333	-97.61667	19961222	9999	9999	0	0	0	
GHCND:USC00412096	CRESSON 3 NW TX US	320	32.53333	-97.61667	19961223	9999	9999	0	0	0	
GHCND:USC00412096	CRESSON 3 NW TX US	320	32.53333	-97.61667	19961224	9999	9999	0	0	0	
GHCND:USC00412096	CRESSON 3 NW TX US	320	32.53333	-97.61667	19961225	9999	9999	0	0	0	
GHCND:USC00412096	CRESSON 3 NW TX US	320	32.53333	-97.61667	19961226	9999	9999	0	0	0	
GHCND:USC00412096	CRESSON 3 NW TX US	320	32.53333	-97.61667	19961227	9999	9999	0	0	0	
GHCND:USC00412096	CRESSON 3 NW TX US	320	32.53333	-97.61667	19961228	9999	9999	0	0	0	

STATION	STATION_NAME	ELEVATION	LATITUDE	LONGITUDE	DATE	DAPR	MDPR	PRCP	SNOW	SNWD
GHCND:USC00412096	CRESSON 3 NW TX US	320	32.53333	-97.61667	19961229	9999	9999	0	0	0
GHCND:USC00412096	CRESSON 3 NW TX US	320	32.53333	-97.61667	19961230	9999	9999	0	0	0
GHCND:USC00412096	CRESSON 3 NW TX US	320	32.53333	-97.61667	19961231	9999	9999	0	0	0
GHCND:USC00412096	CRESSON 3 NW TX US	320	32.53333	-97.61667	19970101	9999	9999	0	0	0
GHCND:USC00412096	CRESSON 3 NW TX US	320	32.53333	-97.61667	19970102	9999	9999	0	0	0
GHCND:USC00412096	CRESSON 3 NW TX US	320	32.53333	-97.61667	19970103	9999	9999	0	0	0
GHCND:USC00412096	CRESSON 3 NW TX US	320	32.53333	-97.61667	19970104	9999	9999	0	0	0
GHCND:USC00412096	CRESSON 3 NW TX US	320	32.53333	-97.61667	19970105	9999	9999	0	0	0
GHCND:USC00412096	CRESSON 3 NW TX US	320	32.53333	-97.61667	19970106	9999	9999	25	9999	9999
GHCND:USC00412096	CRESSON 3 NW TX US	320	32.53333	-97.61667	19970107	9999	9999	25	9999	9999
GHCND:USC00412096	CRESSON 3 NW TX US	320	32.53333	-97.61667	19970108	9999	9999	94	0	9999
GHCND:USC00412096	CRESSON 3 NW TX US	320	32.53333	-97.61667	19970109	9999	9999	10	0	9999
GHCND:USC00412096	CRESSON 3 NW TX US	320	32.53333	-97.61667	19970110	9999	9999	0	0	0
GHCND:USC00412096	CRESSON 3 NW TX US	320	32.53333	-97.61667	19970111	9999	9999	0	0	0
GHCND:USC00412096	CRESSON 3 NW TX US	320	32.53333	-97.61667	19970112	9999	9999	0	0	0
GHCND:USC00412096	CRESSON 3 NW TX US	320	32.53333	-97.61667	19970113	9999	9999	15	9999	9999
GHCND:USC00412096	CRESSON 3 NW TX US	320	32.53333	-97.61667	19970114	9999	9999	0	0	9999
GHCND:USC00412096	CRESSON 3 NW TX US	320	32.53333	-97.61667	19970115	9999	9999	0	0	9999
GHCND:USC00412096	CRESSON 3 NW TX US	320	32.53333	-97.61667	19970116	9999	9999	0	0	0
GHCND:USC00412096	CRESSON 3 NW TX US	320	32.53333	-97.61667	19970117	9999	9999	0	0	0
GHCND:USC00412096	CRESSON 3 NW TX US	320	32.53333	-97.61667	19970118	9999	9999	0	0	0
GHCND:USC00412096	CRESSON 3 NW TX US	320	32.53333	-97.61667	19970119	9999	9999	0	0	0
GHCND:USC00412096	CRESSON 3 NW TX US	320	32.53333	-97.61667	19970120	9999	9999	0	0	0
GHCND:USC00412096	CRESSON 3 NW TX US	320	32.53333	-97.61667	19970121	9999	9999	0	0	0
GHCND:USC00412096	CRESSON 3 NW TX US	320	32.53333	-97.61667	19970122	9999	9999	0	0	0
GHCND:USC00412096	CRESSON 3 NW TX US	320	32.53333	-97.61667	19970123	9999	9999	0	0	0
GHCND:USC00412096	CRESSON 3 NW TX US	320	32.53333	-97.61667	19970124	9999	9999	0	0	0
GHCND:USC00412096	CRESSON 3 NW TX US	320	32.53333	-97.61667	19970125	9999	9999	0	0	0
GHCND:USC00412096	CRESSON 3 NW TX US	320	32.53333	-97.61667	19970126	9999	9999	0	0	0
GHCND:USC00412096	CRESSON 3 NW TX US	320	32.53333	-97.61667	19970127	9999	9999	0	0	0
GHCND:USC00412096	CRESSON 3 NW TX US	320	32.53333	-97.61667	19970128	9999	9999	0	0	0
GHCND:USC00412096	CRESSON 3 NW TX US	320	32.53333	-97.61667	19970129	9999	9999	0	0	0
GHCND:USC00412096	CRESSON 3 NW TX US	320	32.53333	-97.61667	19970130	9999	9999	0	0	0
GHCND:USC00412096	CRESSON 3 NW TX US	320	32.53333	-97.61667	19970131	9999	9999	0	0	0
GHCND:USC00412096	CRESSON 3 NW TX US	320	32.53333	-97.61667	19970201	9999	9999	0	0	0
GHCND:USC00412096	CRESSON 3 NW TX US	320	32.53333	-97.61667	19970202	9999	9999	0	0	0
GHCND:USC00412096	CRESSON 3 NW TX US	320	32.53333	-97.61667	19970203	9999	9999	0	0	0
GHCND:USC00412096	CRESSON 3 NW TX US	320	32.53333	-97.61667	19970204	9999	9999	0	0	0
GHCND:USC00412096	CRESSON 3 NW TX US	320	32.53333	-97.61667	19970205	9999	9999	0	0	0
GHCND:USC00412096	CRESSON 3 NW TX US	320	32.53333	-97.61667	19970206	9999	9999	66	0	0
GHCND:USC00412096	CRESSON 3 NW TX US	320	32.53333	-97.61667	19970207	9999	9999	259	0	0

STATION	STATION_NAME	ELEVATION	LATITUDE	LONGITUDE	DATE	DAPR	MDPR	PRCP	SNOW	SNWD
GHCND:USC00412096	CRESSON 3 NW TX US	320	32.53333	-97.61667	19970208	9999	9999	5	0	0
GHCND:USC00412096	CRESSON 3 NW TX US	320	32.53333	-97.61667	19970209	9999	9999	0	0	0
GHCND:USC00412096	CRESSON 3 NW TX US	320	32.53333	-97.61667	19970210	9999	9999	0	0	0
GHCND:USC00412096	CRESSON 3 NW TX US	320	32.53333	-97.61667	19970211	9999	9999	0	0	0
GHCND:USC00412096	CRESSON 3 NW TX US	320	32.53333	-97.61667	19970212	9999	9999	178	0	0
GHCND:USC00412096	CRESSON 3 NW TX US	320	32.53333	-97.61667	19970213	9999	9999	414	0	0
GHCND:USC00412096	CRESSON 3 NW TX US	320	32.53333	-97.61667	19970214	9999	9999	0	0	0
GHCND:USC00412096	CRESSON 3 NW TX US	320	32.53333	-97.61667	19970215	9999	9999	0	0	0
GHCND:USC00412096	CRESSON 3 NW TX US	320	32.53333	-97.61667	19970216	9999	9999	0	0	0
GHCND:USC00412096	CRESSON 3 NW TX US	320	32.53333	-97.61667	19970217	9999	9999	0	0	0
GHCND:USC00412096	CRESSON 3 NW TX US	320	32.53333	-97.61667	19970218	9999	9999	0	0	0
GHCND:USC00412096	CRESSON 3 NW TX US	320	32.53333	-97.61667	19970219	9999	9999	13	0	0
GHCND:USC00412096	CRESSON 3 NW TX US	320	32.53333	-97.61667	19970220	9999	9999	1240	0	0
GHCND:USC00412096	CRESSON 3 NW TX US	320	32.53333	-97.61667	19970221	9999	9999	152	0	0
GHCND:USC00412096	CRESSON 3 NW TX US	320	32.53333	-97.61667	19970222	9999	9999	0	0	0
GHCND:USC00412096	CRESSON 3 NW TX US	320	32.53333	-97.61667	19970223	9999	9999	0	0	0
GHCND:USC00412096	CRESSON 3 NW TX US	320	32.53333	-97.61667	19970224	9999	9999	0	0	0
GHCND:USC00412096	CRESSON 3 NW TX US	320	32.53333	-97.61667	19970225	9999	9999	152	0	0
GHCND:USC00412096	CRESSON 3 NW TX US	320	32.53333	-97.61667	19970226	9999	9999	155	0	0
GHCND:USC00412096	CRESSON 3 NW TX US	320	32.53333	-97.61667	19970227	9999	9999	15	0	0
GHCND:USC00412096	CRESSON 3 NW TX US	320	32.53333	-97.61667	19970228	9999	9999	0	0	0
GHCND:USC00412096	CRESSON 3 NW TX US	320	32.53333	-97.61667	19970301	9999	9999	0	0	0
GHCND:USC00412096	CRESSON 3 NW TX US	320	32.53333	-97.61667	19970302	9999	9999	79	0	0
GHCND:USC00412096	CRESSON 3 NW TX US	320	32.53333	-97.61667	19970303	9999	9999	168	0	0
GHCND:USC00412096	CRESSON 3 NW TX US	320	32.53333	-97.61667	19970304	9999	9999	0	0	0
GHCND:USC00412096	CRESSON 3 NW TX US	320	32.53333	-97.61667	19970305	9999	9999	0	0	0
GHCND:USC00412096	CRESSON 3 NW TX US	320	32.53333	-97.61667	19970306	9999	9999	0	0	0
GHCND:USC00412096	CRESSON 3 NW TX US	320	32.53333	-97.61667	19970307	9999	9999	0	0	0
GHCND:USC00412096	CRESSON 3 NW TX US	320	32.53333	-97.61667	19970308	9999	9999	0	0	0
GHCND:USC00412096	CRESSON 3 NW TX US	320	32.53333	-97.61667	19970309	9999	9999	3	0	0
GHCND:USC00412096	CRESSON 3 NW TX US	320	32.53333	-97.61667	19970310	9999	9999	0	0	0
GHCND:USC00412096	CRESSON 3 NW TX US	320	32.53333	-97.61667	19970311	9999	9999	0	0	0
GHCND:USC00412096	CRESSON 3 NW TX US	320	32.53333	-97.61667	19970312	9999	9999	0	0	0
GHCND:USC00412096	CRESSON 3 NW TX US	320	32.53333	-97.61667	19970313	9999	9999	97	0	0
GHCND:USC00412096	CRESSON 3 NW TX US	320	32.53333	-97.61667	19970314	9999	9999	0	0	0
GHCND:USC00412096	CRESSON 3 NW TX US	320	32.53333	-97.61667	19970315	9999	9999	0	0	0
GHCND:USC00412096	CRESSON 3 NW TX US	320	32.53333	-97.61667	19970316	9999	9999	0	0	0
GHCND:USC00412096	CRESSON 3 NW TX US	320	32.53333	-97.61667	19970317	9999	9999	0	0	0
GHCND:USC00412096	CRESSON 3 NW TX US	320	32.53333	-97.61667	19970318	9999	9999	3	0	0
GHCND:USC00412096	CRESSON 3 NW TX US	320	32.53333	-97.61667	19970319	9999	9999	0	0	0
GHCND:USC00412096	CRESSON 3 NW TX US	320	32.53333	-97.61667	19970320	9999	9999	0	0	0

STATION	STATION_NAME	ELEVATION	LATITUDE	LONGITUDE	DATE	DAPR	MDPR	PRCP	SNOW	SNWD	
GHCND:USC00412096	CRESSON 3 NW TX US	320	32.53333	-97.61667	19970321	9999	9999	0	0	0	
GHCND:USC00412096	CRESSON 3 NW TX US	320	32.53333	-97.61667	19970322	9999	9999	0	0	0	
GHCND:USC00412096	CRESSON 3 NW TX US	320	32.53333	-97.61667	19970323	9999	9999	0	0	0	
GHCND:USC00412096	CRESSON 3 NW TX US	320	32.53333	-97.61667	19970324	9999	9999	0	0	0	
GHCND:USC00412096	CRESSON 3 NW TX US	320	32.53333	-97.61667	19970325	9999	9999	142	0	0	
GHCND:USC00412096	CRESSON 3 NW TX US	320	32.53333	-97.61667	19970326	9999	9999	56	0	0	
GHCND:USC00412096	CRESSON 3 NW TX US	320	32.53333	-97.61667	19970327	9999	9999	0	0	0	
GHCND:USC00412096	CRESSON 3 NW TX US	320	32.53333	-97.61667	19970328	9999	9999	0	0	0	
GHCND:USC00412096	CRESSON 3 NW TX US	320	32.53333	-97.61667	19970329	9999	9999	0	0	0	
GHCND:USC00412096	CRESSON 3 NW TX US	320	32.53333	-97.61667	19970330	9999	9999	5	0	0	
GHCND:USC00412096	CRESSON 3 NW TX US	320	32.53333	-97.61667	19970331	9999	9999	0	0	0	
GHCND:USC00412096	CRESSON 3 NW TX US	320	32.53333	-97.61667	19970401	9999	9999	0	0	0	
GHCND:USC00412096	CRESSON 3 NW TX US	320	32.53333	-97.61667	19970402	9999	9999	0	0	0	
GHCND:USC00412096	CRESSON 3 NW TX US	320	32.53333	-97.61667	19970403	9999	9999	0	0	0	
GHCND:USC00412096	CRESSON 3 NW TX US	320	32.53333	-97.61667	19970404	9999	9999	203	0	0	
GHCND:USC00412096	CRESSON 3 NW TX US	320	32.53333	-97.61667	19970405	9999	9999	495	0	0	
GHCND:USC00412096	CRESSON 3 NW TX US	320	32.53333	-97.61667	19970406	9999	9999	0	0	0	
GHCND:USC00412096	CRESSON 3 NW TX US	320	32.53333	-97.61667	19970407	9999	9999	0	0	0	
GHCND:USC00412096	CRESSON 3 NW TX US	320	32.53333	-97.61667	19970408	9999	9999	0	0	0	
GHCND:USC00412096	CRESSON 3 NW TX US	320	32.53333	-97.61667	19970409	9999	9999	46	0	0	
GHCND:USC00412096	CRESSON 3 NW TX US	320	32.53333	-97.61667	19970410	9999	9999	0	0	0	
GHCND:USC00412096	CRESSON 3 NW TX US	320	32.53333	-97.61667	19970411	9999	9999	43	0	0	
GHCND:USC00412096	CRESSON 3 NW TX US	320	32.53333	-97.61667	19970412	9999	9999	224	0	0	
GHCND:USC00412096	CRESSON 3 NW TX US	320	32.53333	-97.61667	19970413	9999	9999	0	0	0	
GHCND:USC00412096	CRESSON 3 NW TX US	320	32.53333	-97.61667	19970414	9999	9999	0	0	0	
GHCND:USC00412096	CRESSON 3 NW TX US	320	32.53333	-97.61667	19970415	9999	9999	0	0	0	
GHCND:USC00412096	CRESSON 3 NW TX US	320	32.53333	-97.61667	19970416	9999	9999	0	0	0	
GHCND:USC00412096	CRESSON 3 NW TX US	320	32.53333	-97.61667	19970417	9999	9999	0	0	0	
GHCND:USC00412096	CRESSON 3 NW TX US	320	32.53333	-97.61667	19970418	9999	9999	0	0	0	
GHCND:USC00412096	CRESSON 3 NW TX US	320	32.53333	-97.61667	19970419	9999	9999	3	0	0	
GHCND:USC00412096	CRESSON 3 NW TX US	320	32.53333	-97.61667	19970420	9999	9999	0	0	0	
GHCND:USC00412096	CRESSON 3 NW TX US	320	32.53333	-97.61667	19970421	9999	9999	23	0	0	
GHCND:USC00412096	CRESSON 3 NW TX US	320	32.53333	-97.61667	19970422	9999	9999	0	0	0	
GHCND:USC00412096	CRESSON 3 NW TX US	320	32.53333	-97.61667	19970423	9999	9999	0	0	0	
GHCND:USC00412096	CRESSON 3 NW TX US	320	32.53333	-97.61667	19970424	9999	9999	0	0	0	
GHCND:USC00412096	CRESSON 3 NW TX US	320	32.53333	-97.61667	19970425	9999	9999	13	0	0	
GHCND:USC00412096	CRESSON 3 NW TX US	320	32.53333	-97.61667	19970426	9999	9999	406	0	0	
GHCND:USC00412096	CRESSON 3 NW TX US	320	32.53333	-97.61667	19970427	9999	9999	165	0	0	
GHCND:USC00412096	CRESSON 3 NW TX US	320	32.53333	-97.61667	19970428	9999	9999	0	0	0	
GHCND:USC00412096	CRESSON 3 NW TX US	320	32.53333	-97.61667	19970429	9999	9999	0	0	0	
GHCND:USC00412096	CRESSON 3 NW TX US	320	32.53333	-97.61667	19970430	9999	9999	0	0	0	



STATION	STATION_NAME	ELEVATION	LATITUDE	LONGITUDE	DATE	DAPR	MDPR	PRCP	SNOW	SNWD	
GHCND:USC00412096	CRESSON 3 NW TX US	320	32.53333	-97.61667	19970501	9999	9999	0	0	0	
GHCND:USC00412096	CRESSON 3 NW TX US	320	32.53333	-97.61667	19970502	9999	9999	0	0	0	
GHCND:USC00412096	CRESSON 3 NW TX US	320	32.53333	-97.61667	19970503	9999	9999	0	0	0	
GHCND:USC00412096	CRESSON 3 NW TX US	320	32.53333	-97.61667	19970504	9999	9999	0	0	0	
GHCND:USC00412096	CRESSON 3 NW TX US	320	32.53333	-97.61667	19970505	9999	9999	0	0	0	
GHCND:USC00412096	CRESSON 3 NW TX US	320	32.53333	-97.61667	19970506	9999	9999	0	0	0	
GHCND:USC00412096	CRESSON 3 NW TX US	320	32.53333	-97.61667	19970507	9999	9999	0	0	0	
GHCND:USC00412096	CRESSON 3 NW TX US	320	32.53333	-97.61667	19970508	9999	9999	0	0	0	
GHCND:USC00412096	CRESSON 3 NW TX US	320	32.53333	-97.61667	19970509	9999	9999	828	0	0	
GHCND:USC00412096	CRESSON 3 NW TX US	320	32.53333	-97.61667	19970510	9999	9999	91	0	0	
GHCND:USC00412096	CRESSON 3 NW TX US	320	32.53333	-97.61667	19970511	9999	9999	0	0	0	
GHCND:USC00412096	CRESSON 3 NW TX US	320	32.53333	-97.61667	19970512	9999	9999	0	0	0	
GHCND:USC00412096	CRESSON 3 NW TX US	320	32.53333	-97.61667	19970513	9999	9999	23	0	0	
GHCND:USC00412096	CRESSON 3 NW TX US	320	32.53333	-97.61667	19970514	9999	9999	0	0	0	
GHCND:USC00412096	CRESSON 3 NW TX US	320	32.53333	-97.61667	19970515	9999	9999	0	0	0	
GHCND:USC00412096	CRESSON 3 NW TX US	320	32.53333	-97.61667	19970516	9999	9999	290	0	0	
GHCND:USC00412096	CRESSON 3 NW TX US	320	32.53333	-97.61667	19970517	9999	9999	0	0	0	
GHCND:USC00412096	CRESSON 3 NW TX US	320	32.53333	-97.61667	19970518	9999	9999	0	0	0	
GHCND:USC00412096	CRESSON 3 NW TX US	320	32.53333	-97.61667	19970519	9999	9999	0	0	0	
GHCND:USC00412096	CRESSON 3 NW TX US	320	32.53333	-97.61667	19970520	9999	9999	10	0	0	
GHCND:USC00412096	CRESSON 3 NW TX US	320	32.53333	-97.61667	19970521	9999	9999	25	0	0	
GHCND:USC00412096	CRESSON 3 NW TX US	320	32.53333	-97.61667	19970522	9999	9999	0	0	0	
GHCND:USC00412096	CRESSON 3 NW TX US	320	32.53333	-97.61667	19970523	9999	9999	5	0	0	
GHCND:USC00412096	CRESSON 3 NW TX US	320	32.53333	-97.61667	19970524	9999	9999	28	0	0	
GHCND:USC00412096	CRESSON 3 NW TX US	320	32.53333	-97.61667	19970525	9999	9999	0	0	0	
GHCND:USC00412096	CRESSON 3 NW TX US	320	32.53333	-97.61667	19970526	9999	9999	0	0	0	
GHCND:USC00412096	CRESSON 3 NW TX US	320	32.53333	-97.61667	19970527	9999	9999	0	0	0	
GHCND:USC00412096	CRESSON 3 NW TX US	320	32.53333	-97.61667	19970528	9999	9999	0	0	0	
GHCND:USC00412096	CRESSON 3 NW TX US	320	32.53333	-97.61667	19970529	9999	9999	0	0	0	
GHCND:USC00412096	CRESSON 3 NW TX US	320	32.53333	-97.61667	19970530	9999	9999	0	0	0	
GHCND:USC00412096	CRESSON 3 NW TX US	320	32.53333	-97.61667	19970531	9999	9999	320	0	0	
GHCND:USC00412096	CRESSON 3 NW TX US	320	32.53333	-97.61667	19970601	9999	9999	0	0	0	
GHCND:USC00412096	CRESSON 3 NW TX US	320	32.53333	-97.61667	19970602	9999	9999	0	0	0	
GHCND:USC00412096	CRESSON 3 NW TX US	320	32.53333	-97.61667	19970603	9999	9999	0	0	0	
GHCND:USC00412096	CRESSON 3 NW TX US	320	32.53333	-97.61667	19970604	9999	9999	0	0	0	
GHCND:USC00412096	CRESSON 3 NW TX US	320	32.53333	-97.61667	19970605	9999	9999	0	0	0	
GHCND:USC00412096	CRESSON 3 NW TX US	320	32.53333	-97.61667	19970606	9999	9999	0	0	0	
GHCND:USC00412096	CRESSON 3 NW TX US	320	32.53333	-97.61667	19970607	9999	9999	0	0	0	
GHCND:USC00412096	CRESSON 3 NW TX US	320	32.53333	-97.61667	19970608	9999	9999	0	0	0	
GHCND:USC00412096	CRESSON 3 NW TX US	320	32.53333	-97.61667	19970609	9999	9999	53	0	0	
GHCND:USC00412096	CRESSON 3 NW TX US	320	32.53333	-97.61667	19970610	9999	9999	0	0	0	

STATION	STATION_NAME	ELEVATION	LATITUDE	LONGITUDE	DATE	DAPR	MDPR	PRCP	SNOW	SNWD
GHCND:USC00412096	CRESSON 3 NW TX US	320	32.53333	-97.61667	19970611	9999	9999	0	0	0
GHCND:USC00412096	CRESSON 3 NW TX US	320	32.53333	-97.61667	19970612	9999	9999	0	0	0
GHCND:USC00412096	CRESSON 3 NW TX US	320	32.53333	-97.61667	19970613	9999	9999	0	0	0
GHCND:USC00412096	CRESSON 3 NW TX US	320	32.53333	-97.61667	19970614	9999	9999	0	0	0
GHCND:USC00412096	CRESSON 3 NW TX US	320	32.53333	-97.61667	19970615	9999	9999	130	0	0
GHCND:USC00412096	CRESSON 3 NW TX US	320	32.53333	-97.61667	19970616	9999	9999	0	0	0
GHCND:USC00412096	CRESSON 3 NW TX US	320	32.53333	-97.61667	19970617	9999	9999	127	0	0
GHCND:USC00412096	CRESSON 3 NW TX US	320	32.53333	-97.61667	19970618	9999	9999	0	0	0
GHCND:USC00412096	CRESSON 3 NW TX US	320	32.53333	-97.61667	19970619	9999	9999	0	0	0
GHCND:USC00412096	CRESSON 3 NW TX US	320	32.53333	-97.61667	19970620	9999	9999	0	0	0
GHCND:USC00412096	CRESSON 3 NW TX US	320	32.53333	-97.61667	19970621	9999	9999	0	0	0
GHCND:USC00412096	CRESSON 3 NW TX US	320	32.53333	-97.61667	19970622	9999	9999	53	0	0
GHCND:USC00412096	CRESSON 3 NW TX US	320	32.53333	-97.61667	19970623	9999	9999	284	0	0
GHCND:USC00412096	CRESSON 3 NW TX US	320	32.53333	-97.61667	19970624	9999	9999	0	0	0
GHCND:USC00412096	CRESSON 3 NW TX US	320	32.53333	-97.61667	19970625	9999	9999	0	0	0
GHCND:USC00412096	CRESSON 3 NW TX US	320	32.53333	-97.61667	19970626	9999	9999	0	0	0
GHCND:USC00412096	CRESSON 3 NW TX US	320	32.53333	-97.61667	19970627	9999	9999	0	0	0
GHCND:USC00412096	CRESSON 3 NW TX US	320	32.53333	-97.61667	19970628	9999	9999	0	0	0
GHCND:USC00412096	CRESSON 3 NW TX US	320	32.53333	-97.61667	19970629	9999	9999	0	0	0
GHCND:USC00412096	CRESSON 3 NW TX US	320	32.53333	-97.61667	19970630	9999	9999	0	0	0
GHCND:USC00412096	CRESSON 3 NW TX US	320	32.53333	-97.61667	19970701	9999	9999	0	0	0
GHCND:USC00412096	CRESSON 3 NW TX US	320	32.53333	-97.61667	19970702	9999	9999	0	0	0
GHCND:USC00412096	CRESSON 3 NW TX US	320	32.53333	-97.61667	19970703	9999	9999	0	0	0
GHCND:USC00412096	CRESSON 3 NW TX US	320	32.53333	-97.61667	19970704	9999	9999	0	0	0
GHCND:USC00412096	CRESSON 3 NW TX US	320	32.53333	-97.61667	19970705	9999	9999	99	0	0
GHCND:USC00412096	CRESSON 3 NW TX US	320	32.53333	-97.61667	19970706	9999	9999	56	0	0
GHCND:USC00412096	CRESSON 3 NW TX US	320	32.53333	-97.61667	19970707	9999	9999	198	0	0
GHCND:USC00412096	CRESSON 3 NW TX US	320	32.53333	-97.61667	19970708	9999	9999	0	0	0
GHCND:USC00412096	CRESSON 3 NW TX US	320	32.53333	-97.61667	19970709	9999	9999	0	0	0
GHCND:USC00412096	CRESSON 3 NW TX US	320	32.53333	-97.61667	19970710	9999	9999	0	0	0
GHCND:USC00412096	CRESSON 3 NW TX US	320	32.53333	-97.61667	19970711	9999	9999	0	0	0
GHCND:USC00412096	CRESSON 3 NW TX US	320	32.53333	-97.61667	19970712	9999	9999	0	0	0
GHCND:USC00412096	CRESSON 3 NW TX US	320	32.53333	-97.61667	19970713	9999	9999	0	0	0
GHCND:USC00412096	CRESSON 3 NW TX US	320	32.53333	-97.61667	19970714	9999	9999	0	0	0
GHCND:USC00412096	CRESSON 3 NW TX US	320	32.53333	-97.61667	19970715	9999	9999	0	0	0
GHCND:USC00412096	CRESSON 3 NW TX US	320	32.53333	-97.61667	19970716	9999	9999	0	0	0
GHCND:USC00412096	CRESSON 3 NW TX US	320	32.53333	-97.61667	19970717	9999	9999	0	0	0
GHCND:USC00412096	CRESSON 3 NW TX US	320	32.53333	-97.61667	19970718	9999	9999	0	0	0
GHCND:USC00412096	CRESSON 3 NW TX US	320	32.53333	-97.61667	19970719	9999	9999	0	0	0
GHCND:USC00412096	CRESSON 3 NW TX US	320	32.53333	-97.61667	19970720	9999	9999	0	0	0
GHCND:USC00412096	CRESSON 3 NW TX US	320	32.53333	-97.61667	19970721	9999	9999	0	0	0





STATION	STATION_NAME	ELEVATION	LATITUDE	LONGITUDE	DATE	DAPR	MDPR	PRCP	SNOW	SNWD
GHCND:USC00412096	CRESSON 3 NW TX US	320	32.53333	-97.61667	19971012	9999	9999	208	0	0
GHCND:USC00412096	CRESSON 3 NW TX US	320	32.53333	-97.61667	19971013	9999	9999	208	0	0
GHCND:USC00412096	CRESSON 3 NW TX US	320	32.53333	-97.61667	19971014	9999	9999	0	0	0
GHCND:USC00412096	CRESSON 3 NW TX US	320	32.53333	-97.61667	19971015	9999	9999	0	0	0
GHCND:USC00412096	CRESSON 3 NW TX US	320	32.53333	-97.61667	19971016	9999	9999	0	0	0
GHCND:USC00412096	CRESSON 3 NW TX US	320	32.53333	-97.61667	19971017	9999	9999	0	0	0
GHCND:USC00412096	CRESSON 3 NW TX US	320	32.53333	-97.61667	19971018	9999	9999	0	0	0
GHCND:USC00412096	CRESSON 3 NW TX US	320	32.53333	-97.61667	19971019	9999	9999	0	0	0
GHCND:USC00412096	CRESSON 3 NW TX US	320	32.53333	-97.61667	19971020	9999	9999	0	0	0
GHCND:USC00412096	CRESSON 3 NW TX US	320	32.53333	-97.61667	19971021	9999	9999	0	0	0
GHCND:USC00412096	CRESSON 3 NW TX US	320	32.53333	-97.61667	19971022	9999	9999	43	0	0
GHCND:USC00412096	CRESSON 3 NW TX US	320	32.53333	-97.61667	19971023	9999	9999	5	0	0
GHCND:USC00412096	CRESSON 3 NW TX US	320	32.53333	-97.61667	19971024	9999	9999	373	0	0
GHCND:USC00412096	CRESSON 3 NW TX US	320	32.53333	-97.61667	19971025	9999	9999	0	0	0
GHCND:USC00412096	CRESSON 3 NW TX US	320	32.53333	-97.61667	19971026	9999	9999	0	0	0
GHCND:USC00412096	CRESSON 3 NW TX US	320	32.53333	-97.61667	19971027	9999	9999	0	0	0
GHCND:USC00412096	CRESSON 3 NW TX US	320	32.53333	-97.61667	19971028	9999	9999	0	0	0
GHCND:USC00412096	CRESSON 3 NW TX US	320	32.53333	-97.61667	19971029	9999	9999	0	0	0
GHCND:USC00412096	CRESSON 3 NW TX US	320	32.53333	-97.61667	19971030	9999	9999	0	0	0
GHCND:USC00412096	CRESSON 3 NW TX US	320	32.53333	-97.61667	19971031	9999	9999	0	0	0
GHCND:USC00412096	CRESSON 3 NW TX US	320	32.53333	-97.61667	19971101	9999	9999	0	0	0
GHCND:USC00412096	CRESSON 3 NW TX US	320	32.53333	-97.61667	19971102	9999	9999	0	0	0
GHCND:USC00412096	CRESSON 3 NW TX US	320	32.53333	-97.61667	19971103	9999	9999	0	0	0
GHCND:USC00412096	CRESSON 3 NW TX US	320	32.53333	-97.61667	19971104	9999	9999	0	0	0
GHCND:USC00412096	CRESSON 3 NW TX US	320	32.53333	-97.61667	19971105	9999	9999	0	0	0
GHCND:USC00412096	CRESSON 3 NW TX US	320	32.53333	-97.61667	19971106	9999	9999	0	0	0
GHCND:USC00412096	CRESSON 3 NW TX US	320	32.53333	-97.61667	19971107	9999	9999	0	0	0
GHCND:USC00412096	CRESSON 3 NW TX US	320	32.53333	-97.61667	19971108	9999	9999	0	0	0
GHCND:USC00412096	CRESSON 3 NW TX US	320	32.53333	-97.61667	19971109	9999	9999	8	0	0
GHCND:USC00412096	CRESSON 3 NW TX US	320	32.53333	-97.61667	19971110	9999	9999	33	0	0
GHCND:USC00412096	CRESSON 3 NW TX US	320	32.53333	-97.61667	19971111	9999	9999	0	0	0
GHCND:USC00412096	CRESSON 3 NW TX US	320	32.53333	-97.61667	19971112	9999	9999	137	0	0
GHCND:USC00412096	CRESSON 3 NW TX US	320	32.53333	-97.61667	19971113	9999	9999	122	0	0
GHCND:USC00412096	CRESSON 3 NW TX US	320	32.53333	-97.61667	19971114	9999	9999	20	0	0
GHCND:USC00412096	CRESSON 3 NW TX US	320	32.53333	-97.61667	19971115	9999	9999	23	9999	9999
GHCND:USC00412096	CRESSON 3 NW TX US	320	32.53333	-97.61667	19971116	9999	9999	0	0	9999
GHCND:USC00412096	CRESSON 3 NW TX US	320	32.53333	-97.61667	19971117	9999	9999	0	0	9999
GHCND:USC00412096	CRESSON 3 NW TX US	320	32.53333	-97.61667	19971118	9999	9999	0	0	0
GHCND:USC00412096	CRESSON 3 NW TX US	320	32.53333	-97.61667	19971119	9999	9999	0	0	0
GHCND:USC00412096	CRESSON 3 NW TX US	320	32.53333	-97.61667	19971120	9999	9999	0	0	0
GHCND:USC00412096	CRESSON 3 NW TX US	320	32.53333	-97.61667	19971121	9999	9999	0	0	0

STATION	STATION_NAME	ELEVATION	LATITUDE	LONGITUDE	DATE	DAPR	MDPR	PRCP	SNOW	SNWD	
GHCND:USC00412096	CRESSON 3 NW TX US	320	32.53333	-97.61667	19971122	9999	9999	0	0	0	
GHCND:USC00412096	CRESSON 3 NW TX US	320	32.53333	-97.61667	19971123	9999	9999	0	0	0	
GHCND:USC00412096	CRESSON 3 NW TX US	320	32.53333	-97.61667	19971124	9999	9999	0	0	0	
GHCND:USC00412096	CRESSON 3 NW TX US	320	32.53333	-97.61667	19971125	9999	9999	0	0	0	
GHCND:USC00412096	CRESSON 3 NW TX US	320	32.53333	-97.61667	19971126	9999	9999	0	0	0	
GHCND:USC00412096	CRESSON 3 NW TX US	320	32.53333	-97.61667	19971127	9999	9999	0	0	0	
GHCND:USC00412096	CRESSON 3 NW TX US	320	32.53333	-97.61667	19971128	9999	9999	58	0	0	
GHCND:USC00412096	CRESSON 3 NW TX US	320	32.53333	-97.61667	19971129	9999	9999	81	0	0	
GHCND:USC00412096	CRESSON 3 NW TX US	320	32.53333	-97.61667	19971130	9999	9999	0	0	0	
GHCND:USC00412096	CRESSON 3 NW TX US	320	32.53333	-97.61667	19971201	9999	9999	0	0	0	
GHCND:USC00412096	CRESSON 3 NW TX US	320	32.53333	-97.61667	19971202	9999	9999	0	0	0	
GHCND:USC00412096	CRESSON 3 NW TX US	320	32.53333	-97.61667	19971203	9999	9999	213	0	0	
GHCND:USC00412096	CRESSON 3 NW TX US	320	32.53333	-97.61667	19971204	9999	9999	0	0	0	
GHCND:USC00412096	CRESSON 3 NW TX US	320	32.53333	-97.61667	19971205	9999	9999	0	0	0	
GHCND:USC00412096	CRESSON 3 NW TX US	320	32.53333	-97.61667	19971206	9999	9999	0	0	0	
GHCND:USC00412096	CRESSON 3 NW TX US	320	32.53333	-97.61667	19971207	9999	9999	0	0	0	
GHCND:USC00412096	CRESSON 3 NW TX US	320	32.53333	-97.61667	19971208	9999	9999	310	0	0	
GHCND:USC00412096	CRESSON 3 NW TX US	320	32.53333	-97.61667	19971209	9999	9999	0	0	0	
GHCND:USC00412096	CRESSON 3 NW TX US	320	32.53333	-97.61667	19971210	9999	9999	0	0	0	
GHCND:USC00412096	CRESSON 3 NW TX US	320	32.53333	-97.61667	19971211	9999	9999	0	0	0	
GHCND:USC00412096	CRESSON 3 NW TX US	320	32.53333	-97.61667	19971212	9999	9999	0	0	0	
GHCND:USC00412096	CRESSON 3 NW TX US	320	32.53333	-97.61667	19971213	9999	9999	0	0	0	
GHCND:USC00412096	CRESSON 3 NW TX US	320	32.53333	-97.61667	19971214	9999	9999	0	0	0	
GHCND:USC00412096	CRESSON 3 NW TX US	320	32.53333	-97.61667	19971215	9999	9999	0	0	0	
GHCND:USC00412096	CRESSON 3 NW TX US	320	32.53333	-97.61667	19971216	9999	9999	0	0	0	
GHCND:USC00412096	CRESSON 3 NW TX US	320	32.53333	-97.61667	19971217	9999	9999	0	0	0	
GHCND:USC00412096	CRESSON 3 NW TX US	320	32.53333	-97.61667	19971218	9999	9999	0	0	0	
GHCND:USC00412096	CRESSON 3 NW TX US	320	32.53333	-97.61667	19971219	9999	9999	0	0	0	
GHCND:USC00412096	CRESSON 3 NW TX US	320	32.53333	-97.61667	19971220	9999	9999	119	0	0	
GHCND:USC00412096	CRESSON 3 NW TX US	320	32.53333	-97.61667	19971221	9999	9999	490	0	0	
GHCND:USC00412096	CRESSON 3 NW TX US	320	32.53333	-97.61667	19971222	9999	9999	0	0	0	
GHCND:USC00412096	CRESSON 3 NW TX US	320	32.53333	-97.61667	19971223	9999	9999	0	0	0	
GHCND:USC00412096	CRESSON 3 NW TX US	320	32.53333	-97.61667	19971224	9999	9999	152	0	0	
GHCND:USC00412096	CRESSON 3 NW TX US	320	32.53333	-97.61667	19971225	9999	9999	0	0	0	
GHCND:USC00412096	CRESSON 3 NW TX US	320	32.53333	-97.61667	19971226	9999	9999	56	9999	9999	
GHCND:USC00412096	CRESSON 3 NW TX US	320	32.53333	-97.61667	19971227	9999	9999	5	0	9999	
GHCND:USC00412096	CRESSON 3 NW TX US	320	32.53333	-97.61667	19971228	9999	9999	0	0	9999	
GHCND:USC00412096	CRESSON 3 NW TX US	320	32.53333	-97.61667	19971229	9999	9999	0	0	0	
GHCND:USC00412096	CRESSON 3 NW TX US	320	32.53333	-97.61667	19971230	9999	9999	0	0	0	
GHCND:USC00412096	CRESSON 3 NW TX US	320	32.53333	-97.61667	19971231	9999	9999	0	0	0	
GHCND:USC00412096	CRESSON 3 NW TX US	320	32.53333	-97.61667	19980101	9999	9999	0	0	0	

STATION	STATION_NAME	ELEVATION	LATITUDE	LONGITUDE	DATE	DAPR	MDPR	PRCP	SNOW	SNWD
GHCND:USC00412096	CRESSON 3 NW TX US	320	32.53333	-97.61667	19980102	9999	9999	5	0	0
GHCND:USC00412096	CRESSON 3 NW TX US	320	32.53333	-97.61667	19980103	9999	9999	0	0	0
GHCND:USC00412096	CRESSON 3 NW TX US	320	32.53333	-97.61667	19980104	9999	9999	64	0	0
GHCND:USC00412096	CRESSON 3 NW TX US	320	32.53333	-97.61667	19980105	9999	9999	74	0	0
GHCND:USC00412096	CRESSON 3 NW TX US	320	32.53333	-97.61667	19980106	9999	9999	23	0	0
GHCND:USC00412096	CRESSON 3 NW TX US	320	32.53333	-97.61667	19980107	9999	9999	183	0	0
GHCND:USC00412096	CRESSON 3 NW TX US	320	32.53333	-97.61667	19980108	9999	9999	102	0	0
GHCND:USC00412096	CRESSON 3 NW TX US	320	32.53333	-97.61667	19980109	9999	9999	0	0	0
GHCND:USC00412096	CRESSON 3 NW TX US	320	32.53333	-97.61667	19980110	9999	9999	0	0	0
GHCND:USC00412096	CRESSON 3 NW TX US	320	32.53333	-97.61667	19980111	9999	9999	8	0	0
GHCND:USC00412096	CRESSON 3 NW TX US	320	32.53333	-97.61667	19980112	9999	9999	89	0	0
GHCND:USC00412096	CRESSON 3 NW TX US	320	32.53333	-97.61667	19980113	9999	9999	0	0	0
GHCND:USC00412096	CRESSON 3 NW TX US	320	32.53333	-97.61667	19980114	9999	9999	5	0	0
GHCND:USC00412096	CRESSON 3 NW TX US	320	32.53333	-97.61667	19980115	9999	9999	0	0	0
GHCND:USC00412096	CRESSON 3 NW TX US	320	32.53333	-97.61667	19980116	9999	9999	0	0	0
GHCND:USC00412096	CRESSON 3 NW TX US	320	32.53333	-97.61667	19980117	9999	9999	0	0	0
GHCND:USC00412096	CRESSON 3 NW TX US	320	32.53333	-97.61667	19980118	9999	9999	0	0	0
GHCND:USC00412096	CRESSON 3 NW TX US	320	32.53333	-97.61667	19980119	9999	9999	0	0	0
GHCND:USC00412096	CRESSON 3 NW TX US	320	32.53333	-97.61667	19980120	9999	9999	0	0	0
GHCND:USC00412096	CRESSON 3 NW TX US	320	32.53333	-97.61667	19980121	9999	9999	20	0	0
GHCND:USC00412096	CRESSON 3 NW TX US	320	32.53333	-97.61667	19980122	9999	9999	0	0	0
GHCND:USC00412096	CRESSON 3 NW TX US	320	32.53333	-97.61667	19980123	9999	9999	0	0	0
GHCND:USC00412096	CRESSON 3 NW TX US	320	32.53333	-97.61667	19980124	9999	9999	0	0	0
GHCND:USC00412096	CRESSON 3 NW TX US	320	32.53333	-97.61667	19980125	9999	9999	0	0	0
GHCND:USC00412096	CRESSON 3 NW TX US	320	32.53333	-97.61667	19980126	9999	9999	0	0	0
GHCND:USC00412096	CRESSON 3 NW TX US	320	32.53333	-97.61667	19980127	9999	9999	0	0	0
GHCND:USC00412096	CRESSON 3 NW TX US	320	32.53333	-97.61667	19980128	9999	9999	0	0	0
GHCND:USC00412096	CRESSON 3 NW TX US	320	32.53333	-97.61667	19980129	9999	9999	0	0	0
GHCND:USC00412096	CRESSON 3 NW TX US	320	32.53333	-97.61667	19980130	9999	9999	0	0	0
GHCND:USC00412096	CRESSON 3 NW TX US	320	32.53333	-97.61667	19980131	9999	9999	0	0	0
GHCND:USC00412096	CRESSON 3 NW TX US	320	32.53333	-97.61667	19980201	9999	9999	147	0	0
GHCND:USC00412096	CRESSON 3 NW TX US	320	32.53333	-97.61667	19980202	9999	9999	0	0	0
GHCND:USC00412096	CRESSON 3 NW TX US	320	32.53333	-97.61667	19980203	9999	9999	0	0	0
GHCND:USC00412096	CRESSON 3 NW TX US	320	32.53333	-97.61667	19980204	9999	9999	0	0	0
GHCND:USC00412096	CRESSON 3 NW TX US	320	32.53333	-97.61667	19980205	9999	9999	0	0	0
GHCND:USC00412096	CRESSON 3 NW TX US	320	32.53333	-97.61667	19980206	9999	9999	8	0	0
GHCND:USC00412096	CRESSON 3 NW TX US	320	32.53333	-97.61667	19980207	9999	9999	0	0	0
GHCND:USC00412096	CRESSON 3 NW TX US	320	32.53333	-97.61667	19980208	9999	9999	0	0	0
GHCND:USC00412096	CRESSON 3 NW TX US	320	32.53333	-97.61667	19980209	9999	9999	0	0	0
GHCND:USC00412096	CRESSON 3 NW TX US	320	32.53333	-97.61667	19980210	9999	9999	0	0	0
GHCND:USC00412096	CRESSON 3 NW TX US	320	32.53333	-97.61667	19980211	9999	9999	25	0	0

STATION	STATION_NAME	ELEVATION	LATITUDE	LONGITUDE	DATE	DAPR	MDPR	PRCP	SNOW	SNWD	
GHCND:USC00412096	CRESSON 3 NW TX US	320	32.53333	-97.61667	19980212	9999	9999	0	0	0	
GHCND:USC00412096	CRESSON 3 NW TX US	320	32.53333	-97.61667	19980213	9999	9999	53	0	0	
GHCND:USC00412096	CRESSON 3 NW TX US	320	32.53333	-97.61667	19980214	9999	9999	0	0	0	
GHCND:USC00412096	CRESSON 3 NW TX US	320	32.53333	-97.61667	19980215	9999	9999	0	0	0	
GHCND:USC00412096	CRESSON 3 NW TX US	320	32.53333	-97.61667	19980216	9999	9999	30	0	0	
GHCND:USC00412096	CRESSON 3 NW TX US	320	32.53333	-97.61667	19980217	9999	9999	38	0	0	
GHCND:USC00412096	CRESSON 3 NW TX US	320	32.53333	-97.61667	19980218	9999	9999	5	0	0	
GHCND:USC00412096	CRESSON 3 NW TX US	320	32.53333	-97.61667	19980219	9999	9999	48	0	0	
GHCND:USC00412096	CRESSON 3 NW TX US	320	32.53333	-97.61667	19980220	9999	9999	5	0	0	
GHCND:USC00412096	CRESSON 3 NW TX US	320	32.53333	-97.61667	19980221	9999	9999	0	0	0	
GHCND:USC00412096	CRESSON 3 NW TX US	320	32.53333	-97.61667	19980222	9999	9999	424	0	0	
GHCND:USC00412096	CRESSON 3 NW TX US	320	32.53333	-97.61667	19980223	9999	9999	0	0	0	
GHCND:USC00412096	CRESSON 3 NW TX US	320	32.53333	-97.61667	19980224	9999	9999	0	0	0	
GHCND:USC00412096	CRESSON 3 NW TX US	320	32.53333	-97.61667	19980225	9999	9999	0	0	0	
GHCND:USC00412096	CRESSON 3 NW TX US	320	32.53333	-97.61667	19980226	9999	9999	267	0	0	
GHCND:USC00412096	CRESSON 3 NW TX US	320	32.53333	-97.61667	19980227	9999	9999	0	0	0	
GHCND:USC00412096	CRESSON 3 NW TX US	320	32.53333	-97.61667	19980228	9999	9999	0	0	0	
GHCND:USC00412096	CRESSON 3 NW TX US	320	32.53333	-97.61667	19980301	9999	9999	0	0	0	
GHCND:USC00412096	CRESSON 3 NW TX US	320	32.53333	-97.61667	19980302	9999	9999	0	0	0	
GHCND:USC00412096	CRESSON 3 NW TX US	320	32.53333	-97.61667	19980303	9999	9999	0	0	0	
GHCND:USC00412096	CRESSON 3 NW TX US	320	32.53333	-97.61667	19980304	9999	9999	0	0	0	
GHCND:USC00412096	CRESSON 3 NW TX US	320	32.53333	-97.61667	19980305	9999	9999	0	0	0	
GHCND:USC00412096	CRESSON 3 NW TX US	320	32.53333	-97.61667	19980306	9999	9999	0	0	0	
GHCND:USC00412096	CRESSON 3 NW TX US	320	32.53333	-97.61667	19980307	9999	9999	86	0	0	
GHCND:USC00412096	CRESSON 3 NW TX US	320	32.53333	-97.61667	19980308	9999	9999	94	0	0	
GHCND:USC00412096	CRESSON 3 NW TX US	320	32.53333	-97.61667	19980309	9999	9999	5	0	0	
GHCND:USC00412096	CRESSON 3 NW TX US	320	32.53333	-97.61667	19980310	9999	9999	0	0	0	
GHCND:USC00412096	CRESSON 3 NW TX US	320	32.53333	-97.61667	19980311	9999	9999	0	0	0	
GHCND:USC00412096	CRESSON 3 NW TX US	320	32.53333	-97.61667	19980312	9999	9999	0	0	0	
GHCND:USC00412096	CRESSON 3 NW TX US	320	32.53333	-97.61667	19980313	9999	9999	0	0	0	
GHCND:USC00412096	CRESSON 3 NW TX US	320	32.53333	-97.61667	19980314	9999	9999	18	0	0	
GHCND:USC00412096	CRESSON 3 NW TX US	320	32.53333	-97.61667	19980315	9999	9999	152	0	0	
GHCND:USC00412096	CRESSON 3 NW TX US	320	32.53333	-97.61667	19980316	9999	9999	978	0	0	
GHCND:USC00412096	CRESSON 3 NW TX US	320	32.53333	-97.61667	19980317	9999	9999	10	0	0	
GHCND:USC00412096	CRESSON 3 NW TX US	320	32.53333	-97.61667	19980318	9999	9999	25	0	0	
GHCND:USC00412096	CRESSON 3 NW TX US	320	32.53333	-97.61667	19980319	9999	9999	0	0	0	
GHCND:USC00412096	CRESSON 3 NW TX US	320	32.53333	-97.61667	19980320	9999	9999	0	0	0	
GHCND:USC00412096	CRESSON 3 NW TX US	320	32.53333	-97.61667	19980321	9999	9999	0	0	0	
GHCND:USC00412096	CRESSON 3 NW TX US	320	32.53333	-97.61667	19980322	9999	9999	0	0	0	
GHCND:USC00412096	CRESSON 3 NW TX US	320	32.53333	-97.61667	19980323	9999	9999	0	0	0	
GHCND:USC00412096	CRESSON 3 NW TX US	320	32.53333	-97.61667	19980324	9999	9999	0	0	0	











STATION	STATION_NAME	ELEVATION	LATITUDE	LONGITUDE	DATE	DAPR	MDPR	PRCP	SNOW		
									SNOW	SNWD	
GHCND:USC00412096	CRESSON 3 NW TX US	320	32.53333	-97.61667	19980905	9999	9999	0	0	0	
GHCND:USC00412096	CRESSON 3 NW TX US	320	32.53333	-97.61667	19980906	9999	9999	0	0	0	
GHCND:USC00412096	CRESSON 3 NW TX US	320	32.53333	-97.61667	19980907	9999	9999	0	0	0	
GHCND:USC00412096	CRESSON 3 NW TX US	320	32.53333	-97.61667	19980908	9999	9999	0	0	0	
GHCND:USC00412096	CRESSON 3 NW TX US	320	32.53333	-97.61667	19980909	9999	9999	0	0	0	
GHCND:USC00412096	CRESSON 3 NW TX US	320	32.53333	-97.61667	19980910	9999	9999	0	0	0	
GHCND:USC00412096	CRESSON 3 NW TX US	320	32.53333	-97.61667	19980911	9999	9999	0	0	0	
GHCND:USC00412096	CRESSON 3 NW TX US	320	32.53333	-97.61667	19980912	9999	9999	145	0	0	
GHCND:USC00412096	CRESSON 3 NW TX US	320	32.53333	-97.61667	19980913	9999	9999	56	0	0	
GHCND:USC00412096	CRESSON 3 NW TX US	320	32.53333	-97.61667	19980914	9999	9999	8	0	0	
GHCND:USC00412096	CRESSON 3 NW TX US	320	32.53333	-97.61667	19980915	9999	9999	0	0	0	
GHCND:USC00412096	CRESSON 3 NW TX US	320	32.53333	-97.61667	19980916	9999	9999	203	0	0	
GHCND:USC00412096	CRESSON 3 NW TX US	320	32.53333	-97.61667	19980917	9999	9999	18	0	0	
GHCND:USC00412096	CRESSON 3 NW TX US	320	32.53333	-97.61667	19980918	9999	9999	10	0	0	
GHCND:USC00412096	CRESSON 3 NW TX US	320	32.53333	-97.61667	19980919	9999	9999	0	0	0	
GHCND:USC00412096	CRESSON 3 NW TX US	320	32.53333	-97.61667	19980920	9999	9999	0	0	0	
GHCND:USC00412096	CRESSON 3 NW TX US	320	32.53333	-97.61667	19980921	9999	9999	0	0	0	
GHCND:USC00412096	CRESSON 3 NW TX US	320	32.53333	-97.61667	19980922	9999	9999	0	0	0	
GHCND:USC00412096	CRESSON 3 NW TX US	320	32.53333	-97.61667	19980923	9999	9999	0	0	0	
GHCND:USC00412096	CRESSON 3 NW TX US	320	32.53333	-97.61667	19980924	9999	9999	3	0	0	
GHCND:USC00412096	CRESSON 3 NW TX US	320	32.53333	-97.61667	19980925	9999	9999	0	0	0	
GHCND:USC00412096	CRESSON 3 NW TX US	320	32.53333	-97.61667	19980926	9999	9999	0	0	0	
GHCND:USC00412096	CRESSON 3 NW TX US	320	32.53333	-97.61667	19980927	9999	9999	0	0	0	
GHCND:USC00412096	CRESSON 3 NW TX US	320	32.53333	-97.61667	19980928	9999	9999	0	0	0	
GHCND:USC00412096	CRESSON 3 NW TX US	320	32.53333	-97.61667	19980929	9999	9999	0	0	0	
GHCND:USC00412096	CRESSON 3 NW TX US	320	32.53333	-97.61667	19980930	9999	9999	0	0	0	
GHCND:USC00412096	CRESSON 3 NW TX US	320	32.53333	-97.61667	19981001	9999	9999	0	0	9999	
GHCND:USC00412096	CRESSON 3 NW TX US	320	32.53333	-97.61667	19981002	9999	9999	13	0	9999	
GHCND:USC00412096	CRESSON 3 NW TX US	320	32.53333	-97.61667	19981003	9999	9999	135	0	9999	
GHCND:USC00412096	CRESSON 3 NW TX US	320	32.53333	-97.61667	19981004	9999	9999	0	0	9999	
GHCND:USC00412096	CRESSON 3 NW TX US	320	32.53333	-97.61667	19981005	9999	9999	0	0	9999	
GHCND:USC00412096	CRESSON 3 NW TX US	320	32.53333	-97.61667	19981006	9999	9999	241	0	9999	
GHCND:USC00412096	CRESSON 3 NW TX US	320	32.53333	-97.61667	19981007	9999	9999	0	0	9999	
GHCND:USC00412096	CRESSON 3 NW TX US	320	32.53333	-97.61667	19981008	9999	9999	0	0	9999	
GHCND:USC00412096	CRESSON 3 NW TX US	320	32.53333	-97.61667	19981009	9999	9999	0	0	9999	
GHCND:USC00412096	CRESSON 3 NW TX US	320	32.53333	-97.61667	19981010	9999	9999	0	0	9999	
GHCND:USC00412096	CRESSON 3 NW TX US	320	32.53333	-97.61667	19981011	9999	9999	0	0	9999	
GHCND:USC00412096	CRESSON 3 NW TX US	320	32.53333	-97.61667	19981012	9999	9999	0	0	9999	
GHCND:USC00412096	CRESSON 3 NW TX US	320	32.53333	-97.61667	19981013	9999	9999	0	0	9999	
GHCND:USC00412096	CRESSON 3 NW TX US	320	32.53333	-97.61667	19981014	9999	9999	0	0	9999	
GHCND:USC00412096	CRESSON 3 NW TX US	320	32.53333	-97.61667	19981015	9999	9999	0	0	9999	

STATION	STATION_NAME	ELEVATION	LATITUDE	LONGITUDE	DATE	DAPR	MDPR	PRCP	SNOW	SNWD
GHCND:USC00412096	CRESSON 3 NW TX US	320	32.53333	-97.61667	19981016	9999	9999	0	0	9999
GHCND:USC00412096	CRESSON 3 NW TX US	320	32.53333	-97.61667	19981017	9999	9999	0	0	9999
GHCND:USC00412096	CRESSON 3 NW TX US	320	32.53333	-97.61667	19981018	9999	9999	127	0	9999
GHCND:USC00412096	CRESSON 3 NW TX US	320	32.53333	-97.61667	19981019	9999	9999	0	0	9999
GHCND:USC00412096	CRESSON 3 NW TX US	320	32.53333	-97.61667	19981020	9999	9999	0	0	9999
GHCND:USC00412096	CRESSON 3 NW TX US	320	32.53333	-97.61667	19981021	9999	9999	157	0	9999
GHCND:USC00412096	CRESSON 3 NW TX US	320	32.53333	-97.61667	19981022	9999	9999	0	0	9999
GHCND:USC00412096	CRESSON 3 NW TX US	320	32.53333	-97.61667	19981023	9999	9999	0	0	9999
GHCND:USC00412096	CRESSON 3 NW TX US	320	32.53333	-97.61667	19981024	9999	9999	0	0	9999
GHCND:USC00412096	CRESSON 3 NW TX US	320	32.53333	-97.61667	19981025	9999	9999	0	0	9999
GHCND:USC00412096	CRESSON 3 NW TX US	320	32.53333	-97.61667	19981026	9999	9999	0	0	9999
GHCND:USC00412096	CRESSON 3 NW TX US	320	32.53333	-97.61667	19981027	9999	9999	0	0	9999
GHCND:USC00412096	CRESSON 3 NW TX US	320	32.53333	-97.61667	19981028	9999	9999	0	0	9999
GHCND:USC00412096	CRESSON 3 NW TX US	320	32.53333	-97.61667	19981029	9999	9999	0	0	9999
GHCND:USC00412096	CRESSON 3 NW TX US	320	32.53333	-97.61667	19981030	9999	9999	8	0	9999
GHCND:USC00412096	CRESSON 3 NW TX US	320	32.53333	-97.61667	19981031	9999	9999	0	0	9999
GHCND:USC00412096	CRESSON 3 NW TX US	320	32.53333	-97.61667	19981101	9999	9999	257	0	0
GHCND:USC00412096	CRESSON 3 NW TX US	320	32.53333	-97.61667	19981102	9999	9999	41	0	0
GHCND:USC00412096	CRESSON 3 NW TX US	320	32.53333	-97.61667	19981103	9999	9999	0	0	0
GHCND:USC00412096	CRESSON 3 NW TX US	320	32.53333	-97.61667	19981104	9999	9999	0	0	0
GHCND:USC00412096	CRESSON 3 NW TX US	320	32.53333	-97.61667	19981105	9999	9999	0	0	0
GHCND:USC00412096	CRESSON 3 NW TX US	320	32.53333	-97.61667	19981106	9999	9999	0	0	0
GHCND:USC00412096	CRESSON 3 NW TX US	320	32.53333	-97.61667	19981107	9999	9999	18	0	0
GHCND:USC00412096	CRESSON 3 NW TX US	320	32.53333	-97.61667	19981108	9999	9999	8	0	0
GHCND:USC00412096	CRESSON 3 NW TX US	320	32.53333	-97.61667	19981109	9999	9999	5	0	0
GHCND:USC00412096	CRESSON 3 NW TX US	320	32.53333	-97.61667	19981110	9999	9999	84	0	0
GHCND:USC00412096	CRESSON 3 NW TX US	320	32.53333	-97.61667	19981111	9999	9999	0	0	0
GHCND:USC00412096	CRESSON 3 NW TX US	320	32.53333	-97.61667	19981112	9999	9999	0	0	0
GHCND:USC00412096	CRESSON 3 NW TX US	320	32.53333	-97.61667	19981113	9999	9999	739	0	0
GHCND:USC00412096	CRESSON 3 NW TX US	320	32.53333	-97.61667	19981114	9999	9999	13	0	0
GHCND:USC00412096	CRESSON 3 NW TX US	320	32.53333	-97.61667	19981115	9999	9999	3	0	0
GHCND:USC00412096	CRESSON 3 NW TX US	320	32.53333	-97.61667	19981116	9999	9999	5	0	0
GHCND:USC00412096	CRESSON 3 NW TX US	320	32.53333	-97.61667	19981117	9999	9999	0	0	0
GHCND:USC00412096	CRESSON 3 NW TX US	320	32.53333	-97.61667	19981118	9999	9999	5	0	0
GHCND:USC00412096	CRESSON 3 NW TX US	320	32.53333	-97.61667	19981119	9999	9999	0	0	0
GHCND:USC00412096	CRESSON 3 NW TX US	320	32.53333	-97.61667	19981120	9999	9999	0	0	0
GHCND:USC00412096	CRESSON 3 NW TX US	320	32.53333	-97.61667	19981121	9999	9999	0	0	0
GHCND:USC00412096	CRESSON 3 NW TX US	320	32.53333	-97.61667	19981122	9999	9999	0	0	0
GHCND:USC00412096	CRESSON 3 NW TX US	320	32.53333	-97.61667	19981123	9999	9999	0	0	0
GHCND:USC00412096	CRESSON 3 NW TX US	320	32.53333	-97.61667	19981124	9999	9999	0	0	0
GHCND:USC00412096	CRESSON 3 NW TX US	320	32.53333	-97.61667	19981125	9999	9999	0	0	0

STATION	STATION_NAME	ELEVATION	LATITUDE	LONGITUDE	DATE	DAPR	MDPR	PRCP	SNOW	SNWD	
GHCND:USC00412096	CRESSON 3 NW TX US	320	32.53333	-97.61667	19981126	9999	9999	0	0	0	
GHCND:USC00412096	CRESSON 3 NW TX US	320	32.53333	-97.61667	19981127	9999	9999	0	0	0	
GHCND:USC00412096	CRESSON 3 NW TX US	320	32.53333	-97.61667	19981128	9999	9999	0	0	0	
GHCND:USC00412096	CRESSON 3 NW TX US	320	32.53333	-97.61667	19981129	9999	9999	0	0	0	
GHCND:USC00412096	CRESSON 3 NW TX US	320	32.53333	-97.61667	19981130	9999	9999	147	0	0	
GHCND:USC00412096	CRESSON 3 NW TX US	320	32.53333	-97.61667	19981201	9999	9999	0	0	0	
GHCND:USC00412096	CRESSON 3 NW TX US	320	32.53333	-97.61667	19981202	9999	9999	0	0	0	
GHCND:USC00412096	CRESSON 3 NW TX US	320	32.53333	-97.61667	19981203	9999	9999	0	0	0	
GHCND:USC00412096	CRESSON 3 NW TX US	320	32.53333	-97.61667	19981204	9999	9999	295	0	0	
GHCND:USC00412096	CRESSON 3 NW TX US	320	32.53333	-97.61667	19981205	9999	9999	0	0	0	
GHCND:USC00412096	CRESSON 3 NW TX US	320	32.53333	-97.61667	19981206	9999	9999	0	0	0	
GHCND:USC00412096	CRESSON 3 NW TX US	320	32.53333	-97.61667	19981207	9999	9999	10	0	0	
GHCND:USC00412096	CRESSON 3 NW TX US	320	32.53333	-97.61667	19981208	9999	9999	20	0	0	
GHCND:USC00412096	CRESSON 3 NW TX US	320	32.53333	-97.61667	19981209	9999	9999	0	0	0	
GHCND:USC00412096	CRESSON 3 NW TX US	320	32.53333	-97.61667	19981210	9999	9999	58	0	0	
GHCND:USC00412096	CRESSON 3 NW TX US	320	32.53333	-97.61667	19981211	9999	9999	208	0	0	
GHCND:USC00412096	CRESSON 3 NW TX US	320	32.53333	-97.61667	19981212	9999	9999	155	0	0	
GHCND:USC00412096	CRESSON 3 NW TX US	320	32.53333	-97.61667	19981213	9999	9999	0	0	0	
GHCND:USC00412096	CRESSON 3 NW TX US	320	32.53333	-97.61667	19981214	9999	9999	0	0	0	
GHCND:USC00412096	CRESSON 3 NW TX US	320	32.53333	-97.61667	19981215	9999	9999	0	0	0	
GHCND:USC00412096	CRESSON 3 NW TX US	320	32.53333	-97.61667	19981216	9999	9999	0	0	0	
GHCND:USC00412096	CRESSON 3 NW TX US	320	32.53333	-97.61667	19981217	9999	9999	0	0	0	
GHCND:USC00412096	CRESSON 3 NW TX US	320	32.53333	-97.61667	19981218	9999	9999	0	0	0	
GHCND:USC00412096	CRESSON 3 NW TX US	320	32.53333	-97.61667	19981219	9999	9999	173	0	0	
GHCND:USC00412096	CRESSON 3 NW TX US	320	32.53333	-97.61667	19981220	9999	9999	8	0	0	
GHCND:USC00412096	CRESSON 3 NW TX US	320	32.53333	-97.61667	19981221	9999	9999	8	0	0	
GHCND:USC00412096	CRESSON 3 NW TX US	320	32.53333	-97.61667	19981222	9999	9999	0	0	0	
GHCND:USC00412096	CRESSON 3 NW TX US	320	32.53333	-97.61667	19981223	9999	9999	0	0	0	
GHCND:USC00412096	CRESSON 3 NW TX US	320	32.53333	-97.61667	19981224	9999	9999	0	0	0	
GHCND:USC00412096	CRESSON 3 NW TX US	320	32.53333	-97.61667	19981225	9999	9999	0	0	0	
GHCND:USC00412096	CRESSON 3 NW TX US	320	32.53333	-97.61667	19981226	9999	9999	0	0	0	
GHCND:USC00412096	CRESSON 3 NW TX US	320	32.53333	-97.61667	19981227	9999	9999	0	0	0	
GHCND:USC00412096	CRESSON 3 NW TX US	320	32.53333	-97.61667	19981228	9999	9999	0	0	0	
GHCND:USC00412096	CRESSON 3 NW TX US	320	32.53333	-97.61667	19981229	9999	9999	0	0	0	
GHCND:USC00412096	CRESSON 3 NW TX US	320	32.53333	-97.61667	19981230	9999	9999	0	0	0	
GHCND:USC00412096	CRESSON 3 NW TX US	320	32.53333	-97.61667	19981231	9999	9999	0	0	0	
GHCND:USC00412096	CRESSON 3 NW TX US	320	32.53333	-97.61667	19990101	9999	9999	0	0	0	
GHCND:USC00412096	CRESSON 3 NW TX US	320	32.53333	-97.61667	19990102	9999	9999	5	0	0	
GHCND:USC00412096	CRESSON 3 NW TX US	320	32.53333	-97.61667	19990103	9999	9999	0	0	0	
GHCND:USC00412096	CRESSON 3 NW TX US	320	32.53333	-97.61667	19990104	9999	9999	0	0	0	
GHCND:USC00412096	CRESSON 3 NW TX US	320	32.53333	-97.61667	19990105	9999	9999	0	0	0	





STATION	STATION_NAME	ELEVATION	LATITUDE	LONGITUDE	DATE	DAPR	MDPR	PRCP	SNOW	SNWD
GHCND:USC00412096	CRESSON 3 NW TX US	320	32.53333	-97.61667	19990216	9999	9999	0	0	0
GHCND:USC00412096	CRESSON 3 NW TX US	320	32.53333	-97.61667	19990217	9999	9999	0	0	0
GHCND:USC00412096	CRESSON 3 NW TX US	320	32.53333	-97.61667	19990218	9999	9999	0	0	0
GHCND:USC00412096	CRESSON 3 NW TX US	320	32.53333	-97.61667	19990219	9999	9999	0	0	0
GHCND:USC00412096	CRESSON 3 NW TX US	320	32.53333	-97.61667	19990220	9999	9999	0	0	0
GHCND:USC00412096	CRESSON 3 NW TX US	320	32.53333	-97.61667	19990221	9999	9999	20	0	0
GHCND:USC00412096	CRESSON 3 NW TX US	320	32.53333	-97.61667	19990222	9999	9999	0	0	0
GHCND:USC00412096	CRESSON 3 NW TX US	320	32.53333	-97.61667	19990223	9999	9999	0	0	0
GHCND:USC00412096	CRESSON 3 NW TX US	320	32.53333	-97.61667	19990224	9999	9999	0	0	0
GHCND:USC00412096	CRESSON 3 NW TX US	320	32.53333	-97.61667	19990225	9999	9999	0	0	0
GHCND:USC00412096	CRESSON 3 NW TX US	320	32.53333	-97.61667	19990226	9999	9999	0	0	0
GHCND:USC00412096	CRESSON 3 NW TX US	320	32.53333	-97.61667	19990227	9999	9999	0	0	0
GHCND:USC00412096	CRESSON 3 NW TX US	320	32.53333	-97.61667	19990228	9999	9999	0	0	0
GHCND:USC00412096	CRESSON 3 NW TX US	320	32.53333	-97.61667	19990301	9999	9999	0	0	0
GHCND:USC00412096	CRESSON 3 NW TX US	320	32.53333	-97.61667	19990302	9999	9999	0	0	0
GHCND:USC00412096	CRESSON 3 NW TX US	320	32.53333	-97.61667	19990303	9999	9999	0	0	0
GHCND:USC00412096	CRESSON 3 NW TX US	320	32.53333	-97.61667	19990304	9999	9999	0	0	0
GHCND:USC00412096	CRESSON 3 NW TX US	320	32.53333	-97.61667	19990305	9999	9999	0	0	0
GHCND:USC00412096	CRESSON 3 NW TX US	320	32.53333	-97.61667	19990306	9999	9999	0	0	0
GHCND:USC00412096	CRESSON 3 NW TX US	320	32.53333	-97.61667	19990307	9999	9999	0	0	0
GHCND:USC00412096	CRESSON 3 NW TX US	320	32.53333	-97.61667	19990308	9999	9999	38	0	0
GHCND:USC00412096	CRESSON 3 NW TX US	320	32.53333	-97.61667	19990309	9999	9999	323	0	0
GHCND:USC00412096	CRESSON 3 NW TX US	320	32.53333	-97.61667	19990310	9999	9999	0	0	0
GHCND:USC00412096	CRESSON 3 NW TX US	320	32.53333	-97.61667	19990311	9999	9999	0	0	0
GHCND:USC00412096	CRESSON 3 NW TX US	320	32.53333	-97.61667	19990312	9999	9999	25	0	0
GHCND:USC00412096	CRESSON 3 NW TX US	320	32.53333	-97.61667	19990313	9999	9999	43	0	0
GHCND:USC00412096	CRESSON 3 NW TX US	320	32.53333	-97.61667	19990314	9999	9999	0	0	0
GHCND:USC00412096	CRESSON 3 NW TX US	320	32.53333	-97.61667	19990315	9999	9999	0	0	0
GHCND:USC00412096	CRESSON 3 NW TX US	320	32.53333	-97.61667	19990316	9999	9999	0	0	0
GHCND:USC00412096	CRESSON 3 NW TX US	320	32.53333	-97.61667	19990317	9999	9999	0	0	0
GHCND:USC00412096	CRESSON 3 NW TX US	320	32.53333	-97.61667	19990318	9999	9999	0	0	0
GHCND:USC00412096	CRESSON 3 NW TX US	320	32.53333	-97.61667	19990319	9999	9999	155	0	0
GHCND:USC00412096	CRESSON 3 NW TX US	320	32.53333	-97.61667	19990320	9999	9999	0	0	0
GHCND:USC00412096	CRESSON 3 NW TX US	320	32.53333	-97.61667	19990321	9999	9999	0	0	0
GHCND:USC00412096	CRESSON 3 NW TX US	320	32.53333	-97.61667	19990322	9999	9999	0	0	0
GHCND:USC00412096	CRESSON 3 NW TX US	320	32.53333	-97.61667	19990323	9999	9999	0	0	0
GHCND:USC00412096	CRESSON 3 NW TX US	320	32.53333	-97.61667	19990324	9999	9999	0	0	0
GHCND:USC00412096	CRESSON 3 NW TX US	320	32.53333	-97.61667	19990325	9999	9999	0	0	0
GHCND:USC00412096	CRESSON 3 NW TX US	320	32.53333	-97.61667	19990326	9999	9999	0	0	0
GHCND:USC00412096	CRESSON 3 NW TX US	320	32.53333	-97.61667	19990327	9999	9999	0	0	0
GHCND:USC00412096	CRESSON 3 NW TX US	320	32.53333	-97.61667	19990328	9999	9999	89	0	0

STATION	STATION_NAME	ELEVATION	LATITUDE	LONGITUDE	DATE	DAPR	MDPR	PRCP	SNOW	SNWD
GHCND:USC00412096	CRESSON 3 NW TX US	320	32.53333	-97.61667	19990329	9999	9999	3	0	0
GHCND:USC00412096	CRESSON 3 NW TX US	320	32.53333	-97.61667	19990330	9999	9999	8	0	0
GHCND:USC00412096	CRESSON 3 NW TX US	320	32.53333	-97.61667	19990331	9999	9999	0	0	0
GHCND:USC00412096	CRESSON 3 NW TX US	320	32.53333	-97.61667	19990401	9999	9999	0	0	0
GHCND:USC00412096	CRESSON 3 NW TX US	320	32.53333	-97.61667	19990402	9999	9999	0	0	0
GHCND:USC00412096	CRESSON 3 NW TX US	320	32.53333	-97.61667	19990403	9999	9999	48	0	0
GHCND:USC00412096	CRESSON 3 NW TX US	320	32.53333	-97.61667	19990404	9999	9999	307	0	0
GHCND:USC00412096	CRESSON 3 NW TX US	320	32.53333	-97.61667	19990405	9999	9999	0	0	0
GHCND:USC00412096	CRESSON 3 NW TX US	320	32.53333	-97.61667	19990406	9999	9999	0	0	0
GHCND:USC00412096	CRESSON 3 NW TX US	320	32.53333	-97.61667	19990407	9999	9999	0	0	0
GHCND:USC00412096	CRESSON 3 NW TX US	320	32.53333	-97.61667	19990408	9999	9999	0	0	0
GHCND:USC00412096	CRESSON 3 NW TX US	320	32.53333	-97.61667	19990409	9999	9999	0	0	0
GHCND:USC00412096	CRESSON 3 NW TX US	320	32.53333	-97.61667	19990410	9999	9999	0	0	0
GHCND:USC00412096	CRESSON 3 NW TX US	320	32.53333	-97.61667	19990411	9999	9999	0	0	0
GHCND:USC00412096	CRESSON 3 NW TX US	320	32.53333	-97.61667	19990412	9999	9999	0	0	0
GHCND:USC00412096	CRESSON 3 NW TX US	320	32.53333	-97.61667	19990413	9999	9999	0	0	0
GHCND:USC00412096	CRESSON 3 NW TX US	320	32.53333	-97.61667	19990414	9999	9999	127	0	0
GHCND:USC00412096	CRESSON 3 NW TX US	320	32.53333	-97.61667	19990415	9999	9999	0	0	0
GHCND:USC00412096	CRESSON 3 NW TX US	320	32.53333	-97.61667	19990416	9999	9999	0	0	0
GHCND:USC00412096	CRESSON 3 NW TX US	320	32.53333	-97.61667	19990417	9999	9999	0	0	0
GHCND:USC00412096	CRESSON 3 NW TX US	320	32.53333	-97.61667	19990418	9999	9999	0	0	0
GHCND:USC00412096	CRESSON 3 NW TX US	320	32.53333	-97.61667	19990419	9999	9999	0	0	0
GHCND:USC00412096	CRESSON 3 NW TX US	320	32.53333	-97.61667	19990420	9999	9999	0	0	0
GHCND:USC00412096	CRESSON 3 NW TX US	320	32.53333	-97.61667	19990421	9999	9999	0	0	0
GHCND:USC00412096	CRESSON 3 NW TX US	320	32.53333	-97.61667	19990422	9999	9999	0	0	0
GHCND:USC00412096	CRESSON 3 NW TX US	320	32.53333	-97.61667	19990423	9999	9999	0	0	0
GHCND:USC00412096	CRESSON 3 NW TX US	320	32.53333	-97.61667	19990424	9999	9999	0	0	0
GHCND:USC00412096	CRESSON 3 NW TX US	320	32.53333	-97.61667	19990425	9999	9999	3	0	0
GHCND:USC00412096	CRESSON 3 NW TX US	320	32.53333	-97.61667	19990426	9999	9999	0	0	0
GHCND:USC00412096	CRESSON 3 NW TX US	320	32.53333	-97.61667	19990427	9999	9999	130	0	0
GHCND:USC00412096	CRESSON 3 NW TX US	320	32.53333	-97.61667	19990428	9999	9999	0	0	0
GHCND:USC00412096	CRESSON 3 NW TX US	320	32.53333	-97.61667	19990429	9999	9999	0	0	0
GHCND:USC00412096	CRESSON 3 NW TX US	320	32.53333	-97.61667	19990430	9999	9999	0	0	0
GHCND:USC00412096	CRESSON 3 NW TX US	320	32.53333	-97.61667	19990501	9999	9999	0	0	0
GHCND:USC00412096	CRESSON 3 NW TX US	320	32.53333	-97.61667	19990502	9999	9999	0	0	0
GHCND:USC00412096	CRESSON 3 NW TX US	320	32.53333	-97.61667	19990503	9999	9999	246	0	0
GHCND:USC00412096	CRESSON 3 NW TX US	320	32.53333	-97.61667	19990504	9999	9999	127	0	0
GHCND:USC00412096	CRESSON 3 NW TX US	320	32.53333	-97.61667	19990505	9999	9999	86	0	0
GHCND:USC00412096	CRESSON 3 NW TX US	320	32.53333	-97.61667	19990506	9999	9999	0	0	0
GHCND:USC00412096	CRESSON 3 NW TX US	320	32.53333	-97.61667	19990507	9999	9999	0	0	0
GHCND:USC00412096	CRESSON 3 NW TX US	320	32.53333	-97.61667	19990508	9999	9999	0	0	0

STATION	STATION_NAME	ELEVATION	LATITUDE	LONGITUDE	DATE	DAPR	MDPR	PRCP	SNOW	SNWD
GHCND:USC00412096	CRESSON 3 NW TX US	320	32.53333	-97.61667	19990509	9999	9999	0	0	0
GHCND:USC00412096	CRESSON 3 NW TX US	320	32.53333	-97.61667	19990510	9999	9999	140	0	0
GHCND:USC00412096	CRESSON 3 NW TX US	320	32.53333	-97.61667	19990511	9999	9999	0	0	0
GHCND:USC00412096	CRESSON 3 NW TX US	320	32.53333	-97.61667	19990512	9999	9999	5	0	0
GHCND:USC00412096	CRESSON 3 NW TX US	320	32.53333	-97.61667	19990513	9999	9999	0	0	0
GHCND:USC00412096	CRESSON 3 NW TX US	320	32.53333	-97.61667	19990514	9999	9999	0	0	0
GHCND:USC00412096	CRESSON 3 NW TX US	320	32.53333	-97.61667	19990515	9999	9999	8	0	0
GHCND:USC00412096	CRESSON 3 NW TX US	320	32.53333	-97.61667	19990516	9999	9999	0	0	0
GHCND:USC00412096	CRESSON 3 NW TX US	320	32.53333	-97.61667	19990517	9999	9999	0	0	0
GHCND:USC00412096	CRESSON 3 NW TX US	320	32.53333	-97.61667	19990518	9999	9999	76	0	0
GHCND:USC00412096	CRESSON 3 NW TX US	320	32.53333	-97.61667	19990519	9999	9999	0	0	0
GHCND:USC00412096	CRESSON 3 NW TX US	320	32.53333	-97.61667	19990520	9999	9999	0	0	0
GHCND:USC00412096	CRESSON 3 NW TX US	320	32.53333	-97.61667	19990521	9999	9999	0	0	0
GHCND:USC00412096	CRESSON 3 NW TX US	320	32.53333	-97.61667	19990522	9999	9999	0	0	0
GHCND:USC00412096	CRESSON 3 NW TX US	320	32.53333	-97.61667	19990523	9999	9999	0	0	0
GHCND:USC00412096	CRESSON 3 NW TX US	320	32.53333	-97.61667	19990524	9999	9999	0	0	0
GHCND:USC00412096	CRESSON 3 NW TX US	320	32.53333	-97.61667	19990525	9999	9999	0	0	0
GHCND:USC00412096	CRESSON 3 NW TX US	320	32.53333	-97.61667	19990526	9999	9999	193	0	0
GHCND:USC00412096	CRESSON 3 NW TX US	320	32.53333	-97.61667	19990527	9999	9999	13	0	0
GHCND:USC00412096	CRESSON 3 NW TX US	320	32.53333	-97.61667	19990528	9999	9999	119	0	0
GHCND:USC00412096	CRESSON 3 NW TX US	320	32.53333	-97.61667	19990529	9999	9999	13	0	0
GHCND:USC00412096	CRESSON 3 NW TX US	320	32.53333	-97.61667	19990530	9999	9999	201	0	0
GHCND:USC00412096	CRESSON 3 NW TX US	320	32.53333	-97.61667	19990531	9999	9999	0	0	0
GHCND:USC00412096	CRESSON 3 NW TX US	320	32.53333	-97.61667	19990601	9999	9999	13	0	0
GHCND:USC00412096	CRESSON 3 NW TX US	320	32.53333	-97.61667	19990602	9999	9999	0	0	0
GHCND:USC00412096	CRESSON 3 NW TX US	320	32.53333	-97.61667	19990603	9999	9999	0	0	0
GHCND:USC00412096	CRESSON 3 NW TX US	320	32.53333	-97.61667	19990604	9999	9999	0	0	0
GHCND:USC00412096	CRESSON 3 NW TX US	320	32.53333	-97.61667	19990605	9999	9999	0	0	0
GHCND:USC00412096	CRESSON 3 NW TX US	320	32.53333	-97.61667	19990606	9999	9999	0	0	0
GHCND:USC00412096	CRESSON 3 NW TX US	320	32.53333	-97.61667	19990607	9999	9999	0	0	0
GHCND:USC00412096	CRESSON 3 NW TX US	320	32.53333	-97.61667	19990608	9999	9999	0	0	0
GHCND:USC00412096	CRESSON 3 NW TX US	320	32.53333	-97.61667	19990609	9999	9999	0	0	0
GHCND:USC00412096	CRESSON 3 NW TX US	320	32.53333	-97.61667	19990610	9999	9999	0	0	0
GHCND:USC00412096	CRESSON 3 NW TX US	320	32.53333	-97.61667	19990611	9999	9999	269	0	0
GHCND:USC00412096	CRESSON 3 NW TX US	320	32.53333	-97.61667	19990612	9999	9999	18	0	0
GHCND:USC00412096	CRESSON 3 NW TX US	320	32.53333	-97.61667	19990613	9999	9999	28	0	0
GHCND:USC00412096	CRESSON 3 NW TX US	320	32.53333	-97.61667	19990614	9999	9999	0	0	0
GHCND:USC00412096	CRESSON 3 NW TX US	320	32.53333	-97.61667	19990615	9999	9999	0	0	0
GHCND:USC00412096	CRESSON 3 NW TX US	320	32.53333	-97.61667	19990616	9999	9999	0	0	0
GHCND:USC00412096	CRESSON 3 NW TX US	320	32.53333	-97.61667	19990617	9999	9999	0	0	0
GHCND:USC00412096	CRESSON 3 NW TX US	320	32.53333	-97.61667	19990618	9999	9999	0	0	0









STATION	STATION_NAME	ELEVATION	LATITUDE	LONGITUDE	DATE	DAPR	MDPR	PRCP	SNOW	SNWD	
GHCND:USC00412096	CRESSON 3 NW TX US	320	32.53333	-97.61667	19991130	9999	9999	0	0	0	
GHCND:USC00412096	CRESSON 3 NW TX US	320	32.53333	-97.61667	19991201	9999	9999	0	0	0	
GHCND:USC00412096	CRESSON 3 NW TX US	320	32.53333	-97.61667	19991202	9999	9999	0	0	0	
GHCND:USC00412096	CRESSON 3 NW TX US	320	32.53333	-97.61667	19991203	9999	9999	0	0	0	
GHCND:USC00412096	CRESSON 3 NW TX US	320	32.53333	-97.61667	19991204	9999	9999	8	0	0	
GHCND:USC00412096	CRESSON 3 NW TX US	320	32.53333	-97.61667	19991205	9999	9999	23	0	0	
GHCND:USC00412096	CRESSON 3 NW TX US	320	32.53333	-97.61667	19991206	9999	9999	0	0	0	
GHCND:USC00412096	CRESSON 3 NW TX US	320	32.53333	-97.61667	19991207	9999	9999	0	0	0	
GHCND:USC00412096	CRESSON 3 NW TX US	320	32.53333	-97.61667	19991208	9999	9999	0	0	0	
GHCND:USC00412096	CRESSON 3 NW TX US	320	32.53333	-97.61667	19991209	9999	9999	61	0	0	
GHCND:USC00412096	CRESSON 3 NW TX US	320	32.53333	-97.61667	19991210	9999	9999	0	0	0	
GHCND:USC00412096	CRESSON 3 NW TX US	320	32.53333	-97.61667	19991211	9999	9999	0	0	0	
GHCND:USC00412096	CRESSON 3 NW TX US	320	32.53333	-97.61667	19991212	9999	9999	406	0	0	
GHCND:USC00412096	CRESSON 3 NW TX US	320	32.53333	-97.61667	19991213	9999	9999	25	0	0	
GHCND:USC00412096	CRESSON 3 NW TX US	320	32.53333	-97.61667	19991214	9999	9999	0	0	0	
GHCND:USC00412096	CRESSON 3 NW TX US	320	32.53333	-97.61667	19991215	9999	9999	0	0	0	
GHCND:USC00412096	CRESSON 3 NW TX US	320	32.53333	-97.61667	19991216	9999	9999	0	0	0	
GHCND:USC00412096	CRESSON 3 NW TX US	320	32.53333	-97.61667	19991217	9999	9999	0	0	0	
GHCND:USC00412096	CRESSON 3 NW TX US	320	32.53333	-97.61667	19991218	9999	9999	0	0	0	
GHCND:USC00412096	CRESSON 3 NW TX US	320	32.53333	-97.61667	19991219	9999	9999	0	0	0	
GHCND:USC00412096	CRESSON 3 NW TX US	320	32.53333	-97.61667	19991220	9999	9999	0	0	0	
GHCND:USC00412096	CRESSON 3 NW TX US	320	32.53333	-97.61667	19991221	9999	9999	0	0	0	
GHCND:USC00412096	CRESSON 3 NW TX US	320	32.53333	-97.61667	19991222	9999	9999	0	0	0	
GHCND:USC00412096	CRESSON 3 NW TX US	320	32.53333	-97.61667	19991223	9999	9999	0	0	0	
GHCND:USC00412096	CRESSON 3 NW TX US	320	32.53333	-97.61667	19991224	9999	9999	0	0	0	
GHCND:USC00412096	CRESSON 3 NW TX US	320	32.53333	-97.61667	19991225	9999	9999	0	0	0	
GHCND:USC00412096	CRESSON 3 NW TX US	320	32.53333	-97.61667	19991226	9999	9999	0	0	0	
GHCND:USC00412096	CRESSON 3 NW TX US	320	32.53333	-97.61667	19991227	9999	9999	0	0	0	
GHCND:USC00412096	CRESSON 3 NW TX US	320	32.53333	-97.61667	19991228	9999	9999	0	0	0	
GHCND:USC00412096	CRESSON 3 NW TX US	320	32.53333	-97.61667	19991229	9999	9999	0	0	0	
GHCND:USC00412096	CRESSON 3 NW TX US	320	32.53333	-97.61667	19991230	9999	9999	0	0	0	
GHCND:USC00412096	CRESSON 3 NW TX US	320	32.53333	-97.61667	19991231	9999	9999	0	0	0	
GHCND:USC00412096	CRESSON 3 NW TX US	320	32.53333	-97.61667	20000101	9999	9999	0	0	0	
GHCND:USC00412096	CRESSON 3 NW TX US	320	32.53333	-97.61667	20000102	9999	9999	0	0	0	
GHCND:USC00412096	CRESSON 3 NW TX US	320	32.53333	-97.61667	20000103	9999	9999	0	0	0	
GHCND:USC00412096	CRESSON 3 NW TX US	320	32.53333	-97.61667	20000104	9999	9999	0	0	0	
GHCND:USC00412096	CRESSON 3 NW TX US	320	32.53333	-97.61667	20000105	9999	9999	0	0	0	
GHCND:USC00412096	CRESSON 3 NW TX US	320	32.53333	-97.61667	20000106	9999	9999	0	0	0	
GHCND:USC00412096	CRESSON 3 NW TX US	320	32.53333	-97.61667	20000107	9999	9999	0	0	0	
GHCND:USC00412096	CRESSON 3 NW TX US	320	32.53333	-97.61667	20000108	9999	9999	310	0	0	
GHCND:USC00412096	CRESSON 3 NW TX US	320	32.53333	-97.61667	20000109	9999	9999	8	0	0	





STATION	STATION_NAME	ELEVATION	LATITUDE	LONGITUDE	DATE	DAPR	MDPR	PRCP	SNOW	SNWD
GHCND:USC00412096	CRESSON 3 NW TX US	320	32.53333	-97.61667	20000220	9999	9999	0	0	0
GHCND:USC00412096	CRESSON 3 NW TX US	320	32.53333	-97.61667	20000221	9999	9999	0	0	0
GHCND:USC00412096	CRESSON 3 NW TX US	320	32.53333	-97.61667	20000222	9999	9999	0	0	0
GHCND:USC00412096	CRESSON 3 NW TX US	320	32.53333	-97.61667	20000223	9999	9999	284	0	0
GHCND:USC00412096	CRESSON 3 NW TX US	320	32.53333	-97.61667	20000224	9999	9999	0	0	0
GHCND:USC00412096	CRESSON 3 NW TX US	320	32.53333	-97.61667	20000225	9999	9999	10	0	0
GHCND:USC00412096	CRESSON 3 NW TX US	320	32.53333	-97.61667	20000226	9999	9999	15	0	0
GHCND:USC00412096	CRESSON 3 NW TX US	320	32.53333	-97.61667	20000227	9999	9999	0	0	0
GHCND:USC00412096	CRESSON 3 NW TX US	320	32.53333	-97.61667	20000228	9999	9999	0	0	0
GHCND:USC00412096	CRESSON 3 NW TX US	320	32.53333	-97.61667	20000229	9999	9999	0	0	0
GHCND:USC00412096	CRESSON 3 NW TX US	320	32.53333	-97.61667	20000301	9999	9999	0	0	0
GHCND:USC00412096	CRESSON 3 NW TX US	320	32.53333	-97.61667	20000302	9999	9999	0	0	0
GHCND:USC00412096	CRESSON 3 NW TX US	320	32.53333	-97.61667	20000303	9999	9999	13	0	0
GHCND:USC00412096	CRESSON 3 NW TX US	320	32.53333	-97.61667	20000304	9999	9999	0	0	0
GHCND:USC00412096	CRESSON 3 NW TX US	320	32.53333	-97.61667	20000305	9999	9999	0	0	0
GHCND:USC00412096	CRESSON 3 NW TX US	320	32.53333	-97.61667	20000306	9999	9999	0	0	0
GHCND:USC00412096	CRESSON 3 NW TX US	320	32.53333	-97.61667	20000307	9999	9999	0	0	0
GHCND:USC00412096	CRESSON 3 NW TX US	320	32.53333	-97.61667	20000308	9999	9999	79	0	0
GHCND:USC00412096	CRESSON 3 NW TX US	320	32.53333	-97.61667	20000309	9999	9999	0	0	0
GHCND:USC00412096	CRESSON 3 NW TX US	320	32.53333	-97.61667	20000310	9999	9999	0	0	0
GHCND:USC00412096	CRESSON 3 NW TX US	320	32.53333	-97.61667	20000311	9999	9999	135	0	0
GHCND:USC00412096	CRESSON 3 NW TX US	320	32.53333	-97.61667	20000312	9999	9999	0	0	0
GHCND:USC00412096	CRESSON 3 NW TX US	320	32.53333	-97.61667	20000313	9999	9999	0	0	0
GHCND:USC00412096	CRESSON 3 NW TX US	320	32.53333	-97.61667	20000314	9999	9999	0	0	0
GHCND:USC00412096	CRESSON 3 NW TX US	320	32.53333	-97.61667	20000315	9999	9999	10	0	0
GHCND:USC00412096	CRESSON 3 NW TX US	320	32.53333	-97.61667	20000316	9999	9999	0	0	0
GHCND:USC00412096	CRESSON 3 NW TX US	320	32.53333	-97.61667	20000317	9999	9999	0	0	0
GHCND:USC00412096	CRESSON 3 NW TX US	320	32.53333	-97.61667	20000318	9999	9999	0	0	0
GHCND:USC00412096	CRESSON 3 NW TX US	320	32.53333	-97.61667	20000319	9999	9999	0	0	0
GHCND:USC00412096	CRESSON 3 NW TX US	320	32.53333	-97.61667	20000320	9999	9999	0	0	0
GHCND:USC00412096	CRESSON 3 NW TX US	320	32.53333	-97.61667	20000321	9999	9999	0	0	0
GHCND:USC00412096	CRESSON 3 NW TX US	320	32.53333	-97.61667	20000322	9999	9999	43	0	0
GHCND:USC00412096	CRESSON 3 NW TX US	320	32.53333	-97.61667	20000323	9999	9999	0	0	0
GHCND:USC00412096	CRESSON 3 NW TX US	320	32.53333	-97.61667	20000324	9999	9999	38	0	0
GHCND:USC00412096	CRESSON 3 NW TX US	320	32.53333	-97.61667	20000325	9999	9999	0	0	0
GHCND:USC00412096	CRESSON 3 NW TX US	320	32.53333	-97.61667	20000326	9999	9999	320	0	0
GHCND:USC00412096	CRESSON 3 NW TX US	320	32.53333	-97.61667	20000327	9999	9999	0	0	0
GHCND:USC00412096	CRESSON 3 NW TX US	320	32.53333	-97.61667	20000328	9999	9999	0	0	0
GHCND:USC00412096	CRESSON 3 NW TX US	320	32.53333	-97.61667	20000329	9999	9999	23	0	0
GHCND:USC00412096	CRESSON 3 NW TX US	320	32.53333	-97.61667	20000330	9999	9999	0	0	0
GHCND:USC00412096	CRESSON 3 NW TX US	320	32.53333	-97.61667	20000331	9999	9999	0	0	0

STATION	STATION_NAME	ELEVATION	LATITUDE	LONGITUDE	DATE	DAPR	MDPR	PRCP	SNOW	SNWD	
GHCND:USC00412096	CRESSON 3 NW TX US	320	32.53333	-97.61667	20000401	9999	9999	0	0	0	
GHCND:USC00412096	CRESSON 3 NW TX US	320	32.53333	-97.61667	20000402	9999	9999	53	0	0	
GHCND:USC00412096	CRESSON 3 NW TX US	320	32.53333	-97.61667	20000403	9999	9999	13	0	0	
GHCND:USC00412096	CRESSON 3 NW TX US	320	32.53333	-97.61667	20000404	9999	9999	0	0	0	
GHCND:USC00412096	CRESSON 3 NW TX US	320	32.53333	-97.61667	20000405	9999	9999	0	0	0	
GHCND:USC00412096	CRESSON 3 NW TX US	320	32.53333	-97.61667	20000406	9999	9999	0	0	0	
GHCND:USC00412096	CRESSON 3 NW TX US	320	32.53333	-97.61667	20000407	9999	9999	0	0	0	
GHCND:USC00412096	CRESSON 3 NW TX US	320	32.53333	-97.61667	20000408	9999	9999	0	0	0	
GHCND:USC00412096	CRESSON 3 NW TX US	320	32.53333	-97.61667	20000409	9999	9999	0	0	0	
GHCND:USC00412096	CRESSON 3 NW TX US	320	32.53333	-97.61667	20000410	9999	9999	0	0	0	
GHCND:USC00412096	CRESSON 3 NW TX US	320	32.53333	-97.61667	20000411	9999	9999	5	0	0	
GHCND:USC00412096	CRESSON 3 NW TX US	320	32.53333	-97.61667	20000412	9999	9999	244	0	0	
GHCND:USC00412096	CRESSON 3 NW TX US	320	32.53333	-97.61667	20000413	9999	9999	18	0	0	
GHCND:USC00412096	CRESSON 3 NW TX US	320	32.53333	-97.61667	20000414	9999	9999	0	0	0	
GHCND:USC00412096	CRESSON 3 NW TX US	320	32.53333	-97.61667	20000415	9999	9999	0	0	0	
GHCND:USC00412096	CRESSON 3 NW TX US	320	32.53333	-97.61667	20000416	9999	9999	0	0	0	
GHCND:USC00412096	CRESSON 3 NW TX US	320	32.53333	-97.61667	20000417	9999	9999	0	0	0	
GHCND:USC00412096	CRESSON 3 NW TX US	320	32.53333	-97.61667	20000418	9999	9999	0	0	0	
GHCND:USC00412096	CRESSON 3 NW TX US	320	32.53333	-97.61667	20000419	9999	9999	0	0	0	
GHCND:USC00412096	CRESSON 3 NW TX US	320	32.53333	-97.61667	20000420	9999	9999	0	0	0	
GHCND:USC00412096	CRESSON 3 NW TX US	320	32.53333	-97.61667	20000421	9999	9999	0	0	0	
GHCND:USC00412096	CRESSON 3 NW TX US	320	32.53333	-97.61667	20000422	9999	9999	0	0	0	
GHCND:USC00412096	CRESSON 3 NW TX US	320	32.53333	-97.61667	20000423	9999	9999	5	0	0	
GHCND:USC00412096	CRESSON 3 NW TX US	320	32.53333	-97.61667	20000424	9999	9999	0	0	0	
GHCND:USC00412096	CRESSON 3 NW TX US	320	32.53333	-97.61667	20000425	9999	9999	0	0	0	
GHCND:USC00412096	CRESSON 3 NW TX US	320	32.53333	-97.61667	20000426	9999	9999	0	0	0	
GHCND:USC00412096	CRESSON 3 NW TX US	320	32.53333	-97.61667	20000427	9999	9999	0	0	0	
GHCND:USC00412096	CRESSON 3 NW TX US	320	32.53333	-97.61667	20000428	9999	9999	0	0	0	
GHCND:USC00412096	CRESSON 3 NW TX US	320	32.53333	-97.61667	20000429	9999	9999	0	0	0	
GHCND:USC00412096	CRESSON 3 NW TX US	320	32.53333	-97.61667	20000430	9999	9999	0	0	0	
GHCND:USC00412096	CRESSON 3 NW TX US	320	32.53333	-97.61667	20000501	9999	9999	198	0	0	
GHCND:USC00412096	CRESSON 3 NW TX US	320	32.53333	-97.61667	20000502	9999	9999	25	0	0	
GHCND:USC00412096	CRESSON 3 NW TX US	320	32.53333	-97.61667	20000503	9999	9999	10	0	0	
GHCND:USC00412096	CRESSON 3 NW TX US	320	32.53333	-97.61667	20000504	9999	9999	20	0	0	
GHCND:USC00412096	CRESSON 3 NW TX US	320	32.53333	-97.61667	20000505	9999	9999	23	0	0	
GHCND:USC00412096	CRESSON 3 NW TX US	320	32.53333	-97.61667	20000506	9999	9999	8	0	0	
GHCND:USC00412096	CRESSON 3 NW TX US	320	32.53333	-97.61667	20000507	9999	9999	0	0	0	
GHCND:USC00412096	CRESSON 3 NW TX US	320	32.53333	-97.61667	20000508	9999	9999	0	0	0	
GHCND:USC00412096	CRESSON 3 NW TX US	320	32.53333	-97.61667	20000509	9999	9999	0	0	0	
GHCND:USC00412096	CRESSON 3 NW TX US	320	32.53333	-97.61667	20000510	9999	9999	0	0	0	
GHCND:USC00412096	CRESSON 3 NW TX US	320	32.53333	-97.61667	20000511	9999	9999	0	0	0	

STATION	STATION_NAME	ELEVATION	LATITUDE	LONGITUDE	DATE	DAPR	MDPR	PRCP	SNOW	SNWD
GHCND:USC00412096	CRESSON 3 NW TX US	320	32.53333	-97.61667	20000512	9999	9999	0	0	0
GHCND:USC00412096	CRESSON 3 NW TX US	320	32.53333	-97.61667	20000513	9999	9999	0	0	0
GHCND:USC00412096	CRESSON 3 NW TX US	320	32.53333	-97.61667	20000514	9999	9999	0	0	0
GHCND:USC00412096	CRESSON 3 NW TX US	320	32.53333	-97.61667	20000515	9999	9999	0	0	0
GHCND:USC00412096	CRESSON 3 NW TX US	320	32.53333	-97.61667	20000516	9999	9999	0	0	0
GHCND:USC00412096	CRESSON 3 NW TX US	320	32.53333	-97.61667	20000517	9999	9999	0	0	0
GHCND:USC00412096	CRESSON 3 NW TX US	320	32.53333	-97.61667	20000518	9999	9999	0	0	0
GHCND:USC00412096	CRESSON 3 NW TX US	320	32.53333	-97.61667	20000519	9999	9999	43	0	0
GHCND:USC00412096	CRESSON 3 NW TX US	320	32.53333	-97.61667	20000520	9999	9999	292	0	0
GHCND:USC00412096	CRESSON 3 NW TX US	320	32.53333	-97.61667	20000521	9999	9999	0	0	0
GHCND:USC00412096	CRESSON 3 NW TX US	320	32.53333	-97.61667	20000522	9999	9999	0	0	0
GHCND:USC00412096	CRESSON 3 NW TX US	320	32.53333	-97.61667	20000523	9999	9999	0	0	0
GHCND:USC00412096	CRESSON 3 NW TX US	320	32.53333	-97.61667	20000524	9999	9999	0	0	0
GHCND:USC00412096	CRESSON 3 NW TX US	320	32.53333	-97.61667	20000525	9999	9999	0	0	0
GHCND:USC00412096	CRESSON 3 NW TX US	320	32.53333	-97.61667	20000526	9999	9999	0	0	0
GHCND:USC00412096	CRESSON 3 NW TX US	320	32.53333	-97.61667	20000527	9999	9999	0	0	0
GHCND:USC00412096	CRESSON 3 NW TX US	320	32.53333	-97.61667	20000528	9999	9999	0	0	0
GHCND:USC00412096	CRESSON 3 NW TX US	320	32.53333	-97.61667	20000529	9999	9999	0	0	0
GHCND:USC00412096	CRESSON 3 NW TX US	320	32.53333	-97.61667	20000530	9999	9999	0	0	0
GHCND:USC00412096	CRESSON 3 NW TX US	320	32.53333	-97.61667	20000531	9999	9999	0	0	0
GHCND:USC00412096	CRESSON 3 NW TX US	320	32.53333	-97.61667	20000601	9999	9999	0	0	0
GHCND:USC00412096	CRESSON 3 NW TX US	320	32.53333	-97.61667	20000602	9999	9999	0	0	0
GHCND:USC00412096	CRESSON 3 NW TX US	320	32.53333	-97.61667	20000603	9999	9999	318	0	0
GHCND:USC00412096	CRESSON 3 NW TX US	320	32.53333	-97.61667	20000604	9999	9999	2814	0	0
GHCND:USC00412096	CRESSON 3 NW TX US	320	32.53333	-97.61667	20000605	9999	9999	91	0	0
GHCND:USC00412096	CRESSON 3 NW TX US	320	32.53333	-97.61667	20000606	9999	9999	0	0	0
GHCND:USC00412096	CRESSON 3 NW TX US	320	32.53333	-97.61667	20000607	9999	9999	0	0	0
GHCND:USC00412096	CRESSON 3 NW TX US	320	32.53333	-97.61667	20000608	9999	9999	0	0	0
GHCND:USC00412096	CRESSON 3 NW TX US	320	32.53333	-97.61667	20000609	9999	9999	0	0	0
GHCND:USC00412096	CRESSON 3 NW TX US	320	32.53333	-97.61667	20000610	9999	9999	117	0	0
GHCND:USC00412096	CRESSON 3 NW TX US	320	32.53333	-97.61667	20000611	9999	9999	102	0	0
GHCND:USC00412096	CRESSON 3 NW TX US	320	32.53333	-97.61667	20000612	9999	9999	231	0	0
GHCND:USC00412096	CRESSON 3 NW TX US	320	32.53333	-97.61667	20000613	9999	9999	30	0	0
GHCND:USC00412096	CRESSON 3 NW TX US	320	32.53333	-97.61667	20000614	9999	9999	0	0	0
GHCND:USC00412096	CRESSON 3 NW TX US	320	32.53333	-97.61667	20000615	9999	9999	86	0	0
GHCND:USC00412096	CRESSON 3 NW TX US	320	32.53333	-97.61667	20000616	9999	9999	0	0	0
GHCND:USC00412096	CRESSON 3 NW TX US	320	32.53333	-97.61667	20000617	9999	9999	0	0	0
GHCND:USC00412096	CRESSON 3 NW TX US	320	32.53333	-97.61667	20000618	9999	9999	112	0	0
GHCND:USC00412096	CRESSON 3 NW TX US	320	32.53333	-97.61667	20000619	9999	9999	114	0	0
GHCND:USC00412096	CRESSON 3 NW TX US	320	32.53333	-97.61667	20000620	9999	9999	0	0	0
GHCND:USC00412096	CRESSON 3 NW TX US	320	32.53333	-97.61667	20000621	9999	9999	0	0	0







STATION	STATION_NAME	ELEVATION	LATITUDE	LONGITUDE	DATE	DAPR	MDPR	PRCP	SNOW	SNWD
GHCND:USC00412096	CRESSON 3 NW TX US	320	32.53333	-97.61667	20001023	9999	9999	8	0	0
GHCND:USC00412096	CRESSON 3 NW TX US	320	32.53333	-97.61667	20001024	9999	9999	132	0	0
GHCND:USC00412096	CRESSON 3 NW TX US	320	32.53333	-97.61667	20001025	9999	9999	0	0	0
GHCND:USC00412096	CRESSON 3 NW TX US	320	32.53333	-97.61667	20001026	9999	9999	0	0	0
GHCND:USC00412096	CRESSON 3 NW TX US	320	32.53333	-97.61667	20001027	9999	9999	0	0	0
GHCND:USC00412096	CRESSON 3 NW TX US	320	32.53333	-97.61667	20001028	9999	9999	0	0	0
GHCND:USC00412096	CRESSON 3 NW TX US	320	32.53333	-97.61667	20001029	9999	9999	455	0	0
GHCND:USC00412096	CRESSON 3 NW TX US	320	32.53333	-97.61667	20001030	9999	9999	71	0	0
GHCND:USC00412096	CRESSON 3 NW TX US	320	32.53333	-97.61667	20001031	9999	9999	0	0	0
GHCND:USC00412096	CRESSON 3 NW TX US	320	32.53333	-97.61667	20001101	9999	9999	0	0	0
GHCND:USC00412096	CRESSON 3 NW TX US	320	32.53333	-97.61667	20001102	9999	9999	152	0	0
GHCND:USC00412096	CRESSON 3 NW TX US	320	32.53333	-97.61667	20001103	9999	9999	71	0	0
GHCND:USC00412096	CRESSON 3 NW TX US	320	32.53333	-97.61667	20001104	9999	9999	295	0	0
GHCND:USC00412096	CRESSON 3 NW TX US	320	32.53333	-97.61667	20001105	9999	9999	3	0	0
GHCND:USC00412096	CRESSON 3 NW TX US	320	32.53333	-97.61667	20001106	9999	9999	490	0	0
GHCND:USC00412096	CRESSON 3 NW TX US	320	32.53333	-97.61667	20001107	9999	9999	0	0	0
GHCND:USC00412096	CRESSON 3 NW TX US	320	32.53333	-97.61667	20001108	9999	9999	132	0	0
GHCND:USC00412096	CRESSON 3 NW TX US	320	32.53333	-97.61667	20001109	9999	9999	33	0	0
GHCND:USC00412096	CRESSON 3 NW TX US	320	32.53333	-97.61667	20001110	9999	9999	0	0	0
GHCND:USC00412096	CRESSON 3 NW TX US	320	32.53333	-97.61667	20001111	9999	9999	0	0	0
GHCND:USC00412096	CRESSON 3 NW TX US	320	32.53333	-97.61667	20001112	9999	9999	3	0	0
GHCND:USC00412096	CRESSON 3 NW TX US	320	32.53333	-97.61667	20001113	9999	9999	183	0	0
GHCND:USC00412096	CRESSON 3 NW TX US	320	32.53333	-97.61667	20001114	9999	9999	0	0	0
GHCND:USC00412096	CRESSON 3 NW TX US	320	32.53333	-97.61667	20001115	9999	9999	0	0	0
GHCND:USC00412096	CRESSON 3 NW TX US	320	32.53333	-97.61667	20001116	9999	9999	13	0	0
GHCND:USC00412096	CRESSON 3 NW TX US	320	32.53333	-97.61667	20001117	9999	9999	0	0	0
GHCND:USC00412096	CRESSON 3 NW TX US	320	32.53333	-97.61667	20001118	9999	9999	0	0	0
GHCND:USC00412096	CRESSON 3 NW TX US	320	32.53333	-97.61667	20001119	9999	9999	3	0	0
GHCND:USC00412096	CRESSON 3 NW TX US	320	32.53333	-97.61667	20001120	9999	9999	0	0	0
GHCND:USC00412096	CRESSON 3 NW TX US	320	32.53333	-97.61667	20001121	9999	9999	0	0	0
GHCND:USC00412096	CRESSON 3 NW TX US	320	32.53333	-97.61667	20001122	9999	9999	0	0	0
GHCND:USC00412096	CRESSON 3 NW TX US	320	32.53333	-97.61667	20001123	9999	9999	33	0	0
GHCND:USC00412096	CRESSON 3 NW TX US	320	32.53333	-97.61667	20001124	9999	9999	66	0	0
GHCND:USC00412096	CRESSON 3 NW TX US	320	32.53333	-97.61667	20001125	9999	9999	61	0	0
GHCND:USC00412096	CRESSON 3 NW TX US	320	32.53333	-97.61667	20001126	9999	9999	0	0	0
GHCND:USC00412096	CRESSON 3 NW TX US	320	32.53333	-97.61667	20001127	9999	9999	0	0	0
GHCND:USC00412096	CRESSON 3 NW TX US	320	32.53333	-97.61667	20001128	9999	9999	0	0	0
GHCND:USC00412096	CRESSON 3 NW TX US	320	32.53333	-97.61667	20001129	9999	9999	0	0	0
GHCND:USC00412096	CRESSON 3 NW TX US	320	32.53333	-97.61667	20001130	9999	9999	0	0	0
GHCND:USC00412096	CRESSON 3 NW TX US	320	32.53333	-97.61667	20001201	9999	9999	0	0	0
GHCND:USC00412096	CRESSON 3 NW TX US	320	32.53333	-97.61667	20001202	9999	9999	0	0	0



STATION	STATION_NAME	ELEVATION	LATITUDE	LONGITUDE	DATE	DAPR	MDPR	PRCP	SNOW	SNWD	
GHCND:USC00412096	CRESSON 3 NW TX US	320	32.53333	-97.61667	20001203	9999	9999	0	0	0	
GHCND:USC00412096	CRESSON 3 NW TX US	320	32.53333	-97.61667	20001204	9999	9999	0	0	0	
GHCND:USC00412096	CRESSON 3 NW TX US	320	32.53333	-97.61667	20001205	9999	9999	0	0	0	
GHCND:USC00412096	CRESSON 3 NW TX US	320	32.53333	-97.61667	20001206	9999	9999	3	0	0	
GHCND:USC00412096	CRESSON 3 NW TX US	320	32.53333	-97.61667	20001207	9999	9999	0	0	0	
GHCND:USC00412096	CRESSON 3 NW TX US	320	32.53333	-97.61667	20001208	9999	9999	0	0	0	
GHCND:USC00412096	CRESSON 3 NW TX US	320	32.53333	-97.61667	20001209	9999	9999	0	0	0	
GHCND:USC00412096	CRESSON 3 NW TX US	320	32.53333	-97.61667	20001210	9999	9999	3	0	0	
GHCND:USC00412096	CRESSON 3 NW TX US	320	32.53333	-97.61667	20001211	9999	9999	0	0	0	
GHCND:USC00412096	CRESSON 3 NW TX US	320	32.53333	-97.61667	20001212	9999	9999	0	0	0	
GHCND:USC00412096	CRESSON 3 NW TX US	320	32.53333	-97.61667	20001213	9999	9999	64	0	0	
GHCND:USC00412096	CRESSON 3 NW TX US	320	32.53333	-97.61667	20001214	9999	9999	20	0	0	
GHCND:USC00412096	CRESSON 3 NW TX US	320	32.53333	-97.61667	20001215	9999	9999	0	0	0	
GHCND:USC00412096	CRESSON 3 NW TX US	320	32.53333	-97.61667	20001216	9999	9999	0	0	0	
GHCND:USC00412096	CRESSON 3 NW TX US	320	32.53333	-97.61667	20001217	9999	9999	0	0	0	
GHCND:USC00412096	CRESSON 3 NW TX US	320	32.53333	-97.61667	20001218	9999	9999	0	0	0	
GHCND:USC00412096	CRESSON 3 NW TX US	320	32.53333	-97.61667	20001219	9999	9999	0	0	0	
GHCND:USC00412096	CRESSON 3 NW TX US	320	32.53333	-97.61667	20001220	9999	9999	0	0	0	
GHCND:USC00412096	CRESSON 3 NW TX US	320	32.53333	-97.61667	20001221	9999	9999	0	0	0	
GHCND:USC00412096	CRESSON 3 NW TX US	320	32.53333	-97.61667	20001222	9999	9999	0	0	0	
GHCND:USC00412096	CRESSON 3 NW TX US	320	32.53333	-97.61667	20001223	9999	9999	0	0	0	
GHCND:USC00412096	CRESSON 3 NW TX US	320	32.53333	-97.61667	20001224	9999	9999	0	0	0	
GHCND:USC00412096	CRESSON 3 NW TX US	320	32.53333	-97.61667	20001225	9999	9999	28	0	0	
GHCND:USC00412096	CRESSON 3 NW TX US	320	32.53333	-97.61667	20001226	9999	9999	381	0	0	
GHCND:USC00412096	CRESSON 3 NW TX US	320	32.53333	-97.61667	20001227	9999	9999	94	0	0	
GHCND:USC00412096	CRESSON 3 NW TX US	320	32.53333	-97.61667	20001228	9999	9999	69	0	0	
GHCND:USC00412096	CRESSON 3 NW TX US	320	32.53333	-97.61667	20001229	9999	9999	0	0	0	
GHCND:USC00412096	CRESSON 3 NW TX US	320	32.53333	-97.61667	20001230	9999	9999	0	0	0	
GHCND:USC00412096	CRESSON 3 NW TX US	320	32.53333	-97.61667	20001231	9999	9999	0	0	0	
GHCND:USC00412096	CRESSON 3 NW TX US	320	32.53333	-97.61667	20010101	9999	9999	23	0	0	
GHCND:USC00412096	CRESSON 3 NW TX US	320	32.53333	-97.61667	20010102	9999	9999	0	0	0	
GHCND:USC00412096	CRESSON 3 NW TX US	320	32.53333	-97.61667	20010103	9999	9999	0	0	0	
GHCND:USC00412096	CRESSON 3 NW TX US	320	32.53333	-97.61667	20010104	9999	9999	0	0	0	
GHCND:USC00412096	CRESSON 3 NW TX US	320	32.53333	-97.61667	20010105	9999	9999	0	0	0	
GHCND:USC00412096	CRESSON 3 NW TX US	320	32.53333	-97.61667	20010106	9999	9999	0	0	0	
GHCND:USC00412096	CRESSON 3 NW TX US	320	32.53333	-97.61667	20010107	9999	9999	0	0	0	
GHCND:USC00412096	CRESSON 3 NW TX US	320	32.53333	-97.61667	20010108	9999	9999	0	0	0	
GHCND:USC00412096	CRESSON 3 NW TX US	320	32.53333	-97.61667	20010109	9999	9999	0	0	0	
GHCND:USC00412096	CRESSON 3 NW TX US	320	32.53333	-97.61667	20010110	9999	9999	0	0	0	
GHCND:USC00412096	CRESSON 3 NW TX US	320	32.53333	-97.61667	20010111	9999	9999	130	0	0	
GHCND:USC00412096	CRESSON 3 NW TX US	320	32.53333	-97.61667	20010112	9999	9999	5	0	0	

STATION	STATION_NAME	ELEVATION	LATITUDE	LONGITUDE	DATE	DAPR	MDPR	PRCP	SNOW	SNWD
GHCND:USC00412096	CRESSON 3 NW TX US	320	32.53333	-97.61667	20010113	9999	9999	0	0	0
GHCND:USC00412096	CRESSON 3 NW TX US	320	32.53333	-97.61667	20010114	9999	9999	15	0	0
GHCND:USC00412096	CRESSON 3 NW TX US	320	32.53333	-97.61667	20010115	9999	9999	0	0	0
GHCND:USC00412096	CRESSON 3 NW TX US	320	32.53333	-97.61667	20010116	9999	9999	5	0	0
GHCND:USC00412096	CRESSON 3 NW TX US	320	32.53333	-97.61667	20010117	9999	9999	152	0	0
GHCND:USC00412096	CRESSON 3 NW TX US	320	32.53333	-97.61667	20010118	9999	9999	38	0	0
GHCND:USC00412096	CRESSON 3 NW TX US	320	32.53333	-97.61667	20010119	9999	9999	30	0	0
GHCND:USC00412096	CRESSON 3 NW TX US	320	32.53333	-97.61667	20010120	9999	9999	0	0	0
GHCND:USC00412096	CRESSON 3 NW TX US	320	32.53333	-97.61667	20010121	9999	9999	0	0	0
GHCND:USC00412096	CRESSON 3 NW TX US	320	32.53333	-97.61667	20010122	9999	9999	0	0	0
GHCND:USC00412096	CRESSON 3 NW TX US	320	32.53333	-97.61667	20010123	9999	9999	0	0	0
GHCND:USC00412096	CRESSON 3 NW TX US	320	32.53333	-97.61667	20010124	9999	9999	0	0	0
GHCND:USC00412096	CRESSON 3 NW TX US	320	32.53333	-97.61667	20010125	9999	9999	0	0	0
GHCND:USC00412096	CRESSON 3 NW TX US	320	32.53333	-97.61667	20010126	9999	9999	0	0	0
GHCND:USC00412096	CRESSON 3 NW TX US	320	32.53333	-97.61667	20010127	9999	9999	0	0	0
GHCND:USC00412096	CRESSON 3 NW TX US	320	32.53333	-97.61667	20010128	9999	9999	89	0	0
GHCND:USC00412096	CRESSON 3 NW TX US	320	32.53333	-97.61667	20010129	9999	9999	389	0	0
GHCND:USC00412096	CRESSON 3 NW TX US	320	32.53333	-97.61667	20010130	9999	9999	0	0	0
GHCND:USC00412096	CRESSON 3 NW TX US	320	32.53333	-97.61667	20010131	9999	9999	0	0	0
GHCND:USC00412096	CRESSON 3 NW TX US	320	32.53333	-97.61667	20010201	9999	9999	0	0	0
GHCND:USC00412096	CRESSON 3 NW TX US	320	32.53333	-97.61667	20010202	9999	9999	0	0	0
GHCND:USC00412096	CRESSON 3 NW TX US	320	32.53333	-97.61667	20010203	9999	9999	0	0	0
GHCND:USC00412096	CRESSON 3 NW TX US	320	32.53333	-97.61667	20010204	9999	9999	0	0	0
GHCND:USC00412096	CRESSON 3 NW TX US	320	32.53333	-97.61667	20010205	9999	9999	0	0	0
GHCND:USC00412096	CRESSON 3 NW TX US	320	32.53333	-97.61667	20010206	9999	9999	0	0	0
GHCND:USC00412096	CRESSON 3 NW TX US	320	32.53333	-97.61667	20010207	9999	9999	0	0	0
GHCND:USC00412096	CRESSON 3 NW TX US	320	32.53333	-97.61667	20010208	9999	9999	0	0	0
GHCND:USC00412096	CRESSON 3 NW TX US	320	32.53333	-97.61667	20010209	9999	9999	56	0	0
GHCND:USC00412096	CRESSON 3 NW TX US	320	32.53333	-97.61667	20010210	9999	9999	0	0	0
GHCND:USC00412096	CRESSON 3 NW TX US	320	32.53333	-97.61667	20010211	9999	9999	3	0	0
GHCND:USC00412096	CRESSON 3 NW TX US	320	32.53333	-97.61667	20010212	9999	9999	8	0	0
GHCND:USC00412096	CRESSON 3 NW TX US	320	32.53333	-97.61667	20010213	9999	9999	10	0	0
GHCND:USC00412096	CRESSON 3 NW TX US	320	32.53333	-97.61667	20010214	9999	9999	56	0	0
GHCND:USC00412096	CRESSON 3 NW TX US	320	32.53333	-97.61667	20010215	9999	9999	41	0	0
GHCND:USC00412096	CRESSON 3 NW TX US	320	32.53333	-97.61667	20010216	9999	9999	549	0	0
GHCND:USC00412096	CRESSON 3 NW TX US	320	32.53333	-97.61667	20010217	9999	9999	10	0	0
GHCND:USC00412096	CRESSON 3 NW TX US	320	32.53333	-97.61667	20010218	9999	9999	0	0	0
GHCND:USC00412096	CRESSON 3 NW TX US	320	32.53333	-97.61667	20010219	9999	9999	0	0	0
GHCND:USC00412096	CRESSON 3 NW TX US	320	32.53333	-97.61667	20010220	9999	9999	0	0	0
GHCND:USC00412096	CRESSON 3 NW TX US	320	32.53333	-97.61667	20010221	9999	9999	0	0	0
GHCND:USC00412096	CRESSON 3 NW TX US	320	32.53333	-97.61667	20010222	9999	9999	0	0	0

STATION	STATION_NAME	ELEVATION	LATITUDE	LONGITUDE	DATE	DAPR	MDPR	PRCP	SNOW	SNWD
GHCND:USC00412096	CRESSON 3 NW TX US	320	32.53333	-97.61667	20010223	9999	9999	8	0	0
GHCND:USC00412096	CRESSON 3 NW TX US	320	32.53333	-97.61667	20010224	9999	9999	130	0	0
GHCND:USC00412096	CRESSON 3 NW TX US	320	32.53333	-97.61667	20010225	9999	9999	15	0	0
GHCND:USC00412096	CRESSON 3 NW TX US	320	32.53333	-97.61667	20010226	9999	9999	0	0	0
GHCND:USC00412096	CRESSON 3 NW TX US	320	32.53333	-97.61667	20010227	9999	9999	124	0	0
GHCND:USC00412096	CRESSON 3 NW TX US	320	32.53333	-97.61667	20010228	9999	9999	224	0	0
GHCND:USC00412096	CRESSON 3 NW TX US	320	32.53333	-97.61667	20010301	9999	9999	157	0	0
GHCND:USC00412096	CRESSON 3 NW TX US	320	32.53333	-97.61667	20010302	9999	9999	36	0	0
GHCND:USC00412096	CRESSON 3 NW TX US	320	32.53333	-97.61667	20010303	9999	9999	25	0	0
GHCND:USC00412096	CRESSON 3 NW TX US	320	32.53333	-97.61667	20010304	9999	9999	38	0	0
GHCND:USC00412096	CRESSON 3 NW TX US	320	32.53333	-97.61667	20010305	9999	9999	0	0	0
GHCND:USC00412096	CRESSON 3 NW TX US	320	32.53333	-97.61667	20010306	9999	9999	0	0	0
GHCND:USC00412096	CRESSON 3 NW TX US	320	32.53333	-97.61667	20010307	9999	9999	0	0	0
GHCND:USC00412096	CRESSON 3 NW TX US	320	32.53333	-97.61667	20010308	9999	9999	0	0	0
GHCND:USC00412096	CRESSON 3 NW TX US	320	32.53333	-97.61667	20010309	9999	9999	272	0	0
GHCND:USC00412096	CRESSON 3 NW TX US	320	32.53333	-97.61667	20010310	9999	9999	0	0	0
GHCND:USC00412096	CRESSON 3 NW TX US	320	32.53333	-97.61667	20010311	9999	9999	0	0	0
GHCND:USC00412096	CRESSON 3 NW TX US	320	32.53333	-97.61667	20010312	9999	9999	155	0	0
GHCND:USC00412096	CRESSON 3 NW TX US	320	32.53333	-97.61667	20010313	9999	9999	0	0	0
GHCND:USC00412096	CRESSON 3 NW TX US	320	32.53333	-97.61667	20010314	9999	9999	0	0	0
GHCND:USC00412096	CRESSON 3 NW TX US	320	32.53333	-97.61667	20010315	9999	9999	66	0	0
GHCND:USC00412096	CRESSON 3 NW TX US	320	32.53333	-97.61667	20010316	9999	9999	0	0	0
GHCND:USC00412096	CRESSON 3 NW TX US	320	32.53333	-97.61667	20010317	9999	9999	0	0	0
GHCND:USC00412096	CRESSON 3 NW TX US	320	32.53333	-97.61667	20010318	9999	9999	0	0	0
GHCND:USC00412096	CRESSON 3 NW TX US	320	32.53333	-97.61667	20010319	9999	9999	3	0	0
GHCND:USC00412096	CRESSON 3 NW TX US	320	32.53333	-97.61667	20010320	9999	9999	0	0	0
GHCND:USC00412096	CRESSON 3 NW TX US	320	32.53333	-97.61667	20010321	9999	9999	0	0	0
GHCND:USC00412096	CRESSON 3 NW TX US	320	32.53333	-97.61667	20010322	9999	9999	0	0	0
GHCND:USC00412096	CRESSON 3 NW TX US	320	32.53333	-97.61667	20010323	9999	9999	0	0	0
GHCND:USC00412096	CRESSON 3 NW TX US	320	32.53333	-97.61667	20010324	9999	9999	216	0	0
GHCND:USC00412096	CRESSON 3 NW TX US	320	32.53333	-97.61667	20010325	9999	9999	64	0	0
GHCND:USC00412096	CRESSON 3 NW TX US	320	32.53333	-97.61667	20010326	9999	9999	0	0	0
GHCND:USC00412096	CRESSON 3 NW TX US	320	32.53333	-97.61667	20010327	9999	9999	18	0	0
GHCND:USC00412096	CRESSON 3 NW TX US	320	32.53333	-97.61667	20010328	9999	9999	191	0	0
GHCND:USC00412096	CRESSON 3 NW TX US	320	32.53333	-97.61667	20010329	9999	9999	13	0	0
GHCND:USC00412096	CRESSON 3 NW TX US	320	32.53333	-97.61667	20010330	9999	9999	0	0	0
GHCND:USC00412096	CRESSON 3 NW TX US	320	32.53333	-97.61667	20010331	9999	9999	3	0	0
GHCND:USC00412096	CRESSON 3 NW TX US	320	32.53333	-97.61667	20010401	9999	9999	0	0	0
GHCND:USC00412096	CRESSON 3 NW TX US	320	32.53333	-97.61667	20010402	9999	9999	0	0	0
GHCND:USC00412096	CRESSON 3 NW TX US	320	32.53333	-97.61667	20010403	9999	9999	0	0	0
GHCND:USC00412096	CRESSON 3 NW TX US	320	32.53333	-97.61667	20010404	9999	9999	0	0	0

STATION	STATION_NAME	ELEVATION	LATITUDE	LONGITUDE	DATE	DAPR	MDPR	PRCP	SNOW	SNWD	
GHCND:USC00412096	CRESSON 3 NW TX US	320	32.53333	-97.61667	20010405	9999	9999	0	0	0	
GHCND:USC00412096	CRESSON 3 NW TX US	320	32.53333	-97.61667	20010406	9999	9999	0	0	0	
GHCND:USC00412096	CRESSON 3 NW TX US	320	32.53333	-97.61667	20010407	9999	9999	0	0	0	
GHCND:USC00412096	CRESSON 3 NW TX US	320	32.53333	-97.61667	20010408	9999	9999	0	0	0	
GHCND:USC00412096	CRESSON 3 NW TX US	320	32.53333	-97.61667	20010409	9999	9999	0	0	0	
GHCND:USC00412096	CRESSON 3 NW TX US	320	32.53333	-97.61667	20010410	9999	9999	0	0	0	
GHCND:USC00412096	CRESSON 3 NW TX US	320	32.53333	-97.61667	20010411	9999	9999	155	0	0	
GHCND:USC00412096	CRESSON 3 NW TX US	320	32.53333	-97.61667	20010412	9999	9999	0	0	0	
GHCND:USC00412096	CRESSON 3 NW TX US	320	32.53333	-97.61667	20010413	9999	9999	0	0	0	
GHCND:USC00412096	CRESSON 3 NW TX US	320	32.53333	-97.61667	20010414	9999	9999	5	0	0	
GHCND:USC00412096	CRESSON 3 NW TX US	320	32.53333	-97.61667	20010415	9999	9999	0	0	0	
GHCND:USC00412096	CRESSON 3 NW TX US	320	32.53333	-97.61667	20010416	9999	9999	0	0	0	
GHCND:USC00412096	CRESSON 3 NW TX US	320	32.53333	-97.61667	20010417	9999	9999	0	0	0	
GHCND:USC00412096	CRESSON 3 NW TX US	320	32.53333	-97.61667	20010418	9999	9999	0	0	0	
GHCND:USC00412096	CRESSON 3 NW TX US	320	32.53333	-97.61667	20010419	9999	9999	0	0	0	
GHCND:USC00412096	CRESSON 3 NW TX US	320	32.53333	-97.61667	20010420	9999	9999	0	0	0	
GHCND:USC00412096	CRESSON 3 NW TX US	320	32.53333	-97.61667	20010421	9999	9999	0	0	0	
GHCND:USC00412096	CRESSON 3 NW TX US	320	32.53333	-97.61667	20010422	9999	9999	10	0	0	
GHCND:USC00412096	CRESSON 3 NW TX US	320	32.53333	-97.61667	20010423	9999	9999	20	0	0	
GHCND:USC00412096	CRESSON 3 NW TX US	320	32.53333	-97.61667	20010424	9999	9999	0	0	0	
GHCND:USC00412096	CRESSON 3 NW TX US	320	32.53333	-97.61667	20010425	9999	9999	0	0	0	
GHCND:USC00412096	CRESSON 3 NW TX US	320	32.53333	-97.61667	20010426	9999	9999	0	0	0	
GHCND:USC00412096	CRESSON 3 NW TX US	320	32.53333	-97.61667	20010427	9999	9999	0	0	0	
GHCND:USC00412096	CRESSON 3 NW TX US	320	32.53333	-97.61667	20010428	9999	9999	0	0	0	
GHCND:USC00412096	CRESSON 3 NW TX US	320	32.53333	-97.61667	20010429	9999	9999	0	0	0	
GHCND:USC00412096	CRESSON 3 NW TX US	320	32.53333	-97.61667	20010430	9999	9999	0	0	0	
GHCND:USC00412096	CRESSON 3 NW TX US	320	32.53333	-97.61667	20010501	9999	9999	0	0	0	
GHCND:USC00412096	CRESSON 3 NW TX US	320	32.53333	-97.61667	20010502	9999	9999	0	0	0	
GHCND:USC00412096	CRESSON 3 NW TX US	320	32.53333	-97.61667	20010503	9999	9999	0	0	0	
GHCND:USC00412096	CRESSON 3 NW TX US	320	32.53333	-97.61667	20010504	9999	9999	0	0	0	
GHCND:USC00412096	CRESSON 3 NW TX US	320	32.53333	-97.61667	20010505	9999	9999	292	0	0	
GHCND:USC00412096	CRESSON 3 NW TX US	320	32.53333	-97.61667	20010506	9999	9999	175	0	0	
GHCND:USC00412096	CRESSON 3 NW TX US	320	32.53333	-97.61667	20010507	9999	9999	53	0	0	
GHCND:USC00412096	CRESSON 3 NW TX US	320	32.53333	-97.61667	20010508	9999	9999	0	0	0	
GHCND:USC00412096	CRESSON 3 NW TX US	320	32.53333	-97.61667	20010509	9999	9999	0	0	0	
GHCND:USC00412096	CRESSON 3 NW TX US	320	32.53333	-97.61667	20010510	9999	9999	0	0	0	
GHCND:USC00412096	CRESSON 3 NW TX US	320	32.53333	-97.61667	20010511	9999	9999	0	0	0	
GHCND:USC00412096	CRESSON 3 NW TX US	320	32.53333	-97.61667	20010512	9999	9999	135	0	0	
GHCND:USC00412096	CRESSON 3 NW TX US	320	32.53333	-97.61667	20010513	9999	9999	0	0	0	
GHCND:USC00412096	CRESSON 3 NW TX US	320	32.53333	-97.61667	20010514	9999	9999	8	0	0	
GHCND:USC00412096	CRESSON 3 NW TX US	320	32.53333	-97.61667	20010515	9999	9999	0	0	0	





STATION	STATION_NAME	ELEVATION	LATITUDE	LONGITUDE	DATE	DAPR	MDPR	PRCP	SNOW	SNWD
GHCND:USC00412096	CRESSON 3 NW TX US	320	32.53333	-97.61667	20010806	9999	9999	0	0	0
GHCND:USC00412096	CRESSON 3 NW TX US	320	32.53333	-97.61667	20010807	9999	9999	0	0	0
GHCND:USC00412096	CRESSON 3 NW TX US	320	32.53333	-97.61667	20010808	9999	9999	0	0	0
GHCND:USC00412096	CRESSON 3 NW TX US	320	32.53333	-97.61667	20010809	9999	9999	0	0	0
GHCND:USC00412096	CRESSON 3 NW TX US	320	32.53333	-97.61667	20010810	9999	9999	0	0	0
GHCND:USC00412096	CRESSON 3 NW TX US	320	32.53333	-97.61667	20010811	9999	9999	0	0	0
GHCND:USC00412096	CRESSON 3 NW TX US	320	32.53333	-97.61667	20010812	9999	9999	15	0	0
GHCND:USC00412096	CRESSON 3 NW TX US	320	32.53333	-97.61667	20010813	9999	9999	8	0	0
GHCND:USC00412096	CRESSON 3 NW TX US	320	32.53333	-97.61667	20010814	9999	9999	0	0	0
GHCND:USC00412096	CRESSON 3 NW TX US	320	32.53333	-97.61667	20010815	9999	9999	0	0	0
GHCND:USC00412096	CRESSON 3 NW TX US	320	32.53333	-97.61667	20010816	9999	9999	71	0	0
GHCND:USC00412096	CRESSON 3 NW TX US	320	32.53333	-97.61667	20010817	9999	9999	58	0	0
GHCND:USC00412096	CRESSON 3 NW TX US	320	32.53333	-97.61667	20010818	9999	9999	163	0	0
GHCND:USC00412096	CRESSON 3 NW TX US	320	32.53333	-97.61667	20010819	9999	9999	0	0	0
GHCND:USC00412096	CRESSON 3 NW TX US	320	32.53333	-97.61667	20010820	9999	9999	0	0	0
GHCND:USC00412096	CRESSON 3 NW TX US	320	32.53333	-97.61667	20010821	9999	9999	0	0	0
GHCND:USC00412096	CRESSON 3 NW TX US	320	32.53333	-97.61667	20010822	9999	9999	0	0	0
GHCND:USC00412096	CRESSON 3 NW TX US	320	32.53333	-97.61667	20010823	9999	9999	0	0	0
GHCND:USC00412096	CRESSON 3 NW TX US	320	32.53333	-97.61667	20010824	9999	9999	0	0	0
GHCND:USC00412096	CRESSON 3 NW TX US	320	32.53333	-97.61667	20010825	9999	9999	0	0	0
GHCND:USC00412096	CRESSON 3 NW TX US	320	32.53333	-97.61667	20010826	9999	9999	0	0	0
GHCND:USC00412096	CRESSON 3 NW TX US	320	32.53333	-97.61667	20010827	9999	9999	178	0	0
GHCND:USC00412096	CRESSON 3 NW TX US	320	32.53333	-97.61667	20010828	9999	9999	203	0	0
GHCND:USC00412096	CRESSON 3 NW TX US	320	32.53333	-97.61667	20010829	9999	9999	25	0	0
GHCND:USC00412096	CRESSON 3 NW TX US	320	32.53333	-97.61667	20010830	9999	9999	5	0	0
GHCND:USC00412096	CRESSON 3 NW TX US	320	32.53333	-97.61667	20010831	9999	9999	163	0	0
GHCND:USC00412096	CRESSON 3 NW TX US	320	32.53333	-97.61667	20010901	9999	9999	384	0	0
GHCND:USC00412096	CRESSON 3 NW TX US	320	32.53333	-97.61667	20010902	9999	9999	15	0	0
GHCND:USC00412096	CRESSON 3 NW TX US	320	32.53333	-97.61667	20010903	9999	9999	0	0	0
GHCND:USC00412096	CRESSON 3 NW TX US	320	32.53333	-97.61667	20010904	9999	9999	8	0	0
GHCND:USC00412096	CRESSON 3 NW TX US	320	32.53333	-97.61667	20010905	9999	9999	41	0	0
GHCND:USC00412096	CRESSON 3 NW TX US	320	32.53333	-97.61667	20010906	9999	9999	23	0	0
GHCND:USC00412096	CRESSON 3 NW TX US	320	32.53333	-97.61667	20010907	9999	9999	0	0	0
GHCND:USC00412096	CRESSON 3 NW TX US	320	32.53333	-97.61667	20010908	9999	9999	0	0	0
GHCND:USC00412096	CRESSON 3 NW TX US	320	32.53333	-97.61667	20010909	9999	9999	165	0	0
GHCND:USC00412096	CRESSON 3 NW TX US	320	32.53333	-97.61667	20010910	9999	9999	0	0	0
GHCND:USC00412096	CRESSON 3 NW TX US	320	32.53333	-97.61667	20010911	9999	9999	0	0	0
GHCND:USC00412096	CRESSON 3 NW TX US	320	32.53333	-97.61667	20010912	9999	9999	0	0	0
GHCND:USC00412096	CRESSON 3 NW TX US	320	32.53333	-97.61667	20010913	9999	9999	0	0	0
GHCND:USC00412096	CRESSON 3 NW TX US	320	32.53333	-97.61667	20010914	9999	9999	0	0	0
GHCND:USC00412096	CRESSON 3 NW TX US	320	32.53333	-97.61667	20010915	9999	9999	0	0	0

STATION	STATION_NAME	ELEVATION	LATITUDE	LONGITUDE	DATE	DAPR	MDPR	PRCP	SNOW	SNWD	
GHCND:USC00412096	CRESSON 3 NW TX US	320	32.53333	-97.61667	20010916	9999	9999	0	0	0	
GHCND:USC00412096	CRESSON 3 NW TX US	320	32.53333	-97.61667	20010917	9999	9999	0	0	0	
GHCND:USC00412096	CRESSON 3 NW TX US	320	32.53333	-97.61667	20010918	9999	9999	0	0	0	
GHCND:USC00412096	CRESSON 3 NW TX US	320	32.53333	-97.61667	20010919	9999	9999	0	0	0	
GHCND:USC00412096	CRESSON 3 NW TX US	320	32.53333	-97.61667	20010920	9999	9999	0	0	0	
GHCND:USC00412096	CRESSON 3 NW TX US	320	32.53333	-97.61667	20010921	9999	9999	79	0	0	
GHCND:USC00412096	CRESSON 3 NW TX US	320	32.53333	-97.61667	20010922	9999	9999	0	0	0	
GHCND:USC00412096	CRESSON 3 NW TX US	320	32.53333	-97.61667	20010923	9999	9999	0	0	0	
GHCND:USC00412096	CRESSON 3 NW TX US	320	32.53333	-97.61667	20010924	9999	9999	86	0	0	
GHCND:USC00412096	CRESSON 3 NW TX US	320	32.53333	-97.61667	20010925	9999	9999	0	0	0	
GHCND:USC00412096	CRESSON 3 NW TX US	320	32.53333	-97.61667	20010926	9999	9999	0	0	0	
GHCND:USC00412096	CRESSON 3 NW TX US	320	32.53333	-97.61667	20010927	9999	9999	0	0	0	
GHCND:USC00412096	CRESSON 3 NW TX US	320	32.53333	-97.61667	20010928	9999	9999	0	0	0	
GHCND:USC00412096	CRESSON 3 NW TX US	320	32.53333	-97.61667	20010929	9999	9999	0	0	0	
GHCND:USC00412096	CRESSON 3 NW TX US	320	32.53333	-97.61667	20010930	9999	9999	0	0	0	
GHCND:USC00412096	CRESSON 3 NW TX US	320	32.53333	-97.61667	20011001	9999	9999	0	0	0	
GHCND:USC00412096	CRESSON 3 NW TX US	320	32.53333	-97.61667	20011002	9999	9999	0	0	0	
GHCND:USC00412096	CRESSON 3 NW TX US	320	32.53333	-97.61667	20011003	9999	9999	0	0	0	
GHCND:USC00412096	CRESSON 3 NW TX US	320	32.53333	-97.61667	20011004	9999	9999	0	0	0	
GHCND:USC00412096	CRESSON 3 NW TX US	320	32.53333	-97.61667	20011005	9999	9999	0	0	0	
GHCND:USC00412096	CRESSON 3 NW TX US	320	32.53333	-97.61667	20011006	9999	9999	8	0	0	
GHCND:USC00412096	CRESSON 3 NW TX US	320	32.53333	-97.61667	20011007	9999	9999	0	0	0	
GHCND:USC00412096	CRESSON 3 NW TX US	320	32.53333	-97.61667	20011008	9999	9999	0	0	0	
GHCND:USC00412096	CRESSON 3 NW TX US	320	32.53333	-97.61667	20011009	9999	9999	0	0	0	
GHCND:USC00412096	CRESSON 3 NW TX US	320	32.53333	-97.61667	20011010	9999	9999	0	0	0	
GHCND:USC00412096	CRESSON 3 NW TX US	320	32.53333	-97.61667	20011011	9999	9999	107	0	0	
GHCND:USC00412096	CRESSON 3 NW TX US	320	32.53333	-97.61667	20011012	9999	9999	15	0	0	
GHCND:USC00412096	CRESSON 3 NW TX US	320	32.53333	-97.61667	20011013	9999	9999	300	0	0	
GHCND:USC00412096	CRESSON 3 NW TX US	320	32.53333	-97.61667	20011014	9999	9999	0	0	0	
GHCND:USC00412096	CRESSON 3 NW TX US	320	32.53333	-97.61667	20011015	9999	9999	0	0	0	
GHCND:USC00412096	CRESSON 3 NW TX US	320	32.53333	-97.61667	20011016	9999	9999	0	0	0	
GHCND:USC00412096	CRESSON 3 NW TX US	320	32.53333	-97.61667	20011017	9999	9999	0	0	0	
GHCND:USC00412096	CRESSON 3 NW TX US	320	32.53333	-97.61667	20011018	9999	9999	0	0	0	
GHCND:USC00412096	CRESSON 3 NW TX US	320	32.53333	-97.61667	20011019	9999	9999	0	0	0	
GHCND:USC00412096	CRESSON 3 NW TX US	320	32.53333	-97.61667	20011020	9999	9999	0	0	0	
GHCND:USC00412096	CRESSON 3 NW TX US	320	32.53333	-97.61667	20011021	9999	9999	0	0	0	
GHCND:USC00412096	CRESSON 3 NW TX US	320	32.53333	-97.61667	20011022	9999	9999	0	0	0	
GHCND:USC00412096	CRESSON 3 NW TX US	320	32.53333	-97.61667	20011023	9999	9999	0	0	0	
GHCND:USC00412096	CRESSON 3 NW TX US	320	32.53333	-97.61667	20011024	9999	9999	0	0	0	
GHCND:USC00412096	CRESSON 3 NW TX US	320	32.53333	-97.61667	20011025	9999	9999	0	0	0	
GHCND:USC00412096	CRESSON 3 NW TX US	320	32.53333	-97.61667	20011026	9999	9999	0	0	0	





STATION	STATION_NAME	ELEVATION	LATITUDE	LONGITUDE	DATE	DAPR	MDPR	PRCP	SNOW	SNWD
GHCND:USC00412096	CRESSON 3 NW TX US	320	32.53333	-97.61667	20011207	9999	9999	0	0	0
GHCND:USC00412096	CRESSON 3 NW TX US	320	32.53333	-97.61667	20011208	9999	9999	0	0	0
GHCND:USC00412096	CRESSON 3 NW TX US	320	32.53333	-97.61667	20011209	9999	9999	0	0	0
GHCND:USC00412096	CRESSON 3 NW TX US	320	32.53333	-97.61667	20011210	9999	9999	0	0	0
GHCND:USC00412096	CRESSON 3 NW TX US	320	32.53333	-97.61667	20011211	9999	9999	0	0	0
GHCND:USC00412096	CRESSON 3 NW TX US	320	32.53333	-97.61667	20011212	9999	9999	112	0	0
GHCND:USC00412096	CRESSON 3 NW TX US	320	32.53333	-97.61667	20011213	9999	9999	0	0	0
GHCND:USC00412096	CRESSON 3 NW TX US	320	32.53333	-97.61667	20011214	9999	9999	69	0	0
GHCND:USC00412096	CRESSON 3 NW TX US	320	32.53333	-97.61667	20011215	9999	9999	0	0	0
GHCND:USC00412096	CRESSON 3 NW TX US	320	32.53333	-97.61667	20011216	9999	9999	297	0	0
GHCND:USC00412096	CRESSON 3 NW TX US	320	32.53333	-97.61667	20011217	9999	9999	119	0	0
GHCND:USC00412096	CRESSON 3 NW TX US	320	32.53333	-97.61667	20011218	9999	9999	0	0	0
GHCND:USC00412096	CRESSON 3 NW TX US	320	32.53333	-97.61667	20011219	9999	9999	0	0	0
GHCND:USC00412096	CRESSON 3 NW TX US	320	32.53333	-97.61667	20011220	9999	9999	0	0	0
GHCND:USC00412096	CRESSON 3 NW TX US	320	32.53333	-97.61667	20011221	9999	9999	0	0	0
GHCND:USC00412096	CRESSON 3 NW TX US	320	32.53333	-97.61667	20011222	9999	9999	0	0	0
GHCND:USC00412096	CRESSON 3 NW TX US	320	32.53333	-97.61667	20011223	9999	9999	0	0	0
GHCND:USC00412096	CRESSON 3 NW TX US	320	32.53333	-97.61667	20011224	9999	9999	0	0	0
GHCND:USC00412096	CRESSON 3 NW TX US	320	32.53333	-97.61667	20011225	9999	9999	0	0	0
GHCND:USC00412096	CRESSON 3 NW TX US	320	32.53333	-97.61667	20011226	9999	9999	0	0	0
GHCND:USC00412096	CRESSON 3 NW TX US	320	32.53333	-97.61667	20011227	9999	9999	0	0	0
GHCND:USC00412096	CRESSON 3 NW TX US	320	32.53333	-97.61667	20011228	9999	9999	0	0	0
GHCND:USC00412096	CRESSON 3 NW TX US	320	32.53333	-97.61667	20011229	9999	9999	0	0	0
GHCND:USC00412096	CRESSON 3 NW TX US	320	32.53333	-97.61667	20011230	9999	9999	0	0	0
GHCND:USC00412096	CRESSON 3 NW TX US	320	32.53333	-97.61667	20011231	9999	9999	0	0	0
GHCND:USC00412096	CRESSON 3 NW TX US	320	32.53333	-97.61667	20020101	9999	9999	0	0	0
GHCND:USC00412096	CRESSON 3 NW TX US	320	32.53333	-97.61667	20020102	9999	9999	0	0	0
GHCND:USC00412096	CRESSON 3 NW TX US	320	32.53333	-97.61667	20020103	9999	9999	0	0	0
GHCND:USC00412096	CRESSON 3 NW TX US	320	32.53333	-97.61667	20020104	9999	9999	0	0	0
GHCND:USC00412096	CRESSON 3 NW TX US	320	32.53333	-97.61667	20020105	9999	9999	33	0	0
GHCND:USC00412096	CRESSON 3 NW TX US	320	32.53333	-97.61667	20020106	9999	9999	0	0	0
GHCND:USC00412096	CRESSON 3 NW TX US	320	32.53333	-97.61667	20020107	9999	9999	0	0	0
GHCND:USC00412096	CRESSON 3 NW TX US	320	32.53333	-97.61667	20020108	9999	9999	0	0	0
GHCND:USC00412096	CRESSON 3 NW TX US	320	32.53333	-97.61667	20020109	9999	9999	0	0	0
GHCND:USC00412096	CRESSON 3 NW TX US	320	32.53333	-97.61667	20020110	9999	9999	0	0	0
GHCND:USC00412096	CRESSON 3 NW TX US	320	32.53333	-97.61667	20020111	9999	9999	0	0	0
GHCND:USC00412096	CRESSON 3 NW TX US	320	32.53333	-97.61667	20020112	9999	9999	0	0	0
GHCND:USC00412096	CRESSON 3 NW TX US	320	32.53333	-97.61667	20020113	9999	9999	0	0	0
GHCND:USC00412096	CRESSON 3 NW TX US	320	32.53333	-97.61667	20020114	9999	9999	0	0	0
GHCND:USC00412096	CRESSON 3 NW TX US	320	32.53333	-97.61667	20020115	9999	9999	0	0	0
GHCND:USC00412096	CRESSON 3 NW TX US	320	32.53333	-97.61667	20020116	9999	9999	0	0	0

STATION	STATION_NAME	ELEVATION	LATITUDE	LONGITUDE	DATE	DAPR	MDPR	PRCP	SNOW	SNWD	
GHCND:USC00412096	CRESSON 3 NW TX US	320	32.53333	-97.61667	20020117	9999	9999	0	0	0	
GHCND:USC00412096	CRESSON 3 NW TX US	320	32.53333	-97.61667	20020118	9999	9999	0	0	0	
GHCND:USC00412096	CRESSON 3 NW TX US	320	32.53333	-97.61667	20020119	9999	9999	5	0	0	
GHCND:USC00412096	CRESSON 3 NW TX US	320	32.53333	-97.61667	20020120	9999	9999	0	0	0	
GHCND:USC00412096	CRESSON 3 NW TX US	320	32.53333	-97.61667	20020121	9999	9999	0	0	0	
GHCND:USC00412096	CRESSON 3 NW TX US	320	32.53333	-97.61667	20020122	9999	9999	0	0	0	
GHCND:USC00412096	CRESSON 3 NW TX US	320	32.53333	-97.61667	20020123	9999	9999	8	0	0	
GHCND:USC00412096	CRESSON 3 NW TX US	320	32.53333	-97.61667	20020124	9999	9999	10	0	0	
GHCND:USC00412096	CRESSON 3 NW TX US	320	32.53333	-97.61667	20020125	9999	9999	140	0	0	
GHCND:USC00412096	CRESSON 3 NW TX US	320	32.53333	-97.61667	20020126	9999	9999	0	0	0	
GHCND:USC00412096	CRESSON 3 NW TX US	320	32.53333	-97.61667	20020127	9999	9999	0	0	0	
GHCND:USC00412096	CRESSON 3 NW TX US	320	32.53333	-97.61667	20020128	9999	9999	0	0	0	
GHCND:USC00412096	CRESSON 3 NW TX US	320	32.53333	-97.61667	20020129	9999	9999	0	0	0	
GHCND:USC00412096	CRESSON 3 NW TX US	320	32.53333	-97.61667	20020130	9999	9999	0	0	0	
GHCND:USC00412096	CRESSON 3 NW TX US	320	32.53333	-97.61667	20020131	9999	9999	411	0	0	
GHCND:USC00412096	CRESSON 3 NW TX US	320	32.53333	-97.61667	20020201	9999	9999	0	0	0	
GHCND:USC00412096	CRESSON 3 NW TX US	320	32.53333	-97.61667	20020202	9999	9999	0	0	0	
GHCND:USC00412096	CRESSON 3 NW TX US	320	32.53333	-97.61667	20020203	9999	9999	0	0	0	
GHCND:USC00412096	CRESSON 3 NW TX US	320	32.53333	-97.61667	20020204	9999	9999	0	0	0	
GHCND:USC00412096	CRESSON 3 NW TX US	320	32.53333	-97.61667	20020205	9999	9999	122	0	0	
GHCND:USC00412096	CRESSON 3 NW TX US	320	32.53333	-97.61667	20020206	9999	9999	201	10	0	
GHCND:USC00412096	CRESSON 3 NW TX US	320	32.53333	-97.61667	20020207	9999	9999	0	0	0	
GHCND:USC00412096	CRESSON 3 NW TX US	320	32.53333	-97.61667	20020208	9999	9999	0	0	0	
GHCND:USC00412096	CRESSON 3 NW TX US	320	32.53333	-97.61667	20020209	9999	9999	0	0	0	
GHCND:USC00412096	CRESSON 3 NW TX US	320	32.53333	-97.61667	20020210	9999	9999	0	0	0	
GHCND:USC00412096	CRESSON 3 NW TX US	320	32.53333	-97.61667	20020211	9999	9999	0	0	0	
GHCND:USC00412096	CRESSON 3 NW TX US	320	32.53333	-97.61667	20020212	9999	9999	0	0	0	
GHCND:USC00412096	CRESSON 3 NW TX US	320	32.53333	-97.61667	20020213	9999	9999	0	0	0	
GHCND:USC00412096	CRESSON 3 NW TX US	320	32.53333	-97.61667	20020214	9999	9999	0	0	0	
GHCND:USC00412096	CRESSON 3 NW TX US	320	32.53333	-97.61667	20020215	9999	9999	0	0	0	
GHCND:USC00412096	CRESSON 3 NW TX US	320	32.53333	-97.61667	20020216	9999	9999	0	0	0	
GHCND:USC00412096	CRESSON 3 NW TX US	320	32.53333	-97.61667	20020217	9999	9999	0	0	0	
GHCND:USC00412096	CRESSON 3 NW TX US	320	32.53333	-97.61667	20020218	9999	9999	0	0	0	
GHCND:USC00412096	CRESSON 3 NW TX US	320	32.53333	-97.61667	20020219	9999	9999	5	0	0	
GHCND:USC00412096	CRESSON 3 NW TX US	320	32.53333	-97.61667	20020220	9999	9999	0	0	0	
GHCND:USC00412096	CRESSON 3 NW TX US	320	32.53333	-97.61667	20020221	9999	9999	0	0	0	
GHCND:USC00412096	CRESSON 3 NW TX US	320	32.53333	-97.61667	20020222	9999	9999	0	0	0	
GHCND:USC00412096	CRESSON 3 NW TX US	320	32.53333	-97.61667	20020223	9999	9999	0	0	0	
GHCND:USC00412096	CRESSON 3 NW TX US	320	32.53333	-97.61667	20020224	9999	9999	0	0	0	
GHCND:USC00412096	CRESSON 3 NW TX US	320	32.53333	-97.61667	20020225	9999	9999	0	0	0	
GHCND:USC00412096	CRESSON 3 NW TX US	320	32.53333	-97.61667	20020226	9999	9999	0	0	0	

STATION	STATION_NAME	ELEVATION	LATITUDE	LONGITUDE	DATE	DAPR	MDPR	PRCP	SNOW	SNWD
GHCND:USC00412096	CRESSON 3 NW TX US	320	32.53333	-97.61667	20020227	9999	9999	0	0	0
GHCND:USC00412096	CRESSON 3 NW TX US	320	32.53333	-97.61667	20020228	9999	9999	0	0	0
GHCND:USC00412096	CRESSON 3 NW TX US	320	32.53333	-97.61667	20020301	9999	9999	0	0	0
GHCND:USC00412096	CRESSON 3 NW TX US	320	32.53333	-97.61667	20020302	9999	9999	25	0	0
GHCND:USC00412096	CRESSON 3 NW TX US	320	32.53333	-97.61667	20020303	9999	9999	0	0	0
GHCND:USC00412096	CRESSON 3 NW TX US	320	32.53333	-97.61667	20020304	9999	9999	0	0	0
GHCND:USC00412096	CRESSON 3 NW TX US	320	32.53333	-97.61667	20020305	9999	9999	0	0	0
GHCND:USC00412096	CRESSON 3 NW TX US	320	32.53333	-97.61667	20020306	9999	9999	0	0	0
GHCND:USC00412096	CRESSON 3 NW TX US	320	32.53333	-97.61667	20020307	9999	9999	0	0	0
GHCND:USC00412096	CRESSON 3 NW TX US	320	32.53333	-97.61667	20020308	9999	9999	0	0	0
GHCND:USC00412096	CRESSON 3 NW TX US	320	32.53333	-97.61667	20020309	9999	9999	0	0	0
GHCND:USC00412096	CRESSON 3 NW TX US	320	32.53333	-97.61667	20020310	9999	9999	0	0	0
GHCND:USC00412096	CRESSON 3 NW TX US	320	32.53333	-97.61667	20020311	9999	9999	0	0	0
GHCND:USC00412096	CRESSON 3 NW TX US	320	32.53333	-97.61667	20020312	9999	9999	0	0	0
GHCND:USC00412096	CRESSON 3 NW TX US	320	32.53333	-97.61667	20020313	9999	9999	0	0	0
GHCND:USC00412096	CRESSON 3 NW TX US	320	32.53333	-97.61667	20020314	9999	9999	0	0	0
GHCND:USC00412096	CRESSON 3 NW TX US	320	32.53333	-97.61667	20020315	9999	9999	0	0	0
GHCND:USC00412096	CRESSON 3 NW TX US	320	32.53333	-97.61667	20020316	9999	9999	0	0	0
GHCND:USC00412096	CRESSON 3 NW TX US	320	32.53333	-97.61667	20020317	9999	9999	0	0	0
GHCND:USC00412096	CRESSON 3 NW TX US	320	32.53333	-97.61667	20020318	9999	9999	0	0	0
GHCND:USC00412096	CRESSON 3 NW TX US	320	32.53333	-97.61667	20020319	9999	9999	165	0	0
GHCND:USC00412096	CRESSON 3 NW TX US	320	32.53333	-97.61667	20020320	9999	9999	996	0	0
GHCND:USC00412096	CRESSON 3 NW TX US	320	32.53333	-97.61667	20020321	9999	9999	51	0	0
GHCND:USC00412096	CRESSON 3 NW TX US	320	32.53333	-97.61667	20020322	9999	9999	0	0	0
GHCND:USC00412096	CRESSON 3 NW TX US	320	32.53333	-97.61667	20020323	9999	9999	0	0	0
GHCND:USC00412096	CRESSON 3 NW TX US	320	32.53333	-97.61667	20020324	9999	9999	0	0	0
GHCND:USC00412096	CRESSON 3 NW TX US	320	32.53333	-97.61667	20020325	9999	9999	0	0	0
GHCND:USC00412096	CRESSON 3 NW TX US	320	32.53333	-97.61667	20020326	9999	9999	0	0	0
GHCND:USC00412096	CRESSON 3 NW TX US	320	32.53333	-97.61667	20020327	9999	9999	0	0	0
GHCND:USC00412096	CRESSON 3 NW TX US	320	32.53333	-97.61667	20020328	9999	9999	0	0	0
GHCND:USC00412096	CRESSON 3 NW TX US	320	32.53333	-97.61667	20020329	9999	9999	0	0	0
GHCND:USC00412096	CRESSON 3 NW TX US	320	32.53333	-97.61667	20020330	9999	9999	241	0	0
GHCND:USC00412096	CRESSON 3 NW TX US	320	32.53333	-97.61667	20020331	9999	9999	264	0	0
GHCND:USC00412096	CRESSON 3 NW TX US	320	32.53333	-97.61667	20020401	9999	9999	3	0	0
GHCND:USC00412096	CRESSON 3 NW TX US	320	32.53333	-97.61667	20020402	9999	9999	0	0	0
GHCND:USC00412096	CRESSON 3 NW TX US	320	32.53333	-97.61667	20020403	9999	9999	0	0	0
GHCND:USC00412096	CRESSON 3 NW TX US	320	32.53333	-97.61667	20020404	9999	9999	0	0	0
GHCND:USC00412096	CRESSON 3 NW TX US	320	32.53333	-97.61667	20020405	9999	9999	0	0	0
GHCND:USC00412096	CRESSON 3 NW TX US	320	32.53333	-97.61667	20020406	9999	9999	0	0	0
GHCND:USC00412096	CRESSON 3 NW TX US	320	32.53333	-97.61667	20020407	9999	9999	284	0	0
GHCND:USC00412096	CRESSON 3 NW TX US	320	32.53333	-97.61667	20020408	9999	9999	269	0	0

STATION	STATION_NAME	ELEVATION	LATITUDE	LONGITUDE	DATE	DAPR	MDPR	PRCP	SNOW	SNWD	
GHCND:USC00412096	CRESSON 3 NW TX US	320	32.53333	-97.61667	20020409	9999	9999	0	0	0	
GHCND:USC00412096	CRESSON 3 NW TX US	320	32.53333	-97.61667	20020410	9999	9999	0	0	0	
GHCND:USC00412096	CRESSON 3 NW TX US	320	32.53333	-97.61667	20020411	9999	9999	0	0	0	
GHCND:USC00412096	CRESSON 3 NW TX US	320	32.53333	-97.61667	20020412	9999	9999	0	0	0	
GHCND:USC00412096	CRESSON 3 NW TX US	320	32.53333	-97.61667	20020413	9999	9999	0	0	0	
GHCND:USC00412096	CRESSON 3 NW TX US	320	32.53333	-97.61667	20020414	9999	9999	224	0	0	
GHCND:USC00412096	CRESSON 3 NW TX US	320	32.53333	-97.61667	20020415	9999	9999	0	0	0	
GHCND:USC00412096	CRESSON 3 NW TX US	320	32.53333	-97.61667	20020416	9999	9999	0	0	0	
GHCND:USC00412096	CRESSON 3 NW TX US	320	32.53333	-97.61667	20020417	9999	9999	71	0	0	
GHCND:USC00412096	CRESSON 3 NW TX US	320	32.53333	-97.61667	20020418	9999	9999	0	0	0	
GHCND:USC00412096	CRESSON 3 NW TX US	320	32.53333	-97.61667	20020419	9999	9999	0	0	0	
GHCND:USC00412096	CRESSON 3 NW TX US	320	32.53333	-97.61667	20020420	9999	9999	0	0	0	
GHCND:USC00412096	CRESSON 3 NW TX US	320	32.53333	-97.61667	20020421	9999	9999	0	0	0	
GHCND:USC00412096	CRESSON 3 NW TX US	320	32.53333	-97.61667	20020422	9999	9999	0	0	0	
GHCND:USC00412096	CRESSON 3 NW TX US	320	32.53333	-97.61667	20020423	9999	9999	0	0	0	
GHCND:USC00412096	CRESSON 3 NW TX US	320	32.53333	-97.61667	20020424	9999	9999	0	0	0	
GHCND:USC00412096	CRESSON 3 NW TX US	320	32.53333	-97.61667	20020425	9999	9999	0	0	0	
GHCND:USC00412096	CRESSON 3 NW TX US	320	32.53333	-97.61667	20020426	9999	9999	48	0	0	
GHCND:USC00412096	CRESSON 3 NW TX US	320	32.53333	-97.61667	20020427	9999	9999	3	0	0	
GHCND:USC00412096	CRESSON 3 NW TX US	320	32.53333	-97.61667	20020428	9999	9999	0	0	0	
GHCND:USC00412096	CRESSON 3 NW TX US	320	32.53333	-97.61667	20020429	9999	9999	0	0	0	
GHCND:USC00412096	CRESSON 3 NW TX US	320	32.53333	-97.61667	20020430	9999	9999	0	0	0	
GHCND:USC00412096	CRESSON 3 NW TX US	320	32.53333	-97.61667	20020501	9999	9999	0	0	0	
GHCND:USC00412096	CRESSON 3 NW TX US	320	32.53333	-97.61667	20020502	9999	9999	0	0	0	
GHCND:USC00412096	CRESSON 3 NW TX US	320	32.53333	-97.61667	20020503	9999	9999	107	0	0	
GHCND:USC00412096	CRESSON 3 NW TX US	320	32.53333	-97.61667	20020504	9999	9999	58	0	0	
GHCND:USC00412096	CRESSON 3 NW TX US	320	32.53333	-97.61667	20020505	9999	9999	300	0	0	
GHCND:USC00412096	CRESSON 3 NW TX US	320	32.53333	-97.61667	20020506	9999	9999	0	0	0	
GHCND:USC00412096	CRESSON 3 NW TX US	320	32.53333	-97.61667	20020507	9999	9999	0	0	0	
GHCND:USC00412096	CRESSON 3 NW TX US	320	32.53333	-97.61667	20020508	9999	9999	0	0	0	
GHCND:USC00412096	CRESSON 3 NW TX US	320	32.53333	-97.61667	20020509	9999	9999	3	0	0	
GHCND:USC00412096	CRESSON 3 NW TX US	320	32.53333	-97.61667	20020510	9999	9999	612	0	0	
GHCND:USC00412096	CRESSON 3 NW TX US	320	32.53333	-97.61667	20020511	9999	9999	0	0	0	
GHCND:USC00412096	CRESSON 3 NW TX US	320	32.53333	-97.61667	20020512	9999	9999	0	0	0	
GHCND:USC00412096	CRESSON 3 NW TX US	320	32.53333	-97.61667	20020513	9999	9999	74	0	0	
GHCND:USC00412096	CRESSON 3 NW TX US	320	32.53333	-97.61667	20020514	9999	9999	0	0	0	
GHCND:USC00412096	CRESSON 3 NW TX US	320	32.53333	-97.61667	20020515	9999	9999	0	0	0	
GHCND:USC00412096	CRESSON 3 NW TX US	320	32.53333	-97.61667	20020516	9999	9999	0	0	0	
GHCND:USC00412096	CRESSON 3 NW TX US	320	32.53333	-97.61667	20020517	9999	9999	0	0	0	
GHCND:USC00412096	CRESSON 3 NW TX US	320	32.53333	-97.61667	20020518	9999	9999	20	0	0	
GHCND:USC00412096	CRESSON 3 NW TX US	320	32.53333	-97.61667	20020519	9999	9999	0	0	0	

STATION	STATION_NAME	ELEVATION	LATITUDE	LONGITUDE	DATE	DAPR	MDPR	PRCP	SNOW	SNWD	
GHCND:USC00412096	CRESSON 3 NW TX US	320	32.53333	-97.61667	20020520	9999	9999	0	0	0	
GHCND:USC00412096	CRESSON 3 NW TX US	320	32.53333	-97.61667	20020521	9999	9999	0	0	0	
GHCND:USC00412096	CRESSON 3 NW TX US	320	32.53333	-97.61667	20020522	9999	9999	0	0	0	
GHCND:USC00412096	CRESSON 3 NW TX US	320	32.53333	-97.61667	20020523	9999	9999	0	0	0	
GHCND:USC00412096	CRESSON 3 NW TX US	320	32.53333	-97.61667	20020524	9999	9999	0	0	0	
GHCND:USC00412096	CRESSON 3 NW TX US	320	32.53333	-97.61667	20020525	9999	9999	0	0	0	
GHCND:USC00412096	CRESSON 3 NW TX US	320	32.53333	-97.61667	20020526	9999	9999	8	0	0	
GHCND:USC00412096	CRESSON 3 NW TX US	320	32.53333	-97.61667	20020527	9999	9999	0	0	0	
GHCND:USC00412096	CRESSON 3 NW TX US	320	32.53333	-97.61667	20020528	9999	9999	348	0	0	
GHCND:USC00412096	CRESSON 3 NW TX US	320	32.53333	-97.61667	20020529	9999	9999	104	0	0	
GHCND:USC00412096	CRESSON 3 NW TX US	320	32.53333	-97.61667	20020530	9999	9999	0	0	0	
GHCND:USC00412096	CRESSON 3 NW TX US	320	32.53333	-97.61667	20020531	9999	9999	0	0	0	
GHCND:USC00412096	CRESSON 3 NW TX US	320	32.53333	-97.61667	20020601	9999	9999	0	0	0	
GHCND:USC00412096	CRESSON 3 NW TX US	320	32.53333	-97.61667	20020602	9999	9999	0	0	0	
GHCND:USC00412096	CRESSON 3 NW TX US	320	32.53333	-97.61667	20020603	9999	9999	0	0	0	
GHCND:USC00412096	CRESSON 3 NW TX US	320	32.53333	-97.61667	20020604	9999	9999	0	0	0	
GHCND:USC00412096	CRESSON 3 NW TX US	320	32.53333	-97.61667	20020605	9999	9999	0	0	0	
GHCND:USC00412096	CRESSON 3 NW TX US	320	32.53333	-97.61667	20020606	9999	9999	91	0	0	
GHCND:USC00412096	CRESSON 3 NW TX US	320	32.53333	-97.61667	20020607	9999	9999	0	0	0	
GHCND:USC00412096	CRESSON 3 NW TX US	320	32.53333	-97.61667	20020608	9999	9999	0	0	0	
GHCND:USC00412096	CRESSON 3 NW TX US	320	32.53333	-97.61667	20020609	9999	9999	0	0	0	
GHCND:USC00412096	CRESSON 3 NW TX US	320	32.53333	-97.61667	20020610	9999	9999	0	0	0	
GHCND:USC00412096	CRESSON 3 NW TX US	320	32.53333	-97.61667	20020611	9999	9999	0	0	0	
GHCND:USC00412096	CRESSON 3 NW TX US	320	32.53333	-97.61667	20020612	9999	9999	0	0	0	
GHCND:USC00412096	CRESSON 3 NW TX US	320	32.53333	-97.61667	20020613	9999	9999	0	0	0	
GHCND:USC00412096	CRESSON 3 NW TX US	320	32.53333	-97.61667	20020614	9999	9999	130	0	0	
GHCND:USC00412096	CRESSON 3 NW TX US	320	32.53333	-97.61667	20020615	9999	9999	0	0	0	
GHCND:USC00412096	CRESSON 3 NW TX US	320	32.53333	-97.61667	20020616	9999	9999	142	0	0	
GHCND:USC00412096	CRESSON 3 NW TX US	320	32.53333	-97.61667	20020617	9999	9999	0	0	0	
GHCND:USC00412096	CRESSON 3 NW TX US	320	32.53333	-97.61667	20020618	9999	9999	0	0	0	
GHCND:USC00412096	CRESSON 3 NW TX US	320	32.53333	-97.61667	20020619	9999	9999	0	0	0	
GHCND:USC00412096	CRESSON 3 NW TX US	320	32.53333	-97.61667	20020620	9999	9999	0	0	0	
GHCND:USC00412096	CRESSON 3 NW TX US	320	32.53333	-97.61667	20020621	9999	9999	0	0	0	
GHCND:USC00412096	CRESSON 3 NW TX US	320	32.53333	-97.61667	20020622	9999	9999	0	0	0	
GHCND:USC00412096	CRESSON 3 NW TX US	320	32.53333	-97.61667	20020623	9999	9999	0	0	0	
GHCND:USC00412096	CRESSON 3 NW TX US	320	32.53333	-97.61667	20020624	9999	9999	0	0	0	
GHCND:USC00412096	CRESSON 3 NW TX US	320	32.53333	-97.61667	20020625	9999	9999	0	0	0	
GHCND:USC00412096	CRESSON 3 NW TX US	320	32.53333	-97.61667	20020626	9999	9999	0	0	0	
GHCND:USC00412096	CRESSON 3 NW TX US	320	32.53333	-97.61667	20020627	9999	9999	0	0	0	
GHCND:USC00412096	CRESSON 3 NW TX US	320	32.53333	-97.61667	20020628	9999	9999	0	0	0	
GHCND:USC00412096	CRESSON 3 NW TX US	320	32.53333	-97.61667	20020629	9999	9999	0	0	0	

STATION	STATION_NAME	ELEVATION	LATITUDE	LONGITUDE	DATE	DAPR	MDPR	PRCP	SNOW	SNWD
GHCND:USC00412096	CRESSON 3 NW TX US	320	32.53333	-97.61667	20020630	9999	9999	15	0	0
GHCND:USC00412096	CRESSON 3 NW TX US	320	32.53333	-97.61667	20020701	9999	9999	480	0	0
GHCND:USC00412096	CRESSON 3 NW TX US	320	32.53333	-97.61667	20020702	9999	9999	114	0	0
GHCND:USC00412096	CRESSON 3 NW TX US	320	32.53333	-97.61667	20020703	9999	9999	160	0	0
GHCND:USC00412096	CRESSON 3 NW TX US	320	32.53333	-97.61667	20020704	9999	9999	20	0	0
GHCND:USC00412096	CRESSON 3 NW TX US	320	32.53333	-97.61667	20020705	9999	9999	69	0	0
GHCND:USC00412096	CRESSON 3 NW TX US	320	32.53333	-97.61667	20020706	9999	9999	13	0	0
GHCND:USC00412096	CRESSON 3 NW TX US	320	32.53333	-97.61667	20020707	9999	9999	0	0	0
GHCND:USC00412096	CRESSON 3 NW TX US	320	32.53333	-97.61667	20020708	9999	9999	0	0	0
GHCND:USC00412096	CRESSON 3 NW TX US	320	32.53333	-97.61667	20020709	9999	9999	0	0	0
GHCND:USC00412096	CRESSON 3 NW TX US	320	32.53333	-97.61667	20020710	9999	9999	0	0	0
GHCND:USC00412096	CRESSON 3 NW TX US	320	32.53333	-97.61667	20020711	9999	9999	0	0	0
GHCND:USC00412096	CRESSON 3 NW TX US	320	32.53333	-97.61667	20020712	9999	9999	0	0	0
GHCND:USC00412096	CRESSON 3 NW TX US	320	32.53333	-97.61667	20020713	9999	9999	0	0	0
GHCND:USC00412096	CRESSON 3 NW TX US	320	32.53333	-97.61667	20020714	9999	9999	0	0	0
GHCND:USC00412096	CRESSON 3 NW TX US	320	32.53333	-97.61667	20020715	9999	9999	0	0	0
GHCND:USC00412096	CRESSON 3 NW TX US	320	32.53333	-97.61667	20020716	9999	9999	38	0	0
GHCND:USC00412096	CRESSON 3 NW TX US	320	32.53333	-97.61667	20020717	9999	9999	3	0	0
GHCND:USC00412096	CRESSON 3 NW TX US	320	32.53333	-97.61667	20020718	9999	9999	56	0	0
GHCND:USC00412096	CRESSON 3 NW TX US	320	32.53333	-97.61667	20020719	9999	9999	0	0	0
GHCND:USC00412096	CRESSON 3 NW TX US	320	32.53333	-97.61667	20020720	9999	9999	0	0	0
GHCND:USC00412096	CRESSON 3 NW TX US	320	32.53333	-97.61667	20020721	9999	9999	0	0	0
GHCND:USC00412096	CRESSON 3 NW TX US	320	32.53333	-97.61667	20020722	9999	9999	0	0	0
GHCND:USC00412096	CRESSON 3 NW TX US	320	32.53333	-97.61667	20020723	9999	9999	0	0	0
GHCND:USC00412096	CRESSON 3 NW TX US	320	32.53333	-97.61667	20020724	9999	9999	0	0	0
GHCND:USC00412096	CRESSON 3 NW TX US	320	32.53333	-97.61667	20020725	9999	9999	0	0	0
GHCND:USC00412096	CRESSON 3 NW TX US	320	32.53333	-97.61667	20020726	9999	9999	0	0	0
GHCND:USC00412096	CRESSON 3 NW TX US	320	32.53333	-97.61667	20020727	9999	9999	0	0	0
GHCND:USC00412096	CRESSON 3 NW TX US	320	32.53333	-97.61667	20020728	9999	9999	0	0	0
GHCND:USC00412096	CRESSON 3 NW TX US	320	32.53333	-97.61667	20020729	9999	9999	0	0	0
GHCND:USC00412096	CRESSON 3 NW TX US	320	32.53333	-97.61667	20020730	9999	9999	0	0	0
GHCND:USC00412096	CRESSON 3 NW TX US	320	32.53333	-97.61667	20020731	9999	9999	89	0	0
GHCND:USC00412096	CRESSON 3 NW TX US	320	32.53333	-97.61667	20020801	9999	9999	0	0	0
GHCND:USC00412096	CRESSON 3 NW TX US	320	32.53333	-97.61667	20020802	9999	9999	0	0	0
GHCND:USC00412096	CRESSON 3 NW TX US	320	32.53333	-97.61667	20020803	9999	9999	0	0	0
GHCND:USC00412096	CRESSON 3 NW TX US	320	32.53333	-97.61667	20020804	9999	9999	0	0	0
GHCND:USC00412096	CRESSON 3 NW TX US	320	32.53333	-97.61667	20020805	9999	9999	0	0	0
GHCND:USC00412096	CRESSON 3 NW TX US	320	32.53333	-97.61667	20020806	9999	9999	0	0	0
GHCND:USC00412096	CRESSON 3 NW TX US	320	32.53333	-97.61667	20020807	9999	9999	0	0	0
GHCND:USC00412096	CRESSON 3 NW TX US	320	32.53333	-97.61667	20020808	9999	9999	0	0	0
GHCND:USC00412096	CRESSON 3 NW TX US	320	32.53333	-97.61667	20020809	9999	9999	0	0	0





STATION	STATION_NAME	ELEVATION	LATITUDE	LONGITUDE	DATE	DAPR	MDPR	PRCP	SNOW	SNWD
GHCND:USC00412096	CRESSON 3 NW TX US	320	32.53333	-97.61667	20020920	9999	9999	86	0	0
GHCND:USC00412096	CRESSON 3 NW TX US	320	32.53333	-97.61667	20020921	9999	9999	0	0	0
GHCND:USC00412096	CRESSON 3 NW TX US	320	32.53333	-97.61667	20020922	9999	9999	0	0	0
GHCND:USC00412096	CRESSON 3 NW TX US	320	32.53333	-97.61667	20020923	9999	9999	0	0	0
GHCND:USC00412096	CRESSON 3 NW TX US	320	32.53333	-97.61667	20020924	9999	9999	0	0	0
GHCND:USC00412096	CRESSON 3 NW TX US	320	32.53333	-97.61667	20020925	9999	9999	0	0	0
GHCND:USC00412096	CRESSON 3 NW TX US	320	32.53333	-97.61667	20020926	9999	9999	0	0	0
GHCND:USC00412096	CRESSON 3 NW TX US	320	32.53333	-97.61667	20020927	9999	9999	0	0	0
GHCND:USC00412096	CRESSON 3 NW TX US	320	32.53333	-97.61667	20020928	9999	9999	0	0	0
GHCND:USC00412096	CRESSON 3 NW TX US	320	32.53333	-97.61667	20020929	9999	9999	0	0	0
GHCND:USC00412096	CRESSON 3 NW TX US	320	32.53333	-97.61667	20020930	9999	9999	0	0	0
GHCND:USC00412096	CRESSON 3 NW TX US	320	32.53333	-97.61667	20021001	9999	9999	0	0	0
GHCND:USC00412096	CRESSON 3 NW TX US	320	32.53333	-97.61667	20021002	9999	9999	0	0	0
GHCND:USC00412096	CRESSON 3 NW TX US	320	32.53333	-97.61667	20021003	9999	9999	0	0	0
GHCND:USC00412096	CRESSON 3 NW TX US	320	32.53333	-97.61667	20021004	9999	9999	0	0	0
GHCND:USC00412096	CRESSON 3 NW TX US	320	32.53333	-97.61667	20021005	9999	9999	0	0	0
GHCND:USC00412096	CRESSON 3 NW TX US	320	32.53333	-97.61667	20021006	9999	9999	0	0	0
GHCND:USC00412096	CRESSON 3 NW TX US	320	32.53333	-97.61667	20021007	9999	9999	48	0	0
GHCND:USC00412096	CRESSON 3 NW TX US	320	32.53333	-97.61667	20021008	9999	9999	30	0	0
GHCND:USC00412096	CRESSON 3 NW TX US	320	32.53333	-97.61667	20021009	9999	9999	381	0	0
GHCND:USC00412096	CRESSON 3 NW TX US	320	32.53333	-97.61667	20021010	9999	9999	8	0	0
GHCND:USC00412096	CRESSON 3 NW TX US	320	32.53333	-97.61667	20021011	9999	9999	0	0	0
GHCND:USC00412096	CRESSON 3 NW TX US	320	32.53333	-97.61667	20021012	9999	9999	0	0	0
GHCND:USC00412096	CRESSON 3 NW TX US	320	32.53333	-97.61667	20021013	9999	9999	0	0	0
GHCND:USC00412096	CRESSON 3 NW TX US	320	32.53333	-97.61667	20021014	9999	9999	0	0	0
GHCND:USC00412096	CRESSON 3 NW TX US	320	32.53333	-97.61667	20021015	9999	9999	0	0	0
GHCND:USC00412096	CRESSON 3 NW TX US	320	32.53333	-97.61667	20021016	9999	9999	0	0	0
GHCND:USC00412096	CRESSON 3 NW TX US	320	32.53333	-97.61667	20021017	9999	9999	0	0	0
GHCND:USC00412096	CRESSON 3 NW TX US	320	32.53333	-97.61667	20021018	9999	9999	0	0	0
GHCND:USC00412096	CRESSON 3 NW TX US	320	32.53333	-97.61667	20021019	9999	9999	955	0	0
GHCND:USC00412096	CRESSON 3 NW TX US	320	32.53333	-97.61667	20021020	9999	9999	5	0	0
GHCND:USC00412096	CRESSON 3 NW TX US	320	32.53333	-97.61667	20021021	9999	9999	0	0	0
GHCND:USC00412096	CRESSON 3 NW TX US	320	32.53333	-97.61667	20021022	9999	9999	130	0	0
GHCND:USC00412096	CRESSON 3 NW TX US	320	32.53333	-97.61667	20021023	9999	9999	20	0	0
GHCND:USC00412096	CRESSON 3 NW TX US	320	32.53333	-97.61667	20021024	9999	9999	5	0	0
GHCND:USC00412096	CRESSON 3 NW TX US	320	32.53333	-97.61667	20021025	9999	9999	66	0	0
GHCND:USC00412096	CRESSON 3 NW TX US	320	32.53333	-97.61667	20021026	9999	9999	13	0	0
GHCND:USC00412096	CRESSON 3 NW TX US	320	32.53333	-97.61667	20021027	9999	9999	0	0	0
GHCND:USC00412096	CRESSON 3 NW TX US	320	32.53333	-97.61667	20021028	9999	9999	23	0	0
GHCND:USC00412096	CRESSON 3 NW TX US	320	32.53333	-97.61667	20021029	9999	9999	0	0	0
GHCND:USC00412096	CRESSON 3 NW TX US	320	32.53333	-97.61667	20021030	9999	9999	0	0	0



STATION	STATION_NAME	ELEVATION	LATITUDE	LONGITUDE	DATE	DAPR	MDPR	PRCP	SNOW	SNWD
GHCND:USC00412096	CRESSON 3 NW TX US	320	32.53333	-97.61667	20021211	9999	9999	3	0	0
GHCND:USC00412096	CRESSON 3 NW TX US	320	32.53333	-97.61667	20021212	9999	9999	0	0	0
GHCND:USC00412096	CRESSON 3 NW TX US	320	32.53333	-97.61667	20021213	9999	9999	10	0	0
GHCND:USC00412096	CRESSON 3 NW TX US	320	32.53333	-97.61667	20021214	9999	9999	0	0	0
GHCND:USC00412096	CRESSON 3 NW TX US	320	32.53333	-97.61667	20021215	9999	9999	0	0	0
GHCND:USC00412096	CRESSON 3 NW TX US	320	32.53333	-97.61667	20021216	9999	9999	0	0	0
GHCND:USC00412096	CRESSON 3 NW TX US	320	32.53333	-97.61667	20021217	9999	9999	0	0	0
GHCND:USC00412096	CRESSON 3 NW TX US	320	32.53333	-97.61667	20021218	9999	9999	0	0	0
GHCND:USC00412096	CRESSON 3 NW TX US	320	32.53333	-97.61667	20021219	9999	9999	0	0	0
GHCND:USC00412096	CRESSON 3 NW TX US	320	32.53333	-97.61667	20021220	9999	9999	0	0	0
GHCND:USC00412096	CRESSON 3 NW TX US	320	32.53333	-97.61667	20021221	9999	9999	0	0	0
GHCND:USC00412096	CRESSON 3 NW TX US	320	32.53333	-97.61667	20021222	9999	9999	0	0	0
GHCND:USC00412096	CRESSON 3 NW TX US	320	32.53333	-97.61667	20021223	9999	9999	104	0	0
GHCND:USC00412096	CRESSON 3 NW TX US	320	32.53333	-97.61667	20021224	9999	9999	152	0	0
GHCND:USC00412096	CRESSON 3 NW TX US	320	32.53333	-97.61667	20021225	9999	9999	0	0	0
GHCND:USC00412096	CRESSON 3 NW TX US	320	32.53333	-97.61667	20021226	9999	9999	0	0	0
GHCND:USC00412096	CRESSON 3 NW TX US	320	32.53333	-97.61667	20021227	9999	9999	0	0	0
GHCND:USC00412096	CRESSON 3 NW TX US	320	32.53333	-97.61667	20021228	9999	9999	0	0	0
GHCND:USC00412096	CRESSON 3 NW TX US	320	32.53333	-97.61667	20021229	9999	9999	0	0	0
GHCND:USC00412096	CRESSON 3 NW TX US	320	32.53333	-97.61667	20021230	9999	9999	5	0	0
GHCND:USC00412096	CRESSON 3 NW TX US	320	32.53333	-97.61667	20021231	9999	9999	132	0	0
GHCND:USC00412096	CRESSON 3 NW TX US	320	32.53333	-97.61667	20030101	9999	9999	0	0	0
GHCND:USC00412096	CRESSON 3 NW TX US	320	32.53333	-97.61667	20030102	9999	9999	0	0	0
GHCND:USC00412096	CRESSON 3 NW TX US	320	32.53333	-97.61667	20030103	9999	9999	0	0	0
GHCND:USC00412096	CRESSON 3 NW TX US	320	32.53333	-97.61667	20030104	9999	9999	0	0	0
GHCND:USC00412096	CRESSON 3 NW TX US	320	32.53333	-97.61667	20030105	9999	9999	0	0	0
GHCND:USC00412096	CRESSON 3 NW TX US	320	32.53333	-97.61667	20030106	9999	9999	0	0	0
GHCND:USC00412096	CRESSON 3 NW TX US	320	32.53333	-97.61667	20030107	9999	9999	0	0	0
GHCND:USC00412096	CRESSON 3 NW TX US	320	32.53333	-97.61667	20030108	9999	9999	0	0	0
GHCND:USC00412096	CRESSON 3 NW TX US	320	32.53333	-97.61667	20030109	9999	9999	0	0	0
GHCND:USC00412096	CRESSON 3 NW TX US	320	32.53333	-97.61667	20030110	9999	9999	0	0	0
GHCND:USC00412096	CRESSON 3 NW TX US	320	32.53333	-97.61667	20030111	9999	9999	0	0	0
GHCND:USC00412096	CRESSON 3 NW TX US	320	32.53333	-97.61667	20030112	9999	9999	0	0	0
GHCND:USC00412096	CRESSON 3 NW TX US	320	32.53333	-97.61667	20030113	9999	9999	97	0	0
GHCND:USC00412096	CRESSON 3 NW TX US	320	32.53333	-97.61667	20030114	9999	9999	0	0	0
GHCND:USC00412096	CRESSON 3 NW TX US	320	32.53333	-97.61667	20030115	9999	9999	0	0	0
GHCND:USC00412096	CRESSON 3 NW TX US	320	32.53333	-97.61667	20030116	9999	9999	0	0	0
GHCND:USC00412096	CRESSON 3 NW TX US	320	32.53333	-97.61667	20030117	9999	9999	0	0	0
GHCND:USC00412096	CRESSON 3 NW TX US	320	32.53333	-97.61667	20030118	9999	9999	0	0	0
GHCND:USC00412096	CRESSON 3 NW TX US	320	32.53333	-97.61667	20030119	9999	9999	0	0	0
GHCND:USC00412096	CRESSON 3 NW TX US	320	32.53333	-97.61667	20030120	9999	9999	0	0	0

STATION	STATION_NAME	ELEVATION	LATITUDE	LONGITUDE	DATE	DAPR	MDPR	PRCP	SNOW	SNWD	
GHCND:USC00412096	CRESSON 3 NW TX US	320	32.53333	-97.61667	20030121	9999	9999	0	0	0	
GHCND:USC00412096	CRESSON 3 NW TX US	320	32.53333	-97.61667	20030122	9999	9999	0	0	0	
GHCND:USC00412096	CRESSON 3 NW TX US	320	32.53333	-97.61667	20030123	9999	9999	0	0	0	
GHCND:USC00412096	CRESSON 3 NW TX US	320	32.53333	-97.61667	20030124	9999	9999	0	0	0	
GHCND:USC00412096	CRESSON 3 NW TX US	320	32.53333	-97.61667	20030125	9999	9999	0	0	0	
GHCND:USC00412096	CRESSON 3 NW TX US	320	32.53333	-97.61667	20030126	9999	9999	33	0	0	
GHCND:USC00412096	CRESSON 3 NW TX US	320	32.53333	-97.61667	20030127	9999	9999	0	0	0	
GHCND:USC00412096	CRESSON 3 NW TX US	320	32.53333	-97.61667	20030128	9999	9999	0	0	0	
GHCND:USC00412096	CRESSON 3 NW TX US	320	32.53333	-97.61667	20030129	9999	9999	0	0	0	
GHCND:USC00412096	CRESSON 3 NW TX US	320	32.53333	-97.61667	20030130	9999	9999	0	0	0	
GHCND:USC00412096	CRESSON 3 NW TX US	320	32.53333	-97.61667	20030131	9999	9999	0	0	0	
GHCND:USC00412096	CRESSON 3 NW TX US	320	32.53333	-97.61667	20030201	9999	9999	0	0	0	
GHCND:USC00412096	CRESSON 3 NW TX US	320	32.53333	-97.61667	20030202	9999	9999	0	0	0	
GHCND:USC00412096	CRESSON 3 NW TX US	320	32.53333	-97.61667	20030203	9999	9999	0	0	0	
GHCND:USC00412096	CRESSON 3 NW TX US	320	32.53333	-97.61667	20030204	9999	9999	0	0	0	
GHCND:USC00412096	CRESSON 3 NW TX US	320	32.53333	-97.61667	20030205	9999	9999	0	0	0	
GHCND:USC00412096	CRESSON 3 NW TX US	320	32.53333	-97.61667	20030206	9999	9999	155	0	0	
GHCND:USC00412096	CRESSON 3 NW TX US	320	32.53333	-97.61667	20030207	9999	9999	0	0	0	
GHCND:USC00412096	CRESSON 3 NW TX US	320	32.53333	-97.61667	20030208	9999	9999	0	0	0	
GHCND:USC00412096	CRESSON 3 NW TX US	320	32.53333	-97.61667	20030209	9999	9999	8	0	0	
GHCND:USC00412096	CRESSON 3 NW TX US	320	32.53333	-97.61667	20030210	9999	9999	0	0	0	
GHCND:USC00412096	CRESSON 3 NW TX US	320	32.53333	-97.61667	20030211	9999	9999	0	0	0	
GHCND:USC00412096	CRESSON 3 NW TX US	320	32.53333	-97.61667	20030212	9999	9999	0	0	0	
GHCND:USC00412096	CRESSON 3 NW TX US	320	32.53333	-97.61667	20030213	9999	9999	3	0	0	
GHCND:USC00412096	CRESSON 3 NW TX US	320	32.53333	-97.61667	20030214	9999	9999	66	0	0	
GHCND:USC00412096	CRESSON 3 NW TX US	320	32.53333	-97.61667	20030215	9999	9999	43	0	0	
GHCND:USC00412096	CRESSON 3 NW TX US	320	32.53333	-97.61667	20030216	9999	9999	0	0	0	
GHCND:USC00412096	CRESSON 3 NW TX US	320	32.53333	-97.61667	20030217	9999	9999	0	0	0	
GHCND:USC00412096	CRESSON 3 NW TX US	320	32.53333	-97.61667	20030218	9999	9999	0	0	0	
GHCND:USC00412096	CRESSON 3 NW TX US	320	32.53333	-97.61667	20030219	9999	9999	0	0	0	
GHCND:USC00412096	CRESSON 3 NW TX US	320	32.53333	-97.61667	20030220	9999	9999	13	0	0	
GHCND:USC00412096	CRESSON 3 NW TX US	320	32.53333	-97.61667	20030221	9999	9999	274	0	0	
GHCND:USC00412096	CRESSON 3 NW TX US	320	32.53333	-97.61667	20030222	9999	9999	432	0	0	
GHCND:USC00412096	CRESSON 3 NW TX US	320	32.53333	-97.61667	20030223	9999	9999	0	0	0	
GHCND:USC00412096	CRESSON 3 NW TX US	320	32.53333	-97.61667	20030224	9999	9999	0	0	0	
GHCND:USC00412096	CRESSON 3 NW TX US	320	32.53333	-97.61667	20030225	9999	9999	76	0	0	
GHCND:USC00412096	CRESSON 3 NW TX US	320	32.53333	-97.61667	20030226	9999	9999	0	0	0	
GHCND:USC00412096	CRESSON 3 NW TX US	320	32.53333	-97.61667	20030227	9999	9999	0	0	0	
GHCND:USC00412096	CRESSON 3 NW TX US	320	32.53333	-97.61667	20030228	9999	9999	0	0	0	
GHCND:USC00412096	CRESSON 3 NW TX US	320	32.53333	-97.61667	20030301	9999	9999	3	0	0	
GHCND:USC00412096	CRESSON 3 NW TX US	320	32.53333	-97.61667	20030302	9999	9999	8	0	0	



STATION	STATION_NAME	ELEVATION	LATITUDE	LONGITUDE	DATE	DAPR	MDPR	PRCP	SNOW	SNWD	
GHCND:USC00412096	CRESSON 3 NW TX US	320	32.53333	-97.61667	20030413	9999	9999	0	0	0	
GHCND:USC00412096	CRESSON 3 NW TX US	320	32.53333	-97.61667	20030414	9999	9999	0	0	0	
GHCND:USC00412096	CRESSON 3 NW TX US	320	32.53333	-97.61667	20030415	9999	9999	0	0	0	
GHCND:USC00412096	CRESSON 3 NW TX US	320	32.53333	-97.61667	20030416	9999	9999	0	0	0	
GHCND:USC00412096	CRESSON 3 NW TX US	320	32.53333	-97.61667	20030417	9999	9999	0	0	0	
GHCND:USC00412096	CRESSON 3 NW TX US	320	32.53333	-97.61667	20030418	9999	9999	0	0	0	
GHCND:USC00412096	CRESSON 3 NW TX US	320	32.53333	-97.61667	20030419	9999	9999	0	0	0	
GHCND:USC00412096	CRESSON 3 NW TX US	320	32.53333	-97.61667	20030420	9999	9999	0	0	0	
GHCND:USC00412096	CRESSON 3 NW TX US	320	32.53333	-97.61667	20030421	9999	9999	0	0	0	
GHCND:USC00412096	CRESSON 3 NW TX US	320	32.53333	-97.61667	20030422	9999	9999	0	0	0	
GHCND:USC00412096	CRESSON 3 NW TX US	320	32.53333	-97.61667	20030423	9999	9999	28	0	0	
GHCND:USC00412096	CRESSON 3 NW TX US	320	32.53333	-97.61667	20030424	9999	9999	114	0	0	
GHCND:USC00412096	CRESSON 3 NW TX US	320	32.53333	-97.61667	20030425	9999	9999	0	0	0	
GHCND:USC00412096	CRESSON 3 NW TX US	320	32.53333	-97.61667	20030426	9999	9999	0	0	0	
GHCND:USC00412096	CRESSON 3 NW TX US	320	32.53333	-97.61667	20030427	9999	9999	0	0	0	
GHCND:USC00412096	CRESSON 3 NW TX US	320	32.53333	-97.61667	20030428	9999	9999	0	0	0	
GHCND:USC00412096	CRESSON 3 NW TX US	320	32.53333	-97.61667	20030429	9999	9999	0	0	0	
GHCND:USC00412096	CRESSON 3 NW TX US	320	32.53333	-97.61667	20030430	9999	9999	48	0	0	
GHCND:USC00412096	CRESSON 3 NW TX US	320	32.53333	-97.61667	20030501	9999	9999	0	0	0	
GHCND:USC00412096	CRESSON 3 NW TX US	320	32.53333	-97.61667	20030502	9999	9999	5	0	0	
GHCND:USC00412096	CRESSON 3 NW TX US	320	32.53333	-97.61667	20030503	9999	9999	79	0	0	
GHCND:USC00412096	CRESSON 3 NW TX US	320	32.53333	-97.61667	20030504	9999	9999	0	0	0	
GHCND:USC00412096	CRESSON 3 NW TX US	320	32.53333	-97.61667	20030505	9999	9999	0	0	0	
GHCND:USC00412096	CRESSON 3 NW TX US	320	32.53333	-97.61667	20030506	9999	9999	0	0	0	
GHCND:USC00412096	CRESSON 3 NW TX US	320	32.53333	-97.61667	20030507	9999	9999	0	0	0	
GHCND:USC00412096	CRESSON 3 NW TX US	320	32.53333	-97.61667	20030508	9999	9999	0	0	0	
GHCND:USC00412096	CRESSON 3 NW TX US	320	32.53333	-97.61667	20030509	9999	9999	0	0	0	
GHCND:USC00412096	CRESSON 3 NW TX US	320	32.53333	-97.61667	20030510	9999	9999	0	0	0	
GHCND:USC00412096	CRESSON 3 NW TX US	320	32.53333	-97.61667	20030511	9999	9999	0	0	0	
GHCND:USC00412096	CRESSON 3 NW TX US	320	32.53333	-97.61667	20030512	9999	9999	0	0	0	
GHCND:USC00412096	CRESSON 3 NW TX US	320	32.53333	-97.61667	20030513	9999	9999	178	0	0	
GHCND:USC00412096	CRESSON 3 NW TX US	320	32.53333	-97.61667	20030514	9999	9999	0	0	0	
GHCND:USC00412096	CRESSON 3 NW TX US	320	32.53333	-97.61667	20030515	9999	9999	180	0	0	
GHCND:USC00412096	CRESSON 3 NW TX US	320	32.53333	-97.61667	20030516	9999	9999	5	0	0	
GHCND:USC00412096	CRESSON 3 NW TX US	320	32.53333	-97.61667	20030517	9999	9999	0	0	0	
GHCND:USC00412096	CRESSON 3 NW TX US	320	32.53333	-97.61667	20030518	9999	9999	0	0	0	
GHCND:USC00412096	CRESSON 3 NW TX US	320	32.53333	-97.61667	20030519	9999	9999	0	0	0	
GHCND:USC00412096	CRESSON 3 NW TX US	320	32.53333	-97.61667	20030520	9999	9999	15	0	0	
GHCND:USC00412096	CRESSON 3 NW TX US	320	32.53333	-97.61667	20030521	9999	9999	191	0	0	
GHCND:USC00412096	CRESSON 3 NW TX US	320	32.53333	-97.61667	20030522	9999	9999	79	0	0	
GHCND:USC00412096	CRESSON 3 NW TX US	320	32.53333	-97.61667	20030523	9999	9999	0	0	0	

STATION	STATION_NAME	ELEVATION	LATITUDE	LONGITUDE	DATE	DAPR	MDPR	PRCP	SNOW	SNWD	
GHCND:USC00412096	CRESSON 3 NW TX US	320	32.53333	-97.61667	20030524	9999	9999	0	0	0	
GHCND:USC00412096	CRESSON 3 NW TX US	320	32.53333	-97.61667	20030525	9999	9999	46	0	0	
GHCND:USC00412096	CRESSON 3 NW TX US	320	32.53333	-97.61667	20030526	9999	9999	0	0	0	
GHCND:USC00412096	CRESSON 3 NW TX US	320	32.53333	-97.61667	20030527	9999	9999	18	0	0	
GHCND:USC00412096	CRESSON 3 NW TX US	320	32.53333	-97.61667	20030528	9999	9999	0	0	0	
GHCND:USC00412096	CRESSON 3 NW TX US	320	32.53333	-97.61667	20030529	9999	9999	0	0	0	
GHCND:USC00412096	CRESSON 3 NW TX US	320	32.53333	-97.61667	20030530	9999	9999	0	0	0	
GHCND:USC00412096	CRESSON 3 NW TX US	320	32.53333	-97.61667	20030531	9999	9999	0	0	0	
GHCND:USC00412096	CRESSON 3 NW TX US	320	32.53333	-97.61667	20030601	9999	9999	0	0	0	
GHCND:USC00412096	CRESSON 3 NW TX US	320	32.53333	-97.61667	20030602	9999	9999	0	0	0	
GHCND:USC00412096	CRESSON 3 NW TX US	320	32.53333	-97.61667	20030603	9999	9999	0	0	0	
GHCND:USC00412096	CRESSON 3 NW TX US	320	32.53333	-97.61667	20030604	9999	9999	5	0	0	
GHCND:USC00412096	CRESSON 3 NW TX US	320	32.53333	-97.61667	20030605	9999	9999	8	0	0	
GHCND:USC00412096	CRESSON 3 NW TX US	320	32.53333	-97.61667	20030606	9999	9999	259	0	0	
GHCND:USC00412096	CRESSON 3 NW TX US	320	32.53333	-97.61667	20030607	9999	9999	46	0	0	
GHCND:USC00412096	CRESSON 3 NW TX US	320	32.53333	-97.61667	20030608	9999	9999	56	0	0	
GHCND:USC00412096	CRESSON 3 NW TX US	320	32.53333	-97.61667	20030609	9999	9999	71	0	0	
GHCND:USC00412096	CRESSON 3 NW TX US	320	32.53333	-97.61667	20030610	9999	9999	0	0	0	
GHCND:USC00412096	CRESSON 3 NW TX US	320	32.53333	-97.61667	20030611	9999	9999	0	0	0	
GHCND:USC00412096	CRESSON 3 NW TX US	320	32.53333	-97.61667	20030612	9999	9999	13	0	0	
GHCND:USC00412096	CRESSON 3 NW TX US	320	32.53333	-97.61667	20030613	9999	9999	76	0	0	
GHCND:USC00412096	CRESSON 3 NW TX US	320	32.53333	-97.61667	20030614	9999	9999	191	0	0	
GHCND:USC00412096	CRESSON 3 NW TX US	320	32.53333	-97.61667	20030615	9999	9999	114	0	0	
GHCND:USC00412096	CRESSON 3 NW TX US	320	32.53333	-97.61667	20030616	9999	9999	28	0	0	
GHCND:USC00412096	CRESSON 3 NW TX US	320	32.53333	-97.61667	20030617	9999	9999	13	0	0	
GHCND:USC00412096	CRESSON 3 NW TX US	320	32.53333	-97.61667	20030618	9999	9999	5	0	0	
GHCND:USC00412096	CRESSON 3 NW TX US	320	32.53333	-97.61667	20030619	9999	9999	0	0	0	
GHCND:USC00412096	CRESSON 3 NW TX US	320	32.53333	-97.61667	20030620	9999	9999	0	0	0	
GHCND:USC00412096	CRESSON 3 NW TX US	320	32.53333	-97.61667	20030621	9999	9999	0	0	0	
GHCND:USC00412096	CRESSON 3 NW TX US	320	32.53333	-97.61667	20030622	9999	9999	0	0	0	
GHCND:USC00412096	CRESSON 3 NW TX US	320	32.53333	-97.61667	20030623	9999	9999	0	0	0	
GHCND:USC00412096	CRESSON 3 NW TX US	320	32.53333	-97.61667	20030624	9999	9999	0	0	0	
GHCND:USC00412096	CRESSON 3 NW TX US	320	32.53333	-97.61667	20030625	9999	9999	0	0	0	
GHCND:USC00412096	CRESSON 3 NW TX US	320	32.53333	-97.61667	20030626	9999	9999	0	0	0	
GHCND:USC00412096	CRESSON 3 NW TX US	320	32.53333	-97.61667	20030627	9999	9999	104	0	0	
GHCND:USC00412096	CRESSON 3 NW TX US	320	32.53333	-97.61667	20030628	9999	9999	0	0	0	
GHCND:USC00412096	CRESSON 3 NW TX US	320	32.53333	-97.61667	20030629	9999	9999	0	0	0	
GHCND:USC00412096	CRESSON 3 NW TX US	320	32.53333	-97.61667	20030630	9999	9999	0	0	0	
GHCND:USC00412096	CRESSON 3 NW TX US	320	32.53333	-97.61667	20030701	9999	9999	0	0	0	
GHCND:USC00412096	CRESSON 3 NW TX US	320	32.53333	-97.61667	20030702	9999	9999	0	0	0	
GHCND:USC00412096	CRESSON 3 NW TX US	320	32.53333	-97.61667	20030703	9999	9999	0	0	0	

STATION	STATION_NAME	ELEVATION	LATITUDE	LONGITUDE	DATE	DAPR	MDPR	PRCP	SNOW	SNWD
GHCND:USC00412096	CRESSON 3 NW TX US	320	32.53333	-97.61667	20030704	9999	9999	0	0	0
GHCND:USC00412096	CRESSON 3 NW TX US	320	32.53333	-97.61667	20030705	9999	9999	0	0	0
GHCND:USC00412096	CRESSON 3 NW TX US	320	32.53333	-97.61667	20030706	9999	9999	0	0	0
GHCND:USC00412096	CRESSON 3 NW TX US	320	32.53333	-97.61667	20030707	9999	9999	0	0	0
GHCND:USC00412096	CRESSON 3 NW TX US	320	32.53333	-97.61667	20030708	9999	9999	5	0	0
GHCND:USC00412096	CRESSON 3 NW TX US	320	32.53333	-97.61667	20030709	9999	9999	0	0	0
GHCND:USC00412096	CRESSON 3 NW TX US	320	32.53139	-97.62	20030710	9999	9999	0	0	0
GHCND:USC00412096	CRESSON 3 NW TX US	320	32.53139	-97.62	20030711	9999	9999	0	0	0
GHCND:USC00412096	CRESSON 3 NW TX US	320	32.53139	-97.62	20030712	9999	9999	0	0	0
GHCND:USC00412096	CRESSON 3 NW TX US	320	32.53139	-97.62	20030713	9999	9999	0	0	0
GHCND:USC00412096	CRESSON 3 NW TX US	320	32.53139	-97.62	20030714	9999	9999	0	0	0
GHCND:USC00412096	CRESSON 3 NW TX US	320	32.53139	-97.62	20030715	9999	9999	0	0	0
GHCND:USC00412096	CRESSON 3 NW TX US	320	32.53139	-97.62	20030716	9999	9999	0	0	0
GHCND:USC00412096	CRESSON 3 NW TX US	320	32.53139	-97.62	20030717	9999	9999	0	0	0
GHCND:USC00412096	CRESSON 3 NW TX US	320	32.53139	-97.62	20030718	9999	9999	0	0	0
GHCND:USC00412096	CRESSON 3 NW TX US	320	32.53139	-97.62	20030719	9999	9999	0	0	0
GHCND:USC00412096	CRESSON 3 NW TX US	320	32.53139	-97.62	20030720	9999	9999	0	0	0
GHCND:USC00412096	CRESSON 3 NW TX US	320	32.53139	-97.62	20030721	9999	9999	0	0	0
GHCND:USC00412096	CRESSON 3 NW TX US	320	32.53139	-97.62	20030722	9999	9999	0	0	0
GHCND:USC00412096	CRESSON 3 NW TX US	320	32.53139	-97.62	20030723	9999	9999	0	0	0
GHCND:USC00412096	CRESSON 3 NW TX US	320	32.53139	-97.62	20030724	9999	9999	0	0	0
GHCND:USC00412096	CRESSON 3 NW TX US	320	32.53139	-97.62	20030725	9999	9999	0	0	0
GHCND:USC00412096	CRESSON 3 NW TX US	320	32.53139	-97.62	20030726	9999	9999	0	0	0
GHCND:USC00412096	CRESSON 3 NW TX US	320	32.53139	-97.62	20030727	9999	9999	0	0	0
GHCND:USC00412096	CRESSON 3 NW TX US	320	32.53139	-97.62	20030728	9999	9999	0	0	0
GHCND:USC00412096	CRESSON 3 NW TX US	320	32.53139	-97.62	20030729	9999	9999	0	0	0
GHCND:USC00412096	CRESSON 3 NW TX US	320	32.53139	-97.62	20030730	9999	9999	0	0	0
GHCND:USC00412096	CRESSON 3 NW TX US	320	32.53139	-97.62	20030731	9999	9999	38	0	0
GHCND:USC00412096	CRESSON 3 NW TX US	320	32.53139	-97.62	20030801	9999	9999	0	0	0
GHCND:USC00412096	CRESSON 3 NW TX US	320	32.53139	-97.62	20030802	9999	9999	0	0	0
GHCND:USC00412096	CRESSON 3 NW TX US	320	32.53139	-97.62	20030803	9999	9999	0	0	0
GHCND:USC00412096	CRESSON 3 NW TX US	320	32.53139	-97.62	20030804	9999	9999	0	0	0
GHCND:USC00412096	CRESSON 3 NW TX US	320	32.53139	-97.62	20030805	9999	9999	0	0	0
GHCND:USC00412096	CRESSON 3 NW TX US	320	32.53139	-97.62	20030806	9999	9999	0	0	0
GHCND:USC00412096	CRESSON 3 NW TX US	320	32.53139	-97.62	20030807	9999	9999	0	0	0
GHCND:USC00412096	CRESSON 3 NW TX US	320	32.53139	-97.62	20030808	9999	9999	0	0	0
GHCND:USC00412096	CRESSON 3 NW TX US	320	32.53139	-97.62	20030809	9999	9999	0	0	0
GHCND:USC00412096	CRESSON 3 NW TX US	320	32.53139	-97.62	20030810	9999	9999	584	0	0
GHCND:USC00412096	CRESSON 3 NW TX US	320	32.53139	-97.62	20030811	9999	9999	0	0	0
GHCND:USC00412096	CRESSON 3 NW TX US	320	32.53139	-97.62	20030812	9999	9999	0	0	0
GHCND:USC00412096	CRESSON 3 NW TX US	320	32.53139	-97.62	20030813	9999	9999	84	0	0



STATION	STATION_NAME	ELEVATION	LATITUDE	LONGITUDE	DATE	DAPR	MDPR	PRCP	SNOW	SNWD
GHCND:USC00412096	CRESSON 3 NW TX US	320	32.53139	-97.62	20030814	9999	9999	10	0	0
GHCND:USC00412096	CRESSON 3 NW TX US	320	32.53139	-97.62	20030815	9999	9999	122	0	0
GHCND:USC00412096	CRESSON 3 NW TX US	320	32.53139	-97.62	20030816	9999	9999	0	0	0
GHCND:USC00412096	CRESSON 3 NW TX US	320	32.53139	-97.62	20030817	9999	9999	0	0	0
GHCND:USC00412096	CRESSON 3 NW TX US	320	32.53139	-97.62	20030818	9999	9999	0	0	0
GHCND:USC00412096	CRESSON 3 NW TX US	320	32.53139	-97.62	20030819	9999	9999	0	0	0
GHCND:USC00412096	CRESSON 3 NW TX US	320	32.53139	-97.62	20030820	9999	9999	0	0	0
GHCND:USC00412096	CRESSON 3 NW TX US	320	32.53139	-97.62	20030821	9999	9999	0	0	0
GHCND:USC00412096	CRESSON 3 NW TX US	320	32.53139	-97.62	20030822	9999	9999	0	0	0
GHCND:USC00412096	CRESSON 3 NW TX US	320	32.53139	-97.62	20030823	9999	9999	0	0	0
GHCND:USC00412096	CRESSON 3 NW TX US	320	32.53139	-97.62	20030824	9999	9999	0	0	0
GHCND:USC00412096	CRESSON 3 NW TX US	320	32.53139	-97.62	20030825	9999	9999	0	0	0
GHCND:USC00412096	CRESSON 3 NW TX US	320	32.53139	-97.62	20030826	9999	9999	0	0	0
GHCND:USC00412096	CRESSON 3 NW TX US	320	32.53139	-97.62	20030827	9999	9999	10	0	0
GHCND:USC00412096	CRESSON 3 NW TX US	320	32.53139	-97.62	20030828	9999	9999	244	0	0
GHCND:USC00412096	CRESSON 3 NW TX US	320	32.53139	-97.62	20030829	9999	9999	0	0	0
GHCND:USC00412096	CRESSON 3 NW TX US	320	32.53139	-97.62	20030830	9999	9999	0	0	0
GHCND:USC00412096	CRESSON 3 NW TX US	320	32.53139	-97.62	20030831	9999	9999	0	0	0
GHCND:USC00412096	CRESSON 3 NW TX US	320	32.53139	-97.62	20030901	9999	9999	142	0	0
GHCND:USC00412096	CRESSON 3 NW TX US	320	32.53139	-97.62	20030902	9999	9999	0	0	0
GHCND:USC00412096	CRESSON 3 NW TX US	320	32.53139	-97.62	20030903	9999	9999	0	0	0
GHCND:USC00412096	CRESSON 3 NW TX US	320	32.53139	-97.62	20030904	9999	9999	0	0	0
GHCND:USC00412096	CRESSON 3 NW TX US	320	32.53139	-97.62	20030905	9999	9999	0	0	0
GHCND:USC00412096	CRESSON 3 NW TX US	320	32.53139	-97.62	20030906	9999	9999	0	0	0
GHCND:USC00412096	CRESSON 3 NW TX US	320	32.53139	-97.62	20030907	9999	9999	0	0	0
GHCND:USC00412096	CRESSON 3 NW TX US	320	32.53139	-97.62	20030908	9999	9999	0	0	0
GHCND:USC00412096	CRESSON 3 NW TX US	320	32.53139	-97.62	20030909	9999	9999	0	0	0
GHCND:USC00412096	CRESSON 3 NW TX US	320	32.53139	-97.62	20030910	9999	9999	0	0	0
GHCND:USC00412096	CRESSON 3 NW TX US	320	32.53139	-97.62	20030911	9999	9999	13	0	0
GHCND:USC00412096	CRESSON 3 NW TX US	320	32.53139	-97.62	20030912	9999	9999	493	0	0
GHCND:USC00412096	CRESSON 3 NW TX US	320	32.53139	-97.62	20030913	9999	9999	508	0	0
GHCND:USC00412096	CRESSON 3 NW TX US	320	32.53139	-97.62	20030914	9999	9999	0	0	0
GHCND:USC00412096	CRESSON 3 NW TX US	320	32.53139	-97.62	20030915	9999	9999	84	0	0
GHCND:USC00412096	CRESSON 3 NW TX US	320	32.53139	-97.62	20030916	9999	9999	0	0	0
GHCND:USC00412096	CRESSON 3 NW TX US	320	32.53139	-97.62	20030917	9999	9999	0	0	0
GHCND:USC00412096	CRESSON 3 NW TX US	320	32.53139	-97.62	20030918	9999	9999	0	0	0
GHCND:USC00412096	CRESSON 3 NW TX US	320	32.53139	-97.62	20030919	9999	9999	442	0	0
GHCND:USC00412096	CRESSON 3 NW TX US	320	32.53139	-97.62	20030920	9999	9999	0	0	0
GHCND:USC00412096	CRESSON 3 NW TX US	320	32.53139	-97.62	20030921	9999	9999	0	0	0
GHCND:USC00412096	CRESSON 3 NW TX US	320	32.53139	-97.62	20030922	9999	9999	0	0	0
GHCND:USC00412096	CRESSON 3 NW TX US	320	32.53139	-97.62	20030923	9999	9999	0	0	0

STATION	STATION_NAME	ELEVATION	LATITUDE	LONGITUDE	DATE	DAPR	MDPR	PRCP	SNOW	SNWD
GHCND:USC00412096	CRESSON 3 NW TX US	320	32.53139	-97.62	20030924	9999	9999	0	0	0
GHCND:USC00412096	CRESSON 3 NW TX US	320	32.53139	-97.62	20030925	9999	9999	0	0	0
GHCND:USC00412096	CRESSON 3 NW TX US	320	32.53139	-97.62	20030926	9999	9999	0	0	0
GHCND:USC00412096	CRESSON 3 NW TX US	320	32.53139	-97.62	20030927	9999	9999	0	0	0
GHCND:USC00412096	CRESSON 3 NW TX US	320	32.53139	-97.62	20030928	9999	9999	0	0	0
GHCND:USC00412096	CRESSON 3 NW TX US	320	32.53139	-97.62	20030929	9999	9999	0	0	0
GHCND:USC00412096	CRESSON 3 NW TX US	320	32.53139	-97.62	20030930	9999	9999	0	0	0
GHCND:USC00412096	CRESSON 3 NW TX US	320	32.53139	-97.62	20031001	9999	9999	0	0	0
GHCND:USC00412096	CRESSON 3 NW TX US	320	32.53139	-97.62	20031002	9999	9999	0	0	0
GHCND:USC00412096	CRESSON 3 NW TX US	320	32.53139	-97.62	20031003	9999	9999	0	0	0
GHCND:USC00412096	CRESSON 3 NW TX US	320	32.53139	-97.62	20031004	9999	9999	0	0	0
GHCND:USC00412096	CRESSON 3 NW TX US	320	32.53139	-97.62	20031005	9999	9999	48	0	0
GHCND:USC00412096	CRESSON 3 NW TX US	320	32.53139	-97.62	20031006	9999	9999	394	0	0
GHCND:USC00412096	CRESSON 3 NW TX US	320	32.53139	-97.62	20031007	9999	9999	86	0	0
GHCND:USC00412096	CRESSON 3 NW TX US	320	32.53139	-97.62	20031008	9999	9999	0	0	0
GHCND:USC00412096	CRESSON 3 NW TX US	320	32.53139	-97.62	20031009	9999	9999	160	0	0
GHCND:USC00412096	CRESSON 3 NW TX US	320	32.53139	-97.62	20031010	9999	9999	20	0	0
GHCND:USC00412096	CRESSON 3 NW TX US	320	32.53139	-97.62	20031011	9999	9999	0	0	0
GHCND:USC00412096	CRESSON 3 NW TX US	320	32.53139	-97.62	20031012	9999	9999	48	0	0
GHCND:USC00412096	CRESSON 3 NW TX US	320	32.53139	-97.62	20031013	9999	9999	0	0	0
GHCND:USC00412096	CRESSON 3 NW TX US	320	32.53139	-97.62	20031014	9999	9999	0	0	0
GHCND:USC00412096	CRESSON 3 NW TX US	320	32.53139	-97.62	20031015	9999	9999	0	0	0
GHCND:USC00412096	CRESSON 3 NW TX US	320	32.53139	-97.62	20031016	9999	9999	0	0	0
GHCND:USC00412096	CRESSON 3 NW TX US	320	32.53139	-97.62	20031017	9999	9999	0	0	0
GHCND:USC00412096	CRESSON 3 NW TX US	320	32.53139	-97.62	20031018	9999	9999	0	0	0
GHCND:USC00412096	CRESSON 3 NW TX US	320	32.53139	-97.62	20031019	9999	9999	0	0	0
GHCND:USC00412096	CRESSON 3 NW TX US	320	32.53139	-97.62	20031020	9999	9999	0	0	0
GHCND:USC00412096	CRESSON 3 NW TX US	320	32.53139	-97.62	20031021	9999	9999	0	0	0
GHCND:USC00412096	CRESSON 3 NW TX US	320	32.53139	-97.62	20031022	9999	9999	0	0	0
GHCND:USC00412096	CRESSON 3 NW TX US	320	32.53139	-97.62	20031023	9999	9999	0	0	0
GHCND:USC00412096	CRESSON 3 NW TX US	320	32.53139	-97.62	20031024	9999	9999	0	0	0
GHCND:USC00412096	CRESSON 3 NW TX US	320	32.53139	-97.62	20031025	9999	9999	0	0	0
GHCND:USC00412096	CRESSON 3 NW TX US	320	32.53139	-97.62	20031026	9999	9999	0	0	0
GHCND:USC00412096	CRESSON 3 NW TX US	320	32.53139	-97.62	20031027	9999	9999	0	0	0
GHCND:USC00412096	CRESSON 3 NW TX US	320	32.53139	-97.62	20031028	9999	9999	0	0	0
GHCND:USC00412096	CRESSON 3 NW TX US	320	32.53139	-97.62	20031029	9999	9999	0	0	0
GHCND:USC00412096	CRESSON 3 NW TX US	320	32.53139	-97.62	20031030	9999	9999	0	0	0
GHCND:USC00412096	CRESSON 3 NW TX US	320	32.53139	-97.62	20031031	9999	9999	0	0	0
GHCND:USC00412096	CRESSON 3 NW TX US	320	32.53139	-97.62	20031101	9999	9999	0	0	0
GHCND:USC00412096	CRESSON 3 NW TX US	320	32.53139	-97.62	20031102	9999	9999	0	0	0
GHCND:USC00412096	CRESSON 3 NW TX US	320	32.53139	-97.62	20031103	9999	9999	3	0	0

STATION	STATION_NAME	ELEVATION	LATITUDE	LONGITUDE	DATE	DAPR	MDPR	PRCP	SNOW	SNWD
GHCND:USC00412096	CRESSON 3 NW TX US	320	32.53139	-97.62	20031104	9999	9999	0	0	0
GHCND:USC00412096	CRESSON 3 NW TX US	320	32.53139	-97.62	20031105	9999	9999	0	0	0
GHCND:USC00412096	CRESSON 3 NW TX US	320	32.53139	-97.62	20031106	9999	9999	0	0	0
GHCND:USC00412096	CRESSON 3 NW TX US	320	32.53139	-97.62	20031107	9999	9999	41	0	0
GHCND:USC00412096	CRESSON 3 NW TX US	320	32.53139	-97.62	20031108	9999	9999	102	0	0
GHCND:USC00412096	CRESSON 3 NW TX US	320	32.53139	-97.62	20031109	9999	9999	38	0	0
GHCND:USC00412096	CRESSON 3 NW TX US	320	32.53139	-97.62	20031110	9999	9999	0	0	0
GHCND:USC00412096	CRESSON 3 NW TX US	320	32.53139	-97.62	20031111	9999	9999	0	0	0
GHCND:USC00412096	CRESSON 3 NW TX US	320	32.53139	-97.62	20031112	9999	9999	0	0	0
GHCND:USC00412096	CRESSON 3 NW TX US	320	32.53139	-97.62	20031113	9999	9999	0	0	0
GHCND:USC00412096	CRESSON 3 NW TX US	320	32.53139	-97.62	20031114	9999	9999	0	0	0
GHCND:USC00412096	CRESSON 3 NW TX US	320	32.53139	-97.62	20031115	9999	9999	0	0	0
GHCND:USC00412096	CRESSON 3 NW TX US	320	32.53139	-97.62	20031116	9999	9999	0	0	0
GHCND:USC00412096	CRESSON 3 NW TX US	320	32.53139	-97.62	20031117	9999	9999	0	0	0
GHCND:USC00412096	CRESSON 3 NW TX US	320	32.53139	-97.62	20031118	9999	9999	112	0	0
GHCND:USC00412096	CRESSON 3 NW TX US	320	32.53139	-97.62	20031119	9999	9999	0	0	0
GHCND:USC00412096	CRESSON 3 NW TX US	320	32.53139	-97.62	20031120	9999	9999	0	0	0
GHCND:USC00412096	CRESSON 3 NW TX US	320	32.53139	-97.62	20031121	9999	9999	0	0	0
GHCND:USC00412096	CRESSON 3 NW TX US	320	32.53139	-97.62	20031122	9999	9999	0	0	0
GHCND:USC00412096	CRESSON 3 NW TX US	320	32.53139	-97.62	20031123	9999	9999	38	0	0
GHCND:USC00412096	CRESSON 3 NW TX US	320	32.53139	-97.62	20031124	9999	9999	0	0	0
GHCND:USC00412096	CRESSON 3 NW TX US	320	32.53139	-97.62	20031125	9999	9999	0	0	0
GHCND:USC00412096	CRESSON 3 NW TX US	320	32.53139	-97.62	20031126	9999	9999	0	0	0
GHCND:USC00412096	CRESSON 3 NW TX US	320	32.53139	-97.62	20031127	9999	9999	0	0	0
GHCND:USC00412096	CRESSON 3 NW TX US	320	32.53139	-97.62	20031128	9999	9999	0	0	0
GHCND:USC00412096	CRESSON 3 NW TX US	320	32.53139	-97.62	20031129	9999	9999	0	0	0
GHCND:USC00412096	CRESSON 3 NW TX US	320	32.53139	-97.62	20031130	9999	9999	0	0	0
GHCND:USC00412096	CRESSON 3 NW TX US	320	32.53139	-97.62	20031201	9999	9999	0	0	0
GHCND:USC00412096	CRESSON 3 NW TX US	320	32.53139	-97.62	20031202	9999	9999	0	0	0
GHCND:USC00412096	CRESSON 3 NW TX US	320	32.53139	-97.62	20031203	9999	9999	0	0	0
GHCND:USC00412096	CRESSON 3 NW TX US	320	32.53139	-97.62	20031204	9999	9999	0	0	0
GHCND:USC00412096	CRESSON 3 NW TX US	320	32.53139	-97.62	20031205	9999	9999	0	0	0
GHCND:USC00412096	CRESSON 3 NW TX US	320	32.53139	-97.62	20031206	9999	9999	0	0	0
GHCND:USC00412096	CRESSON 3 NW TX US	320	32.53139	-97.62	20031207	9999	9999	0	0	0
GHCND:USC00412096	CRESSON 3 NW TX US	320	32.53139	-97.62	20031208	9999	9999	0	0	0
GHCND:USC00412096	CRESSON 3 NW TX US	320	32.53139	-97.62	20031209	9999	9999	0	0	0
GHCND:USC00412096	CRESSON 3 NW TX US	320	32.53139	-97.62	20031210	9999	9999	0	0	0
GHCND:USC00412096	CRESSON 3 NW TX US	320	32.53139	-97.62	20031211	9999	9999	0	0	0
GHCND:USC00412096	CRESSON 3 NW TX US	320	32.53139	-97.62	20031212	9999	9999	0	0	0
GHCND:USC00412096	CRESSON 3 NW TX US	320	32.53139	-97.62	20031213	9999	9999	124	0	0
GHCND:USC00412096	CRESSON 3 NW TX US	320	32.53139	-97.62	20031214	9999	9999	0	0	0

STATION	STATION_NAME	ELEVATION	LATITUDE	LONGITUDE	DATE	DAPR	MDPR	PRCP	SNOW	SNWD	
GHCND:USC00412096	CRESSON 3 NW TX US	320	32.53139	-97.62	20031215	9999	9999	0	0	0	
GHCND:USC00412096	CRESSON 3 NW TX US	320	32.53139	-97.62	20031216	9999	9999	0	0	0	
GHCND:USC00412096	CRESSON 3 NW TX US	320	32.53139	-97.62	20031217	9999	9999	0	0	0	
GHCND:USC00412096	CRESSON 3 NW TX US	320	32.53139	-97.62	20031218	9999	9999	0	0	0	
GHCND:USC00412096	CRESSON 3 NW TX US	320	32.53139	-97.62	20031219	9999	9999	0	0	0	
GHCND:USC00412096	CRESSON 3 NW TX US	320	32.53139	-97.62	20031220	9999	9999	0	0	0	
GHCND:USC00412096	CRESSON 3 NW TX US	320	32.53139	-97.62	20031221	9999	9999	0	0	0	
GHCND:USC00412096	CRESSON 3 NW TX US	320	32.53139	-97.62	20031222	9999	9999	0	0	0	
GHCND:USC00412096	CRESSON 3 NW TX US	320	32.53139	-97.62	20031223	9999	9999	0	0	0	
GHCND:USC00412096	CRESSON 3 NW TX US	320	32.53139	-97.62	20031224	9999	9999	0	0	0	
GHCND:USC00412096	CRESSON 3 NW TX US	320	32.53139	-97.62	20031225	9999	9999	0	0	0	
GHCND:USC00412096	CRESSON 3 NW TX US	320	32.53139	-97.62	20031226	9999	9999	0	0	0	
GHCND:USC00412096	CRESSON 3 NW TX US	320	32.53139	-97.62	20031227	9999	9999	0	0	0	
GHCND:USC00412096	CRESSON 3 NW TX US	320	32.53139	-97.62	20031228	9999	9999	117	0	0	
GHCND:USC00412096	CRESSON 3 NW TX US	320	32.53139	-97.62	20031229	9999	9999	13	0	0	
GHCND:USC00412096	CRESSON 3 NW TX US	320	32.53139	-97.62	20031230	9999	9999	0	0	0	
GHCND:USC00412096	CRESSON 3 NW TX US	320	32.53139	-97.62	20031231	9999	9999	0	0	0	
GHCND:USC00412096	CRESSON 3 NW TX US	320	32.53139	-97.62	20040101	9999	9999	8	0	0	
GHCND:USC00412096	CRESSON 3 NW TX US	320	32.53139	-97.62	20040102	9999	9999	0	0	0	
GHCND:USC00412096	CRESSON 3 NW TX US	320	32.53139	-97.62	20040103	9999	9999	0	0	0	
GHCND:USC00412096	CRESSON 3 NW TX US	320	32.53139	-97.62	20040104	9999	9999	0	0	0	
GHCND:USC00412096	CRESSON 3 NW TX US	320	32.53139	-97.62	20040105	9999	9999	0	0	0	
GHCND:USC00412096	CRESSON 3 NW TX US	320	32.53139	-97.62	20040106	9999	9999	0	0	0	
GHCND:USC00412096	CRESSON 3 NW TX US	320	32.53139	-97.62	20040107	9999	9999	0	0	0	
GHCND:USC00412096	CRESSON 3 NW TX US	320	32.53139	-97.62	20040108	9999	9999	0	0	0	
GHCND:USC00412096	CRESSON 3 NW TX US	320	32.53139	-97.62	20040109	9999	9999	0	0	0	
GHCND:USC00412096	CRESSON 3 NW TX US	320	32.53139	-97.62	20040110	9999	9999	0	0	0	
GHCND:USC00412096	CRESSON 3 NW TX US	320	32.53139	-97.62	20040111	9999	9999	0	0	0	
GHCND:USC00412096	CRESSON 3 NW TX US	320	32.53139	-97.62	20040112	9999	9999	0	0	0	
GHCND:USC00412096	CRESSON 3 NW TX US	320	32.53139	-97.62	20040113	9999	9999	0	0	0	
GHCND:USC00412096	CRESSON 3 NW TX US	320	32.53139	-97.62	20040114	9999	9999	0	0	0	
GHCND:USC00412096	CRESSON 3 NW TX US	320	32.53139	-97.62	20040115	9999	9999	0	0	0	
GHCND:USC00412096	CRESSON 3 NW TX US	320	32.53139	-97.62	20040116	9999	9999	127	0	0	
GHCND:USC00412096	CRESSON 3 NW TX US	320	32.53139	-97.62	20040117	9999	9999	411	0	0	
GHCND:USC00412096	CRESSON 3 NW TX US	320	32.53139	-97.62	20040118	9999	9999	13	0	0	
GHCND:USC00412096	CRESSON 3 NW TX US	320	32.53139	-97.62	20040119	9999	9999	23	0	0	
GHCND:USC00412096	CRESSON 3 NW TX US	320	32.53139	-97.62	20040120	9999	9999	0	0	0	
GHCND:USC00412096	CRESSON 3 NW TX US	320	32.53139	-97.62	20040121	9999	9999	0	0	0	
GHCND:USC00412096	CRESSON 3 NW TX US	320	32.53139	-97.62	20040122	9999	9999	0	0	0	
GHCND:USC00412096	CRESSON 3 NW TX US	320	32.53139	-97.62	20040123	9999	9999	0	0	0	
GHCND:USC00412096	CRESSON 3 NW TX US	320	32.53139	-97.62	20040124	9999	9999	13	0	0	

STATION	STATION_NAME	ELEVATION	LATITUDE	LONGITUDE	DATE	DAPR	MDPR	PRCP	SNOW	SNWD
GHCND:USC00412096	CRESSON 3 NW TX US	320	32.53139	-97.62	20040125	9999	9999	13	0	0
GHCND:USC00412096	CRESSON 3 NW TX US	320	32.53139	-97.62	20040126	9999	9999	0	0	0
GHCND:USC00412096	CRESSON 3 NW TX US	320	32.53139	-97.62	20040127	9999	9999	0	0	0
GHCND:USC00412096	CRESSON 3 NW TX US	320	32.53139	-97.62	20040128	9999	9999	0	0	0
GHCND:USC00412096	CRESSON 3 NW TX US	320	32.53139	-97.62	20040129	9999	9999	0	0	0
GHCND:USC00412096	CRESSON 3 NW TX US	320	32.53139	-97.62	20040130	9999	9999	0	0	0
GHCND:USC00412096	CRESSON 3 NW TX US	320	32.53139	-97.62	20040131	9999	9999	0	0	0
GHCND:USC00412096	CRESSON 3 NW TX US	320	32.53139	-97.62	20040201	9999	9999	0	0	0
GHCND:USC00412096	CRESSON 3 NW TX US	320	32.53139	-97.62	20040202	9999	9999	124	0	0
GHCND:USC00412096	CRESSON 3 NW TX US	320	32.53139	-97.62	20040203	9999	9999	0	0	0
GHCND:USC00412096	CRESSON 3 NW TX US	320	32.53139	-97.62	20040204	9999	9999	0	0	0
GHCND:USC00412096	CRESSON 3 NW TX US	320	32.53139	-97.62	20040205	9999	9999	119	0	0
GHCND:USC00412096	CRESSON 3 NW TX US	320	32.53139	-97.62	20040206	9999	9999	0	0	0
GHCND:USC00412096	CRESSON 3 NW TX US	320	32.53139	-97.62	20040207	9999	9999	0	0	0
GHCND:USC00412096	CRESSON 3 NW TX US	320	32.53139	-97.62	20040208	9999	9999	0	0	0
GHCND:USC00412096	CRESSON 3 NW TX US	320	32.53139	-97.62	20040209	9999	9999	0	0	0
GHCND:USC00412096	CRESSON 3 NW TX US	320	32.53139	-97.62	20040210	9999	9999	0	0	0
GHCND:USC00412096	CRESSON 3 NW TX US	320	32.53139	-97.62	20040211	9999	9999	86	0	0
GHCND:USC00412096	CRESSON 3 NW TX US	320	32.53139	-97.62	20040212	9999	9999	84	0	0
GHCND:USC00412096	CRESSON 3 NW TX US	320	32.53139	-97.62	20040213	9999	9999	0	0	0
GHCND:USC00412096	CRESSON 3 NW TX US	320	32.53139	-97.62	20040214	9999	9999	58	0	0
GHCND:USC00412096	CRESSON 3 NW TX US	320	32.53139	-97.62	20040215	9999	9999	0	0	0
GHCND:USC00412096	CRESSON 3 NW TX US	320	32.53139	-97.62	20040216	9999	9999	0	0	0
GHCND:USC00412096	CRESSON 3 NW TX US	320	32.53139	-97.62	20040217	9999	9999	0	0	0
GHCND:USC00412096	CRESSON 3 NW TX US	320	32.53139	-97.62	20040218	9999	9999	0	0	0
GHCND:USC00412096	CRESSON 3 NW TX US	320	32.53139	-97.62	20040219	9999	9999	0	0	0
GHCND:USC00412096	CRESSON 3 NW TX US	320	32.53139	-97.62	20040220	9999	9999	0	0	0
GHCND:USC00412096	CRESSON 3 NW TX US	320	32.53139	-97.62	20040221	9999	9999	0	0	0
GHCND:USC00412096	CRESSON 3 NW TX US	320	32.53139	-97.62	20040222	9999	9999	0	0	0
GHCND:USC00412096	CRESSON 3 NW TX US	320	32.53139	-97.62	20040223	9999	9999	20	0	0
GHCND:USC00412096	CRESSON 3 NW TX US	320	32.53139	-97.62	20040224	9999	9999	188	0	0
GHCND:USC00412096	CRESSON 3 NW TX US	320	32.53139	-97.62	20040225	9999	9999	460	0	0
GHCND:USC00412096	CRESSON 3 NW TX US	320	32.53139	-97.62	20040226	9999	9999	28	0	0
GHCND:USC00412096	CRESSON 3 NW TX US	320	32.53139	-97.62	20040227	9999	9999	0	0	0
GHCND:USC00412096	CRESSON 3 NW TX US	320	32.53139	-97.62	20040228	9999	9999	0	0	0
GHCND:USC00412096	CRESSON 3 NW TX US	320	32.53139	-97.62	20040229	9999	9999	5	0	0
GHCND:USC00412096	CRESSON 3 NW TX US	320	32.53139	-97.62	20040301	9999	9999	145	0	0
GHCND:USC00412096	CRESSON 3 NW TX US	320	32.53139	-97.62	20040302	9999	9999	0	0	0
GHCND:USC00412096	CRESSON 3 NW TX US	320	32.53139	-97.62	20040303	9999	9999	13	0	0
GHCND:USC00412096	CRESSON 3 NW TX US	320	32.53139	-97.62	20040304	9999	9999	28	0	0
GHCND:USC00412096	CRESSON 3 NW TX US	320	32.53139	-97.62	20040305	9999	9999	109	0	0

STATION	STATION_NAME	ELEVATION	LATITUDE	LONGITUDE	DATE	DAPR	MDPR	PRCP	SNOW	SNWD	
GHCND:USC00412096	CRESSON 3 NW TX US	320	32.53139	-97.62	20040306	9999	9999	0	0	0	
GHCND:USC00412096	CRESSON 3 NW TX US	320	32.53139	-97.62	20040307	9999	9999	0	0	0	
GHCND:USC00412096	CRESSON 3 NW TX US	320	32.53139	-97.62	20040308	9999	9999	0	0	0	
GHCND:USC00412096	CRESSON 3 NW TX US	320	32.53139	-97.62	20040309	9999	9999	0	0	0	
GHCND:USC00412096	CRESSON 3 NW TX US	320	32.53139	-97.62	20040310	9999	9999	0	0	0	
GHCND:USC00412096	CRESSON 3 NW TX US	320	32.53139	-97.62	20040311	9999	9999	0	0	0	
GHCND:USC00412096	CRESSON 3 NW TX US	320	32.53139	-97.62	20040312	9999	9999	0	0	0	
GHCND:USC00412096	CRESSON 3 NW TX US	320	32.53139	-97.62	20040313	9999	9999	25	0	0	
GHCND:USC00412096	CRESSON 3 NW TX US	320	32.53139	-97.62	20040314	9999	9999	51	0	0	
GHCND:USC00412096	CRESSON 3 NW TX US	320	32.53139	-97.62	20040315	9999	9999	3	0	0	
GHCND:USC00412096	CRESSON 3 NW TX US	320	32.53139	-97.62	20040316	9999	9999	0	0	0	
GHCND:USC00412096	CRESSON 3 NW TX US	320	32.53139	-97.62	20040317	9999	9999	0	0	0	
GHCND:USC00412096	CRESSON 3 NW TX US	320	32.53139	-97.62	20040318	9999	9999	0	0	0	
GHCND:USC00412096	CRESSON 3 NW TX US	320	32.53139	-97.62	20040319	9999	9999	0	0	0	
GHCND:USC00412096	CRESSON 3 NW TX US	320	32.53139	-97.62	20040320	9999	9999	0	0	0	
GHCND:USC00412096	CRESSON 3 NW TX US	320	32.53139	-97.62	20040321	9999	9999	140	0	0	
GHCND:USC00412096	CRESSON 3 NW TX US	320	32.53139	-97.62	20040322	9999	9999	0	0	0	
GHCND:USC00412096	CRESSON 3 NW TX US	320	32.53139	-97.62	20040323	9999	9999	0	0	0	
GHCND:USC00412096	CRESSON 3 NW TX US	320	32.53139	-97.62	20040324	9999	9999	0	0	0	
GHCND:USC00412096	CRESSON 3 NW TX US	320	32.53139	-97.62	20040325	9999	9999	3	0	0	
GHCND:USC00412096	CRESSON 3 NW TX US	320	32.53139	-97.62	20040326	9999	9999	0	0	0	
GHCND:USC00412096	CRESSON 3 NW TX US	320	32.53139	-97.62	20040327	9999	9999	0	0	0	
GHCND:USC00412096	CRESSON 3 NW TX US	320	32.53139	-97.62	20040328	9999	9999	0	0	0	
GHCND:USC00412096	CRESSON 3 NW TX US	320	32.53139	-97.62	20040329	9999	9999	23	0	0	
GHCND:USC00412096	CRESSON 3 NW TX US	320	32.53139	-97.62	20040330	9999	9999	0	0	0	
GHCND:USC00412096	CRESSON 3 NW TX US	320	32.53139	-97.62	20040331	9999	9999	0	0	0	
GHCND:USC00412096	CRESSON 3 NW TX US	320	32.53139	-97.62	20040401	9999	9999	0	0	0	
GHCND:USC00412096	CRESSON 3 NW TX US	320	32.53139	-97.62	20040402	9999	9999	0	0	0	
GHCND:USC00412096	CRESSON 3 NW TX US	320	32.53139	-97.62	20040403	9999	9999	0	0	0	
GHCND:USC00412096	CRESSON 3 NW TX US	320	32.53139	-97.62	20040404	9999	9999	0	0	0	
GHCND:USC00412096	CRESSON 3 NW TX US	320	32.53139	-97.62	20040405	9999	9999	0	0	0	
GHCND:USC00412096	CRESSON 3 NW TX US	320	32.53139	-97.62	20040406	9999	9999	127	0	0	
GHCND:USC00412096	CRESSON 3 NW TX US	320	32.53139	-97.62	20040407	9999	9999	18	0	0	
GHCND:USC00412096	CRESSON 3 NW TX US	320	32.53139	-97.62	20040408	9999	9999	0	0	0	
GHCND:USC00412096	CRESSON 3 NW TX US	320	32.53139	-97.62	20040409	9999	9999	0	0	0	
GHCND:USC00412096	CRESSON 3 NW TX US	320	32.53139	-97.62	20040410	9999	9999	0	0	0	
GHCND:USC00412096	CRESSON 3 NW TX US	320	32.53139	-97.62	20040411	9999	9999	8	0	0	
GHCND:USC00412096	CRESSON 3 NW TX US	320	32.53139	-97.62	20040412	9999	9999	51	0	0	
GHCND:USC00412096	CRESSON 3 NW TX US	320	32.53139	-97.62	20040413	9999	9999	8	0	0	
GHCND:USC00412096	CRESSON 3 NW TX US	320	32.53139	-97.62	20040414	9999	9999	0	0	0	
GHCND:USC00412096	CRESSON 3 NW TX US	320	32.53139	-97.62	20040415	9999	9999	0	0	0	

STATION	STATION_NAME	ELEVATION	LATITUDE	LONGITUDE	DATE	DAPR	MDPR	PRCP	SNOW	SNWD	
GHCND:USC00412096	CRESSON 3 NW TX US	320	32.53139	-97.62	20040416	9999	9999	0	0	0	
GHCND:USC00412096	CRESSON 3 NW TX US	320	32.53139	-97.62	20040417	9999	9999	0	0	0	
GHCND:USC00412096	CRESSON 3 NW TX US	320	32.53139	-97.62	20040418	9999	9999	0	0	0	
GHCND:USC00412096	CRESSON 3 NW TX US	320	32.53139	-97.62	20040419	9999	9999	0	0	0	
GHCND:USC00412096	CRESSON 3 NW TX US	320	32.53139	-97.62	20040420	9999	9999	0	0	0	
GHCND:USC00412096	CRESSON 3 NW TX US	320	32.53139	-97.62	20040421	9999	9999	0	0	0	
GHCND:USC00412096	CRESSON 3 NW TX US	320	32.53139	-97.62	20040422	9999	9999	0	0	0	
GHCND:USC00412096	CRESSON 3 NW TX US	320	32.53139	-97.62	20040423	9999	9999	0	0	0	
GHCND:USC00412096	CRESSON 3 NW TX US	320	32.53139	-97.62	20040424	9999	9999	635	0	0	
GHCND:USC00412096	CRESSON 3 NW TX US	320	32.53139	-97.62	20040425	9999	9999	79	0	0	
GHCND:USC00412096	CRESSON 3 NW TX US	320	32.53139	-97.62	20040426	9999	9999	48	0	0	
GHCND:USC00412096	CRESSON 3 NW TX US	320	32.53139	-97.62	20040427	9999	9999	0	0	0	
GHCND:USC00412096	CRESSON 3 NW TX US	320	32.53139	-97.62	20040428	9999	9999	0	0	0	
GHCND:USC00412096	CRESSON 3 NW TX US	320	32.53139	-97.62	20040429	9999	9999	8	0	0	
GHCND:USC00412096	CRESSON 3 NW TX US	320	32.53139	-97.62	20040430	9999	9999	0	0	0	
GHCND:USC00412096	CRESSON 3 NW TX US	320	32.53139	-97.62	20040501	9999	9999	643	0	0	
GHCND:USC00412096	CRESSON 3 NW TX US	320	32.53139	-97.62	20040502	9999	9999	3	0	0	
GHCND:USC00412096	CRESSON 3 NW TX US	320	32.53139	-97.62	20040503	9999	9999	0	0	0	
GHCND:USC00412096	CRESSON 3 NW TX US	320	32.53139	-97.62	20040504	9999	9999	0	0	0	
GHCND:USC00412096	CRESSON 3 NW TX US	320	32.53139	-97.62	20040505	9999	9999	0	0	0	
GHCND:USC00412096	CRESSON 3 NW TX US	320	32.53139	-97.62	20040506	9999	9999	0	0	0	
GHCND:USC00412096	CRESSON 3 NW TX US	320	32.53139	-97.62	20040507	9999	9999	0	0	0	
GHCND:USC00412096	CRESSON 3 NW TX US	320	32.53139	-97.62	20040508	9999	9999	0	0	0	
GHCND:USC00412096	CRESSON 3 NW TX US	320	32.53139	-97.62	20040509	9999	9999	0	0	0	
GHCND:USC00412096	CRESSON 3 NW TX US	320	32.53139	-97.62	20040510	9999	9999	3	0	0	
GHCND:USC00412096	CRESSON 3 NW TX US	320	32.53139	-97.62	20040511	9999	9999	0	0	0	
GHCND:USC00412096	CRESSON 3 NW TX US	320	32.53139	-97.62	20040512	9999	9999	61	0	0	
GHCND:USC00412096	CRESSON 3 NW TX US	320	32.53139	-97.62	20040513	9999	9999	0	0	0	
GHCND:USC00412096	CRESSON 3 NW TX US	320	32.53139	-97.62	20040514	9999	9999	97	0	0	
GHCND:USC00412096	CRESSON 3 NW TX US	320	32.53139	-97.62	20040515	9999	9999	0	0	0	
GHCND:USC00412096	CRESSON 3 NW TX US	320	32.53139	-97.62	20040516	9999	9999	0	0	0	
GHCND:USC00412096	CRESSON 3 NW TX US	320	32.53139	-97.62	20040517	9999	9999	0	0	0	
GHCND:USC00412096	CRESSON 3 NW TX US	320	32.53139	-97.62	20040518	9999	9999	0	0	0	
GHCND:USC00412096	CRESSON 3 NW TX US	320	32.53139	-97.62	20040519	9999	9999	0	0	0	
GHCND:USC00412096	CRESSON 3 NW TX US	320	32.53139	-97.62	20040520	9999	9999	0	0	0	
GHCND:USC00412096	CRESSON 3 NW TX US	320	32.53139	-97.62	20040521	9999	9999	0	0	0	
GHCND:USC00412096	CRESSON 3 NW TX US	320	32.53139	-97.62	20040522	9999	9999	0	0	0	
GHCND:USC00412096	CRESSON 3 NW TX US	320	32.53139	-97.62	20040523	9999	9999	0	0	0	
GHCND:USC00412096	CRESSON 3 NW TX US	320	32.53139	-97.62	20040524	9999	9999	0	0	0	
GHCND:USC00412096	CRESSON 3 NW TX US	320	32.53139	-97.62	20040525	9999	9999	0	0	0	
GHCND:USC00412096	CRESSON 3 NW TX US	320	32.53139	-97.62	20040526	9999	9999	0	0	0	

STATION	STATION_NAME	ELEVATION	LATITUDE	LONGITUDE	DATE	DAPR	MDPR	PRCP	SNOW	SNWD
GHCND:USC00412096	CRESSON 3 NW TX US	320	32.53139	-97.62	20040527	9999	9999	0	0	0
GHCND:USC00412096	CRESSON 3 NW TX US	320	32.53139	-97.62	20040528	9999	9999	305	0	0
GHCND:USC00412096	CRESSON 3 NW TX US	320	32.53139	-97.62	20040529	9999	9999	0	0	0
GHCND:USC00412096	CRESSON 3 NW TX US	320	32.53139	-97.62	20040530	9999	9999	0	0	0
GHCND:USC00412096	CRESSON 3 NW TX US	320	32.53139	-97.62	20040531	9999	9999	0	0	0
GHCND:USC00412096	CRESSON 3 NW TX US	320	32.53139	-97.62	20040601	9999	9999	0	0	0
GHCND:USC00412096	CRESSON 3 NW TX US	320	32.53139	-97.62	20040602	9999	9999	99	0	0
GHCND:USC00412096	CRESSON 3 NW TX US	320	32.53139	-97.62	20040603	9999	9999	147	0	0
GHCND:USC00412096	CRESSON 3 NW TX US	320	32.53139	-97.62	20040604	9999	9999	0	0	0
GHCND:USC00412096	CRESSON 3 NW TX US	320	32.53139	-97.62	20040605	9999	9999	0	0	0
GHCND:USC00412096	CRESSON 3 NW TX US	320	32.53139	-97.62	20040606	9999	9999	0	0	0
GHCND:USC00412096	CRESSON 3 NW TX US	320	32.53139	-97.62	20040607	9999	9999	467	0	0
GHCND:USC00412096	CRESSON 3 NW TX US	320	32.53139	-97.62	20040608	9999	9999	25	0	0
GHCND:USC00412096	CRESSON 3 NW TX US	320	32.53139	-97.62	20040609	9999	9999	978	0	0
GHCND:USC00412096	CRESSON 3 NW TX US	320	32.53139	-97.62	20040610	9999	9999	404	0	0
GHCND:USC00412096	CRESSON 3 NW TX US	320	32.53139	-97.62	20040611	9999	9999	0	0	0
GHCND:USC00412096	CRESSON 3 NW TX US	320	32.53139	-97.62	20040612	9999	9999	0	0	0
GHCND:USC00412096	CRESSON 3 NW TX US	320	32.53139	-97.62	20040613	9999	9999	13	0	0
GHCND:USC00412096	CRESSON 3 NW TX US	320	32.53139	-97.62	20040614	9999	9999	0	0	0
GHCND:USC00412096	CRESSON 3 NW TX US	320	32.53139	-97.62	20040615	9999	9999	0	0	0
GHCND:USC00412096	CRESSON 3 NW TX US	320	32.53139	-97.62	20040616	9999	9999	0	0	0
GHCND:USC00412096	CRESSON 3 NW TX US	320	32.53139	-97.62	20040617	9999	9999	0	0	0
GHCND:USC00412096	CRESSON 3 NW TX US	320	32.53139	-97.62	20040618	9999	9999	0	0	0
GHCND:USC00412096	CRESSON 3 NW TX US	320	32.53139	-97.62	20040619	9999	9999	0	0	0
GHCND:USC00412096	CRESSON 3 NW TX US	320	32.53139	-97.62	20040620	9999	9999	0	0	0
GHCND:USC00412096	CRESSON 3 NW TX US	320	32.53139	-97.62	20040621	9999	9999	0	0	0
GHCND:USC00412096	CRESSON 3 NW TX US	320	32.53139	-97.62	20040622	9999	9999	0	0	0
GHCND:USC00412096	CRESSON 3 NW TX US	320	32.53139	-97.62	20040623	9999	9999	0	0	0
GHCND:USC00412096	CRESSON 3 NW TX US	320	32.53139	-97.62	20040624	9999	9999	0	0	0
GHCND:USC00412096	CRESSON 3 NW TX US	320	32.53139	-97.62	20040625	9999	9999	0	0	0
GHCND:USC00412096	CRESSON 3 NW TX US	320	32.53139	-97.62	20040626	9999	9999	0	0	0
GHCND:USC00412096	CRESSON 3 NW TX US	320	32.53139	-97.62	20040627	9999	9999	145	0	0
GHCND:USC00412096	CRESSON 3 NW TX US	320	32.53139	-97.62	20040628	9999	9999	15	0	0
GHCND:USC00412096	CRESSON 3 NW TX US	320	32.53139	-97.62	20040629	9999	9999	239	0	0
GHCND:USC00412096	CRESSON 3 NW TX US	320	32.53139	-97.62	20040630	9999	9999	686	0	0
GHCND:USC00412096	CRESSON 3 NW TX US	320	32.53139	-97.62	20040701	9999	9999	66	0	0
GHCND:USC00412096	CRESSON 3 NW TX US	320	32.53139	-97.62	20040702	9999	9999	0	0	0
GHCND:USC00412096	CRESSON 3 NW TX US	320	32.53139	-97.62	20040703	9999	9999	0	0	0
GHCND:USC00412096	CRESSON 3 NW TX US	320	32.53139	-97.62	20040704	9999	9999	0	0	0
GHCND:USC00412096	CRESSON 3 NW TX US	320	32.53139	-97.62	20040705	9999	9999	0	0	0
GHCND:USC00412096	CRESSON 3 NW TX US	320	32.53139	-97.62	20040706	9999	9999	0	0	0





STATION	STATION_NAME	ELEVATION	LATITUDE	LONGITUDE	DATE	DAPR	MDPR	PRCP	SNOW	SNWD
GHCND:USC00412096	CRESSON 3 NW TX US	320	32.53139	-97.62	20040817	9999	9999	0	0	0
GHCND:USC00412096	CRESSON 3 NW TX US	320	32.53139	-97.62	20040818	9999	9999	0	0	0
GHCND:USC00412096	CRESSON 3 NW TX US	320	32.53139	-97.62	20040819	9999	9999	221	0	0
GHCND:USC00412096	CRESSON 3 NW TX US	320	32.53139	-97.62	20040820	9999	9999	180	0	0
GHCND:USC00412096	CRESSON 3 NW TX US	320	32.53139	-97.62	20040821	9999	9999	18	0	0
GHCND:USC00412096	CRESSON 3 NW TX US	320	32.53139	-97.62	20040822	9999	9999	0	0	0
GHCND:USC00412096	CRESSON 3 NW TX US	320	32.53139	-97.62	20040823	9999	9999	0	0	0
GHCND:USC00412096	CRESSON 3 NW TX US	320	32.53139	-97.62	20040824	9999	9999	0	0	0
GHCND:USC00412096	CRESSON 3 NW TX US	320	32.53139	-97.62	20040825	9999	9999	0	0	0
GHCND:USC00412096	CRESSON 3 NW TX US	320	32.53139	-97.62	20040826	9999	9999	0	0	0
GHCND:USC00412096	CRESSON 3 NW TX US	320	32.53139	-97.62	20040827	9999	9999	0	0	0
GHCND:USC00412096	CRESSON 3 NW TX US	320	32.53139	-97.62	20040828	9999	9999	0	0	0
GHCND:USC00412096	CRESSON 3 NW TX US	320	32.53139	-97.62	20040829	9999	9999	107	0	0
GHCND:USC00412096	CRESSON 3 NW TX US	320	32.53139	-97.62	20040830	9999	9999	0	0	0
GHCND:USC00412096	CRESSON 3 NW TX US	320	32.53139	-97.62	20040831	9999	9999	0	0	0
GHCND:USC00412096	CRESSON 3 NW TX US	320	32.53139	-97.62	20040901	9999	9999	0	0	0
GHCND:USC00412096	CRESSON 3 NW TX US	320	32.53139	-97.62	20040902	9999	9999	0	0	0
GHCND:USC00412096	CRESSON 3 NW TX US	320	32.53139	-97.62	20040903	9999	9999	0	0	0
GHCND:USC00412096	CRESSON 3 NW TX US	320	32.53139	-97.62	20040904	9999	9999	0	0	0
GHCND:USC00412096	CRESSON 3 NW TX US	320	32.53139	-97.62	20040905	9999	9999	0	0	0
GHCND:USC00412096	CRESSON 3 NW TX US	320	32.53139	-97.62	20040906	9999	9999	0	0	0
GHCND:USC00412096	CRESSON 3 NW TX US	320	32.53139	-97.62	20040907	9999	9999	23	0	0
GHCND:USC00412096	CRESSON 3 NW TX US	320	32.53139	-97.62	20040908	9999	9999	0	0	0
GHCND:USC00412096	CRESSON 3 NW TX US	320	32.53139	-97.62	20040909	9999	9999	0	0	0
GHCND:USC00412096	CRESSON 3 NW TX US	320	32.53139	-97.62	20040910	9999	9999	0	0	0
GHCND:USC00412096	CRESSON 3 NW TX US	320	32.53139	-97.62	20040911	9999	9999	0	0	0
GHCND:USC00412096	CRESSON 3 NW TX US	320	32.53139	-97.62	20040912	9999	9999	0	0	0
GHCND:USC00412096	CRESSON 3 NW TX US	320	32.53139	-97.62	20040913	9999	9999	0	0	0
GHCND:USC00412096	CRESSON 3 NW TX US	320	32.53139	-97.62	20040914	9999	9999	0	0	0
GHCND:USC00412096	CRESSON 3 NW TX US	320	32.53139	-97.62	20040915	9999	9999	66	0	0
GHCND:USC00412096	CRESSON 3 NW TX US	320	32.53139	-97.62	20040916	9999	9999	0	0	0
GHCND:USC00412096	CRESSON 3 NW TX US	320	32.53139	-97.62	20040917	9999	9999	0	0	0
GHCND:USC00412096	CRESSON 3 NW TX US	320	32.53139	-97.62	20040918	9999	9999	0	0	0
GHCND:USC00412096	CRESSON 3 NW TX US	320	32.53139	-97.62	20040919	9999	9999	0	0	0
GHCND:USC00412096	CRESSON 3 NW TX US	320	32.53139	-97.62	20040920	9999	9999	0	0	0
GHCND:USC00412096	CRESSON 3 NW TX US	320	32.53139	-97.62	20040921	9999	9999	0	0	0
GHCND:USC00412096	CRESSON 3 NW TX US	320	32.53139	-97.62	20040922	9999	9999	0	0	0
GHCND:USC00412096	CRESSON 3 NW TX US	320	32.53139	-97.62	20040923	9999	9999	0	0	0
GHCND:USC00412096	CRESSON 3 NW TX US	320	32.53139	-97.62	20040924	9999	9999	0	0	0
GHCND:USC00412096	CRESSON 3 NW TX US	320	32.53139	-97.62	20040925	9999	9999	0	0	0
GHCND:USC00412096	CRESSON 3 NW TX US	320	32.53139	-97.62	20040926	9999	9999	0	0	0

STATION	STATION_NAME	ELEVATION	LATITUDE	LONGITUDE	DATE	DAPR	MDPR	PRCP	SNOW	SNWD	
GHCND:USC00412096	CRESSON 3 NW TX US	320	32.53139	-97.62	20040927	9999	9999	0	0	0	
GHCND:USC00412096	CRESSON 3 NW TX US	320	32.53139	-97.62	20040928	9999	9999	0	0	0	
GHCND:USC00412096	CRESSON 3 NW TX US	320	32.53139	-97.62	20040929	9999	9999	0	0	0	
GHCND:USC00412096	CRESSON 3 NW TX US	320	32.53139	-97.62	20040930	9999	9999	0	0	0	
GHCND:USC00412096	CRESSON 3 NW TX US	320	32.53139	-97.62	20041001	9999	9999	0	0	0	
GHCND:USC00412096	CRESSON 3 NW TX US	320	32.53139	-97.62	20041002	9999	9999	124	0	0	
GHCND:USC00412096	CRESSON 3 NW TX US	320	32.53139	-97.62	20041003	9999	9999	0	0	0	
GHCND:USC00412096	CRESSON 3 NW TX US	320	32.53139	-97.62	20041004	9999	9999	48	0	0	
GHCND:USC00412096	CRESSON 3 NW TX US	320	32.53139	-97.62	20041005	9999	9999	295	0	0	
GHCND:USC00412096	CRESSON 3 NW TX US	320	32.53139	-97.62	20041006	9999	9999	5	0	0	
GHCND:USC00412096	CRESSON 3 NW TX US	320	32.53139	-97.62	20041007	9999	9999	0	0	0	
GHCND:USC00412096	CRESSON 3 NW TX US	320	32.53139	-97.62	20041008	9999	9999	0	0	0	
GHCND:USC00412096	CRESSON 3 NW TX US	320	32.53139	-97.62	20041009	9999	9999	0	0	0	
GHCND:USC00412096	CRESSON 3 NW TX US	320	32.53139	-97.62	20041010	9999	9999	38	0	0	
GHCND:USC00412096	CRESSON 3 NW TX US	320	32.53139	-97.62	20041011	9999	9999	8	0	0	
GHCND:USC00412096	CRESSON 3 NW TX US	320	32.53139	-97.62	20041012	9999	9999	0	0	0	
GHCND:USC00412096	CRESSON 3 NW TX US	320	32.53139	-97.62	20041013	9999	9999	0	0	0	
GHCND:USC00412096	CRESSON 3 NW TX US	320	32.53139	-97.62	20041014	9999	9999	0	0	0	
GHCND:USC00412096	CRESSON 3 NW TX US	320	32.53139	-97.62	20041015	9999	9999	0	0	0	
GHCND:USC00412096	CRESSON 3 NW TX US	320	32.53139	-97.62	20041016	9999	9999	0	0	0	
GHCND:USC00412096	CRESSON 3 NW TX US	320	32.53139	-97.62	20041017	9999	9999	0	0	0	
GHCND:USC00412096	CRESSON 3 NW TX US	320	32.53139	-97.62	20041018	9999	9999	0	0	0	
GHCND:USC00412096	CRESSON 3 NW TX US	320	32.53139	-97.62	20041019	9999	9999	0	0	0	
GHCND:USC00412096	CRESSON 3 NW TX US	320	32.53139	-97.62	20041020	9999	9999	0	0	0	
GHCND:USC00412096	CRESSON 3 NW TX US	320	32.53139	-97.62	20041021	9999	9999	0	0	0	
GHCND:USC00412096	CRESSON 3 NW TX US	320	32.53139	-97.62	20041022	9999	9999	0	0	0	
GHCND:USC00412096	CRESSON 3 NW TX US	320	32.53139	-97.62	20041023	9999	9999	185	0	0	
GHCND:USC00412096	CRESSON 3 NW TX US	320	32.53139	-97.62	20041024	9999	9999	0	0	0	
GHCND:USC00412096	CRESSON 3 NW TX US	320	32.53139	-97.62	20041025	9999	9999	99	0	0	
GHCND:USC00412096	CRESSON 3 NW TX US	320	32.53139	-97.62	20041026	9999	9999	97	0	0	
GHCND:USC00412096	CRESSON 3 NW TX US	320	32.53139	-97.62	20041027	9999	9999	3	0	0	
GHCND:USC00412096	CRESSON 3 NW TX US	320	32.53139	-97.62	20041028	9999	9999	3	0	0	
GHCND:USC00412096	CRESSON 3 NW TX US	320	32.53139	-97.62	20041029	9999	9999	0	0	0	
GHCND:USC00412096	CRESSON 3 NW TX US	320	32.53139	-97.62	20041030	9999	9999	8	0	0	
GHCND:USC00412096	CRESSON 3 NW TX US	320	32.53139	-97.62	20041031	9999	9999	0	0	0	
GHCND:USC00412096	CRESSON 3 NW TX US	320	32.53139	-97.62	20041101	9999	9999	338	0	0	
GHCND:USC00412096	CRESSON 3 NW TX US	320	32.53139	-97.62	20041102	9999	9999	8	0	0	
GHCND:USC00412096	CRESSON 3 NW TX US	320	32.53139	-97.62	20041103	9999	9999	84	0	0	
GHCND:USC00412096	CRESSON 3 NW TX US	320	32.53139	-97.62	20041104	9999	9999	5	0	0	
GHCND:USC00412096	CRESSON 3 NW TX US	320	32.53139	-97.62	20041105	9999	9999	0	0	0	
GHCND:USC00412096	CRESSON 3 NW TX US	320	32.53139	-97.62	20041106	9999	9999	0	0	0	

STATION	STATION_NAME	ELEVATION	LATITUDE	LONGITUDE	DATE	DAPR	MDPR	PRCP	SNOW	SNWD	
GHCND:USC00412096	CRESSON 3 NW TX US	320	32.53139	-97.62	20041107	9999	9999	0	0	0	
GHCND:USC00412096	CRESSON 3 NW TX US	320	32.53139	-97.62	20041108	9999	9999	0	0	0	
GHCND:USC00412096	CRESSON 3 NW TX US	320	32.53139	-97.62	20041109	9999	9999	0	0	0	
GHCND:USC00412096	CRESSON 3 NW TX US	320	32.53139	-97.62	20041110	9999	9999	0	0	0	
GHCND:USC00412096	CRESSON 3 NW TX US	320	32.53139	-97.62	20041111	9999	9999	0	0	0	
GHCND:USC00412096	CRESSON 3 NW TX US	320	32.53139	-97.62	20041112	9999	9999	0	0	0	
GHCND:USC00412096	CRESSON 3 NW TX US	320	32.53139	-97.62	20041113	9999	9999	0	0	0	
GHCND:USC00412096	CRESSON 3 NW TX US	320	32.53139	-97.62	20041114	9999	9999	25	0	0	
GHCND:USC00412096	CRESSON 3 NW TX US	320	32.53139	-97.62	20041115	9999	9999	236	0	0	
GHCND:USC00412096	CRESSON 3 NW TX US	320	32.53139	-97.62	20041116	9999	9999	56	0	0	
GHCND:USC00412096	CRESSON 3 NW TX US	320	32.53139	-97.62	20041117	9999	9999	401	0	0	
GHCND:USC00412096	CRESSON 3 NW TX US	320	32.53139	-97.62	20041118	9999	9999	211	0	0	
GHCND:USC00412096	CRESSON 3 NW TX US	320	32.53139	-97.62	20041119	9999	9999	3	0	0	
GHCND:USC00412096	CRESSON 3 NW TX US	320	32.53139	-97.62	20041120	9999	9999	0	0	0	
GHCND:USC00412096	CRESSON 3 NW TX US	320	32.53139	-97.62	20041121	9999	9999	71	0	0	
GHCND:USC00412096	CRESSON 3 NW TX US	320	32.53139	-97.62	20041122	9999	9999	241	0	0	
GHCND:USC00412096	CRESSON 3 NW TX US	320	32.53139	-97.62	20041123	9999	9999	25	0	0	
GHCND:USC00412096	CRESSON 3 NW TX US	320	32.53139	-97.62	20041124	9999	9999	23	0	0	
GHCND:USC00412096	CRESSON 3 NW TX US	320	32.53139	-97.62	20041125	9999	9999	0	0	0	
GHCND:USC00412096	CRESSON 3 NW TX US	320	32.53139	-97.62	20041126	9999	9999	0	0	0	
GHCND:USC00412096	CRESSON 3 NW TX US	320	32.53139	-97.62	20041127	9999	9999	0	0	0	
GHCND:USC00412096	CRESSON 3 NW TX US	320	32.53139	-97.62	20041128	9999	9999	0	0	0	
GHCND:USC00412096	CRESSON 3 NW TX US	320	32.53139	-97.62	20041129	9999	9999	5	0	0	
GHCND:USC00412096	CRESSON 3 NW TX US	320	32.53139	-97.62	20041130	9999	9999	74	0	0	
GHCND:USC00412096	CRESSON 3 NW TX US	320	32.53139	-97.62	20041201	9999	9999	0	0	0	
GHCND:USC00412096	CRESSON 3 NW TX US	320	32.53139	-97.62	20041202	9999	9999	0	0	0	
GHCND:USC00412096	CRESSON 3 NW TX US	320	32.53139	-97.62	20041203	9999	9999	0	0	0	
GHCND:USC00412096	CRESSON 3 NW TX US	320	32.53139	-97.62	20041204	9999	9999	0	0	0	
GHCND:USC00412096	CRESSON 3 NW TX US	320	32.53139	-97.62	20041205	9999	9999	23	0	0	
GHCND:USC00412096	CRESSON 3 NW TX US	320	32.53139	-97.62	20041206	9999	9999	3	0	0	
GHCND:USC00412096	CRESSON 3 NW TX US	320	32.53139	-97.62	20041207	9999	9999	122	0	0	
GHCND:USC00412096	CRESSON 3 NW TX US	320	32.53139	-97.62	20041208	9999	9999	0	0	0	
GHCND:USC00412096	CRESSON 3 NW TX US	320	32.53139	-97.62	20041209	9999	9999	0	0	0	
GHCND:USC00412096	CRESSON 3 NW TX US	320	32.53139	-97.62	20041210	9999	9999	0	0	0	
GHCND:USC00412096	CRESSON 3 NW TX US	320	32.53139	-97.62	20041211	9999	9999	0	0	0	
GHCND:USC00412096	CRESSON 3 NW TX US	320	32.53139	-97.62	20041212	9999	9999	0	0	0	
GHCND:USC00412096	CRESSON 3 NW TX US	320	32.53139	-97.62	20041213	9999	9999	0	0	0	
GHCND:USC00412096	CRESSON 3 NW TX US	320	32.53139	-97.62	20041214	9999	9999	0	0	0	
GHCND:USC00412096	CRESSON 3 NW TX US	320	32.53139	-97.62	20041215	9999	9999	0	0	0	
GHCND:USC00412096	CRESSON 3 NW TX US	320	32.53139	-97.62	20041216	9999	9999	0	0	0	
GHCND:USC00412096	CRESSON 3 NW TX US	320	32.53139	-97.62	20041217	9999	9999	0	0	0	

STATION	STATION_NAME	ELEVATION	LATITUDE	LONGITUDE	DATE	DAPR	MDPR	PRCP	SNOW	SNWD
GHCND:USC00412096	CRESSON 3 NW TX US	320	32.53139	-97.62	20041218	9999	9999	0	0	0
GHCND:USC00412096	CRESSON 3 NW TX US	320	32.53139	-97.62	20041219	9999	9999	0	0	0
GHCND:USC00412096	CRESSON 3 NW TX US	320	32.53139	-97.62	20041220	9999	9999	0	0	0
GHCND:USC00412096	CRESSON 3 NW TX US	320	32.53139	-97.62	20041221	9999	9999	0	0	0
GHCND:USC00412096	CRESSON 3 NW TX US	320	32.53139	-97.62	20041222	9999	9999	30	0	0
GHCND:USC00412096	CRESSON 3 NW TX US	320	32.53139	-97.62	20041223	9999	9999	15	0	0
GHCND:USC00412096	CRESSON 3 NW TX US	320	32.53139	-97.62	20041224	9999	9999	0	0	0
GHCND:USC00412096	CRESSON 3 NW TX US	320	32.53139	-97.62	20041225	9999	9999	0	0	0
GHCND:USC00412096	CRESSON 3 NW TX US	320	32.53139	-97.62	20041226	9999	9999	0	0	0
GHCND:USC00412096	CRESSON 3 NW TX US	320	32.53139	-97.62	20041227	9999	9999	0	0	0
GHCND:USC00412096	CRESSON 3 NW TX US	320	32.53139	-97.62	20041228	9999	9999	0	0	0
GHCND:USC00412096	CRESSON 3 NW TX US	320	32.53139	-97.62	20041229	9999	9999	0	0	0
GHCND:USC00412096	CRESSON 3 NW TX US	320	32.53139	-97.62	20041230	9999	9999	0	0	0
GHCND:USC00412096	CRESSON 3 NW TX US	320	32.53139	-97.62	20041231	9999	9999	0	0	0
GHCND:USC00412096	CRESSON 3 NW TX US	320	32.53139	-97.62	20050101	9999	9999	0	0	0
GHCND:USC00412096	CRESSON 3 NW TX US	320	32.53139	-97.62	20050102	9999	9999	0	0	0
GHCND:USC00412096	CRESSON 3 NW TX US	320	32.53139	-97.62	20050103	9999	9999	251	0	0
GHCND:USC00412096	CRESSON 3 NW TX US	320	32.53139	-97.62	20050104	9999	9999	13	0	0
GHCND:USC00412096	CRESSON 3 NW TX US	320	32.53139	-97.62	20050105	9999	9999	23	0	0
GHCND:USC00412096	CRESSON 3 NW TX US	320	32.53139	-97.62	20050106	9999	9999	30	0	0
GHCND:USC00412096	CRESSON 3 NW TX US	320	32.53139	-97.62	20050107	9999	9999	0	0	0
GHCND:USC00412096	CRESSON 3 NW TX US	320	32.53139	-97.62	20050108	9999	9999	0	0	0
GHCND:USC00412096	CRESSON 3 NW TX US	320	32.53139	-97.62	20050109	9999	9999	0	0	0
GHCND:USC00412096	CRESSON 3 NW TX US	320	32.53139	-97.62	20050110	9999	9999	5	0	0
GHCND:USC00412096	CRESSON 3 NW TX US	320	32.53139	-97.62	20050111	9999	9999	0	0	0
GHCND:USC00412096	CRESSON 3 NW TX US	320	32.53139	-97.62	20050112	9999	9999	0	0	0
GHCND:USC00412096	CRESSON 3 NW TX US	320	32.53139	-97.62	20050113	9999	9999	0	0	0
GHCND:USC00412096	CRESSON 3 NW TX US	320	32.53139	-97.62	20050114	9999	9999	0	0	0
GHCND:USC00412096	CRESSON 3 NW TX US	320	32.53139	-97.62	20050115	9999	9999	0	0	0
GHCND:USC00412096	CRESSON 3 NW TX US	320	32.53139	-97.62	20050116	9999	9999	0	0	0
GHCND:USC00412096	CRESSON 3 NW TX US	320	32.53139	-97.62	20050117	9999	9999	0	0	0
GHCND:USC00412096	CRESSON 3 NW TX US	320	32.53139	-97.62	20050118	9999	9999	0	0	0
GHCND:USC00412096	CRESSON 3 NW TX US	320	32.53139	-97.62	20050119	9999	9999	0	0	0
GHCND:USC00412096	CRESSON 3 NW TX US	320	32.53139	-97.62	20050120	9999	9999	0	0	0
GHCND:USC00412096	CRESSON 3 NW TX US	320	32.53139	-97.62	20050121	9999	9999	0	0	0
GHCND:USC00412096	CRESSON 3 NW TX US	320	32.53139	-97.62	20050122	9999	9999	0	0	0
GHCND:USC00412096	CRESSON 3 NW TX US	320	32.53139	-97.62	20050123	9999	9999	0	0	0
GHCND:USC00412096	CRESSON 3 NW TX US	320	32.53139	-97.62	20050124	9999	9999	0	0	0
GHCND:USC00412096	CRESSON 3 NW TX US	320	32.53139	-97.62	20050125	9999	9999	0	0	0
GHCND:USC00412096	CRESSON 3 NW TX US	320	32.53139	-97.62	20050126	9999	9999	0	0	0
GHCND:USC00412096	CRESSON 3 NW TX US	320	32.53139	-97.62	20050127	9999	9999	0	0	0

STATION	STATION_NAME	ELEVATION	LATITUDE	LONGITUDE	DATE	DAPR	MDPR	PRCP	SNOW	SNWD
GHCND:USC00412096	CRESSON 3 NW TX US	320	32.53139	-97.62	20050128	9999	9999	221	0	0
GHCND:USC00412096	CRESSON 3 NW TX US	320	32.53139	-97.62	20050129	9999	9999	5	0	0
GHCND:USC00412096	CRESSON 3 NW TX US	320	32.53139	-97.62	20050130	9999	9999	23	0	0
GHCND:USC00412096	CRESSON 3 NW TX US	320	32.53139	-97.62	20050131	9999	9999	99	0	0
GHCND:USC00412096	CRESSON 3 NW TX US	320	32.53139	-97.62	20050201	9999	9999	0	0	0
GHCND:USC00412096	CRESSON 3 NW TX US	320	32.53139	-97.62	20050202	9999	9999	81	0	0
GHCND:USC00412096	CRESSON 3 NW TX US	320	32.53139	-97.62	20050203	9999	9999	0	0	0
GHCND:USC00412096	CRESSON 3 NW TX US	320	32.53139	-97.62	20050204	9999	9999	0	0	0
GHCND:USC00412096	CRESSON 3 NW TX US	320	32.53139	-97.62	20050205	9999	9999	0	0	0
GHCND:USC00412096	CRESSON 3 NW TX US	320	32.53139	-97.62	20050206	9999	9999	28	0	0
GHCND:USC00412096	CRESSON 3 NW TX US	320	32.53139	-97.62	20050207	9999	9999	5	0	0
GHCND:USC00412096	CRESSON 3 NW TX US	320	32.53139	-97.62	20050208	9999	9999	0	0	0
GHCND:USC00412096	CRESSON 3 NW TX US	320	32.53139	-97.62	20050209	9999	9999	0	0	0
GHCND:USC00412096	CRESSON 3 NW TX US	320	32.53139	-97.62	20050210	9999	9999	0	0	0
GHCND:USC00412096	CRESSON 3 NW TX US	320	32.53139	-97.62	20050211	9999	9999	0	0	0
GHCND:USC00412096	CRESSON 3 NW TX US	320	32.53139	-97.62	20050212	9999	9999	0	0	0
GHCND:USC00412096	CRESSON 3 NW TX US	320	32.53139	-97.62	20050213	9999	9999	51	0	0
GHCND:USC00412096	CRESSON 3 NW TX US	320	32.53139	-97.62	20050214	9999	9999	0	0	0
GHCND:USC00412096	CRESSON 3 NW TX US	320	32.53139	-97.62	20050215	9999	9999	0	0	0
GHCND:USC00412096	CRESSON 3 NW TX US	320	32.53139	-97.62	20050216	9999	9999	0	0	0
GHCND:USC00412096	CRESSON 3 NW TX US	320	32.53139	-97.62	20050217	9999	9999	0	0	0
GHCND:USC00412096	CRESSON 3 NW TX US	320	32.53139	-97.62	20050218	9999	9999	0	0	0
GHCND:USC00412096	CRESSON 3 NW TX US	320	32.53139	-97.62	20050219	9999	9999	0	0	0
GHCND:USC00412096	CRESSON 3 NW TX US	320	32.53139	-97.62	20050220	9999	9999	10	0	0
GHCND:USC00412096	CRESSON 3 NW TX US	320	32.53139	-97.62	20050221	9999	9999	0	0	0
GHCND:USC00412096	CRESSON 3 NW TX US	320	32.53139	-97.62	20050222	9999	9999	0	0	0
GHCND:USC00412096	CRESSON 3 NW TX US	320	32.53139	-97.62	20050223	9999	9999	84	0	0
GHCND:USC00412096	CRESSON 3 NW TX US	320	32.53139	-97.62	20050224	9999	9999	84	0	0
GHCND:USC00412096	CRESSON 3 NW TX US	320	32.53139	-97.62	20050225	9999	9999	0	0	0
GHCND:USC00412096	CRESSON 3 NW TX US	320	32.53139	-97.62	20050226	9999	9999	0	0	0
GHCND:USC00412096	CRESSON 3 NW TX US	320	32.53139	-97.62	20050227	9999	9999	198	0	0
GHCND:USC00412096	CRESSON 3 NW TX US	320	32.53139	-97.62	20050228	9999	9999	0	0	0
GHCND:USC00412096	CRESSON 3 NW TX US	320	32.53139	-97.62	20050301	9999	9999	0	0	0
GHCND:USC00412096	CRESSON 3 NW TX US	320	32.53139	-97.62	20050302	9999	9999	58	0	0
GHCND:USC00412096	CRESSON 3 NW TX US	320	32.53139	-97.62	20050303	9999	9999	5	0	0
GHCND:USC00412096	CRESSON 3 NW TX US	320	32.53139	-97.62	20050304	9999	9999	51	0	0
GHCND:USC00412096	CRESSON 3 NW TX US	320	32.53139	-97.62	20050305	9999	9999	0	0	0
GHCND:USC00412096	CRESSON 3 NW TX US	320	32.53139	-97.62	20050306	9999	9999	0	0	0
GHCND:USC00412096	CRESSON 3 NW TX US	320	32.53139	-97.62	20050307	9999	9999	3	0	0
GHCND:USC00412096	CRESSON 3 NW TX US	320	32.53139	-97.62	20050308	9999	9999	0	0	0
GHCND:USC00412096	CRESSON 3 NW TX US	320	32.53139	-97.62	20050309	9999	9999	3	0	0

STATION	STATION_NAME	ELEVATION	LATITUDE	LONGITUDE	DATE	DAPR	MDPR	PRCP	SNOW	SNWD	
GHCND:USC00412096	CRESSON 3 NW TX US	320	32.53139	-97.62	20050310	9999	9999	0	0	0	
GHCND:USC00412096	CRESSON 3 NW TX US	320	32.53139	-97.62	20050311	9999	9999	0	0	0	
GHCND:USC00412096	CRESSON 3 NW TX US	320	32.53139	-97.62	20050312	9999	9999	0	0	0	
GHCND:USC00412096	CRESSON 3 NW TX US	320	32.53139	-97.62	20050313	9999	9999	0	0	0	
GHCND:USC00412096	CRESSON 3 NW TX US	320	32.53139	-97.62	20050314	9999	9999	0	0	0	
GHCND:USC00412096	CRESSON 3 NW TX US	320	32.53139	-97.62	20050315	9999	9999	0	0	0	
GHCND:USC00412096	CRESSON 3 NW TX US	320	32.53139	-97.62	20050316	9999	9999	0	0	0	
GHCND:USC00412096	CRESSON 3 NW TX US	320	32.53139	-97.62	20050317	9999	9999	0	0	0	
GHCND:USC00412096	CRESSON 3 NW TX US	320	32.53139	-97.62	20050318	9999	9999	0	0	0	
GHCND:USC00412096	CRESSON 3 NW TX US	320	32.53139	-97.62	20050319	9999	9999	0	0	0	
GHCND:USC00412096	CRESSON 3 NW TX US	320	32.53139	-97.62	20050320	9999	9999	0	0	0	
GHCND:USC00412096	CRESSON 3 NW TX US	320	32.53139	-97.62	20050321	9999	9999	51	0	0	
GHCND:USC00412096	CRESSON 3 NW TX US	320	32.53139	-97.62	20050322	9999	9999	0	0	0	
GHCND:USC00412096	CRESSON 3 NW TX US	320	32.53139	-97.62	20050323	9999	9999	0	0	0	
GHCND:USC00412096	CRESSON 3 NW TX US	320	32.53139	-97.62	20050324	9999	9999	0	0	0	
GHCND:USC00412096	CRESSON 3 NW TX US	320	32.53139	-97.62	20050325	9999	9999	0	0	0	
GHCND:USC00412096	CRESSON 3 NW TX US	320	32.53139	-97.62	20050326	9999	9999	173	0	0	
GHCND:USC00412096	CRESSON 3 NW TX US	320	32.53139	-97.62	20050327	9999	9999	254	0	0	
GHCND:USC00412096	CRESSON 3 NW TX US	320	32.53139	-97.62	20050328	9999	9999	3	0	0	
GHCND:USC00412096	CRESSON 3 NW TX US	320	32.53139	-97.62	20050329	9999	9999	0	0	0	
GHCND:USC00412096	CRESSON 3 NW TX US	320	32.53139	-97.62	20050330	9999	9999	0	0	0	
GHCND:USC00412096	CRESSON 3 NW TX US	320	32.53139	-97.62	20050331	9999	9999	0	0	0	
GHCND:USC00412096	CRESSON 3 NW TX US	320	32.53139	-97.62	20050401	9999	9999	0	0	0	
GHCND:USC00412096	CRESSON 3 NW TX US	320	32.53139	-97.62	20050402	9999	9999	0	0	0	
GHCND:USC00412096	CRESSON 3 NW TX US	320	32.53139	-97.62	20050403	9999	9999	0	0	0	
GHCND:USC00412096	CRESSON 3 NW TX US	320	32.53139	-97.62	20050404	9999	9999	0	0	0	
GHCND:USC00412096	CRESSON 3 NW TX US	320	32.53139	-97.62	20050405	9999	9999	0	0	0	
GHCND:USC00412096	CRESSON 3 NW TX US	320	32.53139	-97.62	20050406	9999	9999	0	0	0	
GHCND:USC00412096	CRESSON 3 NW TX US	320	32.53139	-97.62	20050407	9999	9999	0	0	0	
GHCND:USC00412096	CRESSON 3 NW TX US	320	32.53139	-97.62	20050408	9999	9999	0	0	0	
GHCND:USC00412096	CRESSON 3 NW TX US	320	32.53139	-97.62	20050409	9999	9999	0	0	0	
GHCND:USC00412096	CRESSON 3 NW TX US	320	32.53139	-97.62	20050410	9999	9999	0	0	0	
GHCND:USC00412096	CRESSON 3 NW TX US	320	32.53139	-97.62	20050411	9999	9999	198	0	0	
GHCND:USC00412096	CRESSON 3 NW TX US	320	32.53139	-97.62	20050412	9999	9999	0	0	0	
GHCND:USC00412096	CRESSON 3 NW TX US	320	32.53139	-97.62	20050413	9999	9999	0	0	0	
GHCND:USC00412096	CRESSON 3 NW TX US	320	32.53139	-97.62	20050414	9999	9999	0	0	0	
GHCND:USC00412096	CRESSON 3 NW TX US	320	32.53139	-97.62	20050415	9999	9999	0	0	0	
GHCND:USC00412096	CRESSON 3 NW TX US	320	32.53139	-97.62	20050416	9999	9999	0	0	0	
GHCND:USC00412096	CRESSON 3 NW TX US	320	32.53139	-97.62	20050417	9999	9999	0	0	0	
GHCND:USC00412096	CRESSON 3 NW TX US	320	32.53139	-97.62	20050418	9999	9999	0	0	0	
GHCND:USC00412096	CRESSON 3 NW TX US	320	32.53139	-97.62	20050419	9999	9999	0	0	0	

STATION	STATION_NAME	ELEVATION	LATITUDE	LONGITUDE	DATE	DAPR	MDPR	PRCP	SNOW	SNWD	
GHCND:USC00412096	CRESSON 3 NW TX US	320	32.53139	-97.62	20050420	9999	9999	0	0	0	
GHCND:USC00412096	CRESSON 3 NW TX US	320	32.53139	-97.62	20050421	9999	9999	0	0	0	
GHCND:USC00412096	CRESSON 3 NW TX US	320	32.53139	-97.62	20050422	9999	9999	0	0	0	
GHCND:USC00412096	CRESSON 3 NW TX US	320	32.53139	-97.62	20050423	9999	9999	0	0	0	
GHCND:USC00412096	CRESSON 3 NW TX US	320	32.53139	-97.62	20050424	9999	9999	0	0	0	
GHCND:USC00412096	CRESSON 3 NW TX US	320	32.53139	-97.62	20050425	9999	9999	8	0	0	
GHCND:USC00412096	CRESSON 3 NW TX US	320	32.53139	-97.62	20050426	9999	9999	28	0	0	
GHCND:USC00412096	CRESSON 3 NW TX US	320	32.53139	-97.62	20050427	9999	9999	0	0	0	
GHCND:USC00412096	CRESSON 3 NW TX US	320	32.53139	-97.62	20050428	9999	9999	0	0	0	
GHCND:USC00412096	CRESSON 3 NW TX US	320	32.53139	-97.62	20050429	9999	9999	0	0	0	
GHCND:USC00412096	CRESSON 3 NW TX US	320	32.53139	-97.62	20050430	9999	9999	0	0	0	
GHCND:USC00412096	CRESSON 3 NW TX US	320	32.53139	-97.62	20050501	9999	9999	0	0	0	
GHCND:USC00412096	CRESSON 3 NW TX US	320	32.53139	-97.62	20050502	9999	9999	0	0	0	
GHCND:USC00412096	CRESSON 3 NW TX US	320	32.53139	-97.62	20050503	9999	9999	0	0	0	
GHCND:USC00412096	CRESSON 3 NW TX US	320	32.53139	-97.62	20050504	9999	9999	117	0	0	
GHCND:USC00412096	CRESSON 3 NW TX US	320	32.53139	-97.62	20050505	9999	9999	102	0	0	
GHCND:USC00412096	CRESSON 3 NW TX US	320	32.53139	-97.62	20050506	9999	9999	0	0	0	
GHCND:USC00412096	CRESSON 3 NW TX US	320	32.53139	-97.62	20050507	9999	9999	0	0	0	
GHCND:USC00412096	CRESSON 3 NW TX US	320	32.53139	-97.62	20050508	9999	9999	5	0	0	
GHCND:USC00412096	CRESSON 3 NW TX US	320	32.53139	-97.62	20050509	9999	9999	36	0	0	
GHCND:USC00412096	CRESSON 3 NW TX US	320	32.53139	-97.62	20050510	9999	9999	0	0	0	
GHCND:USC00412096	CRESSON 3 NW TX US	320	32.53139	-97.62	20050511	9999	9999	0	0	0	
GHCND:USC00412096	CRESSON 3 NW TX US	320	32.53139	-97.62	20050512	9999	9999	0	0	0	
GHCND:USC00412096	CRESSON 3 NW TX US	320	32.53139	-97.62	20050513	9999	9999	0	0	0	
GHCND:USC00412096	CRESSON 3 NW TX US	320	32.53139	-97.62	20050514	9999	9999	137	0	0	
GHCND:USC00412096	CRESSON 3 NW TX US	320	32.53139	-97.62	20050515	9999	9999	0	0	0	
GHCND:USC00412096	CRESSON 3 NW TX US	320	32.53139	-97.62	20050516	9999	9999	0	0	0	
GHCND:USC00412096	CRESSON 3 NW TX US	320	32.53139	-97.62	20050517	9999	9999	0	0	0	
GHCND:USC00412096	CRESSON 3 NW TX US	320	32.53139	-97.62	20050518	9999	9999	0	0	0	
GHCND:USC00412096	CRESSON 3 NW TX US	320	32.53139	-97.62	20050519	9999	9999	0	0	0	
GHCND:USC00412096	CRESSON 3 NW TX US	320	32.53139	-97.62	20050520	9999	9999	0	0	0	
GHCND:USC00412096	CRESSON 3 NW TX US	320	32.53139	-97.62	20050521	9999	9999	0	0	0	
GHCND:USC00412096	CRESSON 3 NW TX US	320	32.53139	-97.62	20050522	9999	9999	0	0	0	
GHCND:USC00412096	CRESSON 3 NW TX US	320	32.53139	-97.62	20050523	9999	9999	0	0	0	
GHCND:USC00412096	CRESSON 3 NW TX US	320	32.53139	-97.62	20050524	9999	9999	0	0	0	
GHCND:USC00412096	CRESSON 3 NW TX US	320	32.53139	-97.62	20050525	9999	9999	0	0	0	
GHCND:USC00412096	CRESSON 3 NW TX US	320	32.53139	-97.62	20050526	9999	9999	0	0	0	
GHCND:USC00412096	CRESSON 3 NW TX US	320	32.53139	-97.62	20050527	9999	9999	51	0	0	
GHCND:USC00412096	CRESSON 3 NW TX US	320	32.53139	-97.62	20050528	9999	9999	3	0	0	
GHCND:USC00412096	CRESSON 3 NW TX US	320	32.53139	-97.62	20050529	9999	9999	292	0	0	
GHCND:USC00412096	CRESSON 3 NW TX US	320	32.53139	-97.62	20050530	9999	9999	5	0	0	



STATION	STATION_NAME	ELEVATION	LATITUDE	LONGITUDE	DATE	DAPR	MDPR	PRCP	SNOW	SNWD
GHCND:USC00412096	CRESSON 3 NW TX US	320	32.53139	-97.62	20050531	9999	9999	0	0	0
GHCND:USC00412096	CRESSON 3 NW TX US	320	32.53139	-97.62	20050601	9999	9999	132	0	0
GHCND:USC00412096	CRESSON 3 NW TX US	320	32.53139	-97.62	20050602	9999	9999	0	0	0
GHCND:USC00412096	CRESSON 3 NW TX US	320	32.53139	-97.62	20050603	9999	9999	0	0	0
GHCND:USC00412096	CRESSON 3 NW TX US	320	32.53139	-97.62	20050604	9999	9999	30	0	0
GHCND:USC00412096	CRESSON 3 NW TX US	320	32.53139	-97.62	20050605	9999	9999	0	0	0
GHCND:USC00412096	CRESSON 3 NW TX US	320	32.53139	-97.62	20050606	9999	9999	0	0	0
GHCND:USC00412096	CRESSON 3 NW TX US	320	32.53139	-97.62	20050607	9999	9999	0	0	0
GHCND:USC00412096	CRESSON 3 NW TX US	320	32.53139	-97.62	20050608	9999	9999	0	0	0
GHCND:USC00412096	CRESSON 3 NW TX US	320	32.53139	-97.62	20050609	9999	9999	0	0	0
GHCND:USC00412096	CRESSON 3 NW TX US	320	32.53139	-97.62	20050610	9999	9999	0	0	0
GHCND:USC00412096	CRESSON 3 NW TX US	320	32.53139	-97.62	20050611	9999	9999	0	0	0
GHCND:USC00412096	CRESSON 3 NW TX US	320	32.53139	-97.62	20050612	9999	9999	0	0	0
GHCND:USC00412096	CRESSON 3 NW TX US	320	32.53139	-97.62	20050613	9999	9999	0	0	0
GHCND:USC00412096	CRESSON 3 NW TX US	320	32.53139	-97.62	20050614	9999	9999	191	0	0
GHCND:USC00412096	CRESSON 3 NW TX US	320	32.53139	-97.62	20050615	9999	9999	0	0	0
GHCND:USC00412096	CRESSON 3 NW TX US	320	32.53139	-97.62	20050616	9999	9999	0	0	0
GHCND:USC00412096	CRESSON 3 NW TX US	320	32.53139	-97.62	20050617	9999	9999	0	0	0
GHCND:USC00412096	CRESSON 3 NW TX US	320	32.53139	-97.62	20050618	9999	9999	0	0	0
GHCND:USC00412096	CRESSON 3 NW TX US	320	32.53139	-97.62	20050619	9999	9999	0	0	0
GHCND:USC00412096	CRESSON 3 NW TX US	320	32.53139	-97.62	20050620	9999	9999	0	0	0
GHCND:USC00412096	CRESSON 3 NW TX US	320	32.53139	-97.62	20050621	9999	9999	0	0	0
GHCND:USC00412096	CRESSON 3 NW TX US	320	32.53139	-97.62	20050622	9999	9999	0	0	0
GHCND:USC00412096	CRESSON 3 NW TX US	320	32.53139	-97.62	20050623	9999	9999	0	0	0
GHCND:USC00412096	CRESSON 3 NW TX US	320	32.53139	-97.62	20050624	9999	9999	0	0	0
GHCND:USC00412096	CRESSON 3 NW TX US	320	32.53139	-97.62	20050625	9999	9999	0	0	0
GHCND:USC00412096	CRESSON 3 NW TX US	320	32.53139	-97.62	20050626	9999	9999	0	0	0
GHCND:USC00412096	CRESSON 3 NW TX US	320	32.53139	-97.62	20050627	9999	9999	0	0	0
GHCND:USC00412096	CRESSON 3 NW TX US	320	32.53139	-97.62	20050628	9999	9999	0	0	0
GHCND:USC00412096	CRESSON 3 NW TX US	320	32.53139	-97.62	20050629	9999	9999	0	0	0
GHCND:USC00412096	CRESSON 3 NW TX US	320	32.53139	-97.62	20050630	9999	9999	0	0	0
GHCND:USC00412096	CRESSON 3 NW TX US	320	32.53139	-97.62	20050701	9999	9999	0	0	0
GHCND:USC00412096	CRESSON 3 NW TX US	320	32.53139	-97.62	20050702	9999	9999	310	0	0
GHCND:USC00412096	CRESSON 3 NW TX US	320	32.53139	-97.62	20050703	9999	9999	0	0	0
GHCND:USC00412096	CRESSON 3 NW TX US	320	32.53139	-97.62	20050704	9999	9999	0	0	0
GHCND:USC00412096	CRESSON 3 NW TX US	320	32.53139	-97.62	20050705	9999	9999	0	0	0
GHCND:USC00412096	CRESSON 3 NW TX US	320	32.53139	-97.62	20050706	9999	9999	224	0	0
GHCND:USC00412096	CRESSON 3 NW TX US	320	32.53139	-97.62	20050707	9999	9999	0	0	0
GHCND:USC00412096	CRESSON 3 NW TX US	320	32.53139	-97.62	20050708	9999	9999	0	0	0
GHCND:USC00412096	CRESSON 3 NW TX US	320	32.53139	-97.62	20050709	9999	9999	0	0	0
GHCND:USC00412096	CRESSON 3 NW TX US	320	32.53139	-97.62	20050710	9999	9999	0	0	0

STATION	STATION_NAME	ELEVATION	LATITUDE	LONGITUDE	DATE	DAPR	MDPR	PRCP	SNOW	SNWD
GHCND:USC00412096	CRESSON 3 NW TX US	320	32.53139	-97.62	20050711	9999	9999	0	0	0
GHCND:USC00412096	CRESSON 3 NW TX US	320	32.53139	-97.62	20050712	9999	9999	0	0	0
GHCND:USC00412096	CRESSON 3 NW TX US	320	32.53139	-97.62	20050713	9999	9999	284	0	0
GHCND:USC00412096	CRESSON 3 NW TX US	320	32.53139	-97.62	20050714	9999	9999	3	0	0
GHCND:USC00412096	CRESSON 3 NW TX US	320	32.53139	-97.62	20050715	9999	9999	0	0	0
GHCND:USC00412096	CRESSON 3 NW TX US	320	32.53139	-97.62	20050716	9999	9999	74	0	0
GHCND:USC00412096	CRESSON 3 NW TX US	320	32.53139	-97.62	20050717	9999	9999	8	0	0
GHCND:USC00412096	CRESSON 3 NW TX US	320	32.53139	-97.62	20050718	9999	9999	5	0	0
GHCND:USC00412096	CRESSON 3 NW TX US	320	32.53139	-97.62	20050719	9999	9999	0	0	0
GHCND:USC00412096	CRESSON 3 NW TX US	320	32.53139	-97.62	20050720	9999	9999	0	0	0
GHCND:USC00412096	CRESSON 3 NW TX US	320	32.53139	-97.62	20050721	9999	9999	0	0	0
GHCND:USC00412096	CRESSON 3 NW TX US	320	32.53139	-97.62	20050722	9999	9999	0	0	0
GHCND:USC00412096	CRESSON 3 NW TX US	320	32.53139	-97.62	20050723	9999	9999	0	0	0
GHCND:USC00412096	CRESSON 3 NW TX US	320	32.53139	-97.62	20050724	9999	9999	0	0	0
GHCND:USC00412096	CRESSON 3 NW TX US	320	32.53139	-97.62	20050725	9999	9999	0	0	0
GHCND:USC00412096	CRESSON 3 NW TX US	320	32.53139	-97.62	20050726	9999	9999	0	0	0
GHCND:USC00412096	CRESSON 3 NW TX US	320	32.53139	-97.62	20050727	9999	9999	0	0	0
GHCND:USC00412096	CRESSON 3 NW TX US	320	32.53139	-97.62	20050728	9999	9999	229	0	0
GHCND:USC00412096	CRESSON 3 NW TX US	320	32.53139	-97.62	20050729	9999	9999	0	0	0
GHCND:USC00412096	CRESSON 3 NW TX US	320	32.53139	-97.62	20050730	9999	9999	0	0	0
GHCND:USC00412096	CRESSON 3 NW TX US	320	32.53139	-97.62	20050731	9999	9999	0	0	0
GHCND:USC00412096	CRESSON 3 NW TX US	320	32.53139	-97.62	20050801	9999	9999	0	0	0
GHCND:USC00412096	CRESSON 3 NW TX US	320	32.53139	-97.62	20050802	9999	9999	0	0	0
GHCND:USC00412096	CRESSON 3 NW TX US	320	32.53139	-97.62	20050803	9999	9999	0	0	0
GHCND:USC00412096	CRESSON 3 NW TX US	320	32.53139	-97.62	20050804	9999	9999	0	0	0
GHCND:USC00412096	CRESSON 3 NW TX US	320	32.53139	-97.62	20050805	9999	9999	38	0	0
GHCND:USC00412096	CRESSON 3 NW TX US	320	32.53139	-97.62	20050806	9999	9999	0	0	0
GHCND:USC00412096	CRESSON 3 NW TX US	320	32.53139	-97.62	20050807	9999	9999	0	0	0
GHCND:USC00412096	CRESSON 3 NW TX US	320	32.53139	-97.62	20050808	9999	9999	0	0	0
GHCND:USC00412096	CRESSON 3 NW TX US	320	32.53139	-97.62	20050809	9999	9999	10	0	0
GHCND:USC00412096	CRESSON 3 NW TX US	320	32.53139	-97.62	20050810	9999	9999	0	0	0
GHCND:USC00412096	CRESSON 3 NW TX US	320	32.53139	-97.62	20050811	9999	9999	0	0	0
GHCND:USC00412096	CRESSON 3 NW TX US	320	32.53139	-97.62	20050812	9999	9999	5	0	0
GHCND:USC00412096	CRESSON 3 NW TX US	320	32.53139	-97.62	20050813	9999	9999	0	0	0
GHCND:USC00412096	CRESSON 3 NW TX US	320	32.53139	-97.62	20050814	9999	9999	0	0	0
GHCND:USC00412096	CRESSON 3 NW TX US	320	32.53139	-97.62	20050815	9999	9999	8	0	0
GHCND:USC00412096	CRESSON 3 NW TX US	320	32.53139	-97.62	20050816	9999	9999	198	0	0
GHCND:USC00412096	CRESSON 3 NW TX US	320	32.53139	-97.62	20050817	9999	9999	0	0	0
GHCND:USC00412096	CRESSON 3 NW TX US	320	32.53139	-97.62	20050818	9999	9999	0	0	0
GHCND:USC00412096	CRESSON 3 NW TX US	320	32.53139	-97.62	20050819	9999	9999	0	0	0
GHCND:USC00412096	CRESSON 3 NW TX US	320	32.53139	-97.62	20050820	9999	9999	0	0	0

STATION	STATION_NAME	ELEVATION	LATITUDE	LONGITUDE	DATE	DAPR	MDPR	PRCP	SNOW	SNWD
GHCND:USC00412096	CRESSON 3 NW TX US	320	32.53139	-97.62	20050821	9999	9999	0	0	0
GHCND:USC00412096	CRESSON 3 NW TX US	320	32.53139	-97.62	20050822	9999	9999	0	0	0
GHCND:USC00412096	CRESSON 3 NW TX US	320	32.53139	-97.62	20050823	9999	9999	0	0	0
GHCND:USC00412096	CRESSON 3 NW TX US	320	32.53139	-97.62	20050824	9999	9999	0	0	0
GHCND:USC00412096	CRESSON 3 NW TX US	320	32.53139	-97.62	20050825	9999	9999	0	0	0
GHCND:USC00412096	CRESSON 3 NW TX US	320	32.53139	-97.62	20050826	9999	9999	0	0	0
GHCND:USC00412096	CRESSON 3 NW TX US	320	32.53139	-97.62	20050827	9999	9999	0	0	0
GHCND:USC00412096	CRESSON 3 NW TX US	320	32.53139	-97.62	20050828	9999	9999	25	0	0
GHCND:USC00412096	CRESSON 3 NW TX US	320	32.53139	-97.62	20050829	9999	9999	0	0	0
GHCND:USC00412096	CRESSON 3 NW TX US	320	32.53139	-97.62	20050830	9999	9999	0	0	0
GHCND:USC00412096	CRESSON 3 NW TX US	320	32.53139	-97.62	20050831	9999	9999	0	0	0
GHCND:USC00412096	CRESSON 3 NW TX US	320	32.53139	-97.62	20050901	9999	9999	0	0	0
GHCND:USC00412096	CRESSON 3 NW TX US	320	32.53139	-97.62	20050902	9999	9999	0	0	0
GHCND:USC00412096	CRESSON 3 NW TX US	320	32.53139	-97.62	20050903	9999	9999	0	0	0
GHCND:USC00412096	CRESSON 3 NW TX US	320	32.53139	-97.62	20050904	9999	9999	0	0	0
GHCND:USC00412096	CRESSON 3 NW TX US	320	32.53139	-97.62	20050905	9999	9999	13	0	0
GHCND:USC00412096	CRESSON 3 NW TX US	320	32.53139	-97.62	20050906	9999	9999	0	0	0
GHCND:USC00412096	CRESSON 3 NW TX US	320	32.53139	-97.62	20050907	9999	9999	0	0	0
GHCND:USC00412096	CRESSON 3 NW TX US	320	32.53139	-97.62	20050908	9999	9999	0	0	0
GHCND:USC00412096	CRESSON 3 NW TX US	320	32.53139	-97.62	20050909	9999	9999	0	0	0
GHCND:USC00412096	CRESSON 3 NW TX US	320	32.53139	-97.62	20050910	9999	9999	0	0	0
GHCND:USC00412096	CRESSON 3 NW TX US	320	32.53139	-97.62	20050911	9999	9999	0	0	0
GHCND:USC00412096	CRESSON 3 NW TX US	320	32.53139	-97.62	20050912	9999	9999	0	0	0
GHCND:USC00412096	CRESSON 3 NW TX US	320	32.53139	-97.62	20050913	9999	9999	0	0	0
GHCND:USC00412096	CRESSON 3 NW TX US	320	32.53139	-97.62	20050914	9999	9999	0	0	0
GHCND:USC00412096	CRESSON 3 NW TX US	320	32.53139	-97.62	20050915	9999	9999	0	0	0
GHCND:USC00412096	CRESSON 3 NW TX US	320	32.53139	-97.62	20050916	9999	9999	117	0	0
GHCND:USC00412096	CRESSON 3 NW TX US	320	32.53139	-97.62	20050917	9999	9999	0	0	0
GHCND:USC00412096	CRESSON 3 NW TX US	320	32.53139	-97.62	20050918	9999	9999	0	0	0
GHCND:USC00412096	CRESSON 3 NW TX US	320	32.53139	-97.62	20050919	9999	9999	0	0	0
GHCND:USC00412096	CRESSON 3 NW TX US	320	32.53139	-97.62	20050920	9999	9999	0	0	0
GHCND:USC00412096	CRESSON 3 NW TX US	320	32.53139	-97.62	20050921	9999	9999	0	0	0
GHCND:USC00412096	CRESSON 3 NW TX US	320	32.53139	-97.62	20050922	9999	9999	0	0	0
GHCND:USC00412096	CRESSON 3 NW TX US	320	32.53139	-97.62	20050923	9999	9999	0	0	0
GHCND:USC00412096	CRESSON 3 NW TX US	320	32.53139	-97.62	20050924	9999	9999	0	0	0
GHCND:USC00412096	CRESSON 3 NW TX US	320	32.53139	-97.62	20050925	9999	9999	0	0	0
GHCND:USC00412096	CRESSON 3 NW TX US	320	32.53139	-97.62	20050926	9999	9999	0	0	0
GHCND:USC00412096	CRESSON 3 NW TX US	320	32.53139	-97.62	20050927	9999	9999	0	0	0
GHCND:USC00412096	CRESSON 3 NW TX US	320	32.53139	-97.62	20050928	9999	9999	0	0	0
GHCND:USC00412096	CRESSON 3 NW TX US	320	32.53139	-97.62	20050929	9999	9999	0	0	0
GHCND:USC00412096	CRESSON 3 NW TX US	320	32.53139	-97.62	20050930	9999	9999	0	0	0









STATION	STATION_NAME	ELEVATION	LATITUDE	LONGITUDE	DATE	DAPR	MDPR	PRCP	SNOW	SNWD	
GHCND:USC00412096	CRESSON 3 NW TX US	345.9	32.5561	-97.6697	20060314	9999	9999	0	0	0	
GHCND:USC00412096	CRESSON 3 NW TX US	345.9	32.5561	-97.6697	20060315	9999	9999	0	0	0	
GHCND:USC00412096	CRESSON 3 NW TX US	345.9	32.5561	-97.6697	20060316	9999	9999	0	0	0	
GHCND:USC00412096	CRESSON 3 NW TX US	345.9	32.5561	-97.6697	20060317	9999	9999	0	0	0	
GHCND:USC00412096	CRESSON 3 NW TX US	345.9	32.5561	-97.6697	20060318	9999	9999	145	0	0	
GHCND:USC00412096	CRESSON 3 NW TX US	345.9	32.5561	-97.6697	20060319	9999	9999	1102	0	0	
GHCND:USC00412096	CRESSON 3 NW TX US	345.9	32.5561	-97.6697	20060320	9999	9999	424	0	0	
GHCND:USC00412096	CRESSON 3 NW TX US	345.9	32.5561	-97.6697	20060321	9999	9999	0	0	0	
GHCND:USC00412096	CRESSON 3 NW TX US	345.9	32.5561	-97.6697	20060322	9999	9999	0	0	0	
GHCND:USC00412096	CRESSON 3 NW TX US	345.9	32.5561	-97.6697	20060323	9999	9999	8	0	0	
GHCND:USC00412096	CRESSON 3 NW TX US	345.9	32.5561	-97.6697	20060324	9999	9999	0	0	0	
GHCND:USC00412096	CRESSON 3 NW TX US	345.9	32.5561	-97.6697	20060325	9999	9999	0	0	0	
GHCND:USC00412096	CRESSON 3 NW TX US	345.9	32.5561	-97.6697	20060326	9999	9999	0	0	0	
GHCND:USC00412096	CRESSON 3 NW TX US	345.9	32.5561	-97.6697	20060327	9999	9999	0	0	0	
GHCND:USC00412096	CRESSON 3 NW TX US	345.9	32.5561	-97.6697	20060328	9999	9999	0	0	0	
GHCND:USC00412096	CRESSON 3 NW TX US	345.9	32.5561	-97.6697	20060329	9999	9999	15	0	0	
GHCND:USC00412096	CRESSON 3 NW TX US	345.9	32.5561	-97.6697	20060330	9999	9999	8	0	0	
GHCND:USC00412096	CRESSON 3 NW TX US	345.9	32.5561	-97.6697	20060331	9999	9999	0	0	0	
GHCND:USC00412096	CRESSON 3 NW TX US	345.9	32.5561	-97.6697	20060401	9999	9999	0	0	0	
GHCND:USC00412096	CRESSON 3 NW TX US	345.9	32.5561	-97.6697	20060402	9999	9999	0	0	0	
GHCND:USC00412096	CRESSON 3 NW TX US	345.9	32.5561	-97.6697	20060403	9999	9999	0	0	0	
GHCND:USC00412096	CRESSON 3 NW TX US	345.9	32.5561	-97.6697	20060404	9999	9999	0	0	0	
GHCND:USC00412096	CRESSON 3 NW TX US	345.9	32.5561	-97.6697	20060405	9999	9999	0	0	0	
GHCND:USC00412096	CRESSON 3 NW TX US	345.9	32.5561	-97.6697	20060406	9999	9999	0	0	0	
GHCND:USC00412096	CRESSON 3 NW TX US	345.9	32.5561	-97.6697	20060407	9999	9999	56	9999	0	
GHCND:USC00412096	CRESSON 3 NW TX US	345.9	32.5561	-97.6697	20060408	9999	9999	0	0	0	
GHCND:USC00412096	CRESSON 3 NW TX US	345.9	32.5561	-97.6697	20060409	9999	9999	0	0	0	
GHCND:USC00412096	CRESSON 3 NW TX US	345.9	32.5561	-97.6697	20060410	9999	9999	0	0	0	
GHCND:USC00412096	CRESSON 3 NW TX US	345.9	32.5561	-97.6697	20060411	9999	9999	0	0	0	
GHCND:USC00412096	CRESSON 3 NW TX US	345.9	32.5561	-97.6697	20060412	9999	9999	0	0	0	
GHCND:USC00412096	CRESSON 3 NW TX US	345.9	32.5561	-97.6697	20060413	9999	9999	0	0	0	
GHCND:USC00412096	CRESSON 3 NW TX US	345.9	32.5561	-97.6697	20060414	9999	9999	0	0	0	
GHCND:USC00412096	CRESSON 3 NW TX US	345.9	32.5561	-97.6697	20060415	9999	9999	0	0	0	
GHCND:USC00412096	CRESSON 3 NW TX US	345.9	32.5561	-97.6697	20060416	9999	9999	0	0	0	
GHCND:USC00412096	CRESSON 3 NW TX US	345.9	32.5561	-97.6697	20060417	9999	9999	0	0	0	
GHCND:USC00412096	CRESSON 3 NW TX US	345.9	32.5561	-97.6697	20060418	9999	9999	0	0	0	
GHCND:USC00412096	CRESSON 3 NW TX US	345.9	32.5561	-97.6697	20060419	9999	9999	0	0	0	
GHCND:USC00412096	CRESSON 3 NW TX US	345.9	32.5561	-97.6697	20060420	9999	9999	170	0	0	
GHCND:USC00412096	CRESSON 3 NW TX US	345.9	32.5561	-97.6697	20060421	9999	9999	61	0	0	
GHCND:USC00412096	CRESSON 3 NW TX US	345.9	32.5561	-97.6697	20060422	9999	9999	0	0	0	
GHCND:USC00412096	CRESSON 3 NW TX US	345.9	32.5561	-97.6697	20060423	9999	9999	0	0	0	



STATION	STATION_NAME	ELEVATION	LATITUDE	LONGITUDE	DATE	DAPR	MDPR	PRCP	SNOW	SNWD	
GHCND:USC00412096	CRESSON 3 NW TX US	345.9	32.5561	-97.6697	20060424	9999	9999	0	0	0	
GHCND:USC00412096	CRESSON 3 NW TX US	345.9	32.5561	-97.6697	20060425	9999	9999	0	0	0	
GHCND:USC00412096	CRESSON 3 NW TX US	345.9	32.5561	-97.6697	20060426	9999	9999	0	0	0	
GHCND:USC00412096	CRESSON 3 NW TX US	345.9	32.5561	-97.6697	20060427	9999	9999	0	0	0	
GHCND:USC00412096	CRESSON 3 NW TX US	345.9	32.5561	-97.6697	20060428	9999	9999	0	0	0	
GHCND:USC00412096	CRESSON 3 NW TX US	345.9	32.5561	-97.6697	20060429	9999	9999	262	0	0	
GHCND:USC00412096	CRESSON 3 NW TX US	345.9	32.5561	-97.6697	20060430	9999	9999	10	0	0	
GHCND:USC00412096	CRESSON 3 NW TX US	345.9	32.5561	-97.6697	20060501	9999	9999	0	0	0	
GHCND:USC00412096	CRESSON 3 NW TX US	345.9	32.5561	-97.6697	20060502	9999	9999	0	0	0	
GHCND:USC00412096	CRESSON 3 NW TX US	345.9	32.5561	-97.6697	20060503	9999	9999	140	0	0	
GHCND:USC00412096	CRESSON 3 NW TX US	345.9	32.5561	-97.6697	20060504	9999	9999	147	0	0	
GHCND:USC00412096	CRESSON 3 NW TX US	345.9	32.5561	-97.6697	20060505	9999	9999	53	0	0	
GHCND:USC00412096	CRESSON 3 NW TX US	345.9	32.5561	-97.6697	20060506	9999	9999	178	0	0	
GHCND:USC00412096	CRESSON 3 NW TX US	345.9	32.5561	-97.6697	20060507	9999	9999	0	0	0	
GHCND:USC00412096	CRESSON 3 NW TX US	345.9	32.5561	-97.6697	20060508	9999	9999	0	0	0	
GHCND:USC00412096	CRESSON 3 NW TX US	345.9	32.5561	-97.6697	20060509	9999	9999	0	0	0	
GHCND:USC00412096	CRESSON 3 NW TX US	345.9	32.5561	-97.6697	20060510	9999	9999	0	0	0	
GHCND:USC00412096	CRESSON 3 NW TX US	345.9	32.5561	-97.6697	20060511	9999	9999	0	0	0	
GHCND:USC00412096	CRESSON 3 NW TX US	345.9	32.5561	-97.6697	20060512	9999	9999	0	0	0	
GHCND:USC00412096	CRESSON 3 NW TX US	345.9	32.5561	-97.6697	20060513	9999	9999	0	0	0	
GHCND:USC00412096	CRESSON 3 NW TX US	345.9	32.5561	-97.6697	20060514	9999	9999	0	0	0	
GHCND:USC00412096	CRESSON 3 NW TX US	345.9	32.5561	-97.6697	20060515	9999	9999	0	0	0	
GHCND:USC00412096	CRESSON 3 NW TX US	345.9	32.5561	-97.6697	20060516	9999	9999	0	0	0	
GHCND:USC00412096	CRESSON 3 NW TX US	345.9	32.5561	-97.6697	20060517	9999	9999	0	0	0	
GHCND:USC00412096	CRESSON 3 NW TX US	345.9	32.5561	-97.6697	20060518	9999	9999	0	0	0	
GHCND:USC00412096	CRESSON 3 NW TX US	345.9	32.5561	-97.6697	20060519	9999	9999	0	0	0	
GHCND:USC00412096	CRESSON 3 NW TX US	345.9	32.5561	-97.6697	20060520	9999	9999	0	0	0	
GHCND:USC00412096	CRESSON 3 NW TX US	345.9	32.5561	-97.6697	20060521	9999	9999	0	0	0	
GHCND:USC00412096	CRESSON 3 NW TX US	345.9	32.5561	-97.6697	20060522	9999	9999	0	0	0	
GHCND:USC00412096	CRESSON 3 NW TX US	345.9	32.5561	-97.6697	20060523	9999	9999	0	0	0	
GHCND:USC00412096	CRESSON 3 NW TX US	345.9	32.5561	-97.6697	20060524	9999	9999	0	0	0	
GHCND:USC00412096	CRESSON 3 NW TX US	345.9	32.5561	-97.6697	20060525	9999	9999	0	0	0	
GHCND:USC00412096	CRESSON 3 NW TX US	345.9	32.5561	-97.6697	20060526	9999	9999	0	0	0	
GHCND:USC00412096	CRESSON 3 NW TX US	345.9	32.5561	-97.6697	20060527	9999	9999	0	0	0	
GHCND:USC00412096	CRESSON 3 NW TX US	345.9	32.5561	-97.6697	20060528	9999	9999	0	0	0	
GHCND:USC00412096	CRESSON 3 NW TX US	345.9	32.5561	-97.6697	20060529	9999	9999	0	0	0	
GHCND:USC00412096	CRESSON 3 NW TX US	345.9	32.5561	-97.6697	20060530	9999	9999	0	0	0	
GHCND:USC00412096	CRESSON 3 NW TX US	345.9	32.5561	-97.6697	20060531	9999	9999	0	0	0	
GHCND:USC00412096	CRESSON 3 NW TX US	345.9	32.5561	-97.6697	20060601	9999	9999	0	0	0	
GHCND:USC00412096	CRESSON 3 NW TX US	345.9	32.5561	-97.6697	20060602	9999	9999	3	0	0	
GHCND:USC00412096	CRESSON 3 NW TX US	345.9	32.5561	-97.6697	20060603	9999	9999	0	0	0	





STATION	STATION_NAME	ELEVATION	LATITUDE	LONGITUDE	DATE	DAPR	MDPR	PRCP	SNOW	SNWD	
GHCND:USC00412096	CRESSON 3 NW TX US	345.9	32.5561	-97.6697	20060825	9999	9999	0	0	0	
GHCND:USC00412096	CRESSON 3 NW TX US	345.9	32.5561	-97.6697	20060826	9999	9999	0	0	0	
GHCND:USC00412096	CRESSON 3 NW TX US	345.9	32.5561	-97.6697	20060827	9999	9999	0	0	0	
GHCND:USC00412096	CRESSON 3 NW TX US	345.9	32.5561	-97.6697	20060828	9999	9999	160	0	0	
GHCND:USC00412096	CRESSON 3 NW TX US	345.9	32.5561	-97.6697	20060829	9999	9999	102	0	0	
GHCND:USC00412096	CRESSON 3 NW TX US	345.9	32.5561	-97.6697	20060830	9999	9999	0	0	0	
GHCND:USC00412096	CRESSON 3 NW TX US	345.9	32.5561	-97.6697	20060831	9999	9999	0	0	0	
GHCND:USC00412096	CRESSON 3 NW TX US	345.9	32.5561	-97.6697	20060901	9999	9999	0	0	0	
GHCND:USC00412096	CRESSON 3 NW TX US	345.9	32.5561	-97.6697	20060902	9999	9999	132	0	0	
GHCND:USC00412096	CRESSON 3 NW TX US	345.9	32.5561	-97.6697	20060903	9999	9999	0	0	0	
GHCND:USC00412096	CRESSON 3 NW TX US	345.9	32.5561	-97.6697	20060904	9999	9999	429	0	0	
GHCND:USC00412096	CRESSON 3 NW TX US	345.9	32.5561	-97.6697	20060905	9999	9999	152	0	0	
GHCND:USC00412096	CRESSON 3 NW TX US	345.9	32.5561	-97.6697	20060906	9999	9999	0	0	0	
GHCND:USC00412096	CRESSON 3 NW TX US	345.9	32.5561	-97.6697	20060907	9999	9999	0	0	0	
GHCND:USC00412096	CRESSON 3 NW TX US	345.9	32.5561	-97.6697	20060908	9999	9999	0	0	0	
GHCND:USC00412096	CRESSON 3 NW TX US	345.9	32.5561	-97.6697	20060909	9999	9999	8	0	0	
GHCND:USC00412096	CRESSON 3 NW TX US	345.9	32.5561	-97.6697	20060910	9999	9999	0	0	0	
GHCND:USC00412096	CRESSON 3 NW TX US	345.9	32.5561	-97.6697	20060911	9999	9999	0	0	0	
GHCND:USC00412096	CRESSON 3 NW TX US	345.9	32.5561	-97.6697	20060912	9999	9999	8	0	0	
GHCND:USC00412096	CRESSON 3 NW TX US	345.9	32.5561	-97.6697	20060913	9999	9999	0	0	0	
GHCND:USC00412096	CRESSON 3 NW TX US	345.9	32.5561	-97.6697	20060914	9999	9999	0	0	0	
GHCND:USC00412096	CRESSON 3 NW TX US	345.9	32.5561	-97.6697	20060915	9999	9999	0	0	0	
GHCND:USC00412096	CRESSON 3 NW TX US	345.9	32.5561	-97.6697	20060916	9999	9999	0	0	0	
GHCND:USC00412096	CRESSON 3 NW TX US	345.9	32.5561	-97.6697	20060917	9999	9999	33	0	0	
GHCND:USC00412096	CRESSON 3 NW TX US	345.9	32.5561	-97.6697	20060918	9999	9999	86	0	0	
GHCND:USC00412096	CRESSON 3 NW TX US	345.9	32.5561	-97.6697	20060919	9999	9999	0	0	0	
GHCND:USC00412096	CRESSON 3 NW TX US	345.9	32.5561	-97.6697	20060920	9999	9999	0	0	0	
GHCND:USC00412096	CRESSON 3 NW TX US	345.9	32.5561	-97.6697	20060921	9999	9999	0	0	0	
GHCND:USC00412096	CRESSON 3 NW TX US	345.9	32.5561	-97.6697	20060922	9999	9999	8	0	0	
GHCND:USC00412096	CRESSON 3 NW TX US	345.9	32.5561	-97.6697	20060923	9999	9999	0	0	0	
GHCND:USC00412096	CRESSON 3 NW TX US	345.9	32.5561	-97.6697	20060924	9999	9999	28	0	0	
GHCND:USC00412096	CRESSON 3 NW TX US	345.9	32.5561	-97.6697	20060925	9999	9999	0	0	0	
GHCND:USC00412096	CRESSON 3 NW TX US	345.9	32.5561	-97.6697	20060926	9999	9999	0	0	0	
GHCND:USC00412096	CRESSON 3 NW TX US	345.9	32.5561	-97.6697	20060927	9999	9999	0	0	0	
GHCND:USC00412096	CRESSON 3 NW TX US	345.9	32.5561	-97.6697	20060928	9999	9999	0	0	0	
GHCND:USC00412096	CRESSON 3 NW TX US	345.9	32.5561	-97.6697	20060929	9999	9999	0	0	0	
GHCND:USC00412096	CRESSON 3 NW TX US	345.9	32.5561	-97.6697	20060930	9999	9999	0	0	0	
GHCND:USC00412096	CRESSON 3 NW TX US	345.9	32.5561	-97.6697	20061001	9999	9999	0	0	0	
GHCND:USC00412096	CRESSON 3 NW TX US	345.9	32.5561	-97.6697	20061002	9999	9999	0	0	0	
GHCND:USC00412096	CRESSON 3 NW TX US	345.9	32.5561	-97.6697	20061003	9999	9999	0	0	0	
GHCND:USC00412096	CRESSON 3 NW TX US	345.9	32.5561	-97.6697	20061004	9999	9999	0	0	0	

STATION	STATION_NAME	ELEVATION	LATITUDE	LONGITUDE	DATE	DAPR	MDPR	PRCP	SNOW	SNWD	
GHCND:USC00412096	CRESSON 3 NW TX US	345.9	32.5561	-97.6697	20061005	9999	9999	0	0	0	
GHCND:USC00412096	CRESSON 3 NW TX US	345.9	32.5561	-97.6697	20061006	9999	9999	0	0	0	
GHCND:USC00412096	CRESSON 3 NW TX US	345.9	32.5561	-97.6697	20061007	9999	9999	0	0	0	
GHCND:USC00412096	CRESSON 3 NW TX US	345.9	32.5561	-97.6697	20061008	9999	9999	0	0	0	
GHCND:USC00412096	CRESSON 3 NW TX US	345.9	32.5561	-97.6697	20061009	9999	9999	0	0	0	
GHCND:USC00412096	CRESSON 3 NW TX US	345.9	32.5561	-97.6697	20061010	9999	9999	366	0	0	
GHCND:USC00412096	CRESSON 3 NW TX US	345.9	32.5561	-97.6697	20061011	9999	9999	5	0	0	
GHCND:USC00412096	CRESSON 3 NW TX US	345.9	32.5561	-97.6697	20061012	9999	9999	0	0	0	
GHCND:USC00412096	CRESSON 3 NW TX US	345.9	32.5561	-97.6697	20061013	9999	9999	0	0	0	
GHCND:USC00412096	CRESSON 3 NW TX US	345.9	32.5561	-97.6697	20061014	9999	9999	0	0	0	
GHCND:USC00412096	CRESSON 3 NW TX US	345.9	32.5561	-97.6697	20061015	9999	9999	64	0	0	
GHCND:USC00412096	CRESSON 3 NW TX US	345.9	32.5561	-97.6697	20061016	9999	9999	305	0	0	
GHCND:USC00412096	CRESSON 3 NW TX US	345.9	32.5561	-97.6697	20061017	9999	9999	8	0	0	
GHCND:USC00412096	CRESSON 3 NW TX US	345.9	32.5561	-97.6697	20061018	9999	9999	0	0	0	
GHCND:USC00412096	CRESSON 3 NW TX US	345.9	32.5561	-97.6697	20061019	9999	9999	0	0	0	
GHCND:USC00412096	CRESSON 3 NW TX US	345.9	32.5561	-97.6697	20061020	9999	9999	0	0	0	
GHCND:USC00412096	CRESSON 3 NW TX US	345.9	32.5561	-97.6697	20061021	9999	9999	0	0	0	
GHCND:USC00412096	CRESSON 3 NW TX US	345.9	32.5561	-97.6697	20061022	9999	9999	0	0	0	
GHCND:USC00412096	CRESSON 3 NW TX US	345.9	32.5561	-97.6697	20061023	9999	9999	0	0	0	
GHCND:USC00412096	CRESSON 3 NW TX US	345.9	32.5561	-97.6697	20061024	9999	9999	0	0	0	
GHCND:USC00412096	CRESSON 3 NW TX US	345.9	32.5561	-97.6697	20061025	9999	9999	30	0	0	
GHCND:USC00412096	CRESSON 3 NW TX US	345.9	32.5561	-97.6697	20061026	9999	9999	10	0	0	
GHCND:USC00412096	CRESSON 3 NW TX US	345.9	32.5561	-97.6697	20061027	9999	9999	0	0	0	
GHCND:USC00412096	CRESSON 3 NW TX US	345.9	32.5561	-97.6697	20061028	9999	9999	0	0	0	
GHCND:USC00412096	CRESSON 3 NW TX US	345.9	32.5561	-97.6697	20061029	9999	9999	0	0	0	
GHCND:USC00412096	CRESSON 3 NW TX US	345.9	32.5561	-97.6697	20061030	9999	9999	0	0	0	
GHCND:USC00412096	CRESSON 3 NW TX US	345.9	32.5561	-97.6697	20061031	9999	9999	0	0	0	
GHCND:USC00412096	CRESSON 3 NW TX US	345.9	32.5561	-97.6697	20061101	9999	9999	0	0	0	
GHCND:USC00412096	CRESSON 3 NW TX US	345.9	32.5561	-97.6697	20061102	9999	9999	0	0	0	
GHCND:USC00412096	CRESSON 3 NW TX US	345.9	32.5561	-97.6697	20061103	9999	9999	0	0	0	
GHCND:USC00412096	CRESSON 3 NW TX US	345.9	32.5561	-97.6697	20061104	9999	9999	0	0	0	
GHCND:USC00412096	CRESSON 3 NW TX US	345.9	32.5561	-97.6697	20061105	9999	9999	5	0	0	
GHCND:USC00412096	CRESSON 3 NW TX US	345.9	32.5561	-97.6697	20061106	9999	9999	1527	0	0	
GHCND:USC00412096	CRESSON 3 NW TX US	345.9	32.5561	-97.6697	20061107	9999	9999	0	0	0	
GHCND:USC00412096	CRESSON 3 NW TX US	345.9	32.5561	-97.6697	20061108	9999	9999	0	0	0	
GHCND:USC00412096	CRESSON 3 NW TX US	345.9	32.5561	-97.6697	20061109	9999	9999	0	0	0	
GHCND:USC00412096	CRESSON 3 NW TX US	345.9	32.5561	-97.6697	20061110	9999	9999	0	0	0	
GHCND:USC00412096	CRESSON 3 NW TX US	345.9	32.5561	-97.6697	20061111	9999	9999	0	0	0	
GHCND:USC00412096	CRESSON 3 NW TX US	345.9	32.5561	-97.6697	20061112	9999	9999	0	0	0	
GHCND:USC00412096	CRESSON 3 NW TX US	345.9	32.5561	-97.6697	20061113	9999	9999	0	0	0	
GHCND:USC00412096	CRESSON 3 NW TX US	345.9	32.5561	-97.6697	20061114	9999	9999	0	0	0	



STATION	STATION_NAME	ELEVATION	LATITUDE	LONGITUDE	DATE	DAPR	MDPR	PRCP	SNOW	SNWD
GHCND:USC00412096	CRESSON 3 NW TX US	345.9	32.5561	-97.6697	20061226	9999	9999	0	0	0
GHCND:USC00412096	CRESSON 3 NW TX US	345.9	32.5561	-97.6697	20061227	9999	9999	0	0	0
GHCND:USC00412096	CRESSON 3 NW TX US	345.9	32.5561	-97.6697	20061228	9999	9999	0	0	0
GHCND:USC00412096	CRESSON 3 NW TX US	345.9	32.5561	-97.6697	20061229	9999	9999	20	0	0
GHCND:USC00412096	CRESSON 3 NW TX US	345.9	32.5561	-97.6697	20061230	9999	9999	292	0	0
GHCND:USC00412096	CRESSON 3 NW TX US	345.9	32.5561	-97.6697	20061231	9999	9999	0	0	0
GHCND:USC00412096	CRESSON 3 NW TX US	345.9	32.5561	-97.6697	20070101	9999	9999	0	0	0
GHCND:USC00412096	CRESSON 3 NW TX US	345.9	32.5561	-97.6697	20070102	9999	9999	0	0	0
GHCND:USC00412096	CRESSON 3 NW TX US	345.9	32.5561	-97.6697	20070103	9999	9999	0	0	0
GHCND:USC00412096	CRESSON 3 NW TX US	345.9	32.5561	-97.6697	20070104	9999	9999	282	0	0
GHCND:USC00412096	CRESSON 3 NW TX US	345.9	32.5561	-97.6697	20070105	9999	9999	5	0	0
GHCND:USC00412096	CRESSON 3 NW TX US	345.9	32.5561	-97.6697	20070106	9999	9999	0	0	0
GHCND:USC00412096	CRESSON 3 NW TX US	345.9	32.5561	-97.6697	20070107	9999	9999	0	0	0
GHCND:USC00412096	CRESSON 3 NW TX US	345.9	32.5561	-97.6697	20070108	9999	9999	0	0	0
GHCND:USC00412096	CRESSON 3 NW TX US	345.9	32.5561	-97.6697	20070109	9999	9999	0	0	0
GHCND:USC00412096	CRESSON 3 NW TX US	345.9	32.5561	-97.6697	20070110	9999	9999	0	0	0
GHCND:USC00412096	CRESSON 3 NW TX US	345.9	32.5561	-97.6697	20070111	9999	9999	0	0	0
GHCND:USC00412096	CRESSON 3 NW TX US	345.9	32.5561	-97.6697	20070112	9999	9999	0	0	0
GHCND:USC00412096	CRESSON 3 NW TX US	345.9	32.5561	-97.6697	20070113	9999	9999	246	0	0
GHCND:USC00412096	CRESSON 3 NW TX US	345.9	32.5561	-97.6697	20070114	9999	9999	0	0	0
GHCND:USC00412096	CRESSON 3 NW TX US	345.9	32.5561	-97.6697	20070115	9999	9999	48	0	0
GHCND:USC00412096	CRESSON 3 NW TX US	345.9	32.5561	-97.6697	20070116	9999	9999	0	0	0
GHCND:USC00412096	CRESSON 3 NW TX US	345.9	32.5561	-97.6697	20070117	9999	9999	0	0	0
GHCND:USC00412096	CRESSON 3 NW TX US	345.9	32.5561	-97.6697	20070118	9999	9999	56	0	0
GHCND:USC00412096	CRESSON 3 NW TX US	345.9	32.5561	-97.6697	20070119	9999	9999	0	0	0
GHCND:USC00412096	CRESSON 3 NW TX US	345.9	32.5561	-97.6697	20070120	9999	9999	114	0	0
GHCND:USC00412096	CRESSON 3 NW TX US	345.9	32.5561	-97.6697	20070121	9999	9999	107	0	0
GHCND:USC00412096	CRESSON 3 NW TX US	345.9	32.5561	-97.6697	20070122	9999	9999	0	0	0
GHCND:USC00412096	CRESSON 3 NW TX US	345.9	32.5561	-97.6697	20070123	9999	9999	0	0	0
GHCND:USC00412096	CRESSON 3 NW TX US	345.9	32.5561	-97.6697	20070124	9999	9999	0	0	0
GHCND:USC00412096	CRESSON 3 NW TX US	345.9	32.5561	-97.6697	20070125	9999	9999	0	0	0
GHCND:USC00412096	CRESSON 3 NW TX US	345.9	32.5561	-97.6697	20070126	9999	9999	0	0	0
GHCND:USC00412096	CRESSON 3 NW TX US	345.9	32.5561	-97.6697	20070127	9999	9999	0	0	0
GHCND:USC00412096	CRESSON 3 NW TX US	345.9	32.5561	-97.6697	20070128	9999	9999	0	0	0
GHCND:USC00412096	CRESSON 3 NW TX US	345.9	32.5561	-97.6697	20070129	9999	9999	0	0	0
GHCND:USC00412096	CRESSON 3 NW TX US	345.9	32.5561	-97.6697	20070130	9999	9999	0	0	0
GHCND:USC00412096	CRESSON 3 NW TX US	345.9	32.5561	-97.6697	20070131	9999	9999	0	0	0
GHCND:USC00412096	CRESSON 3 NW TX US	345.9	32.5561	-97.6697	20070201	9999	9999	38	0	0
GHCND:USC00412096	CRESSON 3 NW TX US	345.9	32.5561	-97.6697	20070202	9999	9999	53	0	0
GHCND:USC00412096	CRESSON 3 NW TX US	345.9	32.5561	-97.6697	20070203	9999	9999	0	0	0
GHCND:USC00412096	CRESSON 3 NW TX US	345.9	32.5561	-97.6697	20070204	9999	9999	0	0	0





STATION	STATION_NAME	ELEVATION	LATITUDE	LONGITUDE	DATE	DAPR	MDPR	PRCP	SNOW	SNWD	
GHCND:USC00412096	CRESSON 3 NW TX US	345.9	32.5561	-97.6697	20070318	9999	9999	0	0	0	
GHCND:USC00412096	CRESSON 3 NW TX US	345.9	32.5561	-97.6697	20070319	9999	9999	0	0	0	
GHCND:USC00412096	CRESSON 3 NW TX US	345.9	32.5561	-97.6697	20070320	9999	9999	0	0	0	
GHCND:USC00412096	CRESSON 3 NW TX US	345.9	32.5561	-97.6697	20070321	9999	9999	0	0	0	
GHCND:USC00412096	CRESSON 3 NW TX US	345.9	32.5561	-97.6697	20070322	9999	9999	0	0	0	
GHCND:USC00412096	CRESSON 3 NW TX US	345.9	32.5561	-97.6697	20070323	9999	9999	5	0	0	
GHCND:USC00412096	CRESSON 3 NW TX US	345.9	32.5561	-97.6697	20070324	9999	9999	5	0	0	
GHCND:USC00412096	CRESSON 3 NW TX US	345.9	32.5561	-97.6697	20070325	9999	9999	0	0	0	
GHCND:USC00412096	CRESSON 3 NW TX US	345.9	32.5561	-97.6697	20070326	9999	9999	25	0	0	
GHCND:USC00412096	CRESSON 3 NW TX US	345.9	32.5561	-97.6697	20070327	9999	9999	394	0	0	
GHCND:USC00412096	CRESSON 3 NW TX US	345.9	32.5561	-97.6697	20070328	9999	9999	0	0	0	
GHCND:USC00412096	CRESSON 3 NW TX US	345.9	32.5561	-97.6697	20070329	9999	9999	8	0	0	
GHCND:USC00412096	CRESSON 3 NW TX US	345.9	32.5561	-97.6697	20070330	9999	9999	305	0	0	
GHCND:USC00412096	CRESSON 3 NW TX US	345.9	32.5561	-97.6697	20070331	9999	9999	805	0	0	
GHCND:USC00412096	CRESSON 3 NW TX US	345.9	32.5561	-97.6697	20070401	9999	9999	0	0	0	
GHCND:USC00412096	CRESSON 3 NW TX US	345.9	32.5561	-97.6697	20070402	9999	9999	0	0	0	
GHCND:USC00412096	CRESSON 3 NW TX US	345.9	32.5561	-97.6697	20070403	9999	9999	0	0	0	
GHCND:USC00412096	CRESSON 3 NW TX US	345.9	32.5561	-97.6697	20070404	9999	9999	0	0	0	
GHCND:USC00412096	CRESSON 3 NW TX US	345.9	32.5561	-97.6697	20070405	9999	9999	0	0	0	
GHCND:USC00412096	CRESSON 3 NW TX US	345.9	32.5561	-97.6697	20070406	9999	9999	0	0	0	
GHCND:USC00412096	CRESSON 3 NW TX US	345.9	32.5561	-97.6697	20070407	9999	9999	28	0	0	
GHCND:USC00412096	CRESSON 3 NW TX US	345.9	32.5561	-97.6697	20070408	9999	9999	5	0	0	
GHCND:USC00412096	CRESSON 3 NW TX US	345.9	32.5561	-97.6697	20070409	9999	9999	0	0	0	
GHCND:USC00412096	CRESSON 3 NW TX US	345.9	32.5561	-97.6697	20070410	9999	9999	5	0	0	
GHCND:USC00412096	CRESSON 3 NW TX US	345.9	32.5561	-97.6697	20070411	9999	9999	5	0	0	
GHCND:USC00412096	CRESSON 3 NW TX US	345.9	32.5561	-97.6697	20070412	9999	9999	0	0	0	
GHCND:USC00412096	CRESSON 3 NW TX US	345.9	32.5561	-97.6697	20070413	9999	9999	0	0	0	
GHCND:USC00412096	CRESSON 3 NW TX US	345.9	32.5561	-97.6697	20070414	9999	9999	64	0	0	
GHCND:USC00412096	CRESSON 3 NW TX US	345.9	32.5561	-97.6697	20070415	9999	9999	0	0	0	
GHCND:USC00412096	CRESSON 3 NW TX US	345.9	32.5561	-97.6697	20070416	9999	9999	0	0	0	
GHCND:USC00412096	CRESSON 3 NW TX US	345.9	32.5561	-97.6697	20070417	9999	9999	0	0	0	
GHCND:USC00412096	CRESSON 3 NW TX US	345.9	32.5561	-97.6697	20070418	9999	9999	114	0	0	
GHCND:USC00412096	CRESSON 3 NW TX US	345.9	32.5561	-97.6697	20070419	9999	9999	0	0	0	
GHCND:USC00412096	CRESSON 3 NW TX US	345.9	32.5561	-97.6697	20070420	9999	9999	0	0	0	
GHCND:USC00412096	CRESSON 3 NW TX US	345.9	32.5561	-97.6697	20070421	9999	9999	0	0	0	
GHCND:USC00412096	CRESSON 3 NW TX US	345.9	32.5561	-97.6697	20070422	9999	9999	0	0	0	
GHCND:USC00412096	CRESSON 3 NW TX US	345.9	32.5561	-97.6697	20070423	9999	9999	0	0	0	
GHCND:USC00412096	CRESSON 3 NW TX US	345.9	32.5561	-97.6697	20070424	9999	9999	0	0	0	
GHCND:USC00412096	CRESSON 3 NW TX US	345.9	32.5561	-97.6697	20070425	9999	9999	511	0	0	
GHCND:USC00412096	CRESSON 3 NW TX US	345.9	32.5561	-97.6697	20070426	9999	9999	0	0	0	
GHCND:USC00412096	CRESSON 3 NW TX US	345.9	32.5561	-97.6697	20070427	9999	9999	0	0	0	

STATION	STATION_NAME	ELEVATION	LATITUDE	LONGITUDE	DATE	DAPR	MDPR	PRCP	SNOW	SNWD
GHCND:USC00412096	CRESSON 3 NW TX US	345.9	32.5561	-97.6697	20070428	9999	9999	0	0	0
GHCND:USC00412096	CRESSON 3 NW TX US	345.9	32.5561	-97.6697	20070429	9999	9999	0	0	0
GHCND:USC00412096	CRESSON 3 NW TX US	345.9	32.5561	-97.6697	20070430	9999	9999	0	0	0
GHCND:USC00412096	CRESSON 3 NW TX US	345.9	32.5561	-97.6697	20070501	9999	9999	351	0	0
GHCND:USC00412096	CRESSON 3 NW TX US	345.9	32.5561	-97.6697	20070502	9999	9999	51	0	0
GHCND:USC00412096	CRESSON 3 NW TX US	345.9	32.5561	-97.6697	20070503	9999	9999	213	0	0
GHCND:USC00412096	CRESSON 3 NW TX US	345.9	32.5561	-97.6697	20070504	9999	9999	0	0	0
GHCND:USC00412096	CRESSON 3 NW TX US	345.9	32.5561	-97.6697	20070505	9999	9999	0	0	0
GHCND:USC00412096	CRESSON 3 NW TX US	345.9	32.5561	-97.6697	20070506	9999	9999	8	0	0
GHCND:USC00412096	CRESSON 3 NW TX US	345.9	32.5561	-97.6697	20070507	9999	9999	15	0	0
GHCND:USC00412096	CRESSON 3 NW TX US	345.9	32.5561	-97.6697	20070508	9999	9999	0	0	0
GHCND:USC00412096	CRESSON 3 NW TX US	345.9	32.5561	-97.6697	20070509	9999	9999	102	0	0
GHCND:USC00412096	CRESSON 3 NW TX US	345.9	32.5561	-97.6697	20070510	9999	9999	0	0	0
GHCND:USC00412096	CRESSON 3 NW TX US	345.9	32.5561	-97.6697	20070511	9999	9999	0	0	0
GHCND:USC00412096	CRESSON 3 NW TX US	345.9	32.5561	-97.6697	20070512	9999	9999	0	0	0
GHCND:USC00412096	CRESSON 3 NW TX US	345.9	32.5561	-97.6697	20070513	9999	9999	18	0	0
GHCND:USC00412096	CRESSON 3 NW TX US	345.9	32.5561	-97.6697	20070514	9999	9999	0	0	0
GHCND:USC00412096	CRESSON 3 NW TX US	345.9	32.5561	-97.6697	20070515	9999	9999	173	0	0
GHCND:USC00412096	CRESSON 3 NW TX US	345.9	32.5561	-97.6697	20070516	9999	9999	56	0	0
GHCND:USC00412096	CRESSON 3 NW TX US	345.9	32.5561	-97.6697	20070517	9999	9999	0	0	0
GHCND:USC00412096	CRESSON 3 NW TX US	345.9	32.5561	-97.6697	20070518	9999	9999	0	0	0
GHCND:USC00412096	CRESSON 3 NW TX US	345.9	32.5561	-97.6697	20070519	9999	9999	0	0	0
GHCND:USC00412096	CRESSON 3 NW TX US	345.9	32.5561	-97.6697	20070520	9999	9999	0	0	0
GHCND:USC00412096	CRESSON 3 NW TX US	345.9	32.5561	-97.6697	20070521	9999	9999	0	0	0
GHCND:USC00412096	CRESSON 3 NW TX US	345.9	32.5561	-97.6697	20070522	9999	9999	0	0	0
GHCND:USC00412096	CRESSON 3 NW TX US	345.9	32.5561	-97.6697	20070523	9999	9999	0	0	0
GHCND:USC00412096	CRESSON 3 NW TX US	345.9	32.5561	-97.6697	20070524	9999	9999	0	0	0
GHCND:USC00412096	CRESSON 3 NW TX US	345.9	32.5561	-97.6697	20070525	9999	9999	328	0	0
GHCND:USC00412096	CRESSON 3 NW TX US	345.9	32.5561	-97.6697	20070526	9999	9999	434	0	0
GHCND:USC00412096	CRESSON 3 NW TX US	345.9	32.5561	-97.6697	20070527	9999	9999	320	0	0
GHCND:USC00412096	CRESSON 3 NW TX US	345.9	32.5561	-97.6697	20070528	9999	9999	107	0	0
GHCND:USC00412096	CRESSON 3 NW TX US	345.9	32.5561	-97.6697	20070529	9999	9999	0	0	0
GHCND:USC00412096	CRESSON 3 NW TX US	345.9	32.5561	-97.6697	20070530	9999	9999	572	0	0
GHCND:USC00412096	CRESSON 3 NW TX US	345.9	32.5561	-97.6697	20070531	9999	9999	69	0	0
GHCND:USC00412096	CRESSON 3 NW TX US	345.9	32.5561	-97.6697	20070601	9999	9999	0	0	0
GHCND:USC00412096	CRESSON 3 NW TX US	345.9	32.5561	-97.6697	20070602	9999	9999	328	0	0
GHCND:USC00412096	CRESSON 3 NW TX US	345.9	32.5561	-97.6697	20070603	9999	9999	0	0	0
GHCND:USC00412096	CRESSON 3 NW TX US	345.9	32.5561	-97.6697	20070604	9999	9999	142	0	0
GHCND:USC00412096	CRESSON 3 NW TX US	345.9	32.5561	-97.6697	20070605	9999	9999	0	0	0
GHCND:USC00412096	CRESSON 3 NW TX US	345.9	32.5561	-97.6697	20070606	9999	9999	0	0	0
GHCND:USC00412096	CRESSON 3 NW TX US	345.9	32.5561	-97.6697	20070607	9999	9999	0	0	0

STATION	STATION_NAME	ELEVATION	LATITUDE	LONGITUDE	DATE	DAPR	MDPR	PRCP	SNOW	SNWD	
GHCND:USC00412096	CRESSON 3 NW TX US	345.9	32.5561	-97.6697	20070608	9999	9999	0	0	0	
GHCND:USC00412096	CRESSON 3 NW TX US	345.9	32.5561	-97.6697	20070609	9999	9999	5	0	0	
GHCND:USC00412096	CRESSON 3 NW TX US	345.9	32.5561	-97.6697	20070610	9999	9999	0	0	0	
GHCND:USC00412096	CRESSON 3 NW TX US	345.9	32.5561	-97.6697	20070611	9999	9999	0	0	0	
GHCND:USC00412096	CRESSON 3 NW TX US	345.9	32.5561	-97.6697	20070612	9999	9999	0	0	0	
GHCND:USC00412096	CRESSON 3 NW TX US	345.9	32.5561	-97.6697	20070613	9999	9999	0	0	0	
GHCND:USC00412096	CRESSON 3 NW TX US	345.9	32.5561	-97.6697	20070614	9999	9999	0	0	0	
GHCND:USC00412096	CRESSON 3 NW TX US	345.9	32.5561	-97.6697	20070615	9999	9999	56	0	0	
GHCND:USC00412096	CRESSON 3 NW TX US	345.9	32.5561	-97.6697	20070616	9999	9999	267	0	0	
GHCND:USC00412096	CRESSON 3 NW TX US	345.9	32.5561	-97.6697	20070617	9999	9999	127	0	0	
GHCND:USC00412096	CRESSON 3 NW TX US	345.9	32.5561	-97.6697	20070618	9999	9999	61	0	0	
GHCND:USC00412096	CRESSON 3 NW TX US	345.9	32.5561	-97.6697	20070619	9999	9999	0	0	0	
GHCND:USC00412096	CRESSON 3 NW TX US	345.9	32.5561	-97.6697	20070620	9999	9999	58	0	0	
GHCND:USC00412096	CRESSON 3 NW TX US	345.9	32.5561	-97.6697	20070621	9999	9999	0	0	0	
GHCND:USC00412096	CRESSON 3 NW TX US	345.9	32.5561	-97.6697	20070622	9999	9999	3	0	0	
GHCND:USC00412096	CRESSON 3 NW TX US	345.9	32.5561	-97.6697	20070623	9999	9999	0	0	0	
GHCND:USC00412096	CRESSON 3 NW TX US	345.9	32.5561	-97.6697	20070624	9999	9999	0	0	0	
GHCND:USC00412096	CRESSON 3 NW TX US	345.9	32.5561	-97.6697	20070625	9999	9999	0	0	0	
GHCND:USC00412096	CRESSON 3 NW TX US	345.9	32.5561	-97.6697	20070626	9999	9999	272	0	0	
GHCND:USC00412096	CRESSON 3 NW TX US	345.9	32.5561	-97.6697	20070627	9999	9999	820	0	0	
GHCND:USC00412096	CRESSON 3 NW TX US	345.9	32.5561	-97.6697	20070628	9999	9999	81	0	0	
GHCND:USC00412096	CRESSON 3 NW TX US	345.9	32.5561	-97.6697	20070629	9999	9999	104	0	0	
GHCND:USC00412096	CRESSON 3 NW TX US	345.9	32.5561	-97.6697	20070630	9999	9999	226	0	0	
GHCND:USC00412096	CRESSON 3 NW TX US	345.9	32.5561	-97.6697	20070701	9999	9999	20	0	0	
GHCND:USC00412096	CRESSON 3 NW TX US	345.9	32.5561	-97.6697	20070702	9999	9999	112	0	0	
GHCND:USC00412096	CRESSON 3 NW TX US	345.9	32.5561	-97.6697	20070703	9999	9999	13	0	0	
GHCND:USC00412096	CRESSON 3 NW TX US	345.9	32.5561	-97.6697	20070704	9999	9999	74	0	0	
GHCND:USC00412096	CRESSON 3 NW TX US	345.9	32.5561	-97.6697	20070705	9999	9999	8	0	0	
GHCND:USC00412096	CRESSON 3 NW TX US	345.9	32.5561	-97.6697	20070706	9999	9999	69	0	0	
GHCND:USC00412096	CRESSON 3 NW TX US	345.9	32.5561	-97.6697	20070707	9999	9999	8	0	0	
GHCND:USC00412096	CRESSON 3 NW TX US	345.9	32.5561	-97.6697	20070708	9999	9999	0	0	0	
GHCND:USC00412096	CRESSON 3 NW TX US	345.9	32.5561	-97.6697	20070709	9999	9999	76	0	0	
GHCND:USC00412096	CRESSON 3 NW TX US	345.9	32.5561	-97.6697	20070710	9999	9999	0	0	0	
GHCND:USC00412096	CRESSON 3 NW TX US	345.9	32.5561	-97.6697	20070711	9999	9999	0	0	0	
GHCND:USC00412096	CRESSON 3 NW TX US	345.9	32.5561	-97.6697	20070712	9999	9999	0	0	0	
GHCND:USC00412096	CRESSON 3 NW TX US	345.9	32.5561	-97.6697	20070713	9999	9999	0	0	0	
GHCND:USC00412096	CRESSON 3 NW TX US	345.9	32.5561	-97.6697	20070714	9999	9999	0	0	0	
GHCND:USC00412096	CRESSON 3 NW TX US	345.9	32.5561	-97.6697	20070715	9999	9999	0	0	0	
GHCND:USC00412096	CRESSON 3 NW TX US	345.9	32.5561	-97.6697	20070716	9999	9999	0	0	0	
GHCND:USC00412096	CRESSON 3 NW TX US	345.9	32.5561	-97.6697	20070717	9999	9999	0	0	0	
GHCND:USC00412096	CRESSON 3 NW TX US	345.9	32.5561	-97.6697	20070718	9999	9999	0	0	0	

STATION	STATION_NAME	ELEVATION	LATITUDE	LONGITUDE	DATE	DAPR	MDPR	PRCP	SNOW	SNWD	
GHCND:USC00412096	CRESSON 3 NW TX US	345.9	32.5561	-97.6697	20070719	9999	9999	0	0	0	
GHCND:USC00412096	CRESSON 3 NW TX US	345.9	32.5561	-97.6697	20070720	9999	9999	48	0	0	
GHCND:USC00412096	CRESSON 3 NW TX US	345.9	32.5561	-97.6697	20070721	9999	9999	46	0	0	
GHCND:USC00412096	CRESSON 3 NW TX US	345.9	32.5561	-97.6697	20070722	9999	9999	0	0	0	
GHCND:USC00412096	CRESSON 3 NW TX US	345.9	32.5561	-97.6697	20070723	9999	9999	10	0	0	
GHCND:USC00412096	CRESSON 3 NW TX US	345.9	32.5561	-97.6697	20070724	9999	9999	191	0	0	
GHCND:USC00412096	CRESSON 3 NW TX US	345.9	32.5561	-97.6697	20070725	9999	9999	0	0	0	
GHCND:USC00412096	CRESSON 3 NW TX US	345.9	32.5561	-97.6697	20070726	9999	9999	0	0	0	
GHCND:USC00412096	CRESSON 3 NW TX US	345.9	32.5561	-97.6697	20070727	9999	9999	0	0	0	
GHCND:USC00412096	CRESSON 3 NW TX US	345.9	32.5561	-97.6697	20070728	9999	9999	0	0	0	
GHCND:USC00412096	CRESSON 3 NW TX US	345.9	32.5561	-97.6697	20070729	9999	9999	8	0	0	
GHCND:USC00412096	CRESSON 3 NW TX US	345.9	32.5561	-97.6697	20070730	9999	9999	0	0	0	
GHCND:USC00412096	CRESSON 3 NW TX US	345.9	32.5561	-97.6697	20070731	9999	9999	0	0	0	
GHCND:USC00412096	CRESSON 3 NW TX US	345.9	32.5561	-97.6697	20070801	9999	9999	0	0	0	
GHCND:USC00412096	CRESSON 3 NW TX US	345.9	32.5561	-97.6697	20070802	9999	9999	211	0	0	
GHCND:USC00412096	CRESSON 3 NW TX US	345.9	32.5561	-97.6697	20070803	9999	9999	0	0	0	
GHCND:USC00412096	CRESSON 3 NW TX US	345.9	32.5561	-97.6697	20070804	9999	9999	0	0	0	
GHCND:USC00412096	CRESSON 3 NW TX US	345.9	32.5561	-97.6697	20070805	9999	9999	0	0	0	
GHCND:USC00412096	CRESSON 3 NW TX US	345.9	32.5561	-97.6697	20070806	9999	9999	0	0	0	
GHCND:USC00412096	CRESSON 3 NW TX US	345.9	32.5561	-97.6697	20070807	9999	9999	0	0	0	
GHCND:USC00412096	CRESSON 3 NW TX US	345.9	32.5561	-97.6697	20070808	9999	9999	0	0	0	
GHCND:USC00412096	CRESSON 3 NW TX US	345.9	32.5561	-97.6697	20070809	9999	9999	0	0	0	
GHCND:USC00412096	CRESSON 3 NW TX US	345.9	32.5561	-97.6697	20070810	9999	9999	0	0	0	
GHCND:USC00412096	CRESSON 3 NW TX US	345.9	32.5561	-97.6697	20070811	9999	9999	0	0	0	
GHCND:USC00412096	CRESSON 3 NW TX US	345.9	32.5561	-97.6697	20070812	9999	9999	0	0	0	
GHCND:USC00412096	CRESSON 3 NW TX US	345.9	32.5561	-97.6697	20070813	9999	9999	0	0	0	
GHCND:USC00412096	CRESSON 3 NW TX US	345.9	32.5561	-97.6697	20070814	9999	9999	0	0	0	
GHCND:USC00412096	CRESSON 3 NW TX US	345.9	32.5561	-97.6697	20070815	9999	9999	0	0	0	
GHCND:USC00412096	CRESSON 3 NW TX US	345.9	32.5561	-97.6697	20070816	9999	9999	0	0	0	
GHCND:USC00412096	CRESSON 3 NW TX US	345.9	32.5561	-97.6697	20070817	9999	9999	3	0	0	
GHCND:USC00412096	CRESSON 3 NW TX US	345.9	32.5561	-97.6697	20070818	9999	9999	25	0	0	
GHCND:USC00412096	CRESSON 3 NW TX US	345.9	32.5561	-97.6697	20070819	9999	9999	58	0	0	
GHCND:USC00412096	CRESSON 3 NW TX US	345.9	32.5561	-97.6697	20070820	9999	9999	0	0	0	
GHCND:USC00412096	CRESSON 3 NW TX US	345.9	32.5561	-97.6697	20070821	9999	9999	0	0	0	
GHCND:USC00412096	CRESSON 3 NW TX US	345.9	32.5561	-97.6697	20070822	9999	9999	0	0	0	
GHCND:USC00412096	CRESSON 3 NW TX US	345.9	32.5561	-97.6697	20070823	9999	9999	0	0	0	
GHCND:USC00412096	CRESSON 3 NW TX US	345.9	32.5561	-97.6697	20070824	9999	9999	0	0	0	
GHCND:USC00412096	CRESSON 3 NW TX US	345.9	32.5561	-97.6697	20070825	9999	9999	0	0	0	
GHCND:USC00412096	CRESSON 3 NW TX US	345.9	32.5561	-97.6697	20070826	9999	9999	0	0	0	
GHCND:USC00412096	CRESSON 3 NW TX US	345.9	32.5561	-97.6697	20070827	9999	9999	0	0	0	
GHCND:USC00412096	CRESSON 3 NW TX US	345.9	32.5561	-97.6697	20070828	9999	9999	0	0	0	

STATION	STATION_NAME	ELEVATION	LATITUDE	LONGITUDE	DATE	DAPR	MDPR	PRCP	SNOW	SNWD	
GHCND:USC00412096	CRESSON 3 NW TX US	345.9	32.5561	-97.6697	20070829	9999	9999	0	0	0	
GHCND:USC00412096	CRESSON 3 NW TX US	345.9	32.5561	-97.6697	20070830	9999	9999	20	0	0	
GHCND:USC00412096	CRESSON 3 NW TX US	345.9	32.5561	-97.6697	20070831	9999	9999	5	0	0	
GHCND:USC00412096	CRESSON 3 NW TX US	345.9	32.5561	-97.6697	20070901	9999	9999	97	0	0	
GHCND:USC00412096	CRESSON 3 NW TX US	345.9	32.5561	-97.6697	20070902	9999	9999	0	0	0	
GHCND:USC00412096	CRESSON 3 NW TX US	345.9	32.5561	-97.6697	20070903	9999	9999	23	0	0	
GHCND:USC00412096	CRESSON 3 NW TX US	345.9	32.5561	-97.6697	20070904	9999	9999	5	0	0	
GHCND:USC00412096	CRESSON 3 NW TX US	345.9	32.5561	-97.6697	20070905	9999	9999	345	0	0	
GHCND:USC00412096	CRESSON 3 NW TX US	345.9	32.5561	-97.6697	20070906	9999	9999	3	0	0	
GHCND:USC00412096	CRESSON 3 NW TX US	345.9	32.5561	-97.6697	20070907	9999	9999	0	0	0	
GHCND:USC00412096	CRESSON 3 NW TX US	345.9	32.5561	-97.6697	20070908	9999	9999	0	0	0	
GHCND:USC00412096	CRESSON 3 NW TX US	345.9	32.5561	-97.6697	20070909	9999	9999	0	0	0	
GHCND:USC00412096	CRESSON 3 NW TX US	345.9	32.5561	-97.6697	20070910	9999	9999	3	0	0	
GHCND:USC00412096	CRESSON 3 NW TX US	345.9	32.5561	-97.6697	20070911	9999	9999	909	0	0	
GHCND:USC00412096	CRESSON 3 NW TX US	345.9	32.5561	-97.6697	20070912	9999	9999	0	0	0	
GHCND:USC00412096	CRESSON 3 NW TX US	345.9	32.5561	-97.6697	20070913	9999	9999	0	0	0	
GHCND:USC00412096	CRESSON 3 NW TX US	345.9	32.5561	-97.6697	20070914	9999	9999	0	0	0	
GHCND:USC00412096	CRESSON 3 NW TX US	345.9	32.5561	-97.6697	20070915	9999	9999	0	0	0	
GHCND:USC00412096	CRESSON 3 NW TX US	345.9	32.5561	-97.6697	20070916	9999	9999	0	0	0	
GHCND:USC00412096	CRESSON 3 NW TX US	345.9	32.5561	-97.6697	20070917	9999	9999	0	0	0	
GHCND:USC00412096	CRESSON 3 NW TX US	345.9	32.5561	-97.6697	20070918	9999	9999	0	0	0	
GHCND:USC00412096	CRESSON 3 NW TX US	345.9	32.5561	-97.6697	20070919	9999	9999	8	0	0	
GHCND:USC00412096	CRESSON 3 NW TX US	345.9	32.5561	-97.6697	20070920	9999	9999	0	0	0	
GHCND:USC00412096	CRESSON 3 NW TX US	345.9	32.5561	-97.6697	20070921	9999	9999	0	0	0	
GHCND:USC00412096	CRESSON 3 NW TX US	345.9	32.5561	-97.6697	20070922	9999	9999	0	0	0	
GHCND:USC00412096	CRESSON 3 NW TX US	345.9	32.5561	-97.6697	20070923	9999	9999	0	0	0	
GHCND:USC00412096	CRESSON 3 NW TX US	345.9	32.5561	-97.6697	20070924	9999	9999	0	0	0	
GHCND:USC00412096	CRESSON 3 NW TX US	345.9	32.5561	-97.6697	20070925	9999	9999	0	0	0	
GHCND:USC00412096	CRESSON 3 NW TX US	345.9	32.5561	-97.6697	20070926	9999	9999	0	0	0	
GHCND:USC00412096	CRESSON 3 NW TX US	345.9	32.5561	-97.6697	20070927	9999	9999	0	0	0	
GHCND:USC00412096	CRESSON 3 NW TX US	345.9	32.5561	-97.6697	20070928	9999	9999	0	0	0	
GHCND:USC00412096	CRESSON 3 NW TX US	345.9	32.5561	-97.6697	20070929	9999	9999	0	0	0	
GHCND:USC00412096	CRESSON 3 NW TX US	345.9	32.5561	-97.6697	20070930	9999	9999	0	0	0	
GHCND:USC00412096	CRESSON 3 NW TX US	345.9	32.5561	-97.6697	20071001	9999	9999	0	0	0	
GHCND:USC00412096	CRESSON 3 NW TX US	345.9	32.5561	-97.6697	20071002	9999	9999	0	0	0	
GHCND:USC00412096	CRESSON 3 NW TX US	345.9	32.5561	-97.6697	20071003	9999	9999	13	0	0	
GHCND:USC00412096	CRESSON 3 NW TX US	345.9	32.5561	-97.6697	20071004	9999	9999	0	0	0	
GHCND:USC00412096	CRESSON 3 NW TX US	345.9	32.5561	-97.6697	20071005	9999	9999	0	0	0	
GHCND:USC00412096	CRESSON 3 NW TX US	345.9	32.5561	-97.6697	20071006	9999	9999	0	0	0	
GHCND:USC00412096	CRESSON 3 NW TX US	345.9	32.5561	-97.6697	20071007	9999	9999	0	0	0	
GHCND:USC00412096	CRESSON 3 NW TX US	345.9	32.5561	-97.6697	20071008	9999	9999	0	0	0	



STATION	STATION_NAME	ELEVATION	LATITUDE	LONGITUDE	DATE	DAPR	MDPR	PRCP	SNOW	SNWD	
GHCND:USC00412096	CRESSON 3 NW TX US	345.9	32.5561	-97.6697	20071119	9999	9999	0	0	0	
GHCND:USC00412096	CRESSON 3 NW TX US	345.9	32.5561	-97.6697	20071120	9999	9999	0	0	0	
GHCND:USC00412096	CRESSON 3 NW TX US	345.9	32.5561	-97.6697	20071121	9999	9999	0	0	0	
GHCND:USC00412096	CRESSON 3 NW TX US	345.9	32.5561	-97.6697	20071122	9999	9999	0	0	0	
GHCND:USC00412096	CRESSON 3 NW TX US	345.9	32.5561	-97.6697	20071123	9999	9999	8	0	0	
GHCND:USC00412096	CRESSON 3 NW TX US	345.9	32.5561	-97.6697	20071124	9999	9999	38	0	0	
GHCND:USC00412096	CRESSON 3 NW TX US	345.9	32.5561	-97.6697	20071125	9999	9999	378	0	0	
GHCND:USC00412096	CRESSON 3 NW TX US	345.9	32.5561	-97.6697	20071126	9999	9999	46	0	0	
GHCND:USC00412096	CRESSON 3 NW TX US	345.9	32.5561	-97.6697	20071127	9999	9999	0	0	0	
GHCND:USC00412096	CRESSON 3 NW TX US	345.9	32.5561	-97.6697	20071128	9999	9999	0	0	0	
GHCND:USC00412096	CRESSON 3 NW TX US	345.9	32.5561	-97.6697	20071129	9999	9999	0	0	0	
GHCND:USC00412096	CRESSON 3 NW TX US	345.9	32.5561	-97.6697	20071130	9999	9999	0	0	0	
GHCND:USC00412096	CRESSON 3 NW TX US	345.9	32.5561	-97.6697	20071201	9999	9999	0	0	0	
GHCND:USC00412096	CRESSON 3 NW TX US	345.9	32.5561	-97.6697	20071202	9999	9999	5	0	0	
GHCND:USC00412096	CRESSON 3 NW TX US	345.9	32.5561	-97.6697	20071203	9999	9999	0	0	0	
GHCND:USC00412096	CRESSON 3 NW TX US	345.9	32.5561	-97.6697	20071204	9999	9999	0	0	0	
GHCND:USC00412096	CRESSON 3 NW TX US	345.9	32.5561	-97.6697	20071205	9999	9999	0	0	0	
GHCND:USC00412096	CRESSON 3 NW TX US	345.9	32.5561	-97.6697	20071206	9999	9999	0	0	0	
GHCND:USC00412096	CRESSON 3 NW TX US	345.9	32.5561	-97.6697	20071207	9999	9999	0	0	0	
GHCND:USC00412096	CRESSON 3 NW TX US	345.9	32.5561	-97.6697	20071208	9999	9999	0	0	0	
GHCND:USC00412096	CRESSON 3 NW TX US	345.9	32.5561	-97.6697	20071209	9999	9999	0	0	0	
GHCND:USC00412096	CRESSON 3 NW TX US	345.9	32.5561	-97.6697	20071210	9999	9999	5	0	0	
GHCND:USC00412096	CRESSON 3 NW TX US	345.9	32.5561	-97.6697	20071211	9999	9999	20	0	0	
GHCND:USC00412096	CRESSON 3 NW TX US	345.9	32.5561	-97.6697	20071212	9999	9999	43	0	0	
GHCND:USC00412096	CRESSON 3 NW TX US	345.9	32.5561	-97.6697	20071213	9999	9999	152	0	0	
GHCND:USC00412096	CRESSON 3 NW TX US	345.9	32.5561	-97.6697	20071214	9999	9999	0	0	0	
GHCND:USC00412096	CRESSON 3 NW TX US	345.9	32.5561	-97.6697	20071215	9999	9999	38	0	0	
GHCND:USC00412096	CRESSON 3 NW TX US	345.9	32.5561	-97.6697	20071216	9999	9999	0	0	0	
GHCND:USC00412096	CRESSON 3 NW TX US	345.9	32.5561	-97.6697	20071217	9999	9999	0	0	0	
GHCND:USC00412096	CRESSON 3 NW TX US	345.9	32.5561	-97.6697	20071218	9999	9999	0	0	0	
GHCND:USC00412096	CRESSON 3 NW TX US	345.9	32.5561	-97.6697	20071219	9999	9999	0	0	0	
GHCND:USC00412096	CRESSON 3 NW TX US	345.9	32.5561	-97.6697	20071220	9999	9999	0	0	0	
GHCND:USC00412096	CRESSON 3 NW TX US	345.9	32.5561	-97.6697	20071221	9999	9999	0	0	0	
GHCND:USC00412096	CRESSON 3 NW TX US	345.9	32.5561	-97.6697	20071222	9999	9999	0	0	0	
GHCND:USC00412096	CRESSON 3 NW TX US	345.9	32.5561	-97.6697	20071223	9999	9999	0	0	0	
GHCND:USC00412096	CRESSON 3 NW TX US	345.9	32.5561	-97.6697	20071224	9999	9999	0	0	0	
GHCND:USC00412096	CRESSON 3 NW TX US	345.9	32.5561	-97.6697	20071225	9999	9999	0	0	0	
GHCND:USC00412096	CRESSON 3 NW TX US	345.9	32.5561	-97.6697	20071226	9999	9999	46	0	0	
GHCND:USC00412096	CRESSON 3 NW TX US	345.9	32.5561	-97.6697	20071227	9999	9999	0	0	0	
GHCND:USC00412096	CRESSON 3 NW TX US	345.9	32.5561	-97.6697	20071228	9999	9999	0	0	0	
GHCND:USC00412096	CRESSON 3 NW TX US	345.9	32.5561	-97.6697	20071229	9999	9999	0	0	0	





STATION	STATION_NAME	ELEVATION	LATITUDE	LONGITUDE	DATE	DAPR	MDPR	PRCP	SNOW	SNWD
GHCND:USC00412096	CRESSON 3 NW TX US	345.9	32.5561	-97.6697	20080209	9999	9999	0	0	0
GHCND:USC00412096	CRESSON 3 NW TX US	345.9	32.5561	-97.6697	20080210	9999	9999	0	0	0
GHCND:USC00412096	CRESSON 3 NW TX US	345.9	32.5561	-97.6697	20080211	9999	9999	0	0	0
GHCND:USC00412096	CRESSON 3 NW TX US	345.9	32.5561	-97.6697	20080212	9999	9999	51	0	0
GHCND:USC00412096	CRESSON 3 NW TX US	345.9	32.5561	-97.6697	20080213	9999	9999	0	0	0
GHCND:USC00412096	CRESSON 3 NW TX US	345.9	32.5561	-97.6697	20080214	9999	9999	0	0	0
GHCND:USC00412096	CRESSON 3 NW TX US	345.9	32.5561	-97.6697	20080215	9999	9999	0	0	0
GHCND:USC00412096	CRESSON 3 NW TX US	345.9	32.5561	-97.6697	20080216	9999	9999	175	0	0
GHCND:USC00412096	CRESSON 3 NW TX US	345.9	32.5561	-97.6697	20080217	9999	9999	15	0	0
GHCND:USC00412096	CRESSON 3 NW TX US	345.9	32.5561	-97.6697	20080218	9999	9999	0	0	0
GHCND:USC00412096	CRESSON 3 NW TX US	345.9	32.5561	-97.6697	20080219	9999	9999	0	0	0
GHCND:USC00412096	CRESSON 3 NW TX US	345.9	32.5561	-97.6697	20080220	9999	9999	0	0	0
GHCND:USC00412096	CRESSON 3 NW TX US	345.9	32.5561	-97.6697	20080221	9999	9999	13	0	0
GHCND:USC00412096	CRESSON 3 NW TX US	345.9	32.5561	-97.6697	20080222	9999	9999	0	0	0
GHCND:USC00412096	CRESSON 3 NW TX US	345.9	32.5561	-97.6697	20080223	9999	9999	0	0	0
GHCND:USC00412096	CRESSON 3 NW TX US	345.9	32.5561	-97.6697	20080224	9999	9999	0	0	0
GHCND:USC00412096	CRESSON 3 NW TX US	345.9	32.5561	-97.6697	20080225	9999	9999	0	0	0
GHCND:USC00412096	CRESSON 3 NW TX US	345.9	32.5561	-97.6697	20080226	9999	9999	0	0	0
GHCND:USC00412096	CRESSON 3 NW TX US	345.9	32.5561	-97.6697	20080227	9999	9999	0	0	0
GHCND:USC00412096	CRESSON 3 NW TX US	345.9	32.5561	-97.6697	20080228	9999	9999	0	0	0
GHCND:USC00412096	CRESSON 3 NW TX US	345.9	32.5561	-97.6697	20080229	9999	9999	0	0	0
GHCND:USC00412096	CRESSON 3 NW TX US	345.9	32.5561	-97.6697	20080301	9999	9999	0	0	0
GHCND:USC00412096	CRESSON 3 NW TX US	345.9	32.5561	-97.6697	20080302	9999	9999	0	0	0
GHCND:USC00412096	CRESSON 3 NW TX US	345.9	32.5561	-97.6697	20080303	9999	9999	213	0	0
GHCND:USC00412096	CRESSON 3 NW TX US	345.9	32.5561	-97.6697	20080304	9999	9999	53	0	0
GHCND:USC00412096	CRESSON 3 NW TX US	345.9	32.5561	-97.6697	20080305	9999	9999	0	0	0
GHCND:USC00412096	CRESSON 3 NW TX US	345.9	32.5561	-97.6697	20080306	9999	9999	0	0	0
GHCND:USC00412096	CRESSON 3 NW TX US	345.9	32.5561	-97.6697	20080307	9999	9999	170	0	0
GHCND:USC00412096	CRESSON 3 NW TX US	345.9	32.5561	-97.6697	20080308	9999	9999	0	0	0
GHCND:USC00412096	CRESSON 3 NW TX US	345.9	32.5561	-97.6697	20080309	9999	9999	0	0	0
GHCND:USC00412096	CRESSON 3 NW TX US	345.9	32.5561	-97.6697	20080310	9999	9999	51	0	0
GHCND:USC00412096	CRESSON 3 NW TX US	345.9	32.5561	-97.6697	20080311	9999	9999	3	0	0
GHCND:USC00412096	CRESSON 3 NW TX US	345.9	32.5561	-97.6697	20080312	9999	9999	0	0	0
GHCND:USC00412096	CRESSON 3 NW TX US	345.9	32.5561	-97.6697	20080313	9999	9999	0	0	0
GHCND:USC00412096	CRESSON 3 NW TX US	345.9	32.5561	-97.6697	20080314	9999	9999	0	0	0
GHCND:USC00412096	CRESSON 3 NW TX US	345.9	32.5561	-97.6697	20080315	9999	9999	0	0	0
GHCND:USC00412096	CRESSON 3 NW TX US	345.9	32.5561	-97.6697	20080316	9999	9999	0	0	0
GHCND:USC00412096	CRESSON 3 NW TX US	345.9	32.5561	-97.6697	20080317	9999	9999	0	0	0
GHCND:USC00412096	CRESSON 3 NW TX US	345.9	32.5561	-97.6697	20080318	9999	9999	191	0	0
GHCND:USC00412096	CRESSON 3 NW TX US	345.9	32.5561	-97.6697	20080319	9999	9999	452	0	0
GHCND:USC00412096	CRESSON 3 NW TX US	345.9	32.5561	-97.6697	20080320	9999	9999	0	0	0

STATION	STATION_NAME	ELEVATION	LATITUDE	LONGITUDE	DATE	DAPR	MDPR	PRCP	SNOW	SNWD	
GHCND:USC00412096	CRESSON 3 NW TX US	345.9	32.5561	-97.6697	20080321	9999	9999	0	0	0	
GHCND:USC00412096	CRESSON 3 NW TX US	345.9	32.5561	-97.6697	20080322	9999	9999	0	0	0	
GHCND:USC00412096	CRESSON 3 NW TX US	345.9	32.5561	-97.6697	20080323	9999	9999	3	0	0	
GHCND:USC00412096	CRESSON 3 NW TX US	345.9	32.5561	-97.6697	20080324	9999	9999	0	0	0	
GHCND:USC00412096	CRESSON 3 NW TX US	345.9	32.5561	-97.6697	20080325	9999	9999	0	0	0	
GHCND:USC00412096	CRESSON 3 NW TX US	345.9	32.5561	-97.6697	20080326	9999	9999	0	0	0	
GHCND:USC00412096	CRESSON 3 NW TX US	345.9	32.5561	-97.6697	20080327	9999	9999	0	0	0	
GHCND:USC00412096	CRESSON 3 NW TX US	345.9	32.5561	-97.6697	20080328	9999	9999	0	0	0	
GHCND:USC00412096	CRESSON 3 NW TX US	345.9	32.5561	-97.6697	20080329	9999	9999	0	0	0	
GHCND:USC00412096	CRESSON 3 NW TX US	345.9	32.5561	-97.6697	20080330	9999	9999	8	0	0	
GHCND:USC00412096	CRESSON 3 NW TX US	345.9	32.5561	-97.6697	20080331	9999	9999	0	0	0	
GHCND:USC00412096	CRESSON 3 NW TX US	345.9	32.5561	-97.6697	20080401	9999	9999	0	0	0	
GHCND:USC00412096	CRESSON 3 NW TX US	345.9	32.5561	-97.6697	20080402	9999	9999	0	0	0	
GHCND:USC00412096	CRESSON 3 NW TX US	345.9	32.5561	-97.6697	20080403	9999	9999	0	0	0	
GHCND:USC00412096	CRESSON 3 NW TX US	345.9	32.5561	-97.6697	20080404	9999	9999	109	0	0	
GHCND:USC00412096	CRESSON 3 NW TX US	345.9	32.5561	-97.6697	20080405	9999	9999	0	0	0	
GHCND:USC00412096	CRESSON 3 NW TX US	345.9	32.5561	-97.6697	20080406	9999	9999	0	0	0	
GHCND:USC00412096	CRESSON 3 NW TX US	345.9	32.5561	-97.6697	20080407	9999	9999	0	0	0	
GHCND:USC00412096	CRESSON 3 NW TX US	345.9	32.5561	-97.6697	20080408	9999	9999	0	0	0	
GHCND:USC00412096	CRESSON 3 NW TX US	345.9	32.5561	-97.6697	20080409	9999	9999	38	0	0	
GHCND:USC00412096	CRESSON 3 NW TX US	345.9	32.5561	-97.6697	20080410	9999	9999	318	0	0	
GHCND:USC00412096	CRESSON 3 NW TX US	345.9	32.5561	-97.6697	20080411	9999	9999	0	0	0	
GHCND:USC00412096	CRESSON 3 NW TX US	345.9	32.5561	-97.6697	20080412	9999	9999	0	0	0	
GHCND:USC00412096	CRESSON 3 NW TX US	345.9	32.5561	-97.6697	20080413	9999	9999	0	0	0	
GHCND:USC00412096	CRESSON 3 NW TX US	345.9	32.5561	-97.6697	20080414	9999	9999	0	0	0	
GHCND:USC00412096	CRESSON 3 NW TX US	345.9	32.5561	-97.6697	20080415	9999	9999	0	0	0	
GHCND:USC00412096	CRESSON 3 NW TX US	345.9	32.5561	-97.6697	20080416	9999	9999	0	0	0	
GHCND:USC00412096	CRESSON 3 NW TX US	345.9	32.5561	-97.6697	20080417	9999	9999	0	0	0	
GHCND:USC00412096	CRESSON 3 NW TX US	345.9	32.5561	-97.6697	20080418	9999	9999	193	0	0	
GHCND:USC00412096	CRESSON 3 NW TX US	345.9	32.5561	-97.6697	20080419	9999	9999	0	0	0	
GHCND:USC00412096	CRESSON 3 NW TX US	345.9	32.5561	-97.6697	20080420	9999	9999	0	0	0	
GHCND:USC00412096	CRESSON 3 NW TX US	345.9	32.5561	-97.6697	20080421	9999	9999	0	0	0	
GHCND:USC00412096	CRESSON 3 NW TX US	345.9	32.5561	-97.6697	20080422	9999	9999	0	0	0	
GHCND:USC00412096	CRESSON 3 NW TX US	345.9	32.5561	-97.6697	20080423	9999	9999	0	0	0	
GHCND:USC00412096	CRESSON 3 NW TX US	345.9	32.5561	-97.6697	20080424	9999	9999	706	0	0	
GHCND:USC00412096	CRESSON 3 NW TX US	345.9	32.5561	-97.6697	20080425	9999	9999	0	0	0	
GHCND:USC00412096	CRESSON 3 NW TX US	345.9	32.5561	-97.6697	20080426	9999	9999	0	0	0	
GHCND:USC00412096	CRESSON 3 NW TX US	345.9	32.5561	-97.6697	20080427	9999	9999	122	0	0	
GHCND:USC00412096	CRESSON 3 NW TX US	345.9	32.5561	-97.6697	20080428	9999	9999	0	0	0	
GHCND:USC00412096	CRESSON 3 NW TX US	345.9	32.5561	-97.6697	20080429	9999	9999	0	0	0	
GHCND:USC00412096	CRESSON 3 NW TX US	345.9	32.5561	-97.6697	20080430	9999	9999	0	0	0	





STATION	STATION_NAME	ELEVATION	LATITUDE	LONGITUDE	DATE	DAPR	MDPR	PRCP	SNOW	SNWD	
GHCND:USC00412096	CRESSON 3 NW TX US	345.9	32.5561	-97.6697	20080722	9999	9999	0	0	0	
GHCND:USC00412096	CRESSON 3 NW TX US	345.9	32.5561	-97.6697	20080723	9999	9999	0	0	0	
GHCND:USC00412096	CRESSON 3 NW TX US	345.9	32.5561	-97.6697	20080724	9999	9999	0	0	0	
GHCND:USC00412096	CRESSON 3 NW TX US	345.9	32.5561	-97.6697	20080725	9999	9999	0	0	0	
GHCND:USC00412096	CRESSON 3 NW TX US	345.9	32.5561	-97.6697	20080726	9999	9999	0	0	0	
GHCND:USC00412096	CRESSON 3 NW TX US	345.9	32.5561	-97.6697	20080727	9999	9999	0	0	0	
GHCND:USC00412096	CRESSON 3 NW TX US	345.9	32.5561	-97.6697	20080728	9999	9999	0	0	0	
GHCND:USC00412096	CRESSON 3 NW TX US	345.9	32.5561	-97.6697	20080729	9999	9999	0	0	0	
GHCND:USC00412096	CRESSON 3 NW TX US	345.9	32.5561	-97.6697	20080730	9999	9999	0	0	0	
GHCND:USC00412096	CRESSON 3 NW TX US	345.9	32.5561	-97.6697	20080731	9999	9999	76	0	0	
GHCND:USC00412096	CRESSON 3 NW TX US	345.9	32.5561	-97.6697	20080801	9999	9999	3	0	0	
GHCND:USC00412096	CRESSON 3 NW TX US	345.9	32.5561	-97.6697	20080802	9999	9999	0	0	0	
GHCND:USC00412096	CRESSON 3 NW TX US	345.9	32.5561	-97.6697	20080803	9999	9999	0	0	0	
GHCND:USC00412096	CRESSON 3 NW TX US	345.9	32.5561	-97.6697	20080804	9999	9999	0	0	0	
GHCND:USC00412096	CRESSON 3 NW TX US	345.9	32.5561	-97.6697	20080805	9999	9999	0	0	0	
GHCND:USC00412096	CRESSON 3 NW TX US	345.9	32.5561	-97.6697	20080806	9999	9999	18	0	0	
GHCND:USC00412096	CRESSON 3 NW TX US	345.9	32.5561	-97.6697	20080807	9999	9999	0	0	0	
GHCND:USC00412096	CRESSON 3 NW TX US	345.9	32.5561	-97.6697	20080808	9999	9999	0	0	0	
GHCND:USC00412096	CRESSON 3 NW TX US	345.9	32.5561	-97.6697	20080809	9999	9999	10	0	0	
GHCND:USC00412096	CRESSON 3 NW TX US	345.9	32.5561	-97.6697	20080810	9999	9999	0	0	0	
GHCND:USC00412096	CRESSON 3 NW TX US	345.9	32.5561	-97.6697	20080811	9999	9999	0	0	0	
GHCND:USC00412096	CRESSON 3 NW TX US	345.9	32.5561	-97.6697	20080812	9999	9999	0	0	0	
GHCND:USC00412096	CRESSON 3 NW TX US	345.9	32.5561	-97.6697	20080813	9999	9999	0	0	0	
GHCND:USC00412096	CRESSON 3 NW TX US	345.9	32.5561	-97.6697	20080814	9999	9999	0	0	0	
GHCND:USC00412096	CRESSON 3 NW TX US	345.9	32.5561	-97.6697	20080815	9999	9999	114	0	0	
GHCND:USC00412096	CRESSON 3 NW TX US	345.9	32.5561	-97.6697	20080816	9999	9999	46	0	0	
GHCND:USC00412096	CRESSON 3 NW TX US	345.9	32.5561	-97.6697	20080817	9999	9999	0	0	0	
GHCND:USC00412096	CRESSON 3 NW TX US	345.9	32.5561	-97.6697	20080818	9999	9999	25	0	0	
GHCND:USC00412096	CRESSON 3 NW TX US	345.9	32.5561	-97.6697	20080819	9999	9999	221	0	0	
GHCND:USC00412096	CRESSON 3 NW TX US	345.9	32.5561	-97.6697	20080820	9999	9999	368	0	0	
GHCND:USC00412096	CRESSON 3 NW TX US	345.9	32.5561	-97.6697	20080821	9999	9999	61	0	0	
GHCND:USC00412096	CRESSON 3 NW TX US	345.9	32.5561	-97.6697	20080822	9999	9999	0	0	0	
GHCND:USC00412096	CRESSON 3 NW TX US	345.9	32.5561	-97.6697	20080823	9999	9999	0	0	0	
GHCND:USC00412096	CRESSON 3 NW TX US	345.9	32.5561	-97.6697	20080824	9999	9999	0	0	0	
GHCND:USC00412096	CRESSON 3 NW TX US	345.9	32.5561	-97.6697	20080825	9999	9999	0	0	0	
GHCND:USC00412096	CRESSON 3 NW TX US	345.9	32.5561	-97.6697	20080826	9999	9999	0	0	0	
GHCND:USC00412096	CRESSON 3 NW TX US	345.9	32.5561	-97.6697	20080827	9999	9999	0	0	0	
GHCND:USC00412096	CRESSON 3 NW TX US	345.9	32.5561	-97.6697	20080828	9999	9999	0	0	0	
GHCND:USC00412096	CRESSON 3 NW TX US	345.9	32.5561	-97.6697	20080829	9999	9999	0	0	0	
GHCND:USC00412096	CRESSON 3 NW TX US	345.9	32.5561	-97.6697	20080830	9999	9999	0	0	0	
GHCND:USC00412096	CRESSON 3 NW TX US	345.9	32.5561	-97.6697	20080831	9999	9999	0	0	0	

STATION	STATION_NAME	ELEVATION	LATITUDE	LONGITUDE	DATE	DAPR	MDPR	PRCP	SNOW	SNWD
GHCND:USC00412096	CRESSON 3 NW TX US	345.9	32.5561	-97.6697	20080901	9999	9999	48	0	0
GHCND:USC00412096	CRESSON 3 NW TX US	345.9	32.5561	-97.6697	20080902	9999	9999	0	0	0
GHCND:USC00412096	CRESSON 3 NW TX US	345.9	32.5561	-97.6697	20080903	9999	9999	13	0	0
GHCND:USC00412096	CRESSON 3 NW TX US	345.9	32.5561	-97.6697	20080904	9999	9999	0	0	0
GHCND:USC00412096	CRESSON 3 NW TX US	345.9	32.5561	-97.6697	20080905	9999	9999	0	0	0
GHCND:USC00412096	CRESSON 3 NW TX US	345.9	32.5561	-97.6697	20080906	9999	9999	0	0	0
GHCND:USC00412096	CRESSON 3 NW TX US	345.9	32.5561	-97.6697	20080907	9999	9999	0	0	0
GHCND:USC00412096	CRESSON 3 NW TX US	345.9	32.5561	-97.6697	20080908	9999	9999	0	0	0
GHCND:USC00412096	CRESSON 3 NW TX US	345.9	32.5561	-97.6697	20080909	9999	9999	122	0	0
GHCND:USC00412096	CRESSON 3 NW TX US	345.9	32.5561	-97.6697	20080910	9999	9999	86	0	0
GHCND:USC00412096	CRESSON 3 NW TX US	345.9	32.5561	-97.6697	20080911	9999	9999	13	0	0
GHCND:USC00412096	CRESSON 3 NW TX US	345.9	32.5561	-97.6697	20080912	9999	9999	0	0	0
GHCND:USC00412096	CRESSON 3 NW TX US	345.9	32.5561	-97.6697	20080913	9999	9999	0	0	0
GHCND:USC00412096	CRESSON 3 NW TX US	345.9	32.5561	-97.6697	20080914	9999	9999	46	0	0
GHCND:USC00412096	CRESSON 3 NW TX US	345.9	32.5561	-97.6697	20080915	9999	9999	0	0	0
GHCND:USC00412096	CRESSON 3 NW TX US	345.9	32.5561	-97.6697	20080916	9999	9999	0	0	0
GHCND:USC00412096	CRESSON 3 NW TX US	345.9	32.5561	-97.6697	20080917	9999	9999	0	0	0
GHCND:USC00412096	CRESSON 3 NW TX US	345.9	32.5561	-97.6697	20080918	9999	9999	0	0	0
GHCND:USC00412096	CRESSON 3 NW TX US	345.9	32.5561	-97.6697	20080919	9999	9999	0	0	0
GHCND:USC00412096	CRESSON 3 NW TX US	345.9	32.5561	-97.6697	20080920	9999	9999	0	0	0
GHCND:USC00412096	CRESSON 3 NW TX US	345.9	32.5561	-97.6697	20080921	9999	9999	0	0	0
GHCND:USC00412096	CRESSON 3 NW TX US	345.9	32.5561	-97.6697	20080922	9999	9999	0	0	0
GHCND:USC00412096	CRESSON 3 NW TX US	345.9	32.5561	-97.6697	20080923	9999	9999	0	0	0
GHCND:USC00412096	CRESSON 3 NW TX US	345.9	32.5561	-97.6697	20080924	9999	9999	0	0	0
GHCND:USC00412096	CRESSON 3 NW TX US	345.9	32.5561	-97.6697	20080925	9999	9999	0	0	0
GHCND:USC00412096	CRESSON 3 NW TX US	345.9	32.5561	-97.6697	20080926	9999	9999	0	0	0
GHCND:USC00412096	CRESSON 3 NW TX US	345.9	32.5561	-97.6697	20080927	9999	9999	0	0	0
GHCND:USC00412096	CRESSON 3 NW TX US	345.9	32.5561	-97.6697	20080928	9999	9999	0	0	0
GHCND:USC00412096	CRESSON 3 NW TX US	345.9	32.5561	-97.6697	20080929	9999	9999	0	0	0
GHCND:USC00412096	CRESSON 3 NW TX US	345.9	32.5561	-97.6697	20080930	9999	9999	0	0	0
GHCND:USC00412096	CRESSON 3 NW TX US	345.9	32.5561	-97.6697	20081001	9999	9999	0	0	0
GHCND:USC00412096	CRESSON 3 NW TX US	345.9	32.5561	-97.6697	20081002	9999	9999	0	0	0
GHCND:USC00412096	CRESSON 3 NW TX US	345.9	32.5561	-97.6697	20081003	9999	9999	0	0	0
GHCND:USC00412096	CRESSON 3 NW TX US	345.9	32.5561	-97.6697	20081004	9999	9999	0	0	0
GHCND:USC00412096	CRESSON 3 NW TX US	345.9	32.5561	-97.6697	20081005	9999	9999	0	0	0
GHCND:USC00412096	CRESSON 3 NW TX US	345.9	32.5561	-97.6697	20081006	9999	9999	163	0	0
GHCND:USC00412096	CRESSON 3 NW TX US	345.9	32.5561	-97.6697	20081007	9999	9999	15	0	0
GHCND:USC00412096	CRESSON 3 NW TX US	345.9	32.5561	-97.6697	20081008	9999	9999	0	0	0
GHCND:USC00412096	CRESSON 3 NW TX US	345.9	32.5561	-97.6697	20081009	9999	9999	0	0	0
GHCND:USC00412096	CRESSON 3 NW TX US	345.9	32.5561	-97.6697	20081010	9999	9999	0	0	0
GHCND:USC00412096	CRESSON 3 NW TX US	345.9	32.5561	-97.6697	20081011	9999	9999	0	0	0











STATION	STATION_NAME	ELEVATION	LATITUDE	LONGITUDE	DATE	DAPR	MDPR	PRCP	SNOW	SNWD
GHCND:USC00412096	CRESSON 3 NW TX US	345.9	32.5561	-97.6697	20090325	9999	9999	0	0	0
GHCND:USC00412096	CRESSON 3 NW TX US	345.9	32.5561	-97.6697	20090326	9999	9999	124	0	0
GHCND:USC00412096	CRESSON 3 NW TX US	345.9	32.5561	-97.6697	20090327	9999	9999	0	0	0
GHCND:USC00412096	CRESSON 3 NW TX US	345.9	32.5561	-97.6697	20090328	9999	9999	0	0	0
GHCND:USC00412096	CRESSON 3 NW TX US	345.9	32.5561	-97.6697	20090329	9999	9999	0	0	0
GHCND:USC00412096	CRESSON 3 NW TX US	345.9	32.5561	-97.6697	20090330	9999	9999	0	0	0
GHCND:USC00412096	CRESSON 3 NW TX US	345.9	32.5561	-97.6697	20090331	9999	9999	5	0	0
GHCND:USC00412096	CRESSON 3 NW TX US	345.9	32.5561	-97.6697	20090401	9999	9999	0	0	0
GHCND:USC00412096	CRESSON 3 NW TX US	345.9	32.5561	-97.6697	20090402	9999	9999	0	0	0
GHCND:USC00412096	CRESSON 3 NW TX US	345.9	32.5561	-97.6697	20090403	9999	9999	0	0	0
GHCND:USC00412096	CRESSON 3 NW TX US	345.9	32.5561	-97.6697	20090404	9999	9999	0	0	0
GHCND:USC00412096	CRESSON 3 NW TX US	345.9	32.5561	-97.6697	20090405	9999	9999	0	0	0
GHCND:USC00412096	CRESSON 3 NW TX US	345.9	32.5561	-97.6697	20090406	9999	9999	0	0	0
GHCND:USC00412096	CRESSON 3 NW TX US	345.9	32.5561	-97.6697	20090407	9999	9999	0	0	0
GHCND:USC00412096	CRESSON 3 NW TX US	345.9	32.5561	-97.6697	20090408	9999	9999	0	0	0
GHCND:USC00412096	CRESSON 3 NW TX US	345.9	32.5561	-97.6697	20090409	9999	9999	0	0	0
GHCND:USC00412096	CRESSON 3 NW TX US	345.9	32.5561	-97.6697	20090410	9999	9999	0	0	0
GHCND:USC00412096	CRESSON 3 NW TX US	345.9	32.5561	-97.6697	20090411	9999	9999	0	0	0
GHCND:USC00412096	CRESSON 3 NW TX US	345.9	32.5561	-97.6697	20090412	9999	9999	211	0	0
GHCND:USC00412096	CRESSON 3 NW TX US	345.9	32.5561	-97.6697	20090413	9999	9999	0	0	0
GHCND:USC00412096	CRESSON 3 NW TX US	345.9	32.5561	-97.6697	20090414	9999	9999	0	0	0
GHCND:USC00412096	CRESSON 3 NW TX US	345.9	32.5561	-97.6697	20090415	9999	9999	0	0	0
GHCND:USC00412096	CRESSON 3 NW TX US	345.9	32.5561	-97.6697	20090416	9999	9999	0	0	0
GHCND:USC00412096	CRESSON 3 NW TX US	345.9	32.5561	-97.6697	20090417	9999	9999	0	0	0
GHCND:USC00412096	CRESSON 3 NW TX US	345.9	32.5561	-97.6697	20090418	9999	9999	234	0	0
GHCND:USC00412096	CRESSON 3 NW TX US	345.9	32.5561	-97.6697	20090419	9999	9999	0	0	0
GHCND:USC00412096	CRESSON 3 NW TX US	345.9	32.5561	-97.6697	20090420	9999	9999	0	0	0
GHCND:USC00412096	CRESSON 3 NW TX US	345.9	32.5561	-97.6697	20090421	9999	9999	0	0	0
GHCND:USC00412096	CRESSON 3 NW TX US	345.9	32.5561	-97.6697	20090422	9999	9999	0	0	0
GHCND:USC00412096	CRESSON 3 NW TX US	345.9	32.5561	-97.6697	20090423	9999	9999	0	0	0
GHCND:USC00412096	CRESSON 3 NW TX US	345.9	32.5561	-97.6697	20090424	9999	9999	0	0	0
GHCND:USC00412096	CRESSON 3 NW TX US	345.9	32.5561	-97.6697	20090425	9999	9999	0	0	0
GHCND:USC00412096	CRESSON 3 NW TX US	345.9	32.5561	-97.6697	20090426	9999	9999	0	0	0
GHCND:USC00412096	CRESSON 3 NW TX US	345.9	32.5561	-97.6697	20090427	9999	9999	132	0	0
GHCND:USC00412096	CRESSON 3 NW TX US	345.9	32.5561	-97.6697	20090428	9999	9999	157	0	0
GHCND:USC00412096	CRESSON 3 NW TX US	345.9	32.5561	-97.6697	20090429	9999	9999	18	0	0
GHCND:USC00412096	CRESSON 3 NW TX US	345.9	32.5561	-97.6697	20090430	9999	9999	18	0	0
GHCND:USC00412096	CRESSON 3 NW TX US	345.9	32.5561	-97.6697	20090501	9999	9999	0	0	0
GHCND:USC00412096	CRESSON 3 NW TX US	345.9	32.5561	-97.6697	20090502	9999	9999	0	0	0
GHCND:USC00412096	CRESSON 3 NW TX US	345.9	32.5561	-97.6697	20090503	9999	9999	338	0	0
GHCND:USC00412096	CRESSON 3 NW TX US	345.9	32.5561	-97.6697	20090504	9999	9999	0	0	0

STATION	STATION_NAME	ELEVATION	LATITUDE	LONGITUDE	DATE	DAPR	MDPR	PRCP	SNOW	SNWD	
GHCND:USC00412096	CRESSON 3 NW TX US	345.9	32.5561	-97.6697	20090505	9999	9999	0	0	0	
GHCND:USC00412096	CRESSON 3 NW TX US	345.9	32.5561	-97.6697	20090506	9999	9999	5	0	0	
GHCND:USC00412096	CRESSON 3 NW TX US	345.9	32.5561	-97.6697	20090507	9999	9999	8	0	0	
GHCND:USC00412096	CRESSON 3 NW TX US	345.9	32.5561	-97.6697	20090508	9999	9999	0	0	0	
GHCND:USC00412096	CRESSON 3 NW TX US	345.9	32.5561	-97.6697	20090509	9999	9999	0	0	0	
GHCND:USC00412096	CRESSON 3 NW TX US	345.9	32.5561	-97.6697	20090510	9999	9999	0	0	0	
GHCND:USC00412096	CRESSON 3 NW TX US	345.9	32.5561	-97.6697	20090511	9999	9999	10	0	0	
GHCND:USC00412096	CRESSON 3 NW TX US	345.9	32.5561	-97.6697	20090512	9999	9999	0	0	0	
GHCND:USC00412096	CRESSON 3 NW TX US	345.9	32.5561	-97.6697	20090513	9999	9999	0	0	0	
GHCND:USC00412096	CRESSON 3 NW TX US	345.9	32.5561	-97.6697	20090514	9999	9999	8	0	0	
GHCND:USC00412096	CRESSON 3 NW TX US	345.9	32.5561	-97.6697	20090515	9999	9999	25	0	0	
GHCND:USC00412096	CRESSON 3 NW TX US	345.9	32.5561	-97.6697	20090516	9999	9999	107	0	0	
GHCND:USC00412096	CRESSON 3 NW TX US	345.9	32.5561	-97.6697	20090517	9999	9999	89	0	0	
GHCND:USC00412096	CRESSON 3 NW TX US	345.9	32.5561	-97.6697	20090518	9999	9999	0	0	0	
GHCND:USC00412096	CRESSON 3 NW TX US	345.9	32.5561	-97.6697	20090519	9999	9999	0	0	0	
GHCND:USC00412096	CRESSON 3 NW TX US	345.9	32.5561	-97.6697	20090520	9999	9999	0	0	0	
GHCND:USC00412096	CRESSON 3 NW TX US	345.9	32.5561	-97.6697	20090521	9999	9999	0	0	0	
GHCND:USC00412096	CRESSON 3 NW TX US	345.9	32.5561	-97.6697	20090522	9999	9999	0	0	0	
GHCND:USC00412096	CRESSON 3 NW TX US	345.9	32.5561	-97.6697	20090523	9999	9999	0	0	0	
GHCND:USC00412096	CRESSON 3 NW TX US	345.9	32.5561	-97.6697	20090524	9999	9999	30	0	0	
GHCND:USC00412096	CRESSON 3 NW TX US	345.9	32.5561	-97.6697	20090525	9999	9999	0	0	0	
GHCND:USC00412096	CRESSON 3 NW TX US	345.9	32.5561	-97.6697	20090526	9999	9999	0	0	0	
GHCND:USC00412096	CRESSON 3 NW TX US	345.9	32.5561	-97.6697	20090527	9999	9999	109	0	0	
GHCND:USC00412096	CRESSON 3 NW TX US	345.9	32.5561	-97.6697	20090528	9999	9999	0	0	0	
GHCND:USC00412096	CRESSON 3 NW TX US	345.9	32.5561	-97.6697	20090529	9999	9999	0	0	0	
GHCND:USC00412096	CRESSON 3 NW TX US	345.9	32.5561	-97.6697	20090530	9999	9999	0	0	0	
GHCND:USC00412096	CRESSON 3 NW TX US	345.9	32.5561	-97.6697	20090531	9999	9999	0	0	0	
GHCND:USC00412096	CRESSON 3 NW TX US	345.9	32.5561	-97.6697	20090601	9999	9999	0	0	9999	
GHCND:USC00412096	CRESSON 3 NW TX US	345.9	32.5561	-97.6697	20090602	9999	9999	23	0	0	
GHCND:USC00412096	CRESSON 3 NW TX US	345.9	32.5561	-97.6697	20090603	9999	9999	335	0	0	
GHCND:USC00412096	CRESSON 3 NW TX US	345.9	32.5561	-97.6697	20090604	9999	9999	0	0	0	
GHCND:USC00412096	CRESSON 3 NW TX US	345.9	32.5561	-97.6697	20090605	9999	9999	0	0	0	
GHCND:USC00412096	CRESSON 3 NW TX US	345.9	32.5561	-97.6697	20090606	9999	9999	0	0	0	
GHCND:USC00412096	CRESSON 3 NW TX US	345.9	32.5561	-97.6697	20090607	9999	9999	0	0	0	
GHCND:USC00412096	CRESSON 3 NW TX US	345.9	32.5561	-97.6697	20090608	9999	9999	0	0	0	
GHCND:USC00412096	CRESSON 3 NW TX US	345.9	32.5561	-97.6697	20090609	9999	9999	0	0	0	
GHCND:USC00412096	CRESSON 3 NW TX US	345.9	32.5561	-97.6697	20090610	9999	9999	0	0	0	
GHCND:USC00412096	CRESSON 3 NW TX US	345.9	32.5561	-97.6697	20090611	9999	9999	173	0	0	
GHCND:USC00412096	CRESSON 3 NW TX US	345.9	32.5561	-97.6697	20090612	9999	9999	3	0	0	
GHCND:USC00412096	CRESSON 3 NW TX US	345.9	32.5561	-97.6697	20090613	9999	9999	678	0	0	
GHCND:USC00412096	CRESSON 3 NW TX US	345.9	32.5561	-97.6697	20090614	9999	9999	0	0	0	



STATION	STATION_NAME	ELEVATION	LATITUDE	LONGITUDE	DATE	DAPR	MDPR	PRCP	SNOW	SNWD
GHCND:USC00412096	CRESSON 3 NW TX US	345.9	32.5561	-97.6697	20090726	9999	9999	0	0	0
GHCND:USC00412096	CRESSON 3 NW TX US	345.9	32.5561	-97.6697	20090727	9999	9999	18	0	0
GHCND:USC00412096	CRESSON 3 NW TX US	345.9	32.5561	-97.6697	20090728	9999	9999	5	0	0
GHCND:USC00412096	CRESSON 3 NW TX US	345.9	32.5561	-97.6697	20090729	9999	9999	8	0	0
GHCND:USC00412096	CRESSON 3 NW TX US	345.9	32.5561	-97.6697	20090730	9999	9999	163	0	0
GHCND:USC00412096	CRESSON 3 NW TX US	345.9	32.5561	-97.6697	20090731	9999	9999	0	0	0
GHCND:USC00412096	CRESSON 3 NW TX US	345.9	32.5561	-97.6697	20090801	9999	9999	305	0	0
GHCND:USC00412096	CRESSON 3 NW TX US	345.9	32.5561	-97.6697	20090802	9999	9999	53	0	0
GHCND:USC00412096	CRESSON 3 NW TX US	345.9	32.5561	-97.6697	20090803	9999	9999	0	0	0
GHCND:USC00412096	CRESSON 3 NW TX US	345.9	32.5561	-97.6697	20090804	9999	9999	0	0	0
GHCND:USC00412096	CRESSON 3 NW TX US	345.9	32.5561	-97.6697	20090805	9999	9999	0	0	0
GHCND:USC00412096	CRESSON 3 NW TX US	345.9	32.5561	-97.6697	20090806	9999	9999	0	0	0
GHCND:USC00412096	CRESSON 3 NW TX US	345.9	32.5561	-97.6697	20090807	9999	9999	0	0	0
GHCND:USC00412096	CRESSON 3 NW TX US	345.9	32.5561	-97.6697	20090808	9999	9999	0	0	0
GHCND:USC00412096	CRESSON 3 NW TX US	345.9	32.5561	-97.6697	20090809	9999	9999	0	0	0
GHCND:USC00412096	CRESSON 3 NW TX US	345.9	32.5561	-97.6697	20090810	9999	9999	0	0	0
GHCND:USC00412096	CRESSON 3 NW TX US	345.9	32.5561	-97.6697	20090811	9999	9999	0	0	0
GHCND:USC00412096	CRESSON 3 NW TX US	345.9	32.5561	-97.6697	20090812	9999	9999	0	0	0
GHCND:USC00412096	CRESSON 3 NW TX US	345.9	32.5561	-97.6697	20090813	9999	9999	0	0	0
GHCND:USC00412096	CRESSON 3 NW TX US	345.9	32.5561	-97.6697	20090814	9999	9999	0	0	0
GHCND:USC00412096	CRESSON 3 NW TX US	345.9	32.5561	-97.6697	20090815	9999	9999	33	0	0
GHCND:USC00412096	CRESSON 3 NW TX US	345.9	32.5561	-97.6697	20090816	9999	9999	0	0	0
GHCND:USC00412096	CRESSON 3 NW TX US	345.9	32.5561	-97.6697	20090817	9999	9999	0	0	0
GHCND:USC00412096	CRESSON 3 NW TX US	345.9	32.5561	-97.6697	20090818	9999	9999	0	0	0
GHCND:USC00412096	CRESSON 3 NW TX US	345.9	32.5561	-97.6697	20090819	9999	9999	0	0	0
GHCND:USC00412096	CRESSON 3 NW TX US	345.9	32.5561	-97.6697	20090820	9999	9999	0	0	0
GHCND:USC00412096	CRESSON 3 NW TX US	345.9	32.5561	-97.6697	20090821	9999	9999	0	0	0
GHCND:USC00412096	CRESSON 3 NW TX US	345.9	32.5561	-97.6697	20090822	9999	9999	119	0	0
GHCND:USC00412096	CRESSON 3 NW TX US	345.9	32.5561	-97.6697	20090823	9999	9999	0	0	0
GHCND:USC00412096	CRESSON 3 NW TX US	345.9	32.5561	-97.6697	20090824	9999	9999	0	0	0
GHCND:USC00412096	CRESSON 3 NW TX US	345.9	32.5561	-97.6697	20090825	9999	9999	0	0	0
GHCND:USC00412096	CRESSON 3 NW TX US	345.9	32.5561	-97.6697	20090826	9999	9999	0	0	0
GHCND:USC00412096	CRESSON 3 NW TX US	345.9	32.5561	-97.6697	20090827	9999	9999	33	0	0
GHCND:USC00412096	CRESSON 3 NW TX US	345.9	32.5561	-97.6697	20090828	9999	9999	13	0	0
GHCND:USC00412096	CRESSON 3 NW TX US	345.9	32.5561	-97.6697	20090829	9999	9999	0	0	0
GHCND:USC00412096	CRESSON 3 NW TX US	345.9	32.5561	-97.6697	20090830	9999	9999	0	0	0
GHCND:USC00412096	CRESSON 3 NW TX US	345.9	32.5561	-97.6697	20090831	9999	9999	0	0	0
GHCND:USC00412096	CRESSON 3 NW TX US	345.9	32.5561	-97.6697	20090901	9999	9999	0	0	0
GHCND:USC00412096	CRESSON 3 NW TX US	345.9	32.5561	-97.6697	20090902	9999	9999	0	0	0
GHCND:USC00412096	CRESSON 3 NW TX US	345.9	32.5561	-97.6697	20090903	9999	9999	0	0	0
GHCND:USC00412096	CRESSON 3 NW TX US	345.9	32.5561	-97.6697	20090904	9999	9999	185	0	0

STATION	STATION_NAME	ELEVATION	LATITUDE	LONGITUDE	DATE	DAPR	MDPR	PRCP	SNOW	SNWD
GHCND:USC00412096	CRESSON 3 NW TX US	345.9	32.5561	-97.6697	20090905	9999	9999	18	0	0
GHCND:USC00412096	CRESSON 3 NW TX US	345.9	32.5561	-97.6697	20090906	9999	9999	0	0	0
GHCND:USC00412096	CRESSON 3 NW TX US	345.9	32.5561	-97.6697	20090907	9999	9999	0	0	0
GHCND:USC00412096	CRESSON 3 NW TX US	345.9	32.5561	-97.6697	20090908	9999	9999	0	0	0
GHCND:USC00412096	CRESSON 3 NW TX US	345.9	32.5561	-97.6697	20090909	9999	9999	0	0	0
GHCND:USC00412096	CRESSON 3 NW TX US	345.9	32.5561	-97.6697	20090910	9999	9999	0	0	0
GHCND:USC00412096	CRESSON 3 NW TX US	345.9	32.5561	-97.6697	20090911	9999	9999	3	0	0
GHCND:USC00412096	CRESSON 3 NW TX US	345.9	32.5561	-97.6697	20090912	9999	9999	508	0	0
GHCND:USC00412096	CRESSON 3 NW TX US	345.9	32.5561	-97.6697	20090913	9999	9999	744	0	0
GHCND:USC00412096	CRESSON 3 NW TX US	345.9	32.5561	-97.6697	20090914	9999	9999	193	0	0
GHCND:USC00412096	CRESSON 3 NW TX US	345.9	32.5561	-97.6697	20090915	9999	9999	13	0	0
GHCND:USC00412096	CRESSON 3 NW TX US	345.9	32.5561	-97.6697	20090916	9999	9999	0	0	0
GHCND:USC00412096	CRESSON 3 NW TX US	345.9	32.5561	-97.6697	20090917	9999	9999	51	0	0
GHCND:USC00412096	CRESSON 3 NW TX US	345.9	32.5561	-97.6697	20090918	9999	9999	58	0	0
GHCND:USC00412096	CRESSON 3 NW TX US	345.9	32.5561	-97.6697	20090919	9999	9999	0	0	0
GHCND:USC00412096	CRESSON 3 NW TX US	345.9	32.5561	-97.6697	20090920	9999	9999	0	0	0
GHCND:USC00412096	CRESSON 3 NW TX US	345.9	32.5561	-97.6697	20090921	9999	9999	0	0	0
GHCND:USC00412096	CRESSON 3 NW TX US	345.9	32.5561	-97.6697	20090922	9999	9999	351	0	0
GHCND:USC00412096	CRESSON 3 NW TX US	345.9	32.5561	-97.6697	20090923	9999	9999	43	0	0
GHCND:USC00412096	CRESSON 3 NW TX US	345.9	32.5561	-97.6697	20090924	9999	9999	0	0	0
GHCND:USC00412096	CRESSON 3 NW TX US	345.9	32.5561	-97.6697	20090925	9999	9999	0	0	0
GHCND:USC00412096	CRESSON 3 NW TX US	345.9	32.5561	-97.6697	20090926	9999	9999	0	0	0
GHCND:USC00412096	CRESSON 3 NW TX US	345.9	32.5561	-97.6697	20090927	9999	9999	0	0	0
GHCND:USC00412096	CRESSON 3 NW TX US	345.9	32.5561	-97.6697	20090928	9999	9999	0	0	0
GHCND:USC00412096	CRESSON 3 NW TX US	345.9	32.5561	-97.6697	20090929	9999	9999	0	0	0
GHCND:USC00412096	CRESSON 3 NW TX US	345.9	32.5561	-97.6697	20090930	9999	9999	0	0	0
GHCND:USC00412096	CRESSON 3 NW TX US	345.9	32.5561	-97.6697	20091001	9999	9999	10	0	0
GHCND:USC00412096	CRESSON 3 NW TX US	345.9	32.5561	-97.6697	20091002	9999	9999	305	0	0
GHCND:USC00412096	CRESSON 3 NW TX US	345.9	32.5561	-97.6697	20091003	9999	9999	0	0	0
GHCND:USC00412096	CRESSON 3 NW TX US	345.9	32.5561	-97.6697	20091004	9999	9999	302	0	0
GHCND:USC00412096	CRESSON 3 NW TX US	345.9	32.5561	-97.6697	20091005	9999	9999	8	0	0
GHCND:USC00412096	CRESSON 3 NW TX US	345.9	32.5561	-97.6697	20091006	9999	9999	0	0	0
GHCND:USC00412096	CRESSON 3 NW TX US	345.9	32.5561	-97.6697	20091007	9999	9999	0	0	0
GHCND:USC00412096	CRESSON 3 NW TX US	345.9	32.5561	-97.6697	20091008	9999	9999	5	0	0
GHCND:USC00412096	CRESSON 3 NW TX US	345.9	32.5561	-97.6697	20091009	9999	9999	508	0	0
GHCND:USC00412096	CRESSON 3 NW TX US	345.9	32.5561	-97.6697	20091010	9999	9999	15	0	0
GHCND:USC00412096	CRESSON 3 NW TX US	345.9	32.5561	-97.6697	20091011	9999	9999	8	0	0
GHCND:USC00412096	CRESSON 3 NW TX US	345.9	32.5561	-97.6697	20091012	9999	9999	58	0	0
GHCND:USC00412096	CRESSON 3 NW TX US	345.9	32.5561	-97.6697	20091013	9999	9999	94	0	0
GHCND:USC00412096	CRESSON 3 NW TX US	345.9	32.5561	-97.6697	20091014	9999	9999	38	0	0
GHCND:USC00412096	CRESSON 3 NW TX US	345.9	32.5561	-97.6697	20091015	9999	9999	5	0	0

STATION	STATION_NAME	ELEVATION	LATITUDE	LONGITUDE	DATE	DAPR	MDPR	PRCP	SNOW	SNWD	
GHCND:USC00412096	CRESSON 3 NW TX US	345.9	32.5561	-97.6697	20091016	9999	9999	0	0	0	
GHCND:USC00412096	CRESSON 3 NW TX US	345.9	32.5561	-97.6697	20091017	9999	9999	0	0	0	
GHCND:USC00412096	CRESSON 3 NW TX US	345.9	32.5561	-97.6697	20091018	9999	9999	0	0	0	
GHCND:USC00412096	CRESSON 3 NW TX US	345.9	32.5561	-97.6697	20091019	9999	9999	0	0	0	
GHCND:USC00412096	CRESSON 3 NW TX US	345.9	32.5561	-97.6697	20091020	9999	9999	0	0	0	
GHCND:USC00412096	CRESSON 3 NW TX US	345.9	32.5561	-97.6697	20091021	9999	9999	150	0	0	
GHCND:USC00412096	CRESSON 3 NW TX US	345.9	32.5561	-97.6697	20091022	9999	9999	782	0	0	
GHCND:USC00412096	CRESSON 3 NW TX US	345.9	32.5561	-97.6697	20091023	9999	9999	0	0	0	
GHCND:USC00412096	CRESSON 3 NW TX US	345.9	32.5561	-97.6697	20091024	9999	9999	0	0	0	
GHCND:USC00412096	CRESSON 3 NW TX US	345.9	32.5561	-97.6697	20091025	9999	9999	0	0	0	
GHCND:USC00412096	CRESSON 3 NW TX US	345.9	32.5561	-97.6697	20091026	9999	9999	140	0	0	
GHCND:USC00412096	CRESSON 3 NW TX US	345.9	32.5561	-97.6697	20091027	9999	9999	10	0	0	
GHCND:USC00412096	CRESSON 3 NW TX US	345.9	32.5561	-97.6697	20091028	9999	9999	0	0	0	
GHCND:USC00412096	CRESSON 3 NW TX US	345.9	32.5561	-97.6697	20091029	9999	9999	28	0	0	
GHCND:USC00412096	CRESSON 3 NW TX US	345.9	32.5561	-97.6697	20091030	9999	9999	373	0	0	
GHCND:USC00412096	CRESSON 3 NW TX US	345.9	32.5561	-97.6697	20091031	9999	9999	0	0	0	
GHCND:USC00412096	CRESSON 3 NW TX US	345.9	32.5561	-97.6697	20091101	9999	9999	0	0	0	
GHCND:USC00412096	CRESSON 3 NW TX US	345.9	32.5561	-97.6697	20091102	9999	9999	0	0	0	
GHCND:USC00412096	CRESSON 3 NW TX US	345.9	32.5561	-97.6697	20091103	9999	9999	0	0	0	
GHCND:USC00412096	CRESSON 3 NW TX US	345.9	32.5561	-97.6697	20091104	9999	9999	0	0	0	
GHCND:USC00412096	CRESSON 3 NW TX US	345.9	32.5561	-97.6697	20091105	9999	9999	0	0	0	
GHCND:USC00412096	CRESSON 3 NW TX US	345.9	32.5561	-97.6697	20091106	9999	9999	0	0	0	
GHCND:USC00412096	CRESSON 3 NW TX US	345.9	32.5561	-97.6697	20091107	9999	9999	0	0	0	
GHCND:USC00412096	CRESSON 3 NW TX US	345.9	32.5561	-97.6697	20091108	9999	9999	0	0	0	
GHCND:USC00412096	CRESSON 3 NW TX US	345.9	32.5561	-97.6697	20091109	9999	9999	0	0	0	
GHCND:USC00412096	CRESSON 3 NW TX US	345.9	32.5561	-97.6697	20091110	9999	9999	0	0	0	
GHCND:USC00412096	CRESSON 3 NW TX US	345.9	32.5561	-97.6697	20091111	9999	9999	0	0	0	
GHCND:USC00412096	CRESSON 3 NW TX US	345.9	32.5561	-97.6697	20091112	9999	9999	0	0	0	
GHCND:USC00412096	CRESSON 3 NW TX US	345.9	32.5561	-97.6697	20091113	9999	9999	0	0	0	
GHCND:USC00412096	CRESSON 3 NW TX US	345.9	32.5561	-97.6697	20091114	9999	9999	0	0	0	
GHCND:USC00412096	CRESSON 3 NW TX US	345.9	32.5561	-97.6697	20091115	9999	9999	0	0	0	
GHCND:USC00412096	CRESSON 3 NW TX US	345.9	32.5561	-97.6697	20091116	9999	9999	76	0	0	
GHCND:USC00412096	CRESSON 3 NW TX US	345.9	32.5561	-97.6697	20091117	9999	9999	0	0	0	
GHCND:USC00412096	CRESSON 3 NW TX US	345.9	32.5561	-97.6697	20091118	9999	9999	0	0	0	
GHCND:USC00412096	CRESSON 3 NW TX US	345.9	32.5561	-97.6697	20091119	9999	9999	0	0	0	
GHCND:USC00412096	CRESSON 3 NW TX US	345.9	32.5561	-97.6697	20091120	9999	9999	414	0	0	
GHCND:USC00412096	CRESSON 3 NW TX US	345.9	32.5561	-97.6697	20091121	9999	9999	20	0	0	
GHCND:USC00412096	CRESSON 3 NW TX US	345.9	32.5561	-97.6697	20091122	9999	9999	0	0	0	
GHCND:USC00412096	CRESSON 3 NW TX US	345.9	32.5561	-97.6697	20091123	9999	9999	0	0	0	
GHCND:USC00412096	CRESSON 3 NW TX US	345.9	32.5561	-97.6697	20091124	9999	9999	8	0	0	
GHCND:USC00412096	CRESSON 3 NW TX US	345.9	32.5561	-97.6697	20091125	9999	9999	0	0	0	



STATION	STATION_NAME	ELEVATION	LATITUDE	LONGITUDE	DATE	DAPR	MDPR	PRCP	SNOW	SNWD	
GHCND:USC00412096	CRESSON 3 NW TX US	345.9	32.5561	-97.6697	20091126	9999	9999	0	0	0	
GHCND:USC00412096	CRESSON 3 NW TX US	345.9	32.5561	-97.6697	20091127	9999	9999	0	0	0	
GHCND:USC00412096	CRESSON 3 NW TX US	345.9	32.5561	-97.6697	20091128	9999	9999	0	0	0	
GHCND:USC00412096	CRESSON 3 NW TX US	345.9	32.5561	-97.6697	20091129	9999	9999	0	0	0	
GHCND:USC00412096	CRESSON 3 NW TX US	345.9	32.5561	-97.6697	20091130	9999	9999	0	0	0	
GHCND:USC00412096	CRESSON 3 NW TX US	345.9	32.5561	-97.6697	20091201	9999	9999	0	0	0	
GHCND:USC00412096	CRESSON 3 NW TX US	345.9	32.5561	-97.6697	20091202	9999	9999	127	0	0	
GHCND:USC00412096	CRESSON 3 NW TX US	345.9	32.5561	-97.6697	20091203	9999	9999	0	0	0	
GHCND:USC00412096	CRESSON 3 NW TX US	345.9	32.5561	-97.6697	20091204	9999	9999	0	0	0	
GHCND:USC00412096	CRESSON 3 NW TX US	345.9	32.5561	-97.6697	20091205	9999	9999	0	0	0	
GHCND:USC00412096	CRESSON 3 NW TX US	345.9	32.5561	-97.6697	20091206	9999	9999	0	0	0	
GHCND:USC00412096	CRESSON 3 NW TX US	345.9	32.5561	-97.6697	20091207	9999	9999	0	0	0	
GHCND:USC00412096	CRESSON 3 NW TX US	345.9	32.5561	-97.6697	20091208	9999	9999	18	0	0	
GHCND:USC00412096	CRESSON 3 NW TX US	345.9	32.5561	-97.6697	20091209	9999	9999	0	0	0	
GHCND:USC00412096	CRESSON 3 NW TX US	345.9	32.5561	-97.6697	20091210	9999	9999	0	0	0	
GHCND:USC00412096	CRESSON 3 NW TX US	345.9	32.5561	-97.6697	20091211	9999	9999	0	0	0	
GHCND:USC00412096	CRESSON 3 NW TX US	345.9	32.5561	-97.6697	20091212	9999	9999	0	0	0	
GHCND:USC00412096	CRESSON 3 NW TX US	345.9	32.5561	-97.6697	20091213	9999	9999	0	0	0	
GHCND:USC00412096	CRESSON 3 NW TX US	345.9	32.5561	-97.6697	20091214	9999	9999	0	0	0	
GHCND:USC00412096	CRESSON 3 NW TX US	345.9	32.5561	-97.6697	20091215	9999	9999	0	0	0	
GHCND:USC00412096	CRESSON 3 NW TX US	345.9	32.5561	-97.6697	20091216	9999	9999	0	0	0	
GHCND:USC00412096	CRESSON 3 NW TX US	345.9	32.5561	-97.6697	20091217	9999	9999	0	0	0	
GHCND:USC00412096	CRESSON 3 NW TX US	345.9	32.5561	-97.6697	20091218	9999	9999	0	0	0	
GHCND:USC00412096	CRESSON 3 NW TX US	345.9	32.5561	-97.6697	20091219	9999	9999	0	0	0	
GHCND:USC00412096	CRESSON 3 NW TX US	345.9	32.5561	-97.6697	20091220	9999	9999	0	0	0	
GHCND:USC00412096	CRESSON 3 NW TX US	345.9	32.5561	-97.6697	20091221	9999	9999	0	0	0	
GHCND:USC00412096	CRESSON 3 NW TX US	345.9	32.5561	-97.6697	20091222	9999	9999	0	0	0	
GHCND:USC00412096	CRESSON 3 NW TX US	345.9	32.5561	-97.6697	20091223	9999	9999	0	0	0	
GHCND:USC00412096	CRESSON 3 NW TX US	345.9	32.5561	-97.6697	20091224	9999	9999	53	0	0	
GHCND:USC00412096	CRESSON 3 NW TX US	345.9	32.5561	-97.6697	20091225	9999	9999	5	0	0	
GHCND:USC00412096	CRESSON 3 NW TX US	345.9	32.5561	-97.6697	20091226	9999	9999	0	0	0	
GHCND:USC00412096	CRESSON 3 NW TX US	345.9	32.5561	-97.6697	20091227	9999	9999	0	0	0	
GHCND:USC00412096	CRESSON 3 NW TX US	345.9	32.5561	-97.6697	20091228	9999	9999	0	0	0	
GHCND:USC00412096	CRESSON 3 NW TX US	345.9	32.5561	-97.6697	20091229	9999	9999	0	0	0	
GHCND:USC00412096	CRESSON 3 NW TX US	345.9	32.5561	-97.6697	20091230	9999	9999	64	0	0	
GHCND:USC00412096	CRESSON 3 NW TX US	345.9	32.5561	-97.6697	20091231	9999	9999	0	0	0	
GHCND:USC00412096	CRESSON 3 NW TX US	345.9	32.5561	-97.6697	20100101	9999	9999	8	0	0	
GHCND:USC00412096	CRESSON 3 NW TX US	345.9	32.5561	-97.6697	20100102	9999	9999	0	0	0	
GHCND:USC00412096	CRESSON 3 NW TX US	345.9	32.5561	-97.6697	20100103	9999	9999	0	0	0	
GHCND:USC00412096	CRESSON 3 NW TX US	345.9	32.5561	-97.6697	20100104	9999	9999	0	0	0	
GHCND:USC00412096	CRESSON 3 NW TX US	345.9	32.5561	-97.6697	20100105	9999	9999	0	0	0	

STATION	STATION_NAME	ELEVATION	LATITUDE	LONGITUDE	DATE	DAPR	MDPR	PRCP	SNOW	SNWD	
GHCND:USC00412096	CRESSON 3 NW TX US	345.9	32.5561	-97.6697	20100106	9999	9999	0	0	0	
GHCND:USC00412096	CRESSON 3 NW TX US	345.9	32.5561	-97.6697	20100107	9999	9999	0	0	0	
GHCND:USC00412096	CRESSON 3 NW TX US	345.9	32.5561	-97.6697	20100108	9999	9999	0	0	0	
GHCND:USC00412096	CRESSON 3 NW TX US	345.9	32.5561	-97.6697	20100109	9999	9999	0	0	0	
GHCND:USC00412096	CRESSON 3 NW TX US	345.9	32.5561	-97.6697	20100110	9999	9999	0	0	0	
GHCND:USC00412096	CRESSON 3 NW TX US	345.9	32.5561	-97.6697	20100111	9999	9999	0	0	0	
GHCND:USC00412096	CRESSON 3 NW TX US	345.9	32.5561	-97.6697	20100112	9999	9999	0	0	0	
GHCND:USC00412096	CRESSON 3 NW TX US	345.9	32.5561	-97.6697	20100113	9999	9999	0	0	0	
GHCND:USC00412096	CRESSON 3 NW TX US	345.9	32.5561	-97.6697	20100114	9999	9999	0	0	0	
GHCND:USC00412096	CRESSON 3 NW TX US	345.9	32.5561	-97.6697	20100115	9999	9999	13	0	0	
GHCND:USC00412096	CRESSON 3 NW TX US	345.9	32.5561	-97.6697	20100116	9999	9999	0	0	0	
GHCND:USC00412096	CRESSON 3 NW TX US	345.9	32.5561	-97.6697	20100117	9999	9999	20	0	0	
GHCND:USC00412096	CRESSON 3 NW TX US	345.9	32.5561	-97.6697	20100118	9999	9999	0	0	0	
GHCND:USC00412096	CRESSON 3 NW TX US	345.9	32.5561	-97.6697	20100119	9999	9999	0	0	0	
GHCND:USC00412096	CRESSON 3 NW TX US	345.9	32.5561	-97.6697	20100120	9999	9999	0	0	0	
GHCND:USC00412096	CRESSON 3 NW TX US	345.9	32.5561	-97.6697	20100121	9999	9999	0	0	0	
GHCND:USC00412096	CRESSON 3 NW TX US	345.9	32.5561	-97.6697	20100122	9999	9999	0	0	0	
GHCND:USC00412096	CRESSON 3 NW TX US	345.9	32.5561	-97.6697	20100123	9999	9999	0	0	0	
GHCND:USC00412096	CRESSON 3 NW TX US	345.9	32.5561	-97.6697	20100124	9999	9999	43	0	0	
GHCND:USC00412096	CRESSON 3 NW TX US	345.9	32.5561	-97.6697	20100125	9999	9999	0	0	0	
GHCND:USC00412096	CRESSON 3 NW TX US	345.9	32.5561	-97.6697	20100126	9999	9999	0	0	0	
GHCND:USC00412096	CRESSON 3 NW TX US	345.9	32.5561	-97.6697	20100127	9999	9999	0	0	0	
GHCND:USC00412096	CRESSON 3 NW TX US	345.9	32.5561	-97.6697	20100128	9999	9999	0	0	0	
GHCND:USC00412096	CRESSON 3 NW TX US	345.9	32.5561	-97.6697	20100129	9999	9999	597	0	0	
GHCND:USC00412096	CRESSON 3 NW TX US	345.9	32.5561	-97.6697	20100130	9999	9999	18	0	0	
GHCND:USC00412096	CRESSON 3 NW TX US	345.9	32.5561	-97.6697	20100131	9999	9999	0	0	0	
GHCND:USC00412096	CRESSON 3 NW TX US	345.9	32.5561	-97.6697	20100201	9999	9999	0	0	0	
GHCND:USC00412096	CRESSON 3 NW TX US	345.9	32.5561	-97.6697	20100202	9999	9999	0	0	0	
GHCND:USC00412096	CRESSON 3 NW TX US	345.9	32.5561	-97.6697	20100203	9999	9999	0	0	0	
GHCND:USC00412096	CRESSON 3 NW TX US	345.9	32.5561	-97.6697	20100204	9999	9999	107	0	0	
GHCND:USC00412096	CRESSON 3 NW TX US	345.9	32.5561	-97.6697	20100205	9999	9999	15	0	0	
GHCND:USC00412096	CRESSON 3 NW TX US	345.9	32.5561	-97.6697	20100206	9999	9999	0	0	0	
GHCND:USC00412096	CRESSON 3 NW TX US	345.9	32.5561	-97.6697	20100207	9999	9999	0	0	0	
GHCND:USC00412096	CRESSON 3 NW TX US	345.9	32.5561	-97.6697	20100208	9999	9999	66	0	0	
GHCND:USC00412096	CRESSON 3 NW TX US	345.9	32.5561	-97.6697	20100209	9999	9999	127	0	0	
GHCND:USC00412096	CRESSON 3 NW TX US	345.9	32.5561	-97.6697	20100210	9999	9999	0	0	0	
GHCND:USC00412096	CRESSON 3 NW TX US	345.9	32.5561	-97.6697	20100211	9999	9999	102	0	0	
GHCND:USC00412096	CRESSON 3 NW TX US	345.9	32.5561	-97.6697	20100212	9999	9999	157	0	0	
GHCND:USC00412096	CRESSON 3 NW TX US	345.9	32.5561	-97.6697	20100213	9999	9999	0	0	0	
GHCND:USC00412096	CRESSON 3 NW TX US	345.9	32.5561	-97.6697	20100214	9999	9999	0	0	0	
GHCND:USC00412096	CRESSON 3 NW TX US	345.9	32.5561	-97.6697	20100215	9999	9999	0	0	0	

STATION	STATION_NAME	ELEVATION	LATITUDE	LONGITUDE	DATE	DAPR	MDPR	PRCP	SNOW	SNWD	
GHCND:USC00412096	CRESSON 3 NW TX US	345.9	32.5561	-97.6697	20100216	9999	9999	0	0	0	
GHCND:USC00412096	CRESSON 3 NW TX US	345.9	32.5561	-97.6697	20100217	9999	9999	0	0	0	
GHCND:USC00412096	CRESSON 3 NW TX US	345.9	32.5561	-97.6697	20100218	9999	9999	0	0	0	
GHCND:USC00412096	CRESSON 3 NW TX US	345.9	32.5561	-97.6697	20100219	9999	9999	0	0	0	
GHCND:USC00412096	CRESSON 3 NW TX US	345.9	32.5561	-97.6697	20100220	9999	9999	0	0	0	
GHCND:USC00412096	CRESSON 3 NW TX US	345.9	32.5561	-97.6697	20100221	9999	9999	8	0	0	
GHCND:USC00412096	CRESSON 3 NW TX US	345.9	32.5561	-97.6697	20100222	9999	9999	0	0	0	
GHCND:USC00412096	CRESSON 3 NW TX US	345.9	32.5561	-97.6697	20100223	9999	9999	0	0	0	
GHCND:USC00412096	CRESSON 3 NW TX US	345.9	32.5561	-97.6697	20100224	9999	9999	23	0	0	
GHCND:USC00412096	CRESSON 3 NW TX US	345.9	32.5561	-97.6697	20100225	9999	9999	0	0	0	
GHCND:USC00412096	CRESSON 3 NW TX US	345.9	32.5561	-97.6697	20100226	9999	9999	0	0	0	
GHCND:USC00412096	CRESSON 3 NW TX US	345.9	32.5561	-97.6697	20100227	9999	9999	0	0	0	
GHCND:USC00412096	CRESSON 3 NW TX US	345.9	32.5561	-97.6697	20100228	9999	9999	0	0	0	
GHCND:USC00412096	CRESSON 3 NW TX US	345.9	32.5561	-97.6697	20100301	9999	9999	109	0	0	
GHCND:USC00412096	CRESSON 3 NW TX US	345.9	32.5561	-97.6697	20100302	9999	9999	53	0	0	
GHCND:USC00412096	CRESSON 3 NW TX US	345.9	32.5561	-97.6697	20100303	9999	9999	0	0	0	
GHCND:USC00412096	CRESSON 3 NW TX US	345.9	32.5561	-97.6697	20100304	9999	9999	0	0	0	
GHCND:USC00412096	CRESSON 3 NW TX US	345.9	32.5561	-97.6697	20100305	9999	9999	0	0	0	
GHCND:USC00412096	CRESSON 3 NW TX US	345.9	32.5561	-97.6697	20100306	9999	9999	0	0	0	
GHCND:USC00412096	CRESSON 3 NW TX US	345.9	32.5561	-97.6697	20100307	9999	9999	33	0	0	
GHCND:USC00412096	CRESSON 3 NW TX US	345.9	32.5561	-97.6697	20100308	9999	9999	64	0	0	
GHCND:USC00412096	CRESSON 3 NW TX US	345.9	32.5561	-97.6697	20100309	9999	9999	97	0	0	
GHCND:USC00412096	CRESSON 3 NW TX US	345.9	32.5561	-97.6697	20100310	9999	9999	0	0	0	
GHCND:USC00412096	CRESSON 3 NW TX US	345.9	32.5561	-97.6697	20100311	9999	9999	0	0	0	
GHCND:USC00412096	CRESSON 3 NW TX US	345.9	32.5561	-97.6697	20100312	9999	9999	0	0	0	
GHCND:USC00412096	CRESSON 3 NW TX US	345.9	32.5561	-97.6697	20100313	9999	9999	0	0	0	
GHCND:USC00412096	CRESSON 3 NW TX US	345.9	32.5561	-97.6697	20100314	9999	9999	0	0	0	
GHCND:USC00412096	CRESSON 3 NW TX US	345.9	32.5561	-97.6697	20100315	9999	9999	0	0	0	
GHCND:USC00412096	CRESSON 3 NW TX US	345.9	32.5561	-97.6697	20100316	9999	9999	160	0	0	
GHCND:USC00412096	CRESSON 3 NW TX US	345.9	32.5561	-97.6697	20100317	9999	9999	5	0	0	
GHCND:USC00412096	CRESSON 3 NW TX US	345.9	32.5561	-97.6697	20100318	9999	9999	0	0	0	
GHCND:USC00412096	CRESSON 3 NW TX US	345.9	32.5561	-97.6697	20100319	9999	9999	0	0	0	
GHCND:USC00412096	CRESSON 3 NW TX US	345.9	32.5561	-97.6697	20100320	9999	9999	272	0	0	
GHCND:USC00412096	CRESSON 3 NW TX US	345.9	32.5561	-97.6697	20100321	9999	9999	0	0	0	
GHCND:USC00412096	CRESSON 3 NW TX US	345.9	32.5561	-97.6697	20100322	9999	9999	0	0	0	
GHCND:USC00412096	CRESSON 3 NW TX US	345.9	32.5561	-97.6697	20100323	9999	9999	0	0	0	
GHCND:USC00412096	CRESSON 3 NW TX US	345.9	32.5561	-97.6697	20100324	9999	9999	0	0	0	
GHCND:USC00412096	CRESSON 3 NW TX US	345.9	32.5561	-97.6697	20100325	9999	9999	180	0	0	
GHCND:USC00412096	CRESSON 3 NW TX US	345.9	32.5561	-97.6697	20100326	9999	9999	0	0	0	
GHCND:USC00412096	CRESSON 3 NW TX US	345.9	32.5561	-97.6697	20100327	9999	9999	0	0	0	
GHCND:USC00412096	CRESSON 3 NW TX US	345.9	32.5561	-97.6697	20100328	9999	9999	0	0	0	

STATION	STATION_NAME	ELEVATION	LATITUDE	LONGITUDE	DATE	DAPR	MDPR	PRCP	SNOW	SNWD	
GHCND:USC00412096	CRESSON 3 NW TX US	345.9	32.5561	-97.6697	20100329	9999	9999	0	0	0	
GHCND:USC00412096	CRESSON 3 NW TX US	345.9	32.5561	-97.6697	20100330	9999	9999	0	0	0	
GHCND:USC00412096	CRESSON 3 NW TX US	345.9	32.5561	-97.6697	20100331	9999	9999	0	0	0	
GHCND:USC00412096	CRESSON 3 NW TX US	345.9	32.5561	-97.6697	20100401	9999	9999	0	0	0	
GHCND:USC00412096	CRESSON 3 NW TX US	345.9	32.5561	-97.6697	20100402	9999	9999	18	0	0	
GHCND:USC00412096	CRESSON 3 NW TX US	345.9	32.5561	-97.6697	20100403	9999	9999	10	0	0	
GHCND:USC00412096	CRESSON 3 NW TX US	345.9	32.5561	-97.6697	20100404	9999	9999	0	0	0	
GHCND:USC00412096	CRESSON 3 NW TX US	345.9	32.5561	-97.6697	20100405	9999	9999	0	0	0	
GHCND:USC00412096	CRESSON 3 NW TX US	345.9	32.5561	-97.6697	20100406	9999	9999	0	0	0	
GHCND:USC00412096	CRESSON 3 NW TX US	345.9	32.5561	-97.6697	20100407	9999	9999	0	0	0	
GHCND:USC00412096	CRESSON 3 NW TX US	345.9	32.5561	-97.6697	20100408	9999	9999	0	0	0	
GHCND:USC00412096	CRESSON 3 NW TX US	345.9	32.5561	-97.6697	20100409	9999	9999	0	0	0	
GHCND:USC00412096	CRESSON 3 NW TX US	345.9	32.5561	-97.6697	20100410	9999	9999	0	0	0	
GHCND:USC00412096	CRESSON 3 NW TX US	345.9	32.5561	-97.6697	20100411	9999	9999	0	0	0	
GHCND:USC00412096	CRESSON 3 NW TX US	345.9	32.5561	-97.6697	20100412	9999	9999	0	0	0	
GHCND:USC00412096	CRESSON 3 NW TX US	345.9	32.5561	-97.6697	20100413	9999	9999	0	0	0	
GHCND:USC00412096	CRESSON 3 NW TX US	345.9	32.5561	-97.6697	20100414	9999	9999	0	0	0	
GHCND:USC00412096	CRESSON 3 NW TX US	345.9	32.5561	-97.6697	20100415	9999	9999	0	0	0	
GHCND:USC00412096	CRESSON 3 NW TX US	345.9	32.5561	-97.6697	20100416	9999	9999	0	0	0	
GHCND:USC00412096	CRESSON 3 NW TX US	345.9	32.5561	-97.6697	20100417	9999	9999	135	0	0	
GHCND:USC00412096	CRESSON 3 NW TX US	345.9	32.5561	-97.6697	20100418	9999	9999	831	0	0	
GHCND:USC00412096	CRESSON 3 NW TX US	345.9	32.5561	-97.6697	20100419	9999	9999	28	0	0	
GHCND:USC00412096	CRESSON 3 NW TX US	345.9	32.5561	-97.6697	20100420	9999	9999	0	0	0	
GHCND:USC00412096	CRESSON 3 NW TX US	345.9	32.5561	-97.6697	20100421	9999	9999	0	0	0	
GHCND:USC00412096	CRESSON 3 NW TX US	345.9	32.5561	-97.6697	20100422	9999	9999	0	0	0	
GHCND:USC00412096	CRESSON 3 NW TX US	345.9	32.5561	-97.6697	20100423	9999	9999	28	0	0	
GHCND:USC00412096	CRESSON 3 NW TX US	345.9	32.5561	-97.6697	20100424	9999	9999	0	0	0	
GHCND:USC00412096	CRESSON 3 NW TX US	345.9	32.5561	-97.6697	20100425	9999	9999	0	0	0	
GHCND:USC00412096	CRESSON 3 NW TX US	345.9	32.5561	-97.6697	20100426	9999	9999	0	0	0	
GHCND:USC00412096	CRESSON 3 NW TX US	345.9	32.5561	-97.6697	20100427	9999	9999	0	0	0	
GHCND:USC00412096	CRESSON 3 NW TX US	345.9	32.5561	-97.6697	20100428	9999	9999	0	0	0	
GHCND:USC00412096	CRESSON 3 NW TX US	345.9	32.5561	-97.6697	20100429	9999	9999	0	0	0	
GHCND:USC00412096	CRESSON 3 NW TX US	345.9	32.5561	-97.6697	20100430	9999	9999	0	0	0	
GHCND:USC00412096	CRESSON 3 NW TX US	345.9	32.5561	-97.6697	20100501	9999	9999	66	0	0	
GHCND:USC00412096	CRESSON 3 NW TX US	345.9	32.5561	-97.6697	20100502	9999	9999	0	0	0	
GHCND:USC00412096	CRESSON 3 NW TX US	345.9	32.5561	-97.6697	20100503	9999	9999	0	0	0	
GHCND:USC00412096	CRESSON 3 NW TX US	345.9	32.5561	-97.6697	20100504	9999	9999	79	0	0	
GHCND:USC00412096	CRESSON 3 NW TX US	345.9	32.5561	-97.6697	20100505	9999	9999	0	0	0	
GHCND:USC00412096	CRESSON 3 NW TX US	345.9	32.5561	-97.6697	20100506	9999	9999	0	0	0	
GHCND:USC00412096	CRESSON 3 NW TX US	345.9	32.5561	-97.6697	20100507	9999	9999	0	0	0	
GHCND:USC00412096	CRESSON 3 NW TX US	345.9	32.5561	-97.6697	20100508	9999	9999	0	0	0	

STATION	STATION_NAME	ELEVATION	LATITUDE	LONGITUDE	DATE	DAPR	MDPR	PRCP	SNOW	SNWD
GHCND:USC00412096	CRESSON 3 NW TX US	345.9	32.5561	-97.6697	20100509	9999	9999	5	0	0
GHCND:USC00412096	CRESSON 3 NW TX US	345.9	32.5561	-97.6697	20100510	9999	9999	0	0	0
GHCND:USC00412096	CRESSON 3 NW TX US	345.9	32.5561	-97.6697	20100511	9999	9999	0	0	0
GHCND:USC00412096	CRESSON 3 NW TX US	345.9	32.5561	-97.6697	20100512	9999	9999	0	0	0
GHCND:USC00412096	CRESSON 3 NW TX US	345.9	32.5561	-97.6697	20100513	9999	9999	0	0	0
GHCND:USC00412096	CRESSON 3 NW TX US	345.9	32.5561	-97.6697	20100514	9999	9999	0	0	0
GHCND:USC00412096	CRESSON 3 NW TX US	345.9	32.5561	-97.6697	20100515	9999	9999	284	0	0
GHCND:USC00412096	CRESSON 3 NW TX US	345.9	32.5561	-97.6697	20100516	9999	9999	0	0	0
GHCND:USC00412096	CRESSON 3 NW TX US	345.9	32.5561	-97.6697	20100517	9999	9999	20	0	0
GHCND:USC00412096	CRESSON 3 NW TX US	345.9	32.5561	-97.6697	20100518	9999	9999	307	0	0
GHCND:USC00412096	CRESSON 3 NW TX US	345.9	32.5561	-97.6697	20100519	9999	9999	0	0	0
GHCND:USC00412096	CRESSON 3 NW TX US	345.9	32.5561	-97.6697	20100520	9999	9999	0	0	0
GHCND:USC00412096	CRESSON 3 NW TX US	345.9	32.5561	-97.6697	20100521	9999	9999	0	0	0
GHCND:USC00412096	CRESSON 3 NW TX US	345.9	32.5561	-97.6697	20100522	9999	9999	0	0	0
GHCND:USC00412096	CRESSON 3 NW TX US	345.9	32.5561	-97.6697	20100523	9999	9999	0	0	0
GHCND:USC00412096	CRESSON 3 NW TX US	345.9	32.5561	-97.6697	20100524	9999	9999	0	0	0
GHCND:USC00412096	CRESSON 3 NW TX US	345.9	32.5561	-97.6697	20100525	9999	9999	0	0	0
GHCND:USC00412096	CRESSON 3 NW TX US	345.9	32.5561	-97.6697	20100526	9999	9999	0	0	0
GHCND:USC00412096	CRESSON 3 NW TX US	345.9	32.5561	-97.6697	20100527	9999	9999	0	0	0
GHCND:USC00412096	CRESSON 3 NW TX US	345.9	32.5561	-97.6697	20100528	9999	9999	0	0	0
GHCND:USC00412096	CRESSON 3 NW TX US	345.9	32.5561	-97.6697	20100529	9999	9999	0	0	0
GHCND:USC00412096	CRESSON 3 NW TX US	345.9	32.5561	-97.6697	20100530	9999	9999	0	0	0
GHCND:USC00412096	CRESSON 3 NW TX US	345.9	32.5561	-97.6697	20100531	9999	9999	0	0	0
GHCND:USC00412096	CRESSON 3 NW TX US	345.9	32.5561	-97.6697	20100601	9999	9999	0	0	0
GHCND:USC00412096	CRESSON 3 NW TX US	345.9	32.5561	-97.6697	20100602	9999	9999	0	0	0
GHCND:USC00412096	CRESSON 3 NW TX US	345.9	32.5561	-97.6697	20100603	9999	9999	117	0	0
GHCND:USC00412096	CRESSON 3 NW TX US	345.9	32.5561	-97.6697	20100604	9999	9999	0	0	0
GHCND:USC00412096	CRESSON 3 NW TX US	345.9	32.5561	-97.6697	20100605	9999	9999	0	0	0
GHCND:USC00412096	CRESSON 3 NW TX US	345.9	32.5561	-97.6697	20100606	9999	9999	0	0	0
GHCND:USC00412096	CRESSON 3 NW TX US	345.9	32.5561	-97.6697	20100607	9999	9999	0	0	0
GHCND:USC00412096	CRESSON 3 NW TX US	345.9	32.5561	-97.6697	20100608	9999	9999	109	0	0
GHCND:USC00412096	CRESSON 3 NW TX US	345.9	32.5561	-97.6697	20100609	9999	9999	0	0	0
GHCND:USC00412096	CRESSON 3 NW TX US	345.9	32.5561	-97.6697	20100610	9999	9999	0	0	0
GHCND:USC00412096	CRESSON 3 NW TX US	345.9	32.5561	-97.6697	20100611	9999	9999	0	0	0
GHCND:USC00412096	CRESSON 3 NW TX US	345.9	32.5561	-97.6697	20100612	9999	9999	0	0	0
GHCND:USC00412096	CRESSON 3 NW TX US	345.9	32.5561	-97.6697	20100613	9999	9999	0	0	0
GHCND:USC00412096	CRESSON 3 NW TX US	345.9	32.5561	-97.6697	20100614	9999	9999	0	0	0
GHCND:USC00412096	CRESSON 3 NW TX US	345.9	32.5561	-97.6697	20100615	9999	9999	69	0	0
GHCND:USC00412096	CRESSON 3 NW TX US	345.9	32.5561	-97.6697	20100616	9999	9999	0	0	0
GHCND:USC00412096	CRESSON 3 NW TX US	345.9	32.5561	-97.6697	20100617	9999	9999	0	0	0
GHCND:USC00412096	CRESSON 3 NW TX US	345.9	32.5561	-97.6697	20100618	9999	9999	0	0	0

STATION	STATION_NAME	ELEVATION	LATITUDE	LONGITUDE	DATE	DAPR	MDPR	PRCP	SNOW	SNWD	
GHCND:USC00412096	CRESSON 3 NW TX US	345.9	32.5561	-97.6697	20100619	9999	9999	0	0	0	
GHCND:USC00412096	CRESSON 3 NW TX US	345.9	32.5561	-97.6697	20100620	9999	9999	0	0	0	
GHCND:USC00412096	CRESSON 3 NW TX US	345.9	32.5561	-97.6697	20100621	9999	9999	0	0	0	
GHCND:USC00412096	CRESSON 3 NW TX US	345.9	32.5561	-97.6697	20100622	9999	9999	0	0	0	
GHCND:USC00412096	CRESSON 3 NW TX US	345.9	32.5561	-97.6697	20100623	9999	9999	0	0	0	
GHCND:USC00412096	CRESSON 3 NW TX US	345.9	32.5561	-97.6697	20100624	9999	9999	0	0	0	
GHCND:USC00412096	CRESSON 3 NW TX US	345.9	32.5561	-97.6697	20100625	9999	9999	0	0	0	
GHCND:USC00412096	CRESSON 3 NW TX US	345.9	32.5561	-97.6697	20100626	9999	9999	0	0	0	
GHCND:USC00412096	CRESSON 3 NW TX US	345.9	32.5561	-97.6697	20100627	9999	9999	0	0	0	
GHCND:USC00412096	CRESSON 3 NW TX US	345.9	32.5561	-97.6697	20100628	9999	9999	0	0	0	
GHCND:USC00412096	CRESSON 3 NW TX US	345.9	32.5561	-97.6697	20100629	9999	9999	191	0	0	
GHCND:USC00412096	CRESSON 3 NW TX US	345.9	32.5561	-97.6697	20100630	9999	9999	239	0	0	
GHCND:USC00412096	CRESSON 3 NW TX US	345.9	32.5561	-97.6697	20100701	9999	9999	38	0	0	
GHCND:USC00412096	CRESSON 3 NW TX US	345.9	32.5561	-97.6697	20100702	9999	9999	0	0	0	
GHCND:USC00412096	CRESSON 3 NW TX US	345.9	32.5561	-97.6697	20100703	9999	9999	25	0	0	
GHCND:USC00412096	CRESSON 3 NW TX US	345.9	32.5561	-97.6697	20100704	9999	9999	0	0	0	
GHCND:USC00412096	CRESSON 3 NW TX US	345.9	32.5561	-97.6697	20100705	9999	9999	0	0	0	
GHCND:USC00412096	CRESSON 3 NW TX US	345.9	32.5561	-97.6697	20100706	9999	9999	0	0	0	
GHCND:USC00412096	CRESSON 3 NW TX US	345.9	32.5561	-97.6697	20100707	9999	9999	25	0	0	
GHCND:USC00412096	CRESSON 3 NW TX US	345.9	32.5561	-97.6697	20100708	9999	9999	0	0	0	
GHCND:USC00412096	CRESSON 3 NW TX US	345.9	32.5561	-97.6697	20100709	9999	9999	41	0	0	
GHCND:USC00412096	CRESSON 3 NW TX US	345.9	32.5561	-97.6697	20100710	9999	9999	455	0	0	
GHCND:USC00412096	CRESSON 3 NW TX US	345.9	32.5561	-97.6697	20100711	9999	9999	0	0	0	
GHCND:USC00412096	CRESSON 3 NW TX US	345.9	32.5561	-97.6697	20100712	9999	9999	0	0	0	
GHCND:USC00412096	CRESSON 3 NW TX US	345.9	32.5561	-97.6697	20100713	9999	9999	0	0	0	
GHCND:USC00412096	CRESSON 3 NW TX US	345.9	32.5561	-97.6697	20100714	9999	9999	0	0	0	
GHCND:USC00412096	CRESSON 3 NW TX US	345.9	32.5561	-97.6697	20100715	9999	9999	0	0	0	
GHCND:USC00412096	CRESSON 3 NW TX US	345.9	32.5561	-97.6697	20100716	9999	9999	0	0	0	
GHCND:USC00412096	CRESSON 3 NW TX US	345.9	32.5561	-97.6697	20100717	9999	9999	0	0	0	
GHCND:USC00412096	CRESSON 3 NW TX US	345.9	32.5561	-97.6697	20100718	9999	9999	0	0	0	
GHCND:USC00412096	CRESSON 3 NW TX US	345.9	32.5561	-97.6697	20100719	9999	9999	0	0	0	
GHCND:USC00412096	CRESSON 3 NW TX US	345.9	32.5561	-97.6697	20100720	9999	9999	0	0	0	
GHCND:USC00412096	CRESSON 3 NW TX US	345.9	32.5561	-97.6697	20100721	9999	9999	0	0	0	
GHCND:USC00412096	CRESSON 3 NW TX US	345.9	32.5561	-97.6697	20100722	9999	9999	0	0	0	
GHCND:USC00412096	CRESSON 3 NW TX US	316.7	32.52861	-97.61889	20100723	9999	9999	0	0	0	
GHCND:USC00412096	CRESSON 3 NW TX US	316.7	32.52861	-97.61889	20100724	9999	9999	0	0	0	
GHCND:USC00412096	CRESSON 3 NW TX US	316.7	32.52861	-97.61889	20100725	9999	9999	0	0	0	
GHCND:USC00412096	CRESSON 3 NW TX US	316.7	32.52861	-97.61889	20100726	9999	9999	66	0	0	
GHCND:USC00412096	CRESSON 3 NW TX US	316.7	32.52861	-97.61889	20100727	9999	9999	5	0	0	
GHCND:USC00412096	CRESSON 3 NW TX US	316.7	32.52861	-97.61889	20100728	9999	9999	0	0	0	
GHCND:USC00412096	CRESSON 3 NW TX US	316.7	32.52861	-97.61889	20100729	9999	9999	0	0	0	



























STATION	STATION_NAME	ELEVATION	LATITUDE	LONGITUDE	DATE	DAPR	MDPR	PRCP	SNOW	SNWD
GHCND:USC00412096	CRESSON 3 NW TX US	316.7	32.52861	-97.61889	20111117	9999	9999	0	9999	9999
GHCND:USC00412096	CRESSON 3 NW TX US	316.7	32.52861	-97.61889	20111118	9999	9999	0	9999	9999
GHCND:USC00412096	CRESSON 3 NW TX US	316.7	32.52861	-97.61889	20111119	9999	9999	0	9999	9999
GHCND:USC00412096	CRESSON 3 NW TX US	316.7	32.52861	-97.61889	20111120	9999	9999	0	9999	9999
GHCND:USC00412096	CRESSON 3 NW TX US	316.7	32.52861	-97.61889	20111121	9999	9999	0	9999	9999
GHCND:USC00412096	CRESSON 3 NW TX US	316.7	32.52861	-97.61889	20111122	9999	9999	140	9999	9999
GHCND:USC00412096	CRESSON 3 NW TX US	316.7	32.52861	-97.61889	20111123	9999	9999	5	9999	9999
GHCND:USC00412096	CRESSON 3 NW TX US	316.7	32.52861	-97.61889	20111124	9999	9999	0	9999	9999
GHCND:USC00412096	CRESSON 3 NW TX US	316.7	32.52861	-97.61889	20111125	9999	9999	0	9999	9999
GHCND:USC00412096	CRESSON 3 NW TX US	316.7	32.52861	-97.61889	20111126	9999	9999	23	9999	9999
GHCND:USC00412096	CRESSON 3 NW TX US	316.7	32.52861	-97.61889	20111127	9999	9999	0	9999	9999
GHCND:USC00412096	CRESSON 3 NW TX US	316.7	32.52861	-97.61889	20111128	9999	9999	0	9999	9999
GHCND:USC00412096	CRESSON 3 NW TX US	316.7	32.52861	-97.61889	20111129	9999	9999	0	9999	9999
GHCND:USC00412096	CRESSON 3 NW TX US	316.7	32.52861	-97.61889	20111130	9999	9999	0	9999	9999
GHCND:USC00412096	CRESSON 3 NW TX US	316.7	32.52861	-97.61889	20111201	9999	9999	0	9999	9999
GHCND:USC00412096	CRESSON 3 NW TX US	316.7	32.52861	-97.61889	20111202	9999	9999	20	9999	9999
GHCND:USC00412096	CRESSON 3 NW TX US	316.7	32.52861	-97.61889	20111203	9999	9999	13	9999	9999
GHCND:USC00412096	CRESSON 3 NW TX US	316.7	32.52861	-97.61889	20111204	9999	9999	343	9999	9999
GHCND:USC00412096	CRESSON 3 NW TX US	316.7	32.52861	-97.61889	20111205	9999	9999	262	9999	9999
GHCND:USC00412096	CRESSON 3 NW TX US	316.7	32.52861	-97.61889	20111206	9999	9999	5	9999	9999
GHCND:USC00412096	CRESSON 3 NW TX US	316.7	32.52861	-97.61889	20111207	9999	9999	0	9999	9999
GHCND:USC00412096	CRESSON 3 NW TX US	316.7	32.5286	-97.6188	20111208	9999	9999	0	9999	9999
GHCND:USC00412096	CRESSON 3 NW TX US	316.7	32.5286	-97.6188	20111209	9999	9999	0	9999	9999
GHCND:USC00412096	CRESSON 3 NW TX US	316.7	32.5286	-97.6188	20111210	9999	9999	0	9999	9999
GHCND:USC00412096	CRESSON 3 NW TX US	316.7	32.5286	-97.6188	20111211	9999	9999	0	9999	9999
GHCND:USC00412096	CRESSON 3 NW TX US	316.7	32.5286	-97.6188	20111212	9999	9999	0	9999	9999
GHCND:USC00412096	CRESSON 3 NW TX US	316.7	32.5286	-97.6188	20111213	9999	9999	0	9999	9999
GHCND:USC00412096	CRESSON 3 NW TX US	316.7	32.5286	-97.6188	20111214	9999	9999	10	9999	9999
GHCND:USC00412096	CRESSON 3 NW TX US	316.7	32.5286	-97.6188	20111215	9999	9999	81	9999	9999
GHCND:USC00412096	CRESSON 3 NW TX US	316.7	32.5286	-97.6188	20111216	9999	9999	107	9999	9999
GHCND:USC00412096	CRESSON 3 NW TX US	316.7	32.5286	-97.6188	20111217	9999	9999	3	9999	9999
GHCND:USC00412096	CRESSON 3 NW TX US	316.7	32.5286	-97.6188	20111218	9999	9999	0	9999	9999
GHCND:USC00412096	CRESSON 3 NW TX US	316.7	32.5286	-97.6188	20111219	9999	9999	0	9999	9999
GHCND:USC00412096	CRESSON 3 NW TX US	316.7	32.5286	-97.6188	20111220	9999	9999	69	9999	9999
GHCND:USC00412096	CRESSON 3 NW TX US	316.7	32.5286	-97.6188	20111221	9999	9999	0	9999	9999
GHCND:USC00412096	CRESSON 3 NW TX US	316.7	32.5286	-97.6188	20111222	9999	9999	0	9999	9999
GHCND:USC00412096	CRESSON 3 NW TX US	316.7	32.5286	-97.6188	20111223	9999	9999	0	9999	9999
GHCND:USC00412096	CRESSON 3 NW TX US	316.7	32.5286	-97.6188	20111224	9999	9999	3	9999	9999
GHCND:USC00412096	CRESSON 3 NW TX US	316.7	32.5286	-97.6188	20111225	9999	9999	41	9999	9999
GHCND:USC00412096	CRESSON 3 NW TX US	316.7	32.5286	-97.6188	20111226	9999	9999	5	9999	9999
GHCND:USC00412096	CRESSON 3 NW TX US	316.7	32.5286	-97.6188	20111227	9999	9999	0	9999	9999







STATION	STATION_NAME	ELEVATION	LATITUDE	LONGITUDE	DATE	DAPR	MDPR	PRCP	SNOW	SNWD
GHCND:USC00412096	CRESSON 3 NW TX US	316.7	32.5286	-97.6188	20120429	9999	9999	0	9999	9999
GHCND:USC00412096	CRESSON 3 NW TX US	316.7	32.5286	-97.6188	20120430	9999	9999	0	9999	9999
GHCND:USC00412096	CRESSON 3 NW TX US	316.7	32.5286	-97.6188	20120501	9999	9999	0	9999	9999
GHCND:USC00412096	CRESSON 3 NW TX US	316.7	32.5286	-97.6188	20120502	9999	9999	0	9999	9999
GHCND:USC00412096	CRESSON 3 NW TX US	316.7	32.5286	-97.6188	20120503	9999	9999	0	9999	9999
GHCND:USC00412096	CRESSON 3 NW TX US	316.7	32.5286	-97.6188	20120504	9999	9999	0	9999	9999
GHCND:USC00412096	CRESSON 3 NW TX US	316.7	32.5286	-97.6188	20120505	9999	9999	86	9999	9999
GHCND:USC00412096	CRESSON 3 NW TX US	316.7	32.5286	-97.6188	20120506	9999	9999	0	9999	9999
GHCND:USC00412096	CRESSON 3 NW TX US	316.7	32.5286	-97.6188	20120507	9999	9999	0	9999	9999
GHCND:USC00412096	CRESSON 3 NW TX US	316.7	32.5286	-97.6188	20120508	9999	9999	10	9999	9999
GHCND:USC00412096	CRESSON 3 NW TX US	316.7	32.5286	-97.6188	20120509	9999	9999	0	9999	9999
GHCND:USC00412096	CRESSON 3 NW TX US	316.7	32.5286	-97.6188	20120510	9999	9999	0	9999	9999
GHCND:USC00412096	CRESSON 3 NW TX US	316.7	32.5286	-97.6188	20120511	9999	9999	46	9999	9999
GHCND:USC00412096	CRESSON 3 NW TX US	316.7	32.5286	-97.6188	20120512	9999	9999	107	9999	9999
GHCND:USC00412096	CRESSON 3 NW TX US	316.7	32.5286	-97.6188	20120513	9999	9999	13	9999	9999
GHCND:USC00412096	CRESSON 3 NW TX US	316.7	32.5286	-97.6188	20120516	9999	9999	0	9999	9999
GHCND:USC00412096	CRESSON 3 NW TX US	316.7	32.5286	-97.6188	20120517	9999	9999	0	9999	9999
GHCND:USC00412096	CRESSON 3 NW TX US	316.7	32.5286	-97.6188	20120527	9999	9999	0	9999	9999
GHCND:USC00412096	CRESSON 3 NW TX US	316.7	32.5286	-97.6188	20120528	9999	9999	0	9999	9999
GHCND:USC00412096	CRESSON 3 NW TX US	316.7	32.5286	-97.6188	20120529	9999	9999	46	9999	9999
GHCND:USC00412096	CRESSON 3 NW TX US	316.7	32.5286	-97.6188	20120530	9999	9999	254	9999	9999
GHCND:USC00412096	CRESSON 3 NW TX US	316.7	32.5286	-97.6188	20120531	9999	9999	61	9999	9999
GHCND:USC00412096	CRESSON 3 NW TX US	316.7	32.5286	-97.6188	20120601	9999	9999	74	9999	9999
GHCND:USC00412096	CRESSON 3 NW TX US	316.7	32.5286	-97.6188	20120602	9999	9999	0	9999	9999
GHCND:USC00412096	CRESSON 3 NW TX US	316.7	32.5286	-97.6188	20120603	9999	9999	0	9999	9999
GHCND:USC00412096	CRESSON 3 NW TX US	316.7	32.5286	-97.6188	20120604	9999	9999	0	9999	9999
GHCND:USC00412096	CRESSON 3 NW TX US	316.7	32.5286	-97.6188	20120605	9999	9999	0	9999	9999
GHCND:USC00412096	CRESSON 3 NW TX US	316.7	32.5286	-97.6188	20120606	9999	9999	0	9999	9999
GHCND:USC00412096	CRESSON 3 NW TX US	316.7	32.5286	-97.6188	20120607	9999	9999	58	9999	9999
GHCND:USC00412096	CRESSON 3 NW TX US	316.7	32.5286	-97.6188	20120608	9999	9999	10	9999	9999
GHCND:USC00412096	CRESSON 3 NW TX US	316.7	32.5286	-97.6188	20120609	9999	9999	0	9999	9999
GHCND:USC00412096	CRESSON 3 NW TX US	316.7	32.5286	-97.6188	20120610	9999	9999	0	9999	9999
GHCND:USC00412096	CRESSON 3 NW TX US	316.7	32.5286	-97.6188	20120611	9999	9999	0	9999	9999
GHCND:USC00412096	CRESSON 3 NW TX US	316.7	32.5286	-97.6188	20120612	9999	9999	0	9999	9999
GHCND:USC00412096	CRESSON 3 NW TX US	316.7	32.5286	-97.6188	20120613	9999	9999	318	9999	9999
GHCND:USC00412096	CRESSON 3 NW TX US	316.7	32.5286	-97.6188	20120614	9999	9999	38	9999	9999
GHCND:USC00412096	CRESSON 3 NW TX US	316.7	32.5286	-97.6188	20120615	9999	9999	211	9999	9999
GHCND:USC00412096	CRESSON 3 NW TX US	316.7	32.5286	-97.6188	20120616	9999	9999	0	9999	9999
GHCND:USC00412096	CRESSON 3 NW TX US	316.7	32.5286	-97.6188	20120617	9999	9999	0	9999	9999
GHCND:USC00412096	CRESSON 3 NW TX US	316.7	32.5286	-97.6188	20120618	9999	9999	43	9999	9999
GHCND:USC00412096	CRESSON 3 NW TX US	316.7	32.5286	-97.6188	20120619	9999	9999	0	9999	9999









STATION	STATION_NAME	ELEVATION	LATITUDE	LONGITUDE	DATE	DAPR	MDPR	PRCP	SNOW	SNWD
GHCND:USC00412096	CRESSON 3 NW TX US	316.7	32.5286	-97.6188	20121026	9999	9999	0	9999	9999
GHCND:USC00412096	CRESSON 3 NW TX US	316.7	32.5286	-97.6188	20121027	9999	9999	0	9999	9999
GHCND:USC00412096	CRESSON 3 NW TX US	316.7	32.5286	-97.6188	20121028	9999	9999	0	9999	9999
GHCND:USC00412096	CRESSON 3 NW TX US	316.7	32.5286	-97.6188	20121029	9999	9999	0	9999	9999
GHCND:USC00412096	CRESSON 3 NW TX US	316.7	32.5286	-97.6188	20121030	9999	9999	0	9999	9999
GHCND:USC00412096	CRESSON 3 NW TX US	316.7	32.5286	-97.6188	20121101	9999	9999	0	9999	9999
GHCND:USC00412096	CRESSON 3 NW TX US	316.7	32.5286	-97.6188	20121102	9999	9999	0	9999	9999
GHCND:USC00412096	CRESSON 3 NW TX US	316.7	32.5286	-97.6188	20121103	9999	9999	0	9999	9999
GHCND:USC00412096	CRESSON 3 NW TX US	316.7	32.5286	-97.6188	20121104	9999	9999	0	9999	9999
GHCND:USC00412096	CRESSON 3 NW TX US	316.7	32.5286	-97.6188	20121105	9999	9999	0	9999	9999
GHCND:USC00412096	CRESSON 3 NW TX US	316.7	32.5286	-97.6188	20121106	9999	9999	0	9999	9999
GHCND:USC00412096	CRESSON 3 NW TX US	316.7	32.5286	-97.6188	20121107	9999	9999	0	9999	9999
GHCND:USC00412096	CRESSON 3 NW TX US	316.7	32.5286	-97.6188	20121108	9999	9999	0	9999	9999
GHCND:USC00412096	CRESSON 3 NW TX US	316.7	32.5286	-97.6188	20121110	9999	9999	0	9999	9999
GHCND:USC00412096	CRESSON 3 NW TX US	316.7	32.5286	-97.6188	20121111	9999	9999	13	9999	9999
GHCND:USC00412096	CRESSON 3 NW TX US	316.7	32.5286	-97.6188	20121112	9999	9999	0	9999	9999
GHCND:USC00412096	CRESSON 3 NW TX US	316.7	32.5286	-97.6188	20121113	9999	9999	0	9999	9999
GHCND:USC00412096	CRESSON 3 NW TX US	316.7	32.5286	-97.6188	20121114	9999	9999	0	9999	9999
GHCND:USC00412096	CRESSON 3 NW TX US	316.7	32.5286	-97.6188	20121115	9999	9999	0	9999	9999

## Randall Lantz

**From:** NCDC CDO [noreply@noaa.gov]  
**Sent:** Wednesday, November 21, 2012 8:01 AM  
**To:** Randall Lantz  
**Subject:** Climate Data Online request 107597 complete

You are receiving this email because a request was made using this email address at the NCDC Climate Data Online website. This email is automatically created and distributed; please do not reply to this email.  
To ensure you receive emails from NCDC, please add [noreply@noaa.gov](mailto:noreply@noaa.gov) to your address book.

Having issues reading this email?  
[Click here to view in your browser.](#)



## Your data request is complete and ready to download <http://www1.ncdc.noaa.gov/pub/orders/107597.csv>

### Order Summary

**Order Number:** 107597

**Order Status:** Complete

**Requested Format:** Custom GHCN-Daily CSV

**Email Address:** [rlantz@enercon.com](mailto:rlantz@enercon.com)

**Date Submitted:** 2012-11-21 8:58 EST

**Date Completed:** 2012-11-21 9:1 EST

### Period of Request

**Start Date:** 9/1/1977

**End Date:** 11/18/2012

### Documentation

**Link:** [View Documentation for ordered data](#)

### Requested Data

**Custom Options:** Station name, Geographic location

**Stations:** **GHCND:USC00415243** - LIPAN, TX US

**Data Types:** **DAPR** - Number of days included in the multiday precipitation total (MDPR)  
**SNWD** - Snow depth (mm)  
**MDPR** - Multiday precipitation total (tenths of mm; use with DAPR and DWPR, if available)  
**SNOW** - Snowfall (mm)  
**PRCP** - Precipitation (tenths of mm)

### CERTIFICATION

Certain data sets can be certified for court cases or insurance claims. Certification fees vary based on the amount of data requested. [Learn more about certification.](#)

### HELPFUL LINKS

[Track your request online](#)

[View the documentation for the data you ordered](#)

[Climate Data Online website](#)

[Report a problem](#)

### DID YOU KNOW?

The easiest way to download the files from this email is via right-click (Windows/Linux) or Command-Click (Mac)

Orders only reside on the server for up to 40 days

Data downloads are offered in multiple formats including Adobe PDF, fixed-width ASCII Text (.dat), and comma-separated value (.csv) files.

[NCDC](#) | [Climate Data Online](#) | [Check request status](#) | [CDO Help](#) | [FAQs](#) | [Data samples & documentation](#) | [Contact Us](#)

**Mailing Address:** National Climatic Data Center, Federal Building, 151 Patton Avenue, Asheville NC 28801-5001  
**Phone:** 828-271-4800 **Fax:** 828-271-4876

STATION	STATION_NAME	ELEVATION	LATITUDE	LONGITUDE	DATE	DAPR	MDPR	PRCP	SNOW	SNWD
GHCND:USC00415243	LIPAN TX US	284.1	32.51667	-98.05	19770901	9999	9999	0	0	0
GHCND:USC00415243	LIPAN TX US	284.1	32.51667	-98.05	19770902	9999	9999	0	0	0
GHCND:USC00415243	LIPAN TX US	284.1	32.51667	-98.05	19770903	9999	9999	0	0	0
GHCND:USC00415243	LIPAN TX US	284.1	32.51667	-98.05	19770904	9999	9999	0	0	0
GHCND:USC00415243	LIPAN TX US	284.1	32.51667	-98.05	19770905	9999	9999	0	0	0
GHCND:USC00415243	LIPAN TX US	284.1	32.51667	-98.05	19770906	9999	9999	0	0	0
GHCND:USC00415243	LIPAN TX US	284.1	32.51667	-98.05	19770907	9999	9999	0	0	0
GHCND:USC00415243	LIPAN TX US	284.1	32.51667	-98.05	19770908	9999	9999	13	0	0
GHCND:USC00415243	LIPAN TX US	284.1	32.51667	-98.05	19770909	9999	9999	0	0	0
GHCND:USC00415243	LIPAN TX US	284.1	32.51667	-98.05	19770910	9999	9999	0	0	0
GHCND:USC00415243	LIPAN TX US	284.1	32.51667	-98.05	19770911	9999	9999	0	0	0
GHCND:USC00415243	LIPAN TX US	284.1	32.51667	-98.05	19770912	9999	9999	0	0	0
GHCND:USC00415243	LIPAN TX US	284.1	32.51667	-98.05	19770913	9999	9999	30	0	0
GHCND:USC00415243	LIPAN TX US	284.1	32.51667	-98.05	19770914	9999	9999	0	0	0
GHCND:USC00415243	LIPAN TX US	284.1	32.51667	-98.05	19770915	9999	9999	0	0	0
GHCND:USC00415243	LIPAN TX US	284.1	32.51667	-98.05	19770916	9999	9999	0	0	0
GHCND:USC00415243	LIPAN TX US	284.1	32.51667	-98.05	19770917	9999	9999	0	0	0
GHCND:USC00415243	LIPAN TX US	284.1	32.51667	-98.05	19770918	9999	9999	0	0	0
GHCND:USC00415243	LIPAN TX US	284.1	32.51667	-98.05	19770919	9999	9999	0	0	0
GHCND:USC00415243	LIPAN TX US	284.1	32.51667	-98.05	19770920	9999	9999	0	0	0
GHCND:USC00415243	LIPAN TX US	284.1	32.51667	-98.05	19770921	9999	9999	0	0	0
GHCND:USC00415243	LIPAN TX US	284.1	32.51667	-98.05	19770922	9999	9999	0	0	0
GHCND:USC00415243	LIPAN TX US	284.1	32.51667	-98.05	19770923	9999	9999	0	0	0
GHCND:USC00415243	LIPAN TX US	284.1	32.51667	-98.05	19770924	9999	9999	0	0	0
GHCND:USC00415243	LIPAN TX US	284.1	32.51667	-98.05	19770925	9999	9999	0	0	0
GHCND:USC00415243	LIPAN TX US	284.1	32.51667	-98.05	19770926	9999	9999	0	0	0
GHCND:USC00415243	LIPAN TX US	284.1	32.51667	-98.05	19770927	9999	9999	0	0	0
GHCND:USC00415243	LIPAN TX US	284.1	32.51667	-98.05	19770928	9999	9999	0	0	0
GHCND:USC00415243	LIPAN TX US	284.1	32.51667	-98.05	19770929	9999	9999	0	0	0
GHCND:USC00415243	LIPAN TX US	284.1	32.51667	-98.05	19770930	9999	9999	0	0	0
GHCND:USC00415243	LIPAN TX US	284.1	32.51667	-98.05	19771001	9999	9999	0	0	0
GHCND:USC00415243	LIPAN TX US	284.1	32.51667	-98.05	19771002	9999	9999	0	0	0
GHCND:USC00415243	LIPAN TX US	284.1	32.51667	-98.05	19771003	9999	9999	0	0	0
GHCND:USC00415243	LIPAN TX US	284.1	32.51667	-98.05	19771004	9999	9999	0	0	0
GHCND:USC00415243	LIPAN TX US	284.1	32.51667	-98.05	19771005	9999	9999	13	0	0
GHCND:USC00415243	LIPAN TX US	284.1	32.51667	-98.05	19771006	9999	9999	20	0	0
GHCND:USC00415243	LIPAN TX US	284.1	32.51667	-98.05	19771007	9999	9999	0	0	0
GHCND:USC00415243	LIPAN TX US	284.1	32.51667	-98.05	19771008	9999	9999	119	0	0
GHCND:USC00415243	LIPAN TX US	284.1	32.51667	-98.05	19771009	9999	9999	0	0	0
GHCND:USC00415243	LIPAN TX US	284.1	32.51667	-98.05	19771010	9999	9999	13	0	0
GHCND:USC00415243	LIPAN TX US	284.1	32.51667	-98.05	19771011	9999	9999	0	0	0

STATION	STATION_NAME	ELEVATION	LATITUDE	LONGITUDE	DATE	DAPR	MDPR	PRCP	SNOW	SNWD
GHCND:USC00415243	LIPAN TX US	284.1	32.51667	-98.05	19771012	9999	9999	0	0	0
GHCND:USC00415243	LIPAN TX US	284.1	32.51667	-98.05	19771013	9999	9999	0	0	0
GHCND:USC00415243	LIPAN TX US	284.1	32.51667	-98.05	19771014	9999	9999	0	0	0
GHCND:USC00415243	LIPAN TX US	284.1	32.51667	-98.05	19771015	9999	9999	0	0	0
GHCND:USC00415243	LIPAN TX US	284.1	32.51667	-98.05	19771016	9999	9999	0	0	0
GHCND:USC00415243	LIPAN TX US	284.1	32.51667	-98.05	19771017	9999	9999	0	0	0
GHCND:USC00415243	LIPAN TX US	284.1	32.51667	-98.05	19771018	9999	9999	0	0	0
GHCND:USC00415243	LIPAN TX US	284.1	32.51667	-98.05	19771019	9999	9999	0	0	0
GHCND:USC00415243	LIPAN TX US	284.1	32.51667	-98.05	19771020	9999	9999	0	0	0
GHCND:USC00415243	LIPAN TX US	284.1	32.51667	-98.05	19771021	9999	9999	0	0	0
GHCND:USC00415243	LIPAN TX US	284.1	32.51667	-98.05	19771022	9999	9999	0	0	0
GHCND:USC00415243	LIPAN TX US	284.1	32.51667	-98.05	19771023	9999	9999	152	0	0
GHCND:USC00415243	LIPAN TX US	284.1	32.51667	-98.05	19771024	9999	9999	0	0	0
GHCND:USC00415243	LIPAN TX US	284.1	32.51667	-98.05	19771025	9999	9999	5	0	0
GHCND:USC00415243	LIPAN TX US	284.1	32.51667	-98.05	19771026	9999	9999	0	0	0
GHCND:USC00415243	LIPAN TX US	284.1	32.51667	-98.05	19771027	9999	9999	0	0	0
GHCND:USC00415243	LIPAN TX US	284.1	32.51667	-98.05	19771028	9999	9999	3	0	0
GHCND:USC00415243	LIPAN TX US	284.1	32.51667	-98.05	19771029	9999	9999	0	0	0
GHCND:USC00415243	LIPAN TX US	284.1	32.51667	-98.05	19771030	9999	9999	0	0	0
GHCND:USC00415243	LIPAN TX US	284.1	32.51667	-98.05	19771031	9999	9999	10	0	0
GHCND:USC00415243	LIPAN TX US	284.1	32.51667	-98.05	19771101	9999	9999	0	0	0
GHCND:USC00415243	LIPAN TX US	284.1	32.51667	-98.05	19771102	9999	9999	109	0	0
GHCND:USC00415243	LIPAN TX US	284.1	32.51667	-98.05	19771103	9999	9999	5	0	0
GHCND:USC00415243	LIPAN TX US	284.1	32.51667	-98.05	19771104	9999	9999	5	0	0
GHCND:USC00415243	LIPAN TX US	284.1	32.51667	-98.05	19771105	9999	9999	0	0	0
GHCND:USC00415243	LIPAN TX US	284.1	32.51667	-98.05	19771106	9999	9999	0	0	0
GHCND:USC00415243	LIPAN TX US	284.1	32.51667	-98.05	19771107	9999	9999	0	0	0
GHCND:USC00415243	LIPAN TX US	284.1	32.51667	-98.05	19771108	9999	9999	216	0	0
GHCND:USC00415243	LIPAN TX US	284.1	32.51667	-98.05	19771109	9999	9999	58	0	0
GHCND:USC00415243	LIPAN TX US	284.1	32.51667	-98.05	19771110	9999	9999	0	0	0
GHCND:USC00415243	LIPAN TX US	284.1	32.51667	-98.05	19771111	9999	9999	0	0	0
GHCND:USC00415243	LIPAN TX US	284.1	32.51667	-98.05	19771112	9999	9999	0	0	0
GHCND:USC00415243	LIPAN TX US	284.1	32.51667	-98.05	19771113	9999	9999	0	0	0
GHCND:USC00415243	LIPAN TX US	284.1	32.51667	-98.05	19771114	9999	9999	0	0	0
GHCND:USC00415243	LIPAN TX US	284.1	32.51667	-98.05	19771115	9999	9999	0	0	0
GHCND:USC00415243	LIPAN TX US	284.1	32.51667	-98.05	19771116	9999	9999	0	0	0
GHCND:USC00415243	LIPAN TX US	284.1	32.51667	-98.05	19771117	9999	9999	0	0	0
GHCND:USC00415243	LIPAN TX US	284.1	32.51667	-98.05	19771118	9999	9999	0	0	0
GHCND:USC00415243	LIPAN TX US	284.1	32.51667	-98.05	19771119	9999	9999	0	0	0
GHCND:USC00415243	LIPAN TX US	284.1	32.51667	-98.05	19771120	9999	9999	0	0	0
GHCND:USC00415243	LIPAN TX US	284.1	32.51667	-98.05	19771121	9999	9999	0	0	0

STATION	STATION_NAME	ELEVATION	LATITUDE	LONGITUDE	DATE	DAPR	MDPR	PRCP	SNOW	SNWD
GHCND:USC00415243	LIPAN TX US	284.1	32.51667	-98.05	19771122	9999	9999	0	0	0
GHCND:USC00415243	LIPAN TX US	284.1	32.51667	-98.05	19771123	9999	9999	0	0	0
GHCND:USC00415243	LIPAN TX US	284.1	32.51667	-98.05	19771124	9999	9999	0	0	0
GHCND:USC00415243	LIPAN TX US	284.1	32.51667	-98.05	19771125	9999	9999	5	0	0
GHCND:USC00415243	LIPAN TX US	284.1	32.51667	-98.05	19771126	9999	9999	0	0	0
GHCND:USC00415243	LIPAN TX US	284.1	32.51667	-98.05	19771127	9999	9999	0	0	0
GHCND:USC00415243	LIPAN TX US	284.1	32.51667	-98.05	19771128	9999	9999	0	0	0
GHCND:USC00415243	LIPAN TX US	284.1	32.51667	-98.05	19771129	9999	9999	3	0	0
GHCND:USC00415243	LIPAN TX US	284.1	32.51667	-98.05	19771130	9999	9999	99	0	0
GHCND:USC00415243	LIPAN TX US	284.1	32.51667	-98.05	19771201	9999	9999	15	0	0
GHCND:USC00415243	LIPAN TX US	284.1	32.51667	-98.05	19771202	9999	9999	0	0	0
GHCND:USC00415243	LIPAN TX US	284.1	32.51667	-98.05	19771203	9999	9999	0	0	0
GHCND:USC00415243	LIPAN TX US	284.1	32.51667	-98.05	19771204	9999	9999	0	0	0
GHCND:USC00415243	LIPAN TX US	284.1	32.51667	-98.05	19771205	9999	9999	0	0	0
GHCND:USC00415243	LIPAN TX US	284.1	32.51667	-98.05	19771206	9999	9999	0	0	0
GHCND:USC00415243	LIPAN TX US	284.1	32.51667	-98.05	19771207	9999	9999	0	0	0
GHCND:USC00415243	LIPAN TX US	284.1	32.51667	-98.05	19771208	9999	9999	0	0	0
GHCND:USC00415243	LIPAN TX US	284.1	32.51667	-98.05	19771209	9999	9999	0	0	0
GHCND:USC00415243	LIPAN TX US	284.1	32.51667	-98.05	19771210	9999	9999	0	0	0
GHCND:USC00415243	LIPAN TX US	284.1	32.51667	-98.05	19771211	9999	9999	0	0	0
GHCND:USC00415243	LIPAN TX US	284.1	32.51667	-98.05	19771212	9999	9999	0	0	0
GHCND:USC00415243	LIPAN TX US	284.1	32.51667	-98.05	19771213	9999	9999	5	0	0
GHCND:USC00415243	LIPAN TX US	284.1	32.51667	-98.05	19771214	9999	9999	0	0	0
GHCND:USC00415243	LIPAN TX US	284.1	32.51667	-98.05	19771215	9999	9999	0	0	0
GHCND:USC00415243	LIPAN TX US	284.1	32.51667	-98.05	19771216	9999	9999	0	0	0
GHCND:USC00415243	LIPAN TX US	284.1	32.51667	-98.05	19771217	9999	9999	0	0	0
GHCND:USC00415243	LIPAN TX US	284.1	32.51667	-98.05	19771218	9999	9999	0	0	0
GHCND:USC00415243	LIPAN TX US	284.1	32.51667	-98.05	19771219	9999	9999	0	0	0
GHCND:USC00415243	LIPAN TX US	284.1	32.51667	-98.05	19771220	9999	9999	0	0	0
GHCND:USC00415243	LIPAN TX US	284.1	32.51667	-98.05	19771221	9999	9999	0	0	0
GHCND:USC00415243	LIPAN TX US	284.1	32.51667	-98.05	19771222	9999	9999	0	0	0
GHCND:USC00415243	LIPAN TX US	284.1	32.51667	-98.05	19771223	9999	9999	0	0	0
GHCND:USC00415243	LIPAN TX US	284.1	32.51667	-98.05	19771224	9999	9999	0	0	0
GHCND:USC00415243	LIPAN TX US	284.1	32.51667	-98.05	19771225	9999	9999	0	0	0
GHCND:USC00415243	LIPAN TX US	284.1	32.51667	-98.05	19771226	9999	9999	0	0	0
GHCND:USC00415243	LIPAN TX US	284.1	32.51667	-98.05	19771227	9999	9999	0	0	0
GHCND:USC00415243	LIPAN TX US	284.1	32.51667	-98.05	19771228	9999	9999	0	0	0
GHCND:USC00415243	LIPAN TX US	284.1	32.51667	-98.05	19771229	9999	9999	53	0	0
GHCND:USC00415243	LIPAN TX US	284.1	32.51667	-98.05	19771230	9999	9999	5	0	0
GHCND:USC00415243	LIPAN TX US	284.1	32.51667	-98.05	19771231	9999	9999	0	0	0
GHCND:USC00415243	LIPAN TX US	284.1	32.51667	-98.05	19780101	9999	9999	0	0	0

STATION	STATION_NAME	ELEVATION	LATITUDE	LONGITUDE	DATE	DAPR	MDPR	PRCP	SNOW	SNWD
GHCND:USC00415243	LIPAN TX US	284.1	32.51667	-98.05	19780102	9999	9999	0	0	0
GHCND:USC00415243	LIPAN TX US	284.1	32.51667	-98.05	19780103	9999	9999	0	0	0
GHCND:USC00415243	LIPAN TX US	284.1	32.51667	-98.05	19780104	9999	9999	0	0	0
GHCND:USC00415243	LIPAN TX US	284.1	32.51667	-98.05	19780105	9999	9999	0	0	0
GHCND:USC00415243	LIPAN TX US	284.1	32.51667	-98.05	19780106	9999	9999	0	0	0
GHCND:USC00415243	LIPAN TX US	284.1	32.51667	-98.05	19780107	9999	9999	0	0	0
GHCND:USC00415243	LIPAN TX US	284.1	32.51667	-98.05	19780108	9999	9999	0	0	0
GHCND:USC00415243	LIPAN TX US	284.1	32.51667	-98.05	19780109	9999	9999	0	0	0
GHCND:USC00415243	LIPAN TX US	284.1	32.51667	-98.05	19780110	9999	9999	0	0	0
GHCND:USC00415243	LIPAN TX US	284.1	32.51667	-98.05	19780111	9999	9999	0	0	0
GHCND:USC00415243	LIPAN TX US	284.1	32.51667	-98.05	19780112	9999	9999	254	25	25
GHCND:USC00415243	LIPAN TX US	284.1	32.51667	-98.05	19780113	9999	9999	0	0	127
GHCND:USC00415243	LIPAN TX US	284.1	32.51667	-98.05	19780114	9999	9999	0	0	0
GHCND:USC00415243	LIPAN TX US	284.1	32.51667	-98.05	19780115	9999	9999	0	0	0
GHCND:USC00415243	LIPAN TX US	284.1	32.51667	-98.05	19780116	9999	9999	28	0	0
GHCND:USC00415243	LIPAN TX US	284.1	32.51667	-98.05	19780117	9999	9999	0	0	0
GHCND:USC00415243	LIPAN TX US	284.1	32.51667	-98.05	19780118	9999	9999	0	0	0
GHCND:USC00415243	LIPAN TX US	284.1	32.51667	-98.05	19780119	9999	9999	15	25	25
GHCND:USC00415243	LIPAN TX US	284.1	32.51667	-98.05	19780120	9999	9999	0	0	0
GHCND:USC00415243	LIPAN TX US	284.1	32.51667	-98.05	19780121	9999	9999	0	0	0
GHCND:USC00415243	LIPAN TX US	284.1	32.51667	-98.05	19780122	9999	9999	38	51	51
GHCND:USC00415243	LIPAN TX US	284.1	32.51667	-98.05	19780123	9999	9999	0	0	0
GHCND:USC00415243	LIPAN TX US	284.1	32.51667	-98.05	19780124	9999	9999	8	0	0
GHCND:USC00415243	LIPAN TX US	284.1	32.51667	-98.05	19780125	9999	9999	10	0	0
GHCND:USC00415243	LIPAN TX US	284.1	32.51667	-98.05	19780126	9999	9999	10	25	0
GHCND:USC00415243	LIPAN TX US	284.1	32.51667	-98.05	19780127	9999	9999	0	0	0
GHCND:USC00415243	LIPAN TX US	284.1	32.51667	-98.05	19780128	9999	9999	0	0	0
GHCND:USC00415243	LIPAN TX US	284.1	32.51667	-98.05	19780129	9999	9999	0	0	0
GHCND:USC00415243	LIPAN TX US	284.1	32.51667	-98.05	19780130	9999	9999	5	0	0
GHCND:USC00415243	LIPAN TX US	284.1	32.51667	-98.05	19780131	9999	9999	30	0	0
GHCND:USC00415243	LIPAN TX US	284.1	32.51667	-98.05	19780201	9999	9999	86	0	0
GHCND:USC00415243	LIPAN TX US	284.1	32.51667	-98.05	19780202	9999	9999	43	0	0
GHCND:USC00415243	LIPAN TX US	284.1	32.51667	-98.05	19780203	9999	9999	0	0	0
GHCND:USC00415243	LIPAN TX US	284.1	32.51667	-98.05	19780204	9999	9999	0	0	0
GHCND:USC00415243	LIPAN TX US	284.1	32.51667	-98.05	19780205	9999	9999	0	0	0
GHCND:USC00415243	LIPAN TX US	284.1	32.51667	-98.05	19780206	9999	9999	0	0	0
GHCND:USC00415243	LIPAN TX US	284.1	32.51667	-98.05	19780207	9999	9999	56	0	0
GHCND:USC00415243	LIPAN TX US	284.1	32.51667	-98.05	19780208	9999	9999	38	0	0
GHCND:USC00415243	LIPAN TX US	284.1	32.51667	-98.05	19780209	9999	9999	69	13	25
GHCND:USC00415243	LIPAN TX US	284.1	32.51667	-98.05	19780210	9999	9999	13	13	25
GHCND:USC00415243	LIPAN TX US	284.1	32.51667	-98.05	19780211	9999	9999	5	0	25

STATION	STATION_NAME	ELEVATION	LATITUDE	LONGITUDE	DATE	DAPR	MDPR	PRCP	SNOW	SNWD
GHCND:USC00415243	LIPAN TX US	284.1	32.51667	-98.05	19780212	9999	9999	191	0	0
GHCND:USC00415243	LIPAN TX US	284.1	32.51667	-98.05	19780213	9999	9999	91	0	0
GHCND:USC00415243	LIPAN TX US	284.1	32.51667	-98.05	19780214	9999	9999	0	0	0
GHCND:USC00415243	LIPAN TX US	284.1	32.51667	-98.05	19780215	9999	9999	56	76	76
GHCND:USC00415243	LIPAN TX US	284.1	32.51667	-98.05	19780216	9999	9999	0	0	0
GHCND:USC00415243	LIPAN TX US	284.1	32.51667	-98.05	19780217	9999	9999	76	102	102
GHCND:USC00415243	LIPAN TX US	284.1	32.51667	-98.05	19780218	9999	9999	25	0	76
GHCND:USC00415243	LIPAN TX US	284.1	32.51667	-98.05	19780219	9999	9999	0	0	25
GHCND:USC00415243	LIPAN TX US	284.1	32.51667	-98.05	19780220	9999	9999	0	0	0
GHCND:USC00415243	LIPAN TX US	284.1	32.51667	-98.05	19780221	9999	9999	0	0	0
GHCND:USC00415243	LIPAN TX US	284.1	32.51667	-98.05	19780222	9999	9999	0	0	0
GHCND:USC00415243	LIPAN TX US	284.1	32.51667	-98.05	19780223	9999	9999	0	0	0
GHCND:USC00415243	LIPAN TX US	284.1	32.51667	-98.05	19780224	9999	9999	0	0	0
GHCND:USC00415243	LIPAN TX US	284.1	32.51667	-98.05	19780225	9999	9999	0	0	0
GHCND:USC00415243	LIPAN TX US	284.1	32.51667	-98.05	19780226	9999	9999	0	0	0
GHCND:USC00415243	LIPAN TX US	284.1	32.51667	-98.05	19780227	9999	9999	0	0	0
GHCND:USC00415243	LIPAN TX US	284.1	32.51667	-98.05	19780228	9999	9999	5	0	0
GHCND:USC00415243	LIPAN TX US	284.1	32.51667	-98.05	19780301	9999	9999	0	0	0
GHCND:USC00415243	LIPAN TX US	284.1	32.51667	-98.05	19780302	9999	9999	8	0	0
GHCND:USC00415243	LIPAN TX US	284.1	32.51667	-98.05	19780303	9999	9999	0	0	0
GHCND:USC00415243	LIPAN TX US	284.1	32.51667	-98.05	19780304	9999	9999	25	51	25
GHCND:USC00415243	LIPAN TX US	284.1	32.51667	-98.05	19780305	9999	9999	0	0	0
GHCND:USC00415243	LIPAN TX US	284.1	32.51667	-98.05	19780306	9999	9999	0	0	0
GHCND:USC00415243	LIPAN TX US	284.1	32.51667	-98.05	19780307	9999	9999	76	0	0
GHCND:USC00415243	LIPAN TX US	284.1	32.51667	-98.05	19780308	9999	9999	3	0	0
GHCND:USC00415243	LIPAN TX US	284.1	32.51667	-98.05	19780309	9999	9999	0	0	0
GHCND:USC00415243	LIPAN TX US	284.1	32.51667	-98.05	19780310	9999	9999	0	0	0
GHCND:USC00415243	LIPAN TX US	284.1	32.51667	-98.05	19780311	9999	9999	0	0	0
GHCND:USC00415243	LIPAN TX US	284.1	32.51667	-98.05	19780312	9999	9999	0	0	0
GHCND:USC00415243	LIPAN TX US	284.1	32.51667	-98.05	19780313	9999	9999	0	0	0
GHCND:USC00415243	LIPAN TX US	284.1	32.51667	-98.05	19780314	9999	9999	0	0	0
GHCND:USC00415243	LIPAN TX US	284.1	32.51667	-98.05	19780315	9999	9999	0	0	0
GHCND:USC00415243	LIPAN TX US	284.1	32.51667	-98.05	19780316	9999	9999	0	0	0
GHCND:USC00415243	LIPAN TX US	284.1	32.51667	-98.05	19780317	9999	9999	0	0	0
GHCND:USC00415243	LIPAN TX US	284.1	32.51667	-98.05	19780318	9999	9999	0	0	0
GHCND:USC00415243	LIPAN TX US	284.1	32.51667	-98.05	19780319	9999	9999	0	0	0
GHCND:USC00415243	LIPAN TX US	284.1	32.51667	-98.05	19780320	9999	9999	0	0	0
GHCND:USC00415243	LIPAN TX US	284.1	32.51667	-98.05	19780321	9999	9999	0	0	0
GHCND:USC00415243	LIPAN TX US	284.1	32.51667	-98.05	19780322	9999	9999	0	0	0
GHCND:USC00415243	LIPAN TX US	284.1	32.51667	-98.05	19780323	9999	9999	0	0	0
GHCND:USC00415243	LIPAN TX US	284.1	32.51667	-98.05	19780324	9999	9999	170	0	0



STATION	STATION_NAME	ELEVATION	LATITUDE	LONGITUDE	DATE	DAPR	MDPR	PRCP	SNOW	SNWD
GHCND:USC00415243	LIPAN TX US	284.1	32.51667	-98.05	19780325	9999	9999	0	0	0
GHCND:USC00415243	LIPAN TX US	284.1	32.51667	-98.05	19780326	9999	9999	0	0	0
GHCND:USC00415243	LIPAN TX US	284.1	32.51667	-98.05	19780327	9999	9999	0	0	0
GHCND:USC00415243	LIPAN TX US	284.1	32.51667	-98.05	19780328	9999	9999	0	0	0
GHCND:USC00415243	LIPAN TX US	284.1	32.51667	-98.05	19780329	9999	9999	0	0	0
GHCND:USC00415243	LIPAN TX US	284.1	32.51667	-98.05	19780330	9999	9999	0	0	0
GHCND:USC00415243	LIPAN TX US	284.1	32.51667	-98.05	19780331	9999	9999	0	0	0
GHCND:USC00415243	LIPAN TX US	284.1	32.51667	-98.05	19780401	9999	9999	0	0	0
GHCND:USC00415243	LIPAN TX US	284.1	32.51667	-98.05	19780402	9999	9999	0	0	0
GHCND:USC00415243	LIPAN TX US	284.1	32.51667	-98.05	19780403	9999	9999	0	0	0
GHCND:USC00415243	LIPAN TX US	284.1	32.51667	-98.05	19780404	9999	9999	127	0	0
GHCND:USC00415243	LIPAN TX US	284.1	32.51667	-98.05	19780405	9999	9999	0	0	0
GHCND:USC00415243	LIPAN TX US	284.1	32.51667	-98.05	19780406	9999	9999	5	0	0
GHCND:USC00415243	LIPAN TX US	284.1	32.51667	-98.05	19780407	9999	9999	0	0	0
GHCND:USC00415243	LIPAN TX US	284.1	32.51667	-98.05	19780408	9999	9999	0	0	0
GHCND:USC00415243	LIPAN TX US	284.1	32.51667	-98.05	19780409	9999	9999	0	0	0
GHCND:USC00415243	LIPAN TX US	284.1	32.51667	-98.05	19780410	9999	9999	704	0	0
GHCND:USC00415243	LIPAN TX US	284.1	32.51667	-98.05	19780411	9999	9999	0	0	0
GHCND:USC00415243	LIPAN TX US	284.1	32.51667	-98.05	19780412	9999	9999	0	0	0
GHCND:USC00415243	LIPAN TX US	284.1	32.51667	-98.05	19780413	9999	9999	0	0	0
GHCND:USC00415243	LIPAN TX US	284.1	32.51667	-98.05	19780414	9999	9999	0	0	0
GHCND:USC00415243	LIPAN TX US	284.1	32.51667	-98.05	19780415	9999	9999	0	0	0
GHCND:USC00415243	LIPAN TX US	284.1	32.51667	-98.05	19780416	9999	9999	0	0	0
GHCND:USC00415243	LIPAN TX US	284.1	32.51667	-98.05	19780417	9999	9999	0	0	0
GHCND:USC00415243	LIPAN TX US	284.1	32.51667	-98.05	19780418	9999	9999	0	0	0
GHCND:USC00415243	LIPAN TX US	284.1	32.51667	-98.05	19780419	9999	9999	0	0	0
GHCND:USC00415243	LIPAN TX US	284.1	32.51667	-98.05	19780420	9999	9999	0	0	0
GHCND:USC00415243	LIPAN TX US	284.1	32.51667	-98.05	19780421	9999	9999	0	0	0
GHCND:USC00415243	LIPAN TX US	284.1	32.51667	-98.05	19780422	9999	9999	0	0	0
GHCND:USC00415243	LIPAN TX US	284.1	32.51667	-98.05	19780423	9999	9999	0	0	0
GHCND:USC00415243	LIPAN TX US	284.1	32.51667	-98.05	19780424	9999	9999	0	0	0
GHCND:USC00415243	LIPAN TX US	284.1	32.51667	-98.05	19780425	9999	9999	0	0	0
GHCND:USC00415243	LIPAN TX US	284.1	32.51667	-98.05	19780426	9999	9999	0	0	0
GHCND:USC00415243	LIPAN TX US	284.1	32.51667	-98.05	19780427	9999	9999	0	0	0
GHCND:USC00415243	LIPAN TX US	284.1	32.51667	-98.05	19780428	9999	9999	0	0	0
GHCND:USC00415243	LIPAN TX US	284.1	32.51667	-98.05	19780429	9999	9999	0	0	0
GHCND:USC00415243	LIPAN TX US	284.1	32.51667	-98.05	19780430	9999	9999	0	0	0
GHCND:USC00415243	LIPAN TX US	284.1	32.51667	-98.05	19780501	9999	9999	0	0	0
GHCND:USC00415243	LIPAN TX US	284.1	32.51667	-98.05	19780502	9999	9999	0	0	0
GHCND:USC00415243	LIPAN TX US	284.1	32.51667	-98.05	19780503	9999	9999	564	0	0
GHCND:USC00415243	LIPAN TX US	284.1	32.51667	-98.05	19780504	9999	9999	0	0	0

STATION	STATION_NAME	ELEVATION	LATITUDE	LONGITUDE	DATE	DAPR	MDPR	PRCP	SNOW	SNWD
GHCND:USC00415243	LIPAN TX US	284.1	32.51667	-98.05	19780505	9999	9999	0	0	0
GHCND:USC00415243	LIPAN TX US	284.1	32.51667	-98.05	19780506	9999	9999	0	0	0
GHCND:USC00415243	LIPAN TX US	284.1	32.51667	-98.05	19780507	9999	9999	5	0	0
GHCND:USC00415243	LIPAN TX US	284.1	32.51667	-98.05	19780508	9999	9999	0	0	0
GHCND:USC00415243	LIPAN TX US	284.1	32.51667	-98.05	19780509	9999	9999	0	0	0
GHCND:USC00415243	LIPAN TX US	284.1	32.51667	-98.05	19780510	9999	9999	0	0	0
GHCND:USC00415243	LIPAN TX US	284.1	32.51667	-98.05	19780511	9999	9999	13	0	0
GHCND:USC00415243	LIPAN TX US	284.1	32.51667	-98.05	19780512	9999	9999	0	0	0
GHCND:USC00415243	LIPAN TX US	284.1	32.51667	-98.05	19780513	9999	9999	0	0	0
GHCND:USC00415243	LIPAN TX US	284.1	32.51667	-98.05	19780514	9999	9999	0	0	0
GHCND:USC00415243	LIPAN TX US	284.1	32.51667	-98.05	19780515	9999	9999	0	0	0
GHCND:USC00415243	LIPAN TX US	284.1	32.51667	-98.05	19780516	9999	9999	0	0	0
GHCND:USC00415243	LIPAN TX US	284.1	32.51667	-98.05	19780517	9999	9999	20	0	0
GHCND:USC00415243	LIPAN TX US	284.1	32.51667	-98.05	19780518	9999	9999	5	0	0
GHCND:USC00415243	LIPAN TX US	284.1	32.51667	-98.05	19780519	9999	9999	0	0	0
GHCND:USC00415243	LIPAN TX US	284.1	32.51667	-98.05	19780520	9999	9999	0	0	0
GHCND:USC00415243	LIPAN TX US	284.1	32.51667	-98.05	19780521	9999	9999	152	0	0
GHCND:USC00415243	LIPAN TX US	284.1	32.51667	-98.05	19780522	9999	9999	114	0	0
GHCND:USC00415243	LIPAN TX US	284.1	32.51667	-98.05	19780523	9999	9999	0	0	0
GHCND:USC00415243	LIPAN TX US	284.1	32.51667	-98.05	19780524	9999	9999	0	0	0
GHCND:USC00415243	LIPAN TX US	284.1	32.51667	-98.05	19780525	9999	9999	0	0	0
GHCND:USC00415243	LIPAN TX US	284.1	32.51667	-98.05	19780526	9999	9999	0	0	0
GHCND:USC00415243	LIPAN TX US	284.1	32.51667	-98.05	19780527	9999	9999	0	0	0
GHCND:USC00415243	LIPAN TX US	284.1	32.51667	-98.05	19780528	9999	9999	0	0	0
GHCND:USC00415243	LIPAN TX US	284.1	32.51667	-98.05	19780529	9999	9999	503	0	0
GHCND:USC00415243	LIPAN TX US	284.1	32.51667	-98.05	19780530	9999	9999	0	0	0
GHCND:USC00415243	LIPAN TX US	284.1	32.51667	-98.05	19780531	9999	9999	0	0	0
GHCND:USC00415243	LIPAN TX US	284.1	32.51667	-98.05	19780601	9999	9999	0	0	0
GHCND:USC00415243	LIPAN TX US	284.1	32.51667	-98.05	19780602	9999	9999	0	0	0
GHCND:USC00415243	LIPAN TX US	284.1	32.51667	-98.05	19780603	9999	9999	0	0	0
GHCND:USC00415243	LIPAN TX US	284.1	32.51667	-98.05	19780604	9999	9999	0	0	0
GHCND:USC00415243	LIPAN TX US	284.1	32.51667	-98.05	19780605	9999	9999	0	0	0
GHCND:USC00415243	LIPAN TX US	284.1	32.51667	-98.05	19780606	9999	9999	150	0	0
GHCND:USC00415243	LIPAN TX US	284.1	32.51667	-98.05	19780607	9999	9999	0	0	0
GHCND:USC00415243	LIPAN TX US	284.1	32.51667	-98.05	19780608	9999	9999	0	0	0
GHCND:USC00415243	LIPAN TX US	284.1	32.51667	-98.05	19780609	9999	9999	0	0	0
GHCND:USC00415243	LIPAN TX US	284.1	32.51667	-98.05	19780610	9999	9999	0	0	0
GHCND:USC00415243	LIPAN TX US	284.1	32.51667	-98.05	19780611	9999	9999	0	0	0
GHCND:USC00415243	LIPAN TX US	284.1	32.51667	-98.05	19780612	9999	9999	0	0	0
GHCND:USC00415243	LIPAN TX US	284.1	32.51667	-98.05	19780613	9999	9999	0	0	0
GHCND:USC00415243	LIPAN TX US	284.1	32.51667	-98.05	19780614	9999	9999	20	0	0

STATION	STATION_NAME	ELEVATION	LATITUDE	LONGITUDE	DATE	DAPR	MDPR	PRCP	SNOW	SNWD
GHCND:USC00415243	LIPAN TX US	284.1	32.51667	-98.05	19780615	9999	9999	0	0	0
GHCND:USC00415243	LIPAN TX US	284.1	32.51667	-98.05	19780616	9999	9999	0	0	0
GHCND:USC00415243	LIPAN TX US	284.1	32.51667	-98.05	19780617	9999	9999	0	0	0
GHCND:USC00415243	LIPAN TX US	284.1	32.51667	-98.05	19780618	9999	9999	0	0	0
GHCND:USC00415243	LIPAN TX US	284.1	32.51667	-98.05	19780619	9999	9999	0	0	0
GHCND:USC00415243	LIPAN TX US	284.1	32.51667	-98.05	19780620	9999	9999	0	0	0
GHCND:USC00415243	LIPAN TX US	284.1	32.51667	-98.05	19780621	9999	9999	0	0	0
GHCND:USC00415243	LIPAN TX US	284.1	32.51667	-98.05	19780622	9999	9999	0	0	0
GHCND:USC00415243	LIPAN TX US	284.1	32.51667	-98.05	19780623	9999	9999	0	0	0
GHCND:USC00415243	LIPAN TX US	284.1	32.51667	-98.05	19780624	9999	9999	0	0	0
GHCND:USC00415243	LIPAN TX US	284.1	32.51667	-98.05	19780625	9999	9999	0	0	0
GHCND:USC00415243	LIPAN TX US	284.1	32.51667	-98.05	19780626	9999	9999	0	0	0
GHCND:USC00415243	LIPAN TX US	284.1	32.51667	-98.05	19780627	9999	9999	0	0	0
GHCND:USC00415243	LIPAN TX US	284.1	32.51667	-98.05	19780628	9999	9999	0	0	0
GHCND:USC00415243	LIPAN TX US	284.1	32.51667	-98.05	19780629	9999	9999	0	0	0
GHCND:USC00415243	LIPAN TX US	284.1	32.51667	-98.05	19780630	9999	9999	0	0	0
GHCND:USC00415243	LIPAN TX US	284.1	32.51667	-98.05	19780701	9999	9999	0	0	0
GHCND:USC00415243	LIPAN TX US	284.1	32.51667	-98.05	19780702	9999	9999	0	0	0
GHCND:USC00415243	LIPAN TX US	284.1	32.51667	-98.05	19780703	9999	9999	0	0	0
GHCND:USC00415243	LIPAN TX US	284.1	32.51667	-98.05	19780704	9999	9999	0	0	0
GHCND:USC00415243	LIPAN TX US	284.1	32.51667	-98.05	19780705	9999	9999	0	0	0
GHCND:USC00415243	LIPAN TX US	284.1	32.51667	-98.05	19780706	9999	9999	0	0	0
GHCND:USC00415243	LIPAN TX US	284.1	32.51667	-98.05	19780707	9999	9999	0	0	0
GHCND:USC00415243	LIPAN TX US	284.1	32.51667	-98.05	19780708	9999	9999	0	0	0
GHCND:USC00415243	LIPAN TX US	284.1	32.51667	-98.05	19780709	9999	9999	0	0	0
GHCND:USC00415243	LIPAN TX US	284.1	32.51667	-98.05	19780710	9999	9999	0	0	0
GHCND:USC00415243	LIPAN TX US	284.1	32.51667	-98.05	19780711	9999	9999	0	0	0
GHCND:USC00415243	LIPAN TX US	284.1	32.51667	-98.05	19780712	9999	9999	0	0	0
GHCND:USC00415243	LIPAN TX US	284.1	32.51667	-98.05	19780713	9999	9999	0	0	0
GHCND:USC00415243	LIPAN TX US	284.1	32.51667	-98.05	19780714	9999	9999	0	0	0
GHCND:USC00415243	LIPAN TX US	284.1	32.51667	-98.05	19780715	9999	9999	0	0	0
GHCND:USC00415243	LIPAN TX US	284.1	32.51667	-98.05	19780716	9999	9999	41	0	0
GHCND:USC00415243	LIPAN TX US	284.1	32.51667	-98.05	19780717	9999	9999	0	0	0
GHCND:USC00415243	LIPAN TX US	284.1	32.51667	-98.05	19780718	9999	9999	0	0	0
GHCND:USC00415243	LIPAN TX US	284.1	32.51667	-98.05	19780719	9999	9999	0	0	0
GHCND:USC00415243	LIPAN TX US	284.1	32.51667	-98.05	19780720	9999	9999	0	0	0
GHCND:USC00415243	LIPAN TX US	284.1	32.51667	-98.05	19780721	9999	9999	0	0	0
GHCND:USC00415243	LIPAN TX US	284.1	32.51667	-98.05	19780722	9999	9999	0	0	0
GHCND:USC00415243	LIPAN TX US	284.1	32.51667	-98.05	19780723	9999	9999	36	0	0
GHCND:USC00415243	LIPAN TX US	284.1	32.51667	-98.05	19780724	9999	9999	3	0	0
GHCND:USC00415243	LIPAN TX US	284.1	32.51667	-98.05	19780725	9999	9999	0	0	0

STATION	STATION_NAME	ELEVATION	LATITUDE	LONGITUDE	DATE	DAPR	MDPR	PRCP	SNOW	SNWD
GHCND:USC00415243	LIPAN TX US	284.1	32.51667	-98.05	19780726	9999	9999	0	0	0
GHCND:USC00415243	LIPAN TX US	284.1	32.51667	-98.05	19780727	9999	9999	0	0	0
GHCND:USC00415243	LIPAN TX US	284.1	32.51667	-98.05	19780728	9999	9999	0	0	0
GHCND:USC00415243	LIPAN TX US	284.1	32.51667	-98.05	19780729	9999	9999	0	0	0
GHCND:USC00415243	LIPAN TX US	284.1	32.51667	-98.05	19780730	9999	9999	0	0	0
GHCND:USC00415243	LIPAN TX US	284.1	32.51667	-98.05	19780731	9999	9999	0	0	0
GHCND:USC00415243	LIPAN TX US	284.1	32.51667	-98.05	19780801	9999	9999	0	0	0
GHCND:USC00415243	LIPAN TX US	284.1	32.51667	-98.05	19780802	9999	9999	0	0	0
GHCND:USC00415243	LIPAN TX US	284.1	32.51667	-98.05	19780803	9999	9999	147	0	0
GHCND:USC00415243	LIPAN TX US	284.1	32.51667	-98.05	19780804	9999	9999	30	0	0
GHCND:USC00415243	LIPAN TX US	284.1	32.51667	-98.05	19780805	9999	9999	13	0	0
GHCND:USC00415243	LIPAN TX US	284.1	32.51667	-98.05	19780806	9999	9999	66	0	0
GHCND:USC00415243	LIPAN TX US	284.1	32.51667	-98.05	19780807	9999	9999	0	0	0
GHCND:USC00415243	LIPAN TX US	284.1	32.51667	-98.05	19780808	9999	9999	0	0	0
GHCND:USC00415243	LIPAN TX US	284.1	32.51667	-98.05	19780809	9999	9999	0	0	0
GHCND:USC00415243	LIPAN TX US	284.1	32.51667	-98.05	19780810	9999	9999	0	0	0
GHCND:USC00415243	LIPAN TX US	284.1	32.51667	-98.05	19780811	9999	9999	0	0	0
GHCND:USC00415243	LIPAN TX US	284.1	32.51667	-98.05	19780812	9999	9999	0	0	0
GHCND:USC00415243	LIPAN TX US	284.1	32.51667	-98.05	19780813	9999	9999	0	0	0
GHCND:USC00415243	LIPAN TX US	284.1	32.51667	-98.05	19780814	9999	9999	0	0	0
GHCND:USC00415243	LIPAN TX US	284.1	32.51667	-98.05	19780815	9999	9999	0	0	0
GHCND:USC00415243	LIPAN TX US	284.1	32.51667	-98.05	19780816	9999	9999	0	0	0
GHCND:USC00415243	LIPAN TX US	284.1	32.51667	-98.05	19780817	9999	9999	0	0	0
GHCND:USC00415243	LIPAN TX US	284.1	32.51667	-98.05	19780818	9999	9999	0	0	0
GHCND:USC00415243	LIPAN TX US	284.1	32.51667	-98.05	19780819	9999	9999	0	0	0
GHCND:USC00415243	LIPAN TX US	284.1	32.51667	-98.05	19780820	9999	9999	0	0	0
GHCND:USC00415243	LIPAN TX US	284.1	32.51667	-98.05	19780821	9999	9999	0	0	0
GHCND:USC00415243	LIPAN TX US	284.1	32.51667	-98.05	19780822	9999	9999	0	0	0
GHCND:USC00415243	LIPAN TX US	284.1	32.51667	-98.05	19780823	9999	9999	0	0	0
GHCND:USC00415243	LIPAN TX US	284.1	32.51667	-98.05	19780824	9999	9999	0	0	0
GHCND:USC00415243	LIPAN TX US	284.1	32.51667	-98.05	19780825	9999	9999	0	0	0
GHCND:USC00415243	LIPAN TX US	284.1	32.51667	-98.05	19780826	9999	9999	0	0	0
GHCND:USC00415243	LIPAN TX US	284.1	32.51667	-98.05	19780827	9999	9999	0	0	0
GHCND:USC00415243	LIPAN TX US	284.1	32.51667	-98.05	19780828	9999	9999	0	0	0
GHCND:USC00415243	LIPAN TX US	284.1	32.51667	-98.05	19780829	9999	9999	94	0	0
GHCND:USC00415243	LIPAN TX US	284.1	32.51667	-98.05	19780830	9999	9999	23	0	0
GHCND:USC00415243	LIPAN TX US	284.1	32.51667	-98.05	19780831	9999	9999	0	0	0
GHCND:USC00415243	LIPAN TX US	284.1	32.51667	-98.05	19780901	9999	9999	0	0	0
GHCND:USC00415243	LIPAN TX US	284.1	32.51667	-98.05	19780902	9999	9999	114	0	0
GHCND:USC00415243	LIPAN TX US	284.1	32.51667	-98.05	19780903	9999	9999	0	0	0
GHCND:USC00415243	LIPAN TX US	284.1	32.51667	-98.05	19780904	9999	9999	0	0	0

STATION	STATION_NAME	ELEVATION	LATITUDE	LONGITUDE	DATE	DAPR	MDPR	PRCP	SNOW	SNWD
GHCND:USC00415243	LIPAN TX US	284.1	32.51667	-98.05	19780905	9999	9999	13	0	0
GHCND:USC00415243	LIPAN TX US	284.1	32.51667	-98.05	19780906	9999	9999	0	0	0
GHCND:USC00415243	LIPAN TX US	284.1	32.51667	-98.05	19780907	9999	9999	0	0	0
GHCND:USC00415243	LIPAN TX US	284.1	32.51667	-98.05	19780908	9999	9999	13	0	0
GHCND:USC00415243	LIPAN TX US	284.1	32.51667	-98.05	19780909	9999	9999	69	0	0
GHCND:USC00415243	LIPAN TX US	284.1	32.51667	-98.05	19780910	9999	9999	5	0	0
GHCND:USC00415243	LIPAN TX US	284.1	32.51667	-98.05	19780911	9999	9999	0	0	0
GHCND:USC00415243	LIPAN TX US	284.1	32.51667	-98.05	19780912	9999	9999	3	0	0
GHCND:USC00415243	LIPAN TX US	284.1	32.51667	-98.05	19780913	9999	9999	0	0	0
GHCND:USC00415243	LIPAN TX US	284.1	32.51667	-98.05	19780914	9999	9999	0	0	0
GHCND:USC00415243	LIPAN TX US	284.1	32.51667	-98.05	19780915	9999	9999	0	0	0
GHCND:USC00415243	LIPAN TX US	284.1	32.51667	-98.05	19780916	9999	9999	0	0	0
GHCND:USC00415243	LIPAN TX US	284.1	32.51667	-98.05	19780917	9999	9999	0	0	0
GHCND:USC00415243	LIPAN TX US	284.1	32.51667	-98.05	19780918	9999	9999	0	0	0
GHCND:USC00415243	LIPAN TX US	284.1	32.51667	-98.05	19780919	9999	9999	0	0	0
GHCND:USC00415243	LIPAN TX US	284.1	32.51667	-98.05	19780920	9999	9999	0	0	0
GHCND:USC00415243	LIPAN TX US	284.1	32.51667	-98.05	19780921	9999	9999	0	0	0
GHCND:USC00415243	LIPAN TX US	284.1	32.51667	-98.05	19780922	9999	9999	0	0	0
GHCND:USC00415243	LIPAN TX US	284.1	32.51667	-98.05	19780923	9999	9999	0	0	0
GHCND:USC00415243	LIPAN TX US	284.1	32.51667	-98.05	19780924	9999	9999	0	0	0
GHCND:USC00415243	LIPAN TX US	284.1	32.51667	-98.05	19780925	9999	9999	0	0	0
GHCND:USC00415243	LIPAN TX US	284.1	32.51667	-98.05	19780926	9999	9999	10	0	0
GHCND:USC00415243	LIPAN TX US	284.1	32.51667	-98.05	19780927	9999	9999	48	0	0
GHCND:USC00415243	LIPAN TX US	284.1	32.51667	-98.05	19780928	9999	9999	25	0	0
GHCND:USC00415243	LIPAN TX US	284.1	32.51667	-98.05	19780929	9999	9999	0	0	0
GHCND:USC00415243	LIPAN TX US	284.1	32.51667	-98.05	19780930	9999	9999	0	0	0
GHCND:USC00415243	LIPAN TX US	284.1	32.51667	-98.05	19781001	9999	9999	0	0	0
GHCND:USC00415243	LIPAN TX US	284.1	32.51667	-98.05	19781002	9999	9999	0	0	0
GHCND:USC00415243	LIPAN TX US	284.1	32.51667	-98.05	19781003	9999	9999	0	0	0
GHCND:USC00415243	LIPAN TX US	284.1	32.51667	-98.05	19781004	9999	9999	0	0	0
GHCND:USC00415243	LIPAN TX US	284.1	32.51667	-98.05	19781005	9999	9999	13	0	0
GHCND:USC00415243	LIPAN TX US	284.1	32.51667	-98.05	19781006	9999	9999	41	0	0
GHCND:USC00415243	LIPAN TX US	284.1	32.51667	-98.05	19781007	9999	9999	0	0	0
GHCND:USC00415243	LIPAN TX US	284.1	32.51667	-98.05	19781008	9999	9999	0	0	0
GHCND:USC00415243	LIPAN TX US	284.1	32.51667	-98.05	19781009	9999	9999	0	0	0
GHCND:USC00415243	LIPAN TX US	284.1	32.51667	-98.05	19781010	9999	9999	0	0	0
GHCND:USC00415243	LIPAN TX US	284.1	32.51667	-98.05	19781011	9999	9999	0	0	0
GHCND:USC00415243	LIPAN TX US	284.1	32.51667	-98.05	19781012	9999	9999	0	0	0
GHCND:USC00415243	LIPAN TX US	284.1	32.51667	-98.05	19781013	9999	9999	0	0	0
GHCND:USC00415243	LIPAN TX US	284.1	32.51667	-98.05	19781014	9999	9999	0	0	0
GHCND:USC00415243	LIPAN TX US	284.1	32.51667	-98.05	19781015	9999	9999	0	0	0

STATION	STATION_NAME	ELEVATION	LATITUDE	LONGITUDE	DATE	DAPR	MDPR	PRCP	SNOW	SNWD
GHCND:USC00415243	LIPAN TX US	284.1	32.51667	-98.05	19781016	9999	9999	0	0	0
GHCND:USC00415243	LIPAN TX US	284.1	32.51667	-98.05	19781017	9999	9999	0	0	0
GHCND:USC00415243	LIPAN TX US	284.1	32.51667	-98.05	19781018	9999	9999	0	0	0
GHCND:USC00415243	LIPAN TX US	284.1	32.51667	-98.05	19781019	9999	9999	0	0	0
GHCND:USC00415243	LIPAN TX US	284.1	32.51667	-98.05	19781020	9999	9999	0	0	0
GHCND:USC00415243	LIPAN TX US	284.1	32.51667	-98.05	19781021	9999	9999	0	0	0
GHCND:USC00415243	LIPAN TX US	284.1	32.51667	-98.05	19781022	9999	9999	0	0	0
GHCND:USC00415243	LIPAN TX US	284.1	32.51667	-98.05	19781023	9999	9999	3	0	0
GHCND:USC00415243	LIPAN TX US	284.1	32.51667	-98.05	19781024	9999	9999	0	0	0
GHCND:USC00415243	LIPAN TX US	284.1	32.51667	-98.05	19781025	9999	9999	8	0	0
GHCND:USC00415243	LIPAN TX US	284.1	32.51667	-98.05	19781026	9999	9999	8	0	0
GHCND:USC00415243	LIPAN TX US	284.1	32.51667	-98.05	19781027	9999	9999	0	0	0
GHCND:USC00415243	LIPAN TX US	284.1	32.51667	-98.05	19781028	9999	9999	0	0	0
GHCND:USC00415243	LIPAN TX US	284.1	32.51667	-98.05	19781029	9999	9999	0	0	0
GHCND:USC00415243	LIPAN TX US	284.1	32.51667	-98.05	19781030	9999	9999	0	0	0
GHCND:USC00415243	LIPAN TX US	284.1	32.51667	-98.05	19781031	9999	9999	0	0	0
GHCND:USC00415243	LIPAN TX US	284.1	32.51667	-98.05	19781101	9999	9999	0	0	0
GHCND:USC00415243	LIPAN TX US	284.1	32.51667	-98.05	19781102	9999	9999	0	0	0
GHCND:USC00415243	LIPAN TX US	284.1	32.51667	-98.05	19781103	9999	9999	0	0	0
GHCND:USC00415243	LIPAN TX US	284.1	32.51667	-98.05	19781104	9999	9999	0	0	0
GHCND:USC00415243	LIPAN TX US	284.1	32.51667	-98.05	19781105	9999	9999	0	0	0
GHCND:USC00415243	LIPAN TX US	284.1	32.51667	-98.05	19781106	9999	9999	193	0	0
GHCND:USC00415243	LIPAN TX US	284.1	32.51667	-98.05	19781107	9999	9999	38	0	0
GHCND:USC00415243	LIPAN TX US	284.1	32.51667	-98.05	19781108	9999	9999	0	0	0
GHCND:USC00415243	LIPAN TX US	284.1	32.51667	-98.05	19781109	9999	9999	0	0	0
GHCND:USC00415243	LIPAN TX US	284.1	32.51667	-98.05	19781110	9999	9999	0	0	0
GHCND:USC00415243	LIPAN TX US	284.1	32.51667	-98.05	19781111	9999	9999	0	0	0
GHCND:USC00415243	LIPAN TX US	284.1	32.51667	-98.05	19781112	9999	9999	10	0	0
GHCND:USC00415243	LIPAN TX US	284.1	32.51667	-98.05	19781113	9999	9999	0	0	0
GHCND:USC00415243	LIPAN TX US	284.1	32.51667	-98.05	19781114	9999	9999	30	0	0
GHCND:USC00415243	LIPAN TX US	284.1	32.51667	-98.05	19781115	9999	9999	76	0	0
GHCND:USC00415243	LIPAN TX US	284.1	32.51667	-98.05	19781116	9999	9999	91	0	0
GHCND:USC00415243	LIPAN TX US	284.1	32.51667	-98.05	19781117	9999	9999	117	0	0
GHCND:USC00415243	LIPAN TX US	284.1	32.51667	-98.05	19781118	9999	9999	0	0	0
GHCND:USC00415243	LIPAN TX US	284.1	32.51667	-98.05	19781119	9999	9999	5	0	0
GHCND:USC00415243	LIPAN TX US	284.1	32.51667	-98.05	19781120	9999	9999	30	0	0
GHCND:USC00415243	LIPAN TX US	284.1	32.51667	-98.05	19781121	9999	9999	5	0	0
GHCND:USC00415243	LIPAN TX US	284.1	32.51667	-98.05	19781122	9999	9999	8	0	0
GHCND:USC00415243	LIPAN TX US	284.1	32.51667	-98.05	19781123	9999	9999	0	0	0
GHCND:USC00415243	LIPAN TX US	284.1	32.51667	-98.05	19781124	9999	9999	3	0	0
GHCND:USC00415243	LIPAN TX US	284.1	32.51667	-98.05	19781125	9999	9999	0	0	0

STATION	STATION_NAME	ELEVATION	LATITUDE	LONGITUDE	DATE	DAPR	MDPR	PRCP	SNOW	SNWD
GHCND:USC00415243	LIPAN TX US	284.1	32.51667	-98.05	19781126	9999	9999	8	0	0
GHCND:USC00415243	LIPAN TX US	284.1	32.51667	-98.05	19781127	9999	9999	0	0	0
GHCND:USC00415243	LIPAN TX US	284.1	32.51667	-98.05	19781128	9999	9999	0	0	0
GHCND:USC00415243	LIPAN TX US	284.1	32.51667	-98.05	19781129	9999	9999	0	0	0
GHCND:USC00415243	LIPAN TX US	284.1	32.51667	-98.05	19781130	9999	9999	0	0	0
GHCND:USC00415243	LIPAN TX US	284.1	32.51667	-98.05	19781201	9999	9999	0	0	0
GHCND:USC00415243	LIPAN TX US	284.1	32.51667	-98.05	19781202	9999	9999	0	0	0
GHCND:USC00415243	LIPAN TX US	284.1	32.51667	-98.05	19781203	9999	9999	0	0	0
GHCND:USC00415243	LIPAN TX US	284.1	32.51667	-98.05	19781204	9999	9999	0	0	0
GHCND:USC00415243	LIPAN TX US	284.1	32.51667	-98.05	19781205	9999	9999	0	0	0
GHCND:USC00415243	LIPAN TX US	284.1	32.51667	-98.05	19781206	9999	9999	0	0	0
GHCND:USC00415243	LIPAN TX US	284.1	32.51667	-98.05	19781207	9999	9999	0	0	0
GHCND:USC00415243	LIPAN TX US	284.1	32.51667	-98.05	19781208	9999	9999	0	0	0
GHCND:USC00415243	LIPAN TX US	284.1	32.51667	-98.05	19781209	9999	9999	0	0	0
GHCND:USC00415243	LIPAN TX US	284.1	32.51667	-98.05	19781210	9999	9999	0	0	0
GHCND:USC00415243	LIPAN TX US	284.1	32.51667	-98.05	19781211	9999	9999	0	0	0
GHCND:USC00415243	LIPAN TX US	284.1	32.51667	-98.05	19781212	9999	9999	0	0	0
GHCND:USC00415243	LIPAN TX US	284.1	32.51667	-98.05	19781213	9999	9999	0	0	0
GHCND:USC00415243	LIPAN TX US	284.1	32.51667	-98.05	19781214	9999	9999	0	0	0
GHCND:USC00415243	LIPAN TX US	284.1	32.51667	-98.05	19781215	9999	9999	0	0	0
GHCND:USC00415243	LIPAN TX US	284.1	32.51667	-98.05	19781216	9999	9999	0	0	0
GHCND:USC00415243	LIPAN TX US	284.1	32.51667	-98.05	19781217	9999	9999	0	0	0
GHCND:USC00415243	LIPAN TX US	284.1	32.51667	-98.05	19781218	9999	9999	0	0	0
GHCND:USC00415243	LIPAN TX US	284.1	32.51667	-98.05	19781219	9999	9999	0	0	0
GHCND:USC00415243	LIPAN TX US	284.1	32.51667	-98.05	19781220	9999	9999	0	0	0
GHCND:USC00415243	LIPAN TX US	284.1	32.51667	-98.05	19781221	9999	9999	0	0	0
GHCND:USC00415243	LIPAN TX US	284.1	32.51667	-98.05	19781222	9999	9999	0	0	0
GHCND:USC00415243	LIPAN TX US	284.1	32.51667	-98.05	19781223	9999	9999	0	0	0
GHCND:USC00415243	LIPAN TX US	284.1	32.51667	-98.05	19781224	9999	9999	0	0	0
GHCND:USC00415243	LIPAN TX US	284.1	32.51667	-98.05	19781225	9999	9999	0	0	0
GHCND:USC00415243	LIPAN TX US	284.1	32.51667	-98.05	19781226	9999	9999	0	0	0
GHCND:USC00415243	LIPAN TX US	284.1	32.51667	-98.05	19781227	9999	9999	0	0	0
GHCND:USC00415243	LIPAN TX US	284.1	32.51667	-98.05	19781228	9999	9999	0	0	0
GHCND:USC00415243	LIPAN TX US	284.1	32.51667	-98.05	19781229	9999	9999	0	0	0
GHCND:USC00415243	LIPAN TX US	284.1	32.51667	-98.05	19781230	9999	9999	0	0	0
GHCND:USC00415243	LIPAN TX US	284.1	32.51667	-98.05	19781231	9999	9999	147	25	25
GHCND:USC00415243	LIPAN TX US	284.1	32.51667	-98.05	19790101	9999	9999	5	0	0
GHCND:USC00415243	LIPAN TX US	284.1	32.51667	-98.05	19790102	9999	9999	0	0	0
GHCND:USC00415243	LIPAN TX US	284.1	32.51667	-98.05	19790103	9999	9999	0	0	0
GHCND:USC00415243	LIPAN TX US	284.1	32.51667	-98.05	19790104	9999	9999	0	0	0
GHCND:USC00415243	LIPAN TX US	284.1	32.51667	-98.05	19790105	9999	9999	25	25	25

STATION	STATION_NAME	ELEVATION	LATITUDE	LONGITUDE	DATE	DAPR	MDPR	PRCP	SNOW	SNWD
GHCND:USC00415243	LIPAN TX US	284.1	32.51667	-98.05	19790106	9999	9999	8	0	25
GHCND:USC00415243	LIPAN TX US	284.1	32.51667	-98.05	19790107	9999	9999	0	0	0
GHCND:USC00415243	LIPAN TX US	284.1	32.51667	-98.05	19790108	9999	9999	0	0	0
GHCND:USC00415243	LIPAN TX US	284.1	32.51667	-98.05	19790109	9999	9999	0	0	0
GHCND:USC00415243	LIPAN TX US	284.1	32.51667	-98.05	19790110	9999	9999	0	0	0
GHCND:USC00415243	LIPAN TX US	284.1	32.51667	-98.05	19790111	9999	9999	185	8	0
GHCND:USC00415243	LIPAN TX US	284.1	32.51667	-98.05	19790112	9999	9999	0	0	0
GHCND:USC00415243	LIPAN TX US	284.1	32.51667	-98.05	19790113	9999	9999	0	0	0
GHCND:USC00415243	LIPAN TX US	284.1	32.51667	-98.05	19790114	9999	9999	0	0	0
GHCND:USC00415243	LIPAN TX US	284.1	32.51667	-98.05	19790115	9999	9999	0	0	0
GHCND:USC00415243	LIPAN TX US	284.1	32.51667	-98.05	19790116	9999	9999	0	0	0
GHCND:USC00415243	LIPAN TX US	284.1	32.51667	-98.05	19790117	9999	9999	0	0	0
GHCND:USC00415243	LIPAN TX US	284.1	32.51667	-98.05	19790118	9999	9999	0	0	0
GHCND:USC00415243	LIPAN TX US	284.1	32.51667	-98.05	19790119	9999	9999	165	0	0
GHCND:USC00415243	LIPAN TX US	284.1	32.51667	-98.05	19790120	9999	9999	310	0	0
GHCND:USC00415243	LIPAN TX US	284.1	32.51667	-98.05	19790121	9999	9999	0	0	0
GHCND:USC00415243	LIPAN TX US	284.1	32.51667	-98.05	19790122	9999	9999	0	0	0
GHCND:USC00415243	LIPAN TX US	284.1	32.51667	-98.05	19790123	9999	9999	0	0	0
GHCND:USC00415243	LIPAN TX US	284.1	32.51667	-98.05	19790124	9999	9999	0	0	0
GHCND:USC00415243	LIPAN TX US	284.1	32.51667	-98.05	19790125	9999	9999	0	0	0
GHCND:USC00415243	LIPAN TX US	284.1	32.51667	-98.05	19790126	9999	9999	152	0	0
GHCND:USC00415243	LIPAN TX US	284.1	32.51667	-98.05	19790127	9999	9999	13	0	0
GHCND:USC00415243	LIPAN TX US	284.1	32.51667	-98.05	19790128	9999	9999	0	0	0
GHCND:USC00415243	LIPAN TX US	284.1	32.51667	-98.05	19790129	9999	9999	25	0	0
GHCND:USC00415243	LIPAN TX US	284.1	32.51667	-98.05	19790130	9999	9999	18	0	0
GHCND:USC00415243	LIPAN TX US	284.1	32.51667	-98.05	19790131	9999	9999	0	0	0
GHCND:USC00415243	LIPAN TX US	284.1	32.51667	-98.05	19790201	9999	9999	0	0	0
GHCND:USC00415243	LIPAN TX US	284.1	32.51667	-98.05	19790202	9999	9999	0	0	0
GHCND:USC00415243	LIPAN TX US	284.1	32.51667	-98.05	19790203	9999	9999	0	0	0
GHCND:USC00415243	LIPAN TX US	284.1	32.51667	-98.05	19790204	9999	9999	0	0	0
GHCND:USC00415243	LIPAN TX US	284.1	32.51667	-98.05	19790205	9999	9999	76	0	0
GHCND:USC00415243	LIPAN TX US	284.1	32.51667	-98.05	19790206	9999	9999	102	51	25
GHCND:USC00415243	LIPAN TX US	284.1	32.51667	-98.05	19790207	9999	9999	0	0	0
GHCND:USC00415243	LIPAN TX US	284.1	32.51667	-98.05	19790208	9999	9999	0	0	0
GHCND:USC00415243	LIPAN TX US	284.1	32.51667	-98.05	19790209	9999	9999	0	0	0
GHCND:USC00415243	LIPAN TX US	284.1	32.51667	-98.05	19790210	9999	9999	0	0	0
GHCND:USC00415243	LIPAN TX US	284.1	32.51667	-98.05	19790211	9999	9999	0	0	0
GHCND:USC00415243	LIPAN TX US	284.1	32.51667	-98.05	19790212	9999	9999	0	0	0
GHCND:USC00415243	LIPAN TX US	284.1	32.51667	-98.05	19790213	9999	9999	0	0	0
GHCND:USC00415243	LIPAN TX US	284.1	32.51667	-98.05	19790214	9999	9999	0	0	0
GHCND:USC00415243	LIPAN TX US	284.1	32.51667	-98.05	19790215	9999	9999	0	0	0



STATION	STATION_NAME	ELEVATION	LATITUDE	LONGITUDE	DATE	DAPR	MDPR	PRCP	SNOW	SNWD
GHCND:USC00415243	LIPAN TX US	284.1	32.51667	-98.05	19790216	9999	9999	0	0	0
GHCND:USC00415243	LIPAN TX US	284.1	32.51667	-98.05	19790217	9999	9999	64	25	0
GHCND:USC00415243	LIPAN TX US	284.1	32.51667	-98.05	19790218	9999	9999	46	51	0
GHCND:USC00415243	LIPAN TX US	284.1	32.51667	-98.05	19790219	9999	9999	0	0	0
GHCND:USC00415243	LIPAN TX US	284.1	32.51667	-98.05	19790220	9999	9999	0	0	0
GHCND:USC00415243	LIPAN TX US	284.1	32.51667	-98.05	19790221	9999	9999	0	0	0
GHCND:USC00415243	LIPAN TX US	284.1	32.51667	-98.05	19790222	9999	9999	5	0	0
GHCND:USC00415243	LIPAN TX US	284.1	32.51667	-98.05	19790223	9999	9999	0	0	0
GHCND:USC00415243	LIPAN TX US	284.1	32.51667	-98.05	19790224	9999	9999	140	0	0
GHCND:USC00415243	LIPAN TX US	284.1	32.51667	-98.05	19790225	9999	9999	64	0	0
GHCND:USC00415243	LIPAN TX US	284.1	32.51667	-98.05	19790226	9999	9999	0	0	0
GHCND:USC00415243	LIPAN TX US	284.1	32.51667	-98.05	19790227	9999	9999	0	0	0
GHCND:USC00415243	LIPAN TX US	284.1	32.51667	-98.05	19790228	9999	9999	20	0	0
GHCND:USC00415243	LIPAN TX US	284.1	32.51667	-98.05	19790301	9999	9999	0	0	0
GHCND:USC00415243	LIPAN TX US	284.1	32.51667	-98.05	19790302	9999	9999	0	0	0
GHCND:USC00415243	LIPAN TX US	284.1	32.51667	-98.05	19790303	9999	9999	152	0	0
GHCND:USC00415243	LIPAN TX US	284.1	32.51667	-98.05	19790304	9999	9999	0	0	0
GHCND:USC00415243	LIPAN TX US	284.1	32.51667	-98.05	19790305	9999	9999	0	0	0
GHCND:USC00415243	LIPAN TX US	284.1	32.51667	-98.05	19790306	9999	9999	0	0	0
GHCND:USC00415243	LIPAN TX US	284.1	32.51667	-98.05	19790307	9999	9999	0	0	0
GHCND:USC00415243	LIPAN TX US	284.1	32.51667	-98.05	19790308	9999	9999	0	0	0
GHCND:USC00415243	LIPAN TX US	284.1	32.51667	-98.05	19790309	9999	9999	0	0	0
GHCND:USC00415243	LIPAN TX US	284.1	32.51667	-98.05	19790310	9999	9999	0	0	0
GHCND:USC00415243	LIPAN TX US	284.1	32.51667	-98.05	19790311	9999	9999	0	0	0
GHCND:USC00415243	LIPAN TX US	284.1	32.51667	-98.05	19790312	9999	9999	0	0	0
GHCND:USC00415243	LIPAN TX US	284.1	32.51667	-98.05	19790313	9999	9999	0	0	0
GHCND:USC00415243	LIPAN TX US	284.1	32.51667	-98.05	19790314	9999	9999	0	0	0
GHCND:USC00415243	LIPAN TX US	284.1	32.51667	-98.05	19790315	9999	9999	0	0	0
GHCND:USC00415243	LIPAN TX US	284.1	32.51667	-98.05	19790316	9999	9999	389	0	0
GHCND:USC00415243	LIPAN TX US	284.1	32.51667	-98.05	19790317	9999	9999	25	0	0
GHCND:USC00415243	LIPAN TX US	284.1	32.51667	-98.05	19790318	9999	9999	15	0	0
GHCND:USC00415243	LIPAN TX US	284.1	32.51667	-98.05	19790319	9999	9999	69	0	0
GHCND:USC00415243	LIPAN TX US	284.1	32.51667	-98.05	19790320	9999	9999	231	0	0
GHCND:USC00415243	LIPAN TX US	284.1	32.51667	-98.05	19790321	9999	9999	13	0	0
GHCND:USC00415243	LIPAN TX US	284.1	32.51667	-98.05	19790322	9999	9999	102	0	0
GHCND:USC00415243	LIPAN TX US	284.1	32.51667	-98.05	19790323	9999	9999	0	0	0
GHCND:USC00415243	LIPAN TX US	284.1	32.51667	-98.05	19790324	9999	9999	0	0	0
GHCND:USC00415243	LIPAN TX US	284.1	32.51667	-98.05	19790325	9999	9999	0	0	0
GHCND:USC00415243	LIPAN TX US	284.1	32.51667	-98.05	19790326	9999	9999	0	0	0
GHCND:USC00415243	LIPAN TX US	284.1	32.51667	-98.05	19790327	9999	9999	10	0	0
GHCND:USC00415243	LIPAN TX US	284.1	32.51667	-98.05	19790328	9999	9999	0	0	0

STATION	STATION_NAME	ELEVATION	LATITUDE	LONGITUDE	DATE	DAPR	MDPR	PRCP	SNOW	SNWD
GHCND:USC00415243	LIPAN TX US	284.1	32.51667	-98.05	19790329	9999	9999	15	0	0
GHCND:USC00415243	LIPAN TX US	284.1	32.51667	-98.05	19790330	9999	9999	310	0	0
GHCND:USC00415243	LIPAN TX US	284.1	32.51667	-98.05	19790331	9999	9999	0	0	0
GHCND:USC00415243	LIPAN TX US	284.1	32.51667	-98.05	19790501	9999	9999	279	0	0
GHCND:USC00415243	LIPAN TX US	284.1	32.51667	-98.05	19790502	9999	9999	71	0	0
GHCND:USC00415243	LIPAN TX US	284.1	32.51667	-98.05	19790503	9999	9999	3	0	0
GHCND:USC00415243	LIPAN TX US	284.1	32.51667	-98.05	19790504	9999	9999	767	0	0
GHCND:USC00415243	LIPAN TX US	284.1	32.51667	-98.05	19790505	9999	9999	0	0	0
GHCND:USC00415243	LIPAN TX US	284.1	32.51667	-98.05	19790506	9999	9999	0	0	0
GHCND:USC00415243	LIPAN TX US	284.1	32.51667	-98.05	19790507	9999	9999	0	0	0
GHCND:USC00415243	LIPAN TX US	284.1	32.51667	-98.05	19790508	9999	9999	0	0	0
GHCND:USC00415243	LIPAN TX US	284.1	32.51667	-98.05	19790509	9999	9999	0	0	0
GHCND:USC00415243	LIPAN TX US	284.1	32.51667	-98.05	19790510	9999	9999	0	0	0
GHCND:USC00415243	LIPAN TX US	284.1	32.51667	-98.05	19790511	9999	9999	89	0	0
GHCND:USC00415243	LIPAN TX US	284.1	32.51667	-98.05	19790512	9999	9999	8	0	0
GHCND:USC00415243	LIPAN TX US	284.1	32.51667	-98.05	19790513	9999	9999	0	0	0
GHCND:USC00415243	LIPAN TX US	284.1	32.51667	-98.05	19790514	9999	9999	0	0	0
GHCND:USC00415243	LIPAN TX US	284.1	32.51667	-98.05	19790515	9999	9999	0	0	0
GHCND:USC00415243	LIPAN TX US	284.1	32.51667	-98.05	19790516	9999	9999	0	0	0
GHCND:USC00415243	LIPAN TX US	284.1	32.51667	-98.05	19790517	9999	9999	0	0	0
GHCND:USC00415243	LIPAN TX US	284.1	32.51667	-98.05	19790518	9999	9999	0	0	0
GHCND:USC00415243	LIPAN TX US	284.1	32.51667	-98.05	19790519	9999	9999	0	0	0
GHCND:USC00415243	LIPAN TX US	284.1	32.51667	-98.05	19790520	9999	9999	0	0	0
GHCND:USC00415243	LIPAN TX US	284.1	32.51667	-98.05	19790521	9999	9999	5	0	0
GHCND:USC00415243	LIPAN TX US	284.1	32.51667	-98.05	19790522	9999	9999	208	0	0
GHCND:USC00415243	LIPAN TX US	284.1	32.51667	-98.05	19790523	9999	9999	175	0	0
GHCND:USC00415243	LIPAN TX US	284.1	32.51667	-98.05	19790524	9999	9999	0	0	0
GHCND:USC00415243	LIPAN TX US	284.1	32.51667	-98.05	19790525	9999	9999	0	0	0
GHCND:USC00415243	LIPAN TX US	284.1	32.51667	-98.05	19790526	9999	9999	0	0	0
GHCND:USC00415243	LIPAN TX US	284.1	32.51667	-98.05	19790527	9999	9999	0	0	0
GHCND:USC00415243	LIPAN TX US	284.1	32.51667	-98.05	19790528	9999	9999	0	0	0
GHCND:USC00415243	LIPAN TX US	284.1	32.51667	-98.05	19790529	9999	9999	206	0	0
GHCND:USC00415243	LIPAN TX US	284.1	32.51667	-98.05	19790530	9999	9999	0	0	0
GHCND:USC00415243	LIPAN TX US	284.1	32.51667	-98.05	19790531	9999	9999	0	0	0
GHCND:USC00415243	LIPAN TX US	284.1	32.51667	-98.05	19790601	9999	9999	0	0	0
GHCND:USC00415243	LIPAN TX US	284.1	32.51667	-98.05	19790602	9999	9999	119	0	0
GHCND:USC00415243	LIPAN TX US	284.1	32.51667	-98.05	19790603	9999	9999	51	0	0
GHCND:USC00415243	LIPAN TX US	284.1	32.51667	-98.05	19790604	9999	9999	0	0	0
GHCND:USC00415243	LIPAN TX US	284.1	32.51667	-98.05	19790605	9999	9999	25	0	0
GHCND:USC00415243	LIPAN TX US	284.1	32.51667	-98.05	19790606	9999	9999	30	0	0
GHCND:USC00415243	LIPAN TX US	284.1	32.51667	-98.05	19790607	9999	9999	0	0	0

STATION	STATION_NAME	ELEVATION	LATITUDE	LONGITUDE	DATE	DAPR	MDPR	PRCP	SNOW	SNWD
GHCND:USC00415243	LIPAN TX US	284.1	32.51667	-98.05	19790608	9999	9999	0	0	0
GHCND:USC00415243	LIPAN TX US	284.1	32.51667	-98.05	19790609	9999	9999	8	0	0
GHCND:USC00415243	LIPAN TX US	284.1	32.51667	-98.05	19790610	9999	9999	3	0	0
GHCND:USC00415243	LIPAN TX US	284.1	32.51667	-98.05	19790611	9999	9999	0	0	0
GHCND:USC00415243	LIPAN TX US	284.1	32.51667	-98.05	19790612	9999	9999	0	0	0
GHCND:USC00415243	LIPAN TX US	284.1	32.51667	-98.05	19790613	9999	9999	0	0	0
GHCND:USC00415243	LIPAN TX US	284.1	32.51667	-98.05	19790614	9999	9999	0	0	0
GHCND:USC00415243	LIPAN TX US	284.1	32.51667	-98.05	19790615	9999	9999	0	0	0
GHCND:USC00415243	LIPAN TX US	284.1	32.51667	-98.05	19790616	9999	9999	0	0	0
GHCND:USC00415243	LIPAN TX US	284.1	32.51667	-98.05	19790617	9999	9999	0	0	0
GHCND:USC00415243	LIPAN TX US	284.1	32.51667	-98.05	19790618	9999	9999	0	0	0
GHCND:USC00415243	LIPAN TX US	284.1	32.51667	-98.05	19790619	9999	9999	0	0	0
GHCND:USC00415243	LIPAN TX US	284.1	32.51667	-98.05	19790620	9999	9999	0	0	0
GHCND:USC00415243	LIPAN TX US	284.1	32.51667	-98.05	19790621	9999	9999	0	0	0
GHCND:USC00415243	LIPAN TX US	284.1	32.51667	-98.05	19790622	9999	9999	0	0	0
GHCND:USC00415243	LIPAN TX US	284.1	32.51667	-98.05	19790623	9999	9999	0	0	0
GHCND:USC00415243	LIPAN TX US	284.1	32.51667	-98.05	19790624	9999	9999	0	0	0
GHCND:USC00415243	LIPAN TX US	284.1	32.51667	-98.05	19790625	9999	9999	0	0	0
GHCND:USC00415243	LIPAN TX US	284.1	32.51667	-98.05	19790626	9999	9999	13	0	0
GHCND:USC00415243	LIPAN TX US	284.1	32.51667	-98.05	19790627	9999	9999	0	0	0
GHCND:USC00415243	LIPAN TX US	284.1	32.51667	-98.05	19790628	9999	9999	0	0	0
GHCND:USC00415243	LIPAN TX US	284.1	32.51667	-98.05	19790629	9999	9999	0	0	0
GHCND:USC00415243	LIPAN TX US	284.1	32.51667	-98.05	19790630	9999	9999	0	0	0
GHCND:USC00415243	LIPAN TX US	284.1	32.51667	-98.05	19790701	9999	9999	0	0	0
GHCND:USC00415243	LIPAN TX US	284.1	32.51667	-98.05	19790702	9999	9999	0	0	0
GHCND:USC00415243	LIPAN TX US	284.1	32.51667	-98.05	19790703	9999	9999	0	0	0
GHCND:USC00415243	LIPAN TX US	284.1	32.51667	-98.05	19790704	9999	9999	0	0	0
GHCND:USC00415243	LIPAN TX US	284.1	32.51667	-98.05	19790705	9999	9999	0	0	0
GHCND:USC00415243	LIPAN TX US	284.1	32.51667	-98.05	19790706	9999	9999	0	0	0
GHCND:USC00415243	LIPAN TX US	284.1	32.51667	-98.05	19790707	9999	9999	0	0	0
GHCND:USC00415243	LIPAN TX US	284.1	32.51667	-98.05	19790708	9999	9999	0	0	0
GHCND:USC00415243	LIPAN TX US	284.1	32.51667	-98.05	19790709	9999	9999	0	0	0
GHCND:USC00415243	LIPAN TX US	284.1	32.51667	-98.05	19790710	9999	9999	0	0	0
GHCND:USC00415243	LIPAN TX US	284.1	32.51667	-98.05	19790711	9999	9999	0	0	0
GHCND:USC00415243	LIPAN TX US	284.1	32.51667	-98.05	19790712	9999	9999	0	0	0
GHCND:USC00415243	LIPAN TX US	284.1	32.51667	-98.05	19790713	9999	9999	0	0	0
GHCND:USC00415243	LIPAN TX US	284.1	32.51667	-98.05	19790714	9999	9999	0	0	0
GHCND:USC00415243	LIPAN TX US	284.1	32.51667	-98.05	19790715	9999	9999	0	0	0
GHCND:USC00415243	LIPAN TX US	284.1	32.51667	-98.05	19790716	9999	9999	0	0	0
GHCND:USC00415243	LIPAN TX US	284.1	32.51667	-98.05	19790717	9999	9999	5	0	0
GHCND:USC00415243	LIPAN TX US	284.1	32.51667	-98.05	19790718	9999	9999	318	0	0

STATION	STATION_NAME	ELEVATION	LATITUDE	LONGITUDE	DATE	DAPR	MDPR	PRCP	SNOW	SNWD
GHCND:USC00415243	LIPAN TX US	284.1	32.51667	-98.05	19790719	9999	9999	86	0	0
GHCND:USC00415243	LIPAN TX US	284.1	32.51667	-98.05	19790720	9999	9999	0	0	0
GHCND:USC00415243	LIPAN TX US	284.1	32.51667	-98.05	19790721	9999	9999	0	0	0
GHCND:USC00415243	LIPAN TX US	284.1	32.51667	-98.05	19790722	9999	9999	0	0	0
GHCND:USC00415243	LIPAN TX US	284.1	32.51667	-98.05	19790723	9999	9999	0	0	0
GHCND:USC00415243	LIPAN TX US	284.1	32.51667	-98.05	19790724	9999	9999	0	0	0
GHCND:USC00415243	LIPAN TX US	284.1	32.51667	-98.05	19790725	9999	9999	0	0	0
GHCND:USC00415243	LIPAN TX US	284.1	32.51667	-98.05	19790726	9999	9999	0	0	0
GHCND:USC00415243	LIPAN TX US	284.1	32.51667	-98.05	19790727	9999	9999	0	0	0
GHCND:USC00415243	LIPAN TX US	284.1	32.51667	-98.05	19790728	9999	9999	0	0	0
GHCND:USC00415243	LIPAN TX US	284.1	32.51667	-98.05	19790729	9999	9999	0	0	0
GHCND:USC00415243	LIPAN TX US	284.1	32.51667	-98.05	19790730	9999	9999	0	0	0
GHCND:USC00415243	LIPAN TX US	284.1	32.51667	-98.05	19790731	9999	9999	0	0	0
GHCND:USC00415243	LIPAN TX US	284.1	32.51667	-98.05	19790801	9999	9999	3	0	0
GHCND:USC00415243	LIPAN TX US	284.1	32.51667	-98.05	19790802	9999	9999	0	0	0
GHCND:USC00415243	LIPAN TX US	284.1	32.51667	-98.05	19790803	9999	9999	0	0	0
GHCND:USC00415243	LIPAN TX US	284.1	32.51667	-98.05	19790804	9999	9999	0	0	0
GHCND:USC00415243	LIPAN TX US	284.1	32.51667	-98.05	19790805	9999	9999	0	0	0
GHCND:USC00415243	LIPAN TX US	284.1	32.51667	-98.05	19790806	9999	9999	0	0	0
GHCND:USC00415243	LIPAN TX US	284.1	32.51667	-98.05	19790807	9999	9999	0	0	0
GHCND:USC00415243	LIPAN TX US	284.1	32.51667	-98.05	19790808	9999	9999	0	0	0
GHCND:USC00415243	LIPAN TX US	284.1	32.51667	-98.05	19790809	9999	9999	0	0	0
GHCND:USC00415243	LIPAN TX US	284.1	32.51667	-98.05	19790810	9999	9999	0	0	0
GHCND:USC00415243	LIPAN TX US	284.1	32.51667	-98.05	19790811	9999	9999	140	0	0
GHCND:USC00415243	LIPAN TX US	284.1	32.51667	-98.05	19790812	9999	9999	0	0	0
GHCND:USC00415243	LIPAN TX US	284.1	32.51667	-98.05	19790813	9999	9999	0	0	0
GHCND:USC00415243	LIPAN TX US	284.1	32.51667	-98.05	19790814	9999	9999	0	0	0
GHCND:USC00415243	LIPAN TX US	284.1	32.51667	-98.05	19790815	9999	9999	0	0	0
GHCND:USC00415243	LIPAN TX US	284.1	32.51667	-98.05	19790816	9999	9999	0	0	0
GHCND:USC00415243	LIPAN TX US	284.1	32.51667	-98.05	19790817	9999	9999	0	0	0
GHCND:USC00415243	LIPAN TX US	284.1	32.51667	-98.05	19790818	9999	9999	0	0	0
GHCND:USC00415243	LIPAN TX US	284.1	32.51667	-98.05	19790819	9999	9999	0	0	0
GHCND:USC00415243	LIPAN TX US	284.1	32.51667	-98.05	19790820	9999	9999	0	0	0
GHCND:USC00415243	LIPAN TX US	284.1	32.51667	-98.05	19790821	9999	9999	0	0	0
GHCND:USC00415243	LIPAN TX US	284.1	32.51667	-98.05	19790822	9999	9999	178	0	0
GHCND:USC00415243	LIPAN TX US	284.1	32.51667	-98.05	19790823	9999	9999	0	0	0
GHCND:USC00415243	LIPAN TX US	284.1	32.51667	-98.05	19790824	9999	9999	0	0	0
GHCND:USC00415243	LIPAN TX US	284.1	32.51667	-98.05	19790825	9999	9999	36	0	0
GHCND:USC00415243	LIPAN TX US	284.1	32.51667	-98.05	19790826	9999	9999	0	0	0
GHCND:USC00415243	LIPAN TX US	284.1	32.51667	-98.05	19790827	9999	9999	0	0	0
GHCND:USC00415243	LIPAN TX US	284.1	32.51667	-98.05	19790828	9999	9999	0	0	0

STATION	STATION_NAME	ELEVATION	LATITUDE	LONGITUDE	DATE	DAPR	MDPR	PRCP	SNOW	SNWD
GHCND:USC00415243	LIPAN TX US	284.1	32.51667	-98.05	19790829	9999	9999	0	0	0
GHCND:USC00415243	LIPAN TX US	284.1	32.51667	-98.05	19790830	9999	9999	0	0	0
GHCND:USC00415243	LIPAN TX US	284.1	32.51667	-98.05	19790831	9999	9999	13	0	0
GHCND:USC00415243	LIPAN TX US	284.1	32.51667	-98.05	19790901	9999	9999	8	0	0
GHCND:USC00415243	LIPAN TX US	284.1	32.51667	-98.05	19790902	9999	9999	0	0	0
GHCND:USC00415243	LIPAN TX US	284.1	32.51667	-98.05	19790903	9999	9999	0	0	0
GHCND:USC00415243	LIPAN TX US	284.1	32.51667	-98.05	19790904	9999	9999	0	0	0
GHCND:USC00415243	LIPAN TX US	284.1	32.51667	-98.05	19790905	9999	9999	25	0	0
GHCND:USC00415243	LIPAN TX US	284.1	32.51667	-98.05	19790906	9999	9999	0	0	0
GHCND:USC00415243	LIPAN TX US	284.1	32.51667	-98.05	19790907	9999	9999	0	0	0
GHCND:USC00415243	LIPAN TX US	284.1	32.51667	-98.05	19790908	9999	9999	0	0	0
GHCND:USC00415243	LIPAN TX US	284.1	32.51667	-98.05	19790909	9999	9999	0	0	0
GHCND:USC00415243	LIPAN TX US	284.1	32.51667	-98.05	19790910	9999	9999	0	0	0
GHCND:USC00415243	LIPAN TX US	284.1	32.51667	-98.05	19790911	9999	9999	0	0	0
GHCND:USC00415243	LIPAN TX US	284.1	32.51667	-98.05	19790912	9999	9999	0	0	0
GHCND:USC00415243	LIPAN TX US	284.1	32.51667	-98.05	19790913	9999	9999	0	0	0
GHCND:USC00415243	LIPAN TX US	284.1	32.51667	-98.05	19790914	9999	9999	0	0	0
GHCND:USC00415243	LIPAN TX US	284.1	32.51667	-98.05	19790915	9999	9999	0	0	0
GHCND:USC00415243	LIPAN TX US	284.1	32.51667	-98.05	19790916	9999	9999	0	0	0
GHCND:USC00415243	LIPAN TX US	284.1	32.51667	-98.05	19790917	9999	9999	0	0	0
GHCND:USC00415243	LIPAN TX US	284.1	32.51667	-98.05	19790918	9999	9999	0	0	0
GHCND:USC00415243	LIPAN TX US	284.1	32.51667	-98.05	19790919	9999	9999	0	0	0
GHCND:USC00415243	LIPAN TX US	284.1	32.51667	-98.05	19790920	9999	9999	203	0	0
GHCND:USC00415243	LIPAN TX US	284.1	32.51667	-98.05	19790921	9999	9999	38	0	0
GHCND:USC00415243	LIPAN TX US	284.1	32.51667	-98.05	19790922	9999	9999	0	0	0
GHCND:USC00415243	LIPAN TX US	284.1	32.51667	-98.05	19790923	9999	9999	0	0	0
GHCND:USC00415243	LIPAN TX US	284.1	32.51667	-98.05	19790924	9999	9999	0	0	0
GHCND:USC00415243	LIPAN TX US	284.1	32.51667	-98.05	19790925	9999	9999	0	0	0
GHCND:USC00415243	LIPAN TX US	284.1	32.51667	-98.05	19790926	9999	9999	0	0	0
GHCND:USC00415243	LIPAN TX US	284.1	32.51667	-98.05	19790927	9999	9999	0	0	0
GHCND:USC00415243	LIPAN TX US	284.1	32.51667	-98.05	19790928	9999	9999	0	0	0
GHCND:USC00415243	LIPAN TX US	284.1	32.51667	-98.05	19790929	9999	9999	0	0	0
GHCND:USC00415243	LIPAN TX US	284.1	32.51667	-98.05	19790930	9999	9999	0	0	0
GHCND:USC00415243	LIPAN TX US	284.1	32.51667	-98.05	19791001	9999	9999	0	0	0
GHCND:USC00415243	LIPAN TX US	284.1	32.51667	-98.05	19791002	9999	9999	0	0	0
GHCND:USC00415243	LIPAN TX US	284.1	32.51667	-98.05	19791003	9999	9999	0	0	0
GHCND:USC00415243	LIPAN TX US	284.1	32.51667	-98.05	19791004	9999	9999	0	0	0
GHCND:USC00415243	LIPAN TX US	284.1	32.51667	-98.05	19791005	9999	9999	0	0	0
GHCND:USC00415243	LIPAN TX US	284.1	32.51667	-98.05	19791006	9999	9999	0	0	0
GHCND:USC00415243	LIPAN TX US	284.1	32.51667	-98.05	19791007	9999	9999	0	0	0
GHCND:USC00415243	LIPAN TX US	284.1	32.51667	-98.05	19791008	9999	9999	0	0	0

STATION	STATION_NAME	ELEVATION	LATITUDE	LONGITUDE	DATE	DAPR	MDPR	PRCP	SNOW	SNWD
GHCND:USC00415243	LIPAN TX US	284.1	32.51667	-98.05	19791009	9999	9999	0	0	0
GHCND:USC00415243	LIPAN TX US	284.1	32.51667	-98.05	19791010	9999	9999	0	0	0
GHCND:USC00415243	LIPAN TX US	284.1	32.51667	-98.05	19791011	9999	9999	0	0	0
GHCND:USC00415243	LIPAN TX US	284.1	32.51667	-98.05	19791012	9999	9999	0	0	0
GHCND:USC00415243	LIPAN TX US	284.1	32.51667	-98.05	19791013	9999	9999	0	0	0
GHCND:USC00415243	LIPAN TX US	284.1	32.51667	-98.05	19791014	9999	9999	0	0	0
GHCND:USC00415243	LIPAN TX US	284.1	32.51667	-98.05	19791015	9999	9999	0	0	0
GHCND:USC00415243	LIPAN TX US	284.1	32.51667	-98.05	19791016	9999	9999	274	0	0
GHCND:USC00415243	LIPAN TX US	284.1	32.51667	-98.05	19791017	9999	9999	0	0	0
GHCND:USC00415243	LIPAN TX US	284.1	32.51667	-98.05	19791018	9999	9999	0	0	0
GHCND:USC00415243	LIPAN TX US	284.1	32.51667	-98.05	19791019	9999	9999	0	0	0
GHCND:USC00415243	LIPAN TX US	284.1	32.51667	-98.05	19791020	9999	9999	0	0	0
GHCND:USC00415243	LIPAN TX US	284.1	32.51667	-98.05	19791021	9999	9999	0	0	0
GHCND:USC00415243	LIPAN TX US	284.1	32.51667	-98.05	19791022	9999	9999	119	0	0
GHCND:USC00415243	LIPAN TX US	284.1	32.51667	-98.05	19791023	9999	9999	0	0	0
GHCND:USC00415243	LIPAN TX US	284.1	32.51667	-98.05	19791024	9999	9999	0	0	0
GHCND:USC00415243	LIPAN TX US	284.1	32.51667	-98.05	19791025	9999	9999	0	0	0
GHCND:USC00415243	LIPAN TX US	284.1	32.51667	-98.05	19791026	9999	9999	0	0	0
GHCND:USC00415243	LIPAN TX US	284.1	32.51667	-98.05	19791027	9999	9999	0	0	0
GHCND:USC00415243	LIPAN TX US	284.1	32.51667	-98.05	19791028	9999	9999	0	0	0
GHCND:USC00415243	LIPAN TX US	284.1	32.51667	-98.05	19791029	9999	9999	0	0	0
GHCND:USC00415243	LIPAN TX US	284.1	32.51667	-98.05	19791030	9999	9999	0	0	0
GHCND:USC00415243	LIPAN TX US	284.1	32.51667	-98.05	19791031	9999	9999	399	0	0
GHCND:USC00415243	LIPAN TX US	284.1	32.51667	-98.05	19791101	9999	9999	0	0	0
GHCND:USC00415243	LIPAN TX US	284.1	32.51667	-98.05	19791102	9999	9999	0	0	0
GHCND:USC00415243	LIPAN TX US	284.1	32.51667	-98.05	19791103	9999	9999	0	0	0
GHCND:USC00415243	LIPAN TX US	284.1	32.51667	-98.05	19791104	9999	9999	0	0	0
GHCND:USC00415243	LIPAN TX US	284.1	32.51667	-98.05	19791105	9999	9999	0	0	0
GHCND:USC00415243	LIPAN TX US	284.1	32.51667	-98.05	19791106	9999	9999	0	0	0
GHCND:USC00415243	LIPAN TX US	284.1	32.51667	-98.05	19791107	9999	9999	0	0	0
GHCND:USC00415243	LIPAN TX US	284.1	32.51667	-98.05	19791108	9999	9999	38	0	0
GHCND:USC00415243	LIPAN TX US	284.1	32.51667	-98.05	19791109	9999	9999	10	0	0
GHCND:USC00415243	LIPAN TX US	284.1	32.51667	-98.05	19791110	9999	9999	0	0	0
GHCND:USC00415243	LIPAN TX US	284.1	32.51667	-98.05	19791111	9999	9999	0	0	0
GHCND:USC00415243	LIPAN TX US	284.1	32.51667	-98.05	19791112	9999	9999	0	0	0
GHCND:USC00415243	LIPAN TX US	284.1	32.51667	-98.05	19791113	9999	9999	0	0	0
GHCND:USC00415243	LIPAN TX US	284.1	32.51667	-98.05	19791114	9999	9999	0	0	0
GHCND:USC00415243	LIPAN TX US	284.1	32.51667	-98.05	19791115	9999	9999	0	0	0
GHCND:USC00415243	LIPAN TX US	284.1	32.51667	-98.05	19791116	9999	9999	0	0	0
GHCND:USC00415243	LIPAN TX US	284.1	32.51667	-98.05	19791117	9999	9999	0	0	0
GHCND:USC00415243	LIPAN TX US	284.1	32.51667	-98.05	19791118	9999	9999	0	0	0

STATION	STATION_NAME	ELEVATION	LATITUDE	LONGITUDE	DATE	DAPR	MDPR	PRCP	SNOW	SNWD
GHCND:USC00415243	LIPAN TX US	284.1	32.51667	-98.05	19791119	9999	9999	0	0	0
GHCND:USC00415243	LIPAN TX US	284.1	32.51667	-98.05	19791120	9999	9999	0	0	0
GHCND:USC00415243	LIPAN TX US	284.1	32.51667	-98.05	19791121	9999	9999	53	0	0
GHCND:USC00415243	LIPAN TX US	284.1	32.51667	-98.05	19791122	9999	9999	0	0	0
GHCND:USC00415243	LIPAN TX US	284.1	32.51667	-98.05	19791123	9999	9999	0	0	0
GHCND:USC00415243	LIPAN TX US	284.1	32.51667	-98.05	19791124	9999	9999	0	0	0
GHCND:USC00415243	LIPAN TX US	284.1	32.51667	-98.05	19791125	9999	9999	0	0	0
GHCND:USC00415243	LIPAN TX US	284.1	32.51667	-98.05	19791126	9999	9999	0	0	0
GHCND:USC00415243	LIPAN TX US	284.1	32.51667	-98.05	19791127	9999	9999	0	0	0
GHCND:USC00415243	LIPAN TX US	284.1	32.51667	-98.05	19791128	9999	9999	0	0	0
GHCND:USC00415243	LIPAN TX US	284.1	32.51667	-98.05	19791129	9999	9999	0	0	0
GHCND:USC00415243	LIPAN TX US	284.1	32.51667	-98.05	19791130	9999	9999	0	0	0
GHCND:USC00415243	LIPAN TX US	284.1	32.51667	-98.05	19791201	9999	9999	0	0	0
GHCND:USC00415243	LIPAN TX US	284.1	32.51667	-98.05	19791202	9999	9999	0	0	0
GHCND:USC00415243	LIPAN TX US	284.1	32.51667	-98.05	19791203	9999	9999	0	0	0
GHCND:USC00415243	LIPAN TX US	284.1	32.51667	-98.05	19791204	9999	9999	0	0	0
GHCND:USC00415243	LIPAN TX US	284.1	32.51667	-98.05	19791205	9999	9999	0	0	0
GHCND:USC00415243	LIPAN TX US	284.1	32.51667	-98.05	19791206	9999	9999	0	0	0
GHCND:USC00415243	LIPAN TX US	284.1	32.51667	-98.05	19791207	9999	9999	0	0	0
GHCND:USC00415243	LIPAN TX US	284.1	32.51667	-98.05	19791208	9999	9999	0	0	0
GHCND:USC00415243	LIPAN TX US	284.1	32.51667	-98.05	19791209	9999	9999	0	0	0
GHCND:USC00415243	LIPAN TX US	284.1	32.51667	-98.05	19791210	9999	9999	0	0	0
GHCND:USC00415243	LIPAN TX US	284.1	32.51667	-98.05	19791211	9999	9999	0	0	0
GHCND:USC00415243	LIPAN TX US	284.1	32.51667	-98.05	19791212	9999	9999	246	0	0
GHCND:USC00415243	LIPAN TX US	284.1	32.51667	-98.05	19791213	9999	9999	163	0	0
GHCND:USC00415243	LIPAN TX US	284.1	32.51667	-98.05	19791214	9999	9999	41	0	0
GHCND:USC00415243	LIPAN TX US	284.1	32.51667	-98.05	19791215	9999	9999	0	0	0
GHCND:USC00415243	LIPAN TX US	284.1	32.51667	-98.05	19791216	9999	9999	0	0	0
GHCND:USC00415243	LIPAN TX US	284.1	32.51667	-98.05	19791217	9999	9999	0	0	0
GHCND:USC00415243	LIPAN TX US	284.1	32.51667	-98.05	19791218	9999	9999	0	0	0
GHCND:USC00415243	LIPAN TX US	284.1	32.51667	-98.05	19791219	9999	9999	0	0	0
GHCND:USC00415243	LIPAN TX US	284.1	32.51667	-98.05	19791220	9999	9999	0	0	0
GHCND:USC00415243	LIPAN TX US	284.1	32.51667	-98.05	19791221	9999	9999	0	0	0
GHCND:USC00415243	LIPAN TX US	284.1	32.51667	-98.05	19791222	9999	9999	61	0	0
GHCND:USC00415243	LIPAN TX US	284.1	32.51667	-98.05	19791223	9999	9999	127	0	0
GHCND:USC00415243	LIPAN TX US	284.1	32.51667	-98.05	19791224	9999	9999	208	0	0
GHCND:USC00415243	LIPAN TX US	284.1	32.51667	-98.05	19791225	9999	9999	0	0	0
GHCND:USC00415243	LIPAN TX US	284.1	32.51667	-98.05	19791226	9999	9999	0	0	0
GHCND:USC00415243	LIPAN TX US	284.1	32.51667	-98.05	19791227	9999	9999	0	0	0
GHCND:USC00415243	LIPAN TX US	284.1	32.51667	-98.05	19791228	9999	9999	0	0	0
GHCND:USC00415243	LIPAN TX US	284.1	32.51667	-98.05	19791229	9999	9999	239	0	0

STATION	STATION_NAME	ELEVATION	LATITUDE	LONGITUDE	DATE	DAPR	MDPR	PRCP	SNOW	SNWD
GHCND:USC00415243	LIPAN TX US	284.1	32.51667	-98.05	19791230	9999	9999	0	0	0
GHCND:USC00415243	LIPAN TX US	284.1	32.51667	-98.05	19791231	9999	9999	0	0	0
GHCND:USC00415243	LIPAN TX US	284.1	32.51667	-98.05	19800101	9999	9999	0	0	0
GHCND:USC00415243	LIPAN TX US	284.1	32.51667	-98.05	19800102	9999	9999	0	0	0
GHCND:USC00415243	LIPAN TX US	284.1	32.51667	-98.05	19800103	9999	9999	0	0	0
GHCND:USC00415243	LIPAN TX US	284.1	32.51667	-98.05	19800104	9999	9999	0	0	0
GHCND:USC00415243	LIPAN TX US	284.1	32.51667	-98.05	19800105	9999	9999	0	0	0
GHCND:USC00415243	LIPAN TX US	284.1	32.51667	-98.05	19800106	9999	9999	0	0	0
GHCND:USC00415243	LIPAN TX US	284.1	32.51667	-98.05	19800107	9999	9999	0	0	0
GHCND:USC00415243	LIPAN TX US	284.1	32.51667	-98.05	19800108	9999	9999	0	0	0
GHCND:USC00415243	LIPAN TX US	284.1	32.51667	-98.05	19800109	9999	9999	0	0	0
GHCND:USC00415243	LIPAN TX US	284.1	32.51667	-98.05	19800110	9999	9999	0	0	0
GHCND:USC00415243	LIPAN TX US	284.1	32.51667	-98.05	19800111	9999	9999	0	0	0
GHCND:USC00415243	LIPAN TX US	284.1	32.51667	-98.05	19800112	9999	9999	0	0	0
GHCND:USC00415243	LIPAN TX US	284.1	32.51667	-98.05	19800113	9999	9999	0	0	0
GHCND:USC00415243	LIPAN TX US	284.1	32.51667	-98.05	19800114	9999	9999	0	0	0
GHCND:USC00415243	LIPAN TX US	284.1	32.51667	-98.05	19800115	9999	9999	0	0	0
GHCND:USC00415243	LIPAN TX US	284.1	32.51667	-98.05	19800116	9999	9999	13	0	0
GHCND:USC00415243	LIPAN TX US	284.1	32.51667	-98.05	19800117	9999	9999	0	0	0
GHCND:USC00415243	LIPAN TX US	284.1	32.51667	-98.05	19800118	9999	9999	0	0	0
GHCND:USC00415243	LIPAN TX US	284.1	32.51667	-98.05	19800119	9999	9999	0	0	0
GHCND:USC00415243	LIPAN TX US	284.1	32.51667	-98.05	19800120	9999	9999	18	0	0
GHCND:USC00415243	LIPAN TX US	284.1	32.51667	-98.05	19800121	9999	9999	249	0	0
GHCND:USC00415243	LIPAN TX US	284.1	32.51667	-98.05	19800122	9999	9999	244	0	0
GHCND:USC00415243	LIPAN TX US	284.1	32.51667	-98.05	19800123	9999	9999	23	0	0
GHCND:USC00415243	LIPAN TX US	284.1	32.51667	-98.05	19800124	9999	9999	0	0	0
GHCND:USC00415243	LIPAN TX US	284.1	32.51667	-98.05	19800125	9999	9999	0	0	0
GHCND:USC00415243	LIPAN TX US	284.1	32.51667	-98.05	19800126	9999	9999	0	0	0
GHCND:USC00415243	LIPAN TX US	284.1	32.51667	-98.05	19800127	9999	9999	0	0	0
GHCND:USC00415243	LIPAN TX US	284.1	32.51667	-98.05	19800128	9999	9999	0	0	0
GHCND:USC00415243	LIPAN TX US	284.1	32.51667	-98.05	19800129	9999	9999	48	0	0
GHCND:USC00415243	LIPAN TX US	284.1	32.51667	-98.05	19800130	9999	9999	5	0	0
GHCND:USC00415243	LIPAN TX US	284.1	32.51667	-98.05	19800131	9999	9999	0	0	0
GHCND:USC00415243	LIPAN TX US	284.1	32.51667	-98.05	19800201	9999	9999	0	0	0
GHCND:USC00415243	LIPAN TX US	284.1	32.51667	-98.05	19800202	9999	9999	0	0	0
GHCND:USC00415243	LIPAN TX US	284.1	32.51667	-98.05	19800203	9999	9999	0	0	0
GHCND:USC00415243	LIPAN TX US	284.1	32.51667	-98.05	19800204	9999	9999	0	0	0
GHCND:USC00415243	LIPAN TX US	284.1	32.51667	-98.05	19800205	9999	9999	0	0	0
GHCND:USC00415243	LIPAN TX US	284.1	32.51667	-98.05	19800206	9999	9999	0	0	0
GHCND:USC00415243	LIPAN TX US	284.1	32.51667	-98.05	19800207	9999	9999	0	0	0
GHCND:USC00415243	LIPAN TX US	284.1	32.51667	-98.05	19800208	9999	9999	81	0	0



STATION	STATION_NAME	ELEVATION	LATITUDE	LONGITUDE	DATE	DAPR	MDPR	PRCP	SNOW	SNWD
GHCND:USC00415243	LIPAN TX US	284.1	32.51667	-98.05	19800209	9999	9999	254	38	25
GHCND:USC00415243	LIPAN TX US	284.1	32.51667	-98.05	19800210	9999	9999	13	51	51
GHCND:USC00415243	LIPAN TX US	284.1	32.51667	-98.05	19800211	9999	9999	0	0	0
GHCND:USC00415243	LIPAN TX US	284.1	32.51667	-98.05	19800212	9999	9999	0	0	0
GHCND:USC00415243	LIPAN TX US	284.1	32.51667	-98.05	19800213	9999	9999	0	0	0
GHCND:USC00415243	LIPAN TX US	284.1	32.51667	-98.05	19800214	9999	9999	0	0	0
GHCND:USC00415243	LIPAN TX US	284.1	32.51667	-98.05	19800215	9999	9999	0	0	0
GHCND:USC00415243	LIPAN TX US	284.1	32.51667	-98.05	19800216	9999	9999	0	0	0
GHCND:USC00415243	LIPAN TX US	284.1	32.51667	-98.05	19800217	9999	9999	13	25	9999
GHCND:USC00415243	LIPAN TX US	284.1	32.51667	-98.05	19800218	9999	9999	0	0	0
GHCND:USC00415243	LIPAN TX US	284.1	32.51667	-98.05	19800219	9999	9999	0	0	0
GHCND:USC00415243	LIPAN TX US	284.1	32.51667	-98.05	19800220	9999	9999	0	0	0
GHCND:USC00415243	LIPAN TX US	284.1	32.51667	-98.05	19800221	9999	9999	0	0	0
GHCND:USC00415243	LIPAN TX US	284.1	32.51667	-98.05	19800222	9999	9999	0	0	0
GHCND:USC00415243	LIPAN TX US	284.1	32.51667	-98.05	19800223	9999	9999	0	0	0
GHCND:USC00415243	LIPAN TX US	284.1	32.51667	-98.05	19800224	9999	9999	0	0	0
GHCND:USC00415243	LIPAN TX US	284.1	32.51667	-98.05	19800225	9999	9999	0	0	0
GHCND:USC00415243	LIPAN TX US	284.1	32.51667	-98.05	19800226	9999	9999	0	0	0
GHCND:USC00415243	LIPAN TX US	284.1	32.51667	-98.05	19800227	9999	9999	0	0	0
GHCND:USC00415243	LIPAN TX US	284.1	32.51667	-98.05	19800228	9999	9999	0	0	0
GHCND:USC00415243	LIPAN TX US	284.1	32.51667	-98.05	19800229	9999	9999	0	0	0
GHCND:USC00415243	LIPAN TX US	284.1	32.51667	-98.05	19800301	9999	9999	0	0	0
GHCND:USC00415243	LIPAN TX US	284.1	32.51667	-98.05	19800302	9999	9999	0	0	0
GHCND:USC00415243	LIPAN TX US	284.1	32.51667	-98.05	19800303	9999	9999	0	0	0
GHCND:USC00415243	LIPAN TX US	284.1	32.51667	-98.05	19800304	9999	9999	0	0	0
GHCND:USC00415243	LIPAN TX US	284.1	32.51667	-98.05	19800305	9999	9999	0	0	0
GHCND:USC00415243	LIPAN TX US	284.1	32.51667	-98.05	19800306	9999	9999	0	0	0
GHCND:USC00415243	LIPAN TX US	284.1	32.51667	-98.05	19800307	9999	9999	0	0	0
GHCND:USC00415243	LIPAN TX US	284.1	32.51667	-98.05	19800308	9999	9999	0	0	0
GHCND:USC00415243	LIPAN TX US	284.1	32.51667	-98.05	19800309	9999	9999	0	0	0
GHCND:USC00415243	LIPAN TX US	284.1	32.51667	-98.05	19800310	9999	9999	0	0	0
GHCND:USC00415243	LIPAN TX US	284.1	32.51667	-98.05	19800311	9999	9999	0	0	0
GHCND:USC00415243	LIPAN TX US	284.1	32.51667	-98.05	19800312	9999	9999	5	0	0
GHCND:USC00415243	LIPAN TX US	284.1	32.51667	-98.05	19800313	9999	9999	0	0	0
GHCND:USC00415243	LIPAN TX US	284.1	32.51667	-98.05	19800314	9999	9999	0	0	0
GHCND:USC00415243	LIPAN TX US	284.1	32.51667	-98.05	19800315	9999	9999	0	0	0
GHCND:USC00415243	LIPAN TX US	284.1	32.51667	-98.05	19800316	9999	9999	0	0	0
GHCND:USC00415243	LIPAN TX US	284.1	32.51667	-98.05	19800317	9999	9999	0	0	0
GHCND:USC00415243	LIPAN TX US	284.1	32.51667	-98.05	19800318	9999	9999	0	0	0
GHCND:USC00415243	LIPAN TX US	284.1	32.51667	-98.05	19800319	9999	9999	0	0	0
GHCND:USC00415243	LIPAN TX US	284.1	32.51667	-98.05	19800320	9999	9999	0	0	0

STATION	STATION_NAME	ELEVATION	LATITUDE	LONGITUDE	DATE	DAPR	MDPR	PRCP	SNOW	SNWD
GHCND:USC00415243	LIPAN TX US	284.1	32.51667	-98.05	19800321	9999	9999	0	0	0
GHCND:USC00415243	LIPAN TX US	284.1	32.51667	-98.05	19800322	9999	9999	0	0	0
GHCND:USC00415243	LIPAN TX US	284.1	32.51667	-98.05	19800323	9999	9999	20	0	0
GHCND:USC00415243	LIPAN TX US	284.1	32.51667	-98.05	19800324	9999	9999	18	0	0
GHCND:USC00415243	LIPAN TX US	284.1	32.51667	-98.05	19800325	9999	9999	0	0	0
GHCND:USC00415243	LIPAN TX US	284.1	32.51667	-98.05	19800326	9999	9999	13	0	0
GHCND:USC00415243	LIPAN TX US	284.1	32.51667	-98.05	19800327	9999	9999	0	0	0
GHCND:USC00415243	LIPAN TX US	284.1	32.51667	-98.05	19800328	9999	9999	282	0	0
GHCND:USC00415243	LIPAN TX US	284.1	32.51667	-98.05	19800329	9999	9999	5	0	0
GHCND:USC00415243	LIPAN TX US	284.1	32.51667	-98.05	19800330	9999	9999	0	0	0
GHCND:USC00415243	LIPAN TX US	284.1	32.51667	-98.05	19800331	9999	9999	0	0	0
GHCND:USC00415243	LIPAN TX US	284.1	32.51667	-98.05	19800401	9999	9999	0	0	0
GHCND:USC00415243	LIPAN TX US	284.1	32.51667	-98.05	19800402	9999	9999	0	0	0
GHCND:USC00415243	LIPAN TX US	284.1	32.51667	-98.05	19800403	9999	9999	41	0	0
GHCND:USC00415243	LIPAN TX US	284.1	32.51667	-98.05	19800404	9999	9999	0	0	0
GHCND:USC00415243	LIPAN TX US	284.1	32.51667	-98.05	19800405	9999	9999	0	0	0
GHCND:USC00415243	LIPAN TX US	284.1	32.51667	-98.05	19800406	9999	9999	0	0	0
GHCND:USC00415243	LIPAN TX US	284.1	32.51667	-98.05	19800407	9999	9999	0	0	0
GHCND:USC00415243	LIPAN TX US	284.1	32.51667	-98.05	19800408	9999	9999	0	0	0
GHCND:USC00415243	LIPAN TX US	284.1	32.51667	-98.05	19800409	9999	9999	0	0	0
GHCND:USC00415243	LIPAN TX US	284.1	32.51667	-98.05	19800410	9999	9999	0	0	0
GHCND:USC00415243	LIPAN TX US	284.1	32.51667	-98.05	19800411	9999	9999	0	0	0
GHCND:USC00415243	LIPAN TX US	284.1	32.51667	-98.05	19800412	9999	9999	0	0	0
GHCND:USC00415243	LIPAN TX US	284.1	32.51667	-98.05	19800413	9999	9999	284	0	0
GHCND:USC00415243	LIPAN TX US	284.1	32.51667	-98.05	19800414	9999	9999	38	0	0
GHCND:USC00415243	LIPAN TX US	284.1	32.51667	-98.05	19800415	9999	9999	0	0	0
GHCND:USC00415243	LIPAN TX US	284.1	32.51667	-98.05	19800416	9999	9999	0	0	0
GHCND:USC00415243	LIPAN TX US	284.1	32.51667	-98.05	19800417	9999	9999	0	0	0
GHCND:USC00415243	LIPAN TX US	284.1	32.51667	-98.05	19800418	9999	9999	0	0	0
GHCND:USC00415243	LIPAN TX US	284.1	32.51667	-98.05	19800419	9999	9999	0	0	0
GHCND:USC00415243	LIPAN TX US	284.1	32.51667	-98.05	19800420	9999	9999	0	0	0
GHCND:USC00415243	LIPAN TX US	284.1	32.51667	-98.05	19800421	9999	9999	0	0	0
GHCND:USC00415243	LIPAN TX US	284.1	32.51667	-98.05	19800422	9999	9999	0	0	0
GHCND:USC00415243	LIPAN TX US	284.1	32.51667	-98.05	19800423	9999	9999	0	0	0
GHCND:USC00415243	LIPAN TX US	284.1	32.51667	-98.05	19800424	9999	9999	0	0	0
GHCND:USC00415243	LIPAN TX US	284.1	32.51667	-98.05	19800425	9999	9999	183	0	0
GHCND:USC00415243	LIPAN TX US	284.1	32.51667	-98.05	19800426	9999	9999	0	0	0
GHCND:USC00415243	LIPAN TX US	284.1	32.51667	-98.05	19800427	9999	9999	0	0	0
GHCND:USC00415243	LIPAN TX US	284.1	32.51667	-98.05	19800428	9999	9999	0	0	0
GHCND:USC00415243	LIPAN TX US	284.1	32.51667	-98.05	19800429	9999	9999	0	0	0
GHCND:USC00415243	LIPAN TX US	284.1	32.51667	-98.05	19800430	9999	9999	0	0	0

STATION	STATION_NAME	ELEVATION	LATITUDE	LONGITUDE	DATE	DAPR	MDPR	PRCP	SNOW	SNWD
GHCND:USC00415243	LIPAN TX US	284.1	32.51667	-98.05	19800501	9999	9999	3	0	0
GHCND:USC00415243	LIPAN TX US	284.1	32.51667	-98.05	19800502	9999	9999	173	0	0
GHCND:USC00415243	LIPAN TX US	284.1	32.51667	-98.05	19800503	9999	9999	0	0	0
GHCND:USC00415243	LIPAN TX US	284.1	32.51667	-98.05	19800504	9999	9999	0	0	0
GHCND:USC00415243	LIPAN TX US	284.1	32.51667	-98.05	19800505	9999	9999	0	0	0
GHCND:USC00415243	LIPAN TX US	284.1	32.51667	-98.05	19800506	9999	9999	3	0	0
GHCND:USC00415243	LIPAN TX US	284.1	32.51667	-98.05	19800507	9999	9999	160	0	0
GHCND:USC00415243	LIPAN TX US	284.1	32.51667	-98.05	19800508	9999	9999	66	0	0
GHCND:USC00415243	LIPAN TX US	284.1	32.51667	-98.05	19800509	9999	9999	0	0	0
GHCND:USC00415243	LIPAN TX US	284.1	32.51667	-98.05	19800510	9999	9999	0	0	0
GHCND:USC00415243	LIPAN TX US	284.1	32.51667	-98.05	19800511	9999	9999	0	0	0
GHCND:USC00415243	LIPAN TX US	284.1	32.51667	-98.05	19800512	9999	9999	102	0	0
GHCND:USC00415243	LIPAN TX US	284.1	32.51667	-98.05	19800513	9999	9999	86	0	0
GHCND:USC00415243	LIPAN TX US	284.1	32.51667	-98.05	19800514	9999	9999	15	0	0
GHCND:USC00415243	LIPAN TX US	284.1	32.51667	-98.05	19800515	9999	9999	112	0	0
GHCND:USC00415243	LIPAN TX US	284.1	32.51667	-98.05	19800516	9999	9999	147	0	0
GHCND:USC00415243	LIPAN TX US	284.1	32.51667	-98.05	19800517	9999	9999	0	0	0
GHCND:USC00415243	LIPAN TX US	284.1	32.51667	-98.05	19800518	9999	9999	0	0	0
GHCND:USC00415243	LIPAN TX US	284.1	32.51667	-98.05	19800519	9999	9999	58	0	0
GHCND:USC00415243	LIPAN TX US	284.1	32.51667	-98.05	19800520	9999	9999	0	0	0
GHCND:USC00415243	LIPAN TX US	284.1	32.51667	-98.05	19800521	9999	9999	140	0	0
GHCND:USC00415243	LIPAN TX US	284.1	32.51667	-98.05	19800522	9999	9999	20	0	0
GHCND:USC00415243	LIPAN TX US	284.1	32.51667	-98.05	19800523	9999	9999	0	0	0
GHCND:USC00415243	LIPAN TX US	284.1	32.51667	-98.05	19800524	9999	9999	0	0	0
GHCND:USC00415243	LIPAN TX US	284.1	32.51667	-98.05	19800525	9999	9999	0	0	0
GHCND:USC00415243	LIPAN TX US	284.1	32.51667	-98.05	19800526	9999	9999	0	0	0
GHCND:USC00415243	LIPAN TX US	284.1	32.51667	-98.05	19800527	9999	9999	0	0	0
GHCND:USC00415243	LIPAN TX US	284.1	32.51667	-98.05	19800528	9999	9999	122	0	0
GHCND:USC00415243	LIPAN TX US	284.1	32.51667	-98.05	19800529	9999	9999	0	0	0
GHCND:USC00415243	LIPAN TX US	284.1	32.51667	-98.05	19800530	9999	9999	0	0	0
GHCND:USC00415243	LIPAN TX US	284.1	32.51667	-98.05	19800531	9999	9999	0	0	0
GHCND:USC00415243	LIPAN TX US	284.1	32.51667	-98.05	19800601	9999	9999	0	0	0
GHCND:USC00415243	LIPAN TX US	284.1	32.51667	-98.05	19800602	9999	9999	0	0	0
GHCND:USC00415243	LIPAN TX US	284.1	32.51667	-98.05	19800603	9999	9999	0	0	0
GHCND:USC00415243	LIPAN TX US	284.1	32.51667	-98.05	19800604	9999	9999	0	0	0
GHCND:USC00415243	LIPAN TX US	284.1	32.51667	-98.05	19800605	9999	9999	0	0	0
GHCND:USC00415243	LIPAN TX US	284.1	32.51667	-98.05	19800606	9999	9999	0	0	0
GHCND:USC00415243	LIPAN TX US	284.1	32.51667	-98.05	19800607	9999	9999	0	0	0
GHCND:USC00415243	LIPAN TX US	284.1	32.51667	-98.05	19800608	9999	9999	0	0	0
GHCND:USC00415243	LIPAN TX US	284.1	32.51667	-98.05	19800609	9999	9999	13	0	0
GHCND:USC00415243	LIPAN TX US	284.1	32.51667	-98.05	19800610	9999	9999	0	0	0



STATION	STATION_NAME	ELEVATION	LATITUDE	LONGITUDE	DATE	DAPR	MDPR	PRCP	SNOW	SNWD
GHCND:USC00415243	LIPAN TX US	284.1	32.51667	-98.05	19800722	9999	9999	0	0	0
GHCND:USC00415243	LIPAN TX US	284.1	32.51667	-98.05	19800723	9999	9999	0	0	0
GHCND:USC00415243	LIPAN TX US	284.1	32.51667	-98.05	19800724	9999	9999	0	0	0
GHCND:USC00415243	LIPAN TX US	284.1	32.51667	-98.05	19800725	9999	9999	0	0	0
GHCND:USC00415243	LIPAN TX US	284.1	32.51667	-98.05	19800726	9999	9999	0	0	0
GHCND:USC00415243	LIPAN TX US	284.1	32.51667	-98.05	19800727	9999	9999	206	0	0
GHCND:USC00415243	LIPAN TX US	284.1	32.51667	-98.05	19800728	9999	9999	150	0	0
GHCND:USC00415243	LIPAN TX US	284.1	32.51667	-98.05	19800729	9999	9999	0	0	0
GHCND:USC00415243	LIPAN TX US	284.1	32.51667	-98.05	19800730	9999	9999	0	0	0
GHCND:USC00415243	LIPAN TX US	284.1	32.51667	-98.05	19800731	9999	9999	0	0	0
GHCND:USC00415243	LIPAN TX US	284.1	32.51667	-98.05	19800801	9999	9999	0	0	0
GHCND:USC00415243	LIPAN TX US	284.1	32.51667	-98.05	19800802	9999	9999	0	0	0
GHCND:USC00415243	LIPAN TX US	284.1	32.51667	-98.05	19800803	9999	9999	0	0	0
GHCND:USC00415243	LIPAN TX US	284.1	32.51667	-98.05	19800804	9999	9999	0	0	0
GHCND:USC00415243	LIPAN TX US	284.1	32.51667	-98.05	19800805	9999	9999	28	0	0
GHCND:USC00415243	LIPAN TX US	284.1	32.51667	-98.05	19800806	9999	9999	0	0	0
GHCND:USC00415243	LIPAN TX US	284.1	32.51667	-98.05	19800807	9999	9999	0	0	0
GHCND:USC00415243	LIPAN TX US	284.1	32.51667	-98.05	19800808	9999	9999	0	0	0
GHCND:USC00415243	LIPAN TX US	284.1	32.51667	-98.05	19800809	9999	9999	0	0	0
GHCND:USC00415243	LIPAN TX US	284.1	32.51667	-98.05	19800810	9999	9999	0	0	0
GHCND:USC00415243	LIPAN TX US	284.1	32.51667	-98.05	19800811	9999	9999	0	0	0
GHCND:USC00415243	LIPAN TX US	284.1	32.51667	-98.05	19800812	9999	9999	0	0	0
GHCND:USC00415243	LIPAN TX US	284.1	32.51667	-98.05	19800813	9999	9999	0	0	0
GHCND:USC00415243	LIPAN TX US	284.1	32.51667	-98.05	19800814	9999	9999	0	0	0
GHCND:USC00415243	LIPAN TX US	284.1	32.51667	-98.05	19800815	9999	9999	0	0	0
GHCND:USC00415243	LIPAN TX US	284.1	32.51667	-98.05	19800816	9999	9999	0	0	0
GHCND:USC00415243	LIPAN TX US	284.1	32.51667	-98.05	19800817	9999	9999	0	0	0
GHCND:USC00415243	LIPAN TX US	284.1	32.51667	-98.05	19800818	9999	9999	15	0	0
GHCND:USC00415243	LIPAN TX US	284.1	32.51667	-98.05	19800819	9999	9999	0	0	0
GHCND:USC00415243	LIPAN TX US	284.1	32.51667	-98.05	19800820	9999	9999	0	0	0
GHCND:USC00415243	LIPAN TX US	284.1	32.51667	-98.05	19800821	9999	9999	0	0	0
GHCND:USC00415243	LIPAN TX US	284.1	32.51667	-98.05	19800822	9999	9999	0	0	0
GHCND:USC00415243	LIPAN TX US	284.1	32.51667	-98.05	19800823	9999	9999	0	0	0
GHCND:USC00415243	LIPAN TX US	284.1	32.51667	-98.05	19800824	9999	9999	8	0	0
GHCND:USC00415243	LIPAN TX US	284.1	32.51667	-98.05	19800825	9999	9999	0	0	0
GHCND:USC00415243	LIPAN TX US	284.1	32.51667	-98.05	19800826	9999	9999	0	0	0
GHCND:USC00415243	LIPAN TX US	284.1	32.51667	-98.05	19800827	9999	9999	0	0	0
GHCND:USC00415243	LIPAN TX US	284.1	32.51667	-98.05	19800828	9999	9999	0	0	0
GHCND:USC00415243	LIPAN TX US	284.1	32.51667	-98.05	19800829	9999	9999	373	0	0
GHCND:USC00415243	LIPAN TX US	284.1	32.51667	-98.05	19800830	9999	9999	0	0	0
GHCND:USC00415243	LIPAN TX US	284.1	32.51667	-98.05	19800831	9999	9999	0	0	0

STATION	STATION_NAME	ELEVATION	LATITUDE	LONGITUDE	DATE	DAPR	MDPR	PRCP	SNOW	SNWD
GHCND:USC00415243	LIPAN TX US	284.1	32.51667	-98.05	19800901	9999	9999	0	0	0
GHCND:USC00415243	LIPAN TX US	284.1	32.51667	-98.05	19800902	9999	9999	0	0	0
GHCND:USC00415243	LIPAN TX US	284.1	32.51667	-98.05	19800903	9999	9999	0	0	0
GHCND:USC00415243	LIPAN TX US	284.1	32.51667	-98.05	19800904	9999	9999	0	0	0
GHCND:USC00415243	LIPAN TX US	284.1	32.51667	-98.05	19800905	9999	9999	0	0	0
GHCND:USC00415243	LIPAN TX US	284.1	32.51667	-98.05	19800906	9999	9999	0	0	0
GHCND:USC00415243	LIPAN TX US	284.1	32.51667	-98.05	19800907	9999	9999	25	0	0
GHCND:USC00415243	LIPAN TX US	284.1	32.51667	-98.05	19800908	9999	9999	76	0	0
GHCND:USC00415243	LIPAN TX US	284.1	32.51667	-98.05	19800909	9999	9999	43	0	0
GHCND:USC00415243	LIPAN TX US	284.1	32.51667	-98.05	19800910	9999	9999	94	0	0
GHCND:USC00415243	LIPAN TX US	284.1	32.51667	-98.05	19800911	9999	9999	0	0	0
GHCND:USC00415243	LIPAN TX US	284.1	32.51667	-98.05	19800912	9999	9999	0	0	0
GHCND:USC00415243	LIPAN TX US	284.1	32.51667	-98.05	19800913	9999	9999	0	0	0
GHCND:USC00415243	LIPAN TX US	284.1	32.51667	-98.05	19800914	9999	9999	0	0	0
GHCND:USC00415243	LIPAN TX US	284.1	32.51667	-98.05	19800915	9999	9999	0	0	0
GHCND:USC00415243	LIPAN TX US	284.1	32.51667	-98.05	19800916	9999	9999	0	0	0
GHCND:USC00415243	LIPAN TX US	284.1	32.51667	-98.05	19800917	9999	9999	0	0	0
GHCND:USC00415243	LIPAN TX US	284.1	32.51667	-98.05	19800918	9999	9999	0	0	0
GHCND:USC00415243	LIPAN TX US	284.1	32.51667	-98.05	19800919	9999	9999	0	0	0
GHCND:USC00415243	LIPAN TX US	284.1	32.51667	-98.05	19800920	9999	9999	0	0	0
GHCND:USC00415243	LIPAN TX US	284.1	32.51667	-98.05	19800921	9999	9999	0	0	0
GHCND:USC00415243	LIPAN TX US	284.1	32.51667	-98.05	19800922	9999	9999	0	0	0
GHCND:USC00415243	LIPAN TX US	284.1	32.51667	-98.05	19800923	9999	9999	0	0	0
GHCND:USC00415243	LIPAN TX US	284.1	32.51667	-98.05	19800924	9999	9999	0	0	0
GHCND:USC00415243	LIPAN TX US	284.1	32.51667	-98.05	19800925	9999	9999	33	0	0
GHCND:USC00415243	LIPAN TX US	284.1	32.51667	-98.05	19800926	9999	9999	36	0	0
GHCND:USC00415243	LIPAN TX US	284.1	32.51667	-98.05	19800927	9999	9999	170	0	0
GHCND:USC00415243	LIPAN TX US	284.1	32.51667	-98.05	19800928	9999	9999	152	0	0
GHCND:USC00415243	LIPAN TX US	284.1	32.51667	-98.05	19800929	9999	9999	318	0	0
GHCND:USC00415243	LIPAN TX US	284.1	32.51667	-98.05	19800930	9999	9999	424	0	0
GHCND:USC00415243	LIPAN TX US	284.1	32.51667	-98.05	19801001	9999	9999	8	0	0
GHCND:USC00415243	LIPAN TX US	284.1	32.51667	-98.05	19801002	9999	9999	0	0	0
GHCND:USC00415243	LIPAN TX US	284.1	32.51667	-98.05	19801003	9999	9999	0	0	0
GHCND:USC00415243	LIPAN TX US	284.1	32.51667	-98.05	19801004	9999	9999	0	0	0
GHCND:USC00415243	LIPAN TX US	284.1	32.51667	-98.05	19801005	9999	9999	0	0	0
GHCND:USC00415243	LIPAN TX US	284.1	32.51667	-98.05	19801006	9999	9999	0	0	0
GHCND:USC00415243	LIPAN TX US	284.1	32.51667	-98.05	19801007	9999	9999	0	0	0
GHCND:USC00415243	LIPAN TX US	284.1	32.51667	-98.05	19801008	9999	9999	0	0	0
GHCND:USC00415243	LIPAN TX US	284.1	32.51667	-98.05	19801009	9999	9999	0	0	0
GHCND:USC00415243	LIPAN TX US	284.1	32.51667	-98.05	19801010	9999	9999	0	0	0
GHCND:USC00415243	LIPAN TX US	284.1	32.51667	-98.05	19801011	9999	9999	0	0	0

STATION	STATION_NAME	ELEVATION	LATITUDE	LONGITUDE	DATE	DAPR	MDPR	PRCP	SNOW	SNWD
GHCND:USC00415243	LIPAN TX US	284.1	32.51667	-98.05	19801012	9999	9999	0	0	0
GHCND:USC00415243	LIPAN TX US	284.1	32.51667	-98.05	19801013	9999	9999	0	0	0
GHCND:USC00415243	LIPAN TX US	284.1	32.51667	-98.05	19801014	9999	9999	0	0	0
GHCND:USC00415243	LIPAN TX US	284.1	32.51667	-98.05	19801015	9999	9999	0	0	0
GHCND:USC00415243	LIPAN TX US	284.1	32.51667	-98.05	19801016	9999	9999	0	0	0
GHCND:USC00415243	LIPAN TX US	284.1	32.51667	-98.05	19801017	9999	9999	127	0	0
GHCND:USC00415243	LIPAN TX US	284.1	32.51667	-98.05	19801018	9999	9999	0	0	0
GHCND:USC00415243	LIPAN TX US	284.1	32.51667	-98.05	19801019	9999	9999	0	0	0
GHCND:USC00415243	LIPAN TX US	284.1	32.51667	-98.05	19801020	9999	9999	0	0	0
GHCND:USC00415243	LIPAN TX US	284.1	32.51667	-98.05	19801021	9999	9999	0	0	0
GHCND:USC00415243	LIPAN TX US	284.1	32.51667	-98.05	19801022	9999	9999	0	0	0
GHCND:USC00415243	LIPAN TX US	284.1	32.51667	-98.05	19801023	9999	9999	0	0	0
GHCND:USC00415243	LIPAN TX US	284.1	32.51667	-98.05	19801024	9999	9999	0	0	0
GHCND:USC00415243	LIPAN TX US	284.1	32.51667	-98.05	19801025	9999	9999	0	0	0
GHCND:USC00415243	LIPAN TX US	284.1	32.51667	-98.05	19801026	9999	9999	3	0	0
GHCND:USC00415243	LIPAN TX US	284.1	32.51667	-98.05	19801027	9999	9999	3	0	0
GHCND:USC00415243	LIPAN TX US	284.1	32.51667	-98.05	19801028	9999	9999	0	0	0
GHCND:USC00415243	LIPAN TX US	284.1	32.51667	-98.05	19801029	9999	9999	0	0	0
GHCND:USC00415243	LIPAN TX US	284.1	32.51667	-98.05	19801030	9999	9999	0	0	0
GHCND:USC00415243	LIPAN TX US	284.1	32.51667	-98.05	19801031	9999	9999	0	0	0
GHCND:USC00415243	LIPAN TX US	284.1	32.51667	-98.05	19801101	9999	9999	0	0	0
GHCND:USC00415243	LIPAN TX US	284.1	32.51667	-98.05	19801102	9999	9999	0	0	0
GHCND:USC00415243	LIPAN TX US	284.1	32.51667	-98.05	19801103	9999	9999	0	0	0
GHCND:USC00415243	LIPAN TX US	284.1	32.51667	-98.05	19801104	9999	9999	0	0	0
GHCND:USC00415243	LIPAN TX US	284.1	32.51667	-98.05	19801105	9999	9999	0	0	0
GHCND:USC00415243	LIPAN TX US	284.1	32.51667	-98.05	19801106	9999	9999	0	0	0
GHCND:USC00415243	LIPAN TX US	284.1	32.51667	-98.05	19801107	9999	9999	0	0	0
GHCND:USC00415243	LIPAN TX US	284.1	32.51667	-98.05	19801108	9999	9999	0	0	0
GHCND:USC00415243	LIPAN TX US	284.1	32.51667	-98.05	19801109	9999	9999	0	0	0
GHCND:USC00415243	LIPAN TX US	284.1	32.51667	-98.05	19801110	9999	9999	0	0	0
GHCND:USC00415243	LIPAN TX US	284.1	32.51667	-98.05	19801111	9999	9999	0	0	0
GHCND:USC00415243	LIPAN TX US	284.1	32.51667	-98.05	19801112	9999	9999	0	0	0
GHCND:USC00415243	LIPAN TX US	284.1	32.51667	-98.05	19801113	9999	9999	0	0	0
GHCND:USC00415243	LIPAN TX US	284.1	32.51667	-98.05	19801114	9999	9999	0	0	0
GHCND:USC00415243	LIPAN TX US	284.1	32.51667	-98.05	19801115	9999	9999	0	0	0
GHCND:USC00415243	LIPAN TX US	284.1	32.51667	-98.05	19801116	9999	9999	107	0	0
GHCND:USC00415243	LIPAN TX US	284.1	32.51667	-98.05	19801117	9999	9999	196	0	0
GHCND:USC00415243	LIPAN TX US	284.1	32.51667	-98.05	19801118	9999	9999	10	0	0
GHCND:USC00415243	LIPAN TX US	284.1	32.51667	-98.05	19801119	9999	9999	0	0	0
GHCND:USC00415243	LIPAN TX US	284.1	32.51667	-98.05	19801120	9999	9999	0	0	0
GHCND:USC00415243	LIPAN TX US	284.1	32.51667	-98.05	19801121	9999	9999	0	0	0

STATION	STATION_NAME	ELEVATION	LATITUDE	LONGITUDE	DATE	DAPR	MDPR	PRCP	SNOW	SNWD
GHCND:USC00415243	LIPAN TX US	284.1	32.51667	-98.05	19801122	9999	9999	3	0	0
GHCND:USC00415243	LIPAN TX US	284.1	32.51667	-98.05	19801123	9999	9999	66	0	0
GHCND:USC00415243	LIPAN TX US	284.1	32.51667	-98.05	19801124	9999	9999	0	0	0
GHCND:USC00415243	LIPAN TX US	284.1	32.51667	-98.05	19801125	9999	9999	0	0	0
GHCND:USC00415243	LIPAN TX US	284.1	32.51667	-98.05	19801126	9999	9999	0	0	0
GHCND:USC00415243	LIPAN TX US	284.1	32.51667	-98.05	19801127	9999	9999	0	0	0
GHCND:USC00415243	LIPAN TX US	284.1	32.51667	-98.05	19801128	9999	9999	0	0	0
GHCND:USC00415243	LIPAN TX US	284.1	32.51667	-98.05	19801129	9999	9999	0	0	0
GHCND:USC00415243	LIPAN TX US	284.1	32.51667	-98.05	19801130	9999	9999	0	0	0
GHCND:USC00415243	LIPAN TX US	284.1	32.51667	-98.05	19801201	9999	9999	0	0	0
GHCND:USC00415243	LIPAN TX US	284.1	32.51667	-98.05	19801202	9999	9999	0	0	0
GHCND:USC00415243	LIPAN TX US	284.1	32.51667	-98.05	19801203	9999	9999	0	0	0
GHCND:USC00415243	LIPAN TX US	284.1	32.51667	-98.05	19801204	9999	9999	0	0	0
GHCND:USC00415243	LIPAN TX US	284.1	32.51667	-98.05	19801205	9999	9999	0	0	0
GHCND:USC00415243	LIPAN TX US	284.1	32.51667	-98.05	19801206	9999	9999	10	0	0
GHCND:USC00415243	LIPAN TX US	284.1	32.51667	-98.05	19801207	9999	9999	0	0	0
GHCND:USC00415243	LIPAN TX US	284.1	32.51667	-98.05	19801208	9999	9999	356	0	0
GHCND:USC00415243	LIPAN TX US	284.1	32.51667	-98.05	19801209	9999	9999	79	0	0
GHCND:USC00415243	LIPAN TX US	284.1	32.51667	-98.05	19801210	9999	9999	0	0	0
GHCND:USC00415243	LIPAN TX US	284.1	32.51667	-98.05	19801211	9999	9999	0	0	0
GHCND:USC00415243	LIPAN TX US	284.1	32.51667	-98.05	19801212	9999	9999	0	0	0
GHCND:USC00415243	LIPAN TX US	284.1	32.51667	-98.05	19801213	9999	9999	0	0	0
GHCND:USC00415243	LIPAN TX US	284.1	32.51667	-98.05	19801214	9999	9999	0	0	0
GHCND:USC00415243	LIPAN TX US	284.1	32.51667	-98.05	19801215	9999	9999	0	0	0
GHCND:USC00415243	LIPAN TX US	284.1	32.51667	-98.05	19801216	9999	9999	0	0	0
GHCND:USC00415243	LIPAN TX US	284.1	32.51667	-98.05	19801217	9999	9999	0	0	0
GHCND:USC00415243	LIPAN TX US	284.1	32.51667	-98.05	19801218	9999	9999	0	0	0
GHCND:USC00415243	LIPAN TX US	284.1	32.51667	-98.05	19801219	9999	9999	0	0	0
GHCND:USC00415243	LIPAN TX US	284.1	32.51667	-98.05	19801220	9999	9999	0	0	0
GHCND:USC00415243	LIPAN TX US	284.1	32.51667	-98.05	19801221	9999	9999	0	0	0
GHCND:USC00415243	LIPAN TX US	284.1	32.51667	-98.05	19801222	9999	9999	0	0	0
GHCND:USC00415243	LIPAN TX US	284.1	32.51667	-98.05	19801223	9999	9999	0	0	0
GHCND:USC00415243	LIPAN TX US	284.1	32.51667	-98.05	19801224	9999	9999	0	0	0
GHCND:USC00415243	LIPAN TX US	284.1	32.51667	-98.05	19801225	9999	9999	0	0	0
GHCND:USC00415243	LIPAN TX US	284.1	32.51667	-98.05	19801226	9999	9999	0	0	0
GHCND:USC00415243	LIPAN TX US	284.1	32.51667	-98.05	19801227	9999	9999	0	0	0
GHCND:USC00415243	LIPAN TX US	284.1	32.51667	-98.05	19801228	9999	9999	0	0	0
GHCND:USC00415243	LIPAN TX US	284.1	32.51667	-98.05	19801229	9999	9999	0	0	0
GHCND:USC00415243	LIPAN TX US	284.1	32.51667	-98.05	19801230	9999	9999	0	0	0
GHCND:USC00415243	LIPAN TX US	284.1	32.51667	-98.05	19801231	9999	9999	0	0	0
GHCND:USC00415243	LIPAN TX US	284.1	32.51667	-98.05	19810101	9999	9999	0	0	0



STATION	STATION_NAME	ELEVATION	LATITUDE	LONGITUDE	DATE	DAPR	MDPR	PRCP	SNOW	SNWD
GHCND:USC00415243	LIPAN TX US	284.1	32.51667	-98.05	19810102	9999	9999	0	0	0
GHCND:USC00415243	LIPAN TX US	284.1	32.51667	-98.05	19810103	9999	9999	0	0	0
GHCND:USC00415243	LIPAN TX US	284.1	32.51667	-98.05	19810104	9999	9999	0	0	0
GHCND:USC00415243	LIPAN TX US	284.1	32.51667	-98.05	19810105	9999	9999	0	0	0
GHCND:USC00415243	LIPAN TX US	284.1	32.51667	-98.05	19810106	9999	9999	3	0	0
GHCND:USC00415243	LIPAN TX US	284.1	32.51667	-98.05	19810107	9999	9999	0	0	0
GHCND:USC00415243	LIPAN TX US	284.1	32.51667	-98.05	19810108	9999	9999	0	0	0
GHCND:USC00415243	LIPAN TX US	284.1	32.51667	-98.05	19810109	9999	9999	81	0	0
GHCND:USC00415243	LIPAN TX US	284.1	32.51667	-98.05	19810110	9999	9999	0	0	0
GHCND:USC00415243	LIPAN TX US	284.1	32.51667	-98.05	19810111	9999	9999	0	0	0
GHCND:USC00415243	LIPAN TX US	284.1	32.51667	-98.05	19810112	9999	9999	0	0	0
GHCND:USC00415243	LIPAN TX US	284.1	32.51667	-98.05	19810113	9999	9999	0	0	0
GHCND:USC00415243	LIPAN TX US	284.1	32.51667	-98.05	19810114	9999	9999	0	0	0
GHCND:USC00415243	LIPAN TX US	284.1	32.51667	-98.05	19810115	9999	9999	0	0	0
GHCND:USC00415243	LIPAN TX US	284.1	32.51667	-98.05	19810116	9999	9999	0	0	0
GHCND:USC00415243	LIPAN TX US	284.1	32.51667	-98.05	19810117	9999	9999	0	0	0
GHCND:USC00415243	LIPAN TX US	284.1	32.51667	-98.05	19810118	9999	9999	0	0	0
GHCND:USC00415243	LIPAN TX US	284.1	32.51667	-98.05	19810119	9999	9999	25	0	0
GHCND:USC00415243	LIPAN TX US	284.1	32.51667	-98.05	19810120	9999	9999	15	0	0
GHCND:USC00415243	LIPAN TX US	284.1	32.51667	-98.05	19810121	9999	9999	0	0	0
GHCND:USC00415243	LIPAN TX US	284.1	32.51667	-98.05	19810122	9999	9999	9999	5	0
GHCND:USC00415243	LIPAN TX US	284.1	32.51667	-98.05	19810123	9999	9999	0	0	0
GHCND:USC00415243	LIPAN TX US	284.1	32.51667	-98.05	19810124	9999	9999	0	0	0
GHCND:USC00415243	LIPAN TX US	284.1	32.51667	-98.05	19810125	9999	9999	0	0	0
GHCND:USC00415243	LIPAN TX US	284.1	32.51667	-98.05	19810126	9999	9999	0	0	0
GHCND:USC00415243	LIPAN TX US	284.1	32.51667	-98.05	19810127	9999	9999	0	0	0
GHCND:USC00415243	LIPAN TX US	284.1	32.51667	-98.05	19810128	9999	9999	0	0	0
GHCND:USC00415243	LIPAN TX US	284.1	32.51667	-98.05	19810129	9999	9999	0	0	0
GHCND:USC00415243	LIPAN TX US	284.1	32.51667	-98.05	19810130	9999	9999	0	0	0
GHCND:USC00415243	LIPAN TX US	284.1	32.51667	-98.05	19810131	9999	9999	0	0	0
GHCND:USC00415243	LIPAN TX US	284.1	32.51667	-98.05	19810201	9999	9999	0	0	0
GHCND:USC00415243	LIPAN TX US	284.1	32.51667	-98.05	19810202	9999	9999	0	0	0
GHCND:USC00415243	LIPAN TX US	284.1	32.51667	-98.05	19810203	9999	9999	0	0	0
GHCND:USC00415243	LIPAN TX US	284.1	32.51667	-98.05	19810204	9999	9999	0	0	0
GHCND:USC00415243	LIPAN TX US	284.1	32.51667	-98.05	19810205	9999	9999	51	0	0
GHCND:USC00415243	LIPAN TX US	284.1	32.51667	-98.05	19810206	9999	9999	0	0	0
GHCND:USC00415243	LIPAN TX US	284.1	32.51667	-98.05	19810207	9999	9999	0	0	0
GHCND:USC00415243	LIPAN TX US	284.1	32.51667	-98.05	19810208	9999	9999	0	0	0
GHCND:USC00415243	LIPAN TX US	284.1	32.51667	-98.05	19810209	9999	9999	0	0	0
GHCND:USC00415243	LIPAN TX US	284.1	32.51667	-98.05	19810210	9999	9999	0	0	0
GHCND:USC00415243	LIPAN TX US	284.1	32.51667	-98.05	19810211	9999	9999	0	0	0

STATION	STATION_NAME	ELEVATION	LATITUDE	LONGITUDE	DATE	DAPR	MDPR	PRCP	SNOW	SNWD
GHCND:USC00415243	LIPAN TX US	284.1	32.51667	-98.05	19810212	9999	9999	0	0	0
GHCND:USC00415243	LIPAN TX US	284.1	32.51667	-98.05	19810213	9999	9999	0	0	0
GHCND:USC00415243	LIPAN TX US	284.1	32.51667	-98.05	19810214	9999	9999	0	0	0
GHCND:USC00415243	LIPAN TX US	284.1	32.51667	-98.05	19810215	9999	9999	0	0	0
GHCND:USC00415243	LIPAN TX US	284.1	32.51667	-98.05	19810216	9999	9999	0	0	0
GHCND:USC00415243	LIPAN TX US	284.1	32.51667	-98.05	19810217	9999	9999	0	0	0
GHCND:USC00415243	LIPAN TX US	284.1	32.51667	-98.05	19810218	9999	9999	0	0	0
GHCND:USC00415243	LIPAN TX US	284.1	32.51667	-98.05	19810219	9999	9999	0	0	0
GHCND:USC00415243	LIPAN TX US	284.1	32.51667	-98.05	19810220	9999	9999	0	0	0
GHCND:USC00415243	LIPAN TX US	284.1	32.51667	-98.05	19810221	9999	9999	0	0	0
GHCND:USC00415243	LIPAN TX US	284.1	32.51667	-98.05	19810222	9999	9999	13	0	0
GHCND:USC00415243	LIPAN TX US	284.1	32.51667	-98.05	19810223	9999	9999	0	0	0
GHCND:USC00415243	LIPAN TX US	284.1	32.51667	-98.05	19810224	9999	9999	0	0	0
GHCND:USC00415243	LIPAN TX US	284.1	32.51667	-98.05	19810225	9999	9999	0	0	0
GHCND:USC00415243	LIPAN TX US	284.1	32.51667	-98.05	19810226	9999	9999	0	0	0
GHCND:USC00415243	LIPAN TX US	284.1	32.51667	-98.05	19810227	9999	9999	0	0	0
GHCND:USC00415243	LIPAN TX US	284.1	32.51667	-98.05	19810228	9999	9999	18	0	0
GHCND:USC00415243	LIPAN TX US	284.1	32.51667	-98.05	19810301	9999	9999	203	0	0
GHCND:USC00415243	LIPAN TX US	284.1	32.51667	-98.05	19810302	9999	9999	3	0	0
GHCND:USC00415243	LIPAN TX US	284.1	32.51667	-98.05	19810303	9999	9999	20	0	0
GHCND:USC00415243	LIPAN TX US	284.1	32.51667	-98.05	19810304	9999	9999	300	0	0
GHCND:USC00415243	LIPAN TX US	284.1	32.51667	-98.05	19810305	9999	9999	0	0	0
GHCND:USC00415243	LIPAN TX US	284.1	32.51667	-98.05	19810306	9999	9999	0	0	0
GHCND:USC00415243	LIPAN TX US	284.1	32.51667	-98.05	19810307	9999	9999	104	0	0
GHCND:USC00415243	LIPAN TX US	284.1	32.51667	-98.05	19810308	9999	9999	81	0	0
GHCND:USC00415243	LIPAN TX US	284.1	32.51667	-98.05	19810309	9999	9999	0	0	0
GHCND:USC00415243	LIPAN TX US	284.1	32.51667	-98.05	19810310	9999	9999	0	0	0
GHCND:USC00415243	LIPAN TX US	284.1	32.51667	-98.05	19810311	9999	9999	0	0	0
GHCND:USC00415243	LIPAN TX US	284.1	32.51667	-98.05	19810312	9999	9999	0	0	0
GHCND:USC00415243	LIPAN TX US	284.1	32.51667	-98.05	19810313	9999	9999	0	0	0
GHCND:USC00415243	LIPAN TX US	284.1	32.51667	-98.05	19810314	9999	9999	0	0	0
GHCND:USC00415243	LIPAN TX US	284.1	32.51667	-98.05	19810315	9999	9999	0	0	0
GHCND:USC00415243	LIPAN TX US	284.1	32.51667	-98.05	19810316	9999	9999	0	0	0
GHCND:USC00415243	LIPAN TX US	284.1	32.51667	-98.05	19810317	9999	9999	0	0	0
GHCND:USC00415243	LIPAN TX US	284.1	32.51667	-98.05	19810318	9999	9999	0	0	0
GHCND:USC00415243	LIPAN TX US	284.1	32.51667	-98.05	19810319	9999	9999	0	0	0
GHCND:USC00415243	LIPAN TX US	284.1	32.51667	-98.05	19810320	9999	9999	0	0	0
GHCND:USC00415243	LIPAN TX US	284.1	32.51667	-98.05	19810321	9999	9999	0	0	0
GHCND:USC00415243	LIPAN TX US	284.1	32.51667	-98.05	19810322	9999	9999	0	0	0
GHCND:USC00415243	LIPAN TX US	284.1	32.51667	-98.05	19810323	9999	9999	0	0	0
GHCND:USC00415243	LIPAN TX US	284.1	32.51667	-98.05	19810324	9999	9999	0	0	0

STATION	STATION_NAME	ELEVATION	LATITUDE	LONGITUDE	DATE	DAPR	MDPR	PRCP	SNOW	SNWD
GHCND:USC00415243	LIPAN TX US	284.1	32.51667	-98.05	19810325	9999	9999	0	0	0
GHCND:USC00415243	LIPAN TX US	284.1	32.51667	-98.05	19810326	9999	9999	30	0	0
GHCND:USC00415243	LIPAN TX US	284.1	32.51667	-98.05	19810327	9999	9999	0	0	0
GHCND:USC00415243	LIPAN TX US	284.1	32.51667	-98.05	19810328	9999	9999	0	0	0
GHCND:USC00415243	LIPAN TX US	284.1	32.51667	-98.05	19810329	9999	9999	178	0	0
GHCND:USC00415243	LIPAN TX US	284.1	32.51667	-98.05	19810330	9999	9999	0	0	0
GHCND:USC00415243	LIPAN TX US	284.1	32.51667	-98.05	19810331	9999	9999	0	0	0
GHCND:USC00415243	LIPAN TX US	284.1	32.51667	-98.05	19810401	9999	9999	0	0	0
GHCND:USC00415243	LIPAN TX US	284.1	32.51667	-98.05	19810402	9999	9999	0	0	0
GHCND:USC00415243	LIPAN TX US	284.1	32.51667	-98.05	19810403	9999	9999	0	0	0
GHCND:USC00415243	LIPAN TX US	284.1	32.51667	-98.05	19810404	9999	9999	15	0	0
GHCND:USC00415243	LIPAN TX US	284.1	32.51667	-98.05	19810405	9999	9999	0	0	0
GHCND:USC00415243	LIPAN TX US	284.1	32.51667	-98.05	19810406	9999	9999	0	0	0
GHCND:USC00415243	LIPAN TX US	284.1	32.51667	-98.05	19810407	9999	9999	0	0	0
GHCND:USC00415243	LIPAN TX US	284.1	32.51667	-98.05	19810408	9999	9999	0	0	0
GHCND:USC00415243	LIPAN TX US	284.1	32.51667	-98.05	19810409	9999	9999	0	0	0
GHCND:USC00415243	LIPAN TX US	284.1	32.51667	-98.05	19810410	9999	9999	0	0	0
GHCND:USC00415243	LIPAN TX US	284.1	32.51667	-98.05	19810411	9999	9999	5	0	0
GHCND:USC00415243	LIPAN TX US	284.1	32.51667	-98.05	19810412	9999	9999	0	0	0
GHCND:USC00415243	LIPAN TX US	284.1	32.51667	-98.05	19810413	9999	9999	0	0	0
GHCND:USC00415243	LIPAN TX US	284.1	32.51667	-98.05	19810414	9999	9999	0	0	0
GHCND:USC00415243	LIPAN TX US	284.1	32.51667	-98.05	19810415	9999	9999	0	0	0
GHCND:USC00415243	LIPAN TX US	284.1	32.51667	-98.05	19810416	9999	9999	43	0	0
GHCND:USC00415243	LIPAN TX US	284.1	32.51667	-98.05	19810417	9999	9999	0	0	0
GHCND:USC00415243	LIPAN TX US	284.1	32.51667	-98.05	19810418	9999	9999	3	0	0
GHCND:USC00415243	LIPAN TX US	284.1	32.51667	-98.05	19810419	9999	9999	28	0	0
GHCND:USC00415243	LIPAN TX US	284.1	32.51667	-98.05	19810420	9999	9999	0	0	0
GHCND:USC00415243	LIPAN TX US	284.1	32.51667	-98.05	19810421	9999	9999	0	0	0
GHCND:USC00415243	LIPAN TX US	284.1	32.51667	-98.05	19810422	9999	9999	76	0	0
GHCND:USC00415243	LIPAN TX US	284.1	32.51667	-98.05	19810423	9999	9999	358	0	0
GHCND:USC00415243	LIPAN TX US	284.1	32.51667	-98.05	19810424	9999	9999	0	0	0
GHCND:USC00415243	LIPAN TX US	284.1	32.51667	-98.05	19810425	9999	9999	0	0	0
GHCND:USC00415243	LIPAN TX US	284.1	32.51667	-98.05	19810426	9999	9999	0	0	0
GHCND:USC00415243	LIPAN TX US	284.1	32.51667	-98.05	19810427	9999	9999	0	0	0
GHCND:USC00415243	LIPAN TX US	284.1	32.51667	-98.05	19810428	9999	9999	0	0	0
GHCND:USC00415243	LIPAN TX US	284.1	32.51667	-98.05	19810429	9999	9999	0	0	0
GHCND:USC00415243	LIPAN TX US	284.1	32.51667	-98.05	19810430	9999	9999	0	0	0
GHCND:USC00415243	LIPAN TX US	284.1	32.51667	-98.05	19810501	9999	9999	3	0	0
GHCND:USC00415243	LIPAN TX US	284.1	32.51667	-98.05	19810502	9999	9999	0	0	0
GHCND:USC00415243	LIPAN TX US	284.1	32.51667	-98.05	19810503	9999	9999	25	0	0
GHCND:USC00415243	LIPAN TX US	284.1	32.51667	-98.05	19810504	9999	9999	18	0	0

STATION	STATION_NAME	ELEVATION	LATITUDE	LONGITUDE	DATE	DAPR	MDPR	PRCP	SNOW	SNWD
GHCND:USC00415243	LIPAN TX US	284.1	32.51667	-98.05	19810505	9999	9999	0	0	0
GHCND:USC00415243	LIPAN TX US	284.1	32.51667	-98.05	19810506	9999	9999	0	0	0
GHCND:USC00415243	LIPAN TX US	284.1	32.51667	-98.05	19810507	9999	9999	0	0	0
GHCND:USC00415243	LIPAN TX US	284.1	32.51667	-98.05	19810508	9999	9999	84	0	0
GHCND:USC00415243	LIPAN TX US	284.1	32.51667	-98.05	19810509	9999	9999	0	0	0
GHCND:USC00415243	LIPAN TX US	284.1	32.51667	-98.05	19810510	9999	9999	0	0	0
GHCND:USC00415243	LIPAN TX US	284.1	32.51667	-98.05	19810511	9999	9999	0	0	0
GHCND:USC00415243	LIPAN TX US	284.1	32.51667	-98.05	19810512	9999	9999	0	0	0
GHCND:USC00415243	LIPAN TX US	284.1	32.51667	-98.05	19810513	9999	9999	0	0	0
GHCND:USC00415243	LIPAN TX US	284.1	32.51667	-98.05	19810514	9999	9999	0	0	0
GHCND:USC00415243	LIPAN TX US	284.1	32.51667	-98.05	19810515	9999	9999	0	0	0
GHCND:USC00415243	LIPAN TX US	284.1	32.51667	-98.05	19810516	9999	9999	452	0	0
GHCND:USC00415243	LIPAN TX US	284.1	32.51667	-98.05	19810517	9999	9999	5	0	0
GHCND:USC00415243	LIPAN TX US	284.1	32.51667	-98.05	19810518	9999	9999	0	0	0
GHCND:USC00415243	LIPAN TX US	284.1	32.51667	-98.05	19810519	9999	9999	0	0	0
GHCND:USC00415243	LIPAN TX US	284.1	32.51667	-98.05	19810520	9999	9999	0	0	0
GHCND:USC00415243	LIPAN TX US	284.1	32.51667	-98.05	19810521	9999	9999	0	0	0
GHCND:USC00415243	LIPAN TX US	284.1	32.51667	-98.05	19810522	9999	9999	0	0	0
GHCND:USC00415243	LIPAN TX US	284.1	32.51667	-98.05	19810523	9999	9999	0	0	0
GHCND:USC00415243	LIPAN TX US	284.1	32.51667	-98.05	19810524	9999	9999	10	0	0
GHCND:USC00415243	LIPAN TX US	284.1	32.51667	-98.05	19810525	9999	9999	41	0	0
GHCND:USC00415243	LIPAN TX US	284.1	32.51667	-98.05	19810526	9999	9999	0	0	0
GHCND:USC00415243	LIPAN TX US	284.1	32.51667	-98.05	19810527	9999	9999	0	0	0
GHCND:USC00415243	LIPAN TX US	284.1	32.51667	-98.05	19810528	9999	9999	0	0	0
GHCND:USC00415243	LIPAN TX US	284.1	32.51667	-98.05	19810529	9999	9999	0	0	0
GHCND:USC00415243	LIPAN TX US	284.1	32.51667	-98.05	19810530	9999	9999	8	0	0
GHCND:USC00415243	LIPAN TX US	284.1	32.51667	-98.05	19810531	9999	9999	0	0	0
GHCND:USC00415243	LIPAN TX US	284.1	32.51667	-98.05	19810601	9999	9999	0	0	0
GHCND:USC00415243	LIPAN TX US	284.1	32.51667	-98.05	19810602	9999	9999	130	0	0
GHCND:USC00415243	LIPAN TX US	284.1	32.51667	-98.05	19810603	9999	9999	25	0	0
GHCND:USC00415243	LIPAN TX US	284.1	32.51667	-98.05	19810604	9999	9999	704	0	0
GHCND:USC00415243	LIPAN TX US	284.1	32.51667	-98.05	19810605	9999	9999	203	0	0
GHCND:USC00415243	LIPAN TX US	284.1	32.51667	-98.05	19810606	9999	9999	51	0	0
GHCND:USC00415243	LIPAN TX US	284.1	32.51667	-98.05	19810607	9999	9999	254	0	0
GHCND:USC00415243	LIPAN TX US	284.1	32.51667	-98.05	19810608	9999	9999	0	0	0
GHCND:USC00415243	LIPAN TX US	284.1	32.51667	-98.05	19810609	9999	9999	0	0	0
GHCND:USC00415243	LIPAN TX US	284.1	32.51667	-98.05	19810610	9999	9999	0	0	0
GHCND:USC00415243	LIPAN TX US	284.1	32.51667	-98.05	19810611	9999	9999	0	0	0
GHCND:USC00415243	LIPAN TX US	284.1	32.51667	-98.05	19810612	9999	9999	0	0	0
GHCND:USC00415243	LIPAN TX US	284.1	32.51667	-98.05	19810613	9999	9999	0	0	0
GHCND:USC00415243	LIPAN TX US	284.1	32.51667	-98.05	19810614	9999	9999	0	0	0

STATION	STATION_NAME	ELEVATION	LATITUDE	LONGITUDE	DATE	DAPR	MDPR	PRCP	SNOW	SNWD
GHCND:USC00415243	LIPAN TX US	284.1	32.51667	-98.05	19810615	9999	9999	58	0	0
GHCND:USC00415243	LIPAN TX US	284.1	32.51667	-98.05	19810616	9999	9999	145	0	0
GHCND:USC00415243	LIPAN TX US	284.1	32.51667	-98.05	19810617	9999	9999	0	0	0
GHCND:USC00415243	LIPAN TX US	284.1	32.51667	-98.05	19810618	9999	9999	0	0	0
GHCND:USC00415243	LIPAN TX US	284.1	32.51667	-98.05	19810619	9999	9999	0	0	0
GHCND:USC00415243	LIPAN TX US	284.1	32.51667	-98.05	19810620	9999	9999	0	0	0
GHCND:USC00415243	LIPAN TX US	284.1	32.51667	-98.05	19810621	9999	9999	0	0	0
GHCND:USC00415243	LIPAN TX US	284.1	32.51667	-98.05	19810622	9999	9999	0	0	0
GHCND:USC00415243	LIPAN TX US	284.1	32.51667	-98.05	19810623	9999	9999	0	0	0
GHCND:USC00415243	LIPAN TX US	284.1	32.51667	-98.05	19810624	9999	9999	0	0	0
GHCND:USC00415243	LIPAN TX US	284.1	32.51667	-98.05	19810625	9999	9999	0	0	0
GHCND:USC00415243	LIPAN TX US	284.1	32.51667	-98.05	19810626	9999	9999	0	0	0
GHCND:USC00415243	LIPAN TX US	284.1	32.51667	-98.05	19810627	9999	9999	5	0	0
GHCND:USC00415243	LIPAN TX US	284.1	32.51667	-98.05	19810628	9999	9999	0	0	0
GHCND:USC00415243	LIPAN TX US	284.1	32.51667	-98.05	19810629	9999	9999	0	0	0
GHCND:USC00415243	LIPAN TX US	284.1	32.51667	-98.05	19810630	9999	9999	0	0	0
GHCND:USC00415243	LIPAN TX US	284.1	32.51667	-98.05	19810701	9999	9999	0	0	0
GHCND:USC00415243	LIPAN TX US	284.1	32.51667	-98.05	19810702	9999	9999	0	0	0
GHCND:USC00415243	LIPAN TX US	284.1	32.51667	-98.05	19810703	9999	9999	0	0	0
GHCND:USC00415243	LIPAN TX US	284.1	32.51667	-98.05	19810704	9999	9999	310	0	0
GHCND:USC00415243	LIPAN TX US	284.1	32.51667	-98.05	19810705	9999	9999	102	0	0
GHCND:USC00415243	LIPAN TX US	284.1	32.51667	-98.05	19810706	9999	9999	5	0	0
GHCND:USC00415243	LIPAN TX US	284.1	32.51667	-98.05	19810707	9999	9999	0	0	0
GHCND:USC00415243	LIPAN TX US	284.1	32.51667	-98.05	19810708	9999	9999	0	0	0
GHCND:USC00415243	LIPAN TX US	284.1	32.51667	-98.05	19810709	9999	9999	0	0	0
GHCND:USC00415243	LIPAN TX US	284.1	32.51667	-98.05	19810710	9999	9999	0	0	0
GHCND:USC00415243	LIPAN TX US	284.1	32.51667	-98.05	19810711	9999	9999	0	0	0
GHCND:USC00415243	LIPAN TX US	284.1	32.51667	-98.05	19810712	9999	9999	0	0	0
GHCND:USC00415243	LIPAN TX US	284.1	32.51667	-98.05	19810713	9999	9999	0	0	0
GHCND:USC00415243	LIPAN TX US	284.1	32.51667	-98.05	19810714	9999	9999	0	0	0
GHCND:USC00415243	LIPAN TX US	284.1	32.51667	-98.05	19810715	9999	9999	0	0	0
GHCND:USC00415243	LIPAN TX US	284.1	32.51667	-98.05	19810716	9999	9999	0	0	0
GHCND:USC00415243	LIPAN TX US	284.1	32.51667	-98.05	19810717	9999	9999	0	0	0
GHCND:USC00415243	LIPAN TX US	284.1	32.51667	-98.05	19810718	9999	9999	0	0	0
GHCND:USC00415243	LIPAN TX US	284.1	32.51667	-98.05	19810719	9999	9999	0	0	0
GHCND:USC00415243	LIPAN TX US	284.1	32.51667	-98.05	19810720	9999	9999	0	0	0
GHCND:USC00415243	LIPAN TX US	284.1	32.51667	-98.05	19810721	9999	9999	0	0	0
GHCND:USC00415243	LIPAN TX US	284.1	32.51667	-98.05	19810722	9999	9999	0	0	0
GHCND:USC00415243	LIPAN TX US	284.1	32.51667	-98.05	19810723	9999	9999	0	0	0
GHCND:USC00415243	LIPAN TX US	284.1	32.51667	-98.05	19810724	9999	9999	0	0	0
GHCND:USC00415243	LIPAN TX US	284.1	32.51667	-98.05	19810725	9999	9999	0	0	0

STATION	STATION_NAME	ELEVATION	LATITUDE	LONGITUDE	DATE	DAPR	MDPR	PRCP	SNOW	SNWD
GHCND:USC00415243	LIPAN TX US	284.1	32.51667	-98.05	19810726	9999	9999	0	0	0
GHCND:USC00415243	LIPAN TX US	284.1	32.51667	-98.05	19810727	9999	9999	0	0	0
GHCND:USC00415243	LIPAN TX US	284.1	32.51667	-98.05	19810728	9999	9999	30	0	0
GHCND:USC00415243	LIPAN TX US	284.1	32.51667	-98.05	19810729	9999	9999	15	0	0
GHCND:USC00415243	LIPAN TX US	284.1	32.51667	-98.05	19810730	9999	9999	0	0	0
GHCND:USC00415243	LIPAN TX US	284.1	32.51667	-98.05	19810731	9999	9999	0	0	0
GHCND:USC00415243	LIPAN TX US	284.1	32.51667	-98.05	19810801	9999	9999	0	0	0
GHCND:USC00415243	LIPAN TX US	284.1	32.51667	-98.05	19810802	9999	9999	0	0	0
GHCND:USC00415243	LIPAN TX US	284.1	32.51667	-98.05	19810803	9999	9999	18	0	0
GHCND:USC00415243	LIPAN TX US	284.1	32.51667	-98.05	19810804	9999	9999	0	0	0
GHCND:USC00415243	LIPAN TX US	284.1	32.51667	-98.05	19810805	9999	9999	0	0	0
GHCND:USC00415243	LIPAN TX US	284.1	32.51667	-98.05	19810806	9999	9999	0	0	0
GHCND:USC00415243	LIPAN TX US	284.1	32.51667	-98.05	19810807	9999	9999	3	0	0
GHCND:USC00415243	LIPAN TX US	284.1	32.51667	-98.05	19810808	9999	9999	0	0	0
GHCND:USC00415243	LIPAN TX US	284.1	32.51667	-98.05	19810809	9999	9999	0	0	0
GHCND:USC00415243	LIPAN TX US	284.1	32.51667	-98.05	19810810	9999	9999	0	0	0
GHCND:USC00415243	LIPAN TX US	284.1	32.51667	-98.05	19810811	9999	9999	0	0	0
GHCND:USC00415243	LIPAN TX US	284.1	32.51667	-98.05	19810812	9999	9999	5	0	0
GHCND:USC00415243	LIPAN TX US	284.1	32.51667	-98.05	19810813	9999	9999	0	0	0
GHCND:USC00415243	LIPAN TX US	284.1	32.51667	-98.05	19810814	9999	9999	0	0	0
GHCND:USC00415243	LIPAN TX US	284.1	32.51667	-98.05	19810815	9999	9999	0	0	0
GHCND:USC00415243	LIPAN TX US	284.1	32.51667	-98.05	19810816	9999	9999	3	0	0
GHCND:USC00415243	LIPAN TX US	284.1	32.51667	-98.05	19810817	9999	9999	620	0	0
GHCND:USC00415243	LIPAN TX US	284.1	32.51667	-98.05	19810818	9999	9999	117	0	0
GHCND:USC00415243	LIPAN TX US	284.1	32.51667	-98.05	19810819	9999	9999	8	0	0
GHCND:USC00415243	LIPAN TX US	284.1	32.51667	-98.05	19810820	9999	9999	0	0	0
GHCND:USC00415243	LIPAN TX US	284.1	32.51667	-98.05	19810821	9999	9999	0	0	0
GHCND:USC00415243	LIPAN TX US	284.1	32.51667	-98.05	19810822	9999	9999	0	0	0
GHCND:USC00415243	LIPAN TX US	284.1	32.51667	-98.05	19810823	9999	9999	0	0	0
GHCND:USC00415243	LIPAN TX US	284.1	32.51667	-98.05	19810824	9999	9999	0	0	0
GHCND:USC00415243	LIPAN TX US	284.1	32.51667	-98.05	19810825	9999	9999	0	0	0
GHCND:USC00415243	LIPAN TX US	284.1	32.51667	-98.05	19810826	9999	9999	0	0	0
GHCND:USC00415243	LIPAN TX US	284.1	32.51667	-98.05	19810827	9999	9999	0	0	0
GHCND:USC00415243	LIPAN TX US	284.1	32.51667	-98.05	19810828	9999	9999	130	0	0
GHCND:USC00415243	LIPAN TX US	284.1	32.51667	-98.05	19810829	9999	9999	0	0	0
GHCND:USC00415243	LIPAN TX US	284.1	32.51667	-98.05	19810830	9999	9999	0	0	0
GHCND:USC00415243	LIPAN TX US	284.1	32.51667	-98.05	19810831	9999	9999	0	0	0
GHCND:USC00415243	LIPAN TX US	284.1	32.51667	-98.05	19810901	9999	9999	0	0	0
GHCND:USC00415243	LIPAN TX US	284.1	32.51667	-98.05	19810902	9999	9999	15	0	0
GHCND:USC00415243	LIPAN TX US	284.1	32.51667	-98.05	19810903	9999	9999	119	0	0
GHCND:USC00415243	LIPAN TX US	284.1	32.51667	-98.05	19810904	9999	9999	0	0	0

STATION	STATION_NAME	ELEVATION	LATITUDE	LONGITUDE	DATE	DAPR	MDPR	PRCP	SNOW	SNWD
GHCND:USC00415243	LIPAN TX US	284.1	32.51667	-98.05	19810905	9999	9999	5	0	0
GHCND:USC00415243	LIPAN TX US	284.1	32.51667	-98.05	19810906	9999	9999	0	0	0
GHCND:USC00415243	LIPAN TX US	284.1	32.51667	-98.05	19810907	9999	9999	0	0	0
GHCND:USC00415243	LIPAN TX US	284.1	32.51667	-98.05	19810908	9999	9999	0	0	0
GHCND:USC00415243	LIPAN TX US	284.1	32.51667	-98.05	19810909	9999	9999	0	0	0
GHCND:USC00415243	LIPAN TX US	284.1	32.51667	-98.05	19810910	9999	9999	0	0	0
GHCND:USC00415243	LIPAN TX US	284.1	32.51667	-98.05	19810911	9999	9999	0	0	0
GHCND:USC00415243	LIPAN TX US	284.1	32.51667	-98.05	19810912	9999	9999	0	0	0
GHCND:USC00415243	LIPAN TX US	284.1	32.51667	-98.05	19810913	9999	9999	0	0	0
GHCND:USC00415243	LIPAN TX US	284.1	32.51667	-98.05	19810914	9999	9999	394	0	0
GHCND:USC00415243	LIPAN TX US	284.1	32.51667	-98.05	19810915	9999	9999	74	0	0
GHCND:USC00415243	LIPAN TX US	284.1	32.51667	-98.05	19810916	9999	9999	0	0	0
GHCND:USC00415243	LIPAN TX US	284.1	32.51667	-98.05	19810917	9999	9999	0	0	0
GHCND:USC00415243	LIPAN TX US	284.1	32.51667	-98.05	19810918	9999	9999	0	0	0
GHCND:USC00415243	LIPAN TX US	284.1	32.51667	-98.05	19810919	9999	9999	0	0	0
GHCND:USC00415243	LIPAN TX US	284.1	32.51667	-98.05	19810920	9999	9999	0	0	0
GHCND:USC00415243	LIPAN TX US	284.1	32.51667	-98.05	19810921	9999	9999	0	0	0
GHCND:USC00415243	LIPAN TX US	284.1	32.51667	-98.05	19810922	9999	9999	0	0	0
GHCND:USC00415243	LIPAN TX US	284.1	32.51667	-98.05	19810923	9999	9999	0	0	0
GHCND:USC00415243	LIPAN TX US	284.1	32.51667	-98.05	19810924	9999	9999	0	0	0
GHCND:USC00415243	LIPAN TX US	284.1	32.51667	-98.05	19810925	9999	9999	0	0	0
GHCND:USC00415243	LIPAN TX US	284.1	32.51667	-98.05	19810926	9999	9999	0	0	0
GHCND:USC00415243	LIPAN TX US	284.1	32.51667	-98.05	19810927	9999	9999	0	0	0
GHCND:USC00415243	LIPAN TX US	284.1	32.51667	-98.05	19810928	9999	9999	0	0	0
GHCND:USC00415243	LIPAN TX US	284.1	32.51667	-98.05	19810929	9999	9999	0	0	0
GHCND:USC00415243	LIPAN TX US	284.1	32.51667	-98.05	19810930	9999	9999	0	0	0
GHCND:USC00415243	LIPAN TX US	284.1	32.51667	-98.05	19811001	9999	9999	0	0	0
GHCND:USC00415243	LIPAN TX US	284.1	32.51667	-98.05	19811002	9999	9999	0	0	0
GHCND:USC00415243	LIPAN TX US	284.1	32.51667	-98.05	19811003	9999	9999	0	0	0
GHCND:USC00415243	LIPAN TX US	284.1	32.51667	-98.05	19811004	9999	9999	0	0	0
GHCND:USC00415243	LIPAN TX US	284.1	32.51667	-98.05	19811005	9999	9999	0	0	0
GHCND:USC00415243	LIPAN TX US	284.1	32.51667	-98.05	19811006	9999	9999	0	0	0
GHCND:USC00415243	LIPAN TX US	284.1	32.51667	-98.05	19811007	9999	9999	572	0	0
GHCND:USC00415243	LIPAN TX US	284.1	32.51667	-98.05	19811008	9999	9999	155	0	0
GHCND:USC00415243	LIPAN TX US	284.1	32.51667	-98.05	19811009	9999	9999	56	0	0
GHCND:USC00415243	LIPAN TX US	284.1	32.51667	-98.05	19811010	9999	9999	10	0	0
GHCND:USC00415243	LIPAN TX US	284.1	32.51667	-98.05	19811011	9999	9999	3	0	0
GHCND:USC00415243	LIPAN TX US	284.1	32.51667	-98.05	19811012	9999	9999	572	0	0
GHCND:USC00415243	LIPAN TX US	284.1	32.51667	-98.05	19811013	9999	9999	554	0	0
GHCND:USC00415243	LIPAN TX US	284.1	32.51667	-98.05	19811014	9999	9999	1029	0	0
GHCND:USC00415243	LIPAN TX US	284.1	32.51667	-98.05	19811015	9999	9999	0	0	0

STATION	STATION_NAME	ELEVATION	LATITUDE	LONGITUDE	DATE	DAPR	MDPR	PRCP	SNOW	SNWD
GHCND:USC00415243	LIPAN TX US	284.1	32.51667	-98.05	19811016	9999	9999	84	0	0
GHCND:USC00415243	LIPAN TX US	284.1	32.51667	-98.05	19811017	9999	9999	0	0	0
GHCND:USC00415243	LIPAN TX US	284.1	32.51667	-98.05	19811018	9999	9999	163	0	0
GHCND:USC00415243	LIPAN TX US	284.1	32.51667	-98.05	19811019	9999	9999	0	0	0
GHCND:USC00415243	LIPAN TX US	284.1	32.51667	-98.05	19811020	9999	9999	0	0	0
GHCND:USC00415243	LIPAN TX US	284.1	32.51667	-98.05	19811021	9999	9999	0	0	0
GHCND:USC00415243	LIPAN TX US	284.1	32.51667	-98.05	19811022	9999	9999	246	0	0
GHCND:USC00415243	LIPAN TX US	284.1	32.51667	-98.05	19811023	9999	9999	112	0	0
GHCND:USC00415243	LIPAN TX US	284.1	32.51667	-98.05	19811024	9999	9999	0	0	0
GHCND:USC00415243	LIPAN TX US	284.1	32.51667	-98.05	19811025	9999	9999	0	0	0
GHCND:USC00415243	LIPAN TX US	284.1	32.51667	-98.05	19811026	9999	9999	0	0	0
GHCND:USC00415243	LIPAN TX US	284.1	32.51667	-98.05	19811027	9999	9999	0	0	0
GHCND:USC00415243	LIPAN TX US	284.1	32.51667	-98.05	19811028	9999	9999	0	0	0
GHCND:USC00415243	LIPAN TX US	284.1	32.51667	-98.05	19811029	9999	9999	0	0	0
GHCND:USC00415243	LIPAN TX US	284.1	32.51667	-98.05	19811030	9999	9999	0	0	0
GHCND:USC00415243	LIPAN TX US	284.1	32.51667	-98.05	19811031	9999	9999	33	0	0
GHCND:USC00415243	LIPAN TX US	284.1	32.51667	-98.05	19811101	9999	9999	1046	0	0
GHCND:USC00415243	LIPAN TX US	284.1	32.51667	-98.05	19811102	9999	9999	0	0	0
GHCND:USC00415243	LIPAN TX US	284.1	32.51667	-98.05	19811103	9999	9999	0	0	0
GHCND:USC00415243	LIPAN TX US	284.1	32.51667	-98.05	19811104	9999	9999	0	0	0
GHCND:USC00415243	LIPAN TX US	284.1	32.51667	-98.05	19811105	9999	9999	0	0	0
GHCND:USC00415243	LIPAN TX US	284.1	32.51667	-98.05	19811106	9999	9999	0	0	0
GHCND:USC00415243	LIPAN TX US	284.1	32.51667	-98.05	19811107	9999	9999	0	0	0
GHCND:USC00415243	LIPAN TX US	284.1	32.51667	-98.05	19811108	9999	9999	130	0	0
GHCND:USC00415243	LIPAN TX US	284.1	32.51667	-98.05	19811109	9999	9999	8	0	0
GHCND:USC00415243	LIPAN TX US	284.1	32.51667	-98.05	19811110	9999	9999	0	0	0
GHCND:USC00415243	LIPAN TX US	284.1	32.51667	-98.05	19811111	9999	9999	0	0	0
GHCND:USC00415243	LIPAN TX US	284.1	32.51667	-98.05	19811112	9999	9999	0	0	0
GHCND:USC00415243	LIPAN TX US	284.1	32.51667	-98.05	19811113	9999	9999	0	0	0
GHCND:USC00415243	LIPAN TX US	284.1	32.51667	-98.05	19811114	9999	9999	0	0	0
GHCND:USC00415243	LIPAN TX US	284.1	32.51667	-98.05	19811115	9999	9999	0	0	0
GHCND:USC00415243	LIPAN TX US	284.1	32.51667	-98.05	19811116	9999	9999	0	0	0
GHCND:USC00415243	LIPAN TX US	284.1	32.51667	-98.05	19811117	9999	9999	0	0	0
GHCND:USC00415243	LIPAN TX US	284.1	32.51667	-98.05	19811118	9999	9999	0	0	0
GHCND:USC00415243	LIPAN TX US	284.1	32.51667	-98.05	19811119	9999	9999	0	0	0
GHCND:USC00415243	LIPAN TX US	284.1	32.51667	-98.05	19811120	9999	9999	0	0	0
GHCND:USC00415243	LIPAN TX US	284.1	32.51667	-98.05	19811121	9999	9999	0	0	0
GHCND:USC00415243	LIPAN TX US	284.1	32.51667	-98.05	19811122	9999	9999	0	0	0
GHCND:USC00415243	LIPAN TX US	284.1	32.51667	-98.05	19811123	9999	9999	0	0	0
GHCND:USC00415243	LIPAN TX US	284.1	32.51667	-98.05	19811124	9999	9999	0	0	0
GHCND:USC00415243	LIPAN TX US	284.1	32.51667	-98.05	19811125	9999	9999	0	0	0



STATION	STATION_NAME	ELEVATION	LATITUDE	LONGITUDE	DATE	DAPR	MDPR	PRCP	SNOW	SNWD
GHCND:USC00415243	LIPAN TX US	284.1	32.51667	-98.05	19811126	9999	9999	0	0	0
GHCND:USC00415243	LIPAN TX US	284.1	32.51667	-98.05	19811127	9999	9999	0	0	0
GHCND:USC00415243	LIPAN TX US	284.1	32.51667	-98.05	19811128	9999	9999	0	0	0
GHCND:USC00415243	LIPAN TX US	284.1	32.51667	-98.05	19811129	9999	9999	10	0	0
GHCND:USC00415243	LIPAN TX US	284.1	32.51667	-98.05	19811130	9999	9999	132	0	0
GHCND:USC00415243	LIPAN TX US	284.1	32.51667	-98.05	19811201	9999	9999	0	0	0
GHCND:USC00415243	LIPAN TX US	284.1	32.51667	-98.05	19811202	9999	9999	0	0	0
GHCND:USC00415243	LIPAN TX US	284.1	32.51667	-98.05	19811203	9999	9999	0	0	0
GHCND:USC00415243	LIPAN TX US	284.1	32.51667	-98.05	19811204	9999	9999	0	0	0
GHCND:USC00415243	LIPAN TX US	284.1	32.51667	-98.05	19811205	9999	9999	0	0	0
GHCND:USC00415243	LIPAN TX US	284.1	32.51667	-98.05	19811206	9999	9999	0	0	0
GHCND:USC00415243	LIPAN TX US	284.1	32.51667	-98.05	19811207	9999	9999	0	0	0
GHCND:USC00415243	LIPAN TX US	284.1	32.51667	-98.05	19811208	9999	9999	0	0	0
GHCND:USC00415243	LIPAN TX US	284.1	32.51667	-98.05	19811209	9999	9999	0	0	0
GHCND:USC00415243	LIPAN TX US	284.1	32.51667	-98.05	19811210	9999	9999	0	0	0
GHCND:USC00415243	LIPAN TX US	284.1	32.51667	-98.05	19811211	9999	9999	0	0	0
GHCND:USC00415243	LIPAN TX US	284.1	32.51667	-98.05	19811212	9999	9999	0	0	0
GHCND:USC00415243	LIPAN TX US	284.1	32.51667	-98.05	19811213	9999	9999	0	0	0
GHCND:USC00415243	LIPAN TX US	284.1	32.51667	-98.05	19811214	9999	9999	46	0	0
GHCND:USC00415243	LIPAN TX US	284.1	32.51667	-98.05	19811215	9999	9999	8	0	0
GHCND:USC00415243	LIPAN TX US	284.1	32.51667	-98.05	19811216	9999	9999	0	0	0
GHCND:USC00415243	LIPAN TX US	284.1	32.51667	-98.05	19811217	9999	9999	0	0	0
GHCND:USC00415243	LIPAN TX US	284.1	32.51667	-98.05	19811218	9999	9999	0	0	0
GHCND:USC00415243	LIPAN TX US	284.1	32.51667	-98.05	19811219	9999	9999	0	0	0
GHCND:USC00415243	LIPAN TX US	284.1	32.51667	-98.05	19811220	9999	9999	0	0	0
GHCND:USC00415243	LIPAN TX US	284.1	32.51667	-98.05	19811221	9999	9999	3	0	0
GHCND:USC00415243	LIPAN TX US	284.1	32.51667	-98.05	19811222	9999	9999	0	0	0
GHCND:USC00415243	LIPAN TX US	284.1	32.51667	-98.05	19811223	9999	9999	0	0	0
GHCND:USC00415243	LIPAN TX US	284.1	32.51667	-98.05	19811224	9999	9999	0	0	0
GHCND:USC00415243	LIPAN TX US	284.1	32.51667	-98.05	19811225	9999	9999	0	0	0
GHCND:USC00415243	LIPAN TX US	284.1	32.51667	-98.05	19811226	9999	9999	0	0	0
GHCND:USC00415243	LIPAN TX US	284.1	32.51667	-98.05	19811227	9999	9999	0	0	0
GHCND:USC00415243	LIPAN TX US	284.1	32.51667	-98.05	19811228	9999	9999	0	0	0
GHCND:USC00415243	LIPAN TX US	284.1	32.51667	-98.05	19811229	9999	9999	0	0	0
GHCND:USC00415243	LIPAN TX US	284.1	32.51667	-98.05	19811230	9999	9999	0	0	0
GHCND:USC00415243	LIPAN TX US	284.1	32.51667	-98.05	19811231	9999	9999	0	0	0
GHCND:USC00415243	LIPAN TX US	284.1	32.51667	-98.05	19820101	9999	9999	0	0	0
GHCND:USC00415243	LIPAN TX US	284.1	32.51667	-98.05	19820102	9999	9999	0	0	0
GHCND:USC00415243	LIPAN TX US	284.1	32.51667	-98.05	19820103	9999	9999	0	0	0
GHCND:USC00415243	LIPAN TX US	284.1	32.51667	-98.05	19820104	9999	9999	0	0	0
GHCND:USC00415243	LIPAN TX US	284.1	32.51667	-98.05	19820105	9999	9999	0	0	0

STATION	STATION_NAME	ELEVATION	LATITUDE	LONGITUDE	DATE	DAPR	MDPR	PRCP	SNOW	SNWD
GHCND:USC00415243	LIPAN TX US	284.1	32.51667	-98.05	19820106	9999	9999	0	0	0
GHCND:USC00415243	LIPAN TX US	284.1	32.51667	-98.05	19820107	9999	9999	0	0	0
GHCND:USC00415243	LIPAN TX US	284.1	32.51667	-98.05	19820108	9999	9999	0	0	0
GHCND:USC00415243	LIPAN TX US	284.1	32.51667	-98.05	19820109	9999	9999	0	0	0
GHCND:USC00415243	LIPAN TX US	284.1	32.51667	-98.05	19820110	9999	9999	0	0	0
GHCND:USC00415243	LIPAN TX US	284.1	32.51667	-98.05	19820111	9999	9999	0	0	0
GHCND:USC00415243	LIPAN TX US	284.1	32.51667	-98.05	19820112	9999	9999	23	0	0
GHCND:USC00415243	LIPAN TX US	284.1	32.51667	-98.05	19820113	9999	9999	3	0	0
GHCND:USC00415243	LIPAN TX US	284.1	32.51667	-98.05	19820114	9999	9999	18	76	76
GHCND:USC00415243	LIPAN TX US	284.1	32.51667	-98.05	19820115	9999	9999	0	0	0
GHCND:USC00415243	LIPAN TX US	284.1	32.51667	-98.05	19820116	9999	9999	0	0	0
GHCND:USC00415243	LIPAN TX US	284.1	32.51667	-98.05	19820117	9999	9999	0	0	0
GHCND:USC00415243	LIPAN TX US	284.1	32.51667	-98.05	19820118	9999	9999	0	0	0
GHCND:USC00415243	LIPAN TX US	284.1	32.51667	-98.05	19820119	9999	9999	0	0	0
GHCND:USC00415243	LIPAN TX US	284.1	32.51667	-98.05	19820120	9999	9999	0	0	0
GHCND:USC00415243	LIPAN TX US	284.1	32.51667	-98.05	19820121	9999	9999	0	0	0
GHCND:USC00415243	LIPAN TX US	284.1	32.51667	-98.05	19820122	9999	9999	193	0	0
GHCND:USC00415243	LIPAN TX US	284.1	32.51667	-98.05	19820123	9999	9999	0	0	0
GHCND:USC00415243	LIPAN TX US	284.1	32.51667	-98.05	19820124	9999	9999	0	0	0
GHCND:USC00415243	LIPAN TX US	284.1	32.51667	-98.05	19820125	9999	9999	0	0	0
GHCND:USC00415243	LIPAN TX US	284.1	32.51667	-98.05	19820126	9999	9999	0	0	0
GHCND:USC00415243	LIPAN TX US	284.1	32.51667	-98.05	19820127	9999	9999	0	0	0
GHCND:USC00415243	LIPAN TX US	284.1	32.51667	-98.05	19820128	9999	9999	0	0	0
GHCND:USC00415243	LIPAN TX US	284.1	32.51667	-98.05	19820129	9999	9999	0	0	0
GHCND:USC00415243	LIPAN TX US	284.1	32.51667	-98.05	19820130	9999	9999	218	0	0
GHCND:USC00415243	LIPAN TX US	284.1	32.51667	-98.05	19820131	9999	9999	287	25	25
GHCND:USC00415243	LIPAN TX US	284.1	32.51667	-98.05	19820201	9999	9999	0	0	0
GHCND:USC00415243	LIPAN TX US	284.1	32.51667	-98.05	19820202	9999	9999	140	0	0
GHCND:USC00415243	LIPAN TX US	284.1	32.51667	-98.05	19820203	9999	9999	5	0	0
GHCND:USC00415243	LIPAN TX US	284.1	32.51667	-98.05	19820204	9999	9999	0	0	0
GHCND:USC00415243	LIPAN TX US	284.1	32.51667	-98.05	19820205	9999	9999	0	0	0
GHCND:USC00415243	LIPAN TX US	284.1	32.51667	-98.05	19820206	9999	9999	3	0	0
GHCND:USC00415243	LIPAN TX US	284.1	32.51667	-98.05	19820207	9999	9999	5	0	0
GHCND:USC00415243	LIPAN TX US	284.1	32.51667	-98.05	19820208	9999	9999	0	0	0
GHCND:USC00415243	LIPAN TX US	284.1	32.51667	-98.05	19820209	9999	9999	0	0	0
GHCND:USC00415243	LIPAN TX US	284.1	32.51667	-98.05	19820210	9999	9999	0	0	0
GHCND:USC00415243	LIPAN TX US	284.1	32.51667	-98.05	19820211	9999	9999	0	0	0
GHCND:USC00415243	LIPAN TX US	284.1	32.51667	-98.05	19820212	9999	9999	8	0	0
GHCND:USC00415243	LIPAN TX US	284.1	32.51667	-98.05	19820213	9999	9999	0	0	0
GHCND:USC00415243	LIPAN TX US	284.1	32.51667	-98.05	19820214	9999	9999	0	0	0
GHCND:USC00415243	LIPAN TX US	284.1	32.51667	-98.05	19820215	9999	9999	0	0	0

STATION	STATION_NAME	ELEVATION	LATITUDE	LONGITUDE	DATE	DAPR	MDPR	PRCP	SNOW	SNWD
GHCND:USC00415243	LIPAN TX US	284.1	32.51667	-98.05	19820216	9999	9999	0	0	0
GHCND:USC00415243	LIPAN TX US	284.1	32.51667	-98.05	19820217	9999	9999	0	0	0
GHCND:USC00415243	LIPAN TX US	284.1	32.51667	-98.05	19820218	9999	9999	0	0	0
GHCND:USC00415243	LIPAN TX US	284.1	32.51667	-98.05	19820219	9999	9999	0	0	0
GHCND:USC00415243	LIPAN TX US	284.1	32.51667	-98.05	19820220	9999	9999	0	0	0
GHCND:USC00415243	LIPAN TX US	284.1	32.51667	-98.05	19820221	9999	9999	0	0	0
GHCND:USC00415243	LIPAN TX US	284.1	32.51667	-98.05	19820222	9999	9999	0	0	0
GHCND:USC00415243	LIPAN TX US	284.1	32.51667	-98.05	19820223	9999	9999	0	0	0
GHCND:USC00415243	LIPAN TX US	284.1	32.51667	-98.05	19820224	9999	9999	0	0	0
GHCND:USC00415243	LIPAN TX US	284.1	32.51667	-98.05	19820225	9999	9999	132	0	0
GHCND:USC00415243	LIPAN TX US	284.1	32.51667	-98.05	19820226	9999	9999	203	25	25
GHCND:USC00415243	LIPAN TX US	284.1	32.51667	-98.05	19820227	9999	9999	3	0	0
GHCND:USC00415243	LIPAN TX US	284.1	32.51667	-98.05	19820228	9999	9999	0	0	0
GHCND:USC00415243	LIPAN TX US	284.1	32.51667	-98.05	19820301	9999	9999	0	0	0
GHCND:USC00415243	LIPAN TX US	284.1	32.51667	-98.05	19820302	9999	9999	0	0	0
GHCND:USC00415243	LIPAN TX US	284.1	32.51667	-98.05	19820303	9999	9999	0	0	0
GHCND:USC00415243	LIPAN TX US	284.1	32.51667	-98.05	19820304	9999	9999	0	0	0
GHCND:USC00415243	LIPAN TX US	284.1	32.51667	-98.05	19820305	9999	9999	0	0	0
GHCND:USC00415243	LIPAN TX US	284.1	32.51667	-98.05	19820306	9999	9999	89	0	0
GHCND:USC00415243	LIPAN TX US	284.1	32.51667	-98.05	19820307	9999	9999	0	0	0
GHCND:USC00415243	LIPAN TX US	284.1	32.51667	-98.05	19820308	9999	9999	0	0	0
GHCND:USC00415243	LIPAN TX US	284.1	32.51667	-98.05	19820309	9999	9999	0	0	0
GHCND:USC00415243	LIPAN TX US	284.1	32.51667	-98.05	19820310	9999	9999	0	0	0
GHCND:USC00415243	LIPAN TX US	284.1	32.51667	-98.05	19820311	9999	9999	0	0	0
GHCND:USC00415243	LIPAN TX US	284.1	32.51667	-98.05	19820312	9999	9999	0	0	0
GHCND:USC00415243	LIPAN TX US	284.1	32.51667	-98.05	19820313	9999	9999	0	0	0
GHCND:USC00415243	LIPAN TX US	284.1	32.51667	-98.05	19820314	9999	9999	157	0	0
GHCND:USC00415243	LIPAN TX US	284.1	32.51667	-98.05	19820315	9999	9999	0	0	0
GHCND:USC00415243	LIPAN TX US	284.1	32.51667	-98.05	19820316	9999	9999	0	0	0
GHCND:USC00415243	LIPAN TX US	284.1	32.51667	-98.05	19820317	9999	9999	0	0	0
GHCND:USC00415243	LIPAN TX US	284.1	32.51667	-98.05	19820318	9999	9999	0	0	0
GHCND:USC00415243	LIPAN TX US	284.1	32.51667	-98.05	19820319	9999	9999	0	0	0
GHCND:USC00415243	LIPAN TX US	284.1	32.51667	-98.05	19820320	9999	9999	0	0	0
GHCND:USC00415243	LIPAN TX US	284.1	32.51667	-98.05	19820321	9999	9999	0	0	0
GHCND:USC00415243	LIPAN TX US	284.1	32.51667	-98.05	19820322	9999	9999	119	0	0
GHCND:USC00415243	LIPAN TX US	284.1	32.51667	-98.05	19820323	9999	9999	0	0	0
GHCND:USC00415243	LIPAN TX US	284.1	32.51667	-98.05	19820324	9999	9999	0	0	0
GHCND:USC00415243	LIPAN TX US	284.1	32.51667	-98.05	19820325	9999	9999	0	0	0
GHCND:USC00415243	LIPAN TX US	284.1	32.51667	-98.05	19820326	9999	9999	0	0	0
GHCND:USC00415243	LIPAN TX US	284.1	32.51667	-98.05	19820327	9999	9999	279	0	0
GHCND:USC00415243	LIPAN TX US	284.1	32.51667	-98.05	19820328	9999	9999	41	0	0

STATION	STATION_NAME	ELEVATION	LATITUDE	LONGITUDE	DATE	DAPR	MDPR	PRCP	SNOW	SNWD
GHCND:USC00415243	LIPAN TX US	284.1	32.51667	-98.05	19820329	9999	9999	0	0	0
GHCND:USC00415243	LIPAN TX US	284.1	32.51667	-98.05	19820330	9999	9999	8	0	0
GHCND:USC00415243	LIPAN TX US	284.1	32.51667	-98.05	19820331	9999	9999	0	0	0
GHCND:USC00415243	LIPAN TX US	284.1	32.51667	-98.05	19820401	9999	9999	0	0	0
GHCND:USC00415243	LIPAN TX US	284.1	32.51667	-98.05	19820402	9999	9999	10	0	0
GHCND:USC00415243	LIPAN TX US	284.1	32.51667	-98.05	19820403	9999	9999	0	0	0
GHCND:USC00415243	LIPAN TX US	284.1	32.51667	-98.05	19820404	9999	9999	0	0	0
GHCND:USC00415243	LIPAN TX US	284.1	32.51667	-98.05	19820405	9999	9999	0	0	0
GHCND:USC00415243	LIPAN TX US	284.1	32.51667	-98.05	19820406	9999	9999	0	0	0
GHCND:USC00415243	LIPAN TX US	284.1	32.51667	-98.05	19820407	9999	9999	0	0	0
GHCND:USC00415243	LIPAN TX US	284.1	32.51667	-98.05	19820408	9999	9999	0	0	0
GHCND:USC00415243	LIPAN TX US	284.1	32.51667	-98.05	19820409	9999	9999	0	0	0
GHCND:USC00415243	LIPAN TX US	284.1	32.51667	-98.05	19820410	9999	9999	79	0	0
GHCND:USC00415243	LIPAN TX US	284.1	32.51667	-98.05	19820411	9999	9999	23	0	0
GHCND:USC00415243	LIPAN TX US	284.1	32.51667	-98.05	19820412	9999	9999	0	0	0
GHCND:USC00415243	LIPAN TX US	284.1	32.51667	-98.05	19820413	9999	9999	0	0	0
GHCND:USC00415243	LIPAN TX US	284.1	32.51667	-98.05	19820414	9999	9999	0	0	0
GHCND:USC00415243	LIPAN TX US	284.1	32.51667	-98.05	19820415	9999	9999	13	0	0
GHCND:USC00415243	LIPAN TX US	284.1	32.51667	-98.05	19820416	9999	9999	0	0	0
GHCND:USC00415243	LIPAN TX US	284.1	32.51667	-98.05	19820417	9999	9999	0	0	0
GHCND:USC00415243	LIPAN TX US	284.1	32.51667	-98.05	19820418	9999	9999	0	0	0
GHCND:USC00415243	LIPAN TX US	284.1	32.51667	-98.05	19820419	9999	9999	0	0	0
GHCND:USC00415243	LIPAN TX US	284.1	32.51667	-98.05	19820420	9999	9999	0	0	0
GHCND:USC00415243	LIPAN TX US	284.1	32.51667	-98.05	19820421	9999	9999	0	0	0
GHCND:USC00415243	LIPAN TX US	284.1	32.51667	-98.05	19820422	9999	9999	124	0	0
GHCND:USC00415243	LIPAN TX US	284.1	32.51667	-98.05	19820423	9999	9999	13	0	0
GHCND:USC00415243	LIPAN TX US	284.1	32.51667	-98.05	19820424	9999	9999	13	0	0
GHCND:USC00415243	LIPAN TX US	284.1	32.51667	-98.05	19820425	9999	9999	81	0	0
GHCND:USC00415243	LIPAN TX US	284.1	32.51667	-98.05	19820426	9999	9999	0	0	0
GHCND:USC00415243	LIPAN TX US	284.1	32.51667	-98.05	19820427	9999	9999	0	0	0
GHCND:USC00415243	LIPAN TX US	284.1	32.51667	-98.05	19820428	9999	9999	0	0	0
GHCND:USC00415243	LIPAN TX US	284.1	32.51667	-98.05	19820429	9999	9999	142	0	0
GHCND:USC00415243	LIPAN TX US	284.1	32.51667	-98.05	19820430	9999	9999	0	0	0
GHCND:USC00415243	LIPAN TX US	284.1	32.51667	-98.05	19820501	9999	9999	61	0	0
GHCND:USC00415243	LIPAN TX US	284.1	32.51667	-98.05	19820502	9999	9999	0	0	0
GHCND:USC00415243	LIPAN TX US	284.1	32.51667	-98.05	19820503	9999	9999	0	0	0
GHCND:USC00415243	LIPAN TX US	284.1	32.51667	-98.05	19820504	9999	9999	0	0	0
GHCND:USC00415243	LIPAN TX US	284.1	32.51667	-98.05	19820505	9999	9999	0	0	0
GHCND:USC00415243	LIPAN TX US	284.1	32.51667	-98.05	19820506	9999	9999	429	0	0
GHCND:USC00415243	LIPAN TX US	284.1	32.51667	-98.05	19820507	9999	9999	0	0	0
GHCND:USC00415243	LIPAN TX US	284.1	32.51667	-98.05	19820508	9999	9999	0	0	0

STATION	STATION_NAME	ELEVATION	LATITUDE	LONGITUDE	DATE	DAPR	MDPR	PRCP	SNOW	SNWD
GHCND:USC00415243	LIPAN TX US	284.1	32.51667	-98.05	19820509	9999	9999	0	0	0
GHCND:USC00415243	LIPAN TX US	284.1	32.51667	-98.05	19820510	9999	9999	0	0	0
GHCND:USC00415243	LIPAN TX US	284.1	32.51667	-98.05	19820511	9999	9999	0	0	0
GHCND:USC00415243	LIPAN TX US	284.1	32.51667	-98.05	19820512	9999	9999	5	0	0
GHCND:USC00415243	LIPAN TX US	284.1	32.51667	-98.05	19820513	9999	9999	396	0	0
GHCND:USC00415243	LIPAN TX US	284.1	32.51667	-98.05	19820514	9999	9999	0	0	0
GHCND:USC00415243	LIPAN TX US	284.1	32.51667	-98.05	19820515	9999	9999	0	0	0
GHCND:USC00415243	LIPAN TX US	284.1	32.51667	-98.05	19820516	9999	9999	0	0	0
GHCND:USC00415243	LIPAN TX US	284.1	32.51667	-98.05	19820517	9999	9999	305	0	0
GHCND:USC00415243	LIPAN TX US	284.1	32.51667	-98.05	19820518	9999	9999	51	0	0
GHCND:USC00415243	LIPAN TX US	284.1	32.51667	-98.05	19820519	9999	9999	135	0	0
GHCND:USC00415243	LIPAN TX US	284.1	32.51667	-98.05	19820520	9999	9999	0	0	0
GHCND:USC00415243	LIPAN TX US	284.1	32.51667	-98.05	19820521	9999	9999	114	0	0
GHCND:USC00415243	LIPAN TX US	284.1	32.51667	-98.05	19820522	9999	9999	699	0	0
GHCND:USC00415243	LIPAN TX US	284.1	32.51667	-98.05	19820523	9999	9999	0	0	0
GHCND:USC00415243	LIPAN TX US	284.1	32.51667	-98.05	19820524	9999	9999	193	0	0
GHCND:USC00415243	LIPAN TX US	284.1	32.51667	-98.05	19820525	9999	9999	13	0	0
GHCND:USC00415243	LIPAN TX US	284.1	32.51667	-98.05	19820526	9999	9999	196	0	0
GHCND:USC00415243	LIPAN TX US	284.1	32.51667	-98.05	19820527	9999	9999	0	0	0
GHCND:USC00415243	LIPAN TX US	284.1	32.51667	-98.05	19820528	9999	9999	81	0	0
GHCND:USC00415243	LIPAN TX US	284.1	32.51667	-98.05	19820529	9999	9999	0	0	0
GHCND:USC00415243	LIPAN TX US	284.1	32.51667	-98.05	19820530	9999	9999	0	0	0
GHCND:USC00415243	LIPAN TX US	284.1	32.51667	-98.05	19820531	9999	9999	0	0	0
GHCND:USC00415243	LIPAN TX US	284.1	32.51667	-98.05	19820601	9999	9999	0	0	0
GHCND:USC00415243	LIPAN TX US	284.1	32.51667	-98.05	19820602	9999	9999	8	0	0
GHCND:USC00415243	LIPAN TX US	284.1	32.51667	-98.05	19820603	9999	9999	0	0	0
GHCND:USC00415243	LIPAN TX US	284.1	32.51667	-98.05	19820604	9999	9999	3	0	0
GHCND:USC00415243	LIPAN TX US	284.1	32.51667	-98.05	19820605	9999	9999	3	0	0
GHCND:USC00415243	LIPAN TX US	284.1	32.51667	-98.05	19820606	9999	9999	0	0	0
GHCND:USC00415243	LIPAN TX US	284.1	32.51667	-98.05	19820607	9999	9999	0	0	0
GHCND:USC00415243	LIPAN TX US	284.1	32.51667	-98.05	19820608	9999	9999	0	0	0
GHCND:USC00415243	LIPAN TX US	284.1	32.51667	-98.05	19820609	9999	9999	0	0	0
GHCND:USC00415243	LIPAN TX US	284.1	32.51667	-98.05	19820610	9999	9999	0	0	0
GHCND:USC00415243	LIPAN TX US	284.1	32.51667	-98.05	19820611	9999	9999	0	0	0
GHCND:USC00415243	LIPAN TX US	284.1	32.51667	-98.05	19820612	9999	9999	445	0	0
GHCND:USC00415243	LIPAN TX US	284.1	32.51667	-98.05	19820613	9999	9999	0	0	0
GHCND:USC00415243	LIPAN TX US	284.1	32.51667	-98.05	19820614	9999	9999	0	0	0
GHCND:USC00415243	LIPAN TX US	284.1	32.51667	-98.05	19820615	9999	9999	0	0	0
GHCND:USC00415243	LIPAN TX US	284.1	32.51667	-98.05	19820616	9999	9999	33	0	0
GHCND:USC00415243	LIPAN TX US	284.1	32.51667	-98.05	19820617	9999	9999	0	0	0
GHCND:USC00415243	LIPAN TX US	284.1	32.51667	-98.05	19820618	9999	9999	157	0	0

STATION	STATION_NAME	ELEVATION	LATITUDE	LONGITUDE	DATE	DAPR	MDPR	PRCP	SNOW	SNWD
GHCND:USC00415243	LIPAN TX US	284.1	32.51667	-98.05	19820619	9999	9999	64	0	0
GHCND:USC00415243	LIPAN TX US	284.1	32.51667	-98.05	19820620	9999	9999	61	0	0
GHCND:USC00415243	LIPAN TX US	284.1	32.51667	-98.05	19820621	9999	9999	89	0	0
GHCND:USC00415243	LIPAN TX US	284.1	32.51667	-98.05	19820622	9999	9999	0	0	0
GHCND:USC00415243	LIPAN TX US	284.1	32.51667	-98.05	19820623	9999	9999	0	0	0
GHCND:USC00415243	LIPAN TX US	284.1	32.51667	-98.05	19820624	9999	9999	198	0	0
GHCND:USC00415243	LIPAN TX US	284.1	32.51667	-98.05	19820625	9999	9999	191	0	0
GHCND:USC00415243	LIPAN TX US	284.1	32.51667	-98.05	19820626	9999	9999	3	0	0
GHCND:USC00415243	LIPAN TX US	284.1	32.51667	-98.05	19820627	9999	9999	107	0	0
GHCND:USC00415243	LIPAN TX US	284.1	32.51667	-98.05	19820628	9999	9999	3	0	0
GHCND:USC00415243	LIPAN TX US	284.1	32.51667	-98.05	19820629	9999	9999	0	0	0
GHCND:USC00415243	LIPAN TX US	284.1	32.51667	-98.05	19820630	9999	9999	0	0	0
GHCND:USC00415243	LIPAN TX US	284.1	32.51667	-98.05	19820701	9999	9999	76	0	0
GHCND:USC00415243	LIPAN TX US	284.1	32.51667	-98.05	19820702	9999	9999	0	0	0
GHCND:USC00415243	LIPAN TX US	284.1	32.51667	-98.05	19820703	9999	9999	0	0	0
GHCND:USC00415243	LIPAN TX US	284.1	32.51667	-98.05	19820704	9999	9999	0	0	0
GHCND:USC00415243	LIPAN TX US	284.1	32.51667	-98.05	19820706	9999	9999	0	0	9999
GHCND:USC00415243	LIPAN TX US	284.1	32.51667	-98.05	19820707	9999	9999	0	0	9999
GHCND:USC00415243	LIPAN TX US	284.1	32.51667	-98.05	19820708	9999	9999	333	0	9999
GHCND:USC00415243	LIPAN TX US	284.1	32.51667	-98.05	19820709	9999	9999	0	0	9999
GHCND:USC00415243	LIPAN TX US	284.1	32.51667	-98.05	19820710	9999	9999	0	0	9999
GHCND:USC00415243	LIPAN TX US	284.1	32.51667	-98.05	19820711	9999	9999	0	0	9999
GHCND:USC00415243	LIPAN TX US	284.1	32.51667	-98.05	19820712	9999	9999	0	0	9999
GHCND:USC00415243	LIPAN TX US	284.1	32.51667	-98.05	19820713	9999	9999	112	0	9999
GHCND:USC00415243	LIPAN TX US	284.1	32.51667	-98.05	19820714	9999	9999	8	0	9999
GHCND:USC00415243	LIPAN TX US	284.1	32.51667	-98.05	19820715	9999	9999	0	0	9999
GHCND:USC00415243	LIPAN TX US	284.1	32.51667	-98.05	19820716	9999	9999	0	0	9999
GHCND:USC00415243	LIPAN TX US	284.1	32.51667	-98.05	19820717	9999	9999	0	0	9999
GHCND:USC00415243	LIPAN TX US	284.1	32.51667	-98.05	19820718	9999	9999	0	0	9999
GHCND:USC00415243	LIPAN TX US	284.1	32.51667	-98.05	19820719	9999	9999	0	0	9999
GHCND:USC00415243	LIPAN TX US	284.1	32.51667	-98.05	19820720	9999	9999	0	0	9999
GHCND:USC00415243	LIPAN TX US	284.1	32.51667	-98.05	19820721	9999	9999	0	0	9999
GHCND:USC00415243	LIPAN TX US	284.1	32.51667	-98.05	19820722	9999	9999	0	0	9999
GHCND:USC00415243	LIPAN TX US	284.1	32.51667	-98.05	19820723	9999	9999	0	0	9999
GHCND:USC00415243	LIPAN TX US	284.1	32.51667	-98.05	19820724	9999	9999	0	0	9999
GHCND:USC00415243	LIPAN TX US	284.1	32.51667	-98.05	19820725	9999	9999	0	0	9999
GHCND:USC00415243	LIPAN TX US	284.1	32.51667	-98.05	19820726	9999	9999	0	0	9999
GHCND:USC00415243	LIPAN TX US	284.1	32.51667	-98.05	19820727	9999	9999	46	0	9999
GHCND:USC00415243	LIPAN TX US	284.1	32.51667	-98.05	19820728	9999	9999	366	0	9999
GHCND:USC00415243	LIPAN TX US	284.1	32.51667	-98.05	19820729	9999	9999	0	0	9999
GHCND:USC00415243	LIPAN TX US	284.1	32.51667	-98.05	19820730	9999	9999	0	0	9999

STATION	STATION_NAME	ELEVATION	LATITUDE	LONGITUDE	DATE	DAPR	MDPR	PRCP	SNOW	SNWD
GHCND:USC00415243	LIPAN TX US	284.1	32.51667	-98.05	19820731	9999	9999	5	0	9999
GHCND:USC00415243	LIPAN TX US	284.1	32.51667	-98.05	19820801	9999	9999	81	0	0
GHCND:USC00415243	LIPAN TX US	284.1	32.51667	-98.05	19820802	9999	9999	5	0	0
GHCND:USC00415243	LIPAN TX US	284.1	32.51667	-98.05	19820803	9999	9999	0	0	0
GHCND:USC00415243	LIPAN TX US	284.1	32.51667	-98.05	19820804	9999	9999	0	0	0
GHCND:USC00415243	LIPAN TX US	284.1	32.51667	-98.05	19820805	9999	9999	0	0	0
GHCND:USC00415243	LIPAN TX US	284.1	32.51667	-98.05	19820806	9999	9999	0	0	0
GHCND:USC00415243	LIPAN TX US	284.1	32.51667	-98.05	19820807	9999	9999	0	0	0
GHCND:USC00415243	LIPAN TX US	284.1	32.51667	-98.05	19820808	9999	9999	30	0	0
GHCND:USC00415243	LIPAN TX US	284.1	32.51667	-98.05	19820809	9999	9999	0	0	0
GHCND:USC00415243	LIPAN TX US	284.1	32.51667	-98.05	19820810	9999	9999	18	0	0
GHCND:USC00415243	LIPAN TX US	284.1	32.51667	-98.05	19820811	9999	9999	0	0	0
GHCND:USC00415243	LIPAN TX US	284.1	32.51667	-98.05	19820812	9999	9999	0	0	0
GHCND:USC00415243	LIPAN TX US	284.1	32.51667	-98.05	19820813	9999	9999	0	0	0
GHCND:USC00415243	LIPAN TX US	284.1	32.51667	-98.05	19820814	9999	9999	0	0	0
GHCND:USC00415243	LIPAN TX US	284.1	32.51667	-98.05	19820815	9999	9999	0	0	0
GHCND:USC00415243	LIPAN TX US	284.1	32.51667	-98.05	19820816	9999	9999	0	0	0
GHCND:USC00415243	LIPAN TX US	284.1	32.51667	-98.05	19820817	9999	9999	0	0	0
GHCND:USC00415243	LIPAN TX US	284.1	32.51667	-98.05	19820818	9999	9999	0	0	0
GHCND:USC00415243	LIPAN TX US	284.1	32.51667	-98.05	19820819	9999	9999	0	0	0
GHCND:USC00415243	LIPAN TX US	284.1	32.51667	-98.05	19820820	9999	9999	0	0	0
GHCND:USC00415243	LIPAN TX US	284.1	32.51667	-98.05	19820821	9999	9999	0	0	0
GHCND:USC00415243	LIPAN TX US	284.1	32.51667	-98.05	19820822	9999	9999	0	0	0
GHCND:USC00415243	LIPAN TX US	284.1	32.51667	-98.05	19820823	9999	9999	0	0	0
GHCND:USC00415243	LIPAN TX US	284.1	32.51667	-98.05	19820824	9999	9999	0	0	0
GHCND:USC00415243	LIPAN TX US	284.1	32.51667	-98.05	19820825	9999	9999	0	0	0
GHCND:USC00415243	LIPAN TX US	284.1	32.51667	-98.05	19820826	9999	9999	0	0	0
GHCND:USC00415243	LIPAN TX US	284.1	32.51667	-98.05	19820828	9999	9999	0	0	9999
GHCND:USC00415243	LIPAN TX US	284.1	32.51667	-98.05	19820829	9999	9999	0	0	9999
GHCND:USC00415243	LIPAN TX US	284.1	32.51667	-98.05	19820830	9999	9999	0	0	9999
GHCND:USC00415243	LIPAN TX US	284.1	32.51667	-98.05	19820831	9999	9999	0	0	9999
GHCND:USC00415243	LIPAN TX US	284.1	32.51667	-98.05	19820901	9999	9999	0	0	0
GHCND:USC00415243	LIPAN TX US	284.1	32.51667	-98.05	19820902	9999	9999	0	0	0
GHCND:USC00415243	LIPAN TX US	284.1	32.51667	-98.05	19820903	9999	9999	0	0	0
GHCND:USC00415243	LIPAN TX US	284.1	32.51667	-98.05	19820904	9999	9999	0	0	0
GHCND:USC00415243	LIPAN TX US	284.1	32.51667	-98.05	19820905	9999	9999	0	0	0
GHCND:USC00415243	LIPAN TX US	284.1	32.51667	-98.05	19820906	9999	9999	0	0	0
GHCND:USC00415243	LIPAN TX US	284.1	32.51667	-98.05	19820907	9999	9999	0	0	0
GHCND:USC00415243	LIPAN TX US	284.1	32.51667	-98.05	19820908	9999	9999	0	0	0
GHCND:USC00415243	LIPAN TX US	284.1	32.51667	-98.05	19820909	9999	9999	0	0	0
GHCND:USC00415243	LIPAN TX US	284.1	32.51667	-98.05	19820910	9999	9999	0	0	0

STATION	STATION_NAME	ELEVATION	LATITUDE	LONGITUDE	DATE	DAPR	MDPR	PRCP	SNOW	SNWD
GHCND:USC00415243	LIPAN TX US	284.1	32.51667	-98.05	19820911	9999	9999	0	0	0
GHCND:USC00415243	LIPAN TX US	284.1	32.51667	-98.05	19820912	9999	9999	0	0	0
GHCND:USC00415243	LIPAN TX US	284.1	32.51667	-98.05	19820913	9999	9999	0	0	0
GHCND:USC00415243	LIPAN TX US	284.1	32.51667	-98.05	19820914	9999	9999	8	0	0
GHCND:USC00415243	LIPAN TX US	284.1	32.51667	-98.05	19820915	9999	9999	0	0	0
GHCND:USC00415243	LIPAN TX US	284.1	32.51667	-98.05	19820916	9999	9999	127	0	0
GHCND:USC00415243	LIPAN TX US	284.1	32.51667	-98.05	19820917	9999	9999	0	0	0
GHCND:USC00415243	LIPAN TX US	284.1	32.51667	-98.05	19820918	9999	9999	0	0	0
GHCND:USC00415243	LIPAN TX US	284.1	32.51667	-98.05	19820919	9999	9999	0	0	0
GHCND:USC00415243	LIPAN TX US	284.1	32.51667	-98.05	19820920	9999	9999	0	0	0
GHCND:USC00415243	LIPAN TX US	284.1	32.51667	-98.05	19820921	9999	9999	0	0	0
GHCND:USC00415243	LIPAN TX US	284.1	32.51667	-98.05	19820922	9999	9999	0	0	0
GHCND:USC00415243	LIPAN TX US	284.1	32.51667	-98.05	19820923	9999	9999	0	0	0
GHCND:USC00415243	LIPAN TX US	284.1	32.51667	-98.05	19820924	9999	9999	0	0	0
GHCND:USC00415243	LIPAN TX US	284.1	32.51667	-98.05	19820925	9999	9999	3	0	0
GHCND:USC00415243	LIPAN TX US	284.1	32.51667	-98.05	19820926	9999	9999	0	0	0
GHCND:USC00415243	LIPAN TX US	284.1	32.51667	-98.05	19820927	9999	9999	0	0	0
GHCND:USC00415243	LIPAN TX US	284.1	32.51667	-98.05	19820928	9999	9999	0	0	0
GHCND:USC00415243	LIPAN TX US	284.1	32.51667	-98.05	19820929	9999	9999	0	0	0
GHCND:USC00415243	LIPAN TX US	284.1	32.51667	-98.05	19820930	9999	9999	0	0	0
GHCND:USC00415243	LIPAN TX US	284.1	32.51667	-98.05	19821001	9999	9999	0	0	0
GHCND:USC00415243	LIPAN TX US	284.1	32.51667	-98.05	19821002	9999	9999	0	0	0
GHCND:USC00415243	LIPAN TX US	284.1	32.51667	-98.05	19821003	9999	9999	0	0	0
GHCND:USC00415243	LIPAN TX US	284.1	32.51667	-98.05	19821004	9999	9999	0	0	0
GHCND:USC00415243	LIPAN TX US	284.1	32.51667	-98.05	19821005	9999	9999	0	0	0
GHCND:USC00415243	LIPAN TX US	284.1	32.51667	-98.05	19821006	9999	9999	0	0	0
GHCND:USC00415243	LIPAN TX US	284.1	32.51667	-98.05	19821007	9999	9999	0	0	0
GHCND:USC00415243	LIPAN TX US	284.1	32.51667	-98.05	19821008	9999	9999	0	0	0
GHCND:USC00415243	LIPAN TX US	284.1	32.51667	-98.05	19821009	9999	9999	0	0	0
GHCND:USC00415243	LIPAN TX US	284.1	32.51667	-98.05	19821010	9999	9999	102	0	0
GHCND:USC00415243	LIPAN TX US	284.1	32.51667	-98.05	19821011	9999	9999	0	0	0
GHCND:USC00415243	LIPAN TX US	284.1	32.51667	-98.05	19821012	9999	9999	8	0	0
GHCND:USC00415243	LIPAN TX US	284.1	32.51667	-98.05	19821013	9999	9999	137	0	0
GHCND:USC00415243	LIPAN TX US	284.1	32.51667	-98.05	19821014	9999	9999	0	0	0
GHCND:USC00415243	LIPAN TX US	284.1	32.51667	-98.05	19821015	9999	9999	0	0	0
GHCND:USC00415243	LIPAN TX US	284.1	32.51667	-98.05	19821016	9999	9999	0	0	0
GHCND:USC00415243	LIPAN TX US	284.1	32.51667	-98.05	19821017	9999	9999	0	0	0
GHCND:USC00415243	LIPAN TX US	284.1	32.51667	-98.05	19821018	9999	9999	0	0	0
GHCND:USC00415243	LIPAN TX US	284.1	32.51667	-98.05	19821019	9999	9999	0	0	0
GHCND:USC00415243	LIPAN TX US	284.1	32.51667	-98.05	19821020	9999	9999	5	0	0
GHCND:USC00415243	LIPAN TX US	284.1	32.51667	-98.05	19821021	9999	9999	13	0	0



STATION	STATION_NAME	ELEVATION	LATITUDE	LONGITUDE	DATE	DAPR	MDPR	PRCP	SNOW	SNWD
GHCND:USC00415243	LIPAN TX US	284.1	32.51667	-98.05	19821022	9999	9999	51	0	0
GHCND:USC00415243	LIPAN TX US	284.1	32.51667	-98.05	19821023	9999	9999	0	0	0
GHCND:USC00415243	LIPAN TX US	284.1	32.51667	-98.05	19821024	9999	9999	0	0	0
GHCND:USC00415243	LIPAN TX US	284.1	32.51667	-98.05	19821025	9999	9999	0	0	0
GHCND:USC00415243	LIPAN TX US	284.1	32.51667	-98.05	19821026	9999	9999	0	0	0
GHCND:USC00415243	LIPAN TX US	284.1	32.51667	-98.05	19821027	9999	9999	0	0	0
GHCND:USC00415243	LIPAN TX US	284.1	32.51667	-98.05	19821028	9999	9999	0	0	0
GHCND:USC00415243	LIPAN TX US	284.1	32.51667	-98.05	19821029	9999	9999	5	0	0
GHCND:USC00415243	LIPAN TX US	284.1	32.51667	-98.05	19821030	9999	9999	0	0	0
GHCND:USC00415243	LIPAN TX US	284.1	32.51667	-98.05	19821031	9999	9999	0	0	0
GHCND:USC00415243	LIPAN TX US	284.1	32.51667	-98.05	19821101	9999	9999	0	0	0
GHCND:USC00415243	LIPAN TX US	284.1	32.51667	-98.05	19821102	9999	9999	3	0	0
GHCND:USC00415243	LIPAN TX US	284.1	32.51667	-98.05	19821103	9999	9999	3	0	0
GHCND:USC00415243	LIPAN TX US	284.1	32.51667	-98.05	19821104	9999	9999	0	0	0
GHCND:USC00415243	LIPAN TX US	284.1	32.51667	-98.05	19821105	9999	9999	0	0	0
GHCND:USC00415243	LIPAN TX US	284.1	32.51667	-98.05	19821106	9999	9999	0	0	0
GHCND:USC00415243	LIPAN TX US	284.1	32.51667	-98.05	19821107	9999	9999	0	0	0
GHCND:USC00415243	LIPAN TX US	284.1	32.51667	-98.05	19821108	9999	9999	0	0	0
GHCND:USC00415243	LIPAN TX US	284.1	32.51667	-98.05	19821109	9999	9999	0	0	0
GHCND:USC00415243	LIPAN TX US	284.1	32.51667	-98.05	19821110	9999	9999	0	0	0
GHCND:USC00415243	LIPAN TX US	284.1	32.51667	-98.05	19821111	9999	9999	28	0	0
GHCND:USC00415243	LIPAN TX US	284.1	32.51667	-98.05	19821112	9999	9999	20	0	0
GHCND:USC00415243	LIPAN TX US	284.1	32.51667	-98.05	19821113	9999	9999	0	0	0
GHCND:USC00415243	LIPAN TX US	284.1	32.51667	-98.05	19821114	9999	9999	0	0	0
GHCND:USC00415243	LIPAN TX US	284.1	32.51667	-98.05	19821115	9999	9999	0	0	0
GHCND:USC00415243	LIPAN TX US	284.1	32.51667	-98.05	19821116	9999	9999	0	0	0
GHCND:USC00415243	LIPAN TX US	284.1	32.51667	-98.05	19821117	9999	9999	0	0	0
GHCND:USC00415243	LIPAN TX US	284.1	32.51667	-98.05	19821118	9999	9999	0	0	0
GHCND:USC00415243	LIPAN TX US	284.1	32.51667	-98.05	19821119	9999	9999	0	0	0
GHCND:USC00415243	LIPAN TX US	284.1	32.51667	-98.05	19821120	9999	9999	0	0	0
GHCND:USC00415243	LIPAN TX US	284.1	32.51667	-98.05	19821121	9999	9999	0	0	0
GHCND:USC00415243	LIPAN TX US	284.1	32.51667	-98.05	19821122	9999	9999	0	0	0
GHCND:USC00415243	LIPAN TX US	284.1	32.51667	-98.05	19821123	9999	9999	0	0	0
GHCND:USC00415243	LIPAN TX US	284.1	32.51667	-98.05	19821124	9999	9999	0	0	0
GHCND:USC00415243	LIPAN TX US	284.1	32.51667	-98.05	19821125	9999	9999	56	0	0
GHCND:USC00415243	LIPAN TX US	284.1	32.51667	-98.05	19821126	9999	9999	0	0	0
GHCND:USC00415243	LIPAN TX US	284.1	32.51667	-98.05	19821127	9999	9999	587	0	0
GHCND:USC00415243	LIPAN TX US	284.1	32.51667	-98.05	19821128	9999	9999	5	0	0
GHCND:USC00415243	LIPAN TX US	284.1	32.51667	-98.05	19821129	9999	9999	0	0	0
GHCND:USC00415243	LIPAN TX US	284.1	32.51667	-98.05	19821130	9999	9999	0	0	0
GHCND:USC00415243	LIPAN TX US	284.1	32.51667	-98.05	19821201	9999	9999	0	0	0

STATION	STATION_NAME	ELEVATION	LATITUDE	LONGITUDE	DATE	DAPR	MDPR	PRCP	SNOW	SNWD
GHCND:USC00415243	LIPAN TX US	284.1	32.51667	-98.05	19821202	9999	9999	0	0	0
GHCND:USC00415243	LIPAN TX US	284.1	32.51667	-98.05	19821203	9999	9999	10	0	0
GHCND:USC00415243	LIPAN TX US	284.1	32.51667	-98.05	19821204	9999	9999	0	0	0
GHCND:USC00415243	LIPAN TX US	284.1	32.51667	-98.05	19821205	9999	9999	0	0	0
GHCND:USC00415243	LIPAN TX US	284.1	32.51667	-98.05	19821206	9999	9999	0	0	0
GHCND:USC00415243	LIPAN TX US	284.1	32.51667	-98.05	19821207	9999	9999	0	0	0
GHCND:USC00415243	LIPAN TX US	284.1	32.51667	-98.05	19821208	9999	9999	0	0	0
GHCND:USC00415243	LIPAN TX US	284.1	32.51667	-98.05	19821209	9999	9999	0	0	0
GHCND:USC00415243	LIPAN TX US	284.1	32.51667	-98.05	19821210	9999	9999	99	0	0
GHCND:USC00415243	LIPAN TX US	284.1	32.51667	-98.05	19821211	9999	9999	142	0	0
GHCND:USC00415243	LIPAN TX US	284.1	32.51667	-98.05	19821212	9999	9999	36	0	0
GHCND:USC00415243	LIPAN TX US	284.1	32.51667	-98.05	19821213	9999	9999	0	0	0
GHCND:USC00415243	LIPAN TX US	284.1	32.51667	-98.05	19821214	9999	9999	0	0	0
GHCND:USC00415243	LIPAN TX US	284.1	32.51667	-98.05	19821215	9999	9999	0	0	0
GHCND:USC00415243	LIPAN TX US	284.1	32.51667	-98.05	19821216	9999	9999	0	0	0
GHCND:USC00415243	LIPAN TX US	284.1	32.51667	-98.05	19821217	9999	9999	0	0	0
GHCND:USC00415243	LIPAN TX US	284.1	32.51667	-98.05	19821218	9999	9999	0	0	0
GHCND:USC00415243	LIPAN TX US	284.1	32.51667	-98.05	19821219	9999	9999	0	0	0
GHCND:USC00415243	LIPAN TX US	284.1	32.51667	-98.05	19821220	9999	9999	0	0	0
GHCND:USC00415243	LIPAN TX US	284.1	32.51667	-98.05	19821221	9999	9999	0	0	0
GHCND:USC00415243	LIPAN TX US	284.1	32.51667	-98.05	19821222	9999	9999	0	0	0
GHCND:USC00415243	LIPAN TX US	284.1	32.51667	-98.05	19821223	9999	9999	0	0	0
GHCND:USC00415243	LIPAN TX US	284.1	32.51667	-98.05	19821224	9999	9999	0	0	0
GHCND:USC00415243	LIPAN TX US	284.1	32.51667	-98.05	19821225	9999	9999	0	0	0
GHCND:USC00415243	LIPAN TX US	284.1	32.51667	-98.05	19821226	9999	9999	38	0	0
GHCND:USC00415243	LIPAN TX US	284.1	32.51667	-98.05	19821227	9999	9999	343	0	0
GHCND:USC00415243	LIPAN TX US	284.1	32.51667	-98.05	19821228	9999	9999	0	0	0
GHCND:USC00415243	LIPAN TX US	284.1	32.51667	-98.05	19821229	9999	9999	0	0	0
GHCND:USC00415243	LIPAN TX US	284.1	32.51667	-98.05	19821230	9999	9999	0	0	0
GHCND:USC00415243	LIPAN TX US	284.1	32.51667	-98.05	19821231	9999	9999	71	9999	9999
GHCND:USC00415243	LIPAN TX US	284.1	32.51667	-98.05	19830101	9999	9999	89	25	25
GHCND:USC00415243	LIPAN TX US	284.1	32.51667	-98.05	19830102	9999	9999	0	0	0
GHCND:USC00415243	LIPAN TX US	284.1	32.51667	-98.05	19830103	9999	9999	0	0	0
GHCND:USC00415243	LIPAN TX US	284.1	32.51667	-98.05	19830104	9999	9999	0	0	0
GHCND:USC00415243	LIPAN TX US	284.1	32.51667	-98.05	19830105	9999	9999	0	0	0
GHCND:USC00415243	LIPAN TX US	284.1	32.51667	-98.05	19830106	9999	9999	0	0	0
GHCND:USC00415243	LIPAN TX US	284.1	32.51667	-98.05	19830107	9999	9999	0	0	0
GHCND:USC00415243	LIPAN TX US	284.1	32.51667	-98.05	19830108	9999	9999	0	0	0
GHCND:USC00415243	LIPAN TX US	284.1	32.51667	-98.05	19830109	9999	9999	0	0	0
GHCND:USC00415243	LIPAN TX US	284.1	32.51667	-98.05	19830110	9999	9999	0	0	0
GHCND:USC00415243	LIPAN TX US	284.1	32.51667	-98.05	19830111	9999	9999	0	0	0

STATION	STATION_NAME	ELEVATION	LATITUDE	LONGITUDE	DATE	DAPR	MDPR	PRCP	SNOW	SNWD
GHCND:USC00415243	LIPAN TX US	284.1	32.51667	-98.05	19830112	9999	9999	0	0	0
GHCND:USC00415243	LIPAN TX US	284.1	32.51667	-98.05	19830113	9999	9999	0	0	0
GHCND:USC00415243	LIPAN TX US	284.1	32.51667	-98.05	19830114	9999	9999	0	0	0
GHCND:USC00415243	LIPAN TX US	284.1	32.51667	-98.05	19830115	9999	9999	0	0	0
GHCND:USC00415243	LIPAN TX US	284.1	32.51667	-98.05	19830116	9999	9999	0	0	0
GHCND:USC00415243	LIPAN TX US	284.1	32.51667	-98.05	19830117	9999	9999	0	0	0
GHCND:USC00415243	LIPAN TX US	284.1	32.51667	-98.05	19830118	9999	9999	3	0	0
GHCND:USC00415243	LIPAN TX US	284.1	32.51667	-98.05	19830119	9999	9999	61	0	0
GHCND:USC00415243	LIPAN TX US	284.1	32.51667	-98.05	19830120	9999	9999	13	0	0
GHCND:USC00415243	LIPAN TX US	284.1	32.51667	-98.05	19830121	9999	9999	5	0	0
GHCND:USC00415243	LIPAN TX US	284.1	32.51667	-98.05	19830122	9999	9999	41	0	0
GHCND:USC00415243	LIPAN TX US	284.1	32.51667	-98.05	19830123	9999	9999	0	0	0
GHCND:USC00415243	LIPAN TX US	284.1	32.51667	-98.05	19830124	9999	9999	0	0	0
GHCND:USC00415243	LIPAN TX US	284.1	32.51667	-98.05	19830125	9999	9999	0	0	0
GHCND:USC00415243	LIPAN TX US	284.1	32.51667	-98.05	19830126	9999	9999	0	0	0
GHCND:USC00415243	LIPAN TX US	284.1	32.51667	-98.05	19830127	9999	9999	0	0	0
GHCND:USC00415243	LIPAN TX US	284.1	32.51667	-98.05	19830128	9999	9999	0	0	0
GHCND:USC00415243	LIPAN TX US	284.1	32.51667	-98.05	19830129	9999	9999	0	0	0
GHCND:USC00415243	LIPAN TX US	284.1	32.51667	-98.05	19830130	9999	9999	0	0	0
GHCND:USC00415243	LIPAN TX US	284.1	32.51667	-98.05	19830131	9999	9999	0	0	0
GHCND:USC00415243	LIPAN TX US	284.1	32.51667	-98.05	19830201	9999	9999	53	0	0
GHCND:USC00415243	LIPAN TX US	284.1	32.51667	-98.05	19830202	9999	9999	0	0	0
GHCND:USC00415243	LIPAN TX US	284.1	32.51667	-98.05	19830203	9999	9999	0	0	0
GHCND:USC00415243	LIPAN TX US	284.1	32.51667	-98.05	19830204	9999	9999	0	0	0
GHCND:USC00415243	LIPAN TX US	284.1	32.51667	-98.05	19830205	9999	9999	84	0	0
GHCND:USC00415243	LIPAN TX US	284.1	32.51667	-98.05	19830206	9999	9999	0	0	0
GHCND:USC00415243	LIPAN TX US	284.1	32.51667	-98.05	19830207	9999	9999	0	0	0
GHCND:USC00415243	LIPAN TX US	284.1	32.51667	-98.05	19830208	9999	9999	0	0	0
GHCND:USC00415243	LIPAN TX US	284.1	32.51667	-98.05	19830209	9999	9999	0	0	0
GHCND:USC00415243	LIPAN TX US	284.1	32.51667	-98.05	19830210	9999	9999	0	0	0
GHCND:USC00415243	LIPAN TX US	284.1	32.51667	-98.05	19830211	9999	9999	0	0	0
GHCND:USC00415243	LIPAN TX US	284.1	32.51667	-98.05	19830212	9999	9999	0	0	0
GHCND:USC00415243	LIPAN TX US	284.1	32.51667	-98.05	19830213	9999	9999	0	0	0
GHCND:USC00415243	LIPAN TX US	284.1	32.51667	-98.05	19830214	9999	9999	0	0	0
GHCND:USC00415243	LIPAN TX US	284.1	32.51667	-98.05	19830215	9999	9999	0	0	0
GHCND:USC00415243	LIPAN TX US	284.1	32.51667	-98.05	19830216	9999	9999	0	0	0
GHCND:USC00415243	LIPAN TX US	284.1	32.51667	-98.05	19830217	9999	9999	0	0	0
GHCND:USC00415243	LIPAN TX US	284.1	32.51667	-98.05	19830218	9999	9999	8	0	0
GHCND:USC00415243	LIPAN TX US	284.1	32.51667	-98.05	19830219	9999	9999	0	0	0
GHCND:USC00415243	LIPAN TX US	284.1	32.51667	-98.05	19830220	9999	9999	191	0	0
GHCND:USC00415243	LIPAN TX US	284.1	32.51667	-98.05	19830221	9999	9999	0	0	0

STATION	STATION_NAME	ELEVATION	LATITUDE	LONGITUDE	DATE	DAPR	MDPR	PRCP	SNOW	SNWD
GHCND:USC00415243	LIPAN TX US	284.1	32.51667	-98.05	19830222	9999	9999	18	0	0
GHCND:USC00415243	LIPAN TX US	284.1	32.51667	-98.05	19830223	9999	9999	0	0	0
GHCND:USC00415243	LIPAN TX US	284.1	32.51667	-98.05	19830224	9999	9999	0	0	0
GHCND:USC00415243	LIPAN TX US	284.1	32.51667	-98.05	19830225	9999	9999	0	0	0
GHCND:USC00415243	LIPAN TX US	284.1	32.51667	-98.05	19830226	9999	9999	0	0	0
GHCND:USC00415243	LIPAN TX US	284.1	32.51667	-98.05	19830227	9999	9999	0	0	0
GHCND:USC00415243	LIPAN TX US	284.1	32.51667	-98.05	19830228	9999	9999	0	0	0
GHCND:USC00415243	LIPAN TX US	284.1	32.51667	-98.05	19830301	9999	9999	0	0	0
GHCND:USC00415243	LIPAN TX US	284.1	32.51667	-98.05	19830302	9999	9999	0	0	0
GHCND:USC00415243	LIPAN TX US	284.1	32.51667	-98.05	19830303	9999	9999	0	0	0
GHCND:USC00415243	LIPAN TX US	284.1	32.51667	-98.05	19830304	9999	9999	56	0	0
GHCND:USC00415243	LIPAN TX US	284.1	32.51667	-98.05	19830305	9999	9999	104	0	0
GHCND:USC00415243	LIPAN TX US	284.1	32.51667	-98.05	19830306	9999	9999	0	0	0
GHCND:USC00415243	LIPAN TX US	284.1	32.51667	-98.05	19830307	9999	9999	0	0	0
GHCND:USC00415243	LIPAN TX US	284.1	32.51667	-98.05	19830308	9999	9999	0	0	0
GHCND:USC00415243	LIPAN TX US	284.1	32.51667	-98.05	19830309	9999	9999	0	0	0
GHCND:USC00415243	LIPAN TX US	284.1	32.51667	-98.05	19830310	9999	9999	0	0	0
GHCND:USC00415243	LIPAN TX US	284.1	32.51667	-98.05	19830311	9999	9999	0	0	0
GHCND:USC00415243	LIPAN TX US	284.1	32.51667	-98.05	19830312	9999	9999	0	0	0
GHCND:USC00415243	LIPAN TX US	284.1	32.51667	-98.05	19830313	9999	9999	0	0	0
GHCND:USC00415243	LIPAN TX US	284.1	32.51667	-98.05	19830314	9999	9999	0	0	0
GHCND:USC00415243	LIPAN TX US	284.1	32.51667	-98.05	19830315	9999	9999	0	0	0
GHCND:USC00415243	LIPAN TX US	284.1	32.51667	-98.05	19830316	9999	9999	130	0	0
GHCND:USC00415243	LIPAN TX US	284.1	32.51667	-98.05	19830317	9999	9999	8	0	0
GHCND:USC00415243	LIPAN TX US	284.1	32.51667	-98.05	19830318	9999	9999	0	0	0
GHCND:USC00415243	LIPAN TX US	284.1	32.51667	-98.05	19830319	9999	9999	0	0	0
GHCND:USC00415243	LIPAN TX US	284.1	32.51667	-98.05	19830320	9999	9999	66	0	0
GHCND:USC00415243	LIPAN TX US	284.1	32.51667	-98.05	19830321	9999	9999	0	0	0
GHCND:USC00415243	LIPAN TX US	284.1	32.51667	-98.05	19830322	9999	9999	0	0	0
GHCND:USC00415243	LIPAN TX US	284.1	32.51667	-98.05	19830323	9999	9999	0	0	0
GHCND:USC00415243	LIPAN TX US	284.1	32.51667	-98.05	19830324	9999	9999	10	0	0
GHCND:USC00415243	LIPAN TX US	284.1	32.51667	-98.05	19830325	9999	9999	0	0	0
GHCND:USC00415243	LIPAN TX US	284.1	32.51667	-98.05	19830326	9999	9999	254	0	0
GHCND:USC00415243	LIPAN TX US	284.1	32.51667	-98.05	19830327	9999	9999	5	0	0
GHCND:USC00415243	LIPAN TX US	284.1	32.51667	-98.05	19830328	9999	9999	0	0	0
GHCND:USC00415243	LIPAN TX US	284.1	32.51667	-98.05	19830329	9999	9999	0	0	0
GHCND:USC00415243	LIPAN TX US	284.1	32.51667	-98.05	19830330	9999	9999	0	0	0
GHCND:USC00415243	LIPAN TX US	284.1	32.51667	-98.05	19830331	9999	9999	0	0	0
GHCND:USC00415243	LIPAN TX US	284.1	32.51667	-98.05	19830401	9999	9999	0	0	0
GHCND:USC00415243	LIPAN TX US	284.1	32.51667	-98.05	19830402	9999	9999	20	0	0
GHCND:USC00415243	LIPAN TX US	284.1	32.51667	-98.05	19830403	9999	9999	0	0	0

STATION	STATION_NAME	ELEVATION	LATITUDE	LONGITUDE	DATE	DAPR	MDPR	PRCP	SNOW	SNWD
GHCND:USC00415243	LIPAN TX US	284.1	32.51667	-98.05	19830404	9999	9999	0	0	0
GHCND:USC00415243	LIPAN TX US	284.1	32.51667	-98.05	19830405	9999	9999	0	0	0
GHCND:USC00415243	LIPAN TX US	284.1	32.51667	-98.05	19830406	9999	9999	0	0	0
GHCND:USC00415243	LIPAN TX US	284.1	32.51667	-98.05	19830407	9999	9999	0	0	0
GHCND:USC00415243	LIPAN TX US	284.1	32.51667	-98.05	19830408	9999	9999	36	0	0
GHCND:USC00415243	LIPAN TX US	284.1	32.51667	-98.05	19830409	9999	9999	3	0	0
GHCND:USC00415243	LIPAN TX US	284.1	32.51667	-98.05	19830410	9999	9999	0	0	0
GHCND:USC00415243	LIPAN TX US	284.1	32.51667	-98.05	19830411	9999	9999	0	0	0
GHCND:USC00415243	LIPAN TX US	284.1	32.51667	-98.05	19830412	9999	9999	0	0	0
GHCND:USC00415243	LIPAN TX US	284.1	32.51667	-98.05	19830413	9999	9999	10	0	0
GHCND:USC00415243	LIPAN TX US	284.1	32.51667	-98.05	19830414	9999	9999	0	0	0
GHCND:USC00415243	LIPAN TX US	284.1	32.51667	-98.05	19830415	9999	9999	0	0	0
GHCND:USC00415243	LIPAN TX US	284.1	32.51667	-98.05	19830416	9999	9999	0	0	0
GHCND:USC00415243	LIPAN TX US	284.1	32.51667	-98.05	19830417	9999	9999	0	0	0
GHCND:USC00415243	LIPAN TX US	284.1	32.51667	-98.05	19830418	9999	9999	0	0	0
GHCND:USC00415243	LIPAN TX US	284.1	32.51667	-98.05	19830419	9999	9999	0	0	0
GHCND:USC00415243	LIPAN TX US	284.1	32.51667	-98.05	19830420	9999	9999	0	0	0
GHCND:USC00415243	LIPAN TX US	284.1	32.51667	-98.05	19830421	9999	9999	30	0	0
GHCND:USC00415243	LIPAN TX US	284.1	32.51667	-98.05	19830422	9999	9999	0	0	0
GHCND:USC00415243	LIPAN TX US	284.1	32.51667	-98.05	19830423	9999	9999	51	0	0
GHCND:USC00415243	LIPAN TX US	284.1	32.51667	-98.05	19830424	9999	9999	0	0	0
GHCND:USC00415243	LIPAN TX US	284.1	32.51667	-98.05	19830425	9999	9999	0	0	0
GHCND:USC00415243	LIPAN TX US	284.1	32.51667	-98.05	19830426	9999	9999	0	0	0
GHCND:USC00415243	LIPAN TX US	284.1	32.51667	-98.05	19830427	9999	9999	0	0	0
GHCND:USC00415243	LIPAN TX US	284.1	32.51667	-98.05	19830428	9999	9999	0	0	0
GHCND:USC00415243	LIPAN TX US	284.1	32.51667	-98.05	19830429	9999	9999	0	0	0
GHCND:USC00415243	LIPAN TX US	284.1	32.51667	-98.05	19830430	9999	9999	0	0	0
GHCND:USC00415243	LIPAN TX US	284.1	32.51667	-98.05	19830501	9999	9999	0	0	0
GHCND:USC00415243	LIPAN TX US	284.1	32.51667	-98.05	19830502	9999	9999	3	0	0
GHCND:USC00415243	LIPAN TX US	284.1	32.51667	-98.05	19830503	9999	9999	20	0	0
GHCND:USC00415243	LIPAN TX US	284.1	32.51667	-98.05	19830504	9999	9999	0	0	0
GHCND:USC00415243	LIPAN TX US	284.1	32.51667	-98.05	19830505	9999	9999	0	0	0
GHCND:USC00415243	LIPAN TX US	284.1	32.51667	-98.05	19830506	9999	9999	0	0	0
GHCND:USC00415243	LIPAN TX US	284.1	32.51667	-98.05	19830507	9999	9999	0	0	0
GHCND:USC00415243	LIPAN TX US	284.1	32.51667	-98.05	19830508	9999	9999	0	0	0
GHCND:USC00415243	LIPAN TX US	284.1	32.51667	-98.05	19830509	9999	9999	3	0	0
GHCND:USC00415243	LIPAN TX US	284.1	32.51667	-98.05	19830510	9999	9999	5	0	0
GHCND:USC00415243	LIPAN TX US	284.1	32.51667	-98.05	19830511	9999	9999	104	0	0
GHCND:USC00415243	LIPAN TX US	284.1	32.51667	-98.05	19830512	9999	9999	0	0	0
GHCND:USC00415243	LIPAN TX US	284.1	32.51667	-98.05	19830513	9999	9999	0	0	0
GHCND:USC00415243	LIPAN TX US	284.1	32.51667	-98.05	19830514	9999	9999	0	0	0

STATION	STATION_NAME	ELEVATION	LATITUDE	LONGITUDE	DATE	DAPR	MDPR	PRCP	SNOW	SNWD
GHCND:USC00415243	LIPAN TX US	284.1	32.51667	-98.05	19830515	9999	9999	20	0	0
GHCND:USC00415243	LIPAN TX US	284.1	32.51667	-98.05	19830516	9999	9999	0	0	0
GHCND:USC00415243	LIPAN TX US	284.1	32.51667	-98.05	19830517	9999	9999	0	0	0
GHCND:USC00415243	LIPAN TX US	284.1	32.51667	-98.05	19830518	9999	9999	28	0	0
GHCND:USC00415243	LIPAN TX US	284.1	32.51667	-98.05	19830519	9999	9999	0	0	0
GHCND:USC00415243	LIPAN TX US	284.1	32.51667	-98.05	19830520	9999	9999	8	0	0
GHCND:USC00415243	LIPAN TX US	284.1	32.51667	-98.05	19830521	9999	9999	488	0	0
GHCND:USC00415243	LIPAN TX US	284.1	32.51667	-98.05	19830522	9999	9999	8	0	0
GHCND:USC00415243	LIPAN TX US	284.1	32.51667	-98.05	19830523	9999	9999	572	0	0
GHCND:USC00415243	LIPAN TX US	284.1	32.51667	-98.05	19830524	9999	9999	0	0	0
GHCND:USC00415243	LIPAN TX US	284.1	32.51667	-98.05	19830525	9999	9999	0	0	0
GHCND:USC00415243	LIPAN TX US	284.1	32.51667	-98.05	19830526	9999	9999	0	0	0
GHCND:USC00415243	LIPAN TX US	284.1	32.51667	-98.05	19830527	9999	9999	0	0	0
GHCND:USC00415243	LIPAN TX US	284.1	32.51667	-98.05	19830528	9999	9999	0	0	0
GHCND:USC00415243	LIPAN TX US	284.1	32.51667	-98.05	19830529	9999	9999	0	0	0
GHCND:USC00415243	LIPAN TX US	284.1	32.51667	-98.05	19830530	9999	9999	0	0	0
GHCND:USC00415243	LIPAN TX US	284.1	32.51667	-98.05	19830531	9999	9999	401	0	0
GHCND:USC00415243	LIPAN TX US	284.1	32.51667	-98.05	19830601	9999	9999	0	0	0
GHCND:USC00415243	LIPAN TX US	284.1	32.51667	-98.05	19830602	9999	9999	0	0	0
GHCND:USC00415243	LIPAN TX US	284.1	32.51667	-98.05	19830603	9999	9999	0	0	0
GHCND:USC00415243	LIPAN TX US	284.1	32.51667	-98.05	19830604	9999	9999	86	0	0
GHCND:USC00415243	LIPAN TX US	284.1	32.51667	-98.05	19830605	9999	9999	0	0	0
GHCND:USC00415243	LIPAN TX US	284.1	32.51667	-98.05	19830606	9999	9999	38	0	0
GHCND:USC00415243	LIPAN TX US	284.1	32.51667	-98.05	19830607	9999	9999	8	0	0
GHCND:USC00415243	LIPAN TX US	284.1	32.51667	-98.05	19830608	9999	9999	0	0	0
GHCND:USC00415243	LIPAN TX US	284.1	32.51667	-98.05	19830609	9999	9999	0	0	0
GHCND:USC00415243	LIPAN TX US	284.1	32.51667	-98.05	19830610	9999	9999	0	0	0
GHCND:USC00415243	LIPAN TX US	284.1	32.51667	-98.05	19830611	9999	9999	0	0	0
GHCND:USC00415243	LIPAN TX US	284.1	32.51667	-98.05	19830612	9999	9999	0	0	0
GHCND:USC00415243	LIPAN TX US	284.1	32.51667	-98.05	19830613	9999	9999	0	0	0
GHCND:USC00415243	LIPAN TX US	284.1	32.51667	-98.05	19830614	9999	9999	23	0	0
GHCND:USC00415243	LIPAN TX US	284.1	32.51667	-98.05	19830615	9999	9999	5	0	0
GHCND:USC00415243	LIPAN TX US	284.1	32.51667	-98.05	19830616	9999	9999	0	0	0
GHCND:USC00415243	LIPAN TX US	284.1	32.51667	-98.05	19830617	9999	9999	0	0	0
GHCND:USC00415243	LIPAN TX US	284.1	32.51667	-98.05	19830618	9999	9999	0	0	0
GHCND:USC00415243	LIPAN TX US	284.1	32.51667	-98.05	19830619	9999	9999	0	0	0
GHCND:USC00415243	LIPAN TX US	284.1	32.51667	-98.05	19830620	9999	9999	0	0	0
GHCND:USC00415243	LIPAN TX US	284.1	32.51667	-98.05	19830621	9999	9999	0	0	0
GHCND:USC00415243	LIPAN TX US	284.1	32.51667	-98.05	19830622	9999	9999	0	0	0
GHCND:USC00415243	LIPAN TX US	284.1	32.51667	-98.05	19830623	9999	9999	0	0	0
GHCND:USC00415243	LIPAN TX US	284.1	32.51667	-98.05	19830624	9999	9999	0	0	0

STATION	STATION_NAME	ELEVATION	LATITUDE	LONGITUDE	DATE	DAPR	MDPR	PRCP	SNOW	SNWD
GHCND:USC00415243	LIPAN TX US	284.1	32.51667	-98.05	19830625	9999	9999	0	0	0
GHCND:USC00415243	LIPAN TX US	284.1	32.51667	-98.05	19830626	9999	9999	43	0	0
GHCND:USC00415243	LIPAN TX US	284.1	32.51667	-98.05	19830627	9999	9999	147	0	0
GHCND:USC00415243	LIPAN TX US	284.1	32.51667	-98.05	19830628	9999	9999	208	0	0
GHCND:USC00415243	LIPAN TX US	284.1	32.51667	-98.05	19830629	9999	9999	0	0	0
GHCND:USC00415243	LIPAN TX US	284.1	32.51667	-98.05	19830630	9999	9999	3	0	0
GHCND:USC00415243	LIPAN TX US	284.1	32.51667	-98.05	19830701	9999	9999	0	0	0
GHCND:USC00415243	LIPAN TX US	284.1	32.51667	-98.05	19830702	9999	9999	0	0	0
GHCND:USC00415243	LIPAN TX US	284.1	32.51667	-98.05	19830703	9999	9999	0	0	0
GHCND:USC00415243	LIPAN TX US	284.1	32.51667	-98.05	19830704	9999	9999	0	0	0
GHCND:USC00415243	LIPAN TX US	284.1	32.51667	-98.05	19830705	9999	9999	0	0	0
GHCND:USC00415243	LIPAN TX US	284.1	32.51667	-98.05	19830706	9999	9999	0	0	0
GHCND:USC00415243	LIPAN TX US	284.1	32.51667	-98.05	19830707	9999	9999	0	0	0
GHCND:USC00415243	LIPAN TX US	284.1	32.51667	-98.05	19830708	9999	9999	0	0	0
GHCND:USC00415243	LIPAN TX US	284.1	32.51667	-98.05	19830709	9999	9999	0	0	0
GHCND:USC00415243	LIPAN TX US	284.1	32.51667	-98.05	19830710	9999	9999	0	0	0
GHCND:USC00415243	LIPAN TX US	284.1	32.51667	-98.05	19830711	9999	9999	0	0	0
GHCND:USC00415243	LIPAN TX US	284.1	32.51667	-98.05	19830712	9999	9999	0	0	0
GHCND:USC00415243	LIPAN TX US	284.1	32.51667	-98.05	19830713	9999	9999	0	0	0
GHCND:USC00415243	LIPAN TX US	284.1	32.51667	-98.05	19830714	9999	9999	51	0	0
GHCND:USC00415243	LIPAN TX US	284.1	32.51667	-98.05	19830715	9999	9999	551	0	0
GHCND:USC00415243	LIPAN TX US	284.1	32.51667	-98.05	19830716	9999	9999	8	0	0
GHCND:USC00415243	LIPAN TX US	284.1	32.51667	-98.05	19830717	9999	9999	30	0	0
GHCND:USC00415243	LIPAN TX US	284.1	32.51667	-98.05	19830718	9999	9999	10	0	0
GHCND:USC00415243	LIPAN TX US	284.1	32.51667	-98.05	19830719	9999	9999	0	0	0
GHCND:USC00415243	LIPAN TX US	284.1	32.51667	-98.05	19830720	9999	9999	0	0	0
GHCND:USC00415243	LIPAN TX US	284.1	32.51667	-98.05	19830721	9999	9999	0	0	0
GHCND:USC00415243	LIPAN TX US	284.1	32.51667	-98.05	19830722	9999	9999	0	0	0
GHCND:USC00415243	LIPAN TX US	284.1	32.51667	-98.05	19830723	9999	9999	0	0	0
GHCND:USC00415243	LIPAN TX US	284.1	32.51667	-98.05	19830724	9999	9999	0	0	0
GHCND:USC00415243	LIPAN TX US	284.1	32.51667	-98.05	19830725	9999	9999	0	0	0
GHCND:USC00415243	LIPAN TX US	284.1	32.51667	-98.05	19830726	9999	9999	0	0	0
GHCND:USC00415243	LIPAN TX US	284.1	32.51667	-98.05	19830727	9999	9999	0	0	0
GHCND:USC00415243	LIPAN TX US	284.1	32.51667	-98.05	19830728	9999	9999	0	0	0
GHCND:USC00415243	LIPAN TX US	284.1	32.51667	-98.05	19830729	9999	9999	0	0	0
GHCND:USC00415243	LIPAN TX US	284.1	32.51667	-98.05	19830730	9999	9999	0	0	0
GHCND:USC00415243	LIPAN TX US	284.1	32.51667	-98.05	19830731	9999	9999	0	0	0
GHCND:USC00415243	LIPAN TX US	284.1	32.51667	-98.05	19830801	9999	9999	0	0	0
GHCND:USC00415243	LIPAN TX US	284.1	32.51667	-98.05	19830802	9999	9999	0	0	0
GHCND:USC00415243	LIPAN TX US	284.1	32.51667	-98.05	19830803	9999	9999	0	0	0
GHCND:USC00415243	LIPAN TX US	284.1	32.51667	-98.05	19830804	9999	9999	0	0	0

STATION	STATION_NAME	ELEVATION	LATITUDE	LONGITUDE	DATE	DAPR	MDPR	PRCP	SNOW	SNWD
GHCND:USC00415243	LIPAN TX US	284.1	32.51667	-98.05	19830805	9999	9999	5	0	0
GHCND:USC00415243	LIPAN TX US	284.1	32.51667	-98.05	19830806	9999	9999	0	0	0
GHCND:USC00415243	LIPAN TX US	284.1	32.51667	-98.05	19830807	9999	9999	0	0	0
GHCND:USC00415243	LIPAN TX US	284.1	32.51667	-98.05	19830808	9999	9999	0	0	0
GHCND:USC00415243	LIPAN TX US	284.1	32.51667	-98.05	19830809	9999	9999	0	0	0
GHCND:USC00415243	LIPAN TX US	284.1	32.51667	-98.05	19830810	9999	9999	89	0	0
GHCND:USC00415243	LIPAN TX US	284.1	32.51667	-98.05	19830811	9999	9999	0	0	0
GHCND:USC00415243	LIPAN TX US	284.1	32.51667	-98.05	19830812	9999	9999	0	0	0
GHCND:USC00415243	LIPAN TX US	284.1	32.51667	-98.05	19830813	9999	9999	0	0	0
GHCND:USC00415243	LIPAN TX US	284.1	32.51667	-98.05	19830814	9999	9999	0	0	0
GHCND:USC00415243	LIPAN TX US	284.1	32.51667	-98.05	19830815	9999	9999	0	0	0
GHCND:USC00415243	LIPAN TX US	284.1	32.51667	-98.05	19830816	9999	9999	0	0	0
GHCND:USC00415243	LIPAN TX US	284.1	32.51667	-98.05	19830817	9999	9999	0	0	0
GHCND:USC00415243	LIPAN TX US	284.1	32.51667	-98.05	19830818	9999	9999	0	0	0
GHCND:USC00415243	LIPAN TX US	284.1	32.51667	-98.05	19830819	9999	9999	203	0	0
GHCND:USC00415243	LIPAN TX US	284.1	32.51667	-98.05	19830820	9999	9999	43	0	0
GHCND:USC00415243	LIPAN TX US	284.1	32.51667	-98.05	19830821	9999	9999	0	0	0
GHCND:USC00415243	LIPAN TX US	284.1	32.51667	-98.05	19830822	9999	9999	0	0	0
GHCND:USC00415243	LIPAN TX US	284.1	32.51667	-98.05	19830823	9999	9999	0	0	0
GHCND:USC00415243	LIPAN TX US	284.1	32.51667	-98.05	19830824	9999	9999	0	0	0
GHCND:USC00415243	LIPAN TX US	284.1	32.51667	-98.05	19830825	9999	9999	0	0	0
GHCND:USC00415243	LIPAN TX US	284.1	32.51667	-98.05	19830826	9999	9999	0	0	0
GHCND:USC00415243	LIPAN TX US	284.1	32.51667	-98.05	19830827	9999	9999	0	0	0
GHCND:USC00415243	LIPAN TX US	284.1	32.51667	-98.05	19830828	9999	9999	0	0	0
GHCND:USC00415243	LIPAN TX US	284.1	32.51667	-98.05	19830829	9999	9999	0	0	0
GHCND:USC00415243	LIPAN TX US	284.1	32.51667	-98.05	19830830	9999	9999	0	0	0
GHCND:USC00415243	LIPAN TX US	284.1	32.51667	-98.05	19830831	9999	9999	0	0	0
GHCND:USC00415243	LIPAN TX US	284.1	32.51667	-98.05	19830901	9999	9999	10	0	0
GHCND:USC00415243	LIPAN TX US	284.1	32.51667	-98.05	19830902	9999	9999	0	0	0
GHCND:USC00415243	LIPAN TX US	284.1	32.51667	-98.05	19830903	9999	9999	0	0	0
GHCND:USC00415243	LIPAN TX US	284.1	32.51667	-98.05	19830904	9999	9999	0	0	0
GHCND:USC00415243	LIPAN TX US	284.1	32.51667	-98.05	19830905	9999	9999	0	0	0
GHCND:USC00415243	LIPAN TX US	284.1	32.51667	-98.05	19830906	9999	9999	0	0	0
GHCND:USC00415243	LIPAN TX US	284.1	32.51667	-98.05	19830907	9999	9999	0	0	0
GHCND:USC00415243	LIPAN TX US	284.1	32.51667	-98.05	19830908	9999	9999	0	0	0
GHCND:USC00415243	LIPAN TX US	284.1	32.51667	-98.05	19830909	9999	9999	0	0	0
GHCND:USC00415243	LIPAN TX US	284.1	32.51667	-98.05	19830910	9999	9999	0	0	0
GHCND:USC00415243	LIPAN TX US	284.1	32.51667	-98.05	19830911	9999	9999	0	0	0
GHCND:USC00415243	LIPAN TX US	284.1	32.51667	-98.05	19830912	9999	9999	0	0	0
GHCND:USC00415243	LIPAN TX US	284.1	32.51667	-98.05	19830913	9999	9999	0	0	0
GHCND:USC00415243	LIPAN TX US	284.1	32.51667	-98.05	19830914	9999	9999	0	0	0



STATION	STATION_NAME	ELEVATION	LATITUDE	LONGITUDE	DATE	DAPR	MDPR	PRCP	SNOW	SNWD
GHCND:USC00415243	LIPAN TX US	284.1	32.51667	-98.05	19830915	9999	9999	0	0	0
GHCND:USC00415243	LIPAN TX US	284.1	32.51667	-98.05	19830916	9999	9999	0	0	0
GHCND:USC00415243	LIPAN TX US	284.1	32.51667	-98.05	19830917	9999	9999	0	0	0
GHCND:USC00415243	LIPAN TX US	284.1	32.51667	-98.05	19830918	9999	9999	0	0	0
GHCND:USC00415243	LIPAN TX US	284.1	32.51667	-98.05	19830919	9999	9999	0	0	0
GHCND:USC00415243	LIPAN TX US	284.1	32.51667	-98.05	19830920	9999	9999	0	0	0
GHCND:USC00415243	LIPAN TX US	284.1	32.51667	-98.05	19830921	9999	9999	0	0	0
GHCND:USC00415243	LIPAN TX US	284.1	32.51667	-98.05	19830922	9999	9999	0	0	0
GHCND:USC00415243	LIPAN TX US	284.1	32.51667	-98.05	19830923	9999	9999	0	0	0
GHCND:USC00415243	LIPAN TX US	284.1	32.51667	-98.05	19830924	9999	9999	0	0	0
GHCND:USC00415243	LIPAN TX US	284.1	32.51667	-98.05	19830925	9999	9999	0	0	0
GHCND:USC00415243	LIPAN TX US	284.1	32.51667	-98.05	19830926	9999	9999	0	0	0
GHCND:USC00415243	LIPAN TX US	284.1	32.51667	-98.05	19830927	9999	9999	0	0	0
GHCND:USC00415243	LIPAN TX US	284.1	32.51667	-98.05	19830928	9999	9999	0	0	0
GHCND:USC00415243	LIPAN TX US	284.1	32.51667	-98.05	19830929	9999	9999	0	0	0
GHCND:USC00415243	LIPAN TX US	284.1	32.51667	-98.05	19830930	9999	9999	0	0	0
GHCND:USC00415243	LIPAN TX US	284.1	32.51667	-98.05	19831001	9999	9999	0	0	0
GHCND:USC00415243	LIPAN TX US	284.1	32.51667	-98.05	19831002	9999	9999	0	0	0
GHCND:USC00415243	LIPAN TX US	284.1	32.51667	-98.05	19831003	9999	9999	0	0	0
GHCND:USC00415243	LIPAN TX US	284.1	32.51667	-98.05	19831004	9999	9999	0	0	0
GHCND:USC00415243	LIPAN TX US	284.1	32.51667	-98.05	19831005	9999	9999	0	0	0
GHCND:USC00415243	LIPAN TX US	284.1	32.51667	-98.05	19831006	9999	9999	203	0	0
GHCND:USC00415243	LIPAN TX US	284.1	32.51667	-98.05	19831007	9999	9999	107	0	0
GHCND:USC00415243	LIPAN TX US	284.1	32.51667	-98.05	19831008	9999	9999	74	0	0
GHCND:USC00415243	LIPAN TX US	284.1	32.51667	-98.05	19831009	9999	9999	10	0	0
GHCND:USC00415243	LIPAN TX US	284.1	32.51667	-98.05	19831010	9999	9999	0	0	0
GHCND:USC00415243	LIPAN TX US	284.1	32.51667	-98.05	19831011	9999	9999	0	0	0
GHCND:USC00415243	LIPAN TX US	284.1	32.51667	-98.05	19831012	9999	9999	0	0	0
GHCND:USC00415243	LIPAN TX US	284.1	32.51667	-98.05	19831013	9999	9999	0	0	0
GHCND:USC00415243	LIPAN TX US	284.1	32.51667	-98.05	19831014	9999	9999	0	0	0
GHCND:USC00415243	LIPAN TX US	284.1	32.51667	-98.05	19831015	9999	9999	0	0	0
GHCND:USC00415243	LIPAN TX US	284.1	32.51667	-98.05	19831016	9999	9999	0	0	0
GHCND:USC00415243	LIPAN TX US	284.1	32.51667	-98.05	19831017	9999	9999	0	0	0
GHCND:USC00415243	LIPAN TX US	284.1	32.51667	-98.05	19831018	9999	9999	0	0	0
GHCND:USC00415243	LIPAN TX US	284.1	32.51667	-98.05	19831019	9999	9999	0	0	0
GHCND:USC00415243	LIPAN TX US	284.1	32.51667	-98.05	19831020	9999	9999	5	0	0
GHCND:USC00415243	LIPAN TX US	284.1	32.51667	-98.05	19831021	9999	9999	18	0	0
GHCND:USC00415243	LIPAN TX US	284.1	32.51667	-98.05	19831022	9999	9999	0	0	0
GHCND:USC00415243	LIPAN TX US	284.1	32.51667	-98.05	19831023	9999	9999	0	0	0
GHCND:USC00415243	LIPAN TX US	284.1	32.51667	-98.05	19831024	9999	9999	0	0	0
GHCND:USC00415243	LIPAN TX US	284.1	32.51667	-98.05	19831025	9999	9999	0	0	0

STATION	STATION_NAME	ELEVATION	LATITUDE	LONGITUDE	DATE	DAPR	MDPR	PRCP	SNOW	SNWD
GHCND:USC00415243	LIPAN TX US	284.1	32.51667	-98.05	19831026	9999	9999	0	0	0
GHCND:USC00415243	LIPAN TX US	284.1	32.51667	-98.05	19831027	9999	9999	0	0	0
GHCND:USC00415243	LIPAN TX US	284.1	32.51667	-98.05	19831028	9999	9999	0	0	0
GHCND:USC00415243	LIPAN TX US	284.1	32.51667	-98.05	19831029	9999	9999	0	0	0
GHCND:USC00415243	LIPAN TX US	284.1	32.51667	-98.05	19831030	9999	9999	0	0	0
GHCND:USC00415243	LIPAN TX US	284.1	32.51667	-98.05	19831031	9999	9999	0	0	0
GHCND:USC00415243	LIPAN TX US	284.1	32.51667	-98.05	19831101	9999	9999	0	0	0
GHCND:USC00415243	LIPAN TX US	284.1	32.51667	-98.05	19831102	9999	9999	0	0	0
GHCND:USC00415243	LIPAN TX US	284.1	32.51667	-98.05	19831103	9999	9999	0	0	0
GHCND:USC00415243	LIPAN TX US	284.1	32.51667	-98.05	19831104	9999	9999	0	0	0
GHCND:USC00415243	LIPAN TX US	284.1	32.51667	-98.05	19831105	9999	9999	193	0	0
GHCND:USC00415243	LIPAN TX US	284.1	32.51667	-98.05	19831106	9999	9999	180	0	0
GHCND:USC00415243	LIPAN TX US	284.1	32.51667	-98.05	19831107	9999	9999	3	0	0
GHCND:USC00415243	LIPAN TX US	284.1	32.51667	-98.05	19831108	9999	9999	0	0	0
GHCND:USC00415243	LIPAN TX US	284.1	32.51667	-98.05	19831109	9999	9999	0	0	0
GHCND:USC00415243	LIPAN TX US	284.1	32.51667	-98.05	19831110	9999	9999	0	0	0
GHCND:USC00415243	LIPAN TX US	284.1	32.51667	-98.05	19831111	9999	9999	0	0	0
GHCND:USC00415243	LIPAN TX US	284.1	32.51667	-98.05	19831112	9999	9999	0	0	0
GHCND:USC00415243	LIPAN TX US	284.1	32.51667	-98.05	19831113	9999	9999	0	0	0
GHCND:USC00415243	LIPAN TX US	284.1	32.51667	-98.05	19831114	9999	9999	0	0	0
GHCND:USC00415243	LIPAN TX US	284.1	32.51667	-98.05	19831115	9999	9999	0	0	0
GHCND:USC00415243	LIPAN TX US	284.1	32.51667	-98.05	19831116	9999	9999	0	0	0
GHCND:USC00415243	LIPAN TX US	284.1	32.51667	-98.05	19831117	9999	9999	0	0	0
GHCND:USC00415243	LIPAN TX US	284.1	32.51667	-98.05	19831118	9999	9999	0	0	0
GHCND:USC00415243	LIPAN TX US	284.1	32.51667	-98.05	19831119	9999	9999	0	0	0
GHCND:USC00415243	LIPAN TX US	284.1	32.51667	-98.05	19831120	9999	9999	0	0	0
GHCND:USC00415243	LIPAN TX US	284.1	32.51667	-98.05	19831121	9999	9999	0	0	0
GHCND:USC00415243	LIPAN TX US	284.1	32.51667	-98.05	19831122	9999	9999	0	0	0
GHCND:USC00415243	LIPAN TX US	284.1	32.51667	-98.05	19831123	9999	9999	43	0	0
GHCND:USC00415243	LIPAN TX US	284.1	32.51667	-98.05	19831124	9999	9999	0	0	0
GHCND:USC00415243	LIPAN TX US	284.1	32.51667	-98.05	19831125	9999	9999	0	0	0
GHCND:USC00415243	LIPAN TX US	284.1	32.51667	-98.05	19831126	9999	9999	0	0	0
GHCND:USC00415243	LIPAN TX US	284.1	32.51667	-98.05	19831127	9999	9999	64	0	0
GHCND:USC00415243	LIPAN TX US	284.1	32.51667	-98.05	19831128	9999	9999	0	0	0
GHCND:USC00415243	LIPAN TX US	284.1	32.51667	-98.05	19831129	9999	9999	0	0	0
GHCND:USC00415243	LIPAN TX US	284.1	32.51667	-98.05	19831130	9999	9999	0	0	0
GHCND:USC00415243	LIPAN TX US	284.1	32.51667	-98.05	19831201	9999	9999	0	0	0
GHCND:USC00415243	LIPAN TX US	284.1	32.51667	-98.05	19831202	9999	9999	8	0	0
GHCND:USC00415243	LIPAN TX US	284.1	32.51667	-98.05	19831203	9999	9999	15	0	0
GHCND:USC00415243	LIPAN TX US	284.1	32.51667	-98.05	19831204	9999	9999	0	0	0
GHCND:USC00415243	LIPAN TX US	284.1	32.51667	-98.05	19831205	9999	9999	0	0	0

STATION	STATION_NAME	ELEVATION	LATITUDE	LONGITUDE	DATE	DAPR	MDPR	PRCP	SNOW	SNWD
GHCND:USC00415243	LIPAN TX US	284.1	32.51667	-98.05	19831206	9999	9999	0	0	0
GHCND:USC00415243	LIPAN TX US	284.1	32.51667	-98.05	19831207	9999	9999	0	0	0
GHCND:USC00415243	LIPAN TX US	284.1	32.51667	-98.05	19831208	9999	9999	0	0	0
GHCND:USC00415243	LIPAN TX US	284.1	32.51667	-98.05	19831209	9999	9999	0	0	0
GHCND:USC00415243	LIPAN TX US	284.1	32.51667	-98.05	19831210	9999	9999	0	0	0
GHCND:USC00415243	LIPAN TX US	284.1	32.51667	-98.05	19831211	9999	9999	0	0	0
GHCND:USC00415243	LIPAN TX US	284.1	32.51667	-98.05	19831212	9999	9999	0	0	0
GHCND:USC00415243	LIPAN TX US	284.1	32.51667	-98.05	19831213	9999	9999	0	0	0
GHCND:USC00415243	LIPAN TX US	284.1	32.51667	-98.05	19831214	9999	9999	0	0	0
GHCND:USC00415243	LIPAN TX US	284.1	32.51667	-98.05	19831215	9999	9999	0	0	0
GHCND:USC00415243	LIPAN TX US	284.1	32.51667	-98.05	19831216	9999	9999	69	76	76
GHCND:USC00415243	LIPAN TX US	284.1	32.51667	-98.05	19831217	9999	9999	0	0	0
GHCND:USC00415243	LIPAN TX US	284.1	32.51667	-98.05	19831218	9999	9999	0	0	0
GHCND:USC00415243	LIPAN TX US	284.1	32.51667	-98.05	19831219	9999	9999	3	0	0
GHCND:USC00415243	LIPAN TX US	284.1	32.51667	-98.05	19831220	9999	9999	0	0	0
GHCND:USC00415243	LIPAN TX US	284.1	32.51667	-98.05	19831221	9999	9999	18	0	0
GHCND:USC00415243	LIPAN TX US	284.1	32.51667	-98.05	19831222	9999	9999	0	0	0
GHCND:USC00415243	LIPAN TX US	284.1	32.51667	-98.05	19831223	9999	9999	0	0	0
GHCND:USC00415243	LIPAN TX US	284.1	32.51667	-98.05	19831224	9999	9999	0	0	0
GHCND:USC00415243	LIPAN TX US	284.1	32.51667	-98.05	19831225	9999	9999	0	0	0
GHCND:USC00415243	LIPAN TX US	284.1	32.51667	-98.05	19831226	9999	9999	0	0	0
GHCND:USC00415243	LIPAN TX US	284.1	32.51667	-98.05	19831227	9999	9999	0	0	0
GHCND:USC00415243	LIPAN TX US	284.1	32.51667	-98.05	19831228	9999	9999	10	0	0
GHCND:USC00415243	LIPAN TX US	284.1	32.51667	-98.05	19831229	9999	9999	5	0	0
GHCND:USC00415243	LIPAN TX US	284.1	32.51667	-98.05	19831230	9999	9999	0	0	0
GHCND:USC00415243	LIPAN TX US	284.1	32.51667	-98.05	19831231	9999	9999	0	0	0
GHCND:USC00415243	LIPAN TX US	284.1	32.51667	-98.05	19840101	9999	9999	0	0	0
GHCND:USC00415243	LIPAN TX US	284.1	32.51667	-98.05	19840102	9999	9999	0	0	0
GHCND:USC00415243	LIPAN TX US	284.1	32.51667	-98.05	19840103	9999	9999	0	0	0
GHCND:USC00415243	LIPAN TX US	284.1	32.51667	-98.05	19840104	9999	9999	0	0	0
GHCND:USC00415243	LIPAN TX US	284.1	32.51667	-98.05	19840105	9999	9999	0	0	0
GHCND:USC00415243	LIPAN TX US	284.1	32.51667	-98.05	19840106	9999	9999	0	0	0
GHCND:USC00415243	LIPAN TX US	284.1	32.51667	-98.05	19840107	9999	9999	0	0	0
GHCND:USC00415243	LIPAN TX US	284.1	32.51667	-98.05	19840108	9999	9999	0	0	0
GHCND:USC00415243	LIPAN TX US	284.1	32.51667	-98.05	19840109	9999	9999	130	0	0
GHCND:USC00415243	LIPAN TX US	284.1	32.51667	-98.05	19840110	9999	9999	23	0	0
GHCND:USC00415243	LIPAN TX US	284.1	32.51667	-98.05	19840111	9999	9999	0	0	0
GHCND:USC00415243	LIPAN TX US	284.1	32.51667	-98.05	19840112	9999	9999	0	0	0
GHCND:USC00415243	LIPAN TX US	284.1	32.51667	-98.05	19840113	9999	9999	0	0	0
GHCND:USC00415243	LIPAN TX US	284.1	32.51667	-98.05	19840114	9999	9999	0	0	0
GHCND:USC00415243	LIPAN TX US	284.1	32.51667	-98.05	19840115	9999	9999	0	0	0

STATION	STATION_NAME	ELEVATION	LATITUDE	LONGITUDE	DATE	DAPR	MDPR	PRCP	SNOW	SNWD
GHCND:USC00415243	LIPAN TX US	284.1	32.51667	-98.05	19840116	9999	9999	0	0	0
GHCND:USC00415243	LIPAN TX US	284.1	32.51667	-98.05	19840117	9999	9999	0	0	0
GHCND:USC00415243	LIPAN TX US	284.1	32.51667	-98.05	19840118	9999	9999	0	0	0
GHCND:USC00415243	LIPAN TX US	284.1	32.51667	-98.05	19840119	9999	9999	0	0	0
GHCND:USC00415243	LIPAN TX US	284.1	32.51667	-98.05	19840120	9999	9999	0	0	0
GHCND:USC00415243	LIPAN TX US	284.1	32.51667	-98.05	19840121	9999	9999	0	0	0
GHCND:USC00415243	LIPAN TX US	284.1	32.51667	-98.05	19840122	9999	9999	0	0	0
GHCND:USC00415243	LIPAN TX US	284.1	32.51667	-98.05	19840123	9999	9999	0	0	0
GHCND:USC00415243	LIPAN TX US	284.1	32.51667	-98.05	19840124	9999	9999	0	0	0
GHCND:USC00415243	LIPAN TX US	284.1	32.51667	-98.05	19840125	9999	9999	0	0	0
GHCND:USC00415243	LIPAN TX US	284.1	32.51667	-98.05	19840126	9999	9999	0	0	0
GHCND:USC00415243	LIPAN TX US	284.1	32.51667	-98.05	19840127	9999	9999	0	0	0
GHCND:USC00415243	LIPAN TX US	284.1	32.51667	-98.05	19840128	9999	9999	0	0	0
GHCND:USC00415243	LIPAN TX US	284.1	32.51667	-98.05	19840129	9999	9999	0	0	0
GHCND:USC00415243	LIPAN TX US	284.1	32.51667	-98.05	19840130	9999	9999	0	0	0
GHCND:USC00415243	LIPAN TX US	284.1	32.51667	-98.05	19840131	9999	9999	0	0	0
GHCND:USC00415243	LIPAN TX US	284.1	32.51667	-98.05	19840201	9999	9999	0	0	9999
GHCND:USC00415243	LIPAN TX US	284.1	32.51667	-98.05	19840202	9999	9999	0	0	9999
GHCND:USC00415243	LIPAN TX US	284.1	32.51667	-98.05	19840203	9999	9999	0	0	9999
GHCND:USC00415243	LIPAN TX US	284.1	32.51667	-98.05	19840204	9999	9999	0	0	9999
GHCND:USC00415243	LIPAN TX US	284.1	32.51667	-98.05	19840205	9999	9999	0	0	9999
GHCND:USC00415243	LIPAN TX US	284.1	32.51667	-98.05	19840206	9999	9999	0	0	9999
GHCND:USC00415243	LIPAN TX US	284.1	32.51667	-98.05	19840207	9999	9999	0	0	9999
GHCND:USC00415243	LIPAN TX US	284.1	32.51667	-98.05	19840208	9999	9999	0	0	9999
GHCND:USC00415243	LIPAN TX US	284.1	32.51667	-98.05	19840209	9999	9999	114	0	9999
GHCND:USC00415243	LIPAN TX US	284.1	32.51667	-98.05	19840210	9999	9999	0	0	9999
GHCND:USC00415243	LIPAN TX US	284.1	32.51667	-98.05	19840211	9999	9999	0	0	9999
GHCND:USC00415243	LIPAN TX US	284.1	32.51667	-98.05	19840212	9999	9999	38	0	9999
GHCND:USC00415243	LIPAN TX US	284.1	32.51667	-98.05	19840213	9999	9999	0	0	9999
GHCND:USC00415243	LIPAN TX US	284.1	32.51667	-98.05	19840214	9999	9999	0	0	9999
GHCND:USC00415243	LIPAN TX US	284.1	32.51667	-98.05	19840215	9999	9999	0	0	9999
GHCND:USC00415243	LIPAN TX US	284.1	32.51667	-98.05	19840216	9999	9999	0	0	9999
GHCND:USC00415243	LIPAN TX US	284.1	32.51667	-98.05	19840217	9999	9999	0	0	9999
GHCND:USC00415243	LIPAN TX US	284.1	32.51667	-98.05	19840218	9999	9999	97	0	9999
GHCND:USC00415243	LIPAN TX US	284.1	32.51667	-98.05	19840219	9999	9999	0	0	9999
GHCND:USC00415243	LIPAN TX US	284.1	32.51667	-98.05	19840220	9999	9999	0	0	9999
GHCND:USC00415243	LIPAN TX US	284.1	32.51667	-98.05	19840221	9999	9999	0	0	9999
GHCND:USC00415243	LIPAN TX US	284.1	32.51667	-98.05	19840222	9999	9999	0	0	9999
GHCND:USC00415243	LIPAN TX US	284.1	32.51667	-98.05	19840223	9999	9999	0	0	9999
GHCND:USC00415243	LIPAN TX US	284.1	32.51667	-98.05	19840224	9999	9999	0	0	9999
GHCND:USC00415243	LIPAN TX US	284.1	32.51667	-98.05	19840225	9999	9999	0	0	9999

STATION	STATION_NAME	ELEVATION	LATITUDE	LONGITUDE	DATE	DAPR	MDPR	PRCP	SNOW	SNWD
GHCND:USC00415243	LIPAN TX US	284.1	32.51667	-98.05	19840226	9999	9999	0	0	9999
GHCND:USC00415243	LIPAN TX US	284.1	32.51667	-98.05	19840227	9999	9999	163	0	9999
GHCND:USC00415243	LIPAN TX US	284.1	32.51667	-98.05	19840228	9999	9999	0	0	9999
GHCND:USC00415243	LIPAN TX US	284.1	32.51667	-98.05	19840229	9999	9999	0	0	9999
GHCND:USC00415243	LIPAN TX US	284.1	32.51667	-98.05	19840301	9999	9999	0	0	9999
GHCND:USC00415243	LIPAN TX US	284.1	32.51667	-98.05	19840302	9999	9999	0	0	9999
GHCND:USC00415243	LIPAN TX US	284.1	32.51667	-98.05	19840303	9999	9999	0	0	9999
GHCND:USC00415243	LIPAN TX US	284.1	32.51667	-98.05	19840304	9999	9999	0	0	9999
GHCND:USC00415243	LIPAN TX US	284.1	32.51667	-98.05	19840305	9999	9999	0	0	9999
GHCND:USC00415243	LIPAN TX US	284.1	32.51667	-98.05	19840306	9999	9999	0	0	9999
GHCND:USC00415243	LIPAN TX US	284.1	32.51667	-98.05	19840307	9999	9999	0	0	9999
GHCND:USC00415243	LIPAN TX US	284.1	32.51667	-98.05	19840308	9999	9999	0	0	9999
GHCND:USC00415243	LIPAN TX US	284.1	32.51667	-98.05	19840309	9999	9999	0	0	9999
GHCND:USC00415243	LIPAN TX US	284.1	32.51667	-98.05	19840310	9999	9999	135	9999	9999
GHCND:USC00415243	LIPAN TX US	284.1	32.51667	-98.05	19840311	9999	9999	89	0	9999
GHCND:USC00415243	LIPAN TX US	284.1	32.51667	-98.05	19840312	9999	9999	206	0	9999
GHCND:USC00415243	LIPAN TX US	284.1	32.51667	-98.05	19840313	9999	9999	0	0	9999
GHCND:USC00415243	LIPAN TX US	284.1	32.51667	-98.05	19840314	9999	9999	0	0	9999
GHCND:USC00415243	LIPAN TX US	284.1	32.51667	-98.05	19840315	9999	9999	0	0	9999
GHCND:USC00415243	LIPAN TX US	284.1	32.51667	-98.05	19840316	9999	9999	0	0	9999
GHCND:USC00415243	LIPAN TX US	284.1	32.51667	-98.05	19840317	9999	9999	0	0	9999
GHCND:USC00415243	LIPAN TX US	284.1	32.51667	-98.05	19840318	9999	9999	0	0	9999
GHCND:USC00415243	LIPAN TX US	284.1	32.51667	-98.05	19840319	9999	9999	66	0	9999
GHCND:USC00415243	LIPAN TX US	284.1	32.51667	-98.05	19840320	9999	9999	0	0	9999
GHCND:USC00415243	LIPAN TX US	284.1	32.51667	-98.05	19840321	9999	9999	0	0	9999
GHCND:USC00415243	LIPAN TX US	284.1	32.51667	-98.05	19840322	9999	9999	0	0	9999
GHCND:USC00415243	LIPAN TX US	284.1	32.51667	-98.05	19840323	9999	9999	432	0	9999
GHCND:USC00415243	LIPAN TX US	284.1	32.51667	-98.05	19840324	9999	9999	43	0	9999
GHCND:USC00415243	LIPAN TX US	284.1	32.51667	-98.05	19840325	9999	9999	0	0	9999
GHCND:USC00415243	LIPAN TX US	284.1	32.51667	-98.05	19840326	9999	9999	0	0	9999
GHCND:USC00415243	LIPAN TX US	284.1	32.51667	-98.05	19840327	9999	9999	0	0	9999
GHCND:USC00415243	LIPAN TX US	284.1	32.51667	-98.05	19840328	9999	9999	0	0	9999
GHCND:USC00415243	LIPAN TX US	284.1	32.51667	-98.05	19840329	9999	9999	0	0	9999
GHCND:USC00415243	LIPAN TX US	284.1	32.51667	-98.05	19840330	9999	9999	0	0	9999
GHCND:USC00415243	LIPAN TX US	284.1	32.51667	-98.05	19840331	9999	9999	5	0	9999
GHCND:USC00415243	LIPAN TX US	284.1	32.51667	-98.05	19840401	9999	9999	5	0	0
GHCND:USC00415243	LIPAN TX US	284.1	32.51667	-98.05	19840402	9999	9999	25	0	0
GHCND:USC00415243	LIPAN TX US	284.1	32.51667	-98.05	19840403	9999	9999	81	0	0
GHCND:USC00415243	LIPAN TX US	284.1	32.51667	-98.05	19840404	9999	9999	0	0	0
GHCND:USC00415243	LIPAN TX US	284.1	32.51667	-98.05	19840405	9999	9999	0	0	0
GHCND:USC00415243	LIPAN TX US	284.1	32.51667	-98.05	19840406	9999	9999	0	0	0

STATION	STATION_NAME	ELEVATION	LATITUDE	LONGITUDE	DATE	DAPR	MDPR	PRCP	SNOW	SNWD
GHCND:USC00415243	LIPAN TX US	284.1	32.51667	-98.05	19840407	9999	9999	0	0	0
GHCND:USC00415243	LIPAN TX US	284.1	32.51667	-98.05	19840408	9999	9999	145	0	0
GHCND:USC00415243	LIPAN TX US	284.1	32.51667	-98.05	19840409	9999	9999	0	0	0
GHCND:USC00415243	LIPAN TX US	284.1	32.51667	-98.05	19840410	9999	9999	0	0	0
GHCND:USC00415243	LIPAN TX US	284.1	32.51667	-98.05	19840411	9999	9999	0	0	0
GHCND:USC00415243	LIPAN TX US	284.1	32.51667	-98.05	19840412	9999	9999	0	0	0
GHCND:USC00415243	LIPAN TX US	284.1	32.51667	-98.05	19840413	9999	9999	0	0	0
GHCND:USC00415243	LIPAN TX US	284.1	32.51667	-98.05	19840414	9999	9999	0	0	0
GHCND:USC00415243	LIPAN TX US	284.1	32.51667	-98.05	19840415	9999	9999	0	0	0
GHCND:USC00415243	LIPAN TX US	284.1	32.51667	-98.05	19840416	9999	9999	0	0	0
GHCND:USC00415243	LIPAN TX US	284.1	32.51667	-98.05	19840417	9999	9999	0	0	0
GHCND:USC00415243	LIPAN TX US	284.1	32.51667	-98.05	19840418	9999	9999	0	0	0
GHCND:USC00415243	LIPAN TX US	284.1	32.51667	-98.05	19840419	9999	9999	0	0	0
GHCND:USC00415243	LIPAN TX US	284.1	32.51667	-98.05	19840420	9999	9999	0	0	0
GHCND:USC00415243	LIPAN TX US	284.1	32.51667	-98.05	19840421	9999	9999	0	0	0
GHCND:USC00415243	LIPAN TX US	284.1	32.51667	-98.05	19840422	9999	9999	0	0	0
GHCND:USC00415243	LIPAN TX US	284.1	32.51667	-98.05	19840423	9999	9999	0	0	0
GHCND:USC00415243	LIPAN TX US	284.1	32.51667	-98.05	19840424	9999	9999	0	0	0
GHCND:USC00415243	LIPAN TX US	284.1	32.51667	-98.05	19840425	9999	9999	0	0	0
GHCND:USC00415243	LIPAN TX US	284.1	32.51667	-98.05	19840426	9999	9999	0	0	0
GHCND:USC00415243	LIPAN TX US	284.1	32.51667	-98.05	19840427	9999	9999	0	0	0
GHCND:USC00415243	LIPAN TX US	284.1	32.51667	-98.05	19840428	9999	9999	0	0	0
GHCND:USC00415243	LIPAN TX US	284.1	32.51667	-98.05	19840429	9999	9999	64	0	0
GHCND:USC00415243	LIPAN TX US	284.1	32.51667	-98.05	19840430	9999	9999	0	0	0
GHCND:USC00415243	LIPAN TX US	284.1	32.51667	-98.05	19840501	9999	9999	0	0	0
GHCND:USC00415243	LIPAN TX US	284.1	32.51667	-98.05	19840502	9999	9999	152	0	0
GHCND:USC00415243	LIPAN TX US	284.1	32.51667	-98.05	19840503	9999	9999	0	0	0
GHCND:USC00415243	LIPAN TX US	284.1	32.51667	-98.05	19840504	9999	9999	0	0	0
GHCND:USC00415243	LIPAN TX US	284.1	32.51667	-98.05	19840505	9999	9999	0	0	0
GHCND:USC00415243	LIPAN TX US	284.1	32.51667	-98.05	19840506	9999	9999	0	0	0
GHCND:USC00415243	LIPAN TX US	284.1	32.51667	-98.05	19840507	9999	9999	0	0	0
GHCND:USC00415243	LIPAN TX US	284.1	32.51667	-98.05	19840508	9999	9999	0	0	0
GHCND:USC00415243	LIPAN TX US	284.1	32.51667	-98.05	19840509	9999	9999	0	0	0
GHCND:USC00415243	LIPAN TX US	284.1	32.51667	-98.05	19840510	9999	9999	0	0	0
GHCND:USC00415243	LIPAN TX US	284.1	32.51667	-98.05	19840511	9999	9999	0	0	0
GHCND:USC00415243	LIPAN TX US	284.1	32.51667	-98.05	19840512	9999	9999	0	0	0
GHCND:USC00415243	LIPAN TX US	284.1	32.51667	-98.05	19840513	9999	9999	0	0	0
GHCND:USC00415243	LIPAN TX US	284.1	32.51667	-98.05	19840514	9999	9999	0	0	0
GHCND:USC00415243	LIPAN TX US	284.1	32.51667	-98.05	19840515	9999	9999	0	0	0
GHCND:USC00415243	LIPAN TX US	284.1	32.51667	-98.05	19840516	9999	9999	0	0	0
GHCND:USC00415243	LIPAN TX US	284.1	32.51667	-98.05	19840517	9999	9999	0	0	0

STATION	STATION_NAME	ELEVATION	LATITUDE	LONGITUDE	DATE	DAPR	MDPR	PRCP	SNOW	SNWD
GHCND:USC00415243	LIPAN TX US	284.1	32.51667	-98.05	19840518	9999	9999	0	0	0
GHCND:USC00415243	LIPAN TX US	284.1	32.51667	-98.05	19840519	9999	9999	76	0	0
GHCND:USC00415243	LIPAN TX US	284.1	32.51667	-98.05	19840520	9999	9999	279	0	0
GHCND:USC00415243	LIPAN TX US	284.1	32.51667	-98.05	19840521	9999	9999	0	0	0
GHCND:USC00415243	LIPAN TX US	284.1	32.51667	-98.05	19840522	9999	9999	0	0	0
GHCND:USC00415243	LIPAN TX US	284.1	32.51667	-98.05	19840523	9999	9999	0	0	0
GHCND:USC00415243	LIPAN TX US	284.1	32.51667	-98.05	19840524	9999	9999	74	0	0
GHCND:USC00415243	LIPAN TX US	284.1	32.51667	-98.05	19840525	9999	9999	0	0	0
GHCND:USC00415243	LIPAN TX US	284.1	32.51667	-98.05	19840526	9999	9999	0	0	0
GHCND:USC00415243	LIPAN TX US	284.1	32.51667	-98.05	19840527	9999	9999	0	0	0
GHCND:USC00415243	LIPAN TX US	284.1	32.51667	-98.05	19840528	9999	9999	20	0	0
GHCND:USC00415243	LIPAN TX US	284.1	32.51667	-98.05	19840529	9999	9999	0	0	0
GHCND:USC00415243	LIPAN TX US	284.1	32.51667	-98.05	19840530	9999	9999	0	0	0
GHCND:USC00415243	LIPAN TX US	284.1	32.51667	-98.05	19840531	9999	9999	0	0	0
GHCND:USC00415243	LIPAN TX US	284.1	32.51667	-98.05	19840601	9999	9999	0	0	0
GHCND:USC00415243	LIPAN TX US	284.1	32.51667	-98.05	19840602	9999	9999	0	0	0
GHCND:USC00415243	LIPAN TX US	284.1	32.51667	-98.05	19840603	9999	9999	0	0	0
GHCND:USC00415243	LIPAN TX US	284.1	32.51667	-98.05	19840604	9999	9999	0	0	0
GHCND:USC00415243	LIPAN TX US	284.1	32.51667	-98.05	19840605	9999	9999	0	0	0
GHCND:USC00415243	LIPAN TX US	284.1	32.51667	-98.05	19840606	9999	9999	752	0	0
GHCND:USC00415243	LIPAN TX US	284.1	32.51667	-98.05	19840607	9999	9999	10	0	0
GHCND:USC00415243	LIPAN TX US	284.1	32.51667	-98.05	19840608	9999	9999	0	0	0
GHCND:USC00415243	LIPAN TX US	284.1	32.51667	-98.05	19840609	9999	9999	0	0	0
GHCND:USC00415243	LIPAN TX US	284.1	32.51667	-98.05	19840610	9999	9999	0	0	0
GHCND:USC00415243	LIPAN TX US	284.1	32.51667	-98.05	19840611	9999	9999	0	0	0
GHCND:USC00415243	LIPAN TX US	284.1	32.51667	-98.05	19840612	9999	9999	0	0	0
GHCND:USC00415243	LIPAN TX US	284.1	32.51667	-98.05	19840613	9999	9999	0	0	0
GHCND:USC00415243	LIPAN TX US	284.1	32.51667	-98.05	19840614	9999	9999	0	0	0
GHCND:USC00415243	LIPAN TX US	284.1	32.51667	-98.05	19840615	9999	9999	0	0	0
GHCND:USC00415243	LIPAN TX US	284.1	32.51667	-98.05	19840616	9999	9999	0	0	0
GHCND:USC00415243	LIPAN TX US	284.1	32.51667	-98.05	19840617	9999	9999	0	0	0
GHCND:USC00415243	LIPAN TX US	284.1	32.51667	-98.05	19840618	9999	9999	0	0	0
GHCND:USC00415243	LIPAN TX US	284.1	32.51667	-98.05	19840619	9999	9999	0	0	0
GHCND:USC00415243	LIPAN TX US	284.1	32.51667	-98.05	19840620	9999	9999	0	0	0
GHCND:USC00415243	LIPAN TX US	284.1	32.51667	-98.05	19840621	9999	9999	0	0	0
GHCND:USC00415243	LIPAN TX US	284.1	32.51667	-98.05	19840622	9999	9999	0	0	0
GHCND:USC00415243	LIPAN TX US	284.1	32.51667	-98.05	19840623	9999	9999	0	0	0
GHCND:USC00415243	LIPAN TX US	284.1	32.51667	-98.05	19840624	9999	9999	0	0	0
GHCND:USC00415243	LIPAN TX US	284.1	32.51667	-98.05	19840625	9999	9999	0	0	0
GHCND:USC00415243	LIPAN TX US	284.1	32.51667	-98.05	19840626	9999	9999	0	0	0
GHCND:USC00415243	LIPAN TX US	284.1	32.51667	-98.05	19840627	9999	9999	114	0	0

STATION	STATION_NAME	ELEVATION	LATITUDE	LONGITUDE	DATE	DAPR	MDPR	PRCP	SNOW	SNWD
GHCND:USC00415243	LIPAN TX US	284.1	32.51667	-98.05	19840628	9999	9999	0	0	0
GHCND:USC00415243	LIPAN TX US	284.1	32.51667	-98.05	19840629	9999	9999	8	0	0
GHCND:USC00415243	LIPAN TX US	284.1	32.51667	-98.05	19840630	9999	9999	0	0	0
GHCND:USC00415243	LIPAN TX US	284.1	32.51667	-98.05	19840701	9999	9999	0	0	0
GHCND:USC00415243	LIPAN TX US	284.1	32.51667	-98.05	19840702	9999	9999	0	0	0
GHCND:USC00415243	LIPAN TX US	284.1	32.51667	-98.05	19840703	9999	9999	0	0	0
GHCND:USC00415243	LIPAN TX US	284.1	32.51667	-98.05	19840704	9999	9999	0	0	0
GHCND:USC00415243	LIPAN TX US	284.1	32.51667	-98.05	19840705	9999	9999	0	0	0
GHCND:USC00415243	LIPAN TX US	284.1	32.51667	-98.05	19840706	9999	9999	0	0	0
GHCND:USC00415243	LIPAN TX US	284.1	32.51667	-98.05	19840707	9999	9999	0	0	0
GHCND:USC00415243	LIPAN TX US	284.1	32.51667	-98.05	19840708	9999	9999	0	0	0
GHCND:USC00415243	LIPAN TX US	284.1	32.51667	-98.05	19840709	9999	9999	0	0	0
GHCND:USC00415243	LIPAN TX US	284.1	32.51667	-98.05	19840710	9999	9999	0	0	0
GHCND:USC00415243	LIPAN TX US	284.1	32.51667	-98.05	19840711	9999	9999	0	0	0
GHCND:USC00415243	LIPAN TX US	284.1	32.51667	-98.05	19840712	9999	9999	41	0	0
GHCND:USC00415243	LIPAN TX US	284.1	32.51667	-98.05	19840713	9999	9999	18	0	0
GHCND:USC00415243	LIPAN TX US	284.1	32.51667	-98.05	19840714	9999	9999	0	0	0
GHCND:USC00415243	LIPAN TX US	284.1	32.51667	-98.05	19840715	9999	9999	0	0	0
GHCND:USC00415243	LIPAN TX US	284.1	32.51667	-98.05	19840716	9999	9999	0	0	0
GHCND:USC00415243	LIPAN TX US	284.1	32.51667	-98.05	19840717	9999	9999	0	0	0
GHCND:USC00415243	LIPAN TX US	284.1	32.51667	-98.05	19840718	9999	9999	229	0	0
GHCND:USC00415243	LIPAN TX US	284.1	32.51667	-98.05	19840719	9999	9999	0	0	0
GHCND:USC00415243	LIPAN TX US	284.1	32.51667	-98.05	19840720	9999	9999	0	0	0
GHCND:USC00415243	LIPAN TX US	284.1	32.51667	-98.05	19840721	9999	9999	0	0	0
GHCND:USC00415243	LIPAN TX US	284.1	32.51667	-98.05	19840722	9999	9999	0	0	0
GHCND:USC00415243	LIPAN TX US	284.1	32.51667	-98.05	19840723	9999	9999	0	0	0
GHCND:USC00415243	LIPAN TX US	284.1	32.51667	-98.05	19840724	9999	9999	13	0	0
GHCND:USC00415243	LIPAN TX US	284.1	32.51667	-98.05	19840725	9999	9999	0	0	0
GHCND:USC00415243	LIPAN TX US	284.1	32.51667	-98.05	19840726	9999	9999	0	0	0
GHCND:USC00415243	LIPAN TX US	284.1	32.51667	-98.05	19840727	9999	9999	0	0	0
GHCND:USC00415243	LIPAN TX US	284.1	32.51667	-98.05	19840728	9999	9999	8	0	0
GHCND:USC00415243	LIPAN TX US	284.1	32.51667	-98.05	19840729	9999	9999	0	0	0
GHCND:USC00415243	LIPAN TX US	284.1	32.51667	-98.05	19840730	9999	9999	0	0	0
GHCND:USC00415243	LIPAN TX US	284.1	32.51667	-98.05	19840731	9999	9999	0	0	0
GHCND:USC00415243	LIPAN TX US	284.1	32.51667	-98.05	19840801	9999	9999	0	0	0
GHCND:USC00415243	LIPAN TX US	284.1	32.51667	-98.05	19840802	9999	9999	0	0	0
GHCND:USC00415243	LIPAN TX US	284.1	32.51667	-98.05	19840803	9999	9999	0	0	0
GHCND:USC00415243	LIPAN TX US	284.1	32.51667	-98.05	19840804	9999	9999	0	0	0
GHCND:USC00415243	LIPAN TX US	284.1	32.51667	-98.05	19840805	9999	9999	69	0	0
GHCND:USC00415243	LIPAN TX US	284.1	32.51667	-98.05	19840806	9999	9999	0	0	0
GHCND:USC00415243	LIPAN TX US	284.1	32.51667	-98.05	19840807	9999	9999	0	0	0



STATION	STATION_NAME	ELEVATION	LATITUDE	LONGITUDE	DATE	DAPR	MDPR	PRCP	SNOW	SNWD
GHCND:USC00415243	LIPAN TX US	284.1	32.51667	-98.05	19840808	9999	9999	0	0	0
GHCND:USC00415243	LIPAN TX US	284.1	32.51667	-98.05	19840809	9999	9999	0	0	0
GHCND:USC00415243	LIPAN TX US	284.1	32.51667	-98.05	19840810	9999	9999	8	0	0
GHCND:USC00415243	LIPAN TX US	284.1	32.51667	-98.05	19840811	9999	9999	0	0	0
GHCND:USC00415243	LIPAN TX US	284.1	32.51667	-98.05	19840812	9999	9999	0	0	0
GHCND:USC00415243	LIPAN TX US	284.1	32.51667	-98.05	19840813	9999	9999	10	0	0
GHCND:USC00415243	LIPAN TX US	284.1	32.51667	-98.05	19840814	9999	9999	0	0	0
GHCND:USC00415243	LIPAN TX US	284.1	32.51667	-98.05	19840815	9999	9999	0	0	0
GHCND:USC00415243	LIPAN TX US	284.1	32.51667	-98.05	19840816	9999	9999	0	0	0
GHCND:USC00415243	LIPAN TX US	284.1	32.51667	-98.05	19840817	9999	9999	0	0	0
GHCND:USC00415243	LIPAN TX US	284.1	32.51667	-98.05	19840818	9999	9999	0	0	0
GHCND:USC00415243	LIPAN TX US	284.1	32.51667	-98.05	19840819	9999	9999	0	0	0
GHCND:USC00415243	LIPAN TX US	284.1	32.51667	-98.05	19840820	9999	9999	305	0	0
GHCND:USC00415243	LIPAN TX US	284.1	32.51667	-98.05	19840821	9999	9999	0	0	0
GHCND:USC00415243	LIPAN TX US	284.1	32.51667	-98.05	19840822	9999	9999	0	0	0
GHCND:USC00415243	LIPAN TX US	284.1	32.51667	-98.05	19840823	9999	9999	0	0	0
GHCND:USC00415243	LIPAN TX US	284.1	32.51667	-98.05	19840824	9999	9999	0	0	0
GHCND:USC00415243	LIPAN TX US	284.1	32.51667	-98.05	19840825	9999	9999	0	0	0
GHCND:USC00415243	LIPAN TX US	284.1	32.51667	-98.05	19840826	9999	9999	0	0	0
GHCND:USC00415243	LIPAN TX US	284.1	32.51667	-98.05	19840827	9999	9999	0	0	0
GHCND:USC00415243	LIPAN TX US	284.1	32.51667	-98.05	19840828	9999	9999	0	0	0
GHCND:USC00415243	LIPAN TX US	284.1	32.51667	-98.05	19840829	9999	9999	0	0	0
GHCND:USC00415243	LIPAN TX US	284.1	32.51667	-98.05	19840830	9999	9999	259	0	0
GHCND:USC00415243	LIPAN TX US	284.1	32.51667	-98.05	19840831	9999	9999	43	0	0
GHCND:USC00415243	LIPAN TX US	284.1	32.51667	-98.05	19840901	9999	9999	0	0	0
GHCND:USC00415243	LIPAN TX US	284.1	32.51667	-98.05	19840902	9999	9999	0	0	0
GHCND:USC00415243	LIPAN TX US	284.1	32.51667	-98.05	19840903	9999	9999	3	0	0
GHCND:USC00415243	LIPAN TX US	284.1	32.51667	-98.05	19840904	9999	9999	0	0	0
GHCND:USC00415243	LIPAN TX US	284.1	32.51667	-98.05	19840905	9999	9999	0	0	0
GHCND:USC00415243	LIPAN TX US	284.1	32.51667	-98.05	19840906	9999	9999	0	0	0
GHCND:USC00415243	LIPAN TX US	284.1	32.51667	-98.05	19840907	9999	9999	0	0	0
GHCND:USC00415243	LIPAN TX US	284.1	32.51667	-98.05	19840908	9999	9999	0	0	0
GHCND:USC00415243	LIPAN TX US	284.1	32.51667	-98.05	19840909	9999	9999	0	0	0
GHCND:USC00415243	LIPAN TX US	284.1	32.51667	-98.05	19840910	9999	9999	0	0	0
GHCND:USC00415243	LIPAN TX US	284.1	32.51667	-98.05	19840911	9999	9999	0	0	0
GHCND:USC00415243	LIPAN TX US	284.1	32.51667	-98.05	19840912	9999	9999	0	0	0
GHCND:USC00415243	LIPAN TX US	284.1	32.51667	-98.05	19840913	9999	9999	0	0	0
GHCND:USC00415243	LIPAN TX US	284.1	32.51667	-98.05	19840914	9999	9999	0	0	0
GHCND:USC00415243	LIPAN TX US	284.1	32.51667	-98.05	19840915	9999	9999	0	0	0
GHCND:USC00415243	LIPAN TX US	284.1	32.51667	-98.05	19840916	9999	9999	0	0	0
GHCND:USC00415243	LIPAN TX US	284.1	32.51667	-98.05	19840917	9999	9999	0	0	0

STATION	STATION_NAME	ELEVATION	LATITUDE	LONGITUDE	DATE	DAPR	MDPR	PRCP	SNOW	SNWD
GHCND:USC00415243	LIPAN TX US	284.1	32.51667	-98.05	19840918	9999	9999	0	0	0
GHCND:USC00415243	LIPAN TX US	284.1	32.51667	-98.05	19840919	9999	9999	0	0	0
GHCND:USC00415243	LIPAN TX US	284.1	32.51667	-98.05	19840920	9999	9999	0	0	0
GHCND:USC00415243	LIPAN TX US	284.1	32.51667	-98.05	19840921	9999	9999	13	0	0
GHCND:USC00415243	LIPAN TX US	284.1	32.51667	-98.05	19840922	9999	9999	8	0	0
GHCND:USC00415243	LIPAN TX US	284.1	32.51667	-98.05	19840923	9999	9999	0	0	0
GHCND:USC00415243	LIPAN TX US	284.1	32.51667	-98.05	19840924	9999	9999	0	0	0
GHCND:USC00415243	LIPAN TX US	284.1	32.51667	-98.05	19840925	9999	9999	0	0	0
GHCND:USC00415243	LIPAN TX US	284.1	32.51667	-98.05	19840926	9999	9999	5	0	0
GHCND:USC00415243	LIPAN TX US	284.1	32.51667	-98.05	19840927	9999	9999	0	0	0
GHCND:USC00415243	LIPAN TX US	284.1	32.51667	-98.05	19840928	9999	9999	86	0	0
GHCND:USC00415243	LIPAN TX US	284.1	32.51667	-98.05	19840929	9999	9999	13	0	0
GHCND:USC00415243	LIPAN TX US	284.1	32.51667	-98.05	19840930	9999	9999	0	0	0
GHCND:USC00415243	LIPAN TX US	284.1	32.51667	-98.05	19841001	9999	9999	0	0	0
GHCND:USC00415243	LIPAN TX US	284.1	32.51667	-98.05	19841002	9999	9999	0	0	0
GHCND:USC00415243	LIPAN TX US	284.1	32.51667	-98.05	19841003	9999	9999	0	0	0
GHCND:USC00415243	LIPAN TX US	284.1	32.51667	-98.05	19841004	9999	9999	0	0	0
GHCND:USC00415243	LIPAN TX US	284.1	32.51667	-98.05	19841005	9999	9999	38	0	0
GHCND:USC00415243	LIPAN TX US	284.1	32.51667	-98.05	19841006	9999	9999	18	0	0
GHCND:USC00415243	LIPAN TX US	284.1	32.51667	-98.05	19841007	9999	9999	66	0	0
GHCND:USC00415243	LIPAN TX US	284.1	32.51667	-98.05	19841008	9999	9999	0	0	0
GHCND:USC00415243	LIPAN TX US	284.1	32.51667	-98.05	19841009	9999	9999	0	0	0
GHCND:USC00415243	LIPAN TX US	284.1	32.51667	-98.05	19841010	9999	9999	8	0	0
GHCND:USC00415243	LIPAN TX US	284.1	32.51667	-98.05	19841011	9999	9999	0	0	0
GHCND:USC00415243	LIPAN TX US	284.1	32.51667	-98.05	19841012	9999	9999	279	0	0
GHCND:USC00415243	LIPAN TX US	284.1	32.51667	-98.05	19841013	9999	9999	43	0	0
GHCND:USC00415243	LIPAN TX US	284.1	32.51667	-98.05	19841014	9999	9999	193	0	0
GHCND:USC00415243	LIPAN TX US	284.1	32.51667	-98.05	19841015	9999	9999	0	0	0
GHCND:USC00415243	LIPAN TX US	284.1	32.51667	-98.05	19841016	9999	9999	0	0	0
GHCND:USC00415243	LIPAN TX US	284.1	32.51667	-98.05	19841017	9999	9999	0	0	0
GHCND:USC00415243	LIPAN TX US	284.1	32.51667	-98.05	19841018	9999	9999	0	0	0
GHCND:USC00415243	LIPAN TX US	284.1	32.51667	-98.05	19841019	9999	9999	5	0	0
GHCND:USC00415243	LIPAN TX US	284.1	32.51667	-98.05	19841020	9999	9999	0	0	0
GHCND:USC00415243	LIPAN TX US	284.1	32.51667	-98.05	19841021	9999	9999	836	0	0
GHCND:USC00415243	LIPAN TX US	284.1	32.51667	-98.05	19841022	9999	9999	3	0	0
GHCND:USC00415243	LIPAN TX US	284.1	32.51667	-98.05	19841023	9999	9999	97	0	0
GHCND:USC00415243	LIPAN TX US	284.1	32.51667	-98.05	19841024	9999	9999	28	0	0
GHCND:USC00415243	LIPAN TX US	284.1	32.51667	-98.05	19841025	9999	9999	437	0	0
GHCND:USC00415243	LIPAN TX US	284.1	32.51667	-98.05	19841026	9999	9999	119	0	0
GHCND:USC00415243	LIPAN TX US	284.1	32.51667	-98.05	19841027	9999	9999	211	0	0
GHCND:USC00415243	LIPAN TX US	284.1	32.51667	-98.05	19841028	9999	9999	23	0	0

STATION	STATION_NAME	ELEVATION	LATITUDE	LONGITUDE	DATE	DAPR	MDPR	PRCP	SNOW	SNWD
GHCND:USC00415243	LIPAN TX US	284.1	32.51667	-98.05	19841029	9999	9999	0	0	0
GHCND:USC00415243	LIPAN TX US	284.1	32.51667	-98.05	19841030	9999	9999	226	0	0
GHCND:USC00415243	LIPAN TX US	284.1	32.51667	-98.05	19841031	9999	9999	3	0	0
GHCND:USC00415243	LIPAN TX US	284.1	32.51667	-98.05	19841101	9999	9999	20	0	0
GHCND:USC00415243	LIPAN TX US	284.1	32.51667	-98.05	19841102	9999	9999	140	0	0
GHCND:USC00415243	LIPAN TX US	284.1	32.51667	-98.05	19841103	9999	9999	0	0	0
GHCND:USC00415243	LIPAN TX US	284.1	32.51667	-98.05	19841104	9999	9999	0	0	0
GHCND:USC00415243	LIPAN TX US	284.1	32.51667	-98.05	19841105	9999	9999	0	0	0
GHCND:USC00415243	LIPAN TX US	284.1	32.51667	-98.05	19841106	9999	9999	0	0	0
GHCND:USC00415243	LIPAN TX US	284.1	32.51667	-98.05	19841107	9999	9999	0	0	0
GHCND:USC00415243	LIPAN TX US	284.1	32.51667	-98.05	19841108	9999	9999	0	0	0
GHCND:USC00415243	LIPAN TX US	284.1	32.51667	-98.05	19841109	9999	9999	0	0	0
GHCND:USC00415243	LIPAN TX US	284.1	32.51667	-98.05	19841110	9999	9999	0	0	0
GHCND:USC00415243	LIPAN TX US	284.1	32.51667	-98.05	19841111	9999	9999	0	0	0
GHCND:USC00415243	LIPAN TX US	284.1	32.51667	-98.05	19841112	9999	9999	0	0	0
GHCND:USC00415243	LIPAN TX US	284.1	32.51667	-98.05	19841113	9999	9999	0	0	0
GHCND:USC00415243	LIPAN TX US	284.1	32.51667	-98.05	19841114	9999	9999	0	0	0
GHCND:USC00415243	LIPAN TX US	284.1	32.51667	-98.05	19841115	9999	9999	0	0	0
GHCND:USC00415243	LIPAN TX US	284.1	32.51667	-98.05	19841116	9999	9999	0	0	0
GHCND:USC00415243	LIPAN TX US	284.1	32.51667	-98.05	19841117	9999	9999	0	0	0
GHCND:USC00415243	LIPAN TX US	284.1	32.51667	-98.05	19841118	9999	9999	224	0	0
GHCND:USC00415243	LIPAN TX US	284.1	32.51667	-98.05	19841119	9999	9999	5	0	0
GHCND:USC00415243	LIPAN TX US	284.1	32.51667	-98.05	19841120	9999	9999	0	0	0
GHCND:USC00415243	LIPAN TX US	284.1	32.51667	-98.05	19841121	9999	9999	0	0	0
GHCND:USC00415243	LIPAN TX US	284.1	32.51667	-98.05	19841122	9999	9999	0	0	0
GHCND:USC00415243	LIPAN TX US	284.1	32.51667	-98.05	19841123	9999	9999	0	0	0
GHCND:USC00415243	LIPAN TX US	284.1	32.51667	-98.05	19841124	9999	9999	0	0	0
GHCND:USC00415243	LIPAN TX US	284.1	32.51667	-98.05	19841125	9999	9999	94	0	0
GHCND:USC00415243	LIPAN TX US	284.1	32.51667	-98.05	19841126	9999	9999	0	0	0
GHCND:USC00415243	LIPAN TX US	284.1	32.51667	-98.05	19841127	9999	9999	0	0	0
GHCND:USC00415243	LIPAN TX US	284.1	32.51667	-98.05	19841128	9999	9999	0	0	0
GHCND:USC00415243	LIPAN TX US	284.1	32.51667	-98.05	19841129	9999	9999	0	0	0
GHCND:USC00415243	LIPAN TX US	284.1	32.51667	-98.05	19841130	9999	9999	0	0	0
GHCND:USC00415243	LIPAN TX US	284.1	32.51667	-98.05	19841201	9999	9999	0	0	0
GHCND:USC00415243	LIPAN TX US	284.1	32.51667	-98.05	19841202	9999	9999	0	0	0
GHCND:USC00415243	LIPAN TX US	284.1	32.51667	-98.05	19841203	9999	9999	0	0	0
GHCND:USC00415243	LIPAN TX US	284.1	32.51667	-98.05	19841204	9999	9999	64	0	0
GHCND:USC00415243	LIPAN TX US	284.1	32.51667	-98.05	19841205	9999	9999	249	0	0
GHCND:USC00415243	LIPAN TX US	284.1	32.51667	-98.05	19841206	9999	9999	0	0	0
GHCND:USC00415243	LIPAN TX US	284.1	32.51667	-98.05	19841207	9999	9999	0	0	0
GHCND:USC00415243	LIPAN TX US	284.1	32.51667	-98.05	19841208	9999	9999	0	0	0

STATION	STATION_NAME	ELEVATION	LATITUDE	LONGITUDE	DATE	DAPR	MDPR	PRCP	SNOW	SNWD
GHCND:USC00415243	LIPAN TX US	284.1	32.51667	-98.05	19841209	9999	9999	0	0	0
GHCND:USC00415243	LIPAN TX US	284.1	32.51667	-98.05	19841210	9999	9999	0	0	0
GHCND:USC00415243	LIPAN TX US	284.1	32.51667	-98.05	19841211	9999	9999	0	0	0
GHCND:USC00415243	LIPAN TX US	284.1	32.51667	-98.05	19841212	9999	9999	0	0	0
GHCND:USC00415243	LIPAN TX US	284.1	32.51667	-98.05	19841213	9999	9999	69	0	0
GHCND:USC00415243	LIPAN TX US	284.1	32.51667	-98.05	19841214	9999	9999	135	0	0
GHCND:USC00415243	LIPAN TX US	284.1	32.51667	-98.05	19841215	9999	9999	30	0	0
GHCND:USC00415243	LIPAN TX US	284.1	32.51667	-98.05	19841216	9999	9999	335	0	0
GHCND:USC00415243	LIPAN TX US	284.1	32.51667	-98.05	19841217	9999	9999	0	0	0
GHCND:USC00415243	LIPAN TX US	284.1	32.51667	-98.05	19841218	9999	9999	66	0	0
GHCND:USC00415243	LIPAN TX US	284.1	32.51667	-98.05	19841219	9999	9999	8	0	0
GHCND:USC00415243	LIPAN TX US	284.1	32.51667	-98.05	19841220	9999	9999	8	0	0
GHCND:USC00415243	LIPAN TX US	284.1	32.51667	-98.05	19841221	9999	9999	5	0	0
GHCND:USC00415243	LIPAN TX US	284.1	32.51667	-98.05	19841222	9999	9999	0	0	0
GHCND:USC00415243	LIPAN TX US	284.1	32.51667	-98.05	19841223	9999	9999	0	0	0
GHCND:USC00415243	LIPAN TX US	284.1	32.51667	-98.05	19841224	9999	9999	0	0	0
GHCND:USC00415243	LIPAN TX US	284.1	32.51667	-98.05	19841225	9999	9999	0	0	0
GHCND:USC00415243	LIPAN TX US	284.1	32.51667	-98.05	19841226	9999	9999	0	0	0
GHCND:USC00415243	LIPAN TX US	284.1	32.51667	-98.05	19841227	9999	9999	3	0	0
GHCND:USC00415243	LIPAN TX US	284.1	32.51667	-98.05	19841228	9999	9999	5	0	0
GHCND:USC00415243	LIPAN TX US	284.1	32.51667	-98.05	19841229	9999	9999	0	0	0
GHCND:USC00415243	LIPAN TX US	284.1	32.51667	-98.05	19841230	9999	9999	135	0	0
GHCND:USC00415243	LIPAN TX US	284.1	32.51667	-98.05	19841231	9999	9999	160	0	0
GHCND:USC00415243	LIPAN TX US	284.1	32.51667	-98.05	19850101	9999	9999	229	0	0
GHCND:USC00415243	LIPAN TX US	284.1	32.51667	-98.05	19850102	9999	9999	51	9999	102
GHCND:USC00415243	LIPAN TX US	284.1	32.51667	-98.05	19850103	9999	9999	0	0	0
GHCND:USC00415243	LIPAN TX US	284.1	32.51667	-98.05	19850104	9999	9999	0	0	0
GHCND:USC00415243	LIPAN TX US	284.1	32.51667	-98.05	19850105	9999	9999	0	0	0
GHCND:USC00415243	LIPAN TX US	284.1	32.51667	-98.05	19850106	9999	9999	0	0	0
GHCND:USC00415243	LIPAN TX US	284.1	32.51667	-98.05	19850107	9999	9999	0	0	0
GHCND:USC00415243	LIPAN TX US	284.1	32.51667	-98.05	19850108	9999	9999	0	0	0
GHCND:USC00415243	LIPAN TX US	284.1	32.51667	-98.05	19850109	9999	9999	0	0	0
GHCND:USC00415243	LIPAN TX US	284.1	32.51667	-98.05	19850110	9999	9999	0	0	0
GHCND:USC00415243	LIPAN TX US	284.1	32.51667	-98.05	19850111	9999	9999	0	0	0
GHCND:USC00415243	LIPAN TX US	284.1	32.51667	-98.05	19850112	9999	9999	0	0	0
GHCND:USC00415243	LIPAN TX US	284.1	32.51667	-98.05	19850113	9999	9999	0	0	0
GHCND:USC00415243	LIPAN TX US	284.1	32.51667	-98.05	19850114	9999	9999	8	0	0
GHCND:USC00415243	LIPAN TX US	284.1	32.51667	-98.05	19850115	9999	9999	0	0	0
GHCND:USC00415243	LIPAN TX US	284.1	32.51667	-98.05	19850116	9999	9999	71	0	0
GHCND:USC00415243	LIPAN TX US	284.1	32.51667	-98.05	19850117	9999	9999	0	0	0
GHCND:USC00415243	LIPAN TX US	284.1	32.51667	-98.05	19850118	9999	9999	0	0	0

STATION	STATION_NAME	ELEVATION	LATITUDE	LONGITUDE	DATE	DAPR	MDPR	PRCP	SNOW	SNWD
GHCND:USC00415243	LIPAN TX US	284.1	32.51667	-98.05	19850119	9999	9999	0	0	0
GHCND:USC00415243	LIPAN TX US	284.1	32.51667	-98.05	19850120	9999	9999	0	0	0
GHCND:USC00415243	LIPAN TX US	284.1	32.51667	-98.05	19850121	9999	9999	0	0	0
GHCND:USC00415243	LIPAN TX US	284.1	32.51667	-98.05	19850122	9999	9999	0	0	0
GHCND:USC00415243	LIPAN TX US	284.1	32.51667	-98.05	19850123	9999	9999	0	0	0
GHCND:USC00415243	LIPAN TX US	284.1	32.51667	-98.05	19850124	9999	9999	0	0	0
GHCND:USC00415243	LIPAN TX US	284.1	32.51667	-98.05	19850125	9999	9999	0	0	0
GHCND:USC00415243	LIPAN TX US	284.1	32.51667	-98.05	19850126	9999	9999	0	0	0
GHCND:USC00415243	LIPAN TX US	284.1	32.51667	-98.05	19850127	9999	9999	0	0	0
GHCND:USC00415243	LIPAN TX US	284.1	32.51667	-98.05	19850128	9999	9999	0	0	0
GHCND:USC00415243	LIPAN TX US	284.1	32.51667	-98.05	19850129	9999	9999	0	0	0
GHCND:USC00415243	LIPAN TX US	284.1	32.51667	-98.05	19850130	9999	9999	0	0	0
GHCND:USC00415243	LIPAN TX US	284.1	32.51667	-98.05	19850131	9999	9999	3	0	0
GHCND:USC00415243	LIPAN TX US	284.1	32.51667	-98.05	19850201	9999	9999	8	76	76
GHCND:USC00415243	LIPAN TX US	284.1	32.51667	-98.05	19850202	9999	9999	30	127	127
GHCND:USC00415243	LIPAN TX US	284.1	32.51667	-98.05	19850203	9999	9999	0	0	51
GHCND:USC00415243	LIPAN TX US	284.1	32.51667	-98.05	19850204	9999	9999	0	0	0
GHCND:USC00415243	LIPAN TX US	284.1	32.51667	-98.05	19850205	9999	9999	41	0	0
GHCND:USC00415243	LIPAN TX US	284.1	32.51667	-98.05	19850206	9999	9999	0	0	0
GHCND:USC00415243	LIPAN TX US	284.1	32.51667	-98.05	19850207	9999	9999	0	0	0
GHCND:USC00415243	LIPAN TX US	284.1	32.51667	-98.05	19850208	9999	9999	0	0	0
GHCND:USC00415243	LIPAN TX US	284.1	32.51667	-98.05	19850209	9999	9999	0	0	0
GHCND:USC00415243	LIPAN TX US	284.1	32.51667	-98.05	19850210	9999	9999	0	0	0
GHCND:USC00415243	LIPAN TX US	284.1	32.51667	-98.05	19850211	9999	9999	0	0	0
GHCND:USC00415243	LIPAN TX US	284.1	32.51667	-98.05	19850212	9999	9999	0	0	0
GHCND:USC00415243	LIPAN TX US	284.1	32.51667	-98.05	19850213	9999	9999	0	0	0
GHCND:USC00415243	LIPAN TX US	284.1	32.51667	-98.05	19850214	9999	9999	0	0	0
GHCND:USC00415243	LIPAN TX US	284.1	32.51667	-98.05	19850215	9999	9999	0	0	0
GHCND:USC00415243	LIPAN TX US	284.1	32.51667	-98.05	19850216	9999	9999	0	0	0
GHCND:USC00415243	LIPAN TX US	284.1	32.51667	-98.05	19850217	9999	9999	0	0	0
GHCND:USC00415243	LIPAN TX US	284.1	32.51667	-98.05	19850218	9999	9999	0	0	0
GHCND:USC00415243	LIPAN TX US	284.1	32.51667	-98.05	19850219	9999	9999	0	0	0
GHCND:USC00415243	LIPAN TX US	284.1	32.51667	-98.05	19850220	9999	9999	0	0	0
GHCND:USC00415243	LIPAN TX US	284.1	32.51667	-98.05	19850221	9999	9999	3	0	0
GHCND:USC00415243	LIPAN TX US	284.1	32.51667	-98.05	19850222	9999	9999	3	0	0
GHCND:USC00415243	LIPAN TX US	284.1	32.51667	-98.05	19850223	9999	9999	305	0	0
GHCND:USC00415243	LIPAN TX US	284.1	32.51667	-98.05	19850224	9999	9999	0	0	0
GHCND:USC00415243	LIPAN TX US	284.1	32.51667	-98.05	19850225	9999	9999	0	0	0
GHCND:USC00415243	LIPAN TX US	284.1	32.51667	-98.05	19850226	9999	9999	0	0	0
GHCND:USC00415243	LIPAN TX US	284.1	32.51667	-98.05	19850227	9999	9999	0	0	0
GHCND:USC00415243	LIPAN TX US	284.1	32.51667	-98.05	19850228	9999	9999	0	0	0

STATION	STATION_NAME	ELEVATION	LATITUDE	LONGITUDE	DATE	DAPR	MDPR	PRCP	SNOW	SNWD
GHCND:USC00415243	LIPAN TX US	284.1	32.51667	-98.05	19850301	9999	9999	41	0	0
GHCND:USC00415243	LIPAN TX US	284.1	32.51667	-98.05	19850302	9999	9999	0	0	0
GHCND:USC00415243	LIPAN TX US	284.1	32.51667	-98.05	19850303	9999	9999	0	0	0
GHCND:USC00415243	LIPAN TX US	284.1	32.51667	-98.05	19850304	9999	9999	41	0	0
GHCND:USC00415243	LIPAN TX US	284.1	32.51667	-98.05	19850305	9999	9999	0	0	0
GHCND:USC00415243	LIPAN TX US	284.1	32.51667	-98.05	19850306	9999	9999	0	0	0
GHCND:USC00415243	LIPAN TX US	284.1	32.51667	-98.05	19850307	9999	9999	0	0	0
GHCND:USC00415243	LIPAN TX US	284.1	32.51667	-98.05	19850308	9999	9999	0	0	0
GHCND:USC00415243	LIPAN TX US	284.1	32.51667	-98.05	19850309	9999	9999	0	0	0
GHCND:USC00415243	LIPAN TX US	284.1	32.51667	-98.05	19850310	9999	9999	0	0	0
GHCND:USC00415243	LIPAN TX US	284.1	32.51667	-98.05	19850311	9999	9999	0	0	0
GHCND:USC00415243	LIPAN TX US	284.1	32.51667	-98.05	19850312	9999	9999	0	0	0
GHCND:USC00415243	LIPAN TX US	284.1	32.51667	-98.05	19850313	9999	9999	0	0	0
GHCND:USC00415243	LIPAN TX US	284.1	32.51667	-98.05	19850314	9999	9999	330	0	0
GHCND:USC00415243	LIPAN TX US	284.1	32.51667	-98.05	19850315	9999	9999	0	0	0
GHCND:USC00415243	LIPAN TX US	284.1	32.51667	-98.05	19850316	9999	9999	0	0	0
GHCND:USC00415243	LIPAN TX US	284.1	32.51667	-98.05	19850317	9999	9999	10	0	0
GHCND:USC00415243	LIPAN TX US	284.1	32.51667	-98.05	19850318	9999	9999	0	0	0
GHCND:USC00415243	LIPAN TX US	284.1	32.51667	-98.05	19850319	9999	9999	0	0	0
GHCND:USC00415243	LIPAN TX US	284.1	32.51667	-98.05	19850320	9999	9999	267	0	0
GHCND:USC00415243	LIPAN TX US	284.1	32.51667	-98.05	19850321	9999	9999	0	0	0
GHCND:USC00415243	LIPAN TX US	284.1	32.51667	-98.05	19850322	9999	9999	0	0	0
GHCND:USC00415243	LIPAN TX US	284.1	32.51667	-98.05	19850323	9999	9999	0	0	0
GHCND:USC00415243	LIPAN TX US	284.1	32.51667	-98.05	19850324	9999	9999	0	0	0
GHCND:USC00415243	LIPAN TX US	284.1	32.51667	-98.05	19850325	9999	9999	0	0	0
GHCND:USC00415243	LIPAN TX US	284.1	32.51667	-98.05	19850326	9999	9999	0	0	0
GHCND:USC00415243	LIPAN TX US	284.1	32.51667	-98.05	19850327	9999	9999	0	0	0
GHCND:USC00415243	LIPAN TX US	284.1	32.51667	-98.05	19850328	9999	9999	0	0	0
GHCND:USC00415243	LIPAN TX US	284.1	32.51667	-98.05	19850329	9999	9999	0	0	0
GHCND:USC00415243	LIPAN TX US	284.1	32.51667	-98.05	19850330	9999	9999	10	0	0
GHCND:USC00415243	LIPAN TX US	284.1	32.51667	-98.05	19850331	9999	9999	0	0	0
GHCND:USC00415243	LIPAN TX US	284.1	32.51667	-98.05	19850401	9999	9999	0	0	0
GHCND:USC00415243	LIPAN TX US	284.1	32.51667	-98.05	19850402	9999	9999	0	0	0
GHCND:USC00415243	LIPAN TX US	284.1	32.51667	-98.05	19850403	9999	9999	0	0	0
GHCND:USC00415243	LIPAN TX US	284.1	32.51667	-98.05	19850404	9999	9999	0	0	0
GHCND:USC00415243	LIPAN TX US	284.1	32.51667	-98.05	19850405	9999	9999	0	0	0
GHCND:USC00415243	LIPAN TX US	284.1	32.51667	-98.05	19850406	9999	9999	0	0	0
GHCND:USC00415243	LIPAN TX US	284.1	32.51667	-98.05	19850407	9999	9999	0	0	0
GHCND:USC00415243	LIPAN TX US	284.1	32.51667	-98.05	19850408	9999	9999	0	0	0
GHCND:USC00415243	LIPAN TX US	284.1	32.51667	-98.05	19850409	9999	9999	0	0	0
GHCND:USC00415243	LIPAN TX US	284.1	32.51667	-98.05	19850410	9999	9999	0	0	0

STATION	STATION_NAME	ELEVATION	LATITUDE	LONGITUDE	DATE	DAPR	MDPR	PRCP	SNOW	SNWD
GHCND:USC00415243	LIPAN TX US	284.1	32.51667	-98.05	19850411	9999	9999	10	0	0
GHCND:USC00415243	LIPAN TX US	284.1	32.51667	-98.05	19850412	9999	9999	0	0	0
GHCND:USC00415243	LIPAN TX US	284.1	32.51667	-98.05	19850413	9999	9999	0	0	0
GHCND:USC00415243	LIPAN TX US	284.1	32.51667	-98.05	19850414	9999	9999	0	0	0
GHCND:USC00415243	LIPAN TX US	284.1	32.51667	-98.05	19850415	9999	9999	0	0	0
GHCND:USC00415243	LIPAN TX US	284.1	32.51667	-98.05	19850416	9999	9999	0	0	0
GHCND:USC00415243	LIPAN TX US	284.1	32.51667	-98.05	19850417	9999	9999	0	0	0
GHCND:USC00415243	LIPAN TX US	284.1	32.51667	-98.05	19850418	9999	9999	0	0	0
GHCND:USC00415243	LIPAN TX US	284.1	32.51667	-98.05	19850419	9999	9999	0	0	0
GHCND:USC00415243	LIPAN TX US	284.1	32.51667	-98.05	19850420	9999	9999	0	0	0
GHCND:USC00415243	LIPAN TX US	284.1	32.51667	-98.05	19850421	9999	9999	0	0	0
GHCND:USC00415243	LIPAN TX US	284.1	32.51667	-98.05	19850422	9999	9999	8	0	0
GHCND:USC00415243	LIPAN TX US	284.1	32.51667	-98.05	19850423	9999	9999	51	0	0
GHCND:USC00415243	LIPAN TX US	284.1	32.51667	-98.05	19850424	9999	9999	0	0	0
GHCND:USC00415243	LIPAN TX US	284.1	32.51667	-98.05	19850425	9999	9999	0	0	0
GHCND:USC00415243	LIPAN TX US	284.1	32.51667	-98.05	19850426	9999	9999	0	0	0
GHCND:USC00415243	LIPAN TX US	284.1	32.51667	-98.05	19850427	9999	9999	3	0	0
GHCND:USC00415243	LIPAN TX US	284.1	32.51667	-98.05	19850428	9999	9999	843	0	0
GHCND:USC00415243	LIPAN TX US	284.1	32.51667	-98.05	19850429	9999	9999	0	0	0
GHCND:USC00415243	LIPAN TX US	284.1	32.51667	-98.05	19850430	9999	9999	0	0	0
GHCND:USC00415243	LIPAN TX US	283.5	32.51667	-98.05	19850501	9999	9999	0	0	0
GHCND:USC00415243	LIPAN TX US	283.5	32.51667	-98.05	19850502	9999	9999	0	0	0
GHCND:USC00415243	LIPAN TX US	283.5	32.51667	-98.05	19850503	9999	9999	0	0	0
GHCND:USC00415243	LIPAN TX US	283.5	32.51667	-98.05	19850504	9999	9999	0	0	0
GHCND:USC00415243	LIPAN TX US	283.5	32.51667	-98.05	19850505	9999	9999	0	0	0
GHCND:USC00415243	LIPAN TX US	283.5	32.51667	-98.05	19850506	9999	9999	0	0	0
GHCND:USC00415243	LIPAN TX US	283.5	32.51667	-98.05	19850507	9999	9999	0	0	0
GHCND:USC00415243	LIPAN TX US	283.5	32.51667	-98.05	19850508	9999	9999	0	0	0
GHCND:USC00415243	LIPAN TX US	283.5	32.51667	-98.05	19850509	9999	9999	64	0	0
GHCND:USC00415243	LIPAN TX US	283.5	32.51667	-98.05	19850510	9999	9999	0	0	0
GHCND:USC00415243	LIPAN TX US	283.5	32.51667	-98.05	19850511	9999	9999	89	0	0
GHCND:USC00415243	LIPAN TX US	283.5	32.51667	-98.05	19850512	9999	9999	0	0	0
GHCND:USC00415243	LIPAN TX US	283.5	32.51667	-98.05	19850513	9999	9999	140	0	0
GHCND:USC00415243	LIPAN TX US	283.5	32.51667	-98.05	19850514	9999	9999	0	0	0
GHCND:USC00415243	LIPAN TX US	283.5	32.51667	-98.05	19850515	9999	9999	0	0	0
GHCND:USC00415243	LIPAN TX US	283.5	32.51667	-98.05	19850516	9999	9999	3	0	0
GHCND:USC00415243	LIPAN TX US	283.5	32.51667	-98.05	19850517	9999	9999	0	0	0
GHCND:USC00415243	LIPAN TX US	283.5	32.51667	-98.05	19850518	9999	9999	0	0	0
GHCND:USC00415243	LIPAN TX US	283.5	32.51667	-98.05	19850519	9999	9999	0	0	0
GHCND:USC00415243	LIPAN TX US	283.5	32.51667	-98.05	19850520	9999	9999	234	0	0
GHCND:USC00415243	LIPAN TX US	283.5	32.51667	-98.05	19850521	9999	9999	0	0	0

STATION	STATION_NAME	ELEVATION	LATITUDE	LONGITUDE	DATE	DAPR	MDPR	PRCP	SNOW	SNWD
GHCND:USC00415243	LIPAN TX US	283.5	32.51667	-98.05	19850522	9999	9999	0	0	0
GHCND:USC00415243	LIPAN TX US	283.5	32.51667	-98.05	19850523	9999	9999	114	0	0
GHCND:USC00415243	LIPAN TX US	283.5	32.51667	-98.05	19850524	9999	9999	0	0	0
GHCND:USC00415243	LIPAN TX US	283.5	32.51667	-98.05	19850525	9999	9999	0	0	0
GHCND:USC00415243	LIPAN TX US	283.5	32.51667	-98.05	19850526	9999	9999	0	0	0
GHCND:USC00415243	LIPAN TX US	283.5	32.51667	-98.05	19850527	9999	9999	0	0	0
GHCND:USC00415243	LIPAN TX US	283.5	32.51667	-98.05	19850528	9999	9999	0	0	0
GHCND:USC00415243	LIPAN TX US	283.5	32.51667	-98.05	19850529	9999	9999	0	0	0
GHCND:USC00415243	LIPAN TX US	283.5	32.51667	-98.05	19850530	9999	9999	0	0	0
GHCND:USC00415243	LIPAN TX US	283.5	32.51667	-98.05	19850531	9999	9999	0	0	0
GHCND:USC00415243	LIPAN TX US	283.5	32.51667	-98.05	19850601	9999	9999	0	0	0
GHCND:USC00415243	LIPAN TX US	283.5	32.51667	-98.05	19850602	9999	9999	0	0	0
GHCND:USC00415243	LIPAN TX US	283.5	32.51667	-98.05	19850603	9999	9999	0	0	0
GHCND:USC00415243	LIPAN TX US	283.5	32.51667	-98.05	19850604	9999	9999	0	0	0
GHCND:USC00415243	LIPAN TX US	283.5	32.51667	-98.05	19850605	9999	9999	503	0	0
GHCND:USC00415243	LIPAN TX US	283.5	32.51667	-98.05	19850606	9999	9999	0	0	0
GHCND:USC00415243	LIPAN TX US	283.5	32.51667	-98.05	19850607	9999	9999	0	0	0
GHCND:USC00415243	LIPAN TX US	283.5	32.51667	-98.05	19850608	9999	9999	0	0	0
GHCND:USC00415243	LIPAN TX US	283.5	32.51667	-98.05	19850609	9999	9999	0	0	0
GHCND:USC00415243	LIPAN TX US	283.5	32.51667	-98.05	19850610	9999	9999	0	0	0
GHCND:USC00415243	LIPAN TX US	283.5	32.51667	-98.05	19850611	9999	9999	127	0	0
GHCND:USC00415243	LIPAN TX US	283.5	32.51667	-98.05	19850612	9999	9999	0	0	0
GHCND:USC00415243	LIPAN TX US	283.5	32.51667	-98.05	19850613	9999	9999	0	0	0
GHCND:USC00415243	LIPAN TX US	283.5	32.51667	-98.05	19850614	9999	9999	0	0	0
GHCND:USC00415243	LIPAN TX US	283.5	32.51667	-98.05	19850615	9999	9999	0	0	0
GHCND:USC00415243	LIPAN TX US	283.5	32.51667	-98.05	19850616	9999	9999	0	0	0
GHCND:USC00415243	LIPAN TX US	283.5	32.51667	-98.05	19850617	9999	9999	0	0	0
GHCND:USC00415243	LIPAN TX US	283.5	32.51667	-98.05	19850618	9999	9999	0	0	0
GHCND:USC00415243	LIPAN TX US	283.5	32.51667	-98.05	19850619	9999	9999	0	0	0
GHCND:USC00415243	LIPAN TX US	283.5	32.51667	-98.05	19850620	9999	9999	0	0	0
GHCND:USC00415243	LIPAN TX US	283.5	32.51667	-98.05	19850621	9999	9999	0	0	0
GHCND:USC00415243	LIPAN TX US	283.5	32.51667	-98.05	19850622	9999	9999	0	0	0
GHCND:USC00415243	LIPAN TX US	283.5	32.51667	-98.05	19850623	9999	9999	0	0	0
GHCND:USC00415243	LIPAN TX US	283.5	32.51667	-98.05	19850624	9999	9999	0	0	0
GHCND:USC00415243	LIPAN TX US	283.5	32.51667	-98.05	19850625	9999	9999	0	0	0
GHCND:USC00415243	LIPAN TX US	283.5	32.51667	-98.05	19850626	9999	9999	234	0	0
GHCND:USC00415243	LIPAN TX US	283.5	32.51667	-98.05	19850627	9999	9999	18	0	0
GHCND:USC00415243	LIPAN TX US	283.5	32.51667	-98.05	19850628	9999	9999	0	0	0
GHCND:USC00415243	LIPAN TX US	283.5	32.51667	-98.05	19850629	9999	9999	0	0	0
GHCND:USC00415243	LIPAN TX US	283.5	32.51667	-98.05	19850630	9999	9999	0	0	0
GHCND:USC00415243	LIPAN TX US	283.5	32.51667	-98.05	19850701	9999	9999	0	0	0



STATION	STATION_NAME	ELEVATION	LATITUDE	LONGITUDE	DATE	DAPR	MDPR	PRCP	SNOW	SNWD
GHCND:USC00415243	LIPAN TX US	283.5	32.51667	-98.05	19850702	9999	9999	0	0	0
GHCND:USC00415243	LIPAN TX US	283.5	32.51667	-98.05	19850703	9999	9999	0	0	0
GHCND:USC00415243	LIPAN TX US	283.5	32.51667	-98.05	19850704	9999	9999	0	0	0
GHCND:USC00415243	LIPAN TX US	283.5	32.51667	-98.05	19850705	9999	9999	0	0	0
GHCND:USC00415243	LIPAN TX US	283.5	32.51667	-98.05	19850706	9999	9999	0	0	0
GHCND:USC00415243	LIPAN TX US	283.5	32.51667	-98.05	19850707	9999	9999	0	0	0
GHCND:USC00415243	LIPAN TX US	283.5	32.51667	-98.05	19850708	9999	9999	0	0	0
GHCND:USC00415243	LIPAN TX US	283.5	32.51667	-98.05	19850709	9999	9999	0	0	0
GHCND:USC00415243	LIPAN TX US	283.5	32.51667	-98.05	19850710	9999	9999	0	0	0
GHCND:USC00415243	LIPAN TX US	283.5	32.51667	-98.05	19850711	9999	9999	0	0	0
GHCND:USC00415243	LIPAN TX US	283.5	32.51667	-98.05	19850712	9999	9999	0	0	0
GHCND:USC00415243	LIPAN TX US	283.5	32.51667	-98.05	19850713	9999	9999	0	0	0
GHCND:USC00415243	LIPAN TX US	283.5	32.51667	-98.05	19850714	9999	9999	0	0	0
GHCND:USC00415243	LIPAN TX US	283.5	32.51667	-98.05	19850715	9999	9999	0	0	0
GHCND:USC00415243	LIPAN TX US	283.5	32.51667	-98.05	19850716	9999	9999	0	0	0
GHCND:USC00415243	LIPAN TX US	283.5	32.51667	-98.05	19850717	9999	9999	0	0	0
GHCND:USC00415243	LIPAN TX US	283.5	32.51667	-98.05	19850718	9999	9999	0	0	0
GHCND:USC00415243	LIPAN TX US	283.5	32.51667	-98.05	19850719	9999	9999	0	0	0
GHCND:USC00415243	LIPAN TX US	283.5	32.51667	-98.05	19850720	9999	9999	0	0	0
GHCND:USC00415243	LIPAN TX US	283.5	32.51667	-98.05	19850721	9999	9999	20	0	0
GHCND:USC00415243	LIPAN TX US	283.5	32.51667	-98.05	19850722	9999	9999	25	0	0
GHCND:USC00415243	LIPAN TX US	283.5	32.51667	-98.05	19850723	9999	9999	635	0	0
GHCND:USC00415243	LIPAN TX US	283.5	32.51667	-98.05	19850724	9999	9999	0	0	0
GHCND:USC00415243	LIPAN TX US	283.5	32.51667	-98.05	19850725	9999	9999	0	0	0
GHCND:USC00415243	LIPAN TX US	283.5	32.51667	-98.05	19850726	9999	9999	0	0	0
GHCND:USC00415243	LIPAN TX US	283.5	32.51667	-98.05	19850727	9999	9999	0	0	0
GHCND:USC00415243	LIPAN TX US	283.5	32.51667	-98.05	19850728	9999	9999	0	0	0
GHCND:USC00415243	LIPAN TX US	283.5	32.51667	-98.05	19850729	9999	9999	0	0	0
GHCND:USC00415243	LIPAN TX US	283.5	32.51667	-98.05	19850730	9999	9999	0	0	0
GHCND:USC00415243	LIPAN TX US	283.5	32.51667	-98.05	19850731	9999	9999	0	0	0
GHCND:USC00415243	LIPAN TX US	283.5	32.51667	-98.05	19850801	9999	9999	0	0	0
GHCND:USC00415243	LIPAN TX US	283.5	32.51667	-98.05	19850802	9999	9999	0	0	0
GHCND:USC00415243	LIPAN TX US	283.5	32.51667	-98.05	19850803	9999	9999	0	0	0
GHCND:USC00415243	LIPAN TX US	283.5	32.51667	-98.05	19850804	9999	9999	0	0	0
GHCND:USC00415243	LIPAN TX US	283.5	32.51667	-98.05	19850805	9999	9999	0	0	0
GHCND:USC00415243	LIPAN TX US	283.5	32.51667	-98.05	19850806	9999	9999	0	0	0
GHCND:USC00415243	LIPAN TX US	283.5	32.51667	-98.05	19850807	9999	9999	0	0	0
GHCND:USC00415243	LIPAN TX US	283.5	32.51667	-98.05	19850808	9999	9999	0	0	0
GHCND:USC00415243	LIPAN TX US	283.5	32.51667	-98.05	19850809	9999	9999	0	0	0
GHCND:USC00415243	LIPAN TX US	283.5	32.51667	-98.05	19850810	9999	9999	0	0	0
GHCND:USC00415243	LIPAN TX US	283.5	32.51667	-98.05	19850811	9999	9999	0	0	0

STATION	STATION_NAME	ELEVATION	LATITUDE	LONGITUDE	DATE	DAPR	MDPR	PRCP	SNOW	SNWD
GHCND:USC00415243	LIPAN TX US	283.5	32.51667	-98.05	19850812	9999	9999	0	0	0
GHCND:USC00415243	LIPAN TX US	283.5	32.51667	-98.05	19850813	9999	9999	0	0	0
GHCND:USC00415243	LIPAN TX US	283.5	32.51667	-98.05	19850814	9999	9999	0	0	0
GHCND:USC00415243	LIPAN TX US	283.5	32.51667	-98.05	19850815	9999	9999	0	0	0
GHCND:USC00415243	LIPAN TX US	283.5	32.51667	-98.05	19850816	9999	9999	140	0	0
GHCND:USC00415243	LIPAN TX US	283.5	32.51667	-98.05	19850817	9999	9999	0	0	0
GHCND:USC00415243	LIPAN TX US	283.5	32.51667	-98.05	19850818	9999	9999	0	0	0
GHCND:USC00415243	LIPAN TX US	283.5	32.51667	-98.05	19850819	9999	9999	0	0	0
GHCND:USC00415243	LIPAN TX US	283.5	32.51667	-98.05	19850820	9999	9999	0	0	0
GHCND:USC00415243	LIPAN TX US	283.5	32.51667	-98.05	19850821	9999	9999	0	0	0
GHCND:USC00415243	LIPAN TX US	283.5	32.51667	-98.05	19850822	9999	9999	0	0	0
GHCND:USC00415243	LIPAN TX US	283.5	32.51667	-98.05	19850823	9999	9999	0	0	0
GHCND:USC00415243	LIPAN TX US	283.5	32.51667	-98.05	19850824	9999	9999	0	0	0
GHCND:USC00415243	LIPAN TX US	283.5	32.51667	-98.05	19850825	9999	9999	0	0	0
GHCND:USC00415243	LIPAN TX US	283.5	32.51667	-98.05	19850826	9999	9999	0	0	0
GHCND:USC00415243	LIPAN TX US	283.5	32.51667	-98.05	19850827	9999	9999	0	0	0
GHCND:USC00415243	LIPAN TX US	283.5	32.51667	-98.05	19850828	9999	9999	0	0	0
GHCND:USC00415243	LIPAN TX US	283.5	32.51667	-98.05	19850829	9999	9999	0	0	0
GHCND:USC00415243	LIPAN TX US	283.5	32.51667	-98.05	19850830	9999	9999	0	0	0
GHCND:USC00415243	LIPAN TX US	283.5	32.51667	-98.05	19850831	9999	9999	0	0	0
GHCND:USC00415243	LIPAN TX US	283.5	32.51667	-98.05	19850901	9999	9999	0	0	0
GHCND:USC00415243	LIPAN TX US	283.5	32.51667	-98.05	19850902	9999	9999	0	0	0
GHCND:USC00415243	LIPAN TX US	283.5	32.51667	-98.05	19850903	9999	9999	0	0	0
GHCND:USC00415243	LIPAN TX US	283.5	32.51667	-98.05	19850904	9999	9999	0	0	0
GHCND:USC00415243	LIPAN TX US	283.5	32.51667	-98.05	19850905	9999	9999	0	0	0
GHCND:USC00415243	LIPAN TX US	283.5	32.51667	-98.05	19850906	9999	9999	0	0	0
GHCND:USC00415243	LIPAN TX US	283.5	32.51667	-98.05	19850907	9999	9999	0	0	0
GHCND:USC00415243	LIPAN TX US	283.5	32.51667	-98.05	19850908	9999	9999	10	0	0
GHCND:USC00415243	LIPAN TX US	283.5	32.51667	-98.05	19850909	9999	9999	0	0	0
GHCND:USC00415243	LIPAN TX US	283.5	32.51667	-98.05	19850910	9999	9999	0	0	0
GHCND:USC00415243	LIPAN TX US	283.5	32.51667	-98.05	19850911	9999	9999	0	0	0
GHCND:USC00415243	LIPAN TX US	283.5	32.51667	-98.05	19850912	9999	9999	0	0	0
GHCND:USC00415243	LIPAN TX US	283.5	32.51667	-98.05	19850913	9999	9999	777	0	0
GHCND:USC00415243	LIPAN TX US	283.5	32.51667	-98.05	19850914	9999	9999	0	0	0
GHCND:USC00415243	LIPAN TX US	283.5	32.51667	-98.05	19850915	9999	9999	0	0	0
GHCND:USC00415243	LIPAN TX US	283.5	32.51667	-98.05	19850916	9999	9999	0	0	0
GHCND:USC00415243	LIPAN TX US	283.5	32.51667	-98.05	19850917	9999	9999	0	0	0
GHCND:USC00415243	LIPAN TX US	283.5	32.51667	-98.05	19850918	9999	9999	0	0	0
GHCND:USC00415243	LIPAN TX US	283.5	32.51667	-98.05	19850919	9999	9999	0	0	0
GHCND:USC00415243	LIPAN TX US	283.5	32.51667	-98.05	19850920	9999	9999	0	0	0
GHCND:USC00415243	LIPAN TX US	283.5	32.51667	-98.05	19850921	9999	9999	0	0	0

STATION	STATION_NAME	ELEVATION	LATITUDE	LONGITUDE	DATE	DAPR	MDPR	PRCP	SNOW	SNWD
GHCND:USC00415243	LIPAN TX US	283.5	32.51667	-98.05	19850922	9999	9999	0	0	0
GHCND:USC00415243	LIPAN TX US	283.5	32.51667	-98.05	19850923	9999	9999	0	0	0
GHCND:USC00415243	LIPAN TX US	283.5	32.51667	-98.05	19850924	9999	9999	0	0	0
GHCND:USC00415243	LIPAN TX US	283.5	32.51667	-98.05	19850925	9999	9999	0	0	0
GHCND:USC00415243	LIPAN TX US	283.5	32.51667	-98.05	19850926	9999	9999	0	0	0
GHCND:USC00415243	LIPAN TX US	283.5	32.51667	-98.05	19850927	9999	9999	0	0	0
GHCND:USC00415243	LIPAN TX US	283.5	32.51667	-98.05	19850928	9999	9999	0	0	0
GHCND:USC00415243	LIPAN TX US	283.5	32.51667	-98.05	19850929	9999	9999	267	0	0
GHCND:USC00415243	LIPAN TX US	283.5	32.51667	-98.05	19850930	9999	9999	25	0	0
GHCND:USC00415243	LIPAN TX US	283.5	32.51667	-98.05	19851001	9999	9999	0	0	0
GHCND:USC00415243	LIPAN TX US	283.5	32.51667	-98.05	19851002	9999	9999	0	0	0
GHCND:USC00415243	LIPAN TX US	283.5	32.51667	-98.05	19851003	9999	9999	0	0	0
GHCND:USC00415243	LIPAN TX US	283.5	32.51667	-98.05	19851004	9999	9999	0	0	0
GHCND:USC00415243	LIPAN TX US	283.5	32.51667	-98.05	19851005	9999	9999	0	0	0
GHCND:USC00415243	LIPAN TX US	283.5	32.51667	-98.05	19851006	9999	9999	0	0	0
GHCND:USC00415243	LIPAN TX US	283.5	32.51667	-98.05	19851007	9999	9999	0	0	0
GHCND:USC00415243	LIPAN TX US	283.5	32.51667	-98.05	19851008	9999	9999	0	0	0
GHCND:USC00415243	LIPAN TX US	283.5	32.51667	-98.05	19851009	9999	9999	0	0	0
GHCND:USC00415243	LIPAN TX US	283.5	32.51667	-98.05	19851010	9999	9999	0	0	0
GHCND:USC00415243	LIPAN TX US	283.5	32.51667	-98.05	19851011	9999	9999	0	0	0
GHCND:USC00415243	LIPAN TX US	283.5	32.51667	-98.05	19851012	9999	9999	0	0	0
GHCND:USC00415243	LIPAN TX US	283.5	32.51667	-98.05	19851013	9999	9999	0	0	0
GHCND:USC00415243	LIPAN TX US	283.5	32.51667	-98.05	19851014	9999	9999	30	0	0
GHCND:USC00415243	LIPAN TX US	283.5	32.51667	-98.05	19851015	9999	9999	0	0	0
GHCND:USC00415243	LIPAN TX US	283.5	32.51667	-98.05	19851016	9999	9999	0	0	0
GHCND:USC00415243	LIPAN TX US	283.5	32.51667	-98.05	19851017	9999	9999	445	0	0
GHCND:USC00415243	LIPAN TX US	283.5	32.51667	-98.05	19851018	9999	9999	386	0	0
GHCND:USC00415243	LIPAN TX US	283.5	32.51667	-98.05	19851019	9999	9999	28	0	0
GHCND:USC00415243	LIPAN TX US	283.5	32.51667	-98.05	19851020	9999	9999	0	0	0
GHCND:USC00415243	LIPAN TX US	283.5	32.51667	-98.05	19851021	9999	9999	0	0	0
GHCND:USC00415243	LIPAN TX US	283.5	32.51667	-98.05	19851022	9999	9999	0	0	0
GHCND:USC00415243	LIPAN TX US	283.5	32.51667	-98.05	19851023	9999	9999	0	0	0
GHCND:USC00415243	LIPAN TX US	283.5	32.51667	-98.05	19851024	9999	9999	0	0	0
GHCND:USC00415243	LIPAN TX US	283.5	32.51667	-98.05	19851025	9999	9999	0	0	0
GHCND:USC00415243	LIPAN TX US	283.5	32.51667	-98.05	19851026	9999	9999	0	0	0
GHCND:USC00415243	LIPAN TX US	283.5	32.51667	-98.05	19851027	9999	9999	0	0	0
GHCND:USC00415243	LIPAN TX US	283.5	32.51667	-98.05	19851028	9999	9999	0	0	0
GHCND:USC00415243	LIPAN TX US	283.5	32.51667	-98.05	19851029	9999	9999	81	0	0
GHCND:USC00415243	LIPAN TX US	283.5	32.51667	-98.05	19851030	9999	9999	0	0	0
GHCND:USC00415243	LIPAN TX US	283.5	32.51667	-98.05	19851031	9999	9999	0	0	0
GHCND:USC00415243	LIPAN TX US	283.5	32.51667	-98.05	19851101	9999	9999	0	0	0

STATION	STATION_NAME	ELEVATION	LATITUDE	LONGITUDE	DATE	DAPR	MDPR	PRCP	SNOW	SNWD
GHCND:USC00415243	LIPAN TX US	283.5	32.51667	-98.05	19851102	9999	9999	97	0	0
GHCND:USC00415243	LIPAN TX US	283.5	32.51667	-98.05	19851103	9999	9999	0	0	0
GHCND:USC00415243	LIPAN TX US	283.5	32.51667	-98.05	19851104	9999	9999	0	0	0
GHCND:USC00415243	LIPAN TX US	283.5	32.51667	-98.05	19851105	9999	9999	0	0	0
GHCND:USC00415243	LIPAN TX US	283.5	32.51667	-98.05	19851106	9999	9999	0	0	0
GHCND:USC00415243	LIPAN TX US	283.5	32.51667	-98.05	19851107	9999	9999	0	0	0
GHCND:USC00415243	LIPAN TX US	283.5	32.51667	-98.05	19851108	9999	9999	0	0	0
GHCND:USC00415243	LIPAN TX US	283.5	32.51667	-98.05	19851109	9999	9999	0	0	0
GHCND:USC00415243	LIPAN TX US	283.5	32.51667	-98.05	19851110	9999	9999	0	0	0
GHCND:USC00415243	LIPAN TX US	283.5	32.51667	-98.05	19851111	9999	9999	0	0	0
GHCND:USC00415243	LIPAN TX US	283.5	32.51667	-98.05	19851112	9999	9999	0	0	0
GHCND:USC00415243	LIPAN TX US	283.5	32.51667	-98.05	19851113	9999	9999	0	0	0
GHCND:USC00415243	LIPAN TX US	283.5	32.51667	-98.05	19851114	9999	9999	0	0	0
GHCND:USC00415243	LIPAN TX US	283.5	32.51667	-98.05	19851115	9999	9999	69	0	0
GHCND:USC00415243	LIPAN TX US	283.5	32.51667	-98.05	19851116	9999	9999	13	0	0
GHCND:USC00415243	LIPAN TX US	283.5	32.51667	-98.05	19851117	9999	9999	0	0	0
GHCND:USC00415243	LIPAN TX US	283.5	32.51667	-98.05	19851118	9999	9999	0	0	0
GHCND:USC00415243	LIPAN TX US	283.5	32.51667	-98.05	19851119	9999	9999	0	0	0
GHCND:USC00415243	LIPAN TX US	283.5	32.51667	-98.05	19851120	9999	9999	0	0	0
GHCND:USC00415243	LIPAN TX US	283.5	32.51667	-98.05	19851121	9999	9999	0	0	0
GHCND:USC00415243	LIPAN TX US	283.5	32.51667	-98.05	19851122	9999	9999	0	0	0
GHCND:USC00415243	LIPAN TX US	283.5	32.51667	-98.05	19851123	9999	9999	0	0	0
GHCND:USC00415243	LIPAN TX US	283.5	32.51667	-98.05	19851124	9999	9999	0	0	0
GHCND:USC00415243	LIPAN TX US	283.5	32.51667	-98.05	19851125	9999	9999	0	0	0
GHCND:USC00415243	LIPAN TX US	283.5	32.51667	-98.05	19851126	9999	9999	30	0	0
GHCND:USC00415243	LIPAN TX US	283.5	32.51667	-98.05	19851127	9999	9999	122	0	0
GHCND:USC00415243	LIPAN TX US	283.5	32.51667	-98.05	19851128	9999	9999	0	0	0
GHCND:USC00415243	LIPAN TX US	283.5	32.51667	-98.05	19851129	9999	9999	0	0	0
GHCND:USC00415243	LIPAN TX US	283.5	32.51667	-98.05	19851130	9999	9999	5	0	0
GHCND:USC00415243	LIPAN TX US	283.5	32.51667	-98.05	19851201	9999	9999	43	0	0
GHCND:USC00415243	LIPAN TX US	283.5	32.51667	-98.05	19851202	9999	9999	0	0	0
GHCND:USC00415243	LIPAN TX US	283.5	32.51667	-98.05	19851203	9999	9999	0	0	0
GHCND:USC00415243	LIPAN TX US	283.5	32.51667	-98.05	19851204	9999	9999	0	0	0
GHCND:USC00415243	LIPAN TX US	283.5	32.51667	-98.05	19851205	9999	9999	0	0	0
GHCND:USC00415243	LIPAN TX US	283.5	32.51667	-98.05	19851206	9999	9999	0	0	0
GHCND:USC00415243	LIPAN TX US	283.5	32.51667	-98.05	19851207	9999	9999	0	0	0
GHCND:USC00415243	LIPAN TX US	283.5	32.51667	-98.05	19851208	9999	9999	0	0	0
GHCND:USC00415243	LIPAN TX US	283.5	32.51667	-98.05	19851209	9999	9999	0	0	0
GHCND:USC00415243	LIPAN TX US	283.5	32.51667	-98.05	19851210	9999	9999	0	0	0
GHCND:USC00415243	LIPAN TX US	283.5	32.51667	-98.05	19851211	9999	9999	102	0	0
GHCND:USC00415243	LIPAN TX US	283.5	32.51667	-98.05	19851212	9999	9999	0	0	0



STATION	STATION_NAME	ELEVATION	LATITUDE	LONGITUDE	DATE	DAPR	MDPR	PRCP	SNOW	SNWD
GHCND:USC00415243	LIPAN TX US	283.5	32.51667	-98.05	19860123	9999	9999	0	0	0
GHCND:USC00415243	LIPAN TX US	283.5	32.51667	-98.05	19860124	9999	9999	0	0	0
GHCND:USC00415243	LIPAN TX US	283.5	32.51667	-98.05	19860125	9999	9999	0	0	0
GHCND:USC00415243	LIPAN TX US	283.5	32.51667	-98.05	19860126	9999	9999	0	0	0
GHCND:USC00415243	LIPAN TX US	283.5	32.51667	-98.05	19860127	9999	9999	0	0	0
GHCND:USC00415243	LIPAN TX US	283.5	32.51667	-98.05	19860128	9999	9999	0	0	0
GHCND:USC00415243	LIPAN TX US	283.5	32.51667	-98.05	19860129	9999	9999	0	0	0
GHCND:USC00415243	LIPAN TX US	283.5	32.51667	-98.05	19860130	9999	9999	0	0	0
GHCND:USC00415243	LIPAN TX US	283.5	32.51667	-98.05	19860131	9999	9999	0	0	0
GHCND:USC00415243	LIPAN TX US	283.5	32.51667	-98.05	19860201	9999	9999	0	0	0
GHCND:USC00415243	LIPAN TX US	283.5	32.51667	-98.05	19860202	9999	9999	1016	0	0
GHCND:USC00415243	LIPAN TX US	283.5	32.51667	-98.05	19860203	9999	9999	51	0	0
GHCND:USC00415243	LIPAN TX US	283.5	32.51667	-98.05	19860204	9999	9999	0	0	0
GHCND:USC00415243	LIPAN TX US	283.5	32.51667	-98.05	19860205	9999	9999	135	0	0
GHCND:USC00415243	LIPAN TX US	283.5	32.51667	-98.05	19860206	9999	9999	0	0	0
GHCND:USC00415243	LIPAN TX US	283.5	32.51667	-98.05	19860207	9999	9999	0	0	0
GHCND:USC00415243	LIPAN TX US	283.5	32.51667	-98.05	19860208	9999	9999	0	0	0
GHCND:USC00415243	LIPAN TX US	283.5	32.51667	-98.05	19860209	9999	9999	0	0	0
GHCND:USC00415243	LIPAN TX US	283.5	32.51667	-98.05	19860210	9999	9999	0	0	0
GHCND:USC00415243	LIPAN TX US	283.5	32.51667	-98.05	19860211	9999	9999	0	0	0
GHCND:USC00415243	LIPAN TX US	283.5	32.51667	-98.05	19860212	9999	9999	0	0	0
GHCND:USC00415243	LIPAN TX US	283.5	32.51667	-98.05	19860213	9999	9999	0	0	0
GHCND:USC00415243	LIPAN TX US	283.5	32.51667	-98.05	19860214	9999	9999	0	0	0
GHCND:USC00415243	LIPAN TX US	283.5	32.51667	-98.05	19860215	9999	9999	0	0	0
GHCND:USC00415243	LIPAN TX US	283.5	32.51667	-98.05	19860216	9999	9999	0	0	0
GHCND:USC00415243	LIPAN TX US	283.5	32.51667	-98.05	19860217	9999	9999	0	0	0
GHCND:USC00415243	LIPAN TX US	283.5	32.51667	-98.05	19860218	9999	9999	0	0	0
GHCND:USC00415243	LIPAN TX US	283.5	32.51667	-98.05	19860219	9999	9999	0	0	0
GHCND:USC00415243	LIPAN TX US	283.5	32.51667	-98.05	19860220	9999	9999	0	0	0
GHCND:USC00415243	LIPAN TX US	283.5	32.51667	-98.05	19860221	9999	9999	0	9999	9999
GHCND:USC00415243	LIPAN TX US	283.5	32.51667	-98.05	19860222	9999	9999	0	0	9999
GHCND:USC00415243	LIPAN TX US	283.5	32.51667	-98.05	19860223	9999	9999	0	0	9999
GHCND:USC00415243	LIPAN TX US	283.5	32.51667	-98.05	19860224	9999	9999	0	0	9999
GHCND:USC00415243	LIPAN TX US	283.5	32.51667	-98.05	19860225	9999	9999	0	0	9999
GHCND:USC00415243	LIPAN TX US	283.5	32.51667	-98.05	19860226	9999	9999	0	0	9999
GHCND:USC00415243	LIPAN TX US	283.5	32.51667	-98.05	19860227	9999	9999	0	0	9999
GHCND:USC00415243	LIPAN TX US	283.5	32.51667	-98.05	19860228	9999	9999	0	0	9999
GHCND:USC00415243	LIPAN TX US	283.5	32.51667	-98.05	19860301	9999	9999	0	0	0
GHCND:USC00415243	LIPAN TX US	283.5	32.51667	-98.05	19860302	9999	9999	0	0	0
GHCND:USC00415243	LIPAN TX US	283.5	32.51667	-98.05	19860303	9999	9999	56	0	0
GHCND:USC00415243	LIPAN TX US	283.5	32.51667	-98.05	19860304	9999	9999	0	0	0

STATION	STATION_NAME	ELEVATION	LATITUDE	LONGITUDE	DATE	DAPR	MDPR	PRCP	SNOW	SNWD
GHCND:USC00415243	LIPAN TX US	283.5	32.51667	-98.05	19860305	9999	9999	0	0	0
GHCND:USC00415243	LIPAN TX US	283.5	32.51667	-98.05	19860306	9999	9999	0	0	0
GHCND:USC00415243	LIPAN TX US	283.5	32.51667	-98.05	19860307	9999	9999	0	0	0
GHCND:USC00415243	LIPAN TX US	283.5	32.51667	-98.05	19860308	9999	9999	0	0	0
GHCND:USC00415243	LIPAN TX US	283.5	32.51667	-98.05	19860309	9999	9999	0	0	0
GHCND:USC00415243	LIPAN TX US	283.5	32.51667	-98.05	19860310	9999	9999	5	0	0
GHCND:USC00415243	LIPAN TX US	283.5	32.51667	-98.05	19860311	9999	9999	10	0	0
GHCND:USC00415243	LIPAN TX US	283.5	32.51667	-98.05	19860312	9999	9999	0	0	0
GHCND:USC00415243	LIPAN TX US	283.5	32.51667	-98.05	19860313	9999	9999	0	0	0
GHCND:USC00415243	LIPAN TX US	283.5	32.51667	-98.05	19860314	9999	9999	0	0	0
GHCND:USC00415243	LIPAN TX US	283.5	32.51667	-98.05	19860315	9999	9999	0	0	0
GHCND:USC00415243	LIPAN TX US	283.5	32.51667	-98.05	19860316	9999	9999	0	0	0
GHCND:USC00415243	LIPAN TX US	283.5	32.51667	-98.05	19860317	9999	9999	0	0	0
GHCND:USC00415243	LIPAN TX US	283.5	32.51667	-98.05	19860318	9999	9999	18	0	0
GHCND:USC00415243	LIPAN TX US	283.5	32.51667	-98.05	19860319	9999	9999	0	0	0
GHCND:USC00415243	LIPAN TX US	283.5	32.51667	-98.05	19860320	9999	9999	0	0	0
GHCND:USC00415243	LIPAN TX US	283.5	32.51667	-98.05	19860321	9999	9999	0	0	0
GHCND:USC00415243	LIPAN TX US	283.5	32.51667	-98.05	19860322	9999	9999	0	0	0
GHCND:USC00415243	LIPAN TX US	283.5	32.51667	-98.05	19860323	9999	9999	0	0	0
GHCND:USC00415243	LIPAN TX US	283.5	32.51667	-98.05	19860324	9999	9999	0	0	0
GHCND:USC00415243	LIPAN TX US	283.5	32.51667	-98.05	19860325	9999	9999	0	0	0
GHCND:USC00415243	LIPAN TX US	283.5	32.51667	-98.05	19860326	9999	9999	0	0	0
GHCND:USC00415243	LIPAN TX US	283.5	32.51667	-98.05	19860327	9999	9999	0	0	0
GHCND:USC00415243	LIPAN TX US	283.5	32.51667	-98.05	19860328	9999	9999	0	0	0
GHCND:USC00415243	LIPAN TX US	283.5	32.51667	-98.05	19860329	9999	9999	0	0	0
GHCND:USC00415243	LIPAN TX US	283.5	32.51667	-98.05	19860330	9999	9999	0	0	0
GHCND:USC00415243	LIPAN TX US	283.5	32.51667	-98.05	19860331	9999	9999	0	0	0
GHCND:USC00415243	LIPAN TX US	283.5	32.51667	-98.05	19860401	9999	9999	0	0	0
GHCND:USC00415243	LIPAN TX US	283.5	32.51667	-98.05	19860402	9999	9999	0	0	0
GHCND:USC00415243	LIPAN TX US	283.5	32.51667	-98.05	19860403	9999	9999	0	0	0
GHCND:USC00415243	LIPAN TX US	283.5	32.51667	-98.05	19860404	9999	9999	0	0	0
GHCND:USC00415243	LIPAN TX US	283.5	32.51667	-98.05	19860405	9999	9999	0	0	0
GHCND:USC00415243	LIPAN TX US	283.5	32.51667	-98.05	19860406	9999	9999	0	0	0
GHCND:USC00415243	LIPAN TX US	283.5	32.51667	-98.05	19860407	9999	9999	0	0	0
GHCND:USC00415243	LIPAN TX US	283.5	32.51667	-98.05	19860408	9999	9999	0	0	0
GHCND:USC00415243	LIPAN TX US	283.5	32.51667	-98.05	19860409	9999	9999	58	0	0
GHCND:USC00415243	LIPAN TX US	283.5	32.51667	-98.05	19860410	9999	9999	0	0	0
GHCND:USC00415243	LIPAN TX US	283.5	32.51667	-98.05	19860411	9999	9999	0	0	0
GHCND:USC00415243	LIPAN TX US	283.5	32.51667	-98.05	19860412	9999	9999	0	0	0
GHCND:USC00415243	LIPAN TX US	283.5	32.51667	-98.05	19860413	9999	9999	0	0	0
GHCND:USC00415243	LIPAN TX US	283.5	32.51667	-98.05	19860414	9999	9999	0	0	0

STATION	STATION_NAME	ELEVATION	LATITUDE	LONGITUDE	DATE	DAPR	MDPR	PRCP	SNOW	SNWD
GHCND:USC00415243	LIPAN TX US	283.5	32.51667	-98.05	19860415	9999	9999	0	0	0
GHCND:USC00415243	LIPAN TX US	283.5	32.51667	-98.05	19860416	9999	9999	0	0	0
GHCND:USC00415243	LIPAN TX US	283.5	32.51667	-98.05	19860417	9999	9999	0	0	0
GHCND:USC00415243	LIPAN TX US	283.5	32.51667	-98.05	19860418	9999	9999	64	0	0
GHCND:USC00415243	LIPAN TX US	283.5	32.51667	-98.05	19860419	9999	9999	246	0	0
GHCND:USC00415243	LIPAN TX US	283.5	32.51667	-98.05	19860420	9999	9999	0	0	0
GHCND:USC00415243	LIPAN TX US	283.5	32.51667	-98.05	19860421	9999	9999	0	0	0
GHCND:USC00415243	LIPAN TX US	283.5	32.51667	-98.05	19860422	9999	9999	0	0	0
GHCND:USC00415243	LIPAN TX US	283.5	32.51667	-98.05	19860423	9999	9999	0	0	0
GHCND:USC00415243	LIPAN TX US	283.5	32.51667	-98.05	19860424	9999	9999	0	0	0
GHCND:USC00415243	LIPAN TX US	283.5	32.51667	-98.05	19860425	9999	9999	0	0	0
GHCND:USC00415243	LIPAN TX US	283.5	32.51667	-98.05	19860426	9999	9999	0	0	0
GHCND:USC00415243	LIPAN TX US	283.5	32.51667	-98.05	19860427	9999	9999	0	0	0
GHCND:USC00415243	LIPAN TX US	283.5	32.51667	-98.05	19860428	9999	9999	0	0	0
GHCND:USC00415243	LIPAN TX US	283.5	32.51667	-98.05	19860429	9999	9999	56	0	0
GHCND:USC00415243	LIPAN TX US	283.5	32.51667	-98.05	19860430	9999	9999	196	0	0
GHCND:USC00415243	LIPAN TX US	283.5	32.51667	-98.05	19860501	9999	9999	0	0	0
GHCND:USC00415243	LIPAN TX US	283.5	32.51667	-98.05	19860502	9999	9999	0	0	0
GHCND:USC00415243	LIPAN TX US	283.5	32.51667	-98.05	19860503	9999	9999	0	0	0
GHCND:USC00415243	LIPAN TX US	283.5	32.51667	-98.05	19860504	9999	9999	0	0	0
GHCND:USC00415243	LIPAN TX US	283.5	32.51667	-98.05	19860505	9999	9999	0	0	0
GHCND:USC00415243	LIPAN TX US	283.5	32.51667	-98.05	19860506	9999	9999	0	0	0
GHCND:USC00415243	LIPAN TX US	283.5	32.51667	-98.05	19860507	9999	9999	0	0	0
GHCND:USC00415243	LIPAN TX US	283.5	32.51667	-98.05	19860508	9999	9999	0	0	0
GHCND:USC00415243	LIPAN TX US	283.5	32.51667	-98.05	19860509	9999	9999	64	0	0
GHCND:USC00415243	LIPAN TX US	283.5	32.51667	-98.05	19860510	9999	9999	193	0	0
GHCND:USC00415243	LIPAN TX US	283.5	32.51667	-98.05	19860511	9999	9999	0	0	0
GHCND:USC00415243	LIPAN TX US	283.5	32.51667	-98.05	19860512	9999	9999	0	0	0
GHCND:USC00415243	LIPAN TX US	283.5	32.51667	-98.05	19860513	9999	9999	0	0	0
GHCND:USC00415243	LIPAN TX US	283.5	32.51667	-98.05	19860514	9999	9999	0	0	0
GHCND:USC00415243	LIPAN TX US	283.5	32.51667	-98.05	19860515	9999	9999	0	0	0
GHCND:USC00415243	LIPAN TX US	283.5	32.51667	-98.05	19860516	9999	9999	0	0	0
GHCND:USC00415243	LIPAN TX US	283.5	32.51667	-98.05	19860517	9999	9999	0	0	0
GHCND:USC00415243	LIPAN TX US	283.5	32.51667	-98.05	19860518	9999	9999	508	0	0
GHCND:USC00415243	LIPAN TX US	283.5	32.51667	-98.05	19860519	9999	9999	0	0	0
GHCND:USC00415243	LIPAN TX US	283.5	32.51667	-98.05	19860520	9999	9999	0	0	0
GHCND:USC00415243	LIPAN TX US	283.5	32.51667	-98.05	19860521	9999	9999	0	0	0
GHCND:USC00415243	LIPAN TX US	283.5	32.51667	-98.05	19860522	9999	9999	0	0	0
GHCND:USC00415243	LIPAN TX US	283.5	32.51667	-98.05	19860523	9999	9999	0	0	0
GHCND:USC00415243	LIPAN TX US	283.5	32.51667	-98.05	19860524	9999	9999	0	0	0
GHCND:USC00415243	LIPAN TX US	283.5	32.51667	-98.05	19860525	9999	9999	381	0	0



STATION	STATION_NAME	ELEVATION	LATITUDE	LONGITUDE	DATE	DAPR	MDPR	PRCP	SNOW	SNWD
GHCND:USC00415243	LIPAN TX US	283.5	32.51667	-98.05	19860526	9999	9999	13	0	0
GHCND:USC00415243	LIPAN TX US	283.5	32.51667	-98.05	19860527	9999	9999	267	0	0
GHCND:USC00415243	LIPAN TX US	283.5	32.51667	-98.05	19860528	9999	9999	0	0	0
GHCND:USC00415243	LIPAN TX US	283.5	32.51667	-98.05	19860529	9999	9999	0	0	0
GHCND:USC00415243	LIPAN TX US	283.5	32.51667	-98.05	19860530	9999	9999	0	0	0
GHCND:USC00415243	LIPAN TX US	283.5	32.51667	-98.05	19860531	9999	9999	0	0	0
GHCND:USC00415243	LIPAN TX US	283.5	32.51667	-98.05	19860601	9999	9999	58	0	0
GHCND:USC00415243	LIPAN TX US	283.5	32.51667	-98.05	19860602	9999	9999	107	0	0
GHCND:USC00415243	LIPAN TX US	283.5	32.51667	-98.05	19860603	9999	9999	0	0	0
GHCND:USC00415243	LIPAN TX US	283.5	32.51667	-98.05	19860604	9999	9999	58	0	0
GHCND:USC00415243	LIPAN TX US	283.5	32.51667	-98.05	19860605	9999	9999	107	0	0
GHCND:USC00415243	LIPAN TX US	283.5	32.51667	-98.05	19860606	9999	9999	15	0	0
GHCND:USC00415243	LIPAN TX US	283.5	32.51667	-98.05	19860607	9999	9999	249	0	0
GHCND:USC00415243	LIPAN TX US	283.5	32.51667	-98.05	19860608	9999	9999	71	0	0
GHCND:USC00415243	LIPAN TX US	283.5	32.51667	-98.05	19860609	9999	9999	0	0	0
GHCND:USC00415243	LIPAN TX US	283.5	32.51667	-98.05	19860610	9999	9999	66	0	0
GHCND:USC00415243	LIPAN TX US	283.5	32.51667	-98.05	19860611	9999	9999	0	0	0
GHCND:USC00415243	LIPAN TX US	283.5	32.51667	-98.05	19860612	9999	9999	13	0	0
GHCND:USC00415243	LIPAN TX US	283.5	32.51667	-98.05	19860613	9999	9999	0	0	0
GHCND:USC00415243	LIPAN TX US	283.5	32.51667	-98.05	19860614	9999	9999	0	0	0
GHCND:USC00415243	LIPAN TX US	283.5	32.51667	-98.05	19860615	9999	9999	0	0	0
GHCND:USC00415243	LIPAN TX US	283.5	32.51667	-98.05	19860616	9999	9999	0	0	0
GHCND:USC00415243	LIPAN TX US	283.5	32.51667	-98.05	19860617	9999	9999	0	0	0
GHCND:USC00415243	LIPAN TX US	283.5	32.51667	-98.05	19860618	9999	9999	0	0	0
GHCND:USC00415243	LIPAN TX US	283.5	32.51667	-98.05	19860619	9999	9999	0	0	0
GHCND:USC00415243	LIPAN TX US	283.5	32.51667	-98.05	19860620	9999	9999	0	0	0
GHCND:USC00415243	LIPAN TX US	283.5	32.51667	-98.05	19860621	9999	9999	0	0	0
GHCND:USC00415243	LIPAN TX US	283.5	32.51667	-98.05	19860622	9999	9999	0	0	0
GHCND:USC00415243	LIPAN TX US	283.5	32.51667	-98.05	19860623	9999	9999	0	0	0
GHCND:USC00415243	LIPAN TX US	283.5	32.51667	-98.05	19860624	9999	9999	0	0	0
GHCND:USC00415243	LIPAN TX US	283.5	32.51667	-98.05	19860625	9999	9999	0	0	0
GHCND:USC00415243	LIPAN TX US	283.5	32.51667	-98.05	19860626	9999	9999	0	0	0
GHCND:USC00415243	LIPAN TX US	283.5	32.51667	-98.05	19860627	9999	9999	0	0	0
GHCND:USC00415243	LIPAN TX US	283.5	32.51667	-98.05	19860628	9999	9999	0	0	0
GHCND:USC00415243	LIPAN TX US	283.5	32.51667	-98.05	19860629	9999	9999	0	0	0
GHCND:USC00415243	LIPAN TX US	283.5	32.51667	-98.05	19860630	9999	9999	0	0	0
GHCND:USC00415243	LIPAN TX US	283.5	32.51667	-98.05	19860701	9999	9999	0	0	0
GHCND:USC00415243	LIPAN TX US	283.5	32.51667	-98.05	19860702	9999	9999	0	0	0
GHCND:USC00415243	LIPAN TX US	283.5	32.51667	-98.05	19860703	9999	9999	0	0	0
GHCND:USC00415243	LIPAN TX US	283.5	32.51667	-98.05	19860704	9999	9999	0	0	0
GHCND:USC00415243	LIPAN TX US	283.5	32.51667	-98.05	19860705	9999	9999	0	0	0

STATION	STATION_NAME	ELEVATION	LATITUDE	LONGITUDE	DATE	DAPR	MDPR	PRCP	SNOW	SNWD
GHCND:USC00415243	LIPAN TX US	283.5	32.51667	-98.05	19860706	9999	9999	0	0	0
GHCND:USC00415243	LIPAN TX US	283.5	32.51667	-98.05	19860707	9999	9999	0	0	0
GHCND:USC00415243	LIPAN TX US	283.5	32.51667	-98.05	19860708	9999	9999	0	0	0
GHCND:USC00415243	LIPAN TX US	283.5	32.51667	-98.05	19860709	9999	9999	0	0	0
GHCND:USC00415243	LIPAN TX US	283.5	32.51667	-98.05	19860710	9999	9999	302	0	0
GHCND:USC00415243	LIPAN TX US	283.5	32.51667	-98.05	19860711	9999	9999	0	0	0
GHCND:USC00415243	LIPAN TX US	283.5	32.51667	-98.05	19860712	9999	9999	0	0	0
GHCND:USC00415243	LIPAN TX US	283.5	32.51667	-98.05	19860713	9999	9999	0	0	0
GHCND:USC00415243	LIPAN TX US	283.5	32.51667	-98.05	19860714	9999	9999	0	0	0
GHCND:USC00415243	LIPAN TX US	283.5	32.51667	-98.05	19860715	9999	9999	0	0	0
GHCND:USC00415243	LIPAN TX US	283.5	32.51667	-98.05	19860716	9999	9999	0	0	0
GHCND:USC00415243	LIPAN TX US	283.5	32.51667	-98.05	19860717	9999	9999	0	0	0
GHCND:USC00415243	LIPAN TX US	283.5	32.51667	-98.05	19860718	9999	9999	0	0	0
GHCND:USC00415243	LIPAN TX US	283.5	32.51667	-98.05	19860719	9999	9999	0	0	0
GHCND:USC00415243	LIPAN TX US	283.5	32.51667	-98.05	19860720	9999	9999	0	0	0
GHCND:USC00415243	LIPAN TX US	283.5	32.51667	-98.05	19860721	9999	9999	48	0	0
GHCND:USC00415243	LIPAN TX US	283.5	32.51667	-98.05	19860722	9999	9999	0	0	0
GHCND:USC00415243	LIPAN TX US	283.5	32.51667	-98.05	19860723	9999	9999	0	0	0
GHCND:USC00415243	LIPAN TX US	283.5	32.51667	-98.05	19860724	9999	9999	0	0	0
GHCND:USC00415243	LIPAN TX US	283.5	32.51667	-98.05	19860725	9999	9999	0	0	0
GHCND:USC00415243	LIPAN TX US	283.5	32.51667	-98.05	19860726	9999	9999	0	0	0
GHCND:USC00415243	LIPAN TX US	283.5	32.51667	-98.05	19860727	9999	9999	0	0	0
GHCND:USC00415243	LIPAN TX US	283.5	32.51667	-98.05	19860728	9999	9999	0	0	0
GHCND:USC00415243	LIPAN TX US	283.5	32.51667	-98.05	19860729	9999	9999	0	0	0
GHCND:USC00415243	LIPAN TX US	283.5	32.51667	-98.05	19860730	9999	9999	0	0	0
GHCND:USC00415243	LIPAN TX US	283.5	32.51667	-98.05	19860731	9999	9999	0	0	0
GHCND:USC00415243	LIPAN TX US	283.5	32.51667	-98.05	19860801	9999	9999	0	0	0
GHCND:USC00415243	LIPAN TX US	283.5	32.51667	-98.05	19860802	9999	9999	0	0	0
GHCND:USC00415243	LIPAN TX US	283.5	32.51667	-98.05	19860803	9999	9999	536	0	0
GHCND:USC00415243	LIPAN TX US	283.5	32.51667	-98.05	19860804	9999	9999	0	0	0
GHCND:USC00415243	LIPAN TX US	283.5	32.51667	-98.05	19860805	9999	9999	0	0	0
GHCND:USC00415243	LIPAN TX US	283.5	32.51667	-98.05	19860806	9999	9999	30	0	0
GHCND:USC00415243	LIPAN TX US	283.5	32.51667	-98.05	19860807	9999	9999	0	0	0
GHCND:USC00415243	LIPAN TX US	283.5	32.51667	-98.05	19860808	9999	9999	0	0	0
GHCND:USC00415243	LIPAN TX US	283.5	32.51667	-98.05	19860809	9999	9999	0	0	0
GHCND:USC00415243	LIPAN TX US	283.5	32.51667	-98.05	19860810	9999	9999	0	0	0
GHCND:USC00415243	LIPAN TX US	283.5	32.51667	-98.05	19860811	9999	9999	0	0	0
GHCND:USC00415243	LIPAN TX US	283.5	32.51667	-98.05	19860812	9999	9999	0	0	0
GHCND:USC00415243	LIPAN TX US	283.5	32.51667	-98.05	19860813	9999	9999	0	0	0
GHCND:USC00415243	LIPAN TX US	283.5	32.51667	-98.05	19860814	9999	9999	0	0	0
GHCND:USC00415243	LIPAN TX US	283.5	32.51667	-98.05	19860815	9999	9999	0	0	0



STATION	STATION_NAME	ELEVATION	LATITUDE	LONGITUDE	DATE	DAPR	MDPR	PRCP	SNOW	SNWD
GHCND:USC00415243	LIPAN TX US	283.5	32.51667	-98.05	19860926	9999	9999	0	0	0
GHCND:USC00415243	LIPAN TX US	283.5	32.51667	-98.05	19860927	9999	9999	0	0	0
GHCND:USC00415243	LIPAN TX US	283.5	32.51667	-98.05	19860928	9999	9999	0	0	0
GHCND:USC00415243	LIPAN TX US	283.5	32.51667	-98.05	19860929	9999	9999	86	0	0
GHCND:USC00415243	LIPAN TX US	283.5	32.51667	-98.05	19860930	9999	9999	0	0	0
GHCND:USC00415243	LIPAN TX US	283.5	32.51667	-98.05	19861001	9999	9999	0	0	0
GHCND:USC00415243	LIPAN TX US	283.5	32.51667	-98.05	19861002	9999	9999	0	0	0
GHCND:USC00415243	LIPAN TX US	283.5	32.51667	-98.05	19861003	9999	9999	0	0	0
GHCND:USC00415243	LIPAN TX US	283.5	32.51667	-98.05	19861004	9999	9999	137	0	0
GHCND:USC00415243	LIPAN TX US	283.5	32.51667	-98.05	19861005	9999	9999	279	0	0
GHCND:USC00415243	LIPAN TX US	283.5	32.51667	-98.05	19861006	9999	9999	432	0	0
GHCND:USC00415243	LIPAN TX US	283.5	32.51667	-98.05	19861007	9999	9999	140	0	0
GHCND:USC00415243	LIPAN TX US	283.5	32.51667	-98.05	19861008	9999	9999	0	0	0
GHCND:USC00415243	LIPAN TX US	283.5	32.51667	-98.05	19861009	9999	9999	127	0	0
GHCND:USC00415243	LIPAN TX US	283.5	32.51667	-98.05	19861010	9999	9999	152	0	0
GHCND:USC00415243	LIPAN TX US	283.5	32.51667	-98.05	19861011	9999	9999	178	0	0
GHCND:USC00415243	LIPAN TX US	283.5	32.51667	-98.05	19861012	9999	9999	0	0	0
GHCND:USC00415243	LIPAN TX US	283.5	32.51667	-98.05	19861013	9999	9999	0	0	0
GHCND:USC00415243	LIPAN TX US	283.5	32.51667	-98.05	19861014	9999	9999	0	0	0
GHCND:USC00415243	LIPAN TX US	283.5	32.51667	-98.05	19861015	9999	9999	0	0	0
GHCND:USC00415243	LIPAN TX US	283.5	32.51667	-98.05	19861016	9999	9999	0	0	0
GHCND:USC00415243	LIPAN TX US	283.5	32.51667	-98.05	19861017	9999	9999	0	0	0
GHCND:USC00415243	LIPAN TX US	283.5	32.51667	-98.05	19861018	9999	9999	0	0	0
GHCND:USC00415243	LIPAN TX US	283.5	32.51667	-98.05	19861019	9999	9999	0	0	0
GHCND:USC00415243	LIPAN TX US	283.5	32.51667	-98.05	19861020	9999	9999	0	0	0
GHCND:USC00415243	LIPAN TX US	283.5	32.51667	-98.05	19861021	9999	9999	0	0	0
GHCND:USC00415243	LIPAN TX US	283.5	32.51667	-98.05	19861022	9999	9999	0	0	0
GHCND:USC00415243	LIPAN TX US	283.5	32.51667	-98.05	19861023	9999	9999	0	0	0
GHCND:USC00415243	LIPAN TX US	283.5	32.51667	-98.05	19861024	9999	9999	0	0	0
GHCND:USC00415243	LIPAN TX US	283.5	32.51667	-98.05	19861025	9999	9999	0	0	0
GHCND:USC00415243	LIPAN TX US	283.5	32.51667	-98.05	19861026	9999	9999	0	0	0
GHCND:USC00415243	LIPAN TX US	283.5	32.51667	-98.05	19861027	9999	9999	0	0	0
GHCND:USC00415243	LIPAN TX US	283.5	32.51667	-98.05	19861028	9999	9999	0	0	0
GHCND:USC00415243	LIPAN TX US	283.5	32.51667	-98.05	19861029	9999	9999	0	0	0
GHCND:USC00415243	LIPAN TX US	283.5	32.51667	-98.05	19861030	9999	9999	0	0	0
GHCND:USC00415243	LIPAN TX US	283.5	32.51667	-98.05	19861031	9999	9999	0	0	0
GHCND:USC00415243	LIPAN TX US	283.5	32.51667	-98.05	19861101	9999	9999	0	0	0
GHCND:USC00415243	LIPAN TX US	283.5	32.51667	-98.05	19861102	9999	9999	0	0	0
GHCND:USC00415243	LIPAN TX US	283.5	32.51667	-98.05	19861103	9999	9999	0	0	0
GHCND:USC00415243	LIPAN TX US	283.5	32.51667	-98.05	19861104	9999	9999	203	0	0
GHCND:USC00415243	LIPAN TX US	283.5	32.51667	-98.05	19861105	9999	9999	0	0	0

STATION	STATION_NAME	ELEVATION	LATITUDE	LONGITUDE	DATE	DAPR	MDPR	PRCP	SNOW	SNWD
GHCND:USC00415243	LIPAN TX US	283.5	32.51667	-98.05	19861106	9999	9999	0	0	0
GHCND:USC00415243	LIPAN TX US	283.5	32.51667	-98.05	19861107	9999	9999	0	0	0
GHCND:USC00415243	LIPAN TX US	283.5	32.51667	-98.05	19861108	9999	9999	0	0	0
GHCND:USC00415243	LIPAN TX US	283.5	32.51667	-98.05	19861109	9999	9999	0	0	0
GHCND:USC00415243	LIPAN TX US	283.5	32.51667	-98.05	19861110	9999	9999	0	0	0
GHCND:USC00415243	LIPAN TX US	283.5	32.51667	-98.05	19861111	9999	9999	127	0	0
GHCND:USC00415243	LIPAN TX US	283.5	32.51667	-98.05	19861112	9999	9999	0	0	0
GHCND:USC00415243	LIPAN TX US	283.5	32.51667	-98.05	19861113	9999	9999	0	0	0
GHCND:USC00415243	LIPAN TX US	283.5	32.51667	-98.05	19861114	9999	9999	0	0	0
GHCND:USC00415243	LIPAN TX US	283.5	32.51667	-98.05	19861115	9999	9999	0	0	0
GHCND:USC00415243	LIPAN TX US	283.5	32.51667	-98.05	19861116	9999	9999	0	0	0
GHCND:USC00415243	LIPAN TX US	283.5	32.51667	-98.05	19861117	9999	9999	0	0	0
GHCND:USC00415243	LIPAN TX US	283.5	32.51667	-98.05	19861118	9999	9999	0	0	0
GHCND:USC00415243	LIPAN TX US	283.5	32.51667	-98.05	19861119	9999	9999	0	0	0
GHCND:USC00415243	LIPAN TX US	283.5	32.51667	-98.05	19861120	9999	9999	0	0	0
GHCND:USC00415243	LIPAN TX US	283.5	32.51667	-98.05	19861121	9999	9999	0	0	0
GHCND:USC00415243	LIPAN TX US	283.5	32.51667	-98.05	19861122	9999	9999	0	0	0
GHCND:USC00415243	LIPAN TX US	283.5	32.51667	-98.05	19861123	9999	9999	0	0	0
GHCND:USC00415243	LIPAN TX US	283.5	32.51667	-98.05	19861124	9999	9999	0	0	0
GHCND:USC00415243	LIPAN TX US	283.5	32.51667	-98.05	19861125	9999	9999	330	0	0
GHCND:USC00415243	LIPAN TX US	283.5	32.51667	-98.05	19861126	9999	9999	0	0	0
GHCND:USC00415243	LIPAN TX US	283.5	32.51667	-98.05	19861127	9999	9999	0	0	0
GHCND:USC00415243	LIPAN TX US	283.5	32.51667	-98.05	19861128	9999	9999	0	0	0
GHCND:USC00415243	LIPAN TX US	283.5	32.51667	-98.05	19861129	9999	9999	0	0	0
GHCND:USC00415243	LIPAN TX US	283.5	32.51667	-98.05	19861130	9999	9999	0	0	0
GHCND:USC00415243	LIPAN TX US	283.5	32.51667	-98.05	19861201	9999	9999	0	0	0
GHCND:USC00415243	LIPAN TX US	283.5	32.51667	-98.05	19861202	9999	9999	0	0	0
GHCND:USC00415243	LIPAN TX US	283.5	32.51667	-98.05	19861203	9999	9999	0	0	0
GHCND:USC00415243	LIPAN TX US	283.5	32.51667	-98.05	19861204	9999	9999	0	0	0
GHCND:USC00415243	LIPAN TX US	283.5	32.51667	-98.05	19861205	9999	9999	0	0	0
GHCND:USC00415243	LIPAN TX US	283.5	32.51667	-98.05	19861206	9999	9999	0	0	0
GHCND:USC00415243	LIPAN TX US	283.5	32.51667	-98.05	19861207	9999	9999	97	0	0
GHCND:USC00415243	LIPAN TX US	283.5	32.51667	-98.05	19861208	9999	9999	0	0	0
GHCND:USC00415243	LIPAN TX US	283.5	32.51667	-98.05	19861209	9999	9999	203	0	0
GHCND:USC00415243	LIPAN TX US	283.5	32.51667	-98.05	19861210	9999	9999	0	0	0
GHCND:USC00415243	LIPAN TX US	283.5	32.51667	-98.05	19861211	9999	9999	0	0	0
GHCND:USC00415243	LIPAN TX US	283.5	32.51667	-98.05	19861212	9999	9999	152	0	0
GHCND:USC00415243	LIPAN TX US	283.5	32.51667	-98.05	19861213	9999	9999	0	0	0
GHCND:USC00415243	LIPAN TX US	283.5	32.51667	-98.05	19861214	9999	9999	0	0	0
GHCND:USC00415243	LIPAN TX US	283.5	32.51667	-98.05	19861215	9999	9999	0	0	0
GHCND:USC00415243	LIPAN TX US	283.5	32.51667	-98.05	19861216	9999	9999	69	0	0

STATION	STATION_NAME	ELEVATION	LATITUDE	LONGITUDE	DATE	DAPR	MDPR	PRCP	SNOW	SNWD
GHCND:USC00415243	LIPAN TX US	283.5	32.51667	-98.05	19861217	9999	9999	0	0	0
GHCND:USC00415243	LIPAN TX US	283.5	32.51667	-98.05	19861218	9999	9999	325	0	0
GHCND:USC00415243	LIPAN TX US	283.5	32.51667	-98.05	19861219	9999	9999	107	0	0
GHCND:USC00415243	LIPAN TX US	283.5	32.51667	-98.05	19861220	9999	9999	0	0	0
GHCND:USC00415243	LIPAN TX US	283.5	32.51667	-98.05	19861221	9999	9999	0	0	0
GHCND:USC00415243	LIPAN TX US	283.5	32.51667	-98.05	19861222	9999	9999	0	0	0
GHCND:USC00415243	LIPAN TX US	283.5	32.51667	-98.05	19861223	9999	9999	0	0	0
GHCND:USC00415243	LIPAN TX US	283.5	32.51667	-98.05	19861224	9999	9999	0	0	0
GHCND:USC00415243	LIPAN TX US	283.5	32.51667	-98.05	19861225	9999	9999	0	0	0
GHCND:USC00415243	LIPAN TX US	283.5	32.51667	-98.05	19861226	9999	9999	0	0	0
GHCND:USC00415243	LIPAN TX US	283.5	32.51667	-98.05	19861227	9999	9999	0	0	0
GHCND:USC00415243	LIPAN TX US	283.5	32.51667	-98.05	19861228	9999	9999	0	0	0
GHCND:USC00415243	LIPAN TX US	283.5	32.51667	-98.05	19861229	9999	9999	0	0	0
GHCND:USC00415243	LIPAN TX US	283.5	32.51667	-98.05	19861230	9999	9999	0	0	0
GHCND:USC00415243	LIPAN TX US	283.5	32.51667	-98.05	19861231	9999	9999	0	9999	9999
GHCND:USC00415243	LIPAN TX US	283.5	32.51667	-98.05	19870101	9999	9999	0	0	0
GHCND:USC00415243	LIPAN TX US	283.5	32.51667	-98.05	19870102	9999	9999	0	0	0
GHCND:USC00415243	LIPAN TX US	283.5	32.51667	-98.05	19870103	9999	9999	0	0	0
GHCND:USC00415243	LIPAN TX US	283.5	32.51667	-98.05	19870104	9999	9999	0	0	0
GHCND:USC00415243	LIPAN TX US	283.5	32.51667	-98.05	19870105	9999	9999	0	0	0
GHCND:USC00415243	LIPAN TX US	283.5	32.51667	-98.05	19870106	9999	9999	0	0	0
GHCND:USC00415243	LIPAN TX US	283.5	32.51667	-98.05	19870107	9999	9999	0	0	0
GHCND:USC00415243	LIPAN TX US	283.5	32.51667	-98.05	19870108	9999	9999	0	0	0
GHCND:USC00415243	LIPAN TX US	283.5	32.51667	-98.05	19870109	9999	9999	381	0	0
GHCND:USC00415243	LIPAN TX US	283.5	32.51667	-98.05	19870110	9999	9999	0	0	0
GHCND:USC00415243	LIPAN TX US	283.5	32.51667	-98.05	19870111	9999	9999	0	0	0
GHCND:USC00415243	LIPAN TX US	283.5	32.51667	-98.05	19870112	9999	9999	0	0	0
GHCND:USC00415243	LIPAN TX US	283.5	32.51667	-98.05	19870113	9999	9999	0	0	0
GHCND:USC00415243	LIPAN TX US	283.5	32.51667	-98.05	19870114	9999	9999	0	0	0
GHCND:USC00415243	LIPAN TX US	283.5	32.51667	-98.05	19870115	9999	9999	0	0	0
GHCND:USC00415243	LIPAN TX US	283.5	32.51667	-98.05	19870116	9999	9999	0	0	0
GHCND:USC00415243	LIPAN TX US	283.5	32.51667	-98.05	19870117	9999	9999	0	0	0
GHCND:USC00415243	LIPAN TX US	283.5	32.51667	-98.05	19870118	9999	9999	140	0	0
GHCND:USC00415243	LIPAN TX US	283.5	32.51667	-98.05	19870119	9999	9999	0	0	0
GHCND:USC00415243	LIPAN TX US	283.5	32.51667	-98.05	19870120	9999	9999	0	0	0
GHCND:USC00415243	LIPAN TX US	283.5	32.51667	-98.05	19870121	9999	9999	0	0	0
GHCND:USC00415243	LIPAN TX US	283.5	32.51667	-98.05	19870122	9999	9999	0	0	0
GHCND:USC00415243	LIPAN TX US	283.5	32.51667	-98.05	19870123	9999	9999	0	0	0
GHCND:USC00415243	LIPAN TX US	283.5	32.51667	-98.05	19870124	9999	9999	0	0	0
GHCND:USC00415243	LIPAN TX US	283.5	32.51667	-98.05	19870125	9999	9999	0	0	0
GHCND:USC00415243	LIPAN TX US	283.5	32.51667	-98.05	19870126	9999	9999	0	0	0

STATION	STATION_NAME	ELEVATION	LATITUDE	LONGITUDE	DATE	DAPR	MDPR	PRCP	SNOW	SNWD
GHCND:USC00415243	LIPAN TX US	283.5	32.51667	-98.05	19870127	9999	9999	0	0	0
GHCND:USC00415243	LIPAN TX US	283.5	32.51667	-98.05	19870128	9999	9999	0	0	0
GHCND:USC00415243	LIPAN TX US	283.5	32.51667	-98.05	19870129	9999	9999	0	0	0
GHCND:USC00415243	LIPAN TX US	283.5	32.51667	-98.05	19870130	9999	9999	0	0	0
GHCND:USC00415243	LIPAN TX US	283.5	32.51667	-98.05	19870131	9999	9999	0	0	0
GHCND:USC00415243	LIPAN TX US	283.5	32.51667	-98.05	19870201	9999	9999	142	0	0
GHCND:USC00415243	LIPAN TX US	283.5	32.51667	-98.05	19870202	9999	9999	0	0	0
GHCND:USC00415243	LIPAN TX US	283.5	32.51667	-98.05	19870203	9999	9999	0	0	0
GHCND:USC00415243	LIPAN TX US	283.5	32.51667	-98.05	19870204	9999	9999	0	0	0
GHCND:USC00415243	LIPAN TX US	283.5	32.51667	-98.05	19870205	9999	9999	0	0	0
GHCND:USC00415243	LIPAN TX US	283.5	32.51667	-98.05	19870206	9999	9999	168	0	0
GHCND:USC00415243	LIPAN TX US	283.5	32.51667	-98.05	19870207	9999	9999	0	0	0
GHCND:USC00415243	LIPAN TX US	283.5	32.51667	-98.05	19870208	9999	9999	0	0	0
GHCND:USC00415243	LIPAN TX US	283.5	32.51667	-98.05	19870209	9999	9999	0	0	0
GHCND:USC00415243	LIPAN TX US	283.5	32.51667	-98.05	19870210	9999	9999	0	0	0
GHCND:USC00415243	LIPAN TX US	283.5	32.51667	-98.05	19870211	9999	9999	0	0	0
GHCND:USC00415243	LIPAN TX US	283.5	32.51667	-98.05	19870212	9999	9999	0	0	0
GHCND:USC00415243	LIPAN TX US	283.5	32.51667	-98.05	19870213	9999	9999	0	0	0
GHCND:USC00415243	LIPAN TX US	283.5	32.51667	-98.05	19870214	9999	9999	0	0	0
GHCND:USC00415243	LIPAN TX US	283.5	32.51667	-98.05	19870215	9999	9999	0	0	0
GHCND:USC00415243	LIPAN TX US	283.5	32.51667	-98.05	19870216	9999	9999	0	0	0
GHCND:USC00415243	LIPAN TX US	283.5	32.51667	-98.05	19870217	9999	9999	0	0	0
GHCND:USC00415243	LIPAN TX US	283.5	32.51667	-98.05	19870218	9999	9999	0	0	0
GHCND:USC00415243	LIPAN TX US	283.5	32.51667	-98.05	19870219	9999	9999	0	0	0
GHCND:USC00415243	LIPAN TX US	283.5	32.51667	-98.05	19870220	9999	9999	218	0	0
GHCND:USC00415243	LIPAN TX US	283.5	32.51667	-98.05	19870221	9999	9999	56	0	0
GHCND:USC00415243	LIPAN TX US	283.5	32.51667	-98.05	19870222	9999	9999	0	0	0
GHCND:USC00415243	LIPAN TX US	283.5	32.51667	-98.05	19870223	9999	9999	0	0	0
GHCND:USC00415243	LIPAN TX US	283.5	32.51667	-98.05	19870224	9999	9999	0	0	0
GHCND:USC00415243	LIPAN TX US	283.5	32.51667	-98.05	19870225	9999	9999	117	0	0
GHCND:USC00415243	LIPAN TX US	283.5	32.51667	-98.05	19870226	9999	9999	104	0	0
GHCND:USC00415243	LIPAN TX US	283.5	32.51667	-98.05	19870227	9999	9999	107	0	0
GHCND:USC00415243	LIPAN TX US	283.5	32.51667	-98.05	19870228	9999	9999	284	0	0
GHCND:USC00415243	LIPAN TX US	283.5	32.51667	-98.05	19870301	9999	9999	0	0	0
GHCND:USC00415243	LIPAN TX US	283.5	32.51667	-98.05	19870302	9999	9999	0	0	0
GHCND:USC00415243	LIPAN TX US	283.5	32.51667	-98.05	19870303	9999	9999	0	0	0
GHCND:USC00415243	LIPAN TX US	283.5	32.51667	-98.05	19870304	9999	9999	0	0	0
GHCND:USC00415243	LIPAN TX US	283.5	32.51667	-98.05	19870305	9999	9999	0	0	0
GHCND:USC00415243	LIPAN TX US	283.5	32.51667	-98.05	19870306	9999	9999	0	0	0
GHCND:USC00415243	LIPAN TX US	283.5	32.51667	-98.05	19870307	9999	9999	0	0	0
GHCND:USC00415243	LIPAN TX US	283.5	32.51667	-98.05	19870308	9999	9999	0	0	0

STATION	STATION_NAME	ELEVATION	LATITUDE	LONGITUDE	DATE	DAPR	MDPR	PRCP	SNOW	SNWD
GHCND:USC00415243	LIPAN TX US	283.5	32.51667	-98.05	19870309	9999	9999	0	0	0
GHCND:USC00415243	LIPAN TX US	283.5	32.51667	-98.05	19870310	9999	9999	0	0	0
GHCND:USC00415243	LIPAN TX US	283.5	32.51667	-98.05	19870311	9999	9999	0	0	0
GHCND:USC00415243	LIPAN TX US	283.5	32.51667	-98.05	19870312	9999	9999	0	0	0
GHCND:USC00415243	LIPAN TX US	283.5	32.51667	-98.05	19870313	9999	9999	0	0	0
GHCND:USC00415243	LIPAN TX US	283.5	32.51667	-98.05	19870314	9999	9999	0	0	0
GHCND:USC00415243	LIPAN TX US	283.5	32.51667	-98.05	19870315	9999	9999	0	0	0
GHCND:USC00415243	LIPAN TX US	283.5	32.51667	-98.05	19870316	9999	9999	0	0	0
GHCND:USC00415243	LIPAN TX US	283.5	32.51667	-98.05	19870317	9999	9999	216	0	0
GHCND:USC00415243	LIPAN TX US	283.5	32.51667	-98.05	19870318	9999	9999	0	0	0
GHCND:USC00415243	LIPAN TX US	283.5	32.51667	-98.05	19870319	9999	9999	0	0	0
GHCND:USC00415243	LIPAN TX US	283.5	32.51667	-98.05	19870320	9999	9999	0	0	0
GHCND:USC00415243	LIPAN TX US	283.5	32.51667	-98.05	19870321	9999	9999	0	0	0
GHCND:USC00415243	LIPAN TX US	283.5	32.51667	-98.05	19870322	9999	9999	0	0	0
GHCND:USC00415243	LIPAN TX US	283.5	32.51667	-98.05	19870323	9999	9999	0	0	0
GHCND:USC00415243	LIPAN TX US	283.5	32.51667	-98.05	19870324	9999	9999	0	0	0
GHCND:USC00415243	LIPAN TX US	283.5	32.51667	-98.05	19870325	9999	9999	0	0	0
GHCND:USC00415243	LIPAN TX US	283.5	32.51667	-98.05	19870326	9999	9999	0	0	0
GHCND:USC00415243	LIPAN TX US	283.5	32.51667	-98.05	19870327	9999	9999	0	0	0
GHCND:USC00415243	LIPAN TX US	283.5	32.51667	-98.05	19870328	9999	9999	0	0	0
GHCND:USC00415243	LIPAN TX US	283.5	32.51667	-98.05	19870329	9999	9999	0	0	0
GHCND:USC00415243	LIPAN TX US	283.5	32.51667	-98.05	19870330	9999	9999	0	0	0
GHCND:USC00415243	LIPAN TX US	283.5	32.51667	-98.05	19870331	9999	9999	0	0	0
GHCND:USC00415243	LIPAN TX US	283.5	32.51667	-98.05	19870401	9999	9999	0	0	0
GHCND:USC00415243	LIPAN TX US	283.5	32.51667	-98.05	19870402	9999	9999	0	0	0
GHCND:USC00415243	LIPAN TX US	283.5	32.51667	-98.05	19870403	9999	9999	0	0	0
GHCND:USC00415243	LIPAN TX US	283.5	32.51667	-98.05	19870404	9999	9999	0	0	0
GHCND:USC00415243	LIPAN TX US	283.5	32.51667	-98.05	19870405	9999	9999	0	0	0
GHCND:USC00415243	LIPAN TX US	283.5	32.51667	-98.05	19870406	9999	9999	56	0	0
GHCND:USC00415243	LIPAN TX US	283.5	32.51667	-98.05	19870407	9999	9999	0	0	0
GHCND:USC00415243	LIPAN TX US	283.5	32.51667	-98.05	19870408	9999	9999	0	0	0
GHCND:USC00415243	LIPAN TX US	283.5	32.51667	-98.05	19870409	9999	9999	0	0	0
GHCND:USC00415243	LIPAN TX US	283.5	32.51667	-98.05	19870410	9999	9999	0	0	0
GHCND:USC00415243	LIPAN TX US	283.5	32.51667	-98.05	19870411	9999	9999	0	0	0
GHCND:USC00415243	LIPAN TX US	283.5	32.51667	-98.05	19870412	9999	9999	0	0	0
GHCND:USC00415243	LIPAN TX US	283.5	32.51667	-98.05	19870413	9999	9999	0	0	0
GHCND:USC00415243	LIPAN TX US	283.5	32.51667	-98.05	19870414	9999	9999	0	0	0
GHCND:USC00415243	LIPAN TX US	283.5	32.51667	-98.05	19870415	9999	9999	0	0	0
GHCND:USC00415243	LIPAN TX US	283.5	32.51667	-98.05	19870416	9999	9999	0	0	0
GHCND:USC00415243	LIPAN TX US	283.5	32.51667	-98.05	19870417	9999	9999	0	0	0
GHCND:USC00415243	LIPAN TX US	283.5	32.51667	-98.05	19870418	9999	9999	0	0	0



STATION	STATION_NAME	ELEVATION	LATITUDE	LONGITUDE	DATE	DAPR	MDPR	PRCP	SNOW	SNWD
GHCND:USC00415243	LIPAN TX US	283.5	32.51667	-98.05	19870419	9999	9999	0	0	0
GHCND:USC00415243	LIPAN TX US	283.5	32.51667	-98.05	19870420	9999	9999	0	0	0
GHCND:USC00415243	LIPAN TX US	283.5	32.51667	-98.05	19870421	9999	9999	0	0	0
GHCND:USC00415243	LIPAN TX US	283.5	32.51667	-98.05	19870422	9999	9999	0	0	0
GHCND:USC00415243	LIPAN TX US	283.5	32.51667	-98.05	19870423	9999	9999	0	0	0
GHCND:USC00415243	LIPAN TX US	283.5	32.51667	-98.05	19870424	9999	9999	0	0	0
GHCND:USC00415243	LIPAN TX US	283.5	32.51667	-98.05	19870425	9999	9999	0	0	0
GHCND:USC00415243	LIPAN TX US	283.5	32.51667	-98.05	19870426	9999	9999	0	0	0
GHCND:USC00415243	LIPAN TX US	283.5	32.51667	-98.05	19870427	9999	9999	0	0	0
GHCND:USC00415243	LIPAN TX US	283.5	32.51667	-98.05	19870428	9999	9999	0	0	0
GHCND:USC00415243	LIPAN TX US	283.5	32.51667	-98.05	19870429	9999	9999	0	0	0
GHCND:USC00415243	LIPAN TX US	283.5	32.51667	-98.05	19870430	9999	9999	0	0	0
GHCND:USC00415243	LIPAN TX US	283.5	32.51667	-98.05	19870501	9999	9999	107	0	0
GHCND:USC00415243	LIPAN TX US	283.5	32.51667	-98.05	19870502	9999	9999	0	0	0
GHCND:USC00415243	LIPAN TX US	283.5	32.51667	-98.05	19870503	9999	9999	13	0	0
GHCND:USC00415243	LIPAN TX US	283.5	32.51667	-98.05	19870504	9999	9999	351	0	0
GHCND:USC00415243	LIPAN TX US	283.5	32.51667	-98.05	19870505	9999	9999	0	0	0
GHCND:USC00415243	LIPAN TX US	283.5	32.51667	-98.05	19870506	9999	9999	0	0	0
GHCND:USC00415243	LIPAN TX US	283.5	32.51667	-98.05	19870507	9999	9999	0	0	0
GHCND:USC00415243	LIPAN TX US	283.5	32.51667	-98.05	19870508	9999	9999	0	0	0
GHCND:USC00415243	LIPAN TX US	283.5	32.51667	-98.05	19870509	9999	9999	0	0	0
GHCND:USC00415243	LIPAN TX US	283.5	32.51667	-98.05	19870510	9999	9999	0	0	0
GHCND:USC00415243	LIPAN TX US	283.5	32.51667	-98.05	19870511	9999	9999	0	0	0
GHCND:USC00415243	LIPAN TX US	283.5	32.51667	-98.05	19870512	9999	9999	0	0	0
GHCND:USC00415243	LIPAN TX US	283.5	32.51667	-98.05	19870513	9999	9999	0	0	0
GHCND:USC00415243	LIPAN TX US	283.5	32.51667	-98.05	19870514	9999	9999	0	0	0
GHCND:USC00415243	LIPAN TX US	283.5	32.51667	-98.05	19870515	9999	9999	191	0	0
GHCND:USC00415243	LIPAN TX US	283.5	32.51667	-98.05	19870516	9999	9999	208	0	0
GHCND:USC00415243	LIPAN TX US	283.5	32.51667	-98.05	19870517	9999	9999	0	0	0
GHCND:USC00415243	LIPAN TX US	283.5	32.51667	-98.05	19870518	9999	9999	0	0	0
GHCND:USC00415243	LIPAN TX US	283.5	32.51667	-98.05	19870519	9999	9999	0	0	0
GHCND:USC00415243	LIPAN TX US	283.5	32.51667	-98.05	19870520	9999	9999	208	0	0
GHCND:USC00415243	LIPAN TX US	283.5	32.51667	-98.05	19870521	9999	9999	0	0	0
GHCND:USC00415243	LIPAN TX US	283.5	32.51667	-98.05	19870522	9999	9999	0	0	0
GHCND:USC00415243	LIPAN TX US	283.5	32.51667	-98.05	19870523	9999	9999	0	0	0
GHCND:USC00415243	LIPAN TX US	283.5	32.51667	-98.05	19870524	9999	9999	307	0	0
GHCND:USC00415243	LIPAN TX US	283.5	32.51667	-98.05	19870525	9999	9999	0	0	0
GHCND:USC00415243	LIPAN TX US	283.5	32.51667	-98.05	19870526	9999	9999	0	0	0
GHCND:USC00415243	LIPAN TX US	283.5	32.51667	-98.05	19870527	9999	9999	0	0	0
GHCND:USC00415243	LIPAN TX US	283.5	32.51667	-98.05	19870528	9999	9999	0	0	0
GHCND:USC00415243	LIPAN TX US	283.5	32.51667	-98.05	19870529	9999	9999	622	0	0

STATION	STATION_NAME	ELEVATION	LATITUDE	LONGITUDE	DATE	DAPR	MDPR	PRCP	SNOW	SNWD
GHCND:USC00415243	LIPAN TX US	283.5	32.51667	-98.05	19870530	9999	9999	0	0	0
GHCND:USC00415243	LIPAN TX US	283.5	32.51667	-98.05	19870531	9999	9999	0	0	0
GHCND:USC00415243	LIPAN TX US	283.5	32.51667	-98.05	19870601	9999	9999	0	0	0
GHCND:USC00415243	LIPAN TX US	283.5	32.51667	-98.05	19870602	9999	9999	0	0	0
GHCND:USC00415243	LIPAN TX US	283.5	32.51667	-98.05	19870603	9999	9999	33	0	0
GHCND:USC00415243	LIPAN TX US	283.5	32.51667	-98.05	19870604	9999	9999	66	0	0
GHCND:USC00415243	LIPAN TX US	283.5	32.51667	-98.05	19870605	9999	9999	0	0	0
GHCND:USC00415243	LIPAN TX US	283.5	32.51667	-98.05	19870606	9999	9999	0	0	0
GHCND:USC00415243	LIPAN TX US	283.5	32.51667	-98.05	19870607	9999	9999	0	0	0
GHCND:USC00415243	LIPAN TX US	283.5	32.51667	-98.05	19870608	9999	9999	0	0	0
GHCND:USC00415243	LIPAN TX US	283.5	32.51667	-98.05	19870609	9999	9999	51	0	0
GHCND:USC00415243	LIPAN TX US	283.5	32.51667	-98.05	19870610	9999	9999	157	0	0
GHCND:USC00415243	LIPAN TX US	283.5	32.51667	-98.05	19870611	9999	9999	58	0	0
GHCND:USC00415243	LIPAN TX US	283.5	32.51667	-98.05	19870612	9999	9999	185	0	0
GHCND:USC00415243	LIPAN TX US	283.5	32.51667	-98.05	19870613	9999	9999	193	0	0
GHCND:USC00415243	LIPAN TX US	283.5	32.51667	-98.05	19870614	9999	9999	0	0	0
GHCND:USC00415243	LIPAN TX US	283.5	32.51667	-98.05	19870615	9999	9999	0	0	0
GHCND:USC00415243	LIPAN TX US	283.5	32.51667	-98.05	19870616	9999	9999	0	0	0
GHCND:USC00415243	LIPAN TX US	283.5	32.51667	-98.05	19870617	9999	9999	0	0	0
GHCND:USC00415243	LIPAN TX US	283.5	32.51667	-98.05	19870618	9999	9999	58	0	0
GHCND:USC00415243	LIPAN TX US	283.5	32.51667	-98.05	19870619	9999	9999	107	0	0
GHCND:USC00415243	LIPAN TX US	283.5	32.51667	-98.05	19870620	9999	9999	0	0	0
GHCND:USC00415243	LIPAN TX US	283.5	32.51667	-98.05	19870621	9999	9999	0	0	0
GHCND:USC00415243	LIPAN TX US	283.5	32.51667	-98.05	19870622	9999	9999	0	0	0
GHCND:USC00415243	LIPAN TX US	283.5	32.51667	-98.05	19870623	9999	9999	0	0	0
GHCND:USC00415243	LIPAN TX US	283.5	32.51667	-98.05	19870624	9999	9999	0	0	0
GHCND:USC00415243	LIPAN TX US	283.5	32.51667	-98.05	19870625	9999	9999	0	0	0
GHCND:USC00415243	LIPAN TX US	283.5	32.51667	-98.05	19870626	9999	9999	0	0	0
GHCND:USC00415243	LIPAN TX US	283.5	32.51667	-98.05	19870627	9999	9999	0	0	0
GHCND:USC00415243	LIPAN TX US	283.5	32.51667	-98.05	19870628	9999	9999	0	0	0
GHCND:USC00415243	LIPAN TX US	283.5	32.51667	-98.05	19870629	9999	9999	0	0	0
GHCND:USC00415243	LIPAN TX US	283.5	32.51667	-98.05	19870630	9999	9999	66	0	0
GHCND:USC00415243	LIPAN TX US	283.5	32.51667	-98.05	19870701	9999	9999	0	0	0
GHCND:USC00415243	LIPAN TX US	283.5	32.51667	-98.05	19870702	9999	9999	58	0	0
GHCND:USC00415243	LIPAN TX US	283.5	32.51667	-98.05	19870703	9999	9999	0	0	0
GHCND:USC00415243	LIPAN TX US	283.5	32.51667	-98.05	19870704	9999	9999	0	0	0
GHCND:USC00415243	LIPAN TX US	283.5	32.51667	-98.05	19870705	9999	9999	0	0	0
GHCND:USC00415243	LIPAN TX US	283.5	32.51667	-98.05	19870706	9999	9999	0	0	0
GHCND:USC00415243	LIPAN TX US	283.5	32.51667	-98.05	19870707	9999	9999	0	0	0
GHCND:USC00415243	LIPAN TX US	283.5	32.51667	-98.05	19870708	9999	9999	0	0	0
GHCND:USC00415243	LIPAN TX US	283.5	32.51667	-98.05	19870709	9999	9999	0	0	0

STATION	STATION_NAME	ELEVATION	LATITUDE	LONGITUDE	DATE	DAPR	MDPR	PRCP	SNOW	SNWD
GHCND:USC00415243	LIPAN TX US	283.5	32.51667	-98.05	19870710	9999	9999	0	0	0
GHCND:USC00415243	LIPAN TX US	283.5	32.51667	-98.05	19870711	9999	9999	0	0	0
GHCND:USC00415243	LIPAN TX US	283.5	32.51667	-98.05	19870712	9999	9999	0	0	0
GHCND:USC00415243	LIPAN TX US	283.5	32.51667	-98.05	19870713	9999	9999	0	0	0
GHCND:USC00415243	LIPAN TX US	283.5	32.51667	-98.05	19870714	9999	9999	0	0	0
GHCND:USC00415243	LIPAN TX US	283.5	32.51667	-98.05	19870715	9999	9999	0	0	0
GHCND:USC00415243	LIPAN TX US	283.5	32.51667	-98.05	19870716	9999	9999	406	0	0
GHCND:USC00415243	LIPAN TX US	283.5	32.51667	-98.05	19870717	9999	9999	0	0	0
GHCND:USC00415243	LIPAN TX US	283.5	32.51667	-98.05	19870718	9999	9999	0	0	0
GHCND:USC00415243	LIPAN TX US	283.5	32.51667	-98.05	19870719	9999	9999	0	0	0
GHCND:USC00415243	LIPAN TX US	283.5	32.51667	-98.05	19870720	9999	9999	0	0	0
GHCND:USC00415243	LIPAN TX US	283.5	32.51667	-98.05	19870721	9999	9999	0	0	0
GHCND:USC00415243	LIPAN TX US	283.5	32.51667	-98.05	19870722	9999	9999	0	0	0
GHCND:USC00415243	LIPAN TX US	283.5	32.51667	-98.05	19870723	9999	9999	0	0	0
GHCND:USC00415243	LIPAN TX US	283.5	32.51667	-98.05	19870724	9999	9999	0	0	0
GHCND:USC00415243	LIPAN TX US	283.5	32.51667	-98.05	19870725	9999	9999	0	0	0
GHCND:USC00415243	LIPAN TX US	283.5	32.51667	-98.05	19870726	9999	9999	0	0	0
GHCND:USC00415243	LIPAN TX US	283.5	32.51667	-98.05	19870727	9999	9999	0	0	0
GHCND:USC00415243	LIPAN TX US	283.5	32.51667	-98.05	19870728	9999	9999	0	0	0
GHCND:USC00415243	LIPAN TX US	283.5	32.51667	-98.05	19870729	9999	9999	0	0	0
GHCND:USC00415243	LIPAN TX US	283.5	32.51667	-98.05	19870730	9999	9999	0	0	0
GHCND:USC00415243	LIPAN TX US	283.5	32.51667	-98.05	19870731	9999	9999	0	0	0
GHCND:USC00415243	LIPAN TX US	283.5	32.51667	-98.05	19870801	9999	9999	0	0	0
GHCND:USC00415243	LIPAN TX US	283.5	32.51667	-98.05	19870802	9999	9999	0	0	0
GHCND:USC00415243	LIPAN TX US	283.5	32.51667	-98.05	19870803	9999	9999	0	0	0
GHCND:USC00415243	LIPAN TX US	283.5	32.51667	-98.05	19870804	9999	9999	0	0	0
GHCND:USC00415243	LIPAN TX US	283.5	32.51667	-98.05	19870805	9999	9999	0	0	0
GHCND:USC00415243	LIPAN TX US	283.5	32.51667	-98.05	19870806	9999	9999	0	0	0
GHCND:USC00415243	LIPAN TX US	283.5	32.51667	-98.05	19870807	9999	9999	0	0	0
GHCND:USC00415243	LIPAN TX US	283.5	32.51667	-98.05	19870808	9999	9999	0	0	0
GHCND:USC00415243	LIPAN TX US	283.5	32.51667	-98.05	19870809	9999	9999	0	0	0
GHCND:USC00415243	LIPAN TX US	283.5	32.51667	-98.05	19870810	9999	9999	0	0	0
GHCND:USC00415243	LIPAN TX US	283.5	32.51667	-98.05	19870811	9999	9999	0	0	0
GHCND:USC00415243	LIPAN TX US	283.5	32.51667	-98.05	19870812	9999	9999	0	0	0
GHCND:USC00415243	LIPAN TX US	283.5	32.51667	-98.05	19870813	9999	9999	0	0	0
GHCND:USC00415243	LIPAN TX US	283.5	32.51667	-98.05	19870814	9999	9999	0	0	0
GHCND:USC00415243	LIPAN TX US	283.5	32.51667	-98.05	19870815	9999	9999	0	0	0
GHCND:USC00415243	LIPAN TX US	283.5	32.51667	-98.05	19870816	9999	9999	0	0	0
GHCND:USC00415243	LIPAN TX US	283.5	32.51667	-98.05	19870817	9999	9999	0	0	0
GHCND:USC00415243	LIPAN TX US	283.5	32.51667	-98.05	19870818	9999	9999	0	0	0
GHCND:USC00415243	LIPAN TX US	283.5	32.51667	-98.05	19870819	9999	9999	0	0	0

STATION	STATION_NAME	ELEVATION	LATITUDE	LONGITUDE	DATE	DAPR	MDPR	PRCP	SNOW	SNWD
GHCND:USC00415243	LIPAN TX US	283.5	32.51667	-98.05	19870820	9999	9999	0	0	0
GHCND:USC00415243	LIPAN TX US	283.5	32.51667	-98.05	19870821	9999	9999	0	0	0
GHCND:USC00415243	LIPAN TX US	283.5	32.51667	-98.05	19870822	9999	9999	0	0	0
GHCND:USC00415243	LIPAN TX US	283.5	32.51667	-98.05	19870823	9999	9999	0	0	0
GHCND:USC00415243	LIPAN TX US	283.5	32.51667	-98.05	19870824	9999	9999	0	0	0
GHCND:USC00415243	LIPAN TX US	283.5	32.51667	-98.05	19870825	9999	9999	0	0	0
GHCND:USC00415243	LIPAN TX US	283.5	32.51667	-98.05	19870826	9999	9999	0	0	0
GHCND:USC00415243	LIPAN TX US	283.5	32.51667	-98.05	19870827	9999	9999	89	0	0
GHCND:USC00415243	LIPAN TX US	283.5	32.51667	-98.05	19870828	9999	9999	38	0	0
GHCND:USC00415243	LIPAN TX US	283.5	32.51667	-98.05	19870829	9999	9999	0	0	0
GHCND:USC00415243	LIPAN TX US	283.5	32.51667	-98.05	19870830	9999	9999	0	0	0
GHCND:USC00415243	LIPAN TX US	283.5	32.51667	-98.05	19870831	9999	9999	30	0	0
GHCND:USC00415243	LIPAN TX US	283.5	32.51667	-98.05	19870901	9999	9999	0	0	0
GHCND:USC00415243	LIPAN TX US	283.5	32.51667	-98.05	19870902	9999	9999	0	0	0
GHCND:USC00415243	LIPAN TX US	283.5	32.51667	-98.05	19870903	9999	9999	0	0	0
GHCND:USC00415243	LIPAN TX US	283.5	32.51667	-98.05	19870904	9999	9999	13	0	0
GHCND:USC00415243	LIPAN TX US	283.5	32.51667	-98.05	19870905	9999	9999	13	0	0
GHCND:USC00415243	LIPAN TX US	283.5	32.51667	-98.05	19870906	9999	9999	0	0	0
GHCND:USC00415243	LIPAN TX US	283.5	32.51667	-98.05	19870907	9999	9999	0	0	0
GHCND:USC00415243	LIPAN TX US	283.5	32.51667	-98.05	19870908	9999	9999	0	0	0
GHCND:USC00415243	LIPAN TX US	283.5	32.51667	-98.05	19870909	9999	9999	0	0	0
GHCND:USC00415243	LIPAN TX US	283.5	32.51667	-98.05	19870910	9999	9999	0	0	0
GHCND:USC00415243	LIPAN TX US	283.5	32.51667	-98.05	19870911	9999	9999	0	0	0
GHCND:USC00415243	LIPAN TX US	283.5	32.51667	-98.05	19870912	9999	9999	0	0	0
GHCND:USC00415243	LIPAN TX US	283.5	32.51667	-98.05	19870913	9999	9999	300	0	0
GHCND:USC00415243	LIPAN TX US	283.5	32.51667	-98.05	19870914	9999	9999	0	0	0
GHCND:USC00415243	LIPAN TX US	283.5	32.51667	-98.05	19870915	9999	9999	15	0	0
GHCND:USC00415243	LIPAN TX US	283.5	32.51667	-98.05	19870916	9999	9999	0	0	0
GHCND:USC00415243	LIPAN TX US	283.5	32.51667	-98.05	19870917	9999	9999	0	0	0
GHCND:USC00415243	LIPAN TX US	283.5	32.51667	-98.05	19870918	9999	9999	0	0	0
GHCND:USC00415243	LIPAN TX US	283.5	32.51667	-98.05	19870919	9999	9999	0	0	0
GHCND:USC00415243	LIPAN TX US	283.5	32.51667	-98.05	19870920	9999	9999	0	0	0
GHCND:USC00415243	LIPAN TX US	283.5	32.51667	-98.05	19870921	9999	9999	0	0	0
GHCND:USC00415243	LIPAN TX US	283.5	32.51667	-98.05	19870922	9999	9999	0	0	0
GHCND:USC00415243	LIPAN TX US	283.5	32.51667	-98.05	19870923	9999	9999	0	0	0
GHCND:USC00415243	LIPAN TX US	283.5	32.51667	-98.05	19870924	9999	9999	0	0	0
GHCND:USC00415243	LIPAN TX US	283.5	32.51667	-98.05	19870925	9999	9999	0	0	0
GHCND:USC00415243	LIPAN TX US	283.5	32.51667	-98.05	19870926	9999	9999	0	0	0
GHCND:USC00415243	LIPAN TX US	283.5	32.51667	-98.05	19870927	9999	9999	0	0	0
GHCND:USC00415243	LIPAN TX US	283.5	32.51667	-98.05	19870928	9999	9999	0	0	0
GHCND:USC00415243	LIPAN TX US	283.5	32.51667	-98.05	19870929	9999	9999	0	0	0

STATION	STATION_NAME	ELEVATION	LATITUDE	LONGITUDE	DATE	DAPR	MDPR	PRCP	SNOW	SNWD
GHCND:USC00415243	LIPAN TX US	283.5	32.51667	-98.05	19870930	9999	9999	0	0	0
GHCND:USC00415243	LIPAN TX US	283.5	32.51667	-98.05	19871001	9999	9999	0	0	0
GHCND:USC00415243	LIPAN TX US	283.5	32.51667	-98.05	19871002	9999	9999	0	0	0
GHCND:USC00415243	LIPAN TX US	283.5	32.51667	-98.05	19871003	9999	9999	0	0	0
GHCND:USC00415243	LIPAN TX US	283.5	32.51667	-98.05	19871004	9999	9999	0	0	0
GHCND:USC00415243	LIPAN TX US	283.5	32.51667	-98.05	19871005	9999	9999	0	0	0
GHCND:USC00415243	LIPAN TX US	283.5	32.51667	-98.05	19871006	9999	9999	0	0	0
GHCND:USC00415243	LIPAN TX US	283.5	32.51667	-98.05	19871007	9999	9999	0	0	0
GHCND:USC00415243	LIPAN TX US	283.5	32.51667	-98.05	19871008	9999	9999	0	0	0
GHCND:USC00415243	LIPAN TX US	283.5	32.51667	-98.05	19871009	9999	9999	0	0	0
GHCND:USC00415243	LIPAN TX US	283.5	32.51667	-98.05	19871010	9999	9999	0	0	0
GHCND:USC00415243	LIPAN TX US	283.5	32.51667	-98.05	19871011	9999	9999	0	0	0
GHCND:USC00415243	LIPAN TX US	283.5	32.51667	-98.05	19871012	9999	9999	0	0	0
GHCND:USC00415243	LIPAN TX US	283.5	32.51667	-98.05	19871013	9999	9999	0	0	0
GHCND:USC00415243	LIPAN TX US	283.5	32.51667	-98.05	19871014	9999	9999	0	0	0
GHCND:USC00415243	LIPAN TX US	283.5	32.51667	-98.05	19871015	9999	9999	0	0	0
GHCND:USC00415243	LIPAN TX US	283.5	32.51667	-98.05	19871016	9999	9999	0	0	0
GHCND:USC00415243	LIPAN TX US	283.5	32.51667	-98.05	19871017	9999	9999	0	0	0
GHCND:USC00415243	LIPAN TX US	283.5	32.51667	-98.05	19871018	9999	9999	0	0	0
GHCND:USC00415243	LIPAN TX US	283.5	32.51667	-98.05	19871019	9999	9999	91	0	0
GHCND:USC00415243	LIPAN TX US	283.5	32.51667	-98.05	19871020	9999	9999	58	0	0
GHCND:USC00415243	LIPAN TX US	283.5	32.51667	-98.05	19871021	9999	9999	0	0	0
GHCND:USC00415243	LIPAN TX US	283.5	32.51667	-98.05	19871022	9999	9999	0	0	0
GHCND:USC00415243	LIPAN TX US	283.5	32.51667	-98.05	19871023	9999	9999	0	0	0
GHCND:USC00415243	LIPAN TX US	283.5	32.51667	-98.05	19871024	9999	9999	0	0	0
GHCND:USC00415243	LIPAN TX US	283.5	32.51667	-98.05	19871025	9999	9999	117	0	0
GHCND:USC00415243	LIPAN TX US	283.5	32.51667	-98.05	19871026	9999	9999	0	0	0
GHCND:USC00415243	LIPAN TX US	283.5	32.51667	-98.05	19871027	9999	9999	0	0	0
GHCND:USC00415243	LIPAN TX US	283.5	32.51667	-98.05	19871028	9999	9999	0	0	0
GHCND:USC00415243	LIPAN TX US	283.5	32.51667	-98.05	19871029	9999	9999	0	0	0
GHCND:USC00415243	LIPAN TX US	283.5	32.51667	-98.05	19871030	9999	9999	0	0	0
GHCND:USC00415243	LIPAN TX US	283.5	32.51667	-98.05	19871031	9999	9999	0	0	0
GHCND:USC00415243	LIPAN TX US	283.5	32.51667	-98.05	19871101	9999	9999	107	0	0
GHCND:USC00415243	LIPAN TX US	283.5	32.51667	-98.05	19871102	9999	9999	0	0	0
GHCND:USC00415243	LIPAN TX US	283.5	32.51667	-98.05	19871103	9999	9999	13	0	0
GHCND:USC00415243	LIPAN TX US	283.5	32.51667	-98.05	19871104	9999	9999	0	0	0
GHCND:USC00415243	LIPAN TX US	283.5	32.51667	-98.05	19871105	9999	9999	0	0	0
GHCND:USC00415243	LIPAN TX US	283.5	32.51667	-98.05	19871106	9999	9999	0	0	0
GHCND:USC00415243	LIPAN TX US	283.5	32.51667	-98.05	19871107	9999	9999	0	0	0
GHCND:USC00415243	LIPAN TX US	283.5	32.51667	-98.05	19871108	9999	9999	0	0	0
GHCND:USC00415243	LIPAN TX US	283.5	32.51667	-98.05	19871109	9999	9999	0	0	0

STATION	STATION_NAME	ELEVATION	LATITUDE	LONGITUDE	DATE	DAPR	MDPR	PRCP	SNOW	SNWD
GHCND:USC00415243	LIPAN TX US	283.5	32.51667	-98.05	19871110	9999	9999	0	0	0
GHCND:USC00415243	LIPAN TX US	283.5	32.51667	-98.05	19871111	9999	9999	0	0	0
GHCND:USC00415243	LIPAN TX US	283.5	32.51667	-98.05	19871112	9999	9999	0	0	0
GHCND:USC00415243	LIPAN TX US	283.5	32.51667	-98.05	19871113	9999	9999	0	0	0
GHCND:USC00415243	LIPAN TX US	283.5	32.51667	-98.05	19871114	9999	9999	0	0	0
GHCND:USC00415243	LIPAN TX US	283.5	32.51667	-98.05	19871115	9999	9999	0	0	0
GHCND:USC00415243	LIPAN TX US	283.5	32.51667	-98.05	19871116	9999	9999	41	0	0
GHCND:USC00415243	LIPAN TX US	283.5	32.51667	-98.05	19871117	9999	9999	0	0	0
GHCND:USC00415243	LIPAN TX US	283.5	32.51667	-98.05	19871118	9999	9999	0	0	0
GHCND:USC00415243	LIPAN TX US	283.5	32.51667	-98.05	19871119	9999	9999	0	0	0
GHCND:USC00415243	LIPAN TX US	283.5	32.51667	-98.05	19871120	9999	9999	0	0	0
GHCND:USC00415243	LIPAN TX US	283.5	32.51667	-98.05	19871121	9999	9999	0	0	0
GHCND:USC00415243	LIPAN TX US	283.5	32.51667	-98.05	19871122	9999	9999	0	0	0
GHCND:USC00415243	LIPAN TX US	283.5	32.51667	-98.05	19871123	9999	9999	0	0	0
GHCND:USC00415243	LIPAN TX US	283.5	32.51667	-98.05	19871124	9999	9999	0	0	0
GHCND:USC00415243	LIPAN TX US	283.5	32.51667	-98.05	19871125	9999	9999	185	0	0
GHCND:USC00415243	LIPAN TX US	283.5	32.51667	-98.05	19871126	9999	9999	0	0	0
GHCND:USC00415243	LIPAN TX US	283.5	32.51667	-98.05	19871127	9999	9999	137	0	0
GHCND:USC00415243	LIPAN TX US	283.5	32.51667	-98.05	19871128	9999	9999	0	0	0
GHCND:USC00415243	LIPAN TX US	283.5	32.51667	-98.05	19871129	9999	9999	0	0	0
GHCND:USC00415243	LIPAN TX US	283.5	32.51667	-98.05	19871130	9999	9999	0	0	0
GHCND:USC00415243	LIPAN TX US	283.5	32.51667	-98.05	19871201	9999	9999	0	0	0
GHCND:USC00415243	LIPAN TX US	283.5	32.51667	-98.05	19871202	9999	9999	0	0	0
GHCND:USC00415243	LIPAN TX US	283.5	32.51667	-98.05	19871203	9999	9999	0	0	0
GHCND:USC00415243	LIPAN TX US	283.5	32.51667	-98.05	19871204	9999	9999	0	0	0
GHCND:USC00415243	LIPAN TX US	283.5	32.51667	-98.05	19871205	9999	9999	0	0	0
GHCND:USC00415243	LIPAN TX US	283.5	32.51667	-98.05	19871206	9999	9999	0	0	0
GHCND:USC00415243	LIPAN TX US	283.5	32.51667	-98.05	19871207	9999	9999	0	0	0
GHCND:USC00415243	LIPAN TX US	283.5	32.51667	-98.05	19871208	9999	9999	0	0	0
GHCND:USC00415243	LIPAN TX US	283.5	32.51667	-98.05	19871209	9999	9999	0	0	0
GHCND:USC00415243	LIPAN TX US	283.5	32.51667	-98.05	19871210	9999	9999	0	0	0
GHCND:USC00415243	LIPAN TX US	283.5	32.51667	-98.05	19871211	9999	9999	0	0	0
GHCND:USC00415243	LIPAN TX US	283.5	32.51667	-98.05	19871212	9999	9999	0	0	0
GHCND:USC00415243	LIPAN TX US	283.5	32.51667	-98.05	19871213	9999	9999	0	0	0
GHCND:USC00415243	LIPAN TX US	283.5	32.51667	-98.05	19871214	9999	9999	0	0	0
GHCND:USC00415243	LIPAN TX US	283.5	32.51667	-98.05	19871215	9999	9999	58	0	0
GHCND:USC00415243	LIPAN TX US	283.5	32.51667	-98.05	19871216	9999	9999	0	0	0
GHCND:USC00415243	LIPAN TX US	283.5	32.51667	-98.05	19871217	9999	9999	0	0	0
GHCND:USC00415243	LIPAN TX US	283.5	32.51667	-98.05	19871218	9999	9999	0	0	0
GHCND:USC00415243	LIPAN TX US	283.5	32.51667	-98.05	19871219	9999	9999	0	0	0
GHCND:USC00415243	LIPAN TX US	283.5	32.51667	-98.05	19871220	9999	9999	259	0	0

STATION	STATION_NAME	ELEVATION	LATITUDE	LONGITUDE	DATE	DAPR	MDPR	PRCP	SNOW	SNWD
GHCND:USC00415243	LIPAN TX US	283.5	32.51667	-98.05	19871221	9999	9999	0	0	0
GHCND:USC00415243	LIPAN TX US	283.5	32.51667	-98.05	19871222	9999	9999	0	0	0
GHCND:USC00415243	LIPAN TX US	283.5	32.51667	-98.05	19871223	9999	9999	0	0	0
GHCND:USC00415243	LIPAN TX US	283.5	32.51667	-98.05	19871224	9999	9999	0	0	0
GHCND:USC00415243	LIPAN TX US	283.5	32.51667	-98.05	19871225	9999	9999	0	0	0
GHCND:USC00415243	LIPAN TX US	283.5	32.51667	-98.05	19871226	9999	9999	0	0	0
GHCND:USC00415243	LIPAN TX US	283.5	32.51667	-98.05	19871227	9999	9999	0	0	0
GHCND:USC00415243	LIPAN TX US	283.5	32.51667	-98.05	19871228	9999	9999	0	0	0
GHCND:USC00415243	LIPAN TX US	283.5	32.51667	-98.05	19871229	9999	9999	0	0	0
GHCND:USC00415243	LIPAN TX US	283.5	32.51667	-98.05	19871230	9999	9999	0	0	0
GHCND:USC00415243	LIPAN TX US	283.5	32.51667	-98.05	19871231	9999	9999	0	0	0
GHCND:USC00415243	LIPAN TX US	283.5	32.51667	-98.05	19880101	9999	9999	0	0	0
GHCND:USC00415243	LIPAN TX US	283.5	32.51667	-98.05	19880102	9999	9999	0	0	0
GHCND:USC00415243	LIPAN TX US	283.5	32.51667	-98.05	19880103	9999	9999	0	0	0
GHCND:USC00415243	LIPAN TX US	283.5	32.51667	-98.05	19880104	9999	9999	13	13	0
GHCND:USC00415243	LIPAN TX US	283.5	32.51667	-98.05	19880105	9999	9999	15	15	0
GHCND:USC00415243	LIPAN TX US	283.5	32.51667	-98.05	19880106	9999	9999	0	0	0
GHCND:USC00415243	LIPAN TX US	283.5	32.51667	-98.05	19880107	9999	9999	0	0	0
GHCND:USC00415243	LIPAN TX US	283.5	32.51667	-98.05	19880108	9999	9999	0	0	0
GHCND:USC00415243	LIPAN TX US	283.5	32.51667	-98.05	19880109	9999	9999	0	0	0
GHCND:USC00415243	LIPAN TX US	283.5	32.51667	-98.05	19880110	9999	9999	0	0	0
GHCND:USC00415243	LIPAN TX US	283.5	32.51667	-98.05	19880111	9999	9999	0	0	0
GHCND:USC00415243	LIPAN TX US	283.5	32.51667	-98.05	19880112	9999	9999	0	0	0
GHCND:USC00415243	LIPAN TX US	283.5	32.51667	-98.05	19880113	9999	9999	0	0	0
GHCND:USC00415243	LIPAN TX US	283.5	32.51667	-98.05	19880114	9999	9999	0	0	0
GHCND:USC00415243	LIPAN TX US	283.5	32.51667	-98.05	19880115	9999	9999	0	0	0
GHCND:USC00415243	LIPAN TX US	283.5	32.51667	-98.05	19880116	9999	9999	0	0	0
GHCND:USC00415243	LIPAN TX US	283.5	32.51667	-98.05	19880117	9999	9999	0	0	0
GHCND:USC00415243	LIPAN TX US	283.5	32.51667	-98.05	19880118	9999	9999	0	0	0
GHCND:USC00415243	LIPAN TX US	283.5	32.51667	-98.05	19880119	9999	9999	0	0	0
GHCND:USC00415243	LIPAN TX US	283.5	32.51667	-98.05	19880120	9999	9999	0	0	0
GHCND:USC00415243	LIPAN TX US	283.5	32.51667	-98.05	19880121	9999	9999	0	0	0
GHCND:USC00415243	LIPAN TX US	283.5	32.51667	-98.05	19880122	9999	9999	0	0	0
GHCND:USC00415243	LIPAN TX US	283.5	32.51667	-98.05	19880123	9999	9999	0	0	0
GHCND:USC00415243	LIPAN TX US	283.5	32.51667	-98.05	19880124	9999	9999	0	0	0
GHCND:USC00415243	LIPAN TX US	283.5	32.51667	-98.05	19880125	9999	9999	0	0	0
GHCND:USC00415243	LIPAN TX US	283.5	32.51667	-98.05	19880126	9999	9999	0	0	0
GHCND:USC00415243	LIPAN TX US	283.5	32.51667	-98.05	19880127	9999	9999	0	0	0
GHCND:USC00415243	LIPAN TX US	283.5	32.51667	-98.05	19880128	9999	9999	0	0	0
GHCND:USC00415243	LIPAN TX US	283.5	32.51667	-98.05	19880129	9999	9999	0	0	0
GHCND:USC00415243	LIPAN TX US	283.5	32.51667	-98.05	19880130	9999	9999	0	0	0

STATION	STATION_NAME	ELEVATION	LATITUDE	LONGITUDE	DATE	DAPR	MDPR	PRCP	SNOW	SNWD
GHCND:USC00415243	LIPAN TX US	283.5	32.51667	-98.05	19880131	9999	9999	0	0	0
GHCND:USC00415243	LIPAN TX US	283.5	32.51667	-98.05	19880301	9999	9999	0	0	0
GHCND:USC00415243	LIPAN TX US	283.5	32.51667	-98.05	19880302	9999	9999	0	0	0
GHCND:USC00415243	LIPAN TX US	283.5	32.51667	-98.05	19880303	9999	9999	0	0	0
GHCND:USC00415243	LIPAN TX US	283.5	32.51667	-98.05	19880304	9999	9999	0	0	0
GHCND:USC00415243	LIPAN TX US	283.5	32.51667	-98.05	19880305	9999	9999	0	0	0
GHCND:USC00415243	LIPAN TX US	283.5	32.51667	-98.05	19880306	9999	9999	0	0	0
GHCND:USC00415243	LIPAN TX US	283.5	32.51667	-98.05	19880307	9999	9999	0	0	0
GHCND:USC00415243	LIPAN TX US	283.5	32.51667	-98.05	19880308	9999	9999	0	0	0
GHCND:USC00415243	LIPAN TX US	283.5	32.51667	-98.05	19880309	9999	9999	0	0	0
GHCND:USC00415243	LIPAN TX US	283.5	32.51667	-98.05	19880310	9999	9999	0	0	0
GHCND:USC00415243	LIPAN TX US	283.5	32.51667	-98.05	19880311	9999	9999	0	0	0
GHCND:USC00415243	LIPAN TX US	283.5	32.51667	-98.05	19880312	9999	9999	0	0	0
GHCND:USC00415243	LIPAN TX US	283.5	32.51667	-98.05	19880313	9999	9999	0	0	0
GHCND:USC00415243	LIPAN TX US	283.5	32.51667	-98.05	19880314	9999	9999	0	0	0
GHCND:USC00415243	LIPAN TX US	283.5	32.51667	-98.05	19880315	9999	9999	0	0	0
GHCND:USC00415243	LIPAN TX US	283.5	32.51667	-98.05	19880316	9999	9999	0	0	0
GHCND:USC00415243	LIPAN TX US	283.5	32.51667	-98.05	19880317	9999	9999	69	0	0
GHCND:USC00415243	LIPAN TX US	283.5	32.51667	-98.05	19880318	9999	9999	0	0	0
GHCND:USC00415243	LIPAN TX US	283.5	32.51667	-98.05	19880319	9999	9999	0	0	0
GHCND:USC00415243	LIPAN TX US	283.5	32.51667	-98.05	19880320	9999	9999	0	0	0
GHCND:USC00415243	LIPAN TX US	283.5	32.51667	-98.05	19880321	9999	9999	0	0	0
GHCND:USC00415243	LIPAN TX US	283.5	32.51667	-98.05	19880322	9999	9999	0	0	0
GHCND:USC00415243	LIPAN TX US	283.5	32.51667	-98.05	19880323	9999	9999	0	0	0
GHCND:USC00415243	LIPAN TX US	283.5	32.51667	-98.05	19880324	9999	9999	0	0	0
GHCND:USC00415243	LIPAN TX US	283.5	32.51667	-98.05	19880325	9999	9999	0	0	0
GHCND:USC00415243	LIPAN TX US	283.5	32.51667	-98.05	19880326	9999	9999	0	0	0
GHCND:USC00415243	LIPAN TX US	283.5	32.51667	-98.05	19880327	9999	9999	0	0	0
GHCND:USC00415243	LIPAN TX US	283.5	32.51667	-98.05	19880328	9999	9999	0	0	0
GHCND:USC00415243	LIPAN TX US	283.5	32.51667	-98.05	19880329	9999	9999	0	0	0
GHCND:USC00415243	LIPAN TX US	283.5	32.51667	-98.05	19880330	9999	9999	0	0	0
GHCND:USC00415243	LIPAN TX US	283.5	32.51667	-98.05	19880331	9999	9999	46	0	0
GHCND:USC00415243	LIPAN TX US	283.5	32.51667	-98.05	19880401	9999	9999	71	0	0
GHCND:USC00415243	LIPAN TX US	283.5	32.51667	-98.05	19880402	9999	9999	0	0	0
GHCND:USC00415243	LIPAN TX US	283.5	32.51667	-98.05	19880403	9999	9999	0	0	0
GHCND:USC00415243	LIPAN TX US	283.5	32.51667	-98.05	19880404	9999	9999	0	0	0
GHCND:USC00415243	LIPAN TX US	283.5	32.51667	-98.05	19880405	9999	9999	25	0	0
GHCND:USC00415243	LIPAN TX US	283.5	32.51667	-98.05	19880406	9999	9999	0	0	0
GHCND:USC00415243	LIPAN TX US	283.5	32.51667	-98.05	19880407	9999	9999	0	0	0
GHCND:USC00415243	LIPAN TX US	283.5	32.51667	-98.05	19880408	9999	9999	0	0	0
GHCND:USC00415243	LIPAN TX US	283.5	32.51667	-98.05	19880409	9999	9999	0	0	0



STATION	STATION_NAME	ELEVATION	LATITUDE	LONGITUDE	DATE	DAPR	MDPR	PRCP	SNOW	SNWD
GHCND:USC00415243	LIPAN TX US	283.5	32.51667	-98.05	19880410	9999	9999	0	0	0
GHCND:USC00415243	LIPAN TX US	283.5	32.51667	-98.05	19880411	9999	9999	0	0	0
GHCND:USC00415243	LIPAN TX US	283.5	32.51667	-98.05	19880412	9999	9999	0	0	0
GHCND:USC00415243	LIPAN TX US	283.5	32.51667	-98.05	19880413	9999	9999	0	0	0
GHCND:USC00415243	LIPAN TX US	283.5	32.51667	-98.05	19880414	9999	9999	0	0	0
GHCND:USC00415243	LIPAN TX US	283.5	32.51667	-98.05	19880415	9999	9999	0	0	0
GHCND:USC00415243	LIPAN TX US	283.5	32.51667	-98.05	19880416	9999	9999	0	0	0
GHCND:USC00415243	LIPAN TX US	283.5	32.51667	-98.05	19880417	9999	9999	119	0	0
GHCND:USC00415243	LIPAN TX US	283.5	32.51667	-98.05	19880418	9999	9999	0	0	0
GHCND:USC00415243	LIPAN TX US	283.5	32.51667	-98.05	19880419	9999	9999	0	0	0
GHCND:USC00415243	LIPAN TX US	283.5	32.51667	-98.05	19880420	9999	9999	0	0	0
GHCND:USC00415243	LIPAN TX US	283.5	32.51667	-98.05	19880421	9999	9999	0	0	0
GHCND:USC00415243	LIPAN TX US	283.5	32.51667	-98.05	19880422	9999	9999	0	0	0
GHCND:USC00415243	LIPAN TX US	283.5	32.51667	-98.05	19880423	9999	9999	0	0	0
GHCND:USC00415243	LIPAN TX US	283.5	32.51667	-98.05	19880424	9999	9999	107	0	0
GHCND:USC00415243	LIPAN TX US	283.5	32.51667	-98.05	19880425	9999	9999	0	0	0
GHCND:USC00415243	LIPAN TX US	283.5	32.51667	-98.05	19880426	9999	9999	0	0	0
GHCND:USC00415243	LIPAN TX US	283.5	32.51667	-98.05	19880427	9999	9999	0	0	0
GHCND:USC00415243	LIPAN TX US	283.5	32.51667	-98.05	19880428	9999	9999	0	0	0
GHCND:USC00415243	LIPAN TX US	283.5	32.51667	-98.05	19880429	9999	9999	25	0	0
GHCND:USC00415243	LIPAN TX US	283.5	32.51667	-98.05	19880430	9999	9999	0	0	0
GHCND:USC00415243	LIPAN TX US	283.5	32.51667	-98.05	19880501	9999	9999	48	0	0
GHCND:USC00415243	LIPAN TX US	283.5	32.51667	-98.05	19880502	9999	9999	0	0	0
GHCND:USC00415243	LIPAN TX US	283.5	32.51667	-98.05	19880503	9999	9999	0	0	0
GHCND:USC00415243	LIPAN TX US	283.5	32.51667	-98.05	19880504	9999	9999	0	0	0
GHCND:USC00415243	LIPAN TX US	283.5	32.51667	-98.05	19880505	9999	9999	0	0	0
GHCND:USC00415243	LIPAN TX US	283.5	32.51667	-98.05	19880506	9999	9999	0	0	0
GHCND:USC00415243	LIPAN TX US	283.5	32.51667	-98.05	19880507	9999	9999	0	0	0
GHCND:USC00415243	LIPAN TX US	283.5	32.51667	-98.05	19880508	9999	9999	23	0	0
GHCND:USC00415243	LIPAN TX US	283.5	32.51667	-98.05	19880509	9999	9999	0	0	0
GHCND:USC00415243	LIPAN TX US	283.5	32.51667	-98.05	19880510	9999	9999	0	0	0
GHCND:USC00415243	LIPAN TX US	283.5	32.51667	-98.05	19880511	9999	9999	0	0	0
GHCND:USC00415243	LIPAN TX US	283.5	32.51667	-98.05	19880512	9999	9999	0	0	0
GHCND:USC00415243	LIPAN TX US	283.5	32.51667	-98.05	19880513	9999	9999	0	0	0
GHCND:USC00415243	LIPAN TX US	283.5	32.51667	-98.05	19880514	9999	9999	0	0	0
GHCND:USC00415243	LIPAN TX US	283.5	32.51667	-98.05	19880515	9999	9999	0	0	0
GHCND:USC00415243	LIPAN TX US	283.5	32.51667	-98.05	19880516	9999	9999	381	0	0
GHCND:USC00415243	LIPAN TX US	283.5	32.51667	-98.05	19880517	9999	9999	0	0	0
GHCND:USC00415243	LIPAN TX US	283.5	32.51667	-98.05	19880518	9999	9999	0	0	0
GHCND:USC00415243	LIPAN TX US	283.5	32.51667	-98.05	19880519	9999	9999	0	0	0
GHCND:USC00415243	LIPAN TX US	283.5	32.51667	-98.05	19880520	9999	9999	0	0	0

STATION	STATION_NAME	ELEVATION	LATITUDE	LONGITUDE	DATE	DAPR	MDPR	PRCP	SNOW	SNWD
GHCND:USC00415243	LIPAN TX US	283.5	32.51667	-98.05	19880521	9999	9999	86	0	0
GHCND:USC00415243	LIPAN TX US	283.5	32.51667	-98.05	19880522	9999	9999	0	0	0
GHCND:USC00415243	LIPAN TX US	283.5	32.51667	-98.05	19880523	9999	9999	0	0	0
GHCND:USC00415243	LIPAN TX US	283.5	32.51667	-98.05	19880524	9999	9999	0	0	0
GHCND:USC00415243	LIPAN TX US	283.5	32.51667	-98.05	19880525	9999	9999	0	0	0
GHCND:USC00415243	LIPAN TX US	283.5	32.51667	-98.05	19880526	9999	9999	0	0	0
GHCND:USC00415243	LIPAN TX US	283.5	32.51667	-98.05	19880527	9999	9999	0	0	0
GHCND:USC00415243	LIPAN TX US	283.5	32.51667	-98.05	19880528	9999	9999	0	0	0
GHCND:USC00415243	LIPAN TX US	283.5	32.51667	-98.05	19880529	9999	9999	0	0	0
GHCND:USC00415243	LIPAN TX US	283.5	32.51667	-98.05	19880530	9999	9999	0	0	0
GHCND:USC00415243	LIPAN TX US	283.5	32.51667	-98.05	19880531	9999	9999	76	0	0
GHCND:USC00415243	LIPAN TX US	283.5	32.51667	-98.05	19880601	9999	9999	671	0	0
GHCND:USC00415243	LIPAN TX US	283.5	32.51667	-98.05	19880602	9999	9999	0	0	0
GHCND:USC00415243	LIPAN TX US	283.5	32.51667	-98.05	19880603	9999	9999	249	0	0
GHCND:USC00415243	LIPAN TX US	283.5	32.51667	-98.05	19880604	9999	9999	0	0	0
GHCND:USC00415243	LIPAN TX US	283.5	32.51667	-98.05	19880605	9999	9999	0	0	0
GHCND:USC00415243	LIPAN TX US	283.5	32.51667	-98.05	19880606	9999	9999	0	0	0
GHCND:USC00415243	LIPAN TX US	283.5	32.51667	-98.05	19880607	9999	9999	0	0	0
GHCND:USC00415243	LIPAN TX US	283.5	32.51667	-98.05	19880608	9999	9999	0	0	0
GHCND:USC00415243	LIPAN TX US	283.5	32.51667	-98.05	19880609	9999	9999	0	0	0
GHCND:USC00415243	LIPAN TX US	283.5	32.51667	-98.05	19880610	9999	9999	0	0	0
GHCND:USC00415243	LIPAN TX US	283.5	32.51667	-98.05	19880611	9999	9999	0	0	0
GHCND:USC00415243	LIPAN TX US	283.5	32.51667	-98.05	19880612	9999	9999	0	0	0
GHCND:USC00415243	LIPAN TX US	283.5	32.51667	-98.05	19880613	9999	9999	0	0	0
GHCND:USC00415243	LIPAN TX US	283.5	32.51667	-98.05	19880614	9999	9999	0	0	0
GHCND:USC00415243	LIPAN TX US	283.5	32.51667	-98.05	19880615	9999	9999	0	0	0
GHCND:USC00415243	LIPAN TX US	283.5	32.51667	-98.05	19880616	9999	9999	0	0	0
GHCND:USC00415243	LIPAN TX US	283.5	32.51667	-98.05	19880617	9999	9999	0	0	0
GHCND:USC00415243	LIPAN TX US	283.5	32.51667	-98.05	19880618	9999	9999	0	0	0
GHCND:USC00415243	LIPAN TX US	283.5	32.51667	-98.05	19880619	9999	9999	0	0	0
GHCND:USC00415243	LIPAN TX US	283.5	32.51667	-98.05	19880620	9999	9999	0	0	0
GHCND:USC00415243	LIPAN TX US	283.5	32.51667	-98.05	19880621	9999	9999	0	0	0
GHCND:USC00415243	LIPAN TX US	283.5	32.51667	-98.05	19880622	9999	9999	0	0	0
GHCND:USC00415243	LIPAN TX US	283.5	32.51667	-98.05	19880623	9999	9999	0	0	0
GHCND:USC00415243	LIPAN TX US	283.5	32.51667	-98.05	19880624	9999	9999	0	0	0
GHCND:USC00415243	LIPAN TX US	283.5	32.51667	-98.05	19880625	9999	9999	0	0	0
GHCND:USC00415243	LIPAN TX US	283.5	32.51667	-98.05	19880626	9999	9999	0	0	0
GHCND:USC00415243	LIPAN TX US	283.5	32.51667	-98.05	19880627	9999	9999	0	0	0
GHCND:USC00415243	LIPAN TX US	283.5	32.51667	-98.05	19880628	9999	9999	0	0	0
GHCND:USC00415243	LIPAN TX US	283.5	32.51667	-98.05	19880629	9999	9999	0	0	0
GHCND:USC00415243	LIPAN TX US	283.5	32.51667	-98.05	19880630	9999	9999	0	0	0

STATION	STATION_NAME	ELEVATION	LATITUDE	LONGITUDE	DATE	DAPR	MDPR	PRCP	SNOW	SNWD
GHCND:USC00415243	LIPAN TX US	283.5	32.51667	-98.05	19880701	9999	9999	0	0	0
GHCND:USC00415243	LIPAN TX US	283.5	32.51667	-98.05	19880702	9999	9999	0	0	0
GHCND:USC00415243	LIPAN TX US	283.5	32.51667	-98.05	19880703	9999	9999	0	0	0
GHCND:USC00415243	LIPAN TX US	283.5	32.51667	-98.05	19880704	9999	9999	157	0	0
GHCND:USC00415243	LIPAN TX US	283.5	32.51667	-98.05	19880705	9999	9999	0	0	0
GHCND:USC00415243	LIPAN TX US	283.5	32.51667	-98.05	19880706	9999	9999	0	0	0
GHCND:USC00415243	LIPAN TX US	283.5	32.51667	-98.05	19880707	9999	9999	0	0	0
GHCND:USC00415243	LIPAN TX US	283.5	32.51667	-98.05	19880708	9999	9999	0	0	0
GHCND:USC00415243	LIPAN TX US	283.5	32.51667	-98.05	19880709	9999	9999	0	0	0
GHCND:USC00415243	LIPAN TX US	283.5	32.51667	-98.05	19880710	9999	9999	0	0	0
GHCND:USC00415243	LIPAN TX US	283.5	32.51667	-98.05	19880711	9999	9999	0	0	0
GHCND:USC00415243	LIPAN TX US	283.5	32.51667	-98.05	19880712	9999	9999	508	0	0
GHCND:USC00415243	LIPAN TX US	283.5	32.51667	-98.05	19880713	9999	9999	0	0	0
GHCND:USC00415243	LIPAN TX US	283.5	32.51667	-98.05	19880714	9999	9999	0	0	0
GHCND:USC00415243	LIPAN TX US	283.5	32.51667	-98.05	19880715	9999	9999	0	0	0
GHCND:USC00415243	LIPAN TX US	283.5	32.51667	-98.05	19880716	9999	9999	0	0	0
GHCND:USC00415243	LIPAN TX US	283.5	32.51667	-98.05	19880717	9999	9999	0	0	0
GHCND:USC00415243	LIPAN TX US	283.5	32.51667	-98.05	19880718	9999	9999	0	0	0
GHCND:USC00415243	LIPAN TX US	283.5	32.51667	-98.05	19880719	9999	9999	0	0	0
GHCND:USC00415243	LIPAN TX US	283.5	32.51667	-98.05	19880720	9999	9999	0	0	0
GHCND:USC00415243	LIPAN TX US	283.5	32.51667	-98.05	19880721	9999	9999	0	0	0
GHCND:USC00415243	LIPAN TX US	283.5	32.51667	-98.05	19880722	9999	9999	0	0	0
GHCND:USC00415243	LIPAN TX US	283.5	32.51667	-98.05	19880723	9999	9999	0	0	0
GHCND:USC00415243	LIPAN TX US	283.5	32.51667	-98.05	19880724	9999	9999	0	0	0
GHCND:USC00415243	LIPAN TX US	283.5	32.51667	-98.05	19880725	9999	9999	0	0	0
GHCND:USC00415243	LIPAN TX US	283.5	32.51667	-98.05	19880726	9999	9999	0	0	0
GHCND:USC00415243	LIPAN TX US	283.5	32.51667	-98.05	19880727	9999	9999	0	0	0
GHCND:USC00415243	LIPAN TX US	283.5	32.51667	-98.05	19880728	9999	9999	0	0	0
GHCND:USC00415243	LIPAN TX US	283.5	32.51667	-98.05	19880729	9999	9999	0	0	0
GHCND:USC00415243	LIPAN TX US	283.5	32.51667	-98.05	19880730	9999	9999	0	0	0
GHCND:USC00415243	LIPAN TX US	283.5	32.51667	-98.05	19880731	9999	9999	0	0	0
GHCND:USC00415243	LIPAN TX US	283.5	32.51667	-98.05	19880801	9999	9999	0	0	0
GHCND:USC00415243	LIPAN TX US	283.5	32.51667	-98.05	19880802	9999	9999	0	0	0
GHCND:USC00415243	LIPAN TX US	283.5	32.51667	-98.05	19880803	9999	9999	0	0	0
GHCND:USC00415243	LIPAN TX US	283.5	32.51667	-98.05	19880804	9999	9999	0	0	0
GHCND:USC00415243	LIPAN TX US	283.5	32.51667	-98.05	19880805	9999	9999	0	0	0
GHCND:USC00415243	LIPAN TX US	283.5	32.51667	-98.05	19880806	9999	9999	0	0	0
GHCND:USC00415243	LIPAN TX US	283.5	32.51667	-98.05	19880807	9999	9999	0	0	0
GHCND:USC00415243	LIPAN TX US	283.5	32.51667	-98.05	19880808	9999	9999	0	0	0
GHCND:USC00415243	LIPAN TX US	283.5	32.51667	-98.05	19880809	9999	9999	0	0	0
GHCND:USC00415243	LIPAN TX US	283.5	32.51667	-98.05	19880810	9999	9999	0	0	0

STATION	STATION_NAME	ELEVATION	LATITUDE	LONGITUDE	DATE	DAPR	MDPR	PRCP	SNOW	SNWD
GHCND:USC00415243	LIPAN TX US	283.5	32.51667	-98.05	19880811	9999	9999	117	0	0
GHCND:USC00415243	LIPAN TX US	283.5	32.51667	-98.05	19880812	9999	9999	0	0	0
GHCND:USC00415243	LIPAN TX US	283.5	32.51667	-98.05	19880813	9999	9999	0	0	0
GHCND:USC00415243	LIPAN TX US	283.5	32.51667	-98.05	19880814	9999	9999	0	0	0
GHCND:USC00415243	LIPAN TX US	283.5	32.51667	-98.05	19880815	9999	9999	0	0	0
GHCND:USC00415243	LIPAN TX US	283.5	32.51667	-98.05	19880816	9999	9999	0	0	0
GHCND:USC00415243	LIPAN TX US	283.5	32.51667	-98.05	19880817	9999	9999	0	0	0
GHCND:USC00415243	LIPAN TX US	283.5	32.51667	-98.05	19880818	9999	9999	0	0	0
GHCND:USC00415243	LIPAN TX US	283.5	32.51667	-98.05	19880819	9999	9999	0	0	0
GHCND:USC00415243	LIPAN TX US	283.5	32.51667	-98.05	19880820	9999	9999	0	0	0
GHCND:USC00415243	LIPAN TX US	283.5	32.51667	-98.05	19880821	9999	9999	0	0	0
GHCND:USC00415243	LIPAN TX US	283.5	32.51667	-98.05	19880822	9999	9999	0	0	0
GHCND:USC00415243	LIPAN TX US	283.5	32.51667	-98.05	19880823	9999	9999	0	0	0
GHCND:USC00415243	LIPAN TX US	283.5	32.51667	-98.05	19880824	9999	9999	0	0	0
GHCND:USC00415243	LIPAN TX US	283.5	32.51667	-98.05	19880825	9999	9999	0	0	0
GHCND:USC00415243	LIPAN TX US	283.5	32.51667	-98.05	19880826	9999	9999	0	0	0
GHCND:USC00415243	LIPAN TX US	283.5	32.51667	-98.05	19880827	9999	9999	0	0	0
GHCND:USC00415243	LIPAN TX US	283.5	32.51667	-98.05	19880828	9999	9999	0	0	0
GHCND:USC00415243	LIPAN TX US	283.5	32.51667	-98.05	19880829	9999	9999	0	0	0
GHCND:USC00415243	LIPAN TX US	283.5	32.51667	-98.05	19880830	9999	9999	0	0	0
GHCND:USC00415243	LIPAN TX US	283.5	32.51667	-98.05	19880831	9999	9999	0	0	0
GHCND:USC00415243	LIPAN TX US	283.5	32.51667	-98.05	19880901	9999	9999	0	0	0
GHCND:USC00415243	LIPAN TX US	283.5	32.51667	-98.05	19880902	9999	9999	0	0	0
GHCND:USC00415243	LIPAN TX US	283.5	32.51667	-98.05	19880903	9999	9999	0	0	0
GHCND:USC00415243	LIPAN TX US	283.5	32.51667	-98.05	19880904	9999	9999	0	0	0
GHCND:USC00415243	LIPAN TX US	283.5	32.51667	-98.05	19880905	9999	9999	0	0	0
GHCND:USC00415243	LIPAN TX US	283.5	32.51667	-98.05	19880906	9999	9999	0	0	0
GHCND:USC00415243	LIPAN TX US	283.5	32.51667	-98.05	19880907	9999	9999	0	0	0
GHCND:USC00415243	LIPAN TX US	283.5	32.51667	-98.05	19880908	9999	9999	0	0	0
GHCND:USC00415243	LIPAN TX US	283.5	32.51667	-98.05	19880909	9999	9999	127	0	0
GHCND:USC00415243	LIPAN TX US	283.5	32.51667	-98.05	19880910	9999	9999	381	0	0
GHCND:USC00415243	LIPAN TX US	283.5	32.51667	-98.05	19880911	9999	9999	0	0	0
GHCND:USC00415243	LIPAN TX US	283.5	32.51667	-98.05	19880912	9999	9999	0	0	0
GHCND:USC00415243	LIPAN TX US	283.5	32.51667	-98.05	19880913	9999	9999	0	0	0
GHCND:USC00415243	LIPAN TX US	283.5	32.51667	-98.05	19880914	9999	9999	0	0	0
GHCND:USC00415243	LIPAN TX US	283.5	32.51667	-98.05	19880915	9999	9999	0	0	0
GHCND:USC00415243	LIPAN TX US	283.5	32.51667	-98.05	19880916	9999	9999	0	0	0
GHCND:USC00415243	LIPAN TX US	283.5	32.51667	-98.05	19880917	9999	9999	0	0	0
GHCND:USC00415243	LIPAN TX US	283.5	32.51667	-98.05	19880918	9999	9999	0	0	0
GHCND:USC00415243	LIPAN TX US	283.5	32.51667	-98.05	19880919	9999	9999	0	0	0
GHCND:USC00415243	LIPAN TX US	283.5	32.51667	-98.05	19880920	9999	9999	0	0	0

STATION	STATION_NAME	ELEVATION	LATITUDE	LONGITUDE	DATE	DAPR	MDPR	PRCP	SNOW	SNWD
GHCND:USC00415243	LIPAN TX US	283.5	32.51667	-98.05	19880921	9999	9999	0	0	0
GHCND:USC00415243	LIPAN TX US	283.5	32.51667	-98.05	19880922	9999	9999	0	0	0
GHCND:USC00415243	LIPAN TX US	283.5	32.51667	-98.05	19880923	9999	9999	0	0	0
GHCND:USC00415243	LIPAN TX US	283.5	32.51667	-98.05	19880924	9999	9999	0	0	0
GHCND:USC00415243	LIPAN TX US	283.5	32.51667	-98.05	19880925	9999	9999	0	0	0
GHCND:USC00415243	LIPAN TX US	283.5	32.51667	-98.05	19880926	9999	9999	0	0	0
GHCND:USC00415243	LIPAN TX US	283.5	32.51667	-98.05	19880927	9999	9999	0	0	0
GHCND:USC00415243	LIPAN TX US	283.5	32.51667	-98.05	19880928	9999	9999	0	0	0
GHCND:USC00415243	LIPAN TX US	283.5	32.51667	-98.05	19880929	9999	9999	457	0	0
GHCND:USC00415243	LIPAN TX US	283.5	32.51667	-98.05	19880930	9999	9999	208	0	0
GHCND:USC00415243	LIPAN TX US	283.5	32.51667	-98.05	19881001	9999	9999	0	0	0
GHCND:USC00415243	LIPAN TX US	283.5	32.51667	-98.05	19881002	9999	9999	0	0	0
GHCND:USC00415243	LIPAN TX US	283.5	32.51667	-98.05	19881003	9999	9999	0	0	0
GHCND:USC00415243	LIPAN TX US	283.5	32.51667	-98.05	19881004	9999	9999	0	0	0
GHCND:USC00415243	LIPAN TX US	283.5	32.51667	-98.05	19881005	9999	9999	0	0	0
GHCND:USC00415243	LIPAN TX US	283.5	32.51667	-98.05	19881006	9999	9999	0	0	0
GHCND:USC00415243	LIPAN TX US	283.5	32.51667	-98.05	19881007	9999	9999	0	0	0
GHCND:USC00415243	LIPAN TX US	283.5	32.51667	-98.05	19881008	9999	9999	0	0	0
GHCND:USC00415243	LIPAN TX US	283.5	32.51667	-98.05	19881009	9999	9999	0	0	0
GHCND:USC00415243	LIPAN TX US	283.5	32.51667	-98.05	19881010	9999	9999	0	0	0
GHCND:USC00415243	LIPAN TX US	283.5	32.51667	-98.05	19881011	9999	9999	0	0	0
GHCND:USC00415243	LIPAN TX US	283.5	32.51667	-98.05	19881012	9999	9999	0	0	0
GHCND:USC00415243	LIPAN TX US	283.5	32.51667	-98.05	19881013	9999	9999	0	0	0
GHCND:USC00415243	LIPAN TX US	283.5	32.51667	-98.05	19881014	9999	9999	0	0	0
GHCND:USC00415243	LIPAN TX US	283.5	32.51667	-98.05	19881015	9999	9999	0	0	0
GHCND:USC00415243	LIPAN TX US	283.5	32.51667	-98.05	19881016	9999	9999	0	0	0
GHCND:USC00415243	LIPAN TX US	283.5	32.51667	-98.05	19881017	9999	9999	0	0	0
GHCND:USC00415243	LIPAN TX US	283.5	32.51667	-98.05	19881018	9999	9999	0	0	0
GHCND:USC00415243	LIPAN TX US	283.5	32.51667	-98.05	19881019	9999	9999	0	0	0
GHCND:USC00415243	LIPAN TX US	283.5	32.51667	-98.05	19881020	9999	9999	0	0	0
GHCND:USC00415243	LIPAN TX US	283.5	32.51667	-98.05	19881021	9999	9999	0	0	0
GHCND:USC00415243	LIPAN TX US	283.5	32.51667	-98.05	19881022	9999	9999	0	0	0
GHCND:USC00415243	LIPAN TX US	283.5	32.51667	-98.05	19881023	9999	9999	0	0	0
GHCND:USC00415243	LIPAN TX US	283.5	32.51667	-98.05	19881024	9999	9999	0	0	0
GHCND:USC00415243	LIPAN TX US	283.5	32.51667	-98.05	19881025	9999	9999	0	0	0
GHCND:USC00415243	LIPAN TX US	283.5	32.51667	-98.05	19881026	9999	9999	208	0	0
GHCND:USC00415243	LIPAN TX US	283.5	32.51667	-98.05	19881027	9999	9999	0	0	0
GHCND:USC00415243	LIPAN TX US	283.5	32.51667	-98.05	19881028	9999	9999	0	0	0
GHCND:USC00415243	LIPAN TX US	283.5	32.51667	-98.05	19881029	9999	9999	0	0	0
GHCND:USC00415243	LIPAN TX US	283.5	32.51667	-98.05	19881030	9999	9999	0	0	0
GHCND:USC00415243	LIPAN TX US	283.5	32.51667	-98.05	19881031	9999	9999	160	0	0

STATION	STATION_NAME	ELEVATION	LATITUDE	LONGITUDE	DATE	DAPR	MDPR	PRCP	SNOW	SNWD
GHCND:USC00415243	LIPAN TX US	283.5	32.51667	-98.05	19881201	9999	9999	0	0	0
GHCND:USC00415243	LIPAN TX US	283.5	32.51667	-98.05	19881202	9999	9999	0	0	0
GHCND:USC00415243	LIPAN TX US	283.5	32.51667	-98.05	19881203	9999	9999	0	0	0
GHCND:USC00415243	LIPAN TX US	283.5	32.51667	-98.05	19881204	9999	9999	0	0	0
GHCND:USC00415243	LIPAN TX US	283.5	32.51667	-98.05	19881205	9999	9999	0	0	0
GHCND:USC00415243	LIPAN TX US	283.5	32.51667	-98.05	19881206	9999	9999	0	0	0
GHCND:USC00415243	LIPAN TX US	283.5	32.51667	-98.05	19881207	9999	9999	0	0	0
GHCND:USC00415243	LIPAN TX US	283.5	32.51667	-98.05	19881208	9999	9999	0	0	0
GHCND:USC00415243	LIPAN TX US	283.5	32.51667	-98.05	19881209	9999	9999	160	0	0
GHCND:USC00415243	LIPAN TX US	283.5	32.51667	-98.05	19881210	9999	9999	0	0	0
GHCND:USC00415243	LIPAN TX US	283.5	32.51667	-98.05	19881211	9999	9999	28	0	0
GHCND:USC00415243	LIPAN TX US	283.5	32.51667	-98.05	19881212	9999	9999	0	0	0
GHCND:USC00415243	LIPAN TX US	283.5	32.51667	-98.05	19881213	9999	9999	0	0	0
GHCND:USC00415243	LIPAN TX US	283.5	32.51667	-98.05	19881214	9999	9999	0	0	0
GHCND:USC00415243	LIPAN TX US	283.5	32.51667	-98.05	19881215	9999	9999	0	0	0
GHCND:USC00415243	LIPAN TX US	283.5	32.51667	-98.05	19881216	9999	9999	0	0	0
GHCND:USC00415243	LIPAN TX US	283.5	32.51667	-98.05	19881217	9999	9999	0	0	0
GHCND:USC00415243	LIPAN TX US	283.5	32.51667	-98.05	19881218	9999	9999	0	0	0
GHCND:USC00415243	LIPAN TX US	283.5	32.51667	-98.05	19881219	9999	9999	0	0	0
GHCND:USC00415243	LIPAN TX US	283.5	32.51667	-98.05	19881220	9999	9999	0	0	0
GHCND:USC00415243	LIPAN TX US	283.5	32.51667	-98.05	19881221	9999	9999	0	0	0
GHCND:USC00415243	LIPAN TX US	283.5	32.51667	-98.05	19881222	9999	9999	0	0	0
GHCND:USC00415243	LIPAN TX US	283.5	32.51667	-98.05	19881223	9999	9999	0	0	0
GHCND:USC00415243	LIPAN TX US	283.5	32.51667	-98.05	19881224	9999	9999	0	0	0
GHCND:USC00415243	LIPAN TX US	283.5	32.51667	-98.05	19881225	9999	9999	0	0	0
GHCND:USC00415243	LIPAN TX US	283.5	32.51667	-98.05	19881226	9999	9999	0	0	0
GHCND:USC00415243	LIPAN TX US	283.5	32.51667	-98.05	19881227	9999	9999	163	0	0
GHCND:USC00415243	LIPAN TX US	283.5	32.51667	-98.05	19881228	9999	9999	0	0	0
GHCND:USC00415243	LIPAN TX US	283.5	32.51667	-98.05	19881229	9999	9999	0	0	0
GHCND:USC00415243	LIPAN TX US	283.5	32.51667	-98.05	19881230	9999	9999	0	0	0
GHCND:USC00415243	LIPAN TX US	283.5	32.51667	-98.05	19881231	9999	9999	0	0	0
GHCND:USC00415243	LIPAN TX US	283.5	32.51667	-98.05	19890101	9999	9999	0	0	0
GHCND:USC00415243	LIPAN TX US	283.5	32.51667	-98.05	19890102	9999	9999	0	0	0
GHCND:USC00415243	LIPAN TX US	283.5	32.51667	-98.05	19890103	9999	9999	0	0	0
GHCND:USC00415243	LIPAN TX US	283.5	32.51667	-98.05	19890104	9999	9999	0	0	0
GHCND:USC00415243	LIPAN TX US	283.5	32.51667	-98.05	19890105	9999	9999	0	0	0
GHCND:USC00415243	LIPAN TX US	283.5	32.51667	-98.05	19890106	9999	9999	0	0	0
GHCND:USC00415243	LIPAN TX US	283.5	32.51667	-98.05	19890107	9999	9999	0	0	0
GHCND:USC00415243	LIPAN TX US	283.5	32.51667	-98.05	19890108	9999	9999	0	0	0
GHCND:USC00415243	LIPAN TX US	283.5	32.51667	-98.05	19890109	9999	9999	0	0	0
GHCND:USC00415243	LIPAN TX US	283.5	32.51667	-98.05	19890110	9999	9999	0	0	0

STATION	STATION_NAME	ELEVATION	LATITUDE	LONGITUDE	DATE	DAPR	MDPR	PRCP	SNOW	SNWD
GHCND:USC00415243	LIPAN TX US	283.5	32.51667	-98.05	19890111	9999	9999	0	0	0
GHCND:USC00415243	LIPAN TX US	283.5	32.51667	-98.05	19890112	9999	9999	0	0	0
GHCND:USC00415243	LIPAN TX US	283.5	32.51667	-98.05	19890113	9999	9999	160	0	0
GHCND:USC00415243	LIPAN TX US	283.5	32.51667	-98.05	19890114	9999	9999	132	0	0
GHCND:USC00415243	LIPAN TX US	283.5	32.51667	-98.05	19890115	9999	9999	0	0	0
GHCND:USC00415243	LIPAN TX US	283.5	32.51667	-98.05	19890116	9999	9999	0	0	0
GHCND:USC00415243	LIPAN TX US	283.5	32.51667	-98.05	19890117	9999	9999	0	0	0
GHCND:USC00415243	LIPAN TX US	283.5	32.51667	-98.05	19890118	9999	9999	0	0	0
GHCND:USC00415243	LIPAN TX US	283.5	32.51667	-98.05	19890119	9999	9999	0	0	0
GHCND:USC00415243	LIPAN TX US	283.5	32.51667	-98.05	19890120	9999	9999	0	0	0
GHCND:USC00415243	LIPAN TX US	283.5	32.51667	-98.05	19890121	9999	9999	0	0	0
GHCND:USC00415243	LIPAN TX US	283.5	32.51667	-98.05	19890122	9999	9999	0	0	0
GHCND:USC00415243	LIPAN TX US	283.5	32.51667	-98.05	19890123	9999	9999	0	0	0
GHCND:USC00415243	LIPAN TX US	283.5	32.51667	-98.05	19890124	9999	9999	0	0	0
GHCND:USC00415243	LIPAN TX US	283.5	32.51667	-98.05	19890125	9999	9999	0	0	0
GHCND:USC00415243	LIPAN TX US	283.5	32.51667	-98.05	19890126	9999	9999	0	0	0
GHCND:USC00415243	LIPAN TX US	283.5	32.51667	-98.05	19890127	9999	9999	0	0	0
GHCND:USC00415243	LIPAN TX US	283.5	32.51667	-98.05	19890128	9999	9999	284	0	0
GHCND:USC00415243	LIPAN TX US	283.5	32.51667	-98.05	19890129	9999	9999	0	0	0
GHCND:USC00415243	LIPAN TX US	283.5	32.51667	-98.05	19890130	9999	9999	0	0	0
GHCND:USC00415243	LIPAN TX US	283.5	32.51667	-98.05	19890131	9999	9999	0	0	0
GHCND:USC00415243	LIPAN TX US	283.5	32.51667	-98.05	19890201	9999	9999	0	0	0
GHCND:USC00415243	LIPAN TX US	283.5	32.51667	-98.05	19890202	9999	9999	0	0	0
GHCND:USC00415243	LIPAN TX US	283.5	32.51667	-98.05	19890203	9999	9999	0	0	0
GHCND:USC00415243	LIPAN TX US	283.5	32.51667	-98.05	19890204	9999	9999	0	0	0
GHCND:USC00415243	LIPAN TX US	283.5	32.51667	-98.05	19890205	9999	9999	0	0	0
GHCND:USC00415243	LIPAN TX US	283.5	32.51667	-98.05	19890206	9999	9999	0	0	0
GHCND:USC00415243	LIPAN TX US	283.5	32.51667	-98.05	19890207	9999	9999	0	0	0
GHCND:USC00415243	LIPAN TX US	283.5	32.51667	-98.05	19890208	9999	9999	0	0	0
GHCND:USC00415243	LIPAN TX US	283.5	32.51667	-98.05	19890209	9999	9999	0	0	0
GHCND:USC00415243	LIPAN TX US	283.5	32.51667	-98.05	19890210	9999	9999	0	0	0
GHCND:USC00415243	LIPAN TX US	283.5	32.51667	-98.05	19890211	9999	9999	0	0	0
GHCND:USC00415243	LIPAN TX US	283.5	32.51667	-98.05	19890212	9999	9999	0	0	0
GHCND:USC00415243	LIPAN TX US	283.5	32.51667	-98.05	19890213	9999	9999	0	0	0
GHCND:USC00415243	LIPAN TX US	283.5	32.51667	-98.05	19890214	9999	9999	483	0	0
GHCND:USC00415243	LIPAN TX US	283.5	32.51667	-98.05	19890215	9999	9999	457	0	0
GHCND:USC00415243	LIPAN TX US	283.5	32.51667	-98.05	19890216	9999	9999	46	0	0
GHCND:USC00415243	LIPAN TX US	283.5	32.51667	-98.05	19890217	9999	9999	36	0	0
GHCND:USC00415243	LIPAN TX US	283.5	32.51667	-98.05	19890218	9999	9999	0	0	0
GHCND:USC00415243	LIPAN TX US	283.5	32.51667	-98.05	19890219	9999	9999	0	0	0
GHCND:USC00415243	LIPAN TX US	283.5	32.51667	-98.05	19890220	9999	9999	0	0	0

STATION	STATION_NAME	ELEVATION	LATITUDE	LONGITUDE	DATE	DAPR	MDPR	PRCP	SNOW	SNWD
GHCND:USC00415243	LIPAN TX US	283.5	32.51667	-98.05	19890221	9999	9999	0	0	0
GHCND:USC00415243	LIPAN TX US	283.5	32.51667	-98.05	19890222	9999	9999	0	0	0
GHCND:USC00415243	LIPAN TX US	283.5	32.51667	-98.05	19890223	9999	9999	0	0	0
GHCND:USC00415243	LIPAN TX US	283.5	32.51667	-98.05	19890224	9999	9999	0	0	0
GHCND:USC00415243	LIPAN TX US	283.5	32.51667	-98.05	19890225	9999	9999	0	0	0
GHCND:USC00415243	LIPAN TX US	283.5	32.51667	-98.05	19890226	9999	9999	0	0	0
GHCND:USC00415243	LIPAN TX US	283.5	32.51667	-98.05	19890227	9999	9999	0	0	0
GHCND:USC00415243	LIPAN TX US	283.5	32.51667	-98.05	19890228	9999	9999	0	0	0
GHCND:USC00415243	LIPAN TX US	283.5	32.51667	-98.05	19890301	9999	9999	0	0	0
GHCND:USC00415243	LIPAN TX US	283.5	32.51667	-98.05	19890302	9999	9999	0	0	0
GHCND:USC00415243	LIPAN TX US	283.5	32.51667	-98.05	19890303	9999	9999	0	0	0
GHCND:USC00415243	LIPAN TX US	283.5	32.51667	-98.05	19890304	9999	9999	51	9999	9999
GHCND:USC00415243	LIPAN TX US	283.5	32.51667	-98.05	19890305	9999	9999	91	9999	9999
GHCND:USC00415243	LIPAN TX US	283.5	32.51667	-98.05	19890306	9999	9999	25	9999	9999
GHCND:USC00415243	LIPAN TX US	283.5	32.51667	-98.05	19890307	9999	9999	0	0	9999
GHCND:USC00415243	LIPAN TX US	283.5	32.51667	-98.05	19890308	9999	9999	0	0	9999
GHCND:USC00415243	LIPAN TX US	283.5	32.51667	-98.05	19890309	9999	9999	0	0	9999
GHCND:USC00415243	LIPAN TX US	283.5	32.51667	-98.05	19890310	9999	9999	0	0	0
GHCND:USC00415243	LIPAN TX US	283.5	32.51667	-98.05	19890311	9999	9999	0	0	0
GHCND:USC00415243	LIPAN TX US	283.5	32.51667	-98.05	19890312	9999	9999	0	0	0
GHCND:USC00415243	LIPAN TX US	283.5	32.51667	-98.05	19890313	9999	9999	0	0	0
GHCND:USC00415243	LIPAN TX US	283.5	32.51667	-98.05	19890314	9999	9999	0	0	0
GHCND:USC00415243	LIPAN TX US	283.5	32.51667	-98.05	19890315	9999	9999	0	0	0
GHCND:USC00415243	LIPAN TX US	283.5	32.51667	-98.05	19890316	9999	9999	0	0	0
GHCND:USC00415243	LIPAN TX US	283.5	32.51667	-98.05	19890317	9999	9999	0	0	0
GHCND:USC00415243	LIPAN TX US	283.5	32.51667	-98.05	19890318	9999	9999	0	0	0
GHCND:USC00415243	LIPAN TX US	283.5	32.51667	-98.05	19890319	9999	9999	0	0	0
GHCND:USC00415243	LIPAN TX US	283.5	32.51667	-98.05	19890320	9999	9999	0	0	0
GHCND:USC00415243	LIPAN TX US	283.5	32.51667	-98.05	19890321	9999	9999	0	0	0
GHCND:USC00415243	LIPAN TX US	283.5	32.51667	-98.05	19890322	9999	9999	0	0	0
GHCND:USC00415243	LIPAN TX US	283.5	32.51667	-98.05	19890323	9999	9999	0	0	0
GHCND:USC00415243	LIPAN TX US	283.5	32.51667	-98.05	19890324	9999	9999	0	0	0
GHCND:USC00415243	LIPAN TX US	283.5	32.51667	-98.05	19890325	9999	9999	0	0	0
GHCND:USC00415243	LIPAN TX US	283.5	32.51667	-98.05	19890326	9999	9999	0	0	0
GHCND:USC00415243	LIPAN TX US	283.5	32.51667	-98.05	19890327	9999	9999	0	0	0
GHCND:USC00415243	LIPAN TX US	283.5	32.51667	-98.05	19890328	9999	9999	914	0	0
GHCND:USC00415243	LIPAN TX US	283.5	32.51667	-98.05	19890329	9999	9999	0	0	0
GHCND:USC00415243	LIPAN TX US	283.5	32.51667	-98.05	19890330	9999	9999	0	0	0
GHCND:USC00415243	LIPAN TX US	283.5	32.51667	-98.05	19890331	9999	9999	0	0	0
GHCND:USC00415243	LIPAN TX US	283.5	32.51667	-98.05	19890401	9999	9999	0	0	0
GHCND:USC00415243	LIPAN TX US	283.5	32.51667	-98.05	19890402	9999	9999	0	0	0



STATION	STATION_NAME	ELEVATION	LATITUDE	LONGITUDE	DATE	DAPR	MDPR	PRCP	SNOW	SNWD
GHCND:USC00415243	LIPAN TX US	283.5	32.51667	-98.05	19890403	9999	9999	0	0	0
GHCND:USC00415243	LIPAN TX US	283.5	32.51667	-98.05	19890404	9999	9999	0	0	0
GHCND:USC00415243	LIPAN TX US	283.5	32.51667	-98.05	19890405	9999	9999	0	0	0
GHCND:USC00415243	LIPAN TX US	283.5	32.51667	-98.05	19890406	9999	9999	0	0	0
GHCND:USC00415243	LIPAN TX US	283.5	32.51667	-98.05	19890407	9999	9999	0	0	0
GHCND:USC00415243	LIPAN TX US	283.5	32.51667	-98.05	19890408	9999	9999	0	0	0
GHCND:USC00415243	LIPAN TX US	283.5	32.51667	-98.05	19890409	9999	9999	0	0	0
GHCND:USC00415243	LIPAN TX US	283.5	32.51667	-98.05	19890410	9999	9999	0	0	0
GHCND:USC00415243	LIPAN TX US	283.5	32.51667	-98.05	19890411	9999	9999	0	0	0
GHCND:USC00415243	LIPAN TX US	283.5	32.51667	-98.05	19890412	9999	9999	0	0	0
GHCND:USC00415243	LIPAN TX US	283.5	32.51667	-98.05	19890413	9999	9999	0	0	0
GHCND:USC00415243	LIPAN TX US	283.5	32.51667	-98.05	19890414	9999	9999	688	0	0
GHCND:USC00415243	LIPAN TX US	283.5	32.51667	-98.05	19890415	9999	9999	0	0	0
GHCND:USC00415243	LIPAN TX US	283.5	32.51667	-98.05	19890416	9999	9999	0	0	0
GHCND:USC00415243	LIPAN TX US	283.5	32.51667	-98.05	19890417	9999	9999	0	0	0
GHCND:USC00415243	LIPAN TX US	283.5	32.51667	-98.05	19890418	9999	9999	0	0	0
GHCND:USC00415243	LIPAN TX US	283.5	32.51667	-98.05	19890419	9999	9999	0	0	0
GHCND:USC00415243	LIPAN TX US	283.5	32.51667	-98.05	19890420	9999	9999	0	0	0
GHCND:USC00415243	LIPAN TX US	283.5	32.51667	-98.05	19890421	9999	9999	0	0	0
GHCND:USC00415243	LIPAN TX US	283.5	32.51667	-98.05	19890422	9999	9999	0	0	0
GHCND:USC00415243	LIPAN TX US	283.5	32.51667	-98.05	19890423	9999	9999	0	0	0
GHCND:USC00415243	LIPAN TX US	283.5	32.51667	-98.05	19890424	9999	9999	0	0	0
GHCND:USC00415243	LIPAN TX US	283.5	32.51667	-98.05	19890425	9999	9999	0	0	0
GHCND:USC00415243	LIPAN TX US	283.5	32.51667	-98.05	19890426	9999	9999	0	0	0
GHCND:USC00415243	LIPAN TX US	283.5	32.51667	-98.05	19890427	9999	9999	0	0	0
GHCND:USC00415243	LIPAN TX US	283.5	32.51667	-98.05	19890428	9999	9999	0	0	0
GHCND:USC00415243	LIPAN TX US	283.5	32.51667	-98.05	19890429	9999	9999	0	0	0
GHCND:USC00415243	LIPAN TX US	283.5	32.51667	-98.05	19890430	9999	9999	97	0	0
GHCND:USC00415243	LIPAN TX US	283.5	32.51667	-98.05	19890501	9999	9999	69	0	0
GHCND:USC00415243	LIPAN TX US	283.5	32.51667	-98.05	19890502	9999	9999	0	0	0
GHCND:USC00415243	LIPAN TX US	283.5	32.51667	-98.05	19890503	9999	9999	91	0	0
GHCND:USC00415243	LIPAN TX US	283.5	32.51667	-98.05	19890504	9999	9999	676	0	0
GHCND:USC00415243	LIPAN TX US	283.5	32.51667	-98.05	19890505	9999	9999	36	0	0
GHCND:USC00415243	LIPAN TX US	283.5	32.51667	-98.05	19890506	9999	9999	0	0	0
GHCND:USC00415243	LIPAN TX US	283.5	32.51667	-98.05	19890507	9999	9999	0	0	0
GHCND:USC00415243	LIPAN TX US	283.5	32.51667	-98.05	19890508	9999	9999	0	0	0
GHCND:USC00415243	LIPAN TX US	283.5	32.51667	-98.05	19890509	9999	9999	0	0	0
GHCND:USC00415243	LIPAN TX US	283.5	32.51667	-98.05	19890510	9999	9999	0	0	0
GHCND:USC00415243	LIPAN TX US	283.5	32.51667	-98.05	19890511	9999	9999	0	0	0
GHCND:USC00415243	LIPAN TX US	283.5	32.51667	-98.05	19890512	9999	9999	0	0	0
GHCND:USC00415243	LIPAN TX US	283.5	32.51667	-98.05	19890513	9999	9999	0	0	0

STATION	STATION_NAME	ELEVATION	LATITUDE	LONGITUDE	DATE	DAPR	MDPR	PRCP	SNOW	SNWD
GHCND:USC00415243	LIPAN TX US	283.5	32.51667	-98.05	19890514	9999	9999	0	0	0
GHCND:USC00415243	LIPAN TX US	283.5	32.51667	-98.05	19890515	9999	9999	0	0	0
GHCND:USC00415243	LIPAN TX US	283.5	32.51667	-98.05	19890516	9999	9999	152	0	0
GHCND:USC00415243	LIPAN TX US	283.5	32.51667	-98.05	19890517	9999	9999	762	0	0
GHCND:USC00415243	LIPAN TX US	283.5	32.51667	-98.05	19890518	9999	9999	0	0	0
GHCND:USC00415243	LIPAN TX US	283.5	32.51667	-98.05	19890519	9999	9999	0	0	0
GHCND:USC00415243	LIPAN TX US	283.5	32.51667	-98.05	19890520	9999	9999	0	0	0
GHCND:USC00415243	LIPAN TX US	283.5	32.51667	-98.05	19890521	9999	9999	0	0	0
GHCND:USC00415243	LIPAN TX US	283.5	32.51667	-98.05	19890522	9999	9999	0	0	0
GHCND:USC00415243	LIPAN TX US	283.5	32.51667	-98.05	19890523	9999	9999	0	0	0
GHCND:USC00415243	LIPAN TX US	283.5	32.51667	-98.05	19890524	9999	9999	0	0	0
GHCND:USC00415243	LIPAN TX US	283.5	32.51667	-98.05	19890525	9999	9999	0	0	0
GHCND:USC00415243	LIPAN TX US	283.5	32.51667	-98.05	19890526	9999	9999	0	0	0
GHCND:USC00415243	LIPAN TX US	283.5	32.51667	-98.05	19890527	9999	9999	0	0	0
GHCND:USC00415243	LIPAN TX US	283.5	32.51667	-98.05	19890528	9999	9999	0	0	0
GHCND:USC00415243	LIPAN TX US	283.5	32.51667	-98.05	19890529	9999	9999	0	0	0
GHCND:USC00415243	LIPAN TX US	283.5	32.51667	-98.05	19890530	9999	9999	0	0	0
GHCND:USC00415243	LIPAN TX US	283.5	32.51667	-98.05	19890531	9999	9999	0	0	0
GHCND:USC00415243	LIPAN TX US	283.5	32.51667	-98.05	19890601	9999	9999	0	0	0
GHCND:USC00415243	LIPAN TX US	283.5	32.51667	-98.05	19890602	9999	9999	0	0	0
GHCND:USC00415243	LIPAN TX US	283.5	32.51667	-98.05	19890603	9999	9999	183	0	0
GHCND:USC00415243	LIPAN TX US	283.5	32.51667	-98.05	19890604	9999	9999	300	0	0
GHCND:USC00415243	LIPAN TX US	283.5	32.51667	-98.05	19890605	9999	9999	0	0	0
GHCND:USC00415243	LIPAN TX US	283.5	32.51667	-98.05	19890606	9999	9999	0	0	0
GHCND:USC00415243	LIPAN TX US	283.5	32.51667	-98.05	19890607	9999	9999	312	0	0
GHCND:USC00415243	LIPAN TX US	283.5	32.51667	-98.05	19890608	9999	9999	203	0	0
GHCND:USC00415243	LIPAN TX US	283.5	32.51667	-98.05	19890609	9999	9999	0	0	0
GHCND:USC00415243	LIPAN TX US	283.5	32.51667	-98.05	19890610	9999	9999	0	0	0
GHCND:USC00415243	LIPAN TX US	283.5	32.51667	-98.05	19890611	9999	9999	0	0	0
GHCND:USC00415243	LIPAN TX US	283.5	32.51667	-98.05	19890612	9999	9999	0	0	0
GHCND:USC00415243	LIPAN TX US	283.5	32.51667	-98.05	19890613	9999	9999	0	0	0
GHCND:USC00415243	LIPAN TX US	283.5	32.51667	-98.05	19890614	9999	9999	0	0	0
GHCND:USC00415243	LIPAN TX US	283.5	32.51667	-98.05	19890615	9999	9999	0	0	0
GHCND:USC00415243	LIPAN TX US	283.5	32.51667	-98.05	19890616	9999	9999	0	0	0
GHCND:USC00415243	LIPAN TX US	283.5	32.51667	-98.05	19890617	9999	9999	0	0	0
GHCND:USC00415243	LIPAN TX US	283.5	32.51667	-98.05	19890618	9999	9999	0	0	0
GHCND:USC00415243	LIPAN TX US	283.5	32.51667	-98.05	19890619	9999	9999	0	0	0
GHCND:USC00415243	LIPAN TX US	283.5	32.51667	-98.05	19890620	9999	9999	0	0	0
GHCND:USC00415243	LIPAN TX US	283.5	32.51667	-98.05	19890621	9999	9999	0	0	0
GHCND:USC00415243	LIPAN TX US	283.5	32.51667	-98.05	19890622	9999	9999	0	0	0
GHCND:USC00415243	LIPAN TX US	283.5	32.51667	-98.05	19890623	9999	9999	0	0	0

STATION	STATION_NAME	ELEVATION	LATITUDE	LONGITUDE	DATE	DAPR	MDPR	PRCP	SNOW	SNWD
GHCND:USC00415243	LIPAN TX US	283.5	32.51667	-98.05	19890624	9999	9999	0	0	0
GHCND:USC00415243	LIPAN TX US	283.5	32.51667	-98.05	19890625	9999	9999	0	0	0
GHCND:USC00415243	LIPAN TX US	283.5	32.51667	-98.05	19890626	9999	9999	0	0	0
GHCND:USC00415243	LIPAN TX US	283.5	32.51667	-98.05	19890627	9999	9999	0	0	0
GHCND:USC00415243	LIPAN TX US	283.5	32.51667	-98.05	19890628	9999	9999	0	0	0
GHCND:USC00415243	LIPAN TX US	283.5	32.51667	-98.05	19890629	9999	9999	0	0	0
GHCND:USC00415243	LIPAN TX US	283.5	32.51667	-98.05	19890630	9999	9999	0	0	0
GHCND:USC00415243	LIPAN TX US	283.5	32.51667	-98.05	19890801	9999	9999	0	0	0
GHCND:USC00415243	LIPAN TX US	283.5	32.51667	-98.05	19890802	9999	9999	1143	0	0
GHCND:USC00415243	LIPAN TX US	283.5	32.51667	-98.05	19890803	9999	9999	0	0	0
GHCND:USC00415243	LIPAN TX US	283.5	32.51667	-98.05	19890804	9999	9999	0	0	0
GHCND:USC00415243	LIPAN TX US	283.5	32.51667	-98.05	19890805	9999	9999	0	0	0
GHCND:USC00415243	LIPAN TX US	283.5	32.51667	-98.05	19890806	9999	9999	0	0	0
GHCND:USC00415243	LIPAN TX US	283.5	32.51667	-98.05	19890807	9999	9999	480	0	0
GHCND:USC00415243	LIPAN TX US	283.5	32.51667	-98.05	19890808	9999	9999	0	0	0
GHCND:USC00415243	LIPAN TX US	283.5	32.51667	-98.05	19890809	9999	9999	0	0	0
GHCND:USC00415243	LIPAN TX US	283.5	32.51667	-98.05	19890810	9999	9999	28	0	0
GHCND:USC00415243	LIPAN TX US	283.5	32.51667	-98.05	19890811	9999	9999	41	0	0
GHCND:USC00415243	LIPAN TX US	283.5	32.51667	-98.05	19890812	9999	9999	0	0	0
GHCND:USC00415243	LIPAN TX US	283.5	32.51667	-98.05	19890813	9999	9999	58	0	0
GHCND:USC00415243	LIPAN TX US	283.5	32.51667	-98.05	19890814	9999	9999	0	0	0
GHCND:USC00415243	LIPAN TX US	283.5	32.51667	-98.05	19890815	9999	9999	0	0	0
GHCND:USC00415243	LIPAN TX US	283.5	32.51667	-98.05	19890816	9999	9999	0	0	0
GHCND:USC00415243	LIPAN TX US	283.5	32.51667	-98.05	19890817	9999	9999	0	0	0
GHCND:USC00415243	LIPAN TX US	283.5	32.51667	-98.05	19890818	9999	9999	0	0	0
GHCND:USC00415243	LIPAN TX US	283.5	32.51667	-98.05	19890819	9999	9999	0	0	0
GHCND:USC00415243	LIPAN TX US	283.5	32.51667	-98.05	19890820	9999	9999	0	0	0
GHCND:USC00415243	LIPAN TX US	283.5	32.51667	-98.05	19890821	9999	9999	0	0	0
GHCND:USC00415243	LIPAN TX US	283.5	32.51667	-98.05	19890822	9999	9999	0	0	0
GHCND:USC00415243	LIPAN TX US	283.5	32.51667	-98.05	19890823	9999	9999	0	0	0
GHCND:USC00415243	LIPAN TX US	283.5	32.51667	-98.05	19890824	9999	9999	0	0	0
GHCND:USC00415243	LIPAN TX US	283.5	32.51667	-98.05	19890825	9999	9999	0	0	0
GHCND:USC00415243	LIPAN TX US	283.5	32.51667	-98.05	19890826	9999	9999	0	0	0
GHCND:USC00415243	LIPAN TX US	283.5	32.51667	-98.05	19890827	9999	9999	0	0	0
GHCND:USC00415243	LIPAN TX US	283.5	32.51667	-98.05	19890828	9999	9999	0	0	0
GHCND:USC00415243	LIPAN TX US	283.5	32.51667	-98.05	19890829	9999	9999	0	0	0
GHCND:USC00415243	LIPAN TX US	283.5	32.51667	-98.05	19890830	9999	9999	0	0	0
GHCND:USC00415243	LIPAN TX US	283.5	32.51667	-98.05	19890831	9999	9999	0	0	0
GHCND:USC00415243	LIPAN TX US	283.5	32.51667	-98.05	19890901	9999	9999	0	0	0
GHCND:USC00415243	LIPAN TX US	283.5	32.51667	-98.05	19890902	9999	9999	0	0	0
GHCND:USC00415243	LIPAN TX US	283.5	32.51667	-98.05	19890903	9999	9999	0	0	0

STATION	STATION_NAME	ELEVATION	LATITUDE	LONGITUDE	DATE	DAPR	MDPR	PRCP	SNOW	SNWD
GHCND:USC00415243	LIPAN TX US	283.5	32.51667	-98.05	19890904	9999	9999	0	0	0
GHCND:USC00415243	LIPAN TX US	283.5	32.51667	-98.05	19890905	9999	9999	0	0	0
GHCND:USC00415243	LIPAN TX US	283.5	32.51667	-98.05	19890906	9999	9999	0	0	0
GHCND:USC00415243	LIPAN TX US	283.5	32.51667	-98.05	19890907	9999	9999	0	0	0
GHCND:USC00415243	LIPAN TX US	283.5	32.51667	-98.05	19890908	9999	9999	0	0	0
GHCND:USC00415243	LIPAN TX US	283.5	32.51667	-98.05	19890909	9999	9999	0	0	0
GHCND:USC00415243	LIPAN TX US	283.5	32.51667	-98.05	19890910	9999	9999	0	0	0
GHCND:USC00415243	LIPAN TX US	283.5	32.51667	-98.05	19890911	9999	9999	0	0	0
GHCND:USC00415243	LIPAN TX US	283.5	32.51667	-98.05	19890912	9999	9999	500	0	0
GHCND:USC00415243	LIPAN TX US	283.5	32.51667	-98.05	19890913	9999	9999	0	0	0
GHCND:USC00415243	LIPAN TX US	283.5	32.51667	-98.05	19890914	9999	9999	0	0	0
GHCND:USC00415243	LIPAN TX US	283.5	32.51667	-98.05	19890915	9999	9999	0	0	0
GHCND:USC00415243	LIPAN TX US	283.5	32.51667	-98.05	19890916	9999	9999	0	0	0
GHCND:USC00415243	LIPAN TX US	283.5	32.51667	-98.05	19890917	9999	9999	0	0	0
GHCND:USC00415243	LIPAN TX US	283.5	32.51667	-98.05	19890918	9999	9999	0	0	0
GHCND:USC00415243	LIPAN TX US	283.5	32.51667	-98.05	19890919	9999	9999	0	0	0
GHCND:USC00415243	LIPAN TX US	283.5	32.51667	-98.05	19890920	9999	9999	0	0	0
GHCND:USC00415243	LIPAN TX US	283.5	32.51667	-98.05	19890921	9999	9999	0	0	0
GHCND:USC00415243	LIPAN TX US	283.5	32.51667	-98.05	19890922	9999	9999	0	0	0
GHCND:USC00415243	LIPAN TX US	283.5	32.51667	-98.05	19890923	9999	9999	0	0	0
GHCND:USC00415243	LIPAN TX US	283.5	32.51667	-98.05	19890924	9999	9999	0	0	0
GHCND:USC00415243	LIPAN TX US	283.5	32.51667	-98.05	19890925	9999	9999	0	0	0
GHCND:USC00415243	LIPAN TX US	283.5	32.51667	-98.05	19890926	9999	9999	0	0	0
GHCND:USC00415243	LIPAN TX US	283.5	32.51667	-98.05	19890927	9999	9999	0	0	0
GHCND:USC00415243	LIPAN TX US	283.5	32.51667	-98.05	19890928	9999	9999	0	0	0
GHCND:USC00415243	LIPAN TX US	283.5	32.51667	-98.05	19890929	9999	9999	0	0	0
GHCND:USC00415243	LIPAN TX US	283.5	32.51667	-98.05	19890930	9999	9999	0	0	0
GHCND:USC00415243	LIPAN TX US	283.5	32.51667	-98.05	19891001	9999	9999	0	0	0
GHCND:USC00415243	LIPAN TX US	283.5	32.51667	-98.05	19891002	9999	9999	0	0	0
GHCND:USC00415243	LIPAN TX US	283.5	32.51667	-98.05	19891003	9999	9999	0	0	0
GHCND:USC00415243	LIPAN TX US	283.5	32.51667	-98.05	19891004	9999	9999	0	0	0
GHCND:USC00415243	LIPAN TX US	283.5	32.51667	-98.05	19891005	9999	9999	0	0	0
GHCND:USC00415243	LIPAN TX US	283.5	32.51667	-98.05	19891006	9999	9999	0	0	0
GHCND:USC00415243	LIPAN TX US	283.5	32.51667	-98.05	19891007	9999	9999	0	0	0
GHCND:USC00415243	LIPAN TX US	283.5	32.51667	-98.05	19891008	9999	9999	0	0	0
GHCND:USC00415243	LIPAN TX US	283.5	32.51667	-98.05	19891009	9999	9999	0	0	0
GHCND:USC00415243	LIPAN TX US	283.5	32.51667	-98.05	19891010	9999	9999	0	0	0
GHCND:USC00415243	LIPAN TX US	283.5	32.51667	-98.05	19891011	9999	9999	0	0	0
GHCND:USC00415243	LIPAN TX US	283.5	32.51667	-98.05	19891012	9999	9999	0	0	0
GHCND:USC00415243	LIPAN TX US	283.5	32.51667	-98.05	19891013	9999	9999	0	0	0
GHCND:USC00415243	LIPAN TX US	283.5	32.51667	-98.05	19891014	9999	9999	0	0	0

STATION	STATION_NAME	ELEVATION	LATITUDE	LONGITUDE	DATE	DAPR	MDPR	PRCP	SNOW	SNWD
GHCND:USC00415243	LIPAN TX US	283.5	32.51667	-98.05	19891015	9999	9999	0	0	0
GHCND:USC00415243	LIPAN TX US	283.5	32.51667	-98.05	19891016	9999	9999	0	0	0
GHCND:USC00415243	LIPAN TX US	283.5	32.51667	-98.05	19891017	9999	9999	64	0	0
GHCND:USC00415243	LIPAN TX US	283.5	32.51667	-98.05	19891018	9999	9999	0	0	0
GHCND:USC00415243	LIPAN TX US	283.5	32.51667	-98.05	19891019	9999	9999	0	0	0
GHCND:USC00415243	LIPAN TX US	283.5	32.51667	-98.05	19891020	9999	9999	0	0	0
GHCND:USC00415243	LIPAN TX US	283.5	32.51667	-98.05	19891021	9999	9999	0	0	0
GHCND:USC00415243	LIPAN TX US	283.5	32.51667	-98.05	19891022	9999	9999	0	0	0
GHCND:USC00415243	LIPAN TX US	283.5	32.51667	-98.05	19891023	9999	9999	0	0	0
GHCND:USC00415243	LIPAN TX US	283.5	32.51667	-98.05	19891024	9999	9999	0	0	0
GHCND:USC00415243	LIPAN TX US	283.5	32.51667	-98.05	19891025	9999	9999	0	0	0
GHCND:USC00415243	LIPAN TX US	283.5	32.51667	-98.05	19891026	9999	9999	0	0	0
GHCND:USC00415243	LIPAN TX US	283.5	32.51667	-98.05	19891027	9999	9999	0	0	0
GHCND:USC00415243	LIPAN TX US	283.5	32.51667	-98.05	19891028	9999	9999	0	0	0
GHCND:USC00415243	LIPAN TX US	283.5	32.51667	-98.05	19891029	9999	9999	0	0	0
GHCND:USC00415243	LIPAN TX US	283.5	32.51667	-98.05	19891030	9999	9999	145	0	0
GHCND:USC00415243	LIPAN TX US	283.5	32.51667	-98.05	19891031	9999	9999	0	0	0
GHCND:USC00415243	LIPAN TX US	283.5	32.51667	-98.05	19891101	9999	9999	0	0	0
GHCND:USC00415243	LIPAN TX US	283.5	32.51667	-98.05	19891102	9999	9999	0	0	0
GHCND:USC00415243	LIPAN TX US	283.5	32.51667	-98.05	19891103	9999	9999	0	0	0
GHCND:USC00415243	LIPAN TX US	283.5	32.51667	-98.05	19891104	9999	9999	0	0	0
GHCND:USC00415243	LIPAN TX US	283.5	32.51667	-98.05	19891105	9999	9999	0	0	0
GHCND:USC00415243	LIPAN TX US	283.5	32.51667	-98.05	19891106	9999	9999	0	0	0
GHCND:USC00415243	LIPAN TX US	283.5	32.51667	-98.05	19891107	9999	9999	0	0	0
GHCND:USC00415243	LIPAN TX US	283.5	32.51667	-98.05	19891108	9999	9999	0	0	0
GHCND:USC00415243	LIPAN TX US	283.5	32.51667	-98.05	19891109	9999	9999	0	0	0
GHCND:USC00415243	LIPAN TX US	283.5	32.51667	-98.05	19891110	9999	9999	0	0	0
GHCND:USC00415243	LIPAN TX US	283.5	32.51667	-98.05	19891111	9999	9999	0	0	0
GHCND:USC00415243	LIPAN TX US	283.5	32.51667	-98.05	19891112	9999	9999	0	0	0
GHCND:USC00415243	LIPAN TX US	283.5	32.51667	-98.05	19891113	9999	9999	0	0	0
GHCND:USC00415243	LIPAN TX US	283.5	32.51667	-98.05	19891114	9999	9999	0	0	0
GHCND:USC00415243	LIPAN TX US	283.5	32.51667	-98.05	19891115	9999	9999	0	0	0
GHCND:USC00415243	LIPAN TX US	283.5	32.51667	-98.05	19891116	9999	9999	0	0	0
GHCND:USC00415243	LIPAN TX US	283.5	32.51667	-98.05	19891117	9999	9999	0	0	0
GHCND:USC00415243	LIPAN TX US	283.5	32.51667	-98.05	19891118	9999	9999	0	0	0
GHCND:USC00415243	LIPAN TX US	283.5	32.51667	-98.05	19891119	9999	9999	0	0	0
GHCND:USC00415243	LIPAN TX US	283.5	32.51667	-98.05	19891120	9999	9999	0	0	0
GHCND:USC00415243	LIPAN TX US	283.5	32.51667	-98.05	19891121	9999	9999	53	0	0
GHCND:USC00415243	LIPAN TX US	283.5	32.51667	-98.05	19891122	9999	9999	0	0	0
GHCND:USC00415243	LIPAN TX US	283.5	32.51667	-98.05	19891123	9999	9999	0	0	0
GHCND:USC00415243	LIPAN TX US	283.5	32.51667	-98.05	19891124	9999	9999	0	0	0

STATION	STATION_NAME	ELEVATION	LATITUDE	LONGITUDE	DATE	DAPR	MDPR	PRCP	SNOW	SNWD
GHCND:USC00415243	LIPAN TX US	283.5	32.51667	-98.05	19891125	9999	9999	0	0	0
GHCND:USC00415243	LIPAN TX US	283.5	32.51667	-98.05	19891126	9999	9999	0	0	0
GHCND:USC00415243	LIPAN TX US	283.5	32.51667	-98.05	19891127	9999	9999	0	0	0
GHCND:USC00415243	LIPAN TX US	283.5	32.51667	-98.05	19891128	9999	9999	0	0	0
GHCND:USC00415243	LIPAN TX US	283.5	32.51667	-98.05	19891129	9999	9999	0	0	0
GHCND:USC00415243	LIPAN TX US	283.5	32.51667	-98.05	19891130	9999	9999	13	0	0
GHCND:USC00415243	LIPAN TX US	283.5	32.51667	-98.05	19891201	9999	9999	0	0	0
GHCND:USC00415243	LIPAN TX US	283.5	32.51667	-98.05	19891202	9999	9999	0	0	0
GHCND:USC00415243	LIPAN TX US	283.5	32.51667	-98.05	19891203	9999	9999	0	0	0
GHCND:USC00415243	LIPAN TX US	283.5	32.51667	-98.05	19891204	9999	9999	0	0	0
GHCND:USC00415243	LIPAN TX US	283.5	32.51667	-98.05	19891205	9999	9999	0	0	0
GHCND:USC00415243	LIPAN TX US	283.5	32.51667	-98.05	19891206	9999	9999	0	0	0
GHCND:USC00415243	LIPAN TX US	283.5	32.51667	-98.05	19891207	9999	9999	0	0	0
GHCND:USC00415243	LIPAN TX US	283.5	32.51667	-98.05	19891208	9999	9999	0	0	0
GHCND:USC00415243	LIPAN TX US	283.5	32.51667	-98.05	19891209	9999	9999	0	0	0
GHCND:USC00415243	LIPAN TX US	283.5	32.51667	-98.05	19891210	9999	9999	0	0	0
GHCND:USC00415243	LIPAN TX US	283.5	32.51667	-98.05	19891211	9999	9999	0	0	0
GHCND:USC00415243	LIPAN TX US	283.5	32.51667	-98.05	19891212	9999	9999	0	0	0
GHCND:USC00415243	LIPAN TX US	283.5	32.51667	-98.05	19891213	9999	9999	0	0	0
GHCND:USC00415243	LIPAN TX US	283.5	32.51667	-98.05	19891214	9999	9999	0	0	0
GHCND:USC00415243	LIPAN TX US	283.5	32.51667	-98.05	19891215	9999	9999	0	0	0
GHCND:USC00415243	LIPAN TX US	283.5	32.51667	-98.05	19891216	9999	9999	0	0	0
GHCND:USC00415243	LIPAN TX US	283.5	32.51667	-98.05	19891217	9999	9999	0	0	0
GHCND:USC00415243	LIPAN TX US	283.5	32.51667	-98.05	19891218	9999	9999	0	0	0
GHCND:USC00415243	LIPAN TX US	283.5	32.51667	-98.05	19891219	9999	9999	0	0	0
GHCND:USC00415243	LIPAN TX US	283.5	32.51667	-98.05	19891220	9999	9999	0	0	0
GHCND:USC00415243	LIPAN TX US	283.5	32.51667	-98.05	19891221	9999	9999	0	0	0
GHCND:USC00415243	LIPAN TX US	283.5	32.51667	-98.05	19891222	9999	9999	0	0	0
GHCND:USC00415243	LIPAN TX US	283.5	32.51667	-98.05	19891223	9999	9999	0	0	0
GHCND:USC00415243	LIPAN TX US	283.5	32.51667	-98.05	19891224	9999	9999	0	0	0
GHCND:USC00415243	LIPAN TX US	283.5	32.51667	-98.05	19891225	9999	9999	0	0	0
GHCND:USC00415243	LIPAN TX US	283.5	32.51667	-98.05	19891226	9999	9999	0	0	0
GHCND:USC00415243	LIPAN TX US	283.5	32.51667	-98.05	19891227	9999	9999	0	0	0
GHCND:USC00415243	LIPAN TX US	283.5	32.51667	-98.05	19891228	9999	9999	0	0	0
GHCND:USC00415243	LIPAN TX US	283.5	32.51667	-98.05	19891229	9999	9999	0	0	0
GHCND:USC00415243	LIPAN TX US	283.5	32.51667	-98.05	19891230	9999	9999	69	0	0
GHCND:USC00415243	LIPAN TX US	283.5	32.51667	-98.05	19891231	9999	9999	0	0	0
GHCND:USC00415243	LIPAN TX US	283.5	32.51667	-98.05	19900101	9999	9999	0	0	0
GHCND:USC00415243	LIPAN TX US	283.5	32.51667	-98.05	19900102	9999	9999	0	0	0
GHCND:USC00415243	LIPAN TX US	283.5	32.51667	-98.05	19900103	9999	9999	0	0	0
GHCND:USC00415243	LIPAN TX US	283.5	32.51667	-98.05	19900104	9999	9999	0	0	0

STATION	STATION_NAME	ELEVATION	LATITUDE	LONGITUDE	DATE	DAPR	MDPR	PRCP	SNOW	SNWD
GHCND:USC00415243	LIPAN TX US	283.5	32.51667	-98.05	19900105	9999	9999	0	0	0
GHCND:USC00415243	LIPAN TX US	283.5	32.51667	-98.05	19900106	9999	9999	0	0	0
GHCND:USC00415243	LIPAN TX US	283.5	32.51667	-98.05	19900107	9999	9999	0	0	0
GHCND:USC00415243	LIPAN TX US	283.5	32.51667	-98.05	19900108	9999	9999	0	0	0
GHCND:USC00415243	LIPAN TX US	283.5	32.51667	-98.05	19900109	9999	9999	0	0	0
GHCND:USC00415243	LIPAN TX US	283.5	32.51667	-98.05	19900110	9999	9999	0	0	0
GHCND:USC00415243	LIPAN TX US	283.5	32.51667	-98.05	19900111	9999	9999	0	0	0
GHCND:USC00415243	LIPAN TX US	283.5	32.51667	-98.05	19900112	9999	9999	0	0	0
GHCND:USC00415243	LIPAN TX US	283.5	32.51667	-98.05	19900113	9999	9999	0	0	0
GHCND:USC00415243	LIPAN TX US	283.5	32.51667	-98.05	19900114	9999	9999	0	0	0
GHCND:USC00415243	LIPAN TX US	283.5	32.51667	-98.05	19900115	9999	9999	0	0	0
GHCND:USC00415243	LIPAN TX US	283.5	32.51667	-98.05	19900116	9999	9999	0	0	0
GHCND:USC00415243	LIPAN TX US	283.5	32.51667	-98.05	19900117	9999	9999	0	0	0
GHCND:USC00415243	LIPAN TX US	283.5	32.51667	-98.05	19900118	9999	9999	203	0	0
GHCND:USC00415243	LIPAN TX US	283.5	32.51667	-98.05	19900119	9999	9999	249	0	0
GHCND:USC00415243	LIPAN TX US	283.5	32.51667	-98.05	19900120	9999	9999	0	0	0
GHCND:USC00415243	LIPAN TX US	283.5	32.51667	-98.05	19900121	9999	9999	0	0	0
GHCND:USC00415243	LIPAN TX US	283.5	32.51667	-98.05	19900122	9999	9999	0	0	0
GHCND:USC00415243	LIPAN TX US	283.5	32.51667	-98.05	19900123	9999	9999	0	0	0
GHCND:USC00415243	LIPAN TX US	283.5	32.51667	-98.05	19900124	9999	9999	0	0	0
GHCND:USC00415243	LIPAN TX US	283.5	32.51667	-98.05	19900125	9999	9999	0	0	0
GHCND:USC00415243	LIPAN TX US	283.5	32.51667	-98.05	19900126	9999	9999	0	0	0
GHCND:USC00415243	LIPAN TX US	283.5	32.51667	-98.05	19900127	9999	9999	0	0	0
GHCND:USC00415243	LIPAN TX US	283.5	32.51667	-98.05	19900128	9999	9999	0	0	0
GHCND:USC00415243	LIPAN TX US	283.5	32.51667	-98.05	19900129	9999	9999	0	0	0
GHCND:USC00415243	LIPAN TX US	283.5	32.51667	-98.05	19900130	9999	9999	0	0	0
GHCND:USC00415243	LIPAN TX US	283.5	32.51667	-98.05	19900131	9999	9999	0	0	0
GHCND:USC00415243	LIPAN TX US	283.5	32.51667	-98.05	19900201	9999	9999	0	0	0
GHCND:USC00415243	LIPAN TX US	283.5	32.51667	-98.05	19900202	9999	9999	0	0	0
GHCND:USC00415243	LIPAN TX US	283.5	32.51667	-98.05	19900203	9999	9999	0	0	0
GHCND:USC00415243	LIPAN TX US	283.5	32.51667	-98.05	19900204	9999	9999	0	0	0
GHCND:USC00415243	LIPAN TX US	283.5	32.51667	-98.05	19900205	9999	9999	0	0	0
GHCND:USC00415243	LIPAN TX US	283.5	32.51667	-98.05	19900206	9999	9999	0	0	0
GHCND:USC00415243	LIPAN TX US	283.5	32.51667	-98.05	19900207	9999	9999	0	0	0
GHCND:USC00415243	LIPAN TX US	283.5	32.51667	-98.05	19900208	9999	9999	0	0	0
GHCND:USC00415243	LIPAN TX US	283.5	32.51667	-98.05	19900209	9999	9999	0	0	0
GHCND:USC00415243	LIPAN TX US	283.5	32.51667	-98.05	19900210	9999	9999	0	0	0
GHCND:USC00415243	LIPAN TX US	283.5	32.51667	-98.05	19900211	9999	9999	0	0	0
GHCND:USC00415243	LIPAN TX US	283.5	32.51667	-98.05	19900212	9999	9999	0	0	0
GHCND:USC00415243	LIPAN TX US	283.5	32.51667	-98.05	19900213	9999	9999	0	0	0
GHCND:USC00415243	LIPAN TX US	283.5	32.51667	-98.05	19900214	9999	9999	381	0	0

STATION	STATION_NAME	ELEVATION	LATITUDE	LONGITUDE	DATE	DAPR	MDPR	PRCP	SNOW	SNWD
GHCND:USC00415243	LIPAN TX US	283.5	32.51667	-98.05	19900215	9999	9999	0	0	0
GHCND:USC00415243	LIPAN TX US	283.5	32.51667	-98.05	19900216	9999	9999	0	0	0
GHCND:USC00415243	LIPAN TX US	283.5	32.51667	-98.05	19900217	9999	9999	0	0	0
GHCND:USC00415243	LIPAN TX US	283.5	32.51667	-98.05	19900218	9999	9999	0	0	0
GHCND:USC00415243	LIPAN TX US	283.5	32.51667	-98.05	19900219	9999	9999	0	0	0
GHCND:USC00415243	LIPAN TX US	283.5	32.51667	-98.05	19900220	9999	9999	0	0	0
GHCND:USC00415243	LIPAN TX US	283.5	32.51667	-98.05	19900221	9999	9999	0	0	0
GHCND:USC00415243	LIPAN TX US	283.5	32.51667	-98.05	19900222	9999	9999	0	0	0
GHCND:USC00415243	LIPAN TX US	283.5	32.51667	-98.05	19900223	9999	9999	0	0	0
GHCND:USC00415243	LIPAN TX US	283.5	32.51667	-98.05	19900224	9999	9999	0	0	0
GHCND:USC00415243	LIPAN TX US	283.5	32.51667	-98.05	19900225	9999	9999	0	0	0
GHCND:USC00415243	LIPAN TX US	283.5	32.51667	-98.05	19900226	9999	9999	183	0	0
GHCND:USC00415243	LIPAN TX US	283.5	32.51667	-98.05	19900227	9999	9999	208	0	0
GHCND:USC00415243	LIPAN TX US	283.5	32.51667	-98.05	19900228	9999	9999	0	0	0
GHCND:USC00415243	LIPAN TX US	283.5	32.51667	-98.05	19900301	9999	9999	0	0	0
GHCND:USC00415243	LIPAN TX US	283.5	32.51667	-98.05	19900302	9999	9999	0	0	0
GHCND:USC00415243	LIPAN TX US	283.5	32.51667	-98.05	19900303	9999	9999	0	0	0
GHCND:USC00415243	LIPAN TX US	283.5	32.51667	-98.05	19900304	9999	9999	0	0	0
GHCND:USC00415243	LIPAN TX US	283.5	32.51667	-98.05	19900305	9999	9999	0	0	0
GHCND:USC00415243	LIPAN TX US	283.5	32.51667	-98.05	19900306	9999	9999	0	0	0
GHCND:USC00415243	LIPAN TX US	283.5	32.51667	-98.05	19900307	9999	9999	381	0	0
GHCND:USC00415243	LIPAN TX US	283.5	32.51667	-98.05	19900308	9999	9999	0	0	0
GHCND:USC00415243	LIPAN TX US	283.5	32.51667	-98.05	19900309	9999	9999	0	0	0
GHCND:USC00415243	LIPAN TX US	283.5	32.51667	-98.05	19900310	9999	9999	0	0	0
GHCND:USC00415243	LIPAN TX US	283.5	32.51667	-98.05	19900311	9999	9999	325	0	0
GHCND:USC00415243	LIPAN TX US	283.5	32.51667	-98.05	19900312	9999	9999	0	0	0
GHCND:USC00415243	LIPAN TX US	283.5	32.51667	-98.05	19900313	9999	9999	0	0	0
GHCND:USC00415243	LIPAN TX US	283.5	32.51667	-98.05	19900314	9999	9999	0	0	0
GHCND:USC00415243	LIPAN TX US	283.5	32.51667	-98.05	19900315	9999	9999	0	0	0
GHCND:USC00415243	LIPAN TX US	283.5	32.51667	-98.05	19900316	9999	9999	135	0	0
GHCND:USC00415243	LIPAN TX US	283.5	32.51667	-98.05	19900317	9999	9999	0	0	0
GHCND:USC00415243	LIPAN TX US	283.5	32.51667	-98.05	19900318	9999	9999	0	0	0
GHCND:USC00415243	LIPAN TX US	283.5	32.51667	-98.05	19900319	9999	9999	0	0	0
GHCND:USC00415243	LIPAN TX US	283.5	32.51667	-98.05	19900320	9999	9999	0	0	0
GHCND:USC00415243	LIPAN TX US	283.5	32.51667	-98.05	19900321	9999	9999	0	0	0
GHCND:USC00415243	LIPAN TX US	283.5	32.51667	-98.05	19900322	9999	9999	0	0	0
GHCND:USC00415243	LIPAN TX US	283.5	32.51667	-98.05	19900323	9999	9999	0	0	0
GHCND:USC00415243	LIPAN TX US	283.5	32.51667	-98.05	19900324	9999	9999	0	0	0
GHCND:USC00415243	LIPAN TX US	283.5	32.51667	-98.05	19900325	9999	9999	157	0	0
GHCND:USC00415243	LIPAN TX US	283.5	32.51667	-98.05	19900326	9999	9999	0	0	0
GHCND:USC00415243	LIPAN TX US	283.5	32.51667	-98.05	19900327	9999	9999	0	0	0



STATION	STATION_NAME	ELEVATION	LATITUDE	LONGITUDE	DATE	DAPR	MDPR	PRCP	SNOW	SNWD
GHCND:USC00415243	LIPAN TX US	283.5	32.51667	-98.05	19900328	9999	9999	193	0	0
GHCND:USC00415243	LIPAN TX US	283.5	32.51667	-98.05	19900329	9999	9999	0	0	0
GHCND:USC00415243	LIPAN TX US	283.5	32.51667	-98.05	19900330	9999	9999	140	0	0
GHCND:USC00415243	LIPAN TX US	283.5	32.51667	-98.05	19900331	9999	9999	0	0	0
GHCND:USC00415243	LIPAN TX US	283.5	32.51667	-98.05	19900401	9999	9999	0	0	0
GHCND:USC00415243	LIPAN TX US	283.5	32.51667	-98.05	19900402	9999	9999	0	0	0
GHCND:USC00415243	LIPAN TX US	283.5	32.51667	-98.05	19900403	9999	9999	0	0	0
GHCND:USC00415243	LIPAN TX US	283.5	32.51667	-98.05	19900404	9999	9999	0	0	0
GHCND:USC00415243	LIPAN TX US	283.5	32.51667	-98.05	19900405	9999	9999	305	0	0
GHCND:USC00415243	LIPAN TX US	283.5	32.51667	-98.05	19900406	9999	9999	0	0	0
GHCND:USC00415243	LIPAN TX US	283.5	32.51667	-98.05	19900407	9999	9999	0	0	0
GHCND:USC00415243	LIPAN TX US	283.5	32.51667	-98.05	19900408	9999	9999	0	0	0
GHCND:USC00415243	LIPAN TX US	283.5	32.51667	-98.05	19900409	9999	9999	0	0	0
GHCND:USC00415243	LIPAN TX US	283.5	32.51667	-98.05	19900410	9999	9999	0	0	0
GHCND:USC00415243	LIPAN TX US	283.5	32.51667	-98.05	19900411	9999	9999	0	0	0
GHCND:USC00415243	LIPAN TX US	283.5	32.51667	-98.05	19900412	9999	9999	0	0	0
GHCND:USC00415243	LIPAN TX US	283.5	32.51667	-98.05	19900413	9999	9999	0	0	0
GHCND:USC00415243	LIPAN TX US	283.5	32.51667	-98.05	19900414	9999	9999	373	0	0
GHCND:USC00415243	LIPAN TX US	283.5	32.51667	-98.05	19900415	9999	9999	0	0	0
GHCND:USC00415243	LIPAN TX US	283.5	32.51667	-98.05	19900416	9999	9999	0	0	0
GHCND:USC00415243	LIPAN TX US	283.5	32.51667	-98.05	19900417	9999	9999	0	0	0
GHCND:USC00415243	LIPAN TX US	283.5	32.51667	-98.05	19900418	9999	9999	0	0	0
GHCND:USC00415243	LIPAN TX US	283.5	32.51667	-98.05	19900419	9999	9999	330	0	0
GHCND:USC00415243	LIPAN TX US	283.5	32.51667	-98.05	19900420	9999	9999	0	0	0
GHCND:USC00415243	LIPAN TX US	283.5	32.51667	-98.05	19900421	9999	9999	0	0	0
GHCND:USC00415243	LIPAN TX US	283.5	32.51667	-98.05	19900422	9999	9999	0	0	0
GHCND:USC00415243	LIPAN TX US	283.5	32.51667	-98.05	19900423	9999	9999	0	0	0
GHCND:USC00415243	LIPAN TX US	283.5	32.51667	-98.05	19900424	9999	9999	0	0	0
GHCND:USC00415243	LIPAN TX US	283.5	32.51667	-98.05	19900425	9999	9999	51	0	0
GHCND:USC00415243	LIPAN TX US	283.5	32.51667	-98.05	19900426	9999	9999	1143	0	0
GHCND:USC00415243	LIPAN TX US	283.5	32.51667	-98.05	19900427	9999	9999	0	0	0
GHCND:USC00415243	LIPAN TX US	283.5	32.51667	-98.05	19900428	9999	9999	0	0	0
GHCND:USC00415243	LIPAN TX US	283.5	32.51667	-98.05	19900429	9999	9999	0	0	0
GHCND:USC00415243	LIPAN TX US	283.5	32.51667	-98.05	19900430	9999	9999	89	0	0
GHCND:USC00415243	LIPAN TX US	283.5	32.51667	-98.05	19900501	9999	9999	0	0	0
GHCND:USC00415243	LIPAN TX US	283.5	32.51667	-98.05	19900502	9999	9999	1143	0	0
GHCND:USC00415243	LIPAN TX US	283.5	32.51667	-98.05	19900503	9999	9999	330	0	0
GHCND:USC00415243	LIPAN TX US	283.5	32.51667	-98.05	19900504	9999	9999	0	0	0
GHCND:USC00415243	LIPAN TX US	283.5	32.51667	-98.05	19900505	9999	9999	0	0	0
GHCND:USC00415243	LIPAN TX US	283.5	32.51667	-98.05	19900506	9999	9999	0	0	0
GHCND:USC00415243	LIPAN TX US	283.5	32.51667	-98.05	19900507	9999	9999	0	0	0

STATION	STATION_NAME	ELEVATION	LATITUDE	LONGITUDE	DATE	DAPR	MDPR	PRCP	SNOW	SNWD
GHCND:USC00415243	LIPAN TX US	283.5	32.51667	-98.05	19900508	9999	9999	0	0	0
GHCND:USC00415243	LIPAN TX US	283.5	32.51667	-98.05	19900509	9999	9999	0	0	0
GHCND:USC00415243	LIPAN TX US	283.5	32.51667	-98.05	19900510	9999	9999	0	0	0
GHCND:USC00415243	LIPAN TX US	283.5	32.51667	-98.05	19900511	9999	9999	0	0	0
GHCND:USC00415243	LIPAN TX US	283.5	32.51667	-98.05	19900512	9999	9999	0	0	0
GHCND:USC00415243	LIPAN TX US	283.5	32.51667	-98.05	19900513	9999	9999	0	0	0
GHCND:USC00415243	LIPAN TX US	283.5	32.51667	-98.05	19900514	9999	9999	0	0	0
GHCND:USC00415243	LIPAN TX US	283.5	32.51667	-98.05	19900515	9999	9999	0	0	0
GHCND:USC00415243	LIPAN TX US	283.5	32.51667	-98.05	19900516	9999	9999	0	0	0
GHCND:USC00415243	LIPAN TX US	283.5	32.51667	-98.05	19900517	9999	9999	0	0	0
GHCND:USC00415243	LIPAN TX US	283.5	32.51667	-98.05	19900518	9999	9999	0	0	0
GHCND:USC00415243	LIPAN TX US	283.5	32.51667	-98.05	19900519	9999	9999	0	0	0
GHCND:USC00415243	LIPAN TX US	283.5	32.51667	-98.05	19900520	9999	9999	0	0	0
GHCND:USC00415243	LIPAN TX US	283.5	32.51667	-98.05	19900521	9999	9999	0	0	0
GHCND:USC00415243	LIPAN TX US	283.5	32.51667	-98.05	19900522	9999	9999	0	0	0
GHCND:USC00415243	LIPAN TX US	283.5	32.51667	-98.05	19900523	9999	9999	0	0	0
GHCND:USC00415243	LIPAN TX US	283.5	32.51667	-98.05	19900524	9999	9999	0	0	0
GHCND:USC00415243	LIPAN TX US	283.5	32.51667	-98.05	19900525	9999	9999	0	0	0
GHCND:USC00415243	LIPAN TX US	283.5	32.51667	-98.05	19900526	9999	9999	0	0	0
GHCND:USC00415243	LIPAN TX US	283.5	32.51667	-98.05	19900527	9999	9999	381	0	0
GHCND:USC00415243	LIPAN TX US	283.5	32.51667	-98.05	19900528	9999	9999	0	0	0
GHCND:USC00415243	LIPAN TX US	283.5	32.51667	-98.05	19900529	9999	9999	0	0	0
GHCND:USC00415243	LIPAN TX US	283.5	32.51667	-98.05	19900530	9999	9999	0	0	0
GHCND:USC00415243	LIPAN TX US	283.5	32.51667	-98.05	19900531	9999	9999	0	0	0
GHCND:USC00415243	LIPAN TX US	283.5	32.51667	-98.05	19900601	9999	9999	381	0	0
GHCND:USC00415243	LIPAN TX US	283.5	32.51667	-98.05	19900602	9999	9999	406	0	0
GHCND:USC00415243	LIPAN TX US	283.5	32.51667	-98.05	19900603	9999	9999	0	0	0
GHCND:USC00415243	LIPAN TX US	283.5	32.51667	-98.05	19900604	9999	9999	0	0	0
GHCND:USC00415243	LIPAN TX US	283.5	32.51667	-98.05	19900605	9999	9999	0	0	0
GHCND:USC00415243	LIPAN TX US	283.5	32.51667	-98.05	19900606	9999	9999	0	0	0
GHCND:USC00415243	LIPAN TX US	283.5	32.51667	-98.05	19900607	9999	9999	0	0	0
GHCND:USC00415243	LIPAN TX US	283.5	32.51667	-98.05	19900608	9999	9999	0	0	0
GHCND:USC00415243	LIPAN TX US	283.5	32.51667	-98.05	19900609	9999	9999	0	0	0
GHCND:USC00415243	LIPAN TX US	283.5	32.51667	-98.05	19900610	9999	9999	0	0	0
GHCND:USC00415243	LIPAN TX US	283.5	32.51667	-98.05	19900611	9999	9999	0	0	0
GHCND:USC00415243	LIPAN TX US	283.5	32.51667	-98.05	19900612	9999	9999	0	0	0
GHCND:USC00415243	LIPAN TX US	283.5	32.51667	-98.05	19900613	9999	9999	0	0	0
GHCND:USC00415243	LIPAN TX US	283.5	32.51667	-98.05	19900614	9999	9999	0	0	0
GHCND:USC00415243	LIPAN TX US	283.5	32.51667	-98.05	19900615	9999	9999	0	0	0
GHCND:USC00415243	LIPAN TX US	283.5	32.51667	-98.05	19900616	9999	9999	0	0	0
GHCND:USC00415243	LIPAN TX US	283.5	32.51667	-98.05	19900617	9999	9999	0	0	0



STATION	STATION_NAME	ELEVATION	LATITUDE	LONGITUDE	DATE	DAPR	MDPR	PRCP	SNOW	SNWD
GHCND:USC00415243	LIPAN TX US	283.5	32.51667	-98.05	19900729	9999	9999	0	0	0
GHCND:USC00415243	LIPAN TX US	283.5	32.51667	-98.05	19900730	9999	9999	0	0	0
GHCND:USC00415243	LIPAN TX US	283.5	32.51667	-98.05	19900731	9999	9999	0	0	0
GHCND:USC00415243	LIPAN TX US	283.5	32.51667	-98.05	19900801	9999	9999	0	0	0
GHCND:USC00415243	LIPAN TX US	283.5	32.51667	-98.05	19900802	9999	9999	0	0	0
GHCND:USC00415243	LIPAN TX US	283.5	32.51667	-98.05	19900803	9999	9999	0	0	0
GHCND:USC00415243	LIPAN TX US	283.5	32.51667	-98.05	19900804	9999	9999	0	0	0
GHCND:USC00415243	LIPAN TX US	283.5	32.51667	-98.05	19900805	9999	9999	635	0	0
GHCND:USC00415243	LIPAN TX US	283.5	32.51667	-98.05	19900806	9999	9999	0	0	0
GHCND:USC00415243	LIPAN TX US	283.5	32.51667	-98.05	19900807	9999	9999	0	0	0
GHCND:USC00415243	LIPAN TX US	283.5	32.51667	-98.05	19900808	9999	9999	0	0	0
GHCND:USC00415243	LIPAN TX US	283.5	32.51667	-98.05	19900809	9999	9999	0	0	0
GHCND:USC00415243	LIPAN TX US	283.5	32.51667	-98.05	19900810	9999	9999	0	0	0
GHCND:USC00415243	LIPAN TX US	283.5	32.51667	-98.05	19900811	9999	9999	0	0	0
GHCND:USC00415243	LIPAN TX US	283.5	32.51667	-98.05	19900812	9999	9999	0	0	0
GHCND:USC00415243	LIPAN TX US	283.5	32.51667	-98.05	19900813	9999	9999	0	0	0
GHCND:USC00415243	LIPAN TX US	283.5	32.51667	-98.05	19900814	9999	9999	0	0	0
GHCND:USC00415243	LIPAN TX US	283.5	32.51667	-98.05	19900815	9999	9999	0	0	0
GHCND:USC00415243	LIPAN TX US	283.5	32.51667	-98.05	19900816	9999	9999	0	0	0
GHCND:USC00415243	LIPAN TX US	283.5	32.51667	-98.05	19900817	9999	9999	0	0	0
GHCND:USC00415243	LIPAN TX US	283.5	32.51667	-98.05	19900818	9999	9999	0	0	0
GHCND:USC00415243	LIPAN TX US	283.5	32.51667	-98.05	19900819	9999	9999	0	0	0
GHCND:USC00415243	LIPAN TX US	283.5	32.51667	-98.05	19900820	9999	9999	0	0	0
GHCND:USC00415243	LIPAN TX US	283.5	32.51667	-98.05	19900821	9999	9999	0	0	0
GHCND:USC00415243	LIPAN TX US	283.5	32.51667	-98.05	19900822	9999	9999	0	0	0
GHCND:USC00415243	LIPAN TX US	283.5	32.51667	-98.05	19900823	9999	9999	0	0	0
GHCND:USC00415243	LIPAN TX US	283.5	32.51667	-98.05	19900824	9999	9999	0	0	0
GHCND:USC00415243	LIPAN TX US	283.5	32.51667	-98.05	19900825	9999	9999	0	0	0
GHCND:USC00415243	LIPAN TX US	283.5	32.51667	-98.05	19900826	9999	9999	0	0	0
GHCND:USC00415243	LIPAN TX US	283.5	32.51667	-98.05	19900827	9999	9999	0	0	0
GHCND:USC00415243	LIPAN TX US	283.5	32.51667	-98.05	19900828	9999	9999	0	0	0
GHCND:USC00415243	LIPAN TX US	283.5	32.51667	-98.05	19900829	9999	9999	0	0	0
GHCND:USC00415243	LIPAN TX US	283.5	32.51667	-98.05	19900830	9999	9999	0	0	0
GHCND:USC00415243	LIPAN TX US	283.5	32.51667	-98.05	19900831	9999	9999	0	0	0
GHCND:USC00415243	LIPAN TX US	283.5	32.51667	-98.05	19900901	9999	9999	0	0	0
GHCND:USC00415243	LIPAN TX US	283.5	32.51667	-98.05	19900902	9999	9999	0	0	0
GHCND:USC00415243	LIPAN TX US	283.5	32.51667	-98.05	19900903	9999	9999	0	0	0
GHCND:USC00415243	LIPAN TX US	283.5	32.51667	-98.05	19900904	9999	9999	0	0	0
GHCND:USC00415243	LIPAN TX US	283.5	32.51667	-98.05	19900905	9999	9999	0	0	0
GHCND:USC00415243	LIPAN TX US	283.5	32.51667	-98.05	19900906	9999	9999	0	0	0
GHCND:USC00415243	LIPAN TX US	283.5	32.51667	-98.05	19900907	9999	9999	0	0	0

STATION	STATION_NAME	ELEVATION	LATITUDE	LONGITUDE	DATE	DAPR	MDPR	PRCP	SNOW	SNWD
GHCND:USC00415243	LIPAN TX US	283.5	32.51667	-98.05	19900908	9999	9999	191	0	0
GHCND:USC00415243	LIPAN TX US	283.5	32.51667	-98.05	19900909	9999	9999	0	0	0
GHCND:USC00415243	LIPAN TX US	283.5	32.51667	-98.05	19900910	9999	9999	0	0	0
GHCND:USC00415243	LIPAN TX US	283.5	32.51667	-98.05	19900911	9999	9999	0	0	0
GHCND:USC00415243	LIPAN TX US	283.5	32.51667	-98.05	19900912	9999	9999	0	0	0
GHCND:USC00415243	LIPAN TX US	283.5	32.51667	-98.05	19900913	9999	9999	0	0	0
GHCND:USC00415243	LIPAN TX US	283.5	32.51667	-98.05	19900914	9999	9999	0	0	0
GHCND:USC00415243	LIPAN TX US	283.5	32.51667	-98.05	19900915	9999	9999	0	0	0
GHCND:USC00415243	LIPAN TX US	283.5	32.51667	-98.05	19900916	9999	9999	13	0	0
GHCND:USC00415243	LIPAN TX US	283.5	32.51667	-98.05	19900917	9999	9999	0	0	0
GHCND:USC00415243	LIPAN TX US	283.5	32.51667	-98.05	19900918	9999	9999	0	0	0
GHCND:USC00415243	LIPAN TX US	283.5	32.51667	-98.05	19900919	9999	9999	0	0	0
GHCND:USC00415243	LIPAN TX US	283.5	32.51667	-98.05	19900920	9999	9999	0	0	0
GHCND:USC00415243	LIPAN TX US	283.5	32.51667	-98.05	19900921	9999	9999	0	0	0
GHCND:USC00415243	LIPAN TX US	283.5	32.51667	-98.05	19900922	9999	9999	0	0	0
GHCND:USC00415243	LIPAN TX US	283.5	32.51667	-98.05	19900923	9999	9999	0	0	0
GHCND:USC00415243	LIPAN TX US	283.5	32.51667	-98.05	19900924	9999	9999	0	0	0
GHCND:USC00415243	LIPAN TX US	283.5	32.51667	-98.05	19900925	9999	9999	0	0	0
GHCND:USC00415243	LIPAN TX US	283.5	32.51667	-98.05	19900926	9999	9999	0	0	0
GHCND:USC00415243	LIPAN TX US	283.5	32.51667	-98.05	19900927	9999	9999	0	0	0
GHCND:USC00415243	LIPAN TX US	283.5	32.51667	-98.05	19900928	9999	9999	0	0	0
GHCND:USC00415243	LIPAN TX US	283.5	32.51667	-98.05	19900929	9999	9999	0	0	0
GHCND:USC00415243	LIPAN TX US	283.5	32.51667	-98.05	19900930	9999	9999	0	0	0
GHCND:USC00415243	LIPAN TX US	283.5	32.51667	-98.05	19901001	9999	9999	0	0	0
GHCND:USC00415243	LIPAN TX US	283.5	32.51667	-98.05	19901002	9999	9999	0	0	0
GHCND:USC00415243	LIPAN TX US	283.5	32.51667	-98.05	19901003	9999	9999	229	0	0
GHCND:USC00415243	LIPAN TX US	283.5	32.51667	-98.05	19901004	9999	9999	0	0	0
GHCND:USC00415243	LIPAN TX US	283.5	32.51667	-98.05	19901005	9999	9999	0	0	0
GHCND:USC00415243	LIPAN TX US	283.5	32.51667	-98.05	19901006	9999	9999	0	0	0
GHCND:USC00415243	LIPAN TX US	283.5	32.51667	-98.05	19901007	9999	9999	0	0	0
GHCND:USC00415243	LIPAN TX US	283.5	32.51667	-98.05	19901008	9999	9999	0	0	0
GHCND:USC00415243	LIPAN TX US	283.5	32.51667	-98.05	19901009	9999	9999	762	0	0
GHCND:USC00415243	LIPAN TX US	283.5	32.51667	-98.05	19901010	9999	9999	0	0	0
GHCND:USC00415243	LIPAN TX US	283.5	32.51667	-98.05	19901011	9999	9999	0	0	0
GHCND:USC00415243	LIPAN TX US	283.5	32.51667	-98.05	19901012	9999	9999	0	0	0
GHCND:USC00415243	LIPAN TX US	283.5	32.51667	-98.05	19901013	9999	9999	0	0	0
GHCND:USC00415243	LIPAN TX US	283.5	32.51667	-98.05	19901014	9999	9999	0	0	0
GHCND:USC00415243	LIPAN TX US	283.5	32.51667	-98.05	19901015	9999	9999	0	0	0
GHCND:USC00415243	LIPAN TX US	283.5	32.51667	-98.05	19901016	9999	9999	0	0	0
GHCND:USC00415243	LIPAN TX US	283.5	32.51667	-98.05	19901017	9999	9999	0	0	0
GHCND:USC00415243	LIPAN TX US	283.5	32.51667	-98.05	19901018	9999	9999	0	0	0



STATION	STATION_NAME	ELEVATION	LATITUDE	LONGITUDE	DATE	DAPR	MDPR	PRCP	SNOW	SNWD
GHCND:USC00415243	LIPAN TX US	283.5	32.51667	-98.05	19901229	9999	9999	0	0	0
GHCND:USC00415243	LIPAN TX US	283.5	32.51667	-98.05	19901230	9999	9999	0	0	0
GHCND:USC00415243	LIPAN TX US	283.5	32.51667	-98.05	19901231	9999	9999	0	0	0
GHCND:USC00415243	LIPAN TX US	283.5	32.51667	-98.05	19910101	9999	9999	0	0	0
GHCND:USC00415243	LIPAN TX US	283.5	32.51667	-98.05	19910102	9999	9999	0	0	0
GHCND:USC00415243	LIPAN TX US	283.5	32.51667	-98.05	19910103	9999	9999	0	0	0
GHCND:USC00415243	LIPAN TX US	283.5	32.51667	-98.05	19910104	9999	9999	0	0	0
GHCND:USC00415243	LIPAN TX US	283.5	32.51667	-98.05	19910105	9999	9999	0	0	0
GHCND:USC00415243	LIPAN TX US	283.5	32.51667	-98.05	19910106	9999	9999	0	0	0
GHCND:USC00415243	LIPAN TX US	283.5	32.51667	-98.05	19910107	9999	9999	0	0	0
GHCND:USC00415243	LIPAN TX US	283.5	32.51667	-98.05	19910108	9999	9999	0	0	0
GHCND:USC00415243	LIPAN TX US	283.5	32.51667	-98.05	19910109	9999	9999	254	0	0
GHCND:USC00415243	LIPAN TX US	283.5	32.51667	-98.05	19910110	9999	9999	0	0	0
GHCND:USC00415243	LIPAN TX US	283.5	32.51667	-98.05	19910111	9999	9999	0	0	0
GHCND:USC00415243	LIPAN TX US	283.5	32.51667	-98.05	19910112	9999	9999	0	0	0
GHCND:USC00415243	LIPAN TX US	283.5	32.51667	-98.05	19910113	9999	9999	0	0	0
GHCND:USC00415243	LIPAN TX US	283.5	32.51667	-98.05	19910114	9999	9999	0	0	0
GHCND:USC00415243	LIPAN TX US	283.5	32.51667	-98.05	19910115	9999	9999	0	0	0
GHCND:USC00415243	LIPAN TX US	283.5	32.51667	-98.05	19910116	9999	9999	0	0	0
GHCND:USC00415243	LIPAN TX US	283.5	32.51667	-98.05	19910117	9999	9999	0	0	0
GHCND:USC00415243	LIPAN TX US	283.5	32.51667	-98.05	19910118	9999	9999	686	0	0
GHCND:USC00415243	LIPAN TX US	283.5	32.51667	-98.05	19910119	9999	9999	0	0	0
GHCND:USC00415243	LIPAN TX US	283.5	32.51667	-98.05	19910120	9999	9999	0	0	0
GHCND:USC00415243	LIPAN TX US	283.5	32.51667	-98.05	19910121	9999	9999	0	0	0
GHCND:USC00415243	LIPAN TX US	283.5	32.51667	-98.05	19910122	9999	9999	0	0	0
GHCND:USC00415243	LIPAN TX US	283.5	32.51667	-98.05	19910123	9999	9999	0	0	0
GHCND:USC00415243	LIPAN TX US	283.5	32.51667	-98.05	19910124	9999	9999	0	0	0
GHCND:USC00415243	LIPAN TX US	283.5	32.51667	-98.05	19910125	9999	9999	0	0	0
GHCND:USC00415243	LIPAN TX US	283.5	32.51667	-98.05	19910126	9999	9999	0	0	0
GHCND:USC00415243	LIPAN TX US	283.5	32.51667	-98.05	19910127	9999	9999	0	0	0
GHCND:USC00415243	LIPAN TX US	283.5	32.51667	-98.05	19910128	9999	9999	0	0	0
GHCND:USC00415243	LIPAN TX US	283.5	32.51667	-98.05	19910129	9999	9999	0	0	0
GHCND:USC00415243	LIPAN TX US	283.5	32.51667	-98.05	19910130	9999	9999	0	0	0
GHCND:USC00415243	LIPAN TX US	283.5	32.51667	-98.05	19910131	9999	9999	0	0	0
GHCND:USC00415243	LIPAN TX US	283.5	32.51667	-98.05	19910201	9999	9999	0	0	0
GHCND:USC00415243	LIPAN TX US	283.5	32.51667	-98.05	19910202	9999	9999	0	0	0
GHCND:USC00415243	LIPAN TX US	283.5	32.51667	-98.05	19910203	9999	9999	0	0	0
GHCND:USC00415243	LIPAN TX US	283.5	32.51667	-98.05	19910204	9999	9999	0	0	0
GHCND:USC00415243	LIPAN TX US	283.5	32.51667	-98.05	19910205	9999	9999	127	0	0
GHCND:USC00415243	LIPAN TX US	283.5	32.51667	-98.05	19910206	9999	9999	0	0	0
GHCND:USC00415243	LIPAN TX US	283.5	32.51667	-98.05	19910207	9999	9999	0	0	0

STATION	STATION_NAME	ELEVATION	LATITUDE	LONGITUDE	DATE	DAPR	MDPR	PRCP	SNOW	SNWD
GHCND:USC00415243	LIPAN TX US	283.5	32.51667	-98.05	19910208	9999	9999	0	0	0
GHCND:USC00415243	LIPAN TX US	283.5	32.51667	-98.05	19910209	9999	9999	0	0	0
GHCND:USC00415243	LIPAN TX US	283.5	32.51667	-98.05	19910210	9999	9999	0	0	0
GHCND:USC00415243	LIPAN TX US	283.5	32.51667	-98.05	19910211	9999	9999	0	0	0
GHCND:USC00415243	LIPAN TX US	283.5	32.51667	-98.05	19910212	9999	9999	0	0	0
GHCND:USC00415243	LIPAN TX US	283.5	32.51667	-98.05	19910213	9999	9999	0	0	0
GHCND:USC00415243	LIPAN TX US	283.5	32.51667	-98.05	19910214	9999	9999	0	0	0
GHCND:USC00415243	LIPAN TX US	283.5	32.51667	-98.05	19910215	9999	9999	0	0	0
GHCND:USC00415243	LIPAN TX US	283.5	32.51667	-98.05	19910216	9999	9999	0	0	0
GHCND:USC00415243	LIPAN TX US	283.5	32.51667	-98.05	19910217	9999	9999	178	0	0
GHCND:USC00415243	LIPAN TX US	283.5	32.51667	-98.05	19910218	9999	9999	0	0	0
GHCND:USC00415243	LIPAN TX US	283.5	32.51667	-98.05	19910219	9999	9999	0	0	0
GHCND:USC00415243	LIPAN TX US	283.5	32.51667	-98.05	19910220	9999	9999	0	0	0
GHCND:USC00415243	LIPAN TX US	283.5	32.51667	-98.05	19910221	9999	9999	0	0	0
GHCND:USC00415243	LIPAN TX US	283.5	32.51667	-98.05	19910222	9999	9999	0	0	0
GHCND:USC00415243	LIPAN TX US	283.5	32.51667	-98.05	19910223	9999	9999	0	0	0
GHCND:USC00415243	LIPAN TX US	283.5	32.51667	-98.05	19910224	9999	9999	0	0	0
GHCND:USC00415243	LIPAN TX US	283.5	32.51667	-98.05	19910225	9999	9999	0	0	0
GHCND:USC00415243	LIPAN TX US	283.5	32.51667	-98.05	19910226	9999	9999	0	0	0
GHCND:USC00415243	LIPAN TX US	283.5	32.51667	-98.05	19910227	9999	9999	0	0	0
GHCND:USC00415243	LIPAN TX US	283.5	32.51667	-98.05	19910228	9999	9999	0	0	0
GHCND:USC00415243	LIPAN TX US	283.5	32.51667	-98.05	19910501	9999	9999	0	0	0
GHCND:USC00415243	LIPAN TX US	283.5	32.51667	-98.05	19910502	9999	9999	0	0	0
GHCND:USC00415243	LIPAN TX US	283.5	32.51667	-98.05	19910503	9999	9999	0	0	0
GHCND:USC00415243	LIPAN TX US	283.5	32.51667	-98.05	19910504	9999	9999	0	0	0
GHCND:USC00415243	LIPAN TX US	283.5	32.51667	-98.05	19910505	9999	9999	0	0	0
GHCND:USC00415243	LIPAN TX US	283.5	32.51667	-98.05	19910506	9999	9999	0	0	0
GHCND:USC00415243	LIPAN TX US	283.5	32.51667	-98.05	19910507	9999	9999	0	0	0
GHCND:USC00415243	LIPAN TX US	283.5	32.51667	-98.05	19910508	9999	9999	0	0	0
GHCND:USC00415243	LIPAN TX US	283.5	32.51667	-98.05	19910509	9999	9999	0	0	0
GHCND:USC00415243	LIPAN TX US	283.5	32.51667	-98.05	19910510	9999	9999	0	0	0
GHCND:USC00415243	LIPAN TX US	283.5	32.51667	-98.05	19910511	9999	9999	404	0	0
GHCND:USC00415243	LIPAN TX US	283.5	32.51667	-98.05	19910512	9999	9999	0	0	0
GHCND:USC00415243	LIPAN TX US	283.5	32.51667	-98.05	19910513	9999	9999	0	0	0
GHCND:USC00415243	LIPAN TX US	283.5	32.51667	-98.05	19910514	9999	9999	0	0	0
GHCND:USC00415243	LIPAN TX US	283.5	32.51667	-98.05	19910515	9999	9999	0	0	0
GHCND:USC00415243	LIPAN TX US	283.5	32.51667	-98.05	19910516	9999	9999	0	0	0
GHCND:USC00415243	LIPAN TX US	283.5	32.51667	-98.05	19910517	9999	9999	0	0	0
GHCND:USC00415243	LIPAN TX US	283.5	32.51667	-98.05	19910518	9999	9999	0	0	0
GHCND:USC00415243	LIPAN TX US	283.5	32.51667	-98.05	19910519	9999	9999	0	0	0
GHCND:USC00415243	LIPAN TX US	283.5	32.51667	-98.05	19910520	9999	9999	0	0	0



STATION	STATION_NAME	ELEVATION	LATITUDE	LONGITUDE	DATE	DAPR	MDPR	PRCP	SNOW	SNWD
GHCND:USC00415243	LIPAN TX US	283.5	32.51667	-98.05	19910521	9999	9999	0	0	0
GHCND:USC00415243	LIPAN TX US	283.5	32.51667	-98.05	19910522	9999	9999	0	0	0
GHCND:USC00415243	LIPAN TX US	283.5	32.51667	-98.05	19910523	9999	9999	0	0	0
GHCND:USC00415243	LIPAN TX US	283.5	32.51667	-98.05	19910524	9999	9999	0	0	0
GHCND:USC00415243	LIPAN TX US	283.5	32.51667	-98.05	19910525	9999	9999	0	0	0
GHCND:USC00415243	LIPAN TX US	283.5	32.51667	-98.05	19910526	9999	9999	0	0	0
GHCND:USC00415243	LIPAN TX US	283.5	32.51667	-98.05	19910527	9999	9999	0	0	0
GHCND:USC00415243	LIPAN TX US	283.5	32.51667	-98.05	19910528	9999	9999	0	0	0
GHCND:USC00415243	LIPAN TX US	283.5	32.51667	-98.05	19910529	9999	9999	13	0	0
GHCND:USC00415243	LIPAN TX US	283.5	32.51667	-98.05	19910530	9999	9999	0	0	0
GHCND:USC00415243	LIPAN TX US	283.5	32.51667	-98.05	19910531	9999	9999	0	0	0
GHCND:USC00415243	LIPAN TX US	283.5	32.51667	-98.05	19910601	9999	9999	432	0	0
GHCND:USC00415243	LIPAN TX US	283.5	32.51667	-98.05	19910602	9999	9999	0	0	0
GHCND:USC00415243	LIPAN TX US	283.5	32.51667	-98.05	19910603	9999	9999	0	0	0
GHCND:USC00415243	LIPAN TX US	283.5	32.51667	-98.05	19910604	9999	9999	0	0	0
GHCND:USC00415243	LIPAN TX US	283.5	32.51667	-98.05	19910605	9999	9999	432	0	0
GHCND:USC00415243	LIPAN TX US	283.5	32.51667	-98.05	19910606	9999	9999	178	0	0
GHCND:USC00415243	LIPAN TX US	283.5	32.51667	-98.05	19910607	9999	9999	330	0	0
GHCND:USC00415243	LIPAN TX US	283.5	32.51667	-98.05	19910608	9999	9999	0	0	0
GHCND:USC00415243	LIPAN TX US	283.5	32.51667	-98.05	19910609	9999	9999	140	0	0
GHCND:USC00415243	LIPAN TX US	283.5	32.51667	-98.05	19910610	9999	9999	0	0	0
GHCND:USC00415243	LIPAN TX US	283.5	32.51667	-98.05	19910611	9999	9999	0	0	0
GHCND:USC00415243	LIPAN TX US	283.5	32.51667	-98.05	19910612	9999	9999	0	0	0
GHCND:USC00415243	LIPAN TX US	283.5	32.51667	-98.05	19910613	9999	9999	0	0	0
GHCND:USC00415243	LIPAN TX US	283.5	32.51667	-98.05	19910614	9999	9999	0	0	0
GHCND:USC00415243	LIPAN TX US	283.5	32.51667	-98.05	19910615	9999	9999	0	0	0
GHCND:USC00415243	LIPAN TX US	283.5	32.51667	-98.05	19910616	9999	9999	140	0	0
GHCND:USC00415243	LIPAN TX US	283.5	32.51667	-98.05	19910617	9999	9999	0	0	0
GHCND:USC00415243	LIPAN TX US	283.5	32.51667	-98.05	19910618	9999	9999	0	0	0
GHCND:USC00415243	LIPAN TX US	283.5	32.51667	-98.05	19910619	9999	9999	0	0	0
GHCND:USC00415243	LIPAN TX US	283.5	32.51667	-98.05	19910620	9999	9999	0	0	0
GHCND:USC00415243	LIPAN TX US	283.5	32.51667	-98.05	19910621	9999	9999	0	0	0
GHCND:USC00415243	LIPAN TX US	283.5	32.51667	-98.05	19910622	9999	9999	254	0	0
GHCND:USC00415243	LIPAN TX US	283.5	32.51667	-98.05	19910623	9999	9999	0	0	0
GHCND:USC00415243	LIPAN TX US	283.5	32.51667	-98.05	19910624	9999	9999	0	0	0
GHCND:USC00415243	LIPAN TX US	283.5	32.51667	-98.05	19910625	9999	9999	0	0	0
GHCND:USC00415243	LIPAN TX US	283.5	32.51667	-98.05	19910626	9999	9999	0	0	0
GHCND:USC00415243	LIPAN TX US	283.5	32.51667	-98.05	19910627	9999	9999	0	0	0
GHCND:USC00415243	LIPAN TX US	283.5	32.51667	-98.05	19910628	9999	9999	0	0	0
GHCND:USC00415243	LIPAN TX US	283.5	32.51667	-98.05	19910629	9999	9999	0	0	0
GHCND:USC00415243	LIPAN TX US	283.5	32.51667	-98.05	19910630	9999	9999	0	0	0



STATION	STATION_NAME	ELEVATION	LATITUDE	LONGITUDE	DATE	DAPR	MDPR	PRCP	SNOW	SNWD
GHCND:USC00415243	LIPAN TX US	283.5	32.51667	-98.05	19910811	9999	9999	15	0	0
GHCND:USC00415243	LIPAN TX US	283.5	32.51667	-98.05	19910812	9999	9999	508	0	0
GHCND:USC00415243	LIPAN TX US	283.5	32.51667	-98.05	19910813	9999	9999	15	0	0
GHCND:USC00415243	LIPAN TX US	283.5	32.51667	-98.05	19910814	9999	9999	0	0	0
GHCND:USC00415243	LIPAN TX US	283.5	32.51667	-98.05	19910815	9999	9999	0	0	0
GHCND:USC00415243	LIPAN TX US	283.5	32.51667	-98.05	19910816	9999	9999	0	0	0
GHCND:USC00415243	LIPAN TX US	283.5	32.51667	-98.05	19910817	9999	9999	0	0	0
GHCND:USC00415243	LIPAN TX US	283.5	32.51667	-98.05	19910818	9999	9999	0	0	0
GHCND:USC00415243	LIPAN TX US	283.5	32.51667	-98.05	19910819	9999	9999	0	0	0
GHCND:USC00415243	LIPAN TX US	283.5	32.51667	-98.05	19910820	9999	9999	0	0	0
GHCND:USC00415243	LIPAN TX US	283.5	32.51667	-98.05	19910821	9999	9999	0	0	0
GHCND:USC00415243	LIPAN TX US	283.5	32.51667	-98.05	19910822	9999	9999	0	0	0
GHCND:USC00415243	LIPAN TX US	283.5	32.51667	-98.05	19910823	9999	9999	0	0	0
GHCND:USC00415243	LIPAN TX US	283.5	32.51667	-98.05	19910824	9999	9999	0	0	0
GHCND:USC00415243	LIPAN TX US	283.5	32.51667	-98.05	19910825	9999	9999	0	0	0
GHCND:USC00415243	LIPAN TX US	283.5	32.51667	-98.05	19910826	9999	9999	0	0	0
GHCND:USC00415243	LIPAN TX US	283.5	32.51667	-98.05	19910827	9999	9999	0	0	0
GHCND:USC00415243	LIPAN TX US	283.5	32.51667	-98.05	19910828	9999	9999	0	0	0
GHCND:USC00415243	LIPAN TX US	283.5	32.51667	-98.05	19910829	9999	9999	0	0	0
GHCND:USC00415243	LIPAN TX US	283.5	32.51667	-98.05	19910830	9999	9999	0	0	0
GHCND:USC00415243	LIPAN TX US	283.5	32.51667	-98.05	19910831	9999	9999	0	0	0
GHCND:USC00415243	LIPAN TX US	283.5	32.51667	-98.05	19910901	9999	9999	53	0	0
GHCND:USC00415243	LIPAN TX US	283.5	32.51667	-98.05	19910902	9999	9999	254	0	0
GHCND:USC00415243	LIPAN TX US	283.5	32.51667	-98.05	19910903	9999	9999	0	0	0
GHCND:USC00415243	LIPAN TX US	283.5	32.51667	-98.05	19910904	9999	9999	0	0	0
GHCND:USC00415243	LIPAN TX US	283.5	32.51667	-98.05	19910905	9999	9999	0	0	0
GHCND:USC00415243	LIPAN TX US	283.5	32.51667	-98.05	19910906	9999	9999	0	0	0
GHCND:USC00415243	LIPAN TX US	283.5	32.51667	-98.05	19910907	9999	9999	0	0	0
GHCND:USC00415243	LIPAN TX US	283.5	32.51667	-98.05	19910908	9999	9999	0	0	0
GHCND:USC00415243	LIPAN TX US	283.5	32.51667	-98.05	19910909	9999	9999	0	0	0
GHCND:USC00415243	LIPAN TX US	283.5	32.51667	-98.05	19910910	9999	9999	0	0	0
GHCND:USC00415243	LIPAN TX US	283.5	32.51667	-98.05	19910911	9999	9999	0	0	0
GHCND:USC00415243	LIPAN TX US	283.5	32.51667	-98.05	19910912	9999	9999	0	0	0
GHCND:USC00415243	LIPAN TX US	283.5	32.51667	-98.05	19910913	9999	9999	0	0	0
GHCND:USC00415243	LIPAN TX US	283.5	32.51667	-98.05	19910914	9999	9999	0	0	0
GHCND:USC00415243	LIPAN TX US	283.5	32.51667	-98.05	19910915	9999	9999	0	0	0
GHCND:USC00415243	LIPAN TX US	283.5	32.51667	-98.05	19910916	9999	9999	0	0	0
GHCND:USC00415243	LIPAN TX US	283.5	32.51667	-98.05	19910917	9999	9999	0	0	0
GHCND:USC00415243	LIPAN TX US	283.5	32.51667	-98.05	19910918	9999	9999	10	0	0
GHCND:USC00415243	LIPAN TX US	283.5	32.51667	-98.05	19910919	9999	9999	508	0	0
GHCND:USC00415243	LIPAN TX US	283.5	32.51667	-98.05	19910920	9999	9999	244	0	0

STATION	STATION_NAME	ELEVATION	LATITUDE	LONGITUDE	DATE	DAPR	MDPR	PRCP	SNOW	SNWD
GHCND:USC00415243	LIPAN TX US	283.5	32.51667	-98.05	19910921	9999	9999	0	0	0
GHCND:USC00415243	LIPAN TX US	283.5	32.51667	-98.05	19910922	9999	9999	0	0	0
GHCND:USC00415243	LIPAN TX US	283.5	32.51667	-98.05	19910923	9999	9999	0	0	0
GHCND:USC00415243	LIPAN TX US	283.5	32.51667	-98.05	19910924	9999	9999	0	0	0
GHCND:USC00415243	LIPAN TX US	283.5	32.51667	-98.05	19910925	9999	9999	0	0	0
GHCND:USC00415243	LIPAN TX US	283.5	32.51667	-98.05	19910926	9999	9999	0	0	0
GHCND:USC00415243	LIPAN TX US	283.5	32.51667	-98.05	19910927	9999	9999	0	0	0
GHCND:USC00415243	LIPAN TX US	283.5	32.51667	-98.05	19910928	9999	9999	0	0	0
GHCND:USC00415243	LIPAN TX US	283.5	32.51667	-98.05	19910929	9999	9999	0	0	0
GHCND:USC00415243	LIPAN TX US	283.5	32.51667	-98.05	19910930	9999	9999	0	0	0
GHCND:USC00415243	LIPAN TX US	283.5	32.51667	-98.05	19911001	9999	9999	0	0	0
GHCND:USC00415243	LIPAN TX US	283.5	32.51667	-98.05	19911002	9999	9999	0	0	0
GHCND:USC00415243	LIPAN TX US	283.5	32.51667	-98.05	19911003	9999	9999	0	0	0
GHCND:USC00415243	LIPAN TX US	283.5	32.51667	-98.05	19911004	9999	9999	0	0	0
GHCND:USC00415243	LIPAN TX US	283.5	32.51667	-98.05	19911005	9999	9999	0	0	0
GHCND:USC00415243	LIPAN TX US	283.5	32.51667	-98.05	19911006	9999	9999	0	0	0
GHCND:USC00415243	LIPAN TX US	283.5	32.51667	-98.05	19911007	9999	9999	0	0	0
GHCND:USC00415243	LIPAN TX US	283.5	32.51667	-98.05	19911008	9999	9999	0	0	0
GHCND:USC00415243	LIPAN TX US	283.5	32.51667	-98.05	19911009	9999	9999	0	0	0
GHCND:USC00415243	LIPAN TX US	283.5	32.51667	-98.05	19911010	9999	9999	0	0	0
GHCND:USC00415243	LIPAN TX US	283.5	32.51667	-98.05	19911011	9999	9999	0	0	0
GHCND:USC00415243	LIPAN TX US	283.5	32.51667	-98.05	19911012	9999	9999	0	0	0
GHCND:USC00415243	LIPAN TX US	283.5	32.51667	-98.05	19911013	9999	9999	0	0	0
GHCND:USC00415243	LIPAN TX US	283.5	32.51667	-98.05	19911014	9999	9999	0	0	0
GHCND:USC00415243	LIPAN TX US	283.5	32.51667	-98.05	19911015	9999	9999	0	0	0
GHCND:USC00415243	LIPAN TX US	283.5	32.51667	-98.05	19911016	9999	9999	0	0	0
GHCND:USC00415243	LIPAN TX US	283.5	32.51667	-98.05	19911017	9999	9999	0	0	0
GHCND:USC00415243	LIPAN TX US	283.5	32.51667	-98.05	19911018	9999	9999	0	0	0
GHCND:USC00415243	LIPAN TX US	283.5	32.51667	-98.05	19911019	9999	9999	0	0	0
GHCND:USC00415243	LIPAN TX US	283.5	32.51667	-98.05	19911020	9999	9999	0	0	0
GHCND:USC00415243	LIPAN TX US	283.5	32.51667	-98.05	19911021	9999	9999	0	0	0
GHCND:USC00415243	LIPAN TX US	283.5	32.51667	-98.05	19911022	9999	9999	0	0	0
GHCND:USC00415243	LIPAN TX US	283.5	32.51667	-98.05	19911023	9999	9999	0	0	0
GHCND:USC00415243	LIPAN TX US	283.5	32.51667	-98.05	19911024	9999	9999	0	0	0
GHCND:USC00415243	LIPAN TX US	283.5	32.51667	-98.05	19911025	9999	9999	0	0	0
GHCND:USC00415243	LIPAN TX US	283.5	32.51667	-98.05	19911026	9999	9999	145	0	0
GHCND:USC00415243	LIPAN TX US	283.5	32.51667	-98.05	19911027	9999	9999	1854	0	0
GHCND:USC00415243	LIPAN TX US	283.5	32.51667	-98.05	19911028	9999	9999	348	0	0
GHCND:USC00415243	LIPAN TX US	283.5	32.51667	-98.05	19911029	9999	9999	152	0	0
GHCND:USC00415243	LIPAN TX US	283.5	32.51667	-98.05	19911030	9999	9999	185	0	0
GHCND:USC00415243	LIPAN TX US	283.5	32.51667	-98.05	19911031	9999	9999	175	0	0



STATION	STATION_NAME	ELEVATION	LATITUDE	LONGITUDE	DATE	DAPR	MDPR	PRCP	SNOW	SNWD
GHCND:USC00415243	LIPAN TX US	283.5	32.51667	-98.05	19911212	9999	9999	0	0	0
GHCND:USC00415243	LIPAN TX US	283.5	32.51667	-98.05	19911213	9999	9999	0	0	0
GHCND:USC00415243	LIPAN TX US	283.5	32.51667	-98.05	19911214	9999	9999	0	0	0
GHCND:USC00415243	LIPAN TX US	283.5	32.51667	-98.05	19911215	9999	9999	0	0	0
GHCND:USC00415243	LIPAN TX US	283.5	32.51667	-98.05	19911216	9999	9999	0	0	0
GHCND:USC00415243	LIPAN TX US	283.5	32.51667	-98.05	19911217	9999	9999	0	0	0
GHCND:USC00415243	LIPAN TX US	283.5	32.51667	-98.05	19911218	9999	9999	0	0	0
GHCND:USC00415243	LIPAN TX US	283.5	32.51667	-98.05	19911219	9999	9999	719	0	0
GHCND:USC00415243	LIPAN TX US	283.5	32.51667	-98.05	19911220	9999	9999	508	0	0
GHCND:USC00415243	LIPAN TX US	283.5	32.51667	-98.05	19911221	9999	9999	203	0	0
GHCND:USC00415243	LIPAN TX US	283.5	32.51667	-98.05	19911222	9999	9999	0	0	0
GHCND:USC00415243	LIPAN TX US	283.5	32.51667	-98.05	19911223	9999	9999	0	0	0
GHCND:USC00415243	LIPAN TX US	283.5	32.51667	-98.05	19911224	9999	9999	0	0	0
GHCND:USC00415243	LIPAN TX US	283.5	32.51667	-98.05	19911225	9999	9999	0	0	0
GHCND:USC00415243	LIPAN TX US	283.5	32.51667	-98.05	19911226	9999	9999	0	0	0
GHCND:USC00415243	LIPAN TX US	283.5	32.51667	-98.05	19911227	9999	9999	0	0	0
GHCND:USC00415243	LIPAN TX US	283.5	32.51667	-98.05	19911228	9999	9999	0	0	0
GHCND:USC00415243	LIPAN TX US	283.5	32.51667	-98.05	19911229	9999	9999	0	0	0
GHCND:USC00415243	LIPAN TX US	283.5	32.51667	-98.05	19911230	9999	9999	203	0	0
GHCND:USC00415243	LIPAN TX US	283.5	32.51667	-98.05	19911231	9999	9999	0	0	0
GHCND:USC00415243	LIPAN TX US	283.5	32.51667	-98.05	19920201	9999	9999	254	0	0
GHCND:USC00415243	LIPAN TX US	283.5	32.51667	-98.05	19920202	9999	9999	584	0	0
GHCND:USC00415243	LIPAN TX US	283.5	32.51667	-98.05	19920203	9999	9999	114	0	0
GHCND:USC00415243	LIPAN TX US	283.5	32.51667	-98.05	19920204	9999	9999	373	0	0
GHCND:USC00415243	LIPAN TX US	283.5	32.51667	-98.05	19920205	9999	9999	0	0	0
GHCND:USC00415243	LIPAN TX US	283.5	32.51667	-98.05	19920206	9999	9999	0	0	0
GHCND:USC00415243	LIPAN TX US	283.5	32.51667	-98.05	19920207	9999	9999	0	0	0
GHCND:USC00415243	LIPAN TX US	283.5	32.51667	-98.05	19920208	9999	9999	0	0	0
GHCND:USC00415243	LIPAN TX US	283.5	32.51667	-98.05	19920209	9999	9999	0	0	0
GHCND:USC00415243	LIPAN TX US	283.5	32.51667	-98.05	19920210	9999	9999	0	0	0
GHCND:USC00415243	LIPAN TX US	283.5	32.51667	-98.05	19920211	9999	9999	0	0	0
GHCND:USC00415243	LIPAN TX US	283.5	32.51667	-98.05	19920212	9999	9999	0	0	0
GHCND:USC00415243	LIPAN TX US	283.5	32.51667	-98.05	19920213	9999	9999	0	0	0
GHCND:USC00415243	LIPAN TX US	283.5	32.51667	-98.05	19920214	9999	9999	0	0	0
GHCND:USC00415243	LIPAN TX US	283.5	32.51667	-98.05	19920215	9999	9999	0	0	0
GHCND:USC00415243	LIPAN TX US	283.5	32.51667	-98.05	19920216	9999	9999	9999	0	0
GHCND:USC00415243	LIPAN TX US	283.5	32.51667	-98.05	19920217	9999	9999	635	0	0
GHCND:USC00415243	LIPAN TX US	283.5	32.51667	-98.05	19920218	9999	9999	114	0	0
GHCND:USC00415243	LIPAN TX US	283.5	32.51667	-98.05	19920219	9999	9999	0	0	0
GHCND:USC00415243	LIPAN TX US	283.5	32.51667	-98.05	19920220	9999	9999	0	0	0
GHCND:USC00415243	LIPAN TX US	283.5	32.51667	-98.05	19920221	9999	9999	0	0	0

STATION	STATION_NAME	ELEVATION	LATITUDE	LONGITUDE	DATE	DAPR	MDPR	PRCP	SNOW	SNWD
GHCND:USC00415243	LIPAN TX US	283.5	32.51667	-98.05	19920222	9999	9999	0	0	0
GHCND:USC00415243	LIPAN TX US	283.5	32.51667	-98.05	19920223	9999	9999	0	0	0
GHCND:USC00415243	LIPAN TX US	283.5	32.51667	-98.05	19920224	9999	9999	0	0	0
GHCND:USC00415243	LIPAN TX US	283.5	32.51667	-98.05	19920225	9999	9999	0	0	0
GHCND:USC00415243	LIPAN TX US	283.5	32.51667	-98.05	19920226	9999	9999	0	0	0
GHCND:USC00415243	LIPAN TX US	283.5	32.51667	-98.05	19920227	9999	9999	0	0	0
GHCND:USC00415243	LIPAN TX US	283.5	32.51667	-98.05	19920228	9999	9999	0	0	0
GHCND:USC00415243	LIPAN TX US	283.5	32.51667	-98.05	19920229	9999	9999	0	0	0
GHCND:USC00415243	LIPAN TX US	283.5	32.51667	-98.05	19920301	9999	9999	0	0	0
GHCND:USC00415243	LIPAN TX US	283.5	32.51667	-98.05	19920302	9999	9999	0	0	0
GHCND:USC00415243	LIPAN TX US	283.5	32.51667	-98.05	19920303	9999	9999	191	0	0
GHCND:USC00415243	LIPAN TX US	283.5	32.51667	-98.05	19920304	9999	9999	0	0	0
GHCND:USC00415243	LIPAN TX US	283.5	32.51667	-98.05	19920305	9999	9999	0	0	0
GHCND:USC00415243	LIPAN TX US	283.5	32.51667	-98.05	19920306	9999	9999	0	0	0
GHCND:USC00415243	LIPAN TX US	283.5	32.51667	-98.05	19920307	9999	9999	0	0	0
GHCND:USC00415243	LIPAN TX US	283.5	32.51667	-98.05	19920308	9999	9999	81	0	0
GHCND:USC00415243	LIPAN TX US	283.5	32.51667	-98.05	19920309	9999	9999	0	0	0
GHCND:USC00415243	LIPAN TX US	283.5	32.51667	-98.05	19920310	9999	9999	0	0	0
GHCND:USC00415243	LIPAN TX US	283.5	32.51667	-98.05	19920311	9999	9999	0	0	0
GHCND:USC00415243	LIPAN TX US	283.5	32.51667	-98.05	19920312	9999	9999	0	0	0
GHCND:USC00415243	LIPAN TX US	283.5	32.51667	-98.05	19920313	9999	9999	0	0	0
GHCND:USC00415243	LIPAN TX US	283.5	32.51667	-98.05	19920314	9999	9999	0	0	0
GHCND:USC00415243	LIPAN TX US	283.5	32.51667	-98.05	19920315	9999	9999	0	0	0
GHCND:USC00415243	LIPAN TX US	283.5	32.51667	-98.05	19920316	9999	9999	0	0	0
GHCND:USC00415243	LIPAN TX US	283.5	32.51667	-98.05	19920317	9999	9999	229	0	0
GHCND:USC00415243	LIPAN TX US	283.5	32.51667	-98.05	19920318	9999	9999	0	0	0
GHCND:USC00415243	LIPAN TX US	283.5	32.51667	-98.05	19920319	9999	9999	0	0	0
GHCND:USC00415243	LIPAN TX US	283.5	32.51667	-98.05	19920320	9999	9999	0	0	0
GHCND:USC00415243	LIPAN TX US	283.5	32.51667	-98.05	19920321	9999	9999	0	0	0
GHCND:USC00415243	LIPAN TX US	283.5	32.51667	-98.05	19920322	9999	9999	0	0	0
GHCND:USC00415243	LIPAN TX US	283.5	32.51667	-98.05	19920323	9999	9999	0	0	0
GHCND:USC00415243	LIPAN TX US	283.5	32.51667	-98.05	19920324	9999	9999	0	0	0
GHCND:USC00415243	LIPAN TX US	283.5	32.51667	-98.05	19920325	9999	9999	0	0	0
GHCND:USC00415243	LIPAN TX US	283.5	32.51667	-98.05	19920326	9999	9999	0	0	0
GHCND:USC00415243	LIPAN TX US	283.5	32.51667	-98.05	19920327	9999	9999	0	0	0
GHCND:USC00415243	LIPAN TX US	283.5	32.51667	-98.05	19920328	9999	9999	0	0	0
GHCND:USC00415243	LIPAN TX US	283.5	32.51667	-98.05	19920329	9999	9999	0	0	0
GHCND:USC00415243	LIPAN TX US	283.5	32.51667	-98.05	19920330	9999	9999	0	0	0
GHCND:USC00415243	LIPAN TX US	283.5	32.51667	-98.05	19920331	9999	9999	0	0	0
GHCND:USC00415243	LIPAN TX US	283.5	32.51667	-98.05	19920501	9999	9999	0	0	0
GHCND:USC00415243	LIPAN TX US	283.5	32.51667	-98.05	19920502	9999	9999	0	0	0

STATION	STATION_NAME	ELEVATION	LATITUDE	LONGITUDE	DATE	DAPR	MDPR	PRCP	SNOW	SNWD
GHCND:USC00415243	LIPAN TX US	283.5	32.51667	-98.05	19920503	9999	9999	0	0	0
GHCND:USC00415243	LIPAN TX US	283.5	32.51667	-98.05	19920504	9999	9999	0	0	0
GHCND:USC00415243	LIPAN TX US	283.5	32.51667	-98.05	19920505	9999	9999	0	0	0
GHCND:USC00415243	LIPAN TX US	283.5	32.51667	-98.05	19920506	9999	9999	0	0	0
GHCND:USC00415243	LIPAN TX US	283.5	32.51667	-98.05	19920507	9999	9999	0	0	0
GHCND:USC00415243	LIPAN TX US	283.5	32.51667	-98.05	19920508	9999	9999	0	0	0
GHCND:USC00415243	LIPAN TX US	283.5	32.51667	-98.05	19920509	9999	9999	0	0	0
GHCND:USC00415243	LIPAN TX US	283.5	32.51667	-98.05	19920510	9999	9999	0	0	0
GHCND:USC00415243	LIPAN TX US	283.5	32.51667	-98.05	19920511	9999	9999	0	0	0
GHCND:USC00415243	LIPAN TX US	283.5	32.51667	-98.05	19920512	9999	9999	0	0	0
GHCND:USC00415243	LIPAN TX US	283.5	32.51667	-98.05	19920513	9999	9999	0	0	0
GHCND:USC00415243	LIPAN TX US	283.5	32.51667	-98.05	19920514	9999	9999	0	0	0
GHCND:USC00415243	LIPAN TX US	283.5	32.51667	-98.05	19920515	9999	9999	0	0	0
GHCND:USC00415243	LIPAN TX US	283.5	32.51667	-98.05	19920516	9999	9999	0	0	0
GHCND:USC00415243	LIPAN TX US	283.5	32.51667	-98.05	19920517	9999	9999	127	0	0
GHCND:USC00415243	LIPAN TX US	283.5	32.51667	-98.05	19920518	9999	9999	0	0	0
GHCND:USC00415243	LIPAN TX US	283.5	32.51667	-98.05	19920519	9999	9999	406	0	0
GHCND:USC00415243	LIPAN TX US	283.5	32.51667	-98.05	19920520	9999	9999	0	0	0
GHCND:USC00415243	LIPAN TX US	283.5	32.51667	-98.05	19920521	9999	9999	0	0	0
GHCND:USC00415243	LIPAN TX US	283.5	32.51667	-98.05	19920522	9999	9999	457	0	0
GHCND:USC00415243	LIPAN TX US	283.5	32.51667	-98.05	19920523	9999	9999	0	0	0
GHCND:USC00415243	LIPAN TX US	283.5	32.51667	-98.05	19920524	9999	9999	0	0	0
GHCND:USC00415243	LIPAN TX US	283.5	32.51667	-98.05	19920525	9999	9999	0	0	0
GHCND:USC00415243	LIPAN TX US	283.5	32.51667	-98.05	19920526	9999	9999	0	0	0
GHCND:USC00415243	LIPAN TX US	283.5	32.51667	-98.05	19920527	9999	9999	0	0	0
GHCND:USC00415243	LIPAN TX US	283.5	32.51667	-98.05	19920528	9999	9999	0	0	0
GHCND:USC00415243	LIPAN TX US	283.5	32.51667	-98.05	19920529	9999	9999	0	0	0
GHCND:USC00415243	LIPAN TX US	283.5	32.51667	-98.05	19920530	9999	9999	0	0	0
GHCND:USC00415243	LIPAN TX US	283.5	32.51667	-98.05	19920531	9999	9999	0	0	0
GHCND:USC00415243	LIPAN TX US	283.5	32.51667	-98.05	19920601	9999	9999	0	0	0
GHCND:USC00415243	LIPAN TX US	283.5	32.51667	-98.05	19920602	9999	9999	0	0	0
GHCND:USC00415243	LIPAN TX US	283.5	32.51667	-98.05	19920603	9999	9999	0	0	0
GHCND:USC00415243	LIPAN TX US	283.5	32.51667	-98.05	19920604	9999	9999	102	0	0
GHCND:USC00415243	LIPAN TX US	283.5	32.51667	-98.05	19920605	9999	9999	0	0	0
GHCND:USC00415243	LIPAN TX US	283.5	32.51667	-98.05	19920606	9999	9999	0	0	0
GHCND:USC00415243	LIPAN TX US	283.5	32.51667	-98.05	19920607	9999	9999	0	0	0
GHCND:USC00415243	LIPAN TX US	283.5	32.51667	-98.05	19920608	9999	9999	89	0	0
GHCND:USC00415243	LIPAN TX US	283.5	32.51667	-98.05	19920609	9999	9999	0	0	0
GHCND:USC00415243	LIPAN TX US	283.5	32.51667	-98.05	19920610	9999	9999	0	0	0
GHCND:USC00415243	LIPAN TX US	283.5	32.51667	-98.05	19920611	9999	9999	330	0	0
GHCND:USC00415243	LIPAN TX US	283.5	32.51667	-98.05	19920612	9999	9999	0	0	0



STATION	STATION_NAME	ELEVATION	LATITUDE	LONGITUDE	DATE	DAPR	MDPR	PRCP	SNOW	SNWD
GHCND:USC00415243	LIPAN TX US	283.5	32.51667	-98.05	19920613	9999	9999	0	0	0
GHCND:USC00415243	LIPAN TX US	283.5	32.51667	-98.05	19920614	9999	9999	0	0	0
GHCND:USC00415243	LIPAN TX US	283.5	32.51667	-98.05	19920615	9999	9999	0	0	0
GHCND:USC00415243	LIPAN TX US	283.5	32.51667	-98.05	19920616	9999	9999	0	0	0
GHCND:USC00415243	LIPAN TX US	283.5	32.51667	-98.05	19920617	9999	9999	0	0	0
GHCND:USC00415243	LIPAN TX US	283.5	32.51667	-98.05	19920618	9999	9999	0	0	0
GHCND:USC00415243	LIPAN TX US	283.5	32.51667	-98.05	19920619	9999	9999	0	0	0
GHCND:USC00415243	LIPAN TX US	283.5	32.51667	-98.05	19920620	9999	9999	0	0	0
GHCND:USC00415243	LIPAN TX US	283.5	32.51667	-98.05	19920621	9999	9999	203	0	0
GHCND:USC00415243	LIPAN TX US	283.5	32.51667	-98.05	19920622	9999	9999	0	0	0
GHCND:USC00415243	LIPAN TX US	283.5	32.51667	-98.05	19920623	9999	9999	0	0	0
GHCND:USC00415243	LIPAN TX US	283.5	32.51667	-98.05	19920624	9999	9999	203	0	0
GHCND:USC00415243	LIPAN TX US	283.5	32.51667	-98.05	19920625	9999	9999	0	0	0
GHCND:USC00415243	LIPAN TX US	283.5	32.51667	-98.05	19920626	9999	9999	0	0	0
GHCND:USC00415243	LIPAN TX US	283.5	32.51667	-98.05	19920627	9999	9999	0	0	0
GHCND:USC00415243	LIPAN TX US	283.5	32.51667	-98.05	19920628	9999	9999	76	0	0
GHCND:USC00415243	LIPAN TX US	283.5	32.51667	-98.05	19920629	9999	9999	0	0	0
GHCND:USC00415243	LIPAN TX US	283.5	32.51667	-98.05	19920630	9999	9999	0	0	0
GHCND:USC00415243	LIPAN TX US	283.5	32.51667	-98.05	19920701	9999	9999	0	0	0
GHCND:USC00415243	LIPAN TX US	283.5	32.51667	-98.05	19920702	9999	9999	0	0	0
GHCND:USC00415243	LIPAN TX US	283.5	32.51667	-98.05	19920703	9999	9999	0	0	0
GHCND:USC00415243	LIPAN TX US	283.5	32.51667	-98.05	19920704	9999	9999	0	0	0
GHCND:USC00415243	LIPAN TX US	283.5	32.51667	-98.05	19920705	9999	9999	0	0	0
GHCND:USC00415243	LIPAN TX US	283.5	32.51667	-98.05	19920706	9999	9999	0	0	0
GHCND:USC00415243	LIPAN TX US	283.5	32.51667	-98.05	19920707	9999	9999	0	0	0
GHCND:USC00415243	LIPAN TX US	283.5	32.51667	-98.05	19920708	9999	9999	0	0	0
GHCND:USC00415243	LIPAN TX US	283.5	32.51667	-98.05	19920709	9999	9999	0	0	0
GHCND:USC00415243	LIPAN TX US	283.5	32.51667	-98.05	19920710	9999	9999	0	0	0
GHCND:USC00415243	LIPAN TX US	283.5	32.51667	-98.05	19920711	9999	9999	0	0	0
GHCND:USC00415243	LIPAN TX US	283.5	32.51667	-98.05	19920712	9999	9999	0	0	0
GHCND:USC00415243	LIPAN TX US	283.5	32.51667	-98.05	19920713	9999	9999	0	0	0
GHCND:USC00415243	LIPAN TX US	283.5	32.51667	-98.05	19920714	9999	9999	0	0	0
GHCND:USC00415243	LIPAN TX US	283.5	32.51667	-98.05	19920715	9999	9999	0	0	0
GHCND:USC00415243	LIPAN TX US	283.5	32.51667	-98.05	19920716	9999	9999	0	0	0
GHCND:USC00415243	LIPAN TX US	283.5	32.51667	-98.05	19920717	9999	9999	8	0	0
GHCND:USC00415243	LIPAN TX US	283.5	32.51667	-98.05	19920718	9999	9999	0	0	0
GHCND:USC00415243	LIPAN TX US	283.5	32.51667	-98.05	19920719	9999	9999	0	0	0
GHCND:USC00415243	LIPAN TX US	283.5	32.51667	-98.05	19920720	9999	9999	36	0	0
GHCND:USC00415243	LIPAN TX US	283.5	32.51667	-98.05	19920721	9999	9999	0	0	0
GHCND:USC00415243	LIPAN TX US	283.5	32.51667	-98.05	19920722	9999	9999	0	0	0
GHCND:USC00415243	LIPAN TX US	283.5	32.51667	-98.05	19920723	9999	9999	0	0	0

STATION	STATION_NAME	ELEVATION	LATITUDE	LONGITUDE	DATE	DAPR	MDPR	PRCP	SNOW	SNWD
GHCND:USC00415243	LIPAN TX US	283.5	32.51667	-98.05	19920724	9999	9999	0	0	0
GHCND:USC00415243	LIPAN TX US	283.5	32.51667	-98.05	19920725	9999	9999	0	0	0
GHCND:USC00415243	LIPAN TX US	283.5	32.51667	-98.05	19920726	9999	9999	0	0	0
GHCND:USC00415243	LIPAN TX US	283.5	32.51667	-98.05	19920727	9999	9999	0	0	0
GHCND:USC00415243	LIPAN TX US	283.5	32.51667	-98.05	19920728	9999	9999	23	0	0
GHCND:USC00415243	LIPAN TX US	283.5	32.51667	-98.05	19920729	9999	9999	0	0	0
GHCND:USC00415243	LIPAN TX US	283.5	32.51667	-98.05	19920730	9999	9999	0	0	0
GHCND:USC00415243	LIPAN TX US	283.5	32.51667	-98.05	19920731	9999	9999	0	0	0
GHCND:USC00415243	LIPAN TX US	283.5	32.51667	-98.05	19920801	9999	9999	0	0	0
GHCND:USC00415243	LIPAN TX US	283.5	32.51667	-98.05	19920802	9999	9999	0	0	0
GHCND:USC00415243	LIPAN TX US	283.5	32.51667	-98.05	19920803	9999	9999	0	0	0
GHCND:USC00415243	LIPAN TX US	283.5	32.51667	-98.05	19920804	9999	9999	0	0	0
GHCND:USC00415243	LIPAN TX US	283.5	32.51667	-98.05	19920805	9999	9999	0	0	0
GHCND:USC00415243	LIPAN TX US	283.5	32.51667	-98.05	19920806	9999	9999	0	0	0
GHCND:USC00415243	LIPAN TX US	283.5	32.51667	-98.05	19920807	9999	9999	0	0	0
GHCND:USC00415243	LIPAN TX US	283.5	32.51667	-98.05	19920808	9999	9999	0	0	0
GHCND:USC00415243	LIPAN TX US	283.5	32.51667	-98.05	19920809	9999	9999	0	0	0
GHCND:USC00415243	LIPAN TX US	283.5	32.51667	-98.05	19920810	9999	9999	0	0	0
GHCND:USC00415243	LIPAN TX US	283.5	32.51667	-98.05	19920811	9999	9999	0	0	0
GHCND:USC00415243	LIPAN TX US	283.5	32.51667	-98.05	19920812	9999	9999	0	0	0
GHCND:USC00415243	LIPAN TX US	283.5	32.51667	-98.05	19920813	9999	9999	0	0	0
GHCND:USC00415243	LIPAN TX US	283.5	32.51667	-98.05	19920814	9999	9999	0	0	0
GHCND:USC00415243	LIPAN TX US	283.5	32.51667	-98.05	19920815	9999	9999	0	0	0
GHCND:USC00415243	LIPAN TX US	283.5	32.51667	-98.05	19920816	9999	9999	0	0	0
GHCND:USC00415243	LIPAN TX US	283.5	32.51667	-98.05	19920817	9999	9999	0	0	0
GHCND:USC00415243	LIPAN TX US	283.5	32.51667	-98.05	19920818	9999	9999	318	0	0
GHCND:USC00415243	LIPAN TX US	283.5	32.51667	-98.05	19920819	9999	9999	0	0	0
GHCND:USC00415243	LIPAN TX US	283.5	32.51667	-98.05	19920820	9999	9999	0	0	0
GHCND:USC00415243	LIPAN TX US	283.5	32.51667	-98.05	19920821	9999	9999	0	0	0
GHCND:USC00415243	LIPAN TX US	283.5	32.51667	-98.05	19920822	9999	9999	0	0	0
GHCND:USC00415243	LIPAN TX US	283.5	32.51667	-98.05	19920823	9999	9999	0	0	0
GHCND:USC00415243	LIPAN TX US	283.5	32.51667	-98.05	19920824	9999	9999	0	0	0
GHCND:USC00415243	LIPAN TX US	283.5	32.51667	-98.05	19920825	9999	9999	0	0	0
GHCND:USC00415243	LIPAN TX US	283.5	32.51667	-98.05	19920826	9999	9999	0	0	0
GHCND:USC00415243	LIPAN TX US	283.5	32.51667	-98.05	19920827	9999	9999	0	0	0
GHCND:USC00415243	LIPAN TX US	283.5	32.51667	-98.05	19920828	9999	9999	0	0	0
GHCND:USC00415243	LIPAN TX US	283.5	32.51667	-98.05	19920829	9999	9999	0	0	0
GHCND:USC00415243	LIPAN TX US	283.5	32.51667	-98.05	19920830	9999	9999	0	0	0
GHCND:USC00415243	LIPAN TX US	283.5	32.51667	-98.05	19920831	9999	9999	15	0	0
GHCND:USC00415243	LIPAN TX US	283.5	32.51667	-98.05	19920901	9999	9999	51	0	0
GHCND:USC00415243	LIPAN TX US	283.5	32.51667	-98.05	19920902	9999	9999	0	0	0

STATION	STATION_NAME	ELEVATION	LATITUDE	LONGITUDE	DATE	DAPR	MDPR	PRCP	SNOW	SNWD
GHCND:USC00415243	LIPAN TX US	283.5	32.51667	-98.05	19920903	9999	9999	0	0	0
GHCND:USC00415243	LIPAN TX US	283.5	32.51667	-98.05	19920904	9999	9999	0	0	0
GHCND:USC00415243	LIPAN TX US	283.5	32.51667	-98.05	19920905	9999	9999	0	0	0
GHCND:USC00415243	LIPAN TX US	283.5	32.51667	-98.05	19920906	9999	9999	0	0	0
GHCND:USC00415243	LIPAN TX US	283.5	32.51667	-98.05	19920907	9999	9999	0	0	0
GHCND:USC00415243	LIPAN TX US	283.5	32.51667	-98.05	19920908	9999	9999	0	0	0
GHCND:USC00415243	LIPAN TX US	283.5	32.51667	-98.05	19920909	9999	9999	0	0	0
GHCND:USC00415243	LIPAN TX US	283.5	32.51667	-98.05	19920910	9999	9999	762	0	0
GHCND:USC00415243	LIPAN TX US	283.5	32.51667	-98.05	19920911	9999	9999	0	0	0
GHCND:USC00415243	LIPAN TX US	283.5	32.51667	-98.05	19920912	9999	9999	0	0	0
GHCND:USC00415243	LIPAN TX US	283.5	32.51667	-98.05	19920913	9999	9999	0	0	0
GHCND:USC00415243	LIPAN TX US	283.5	32.51667	-98.05	19920914	9999	9999	0	0	0
GHCND:USC00415243	LIPAN TX US	283.5	32.51667	-98.05	19920915	9999	9999	0	0	0
GHCND:USC00415243	LIPAN TX US	283.5	32.51667	-98.05	19920916	9999	9999	0	0	0
GHCND:USC00415243	LIPAN TX US	283.5	32.51667	-98.05	19920917	9999	9999	0	0	0
GHCND:USC00415243	LIPAN TX US	283.5	32.51667	-98.05	19920918	9999	9999	0	0	0
GHCND:USC00415243	LIPAN TX US	283.5	32.51667	-98.05	19920919	9999	9999	0	0	0
GHCND:USC00415243	LIPAN TX US	283.5	32.51667	-98.05	19920920	9999	9999	0	0	0
GHCND:USC00415243	LIPAN TX US	283.5	32.51667	-98.05	19920921	9999	9999	51	0	0
GHCND:USC00415243	LIPAN TX US	283.5	32.51667	-98.05	19920922	9999	9999	0	0	0
GHCND:USC00415243	LIPAN TX US	283.5	32.51667	-98.05	19920923	9999	9999	0	0	0
GHCND:USC00415243	LIPAN TX US	283.5	32.51667	-98.05	19920924	9999	9999	0	0	0
GHCND:USC00415243	LIPAN TX US	283.5	32.51667	-98.05	19920925	9999	9999	0	0	0
GHCND:USC00415243	LIPAN TX US	283.5	32.51667	-98.05	19920926	9999	9999	0	0	0
GHCND:USC00415243	LIPAN TX US	283.5	32.51667	-98.05	19920927	9999	9999	0	0	0
GHCND:USC00415243	LIPAN TX US	283.5	32.51667	-98.05	19920928	9999	9999	0	0	0
GHCND:USC00415243	LIPAN TX US	283.5	32.51667	-98.05	19920929	9999	9999	0	0	0
GHCND:USC00415243	LIPAN TX US	283.5	32.51667	-98.05	19920930	9999	9999	0	0	0
GHCND:USC00415243	LIPAN TX US	283.5	32.51667	-98.05	19921001	9999	9999	0	0	0
GHCND:USC00415243	LIPAN TX US	283.5	32.51667	-98.05	19921002	9999	9999	0	0	0
GHCND:USC00415243	LIPAN TX US	283.5	32.51667	-98.05	19921003	9999	9999	0	0	0
GHCND:USC00415243	LIPAN TX US	283.5	32.51667	-98.05	19921004	9999	9999	0	0	0
GHCND:USC00415243	LIPAN TX US	283.5	32.51667	-98.05	19921005	9999	9999	0	0	0
GHCND:USC00415243	LIPAN TX US	283.5	32.51667	-98.05	19921006	9999	9999	0	0	0
GHCND:USC00415243	LIPAN TX US	283.5	32.51667	-98.05	19921007	9999	9999	0	0	0
GHCND:USC00415243	LIPAN TX US	283.5	32.51667	-98.05	19921008	9999	9999	0	0	0
GHCND:USC00415243	LIPAN TX US	283.5	32.51667	-98.05	19921009	9999	9999	0	0	0
GHCND:USC00415243	LIPAN TX US	283.5	32.51667	-98.05	19921010	9999	9999	0	0	0
GHCND:USC00415243	LIPAN TX US	283.5	32.51667	-98.05	19921011	9999	9999	0	0	0
GHCND:USC00415243	LIPAN TX US	283.5	32.51667	-98.05	19921012	9999	9999	0	0	0
GHCND:USC00415243	LIPAN TX US	283.5	32.51667	-98.05	19921013	9999	9999	0	0	0

STATION	STATION_NAME	ELEVATION	LATITUDE	LONGITUDE	DATE	DAPR	MDPR	PRCP	SNOW	SNWD
GHCND:USC00415243	LIPAN TX US	283.5	32.51667	-98.05	19921014	9999	9999	0	0	0
GHCND:USC00415243	LIPAN TX US	283.5	32.51667	-98.05	19921015	9999	9999	0	0	0
GHCND:USC00415243	LIPAN TX US	283.5	32.51667	-98.05	19921016	9999	9999	0	0	0
GHCND:USC00415243	LIPAN TX US	283.5	32.51667	-98.05	19921017	9999	9999	0	0	0
GHCND:USC00415243	LIPAN TX US	283.5	32.51667	-98.05	19921018	9999	9999	0	0	0
GHCND:USC00415243	LIPAN TX US	283.5	32.51667	-98.05	19921019	9999	9999	0	0	0
GHCND:USC00415243	LIPAN TX US	283.5	32.51667	-98.05	19921020	9999	9999	0	0	0
GHCND:USC00415243	LIPAN TX US	283.5	32.51667	-98.05	19921021	9999	9999	0	0	0
GHCND:USC00415243	LIPAN TX US	283.5	32.51667	-98.05	19921022	9999	9999	0	0	0
GHCND:USC00415243	LIPAN TX US	283.5	32.51667	-98.05	19921023	9999	9999	0	0	0
GHCND:USC00415243	LIPAN TX US	283.5	32.51667	-98.05	19921024	9999	9999	0	0	0
GHCND:USC00415243	LIPAN TX US	283.5	32.51667	-98.05	19921025	9999	9999	0	0	0
GHCND:USC00415243	LIPAN TX US	283.5	32.51667	-98.05	19921026	9999	9999	0	0	0
GHCND:USC00415243	LIPAN TX US	283.5	32.51667	-98.05	19921027	9999	9999	0	0	0
GHCND:USC00415243	LIPAN TX US	283.5	32.51667	-98.05	19921028	9999	9999	0	0	0
GHCND:USC00415243	LIPAN TX US	283.5	32.51667	-98.05	19921029	9999	9999	18	0	0
GHCND:USC00415243	LIPAN TX US	283.5	32.51667	-98.05	19921030	9999	9999	0	0	0
GHCND:USC00415243	LIPAN TX US	283.5	32.51667	-98.05	19921031	9999	9999	20	0	0
GHCND:USC00415243	LIPAN TX US	283.5	32.51667	-98.05	19921101	9999	9999	0	0	0
GHCND:USC00415243	LIPAN TX US	283.5	32.51667	-98.05	19921102	9999	9999	0	0	0
GHCND:USC00415243	LIPAN TX US	283.5	32.51667	-98.05	19921103	9999	9999	0	0	0
GHCND:USC00415243	LIPAN TX US	283.5	32.51667	-98.05	19921104	9999	9999	0	0	0
GHCND:USC00415243	LIPAN TX US	283.5	32.51667	-98.05	19921105	9999	9999	0	0	0
GHCND:USC00415243	LIPAN TX US	283.5	32.51667	-98.05	19921106	9999	9999	0	0	0
GHCND:USC00415243	LIPAN TX US	283.5	32.51667	-98.05	19921107	9999	9999	0	0	0
GHCND:USC00415243	LIPAN TX US	283.5	32.51667	-98.05	19921108	9999	9999	0	0	0
GHCND:USC00415243	LIPAN TX US	283.5	32.51667	-98.05	19921109	9999	9999	0	0	0
GHCND:USC00415243	LIPAN TX US	283.5	32.51667	-98.05	19921110	9999	9999	0	0	0
GHCND:USC00415243	LIPAN TX US	283.5	32.51667	-98.05	19921111	9999	9999	0	0	0
GHCND:USC00415243	LIPAN TX US	283.5	32.51667	-98.05	19921112	9999	9999	0	0	0
GHCND:USC00415243	LIPAN TX US	283.5	32.51667	-98.05	19921113	9999	9999	0	0	0
GHCND:USC00415243	LIPAN TX US	283.5	32.51667	-98.05	19921114	9999	9999	0	0	0
GHCND:USC00415243	LIPAN TX US	283.5	32.51667	-98.05	19921115	9999	9999	0	0	0
GHCND:USC00415243	LIPAN TX US	283.5	32.51667	-98.05	19921116	9999	9999	0	0	0
GHCND:USC00415243	LIPAN TX US	283.5	32.51667	-98.05	19921117	9999	9999	0	0	0
GHCND:USC00415243	LIPAN TX US	283.5	32.51667	-98.05	19921118	9999	9999	0	0	0
GHCND:USC00415243	LIPAN TX US	283.5	32.51667	-98.05	19921119	9999	9999	51	0	0
GHCND:USC00415243	LIPAN TX US	283.5	32.51667	-98.05	19921120	9999	9999	51	0	0
GHCND:USC00415243	LIPAN TX US	283.5	32.51667	-98.05	19921121	9999	9999	76	0	0
GHCND:USC00415243	LIPAN TX US	283.5	32.51667	-98.05	19921122	9999	9999	0	0	0
GHCND:USC00415243	LIPAN TX US	283.5	32.51667	-98.05	19921123	9999	9999	0	0	0

STATION	STATION_NAME	ELEVATION	LATITUDE	LONGITUDE	DATE	DAPR	MDPR	PRCP	SNOW	SNWD
GHCND:USC00415243	LIPAN TX US	283.5	32.51667	-98.05	19921124	9999	9999	0	0	0
GHCND:USC00415243	LIPAN TX US	283.5	32.51667	-98.05	19921125	9999	9999	0	0	0
GHCND:USC00415243	LIPAN TX US	283.5	32.51667	-98.05	19921126	9999	9999	0	0	0
GHCND:USC00415243	LIPAN TX US	283.5	32.51667	-98.05	19921127	9999	9999	0	0	0
GHCND:USC00415243	LIPAN TX US	283.5	32.51667	-98.05	19921128	9999	9999	0	0	0
GHCND:USC00415243	LIPAN TX US	283.5	32.51667	-98.05	19921129	9999	9999	0	0	0
GHCND:USC00415243	LIPAN TX US	283.5	32.51667	-98.05	19921130	9999	9999	0	0	0
GHCND:USC00415243	LIPAN TX US	283.5	32.51667	-98.05	19921201	9999	9999	0	0	0
GHCND:USC00415243	LIPAN TX US	283.5	32.51667	-98.05	19921202	9999	9999	0	0	0
GHCND:USC00415243	LIPAN TX US	283.5	32.51667	-98.05	19921203	9999	9999	0	0	0
GHCND:USC00415243	LIPAN TX US	283.5	32.51667	-98.05	19921204	9999	9999	0	0	0
GHCND:USC00415243	LIPAN TX US	283.5	32.51667	-98.05	19921205	9999	9999	0	0	0
GHCND:USC00415243	LIPAN TX US	283.5	32.51667	-98.05	19921206	9999	9999	0	0	0
GHCND:USC00415243	LIPAN TX US	283.5	32.51667	-98.05	19921207	9999	9999	0	0	0
GHCND:USC00415243	LIPAN TX US	283.5	32.51667	-98.05	19921208	9999	9999	15	0	0
GHCND:USC00415243	LIPAN TX US	283.5	32.51667	-98.05	19921209	9999	9999	0	0	0
GHCND:USC00415243	LIPAN TX US	283.5	32.51667	-98.05	19921210	9999	9999	0	0	0
GHCND:USC00415243	LIPAN TX US	283.5	32.51667	-98.05	19921211	9999	9999	0	0	0
GHCND:USC00415243	LIPAN TX US	283.5	32.51667	-98.05	19921212	9999	9999	0	0	0
GHCND:USC00415243	LIPAN TX US	283.5	32.51667	-98.05	19921213	9999	9999	0	0	0
GHCND:USC00415243	LIPAN TX US	283.5	32.51667	-98.05	19921214	9999	9999	0	0	0
GHCND:USC00415243	LIPAN TX US	283.5	32.51667	-98.05	19921215	9999	9999	0	0	0
GHCND:USC00415243	LIPAN TX US	283.5	32.51667	-98.05	19921216	9999	9999	0	0	0
GHCND:USC00415243	LIPAN TX US	283.5	32.51667	-98.05	19921217	9999	9999	0	0	0
GHCND:USC00415243	LIPAN TX US	283.5	32.51667	-98.05	19921218	9999	9999	0	0	0
GHCND:USC00415243	LIPAN TX US	283.5	32.51667	-98.05	19921219	9999	9999	0	0	0
GHCND:USC00415243	LIPAN TX US	283.5	32.51667	-98.05	19921220	9999	9999	0	0	0
GHCND:USC00415243	LIPAN TX US	283.5	32.51667	-98.05	19921221	9999	9999	20	0	0
GHCND:USC00415243	LIPAN TX US	283.5	32.51667	-98.05	19921222	9999	9999	0	0	0
GHCND:USC00415243	LIPAN TX US	283.5	32.51667	-98.05	19921223	9999	9999	0	0	0
GHCND:USC00415243	LIPAN TX US	283.5	32.51667	-98.05	19921224	9999	9999	0	0	0
GHCND:USC00415243	LIPAN TX US	283.5	32.51667	-98.05	19921225	9999	9999	0	0	0
GHCND:USC00415243	LIPAN TX US	283.5	32.51667	-98.05	19921226	9999	9999	0	0	0
GHCND:USC00415243	LIPAN TX US	283.5	32.51667	-98.05	19921227	9999	9999	0	0	0
GHCND:USC00415243	LIPAN TX US	283.5	32.51667	-98.05	19921228	9999	9999	0	0	0
GHCND:USC00415243	LIPAN TX US	283.5	32.51667	-98.05	19921229	9999	9999	0	0	0
GHCND:USC00415243	LIPAN TX US	283.5	32.51667	-98.05	19921230	9999	9999	0	0	0
GHCND:USC00415243	LIPAN TX US	283.5	32.51667	-98.05	19921231	9999	9999	0	0	0
GHCND:USC00415243	LIPAN TX US	283.5	32.51667	-98.05	19930201	9999	9999	0	0	0
GHCND:USC00415243	LIPAN TX US	283.5	32.51667	-98.05	19930202	9999	9999	0	0	0
GHCND:USC00415243	LIPAN TX US	283.5	32.51667	-98.05	19930203	9999	9999	0	0	0

STATION	STATION_NAME	ELEVATION	LATITUDE	LONGITUDE	DATE	DAPR	MDPR	PRCP	SNOW	SNWD
GHCND:USC00415243	LIPAN TX US	283.5	32.51667	-98.05	19930204	9999	9999	0	0	0
GHCND:USC00415243	LIPAN TX US	283.5	32.51667	-98.05	19930205	9999	9999	0	0	0
GHCND:USC00415243	LIPAN TX US	283.5	32.51667	-98.05	19930206	9999	9999	0	0	0
GHCND:USC00415243	LIPAN TX US	283.5	32.51667	-98.05	19930207	9999	9999	0	0	0
GHCND:USC00415243	LIPAN TX US	283.5	32.51667	-98.05	19930208	9999	9999	0	0	0
GHCND:USC00415243	LIPAN TX US	283.5	32.51667	-98.05	19930209	9999	9999	0	0	0
GHCND:USC00415243	LIPAN TX US	283.5	32.51667	-98.05	19930210	9999	9999	0	0	0
GHCND:USC00415243	LIPAN TX US	283.5	32.51667	-98.05	19930211	9999	9999	0	0	0
GHCND:USC00415243	LIPAN TX US	283.5	32.51667	-98.05	19930212	9999	9999	0	0	0
GHCND:USC00415243	LIPAN TX US	283.5	32.51667	-98.05	19930213	9999	9999	0	0	0
GHCND:USC00415243	LIPAN TX US	283.5	32.51667	-98.05	19930214	9999	9999	0	0	0
GHCND:USC00415243	LIPAN TX US	283.5	32.51667	-98.05	19930215	9999	9999	0	0	0
GHCND:USC00415243	LIPAN TX US	283.5	32.51667	-98.05	19930216	9999	9999	0	0	0
GHCND:USC00415243	LIPAN TX US	283.5	32.51667	-98.05	19930217	9999	9999	0	0	0
GHCND:USC00415243	LIPAN TX US	283.5	32.51667	-98.05	19930218	9999	9999	0	0	0
GHCND:USC00415243	LIPAN TX US	283.5	32.51667	-98.05	19930219	9999	9999	165	0	0
GHCND:USC00415243	LIPAN TX US	283.5	32.51667	-98.05	19930220	9999	9999	0	0	0
GHCND:USC00415243	LIPAN TX US	283.5	32.51667	-98.05	19930221	9999	9999	0	0	0
GHCND:USC00415243	LIPAN TX US	283.5	32.51667	-98.05	19930222	9999	9999	191	0	0
GHCND:USC00415243	LIPAN TX US	283.5	32.51667	-98.05	19930223	9999	9999	0	0	0
GHCND:USC00415243	LIPAN TX US	283.5	32.51667	-98.05	19930224	9999	9999	508	0	0
GHCND:USC00415243	LIPAN TX US	283.5	32.51667	-98.05	19930225	9999	9999	508	0	0
GHCND:USC00415243	LIPAN TX US	283.5	32.51667	-98.05	19930226	9999	9999	0	0	0
GHCND:USC00415243	LIPAN TX US	283.5	32.51667	-98.05	19930227	9999	9999	0	0	0
GHCND:USC00415243	LIPAN TX US	283.5	32.51667	-98.05	19930228	9999	9999	0	0	0
GHCND:USC00415243	LIPAN TX US	283.5	32.51667	-98.05	19930301	9999	9999	0	0	0
GHCND:USC00415243	LIPAN TX US	283.5	32.51667	-98.05	19930302	9999	9999	0	0	0
GHCND:USC00415243	LIPAN TX US	283.5	32.51667	-98.05	19930303	9999	9999	0	0	0
GHCND:USC00415243	LIPAN TX US	283.5	32.51667	-98.05	19930304	9999	9999	0	0	0
GHCND:USC00415243	LIPAN TX US	283.5	32.51667	-98.05	19930305	9999	9999	0	0	0
GHCND:USC00415243	LIPAN TX US	283.5	32.51667	-98.05	19930306	9999	9999	0	0	0
GHCND:USC00415243	LIPAN TX US	283.5	32.51667	-98.05	19930307	9999	9999	0	0	0
GHCND:USC00415243	LIPAN TX US	283.5	32.51667	-98.05	19930308	9999	9999	0	0	0
GHCND:USC00415243	LIPAN TX US	283.5	32.51667	-98.05	19930309	9999	9999	0	0	0
GHCND:USC00415243	LIPAN TX US	283.5	32.51667	-98.05	19930310	9999	9999	0	0	0
GHCND:USC00415243	LIPAN TX US	283.5	32.51667	-98.05	19930311	9999	9999	18	0	0
GHCND:USC00415243	LIPAN TX US	283.5	32.51667	-98.05	19930312	9999	9999	0	0	0
GHCND:USC00415243	LIPAN TX US	283.5	32.51667	-98.05	19930313	9999	9999	0	0	0
GHCND:USC00415243	LIPAN TX US	283.5	32.51667	-98.05	19930314	9999	9999	0	0	0
GHCND:USC00415243	LIPAN TX US	283.5	32.51667	-98.05	19930315	9999	9999	0	0	0
GHCND:USC00415243	LIPAN TX US	283.5	32.51667	-98.05	19930316	9999	9999	0	0	0

STATION	STATION_NAME	ELEVATION	LATITUDE	LONGITUDE	DATE	DAPR	MDPR	PRCP	SNOW	SNWD
GHCND:USC00415243	LIPAN TX US	283.5	32.51667	-98.05	19930317	9999	9999	0	0	0
GHCND:USC00415243	LIPAN TX US	283.5	32.51667	-98.05	19930318	9999	9999	0	0	0
GHCND:USC00415243	LIPAN TX US	283.5	32.51667	-98.05	19930319	9999	9999	10	0	0
GHCND:USC00415243	LIPAN TX US	283.5	32.51667	-98.05	19930320	9999	9999	0	0	0
GHCND:USC00415243	LIPAN TX US	283.5	32.51667	-98.05	19930321	9999	9999	0	0	0
GHCND:USC00415243	LIPAN TX US	283.5	32.51667	-98.05	19930322	9999	9999	0	0	0
GHCND:USC00415243	LIPAN TX US	283.5	32.51667	-98.05	19930323	9999	9999	0	0	0
GHCND:USC00415243	LIPAN TX US	283.5	32.51667	-98.05	19930324	9999	9999	0	0	0
GHCND:USC00415243	LIPAN TX US	283.5	32.51667	-98.05	19930325	9999	9999	0	0	0
GHCND:USC00415243	LIPAN TX US	283.5	32.51667	-98.05	19930326	9999	9999	0	0	0
GHCND:USC00415243	LIPAN TX US	283.5	32.51667	-98.05	19930327	9999	9999	0	0	0
GHCND:USC00415243	LIPAN TX US	283.5	32.51667	-98.05	19930328	9999	9999	254	0	0
GHCND:USC00415243	LIPAN TX US	283.5	32.51667	-98.05	19930329	9999	9999	0	0	0
GHCND:USC00415243	LIPAN TX US	283.5	32.51667	-98.05	19930330	9999	9999	0	0	0
GHCND:USC00415243	LIPAN TX US	283.5	32.51667	-98.05	19930331	9999	9999	0	0	0
GHCND:USC00415243	LIPAN TX US	283.5	32.51667	-98.05	19930401	9999	9999	0	0	0
GHCND:USC00415243	LIPAN TX US	283.5	32.51667	-98.05	19930402	9999	9999	0	0	0
GHCND:USC00415243	LIPAN TX US	283.5	32.51667	-98.05	19930403	9999	9999	0	0	0
GHCND:USC00415243	LIPAN TX US	283.5	32.51667	-98.05	19930404	9999	9999	0	0	0
GHCND:USC00415243	LIPAN TX US	283.5	32.51667	-98.05	19930405	9999	9999	0	0	0
GHCND:USC00415243	LIPAN TX US	283.5	32.51667	-98.05	19930406	9999	9999	0	0	0
GHCND:USC00415243	LIPAN TX US	283.5	32.51667	-98.05	19930407	9999	9999	0	0	0
GHCND:USC00415243	LIPAN TX US	283.5	32.51667	-98.05	19930408	9999	9999	0	0	0
GHCND:USC00415243	LIPAN TX US	283.5	32.51667	-98.05	19930409	9999	9999	0	0	0
GHCND:USC00415243	LIPAN TX US	283.5	32.51667	-98.05	19930410	9999	9999	0	0	0
GHCND:USC00415243	LIPAN TX US	283.5	32.51667	-98.05	19930411	9999	9999	0	0	0
GHCND:USC00415243	LIPAN TX US	283.5	32.51667	-98.05	19930412	9999	9999	0	0	0
GHCND:USC00415243	LIPAN TX US	283.5	32.51667	-98.05	19930413	9999	9999	0	0	0
GHCND:USC00415243	LIPAN TX US	283.5	32.51667	-98.05	19930414	9999	9999	406	0	0
GHCND:USC00415243	LIPAN TX US	283.5	32.51667	-98.05	19930415	9999	9999	0	0	0
GHCND:USC00415243	LIPAN TX US	283.5	32.51667	-98.05	19930416	9999	9999	0	0	0
GHCND:USC00415243	LIPAN TX US	283.5	32.51667	-98.05	19930417	9999	9999	0	0	0
GHCND:USC00415243	LIPAN TX US	283.5	32.51667	-98.05	19930418	9999	9999	0	0	0
GHCND:USC00415243	LIPAN TX US	283.5	32.51667	-98.05	19930419	9999	9999	0	0	0
GHCND:USC00415243	LIPAN TX US	283.5	32.51667	-98.05	19930420	9999	9999	0	0	0
GHCND:USC00415243	LIPAN TX US	283.5	32.51667	-98.05	19930421	9999	9999	0	0	0
GHCND:USC00415243	LIPAN TX US	283.5	32.51667	-98.05	19930422	9999	9999	0	0	0
GHCND:USC00415243	LIPAN TX US	283.5	32.51667	-98.05	19930423	9999	9999	0	0	0
GHCND:USC00415243	LIPAN TX US	283.5	32.51667	-98.05	19930424	9999	9999	0	0	0
GHCND:USC00415243	LIPAN TX US	283.5	32.51667	-98.05	19930425	9999	9999	0	0	0
GHCND:USC00415243	LIPAN TX US	283.5	32.51667	-98.05	19930426	9999	9999	0	0	0

STATION	STATION_NAME	ELEVATION	LATITUDE	LONGITUDE	DATE	DAPR	MDPR	PRCP	SNOW	SNWD
GHCND:USC00415243	LIPAN TX US	283.5	32.51667	-98.05	19930427	9999	9999	0	0	0
GHCND:USC00415243	LIPAN TX US	283.5	32.51667	-98.05	19930428	9999	9999	0	0	0
GHCND:USC00415243	LIPAN TX US	283.5	32.51667	-98.05	19930429	9999	9999	0	0	0
GHCND:USC00415243	LIPAN TX US	283.5	32.51667	-98.05	19930430	9999	9999	0	0	0
GHCND:USC00415243	LIPAN TX US	283.5	32.51667	-98.05	19930501	9999	9999	0	0	0
GHCND:USC00415243	LIPAN TX US	283.5	32.51667	-98.05	19930502	9999	9999	254	0	0
GHCND:USC00415243	LIPAN TX US	283.5	32.51667	-98.05	19930503	9999	9999	0	0	0
GHCND:USC00415243	LIPAN TX US	283.5	32.51667	-98.05	19930504	9999	9999	0	0	0
GHCND:USC00415243	LIPAN TX US	283.5	32.51667	-98.05	19930505	9999	9999	0	0	0
GHCND:USC00415243	LIPAN TX US	283.5	32.51667	-98.05	19930506	9999	9999	0	0	0
GHCND:USC00415243	LIPAN TX US	283.5	32.51667	-98.05	19930507	9999	9999	0	0	0
GHCND:USC00415243	LIPAN TX US	283.5	32.51667	-98.05	19930508	9999	9999	0	0	0
GHCND:USC00415243	LIPAN TX US	283.5	32.51667	-98.05	19930509	9999	9999	0	0	0
GHCND:USC00415243	LIPAN TX US	283.5	32.51667	-98.05	19930510	9999	9999	0	0	0
GHCND:USC00415243	LIPAN TX US	283.5	32.51667	-98.05	19930511	9999	9999	0	0	0
GHCND:USC00415243	LIPAN TX US	283.5	32.51667	-98.05	19930512	9999	9999	0	0	0
GHCND:USC00415243	LIPAN TX US	283.5	32.51667	-98.05	19930513	9999	9999	0	0	0
GHCND:USC00415243	LIPAN TX US	283.5	32.51667	-98.05	19930514	9999	9999	0	0	0
GHCND:USC00415243	LIPAN TX US	283.5	32.51667	-98.05	19930515	9999	9999	0	0	0
GHCND:USC00415243	LIPAN TX US	283.5	32.51667	-98.05	19930516	9999	9999	0	0	0
GHCND:USC00415243	LIPAN TX US	283.5	32.51667	-98.05	19930517	9999	9999	0	0	0
GHCND:USC00415243	LIPAN TX US	283.5	32.51667	-98.05	19930518	9999	9999	0	0	0
GHCND:USC00415243	LIPAN TX US	283.5	32.51667	-98.05	19930519	9999	9999	0	0	0
GHCND:USC00415243	LIPAN TX US	283.5	32.51667	-98.05	19930520	9999	9999	0	0	0
GHCND:USC00415243	LIPAN TX US	283.5	32.51667	-98.05	19930521	9999	9999	0	0	0
GHCND:USC00415243	LIPAN TX US	283.5	32.51667	-98.05	19930522	9999	9999	0	0	0
GHCND:USC00415243	LIPAN TX US	283.5	32.51667	-98.05	19930523	9999	9999	178	0	0
GHCND:USC00415243	LIPAN TX US	283.5	32.51667	-98.05	19930524	9999	9999	0	0	0
GHCND:USC00415243	LIPAN TX US	283.5	32.51667	-98.05	19930525	9999	9999	0	0	0
GHCND:USC00415243	LIPAN TX US	283.5	32.51667	-98.05	19930526	9999	9999	0	0	0
GHCND:USC00415243	LIPAN TX US	283.5	32.51667	-98.05	19930527	9999	9999	0	0	0
GHCND:USC00415243	LIPAN TX US	283.5	32.51667	-98.05	19930528	9999	9999	0	0	0
GHCND:USC00415243	LIPAN TX US	283.5	32.51667	-98.05	19930529	9999	9999	0	0	0
GHCND:USC00415243	LIPAN TX US	283.5	32.51667	-98.05	19930530	9999	9999	0	0	0
GHCND:USC00415243	LIPAN TX US	283.5	32.51667	-98.05	19930531	9999	9999	0	0	0
GHCND:USC00415243	LIPAN TX US	283.5	32.51667	-98.05	19930601	9999	9999	0	0	0
GHCND:USC00415243	LIPAN TX US	283.5	32.51667	-98.05	19930602	9999	9999	0	0	0
GHCND:USC00415243	LIPAN TX US	283.5	32.51667	-98.05	19930603	9999	9999	0	0	0
GHCND:USC00415243	LIPAN TX US	283.5	32.51667	-98.05	19930604	9999	9999	0	0	0
GHCND:USC00415243	LIPAN TX US	283.5	32.51667	-98.05	19930605	9999	9999	0	0	0
GHCND:USC00415243	LIPAN TX US	283.5	32.51667	-98.05	19930606	9999	9999	0	0	0



STATION	STATION_NAME	ELEVATION	LATITUDE	LONGITUDE	DATE	DAPR	MDPR	PRCP	SNOW	SNWD
GHCND:USC00415243	LIPAN TX US	283.5	32.51667	-98.05	19930607	9999	9999	0	0	0
GHCND:USC00415243	LIPAN TX US	283.5	32.51667	-98.05	19930608	9999	9999	0	0	0
GHCND:USC00415243	LIPAN TX US	283.5	32.51667	-98.05	19930609	9999	9999	102	0	0
GHCND:USC00415243	LIPAN TX US	283.5	32.51667	-98.05	19930610	9999	9999	254	0	0
GHCND:USC00415243	LIPAN TX US	283.5	32.51667	-98.05	19930611	9999	9999	0	0	0
GHCND:USC00415243	LIPAN TX US	283.5	32.51667	-98.05	19930612	9999	9999	0	0	0
GHCND:USC00415243	LIPAN TX US	283.5	32.51667	-98.05	19930613	9999	9999	0	0	0
GHCND:USC00415243	LIPAN TX US	283.5	32.51667	-98.05	19930614	9999	9999	0	0	0
GHCND:USC00415243	LIPAN TX US	283.5	32.51667	-98.05	19930615	9999	9999	0	0	0
GHCND:USC00415243	LIPAN TX US	283.5	32.51667	-98.05	19930616	9999	9999	0	0	0
GHCND:USC00415243	LIPAN TX US	283.5	32.51667	-98.05	19930617	9999	9999	0	0	0
GHCND:USC00415243	LIPAN TX US	283.5	32.51667	-98.05	19930618	9999	9999	0	0	0
GHCND:USC00415243	LIPAN TX US	283.5	32.51667	-98.05	19930619	9999	9999	0	0	0
GHCND:USC00415243	LIPAN TX US	283.5	32.51667	-98.05	19930620	9999	9999	0	0	0
GHCND:USC00415243	LIPAN TX US	283.5	32.51667	-98.05	19930621	9999	9999	0	0	0
GHCND:USC00415243	LIPAN TX US	283.5	32.51667	-98.05	19930622	9999	9999	0	0	0
GHCND:USC00415243	LIPAN TX US	283.5	32.51667	-98.05	19930623	9999	9999	0	0	0
GHCND:USC00415243	LIPAN TX US	283.5	32.51667	-98.05	19930624	9999	9999	0	0	0
GHCND:USC00415243	LIPAN TX US	283.5	32.51667	-98.05	19930625	9999	9999	51	0	0
GHCND:USC00415243	LIPAN TX US	283.5	32.51667	-98.05	19930626	9999	9999	0	0	0
GHCND:USC00415243	LIPAN TX US	283.5	32.51667	-98.05	19930627	9999	9999	0	0	0
GHCND:USC00415243	LIPAN TX US	283.5	32.51667	-98.05	19930628	9999	9999	0	0	0
GHCND:USC00415243	LIPAN TX US	283.5	32.51667	-98.05	19930629	9999	9999	0	0	0
GHCND:USC00415243	LIPAN TX US	283.5	32.51667	-98.05	19930630	9999	9999	0	0	0
GHCND:USC00415243	LIPAN TX US	283.5	32.51667	-98.05	19930701	9999	9999	0	0	0
GHCND:USC00415243	LIPAN TX US	283.5	32.51667	-98.05	19930702	9999	9999	0	0	0
GHCND:USC00415243	LIPAN TX US	283.5	32.51667	-98.05	19930703	9999	9999	0	0	0
GHCND:USC00415243	LIPAN TX US	283.5	32.51667	-98.05	19930704	9999	9999	0	0	0
GHCND:USC00415243	LIPAN TX US	283.5	32.51667	-98.05	19930705	9999	9999	0	0	0
GHCND:USC00415243	LIPAN TX US	283.5	32.51667	-98.05	19930706	9999	9999	0	0	0
GHCND:USC00415243	LIPAN TX US	283.5	32.51667	-98.05	19930707	9999	9999	0	0	0
GHCND:USC00415243	LIPAN TX US	283.5	32.51667	-98.05	19930708	9999	9999	0	0	0
GHCND:USC00415243	LIPAN TX US	283.5	32.51667	-98.05	19930709	9999	9999	0	0	0
GHCND:USC00415243	LIPAN TX US	283.5	32.51667	-98.05	19930710	9999	9999	0	0	0
GHCND:USC00415243	LIPAN TX US	283.5	32.51667	-98.05	19930711	9999	9999	0	0	0
GHCND:USC00415243	LIPAN TX US	283.5	32.51667	-98.05	19930712	9999	9999	0	0	0
GHCND:USC00415243	LIPAN TX US	283.5	32.51667	-98.05	19930713	9999	9999	0	0	0
GHCND:USC00415243	LIPAN TX US	283.5	32.51667	-98.05	19930714	9999	9999	0	0	0
GHCND:USC00415243	LIPAN TX US	283.5	32.51667	-98.05	19930715	9999	9999	0	0	0
GHCND:USC00415243	LIPAN TX US	283.5	32.51667	-98.05	19930716	9999	9999	0	0	0
GHCND:USC00415243	LIPAN TX US	283.5	32.51667	-98.05	19930717	9999	9999	0	0	0

STATION	STATION_NAME	ELEVATION	LATITUDE	LONGITUDE	DATE	DAPR	MDPR	PRCP	SNOW	SNWD
GHCND:USC00415243	LIPAN TX US	283.5	32.51667	-98.05	19930718	9999	9999	0	0	0
GHCND:USC00415243	LIPAN TX US	283.5	32.51667	-98.05	19930719	9999	9999	0	0	0
GHCND:USC00415243	LIPAN TX US	283.5	32.51667	-98.05	19930720	9999	9999	0	0	0
GHCND:USC00415243	LIPAN TX US	283.5	32.51667	-98.05	19930721	9999	9999	0	0	0
GHCND:USC00415243	LIPAN TX US	283.5	32.51667	-98.05	19930722	9999	9999	0	0	0
GHCND:USC00415243	LIPAN TX US	283.5	32.51667	-98.05	19930723	9999	9999	0	0	0
GHCND:USC00415243	LIPAN TX US	283.5	32.51667	-98.05	19930724	9999	9999	0	0	0
GHCND:USC00415243	LIPAN TX US	283.5	32.51667	-98.05	19930725	9999	9999	0	0	0
GHCND:USC00415243	LIPAN TX US	283.5	32.51667	-98.05	19930726	9999	9999	0	0	0
GHCND:USC00415243	LIPAN TX US	283.5	32.51667	-98.05	19930727	9999	9999	0	0	0
GHCND:USC00415243	LIPAN TX US	283.5	32.51667	-98.05	19930728	9999	9999	0	0	0
GHCND:USC00415243	LIPAN TX US	283.5	32.51667	-98.05	19930729	9999	9999	0	0	0
GHCND:USC00415243	LIPAN TX US	283.5	32.51667	-98.05	19930730	9999	9999	0	0	0
GHCND:USC00415243	LIPAN TX US	283.5	32.51667	-98.05	19930731	9999	9999	0	0	0
GHCND:USC00415243	LIPAN TX US	283.5	32.51667	-98.05	19930801	9999	9999	0	0	0
GHCND:USC00415243	LIPAN TX US	283.5	32.51667	-98.05	19930802	9999	9999	0	0	0
GHCND:USC00415243	LIPAN TX US	283.5	32.51667	-98.05	19930803	9999	9999	0	0	0
GHCND:USC00415243	LIPAN TX US	283.5	32.51667	-98.05	19930804	9999	9999	0	0	0
GHCND:USC00415243	LIPAN TX US	283.5	32.51667	-98.05	19930805	9999	9999	0	0	0
GHCND:USC00415243	LIPAN TX US	283.5	32.51667	-98.05	19930806	9999	9999	0	0	0
GHCND:USC00415243	LIPAN TX US	283.5	32.51667	-98.05	19930807	9999	9999	0	0	0
GHCND:USC00415243	LIPAN TX US	283.5	32.51667	-98.05	19930808	9999	9999	0	0	0
GHCND:USC00415243	LIPAN TX US	283.5	32.51667	-98.05	19930809	9999	9999	0	0	0
GHCND:USC00415243	LIPAN TX US	283.5	32.51667	-98.05	19930810	9999	9999	0	0	0
GHCND:USC00415243	LIPAN TX US	283.5	32.51667	-98.05	19930811	9999	9999	0	0	0
GHCND:USC00415243	LIPAN TX US	283.5	32.51667	-98.05	19930812	9999	9999	0	0	0
GHCND:USC00415243	LIPAN TX US	283.5	32.51667	-98.05	19930813	9999	9999	0	0	0
GHCND:USC00415243	LIPAN TX US	283.5	32.51667	-98.05	19930814	9999	9999	0	0	0
GHCND:USC00415243	LIPAN TX US	283.5	32.51667	-98.05	19930815	9999	9999	0	0	0
GHCND:USC00415243	LIPAN TX US	283.5	32.51667	-98.05	19930816	9999	9999	0	0	0
GHCND:USC00415243	LIPAN TX US	283.5	32.51667	-98.05	19930817	9999	9999	0	0	0
GHCND:USC00415243	LIPAN TX US	283.5	32.51667	-98.05	19930818	9999	9999	0	0	0
GHCND:USC00415243	LIPAN TX US	283.5	32.51667	-98.05	19930819	9999	9999	0	0	0
GHCND:USC00415243	LIPAN TX US	283.5	32.51667	-98.05	19930820	9999	9999	0	0	0
GHCND:USC00415243	LIPAN TX US	283.5	32.51667	-98.05	19930821	9999	9999	51	0	0
GHCND:USC00415243	LIPAN TX US	283.5	32.51667	-98.05	19930822	9999	9999	76	0	0
GHCND:USC00415243	LIPAN TX US	283.5	32.51667	-98.05	19930823	9999	9999	0	0	0
GHCND:USC00415243	LIPAN TX US	283.5	32.51667	-98.05	19930824	9999	9999	0	0	0
GHCND:USC00415243	LIPAN TX US	283.5	32.51667	-98.05	19930825	9999	9999	0	0	0
GHCND:USC00415243	LIPAN TX US	283.5	32.51667	-98.05	19930826	9999	9999	0	0	0
GHCND:USC00415243	LIPAN TX US	283.5	32.51667	-98.05	19930827	9999	9999	0	0	0

STATION	STATION_NAME	ELEVATION	LATITUDE	LONGITUDE	DATE	DAPR	MDPR	PRCP	SNOW	SNWD
GHCND:USC00415243	LIPAN TX US	283.5	32.51667	-98.05	19930828	9999	9999	0	0	0
GHCND:USC00415243	LIPAN TX US	283.5	32.51667	-98.05	19930829	9999	9999	0	0	0
GHCND:USC00415243	LIPAN TX US	283.5	32.51667	-98.05	19930830	9999	9999	0	0	0
GHCND:USC00415243	LIPAN TX US	283.5	32.51667	-98.05	19930831	9999	9999	0	0	0
GHCND:USC00415243	LIPAN TX US	283.5	32.51667	-98.05	19930901	9999	9999	0	0	0
GHCND:USC00415243	LIPAN TX US	283.5	32.51667	-98.05	19930902	9999	9999	0	0	0
GHCND:USC00415243	LIPAN TX US	283.5	32.51667	-98.05	19930903	9999	9999	0	0	0
GHCND:USC00415243	LIPAN TX US	283.5	32.51667	-98.05	19930904	9999	9999	0	0	0
GHCND:USC00415243	LIPAN TX US	283.5	32.51667	-98.05	19930905	9999	9999	0	0	0
GHCND:USC00415243	LIPAN TX US	283.5	32.51667	-98.05	19930906	9999	9999	0	0	0
GHCND:USC00415243	LIPAN TX US	283.5	32.51667	-98.05	19930907	9999	9999	0	0	0
GHCND:USC00415243	LIPAN TX US	283.5	32.51667	-98.05	19930908	9999	9999	0	0	0
GHCND:USC00415243	LIPAN TX US	283.5	32.51667	-98.05	19930909	9999	9999	0	0	0
GHCND:USC00415243	LIPAN TX US	283.5	32.51667	-98.05	19930910	9999	9999	0	0	0
GHCND:USC00415243	LIPAN TX US	283.5	32.51667	-98.05	19930911	9999	9999	0	0	0
GHCND:USC00415243	LIPAN TX US	283.5	32.51667	-98.05	19930912	9999	9999	0	0	0
GHCND:USC00415243	LIPAN TX US	283.5	32.51667	-98.05	19930913	9999	9999	152	0	0
GHCND:USC00415243	LIPAN TX US	283.5	32.51667	-98.05	19930914	9999	9999	254	0	0
GHCND:USC00415243	LIPAN TX US	283.5	32.51667	-98.05	19930915	9999	9999	0	0	0
GHCND:USC00415243	LIPAN TX US	283.5	32.51667	-98.05	19930916	9999	9999	0	0	0
GHCND:USC00415243	LIPAN TX US	283.5	32.51667	-98.05	19930917	9999	9999	0	0	0
GHCND:USC00415243	LIPAN TX US	283.5	32.51667	-98.05	19930918	9999	9999	0	0	0
GHCND:USC00415243	LIPAN TX US	283.5	32.51667	-98.05	19930919	9999	9999	0	0	0
GHCND:USC00415243	LIPAN TX US	283.5	32.51667	-98.05	19930920	9999	9999	0	0	0
GHCND:USC00415243	LIPAN TX US	283.5	32.51667	-98.05	19930921	9999	9999	0	0	0
GHCND:USC00415243	LIPAN TX US	283.5	32.51667	-98.05	19930922	9999	9999	0	0	0
GHCND:USC00415243	LIPAN TX US	283.5	32.51667	-98.05	19930923	9999	9999	0	0	0
GHCND:USC00415243	LIPAN TX US	283.5	32.51667	-98.05	19930924	9999	9999	0	0	0
GHCND:USC00415243	LIPAN TX US	283.5	32.51667	-98.05	19930925	9999	9999	0	0	0
GHCND:USC00415243	LIPAN TX US	283.5	32.51667	-98.05	19930926	9999	9999	152	0	0
GHCND:USC00415243	LIPAN TX US	283.5	32.51667	-98.05	19930927	9999	9999	0	0	0
GHCND:USC00415243	LIPAN TX US	283.5	32.51667	-98.05	19930928	9999	9999	0	0	0
GHCND:USC00415243	LIPAN TX US	283.5	32.51667	-98.05	19930929	9999	9999	0	0	0
GHCND:USC00415243	LIPAN TX US	283.5	32.51667	-98.05	19930930	9999	9999	0	0	0
GHCND:USC00415243	LIPAN TX US	283.5	32.51667	-98.05	19931001	9999	9999	0	0	0
GHCND:USC00415243	LIPAN TX US	283.5	32.51667	-98.05	19931002	9999	9999	203	0	0
GHCND:USC00415243	LIPAN TX US	283.5	32.51667	-98.05	19931003	9999	9999	0	0	0
GHCND:USC00415243	LIPAN TX US	283.5	32.51667	-98.05	19931004	9999	9999	0	0	0
GHCND:USC00415243	LIPAN TX US	283.5	32.51667	-98.05	19931005	9999	9999	0	0	0
GHCND:USC00415243	LIPAN TX US	283.5	32.51667	-98.05	19931006	9999	9999	0	0	0
GHCND:USC00415243	LIPAN TX US	283.5	32.51667	-98.05	19931007	9999	9999	0	0	0

STATION	STATION_NAME	ELEVATION	LATITUDE	LONGITUDE	DATE	DAPR	MDPR	PRCP	SNOW	SNWD
GHCND:USC00415243	LIPAN TX US	283.5	32.51667	-98.05	19931008	9999	9999	0	0	0
GHCND:USC00415243	LIPAN TX US	283.5	32.51667	-98.05	19931009	9999	9999	0	0	0
GHCND:USC00415243	LIPAN TX US	283.5	32.51667	-98.05	19931010	9999	9999	0	0	0
GHCND:USC00415243	LIPAN TX US	283.5	32.51667	-98.05	19931011	9999	9999	0	0	0
GHCND:USC00415243	LIPAN TX US	283.5	32.51667	-98.05	19931012	9999	9999	0	0	0
GHCND:USC00415243	LIPAN TX US	283.5	32.51667	-98.05	19931013	9999	9999	0	0	0
GHCND:USC00415243	LIPAN TX US	283.5	32.51667	-98.05	19931014	9999	9999	254	0	0
GHCND:USC00415243	LIPAN TX US	283.5	32.51667	-98.05	19931015	9999	9999	0	0	0
GHCND:USC00415243	LIPAN TX US	283.5	32.51667	-98.05	19931016	9999	9999	0	0	0
GHCND:USC00415243	LIPAN TX US	283.5	32.51667	-98.05	19931017	9999	9999	0	0	0
GHCND:USC00415243	LIPAN TX US	283.5	32.51667	-98.05	19931018	9999	9999	229	0	0
GHCND:USC00415243	LIPAN TX US	283.5	32.51667	-98.05	19931019	9999	9999	508	0	0
GHCND:USC00415243	LIPAN TX US	283.5	32.51667	-98.05	19931020	9999	9999	0	0	0
GHCND:USC00415243	LIPAN TX US	283.5	32.51667	-98.05	19931021	9999	9999	0	0	0
GHCND:USC00415243	LIPAN TX US	283.5	32.51667	-98.05	19931022	9999	9999	0	0	0
GHCND:USC00415243	LIPAN TX US	283.5	32.51667	-98.05	19931023	9999	9999	0	0	0
GHCND:USC00415243	LIPAN TX US	283.5	32.51667	-98.05	19931024	9999	9999	0	0	0
GHCND:USC00415243	LIPAN TX US	283.5	32.51667	-98.05	19931025	9999	9999	0	0	0
GHCND:USC00415243	LIPAN TX US	283.5	32.51667	-98.05	19931026	9999	9999	0	0	0
GHCND:USC00415243	LIPAN TX US	283.5	32.51667	-98.05	19931027	9999	9999	0	0	0
GHCND:USC00415243	LIPAN TX US	283.5	32.51667	-98.05	19931028	9999	9999	0	0	0
GHCND:USC00415243	LIPAN TX US	283.5	32.51667	-98.05	19931029	9999	9999	0	0	0
GHCND:USC00415243	LIPAN TX US	283.5	32.51667	-98.05	19931030	9999	9999	0	0	0
GHCND:USC00415243	LIPAN TX US	283.5	32.51667	-98.05	19931031	9999	9999	0	0	0
GHCND:USC00415243	LIPAN TX US	283.5	32.51667	-98.05	19931101	9999	9999	0	0	0
GHCND:USC00415243	LIPAN TX US	283.5	32.51667	-98.05	19931102	9999	9999	0	0	0
GHCND:USC00415243	LIPAN TX US	283.5	32.51667	-98.05	19931103	9999	9999	0	0	0
GHCND:USC00415243	LIPAN TX US	283.5	32.51667	-98.05	19931104	9999	9999	0	0	0
GHCND:USC00415243	LIPAN TX US	283.5	32.51667	-98.05	19931105	9999	9999	0	0	0
GHCND:USC00415243	LIPAN TX US	283.5	32.51667	-98.05	19931106	9999	9999	0	0	0
GHCND:USC00415243	LIPAN TX US	283.5	32.51667	-98.05	19931107	9999	9999	0	0	0
GHCND:USC00415243	LIPAN TX US	283.5	32.51667	-98.05	19931108	9999	9999	0	0	0
GHCND:USC00415243	LIPAN TX US	283.5	32.51667	-98.05	19931109	9999	9999	0	0	0
GHCND:USC00415243	LIPAN TX US	283.5	32.51667	-98.05	19931110	9999	9999	0	0	0
GHCND:USC00415243	LIPAN TX US	283.5	32.51667	-98.05	19931111	9999	9999	0	0	0
GHCND:USC00415243	LIPAN TX US	283.5	32.51667	-98.05	19931112	9999	9999	0	0	0
GHCND:USC00415243	LIPAN TX US	283.5	32.51667	-98.05	19931113	9999	9999	0	0	0
GHCND:USC00415243	LIPAN TX US	283.5	32.51667	-98.05	19931114	9999	9999	0	0	0
GHCND:USC00415243	LIPAN TX US	283.5	32.51667	-98.05	19931115	9999	9999	127	0	0
GHCND:USC00415243	LIPAN TX US	283.5	32.51667	-98.05	19931116	9999	9999	254	0	0
GHCND:USC00415243	LIPAN TX US	283.5	32.51667	-98.05	19931117	9999	9999	0	0	0

STATION	STATION_NAME	ELEVATION	LATITUDE	LONGITUDE	DATE	DAPR	MDPR	PRCP	SNOW	SNWD
GHCND:USC00415243	LIPAN TX US	283.5	32.51667	-98.05	19931118	9999	9999	0	0	0
GHCND:USC00415243	LIPAN TX US	283.5	32.51667	-98.05	19931119	9999	9999	0	0	0
GHCND:USC00415243	LIPAN TX US	283.5	32.51667	-98.05	19931120	9999	9999	0	0	0
GHCND:USC00415243	LIPAN TX US	283.5	32.51667	-98.05	19931121	9999	9999	0	0	0
GHCND:USC00415243	LIPAN TX US	283.5	32.51667	-98.05	19931122	9999	9999	0	0	0
GHCND:USC00415243	LIPAN TX US	283.5	32.51667	-98.05	19931123	9999	9999	0	0	0
GHCND:USC00415243	LIPAN TX US	283.5	32.51667	-98.05	19931124	9999	9999	0	0	0
GHCND:USC00415243	LIPAN TX US	283.5	32.51667	-98.05	19931125	9999	9999	9999	25	9999
GHCND:USC00415243	LIPAN TX US	283.5	32.51667	-98.05	19931126	9999	9999	0	0	9999
GHCND:USC00415243	LIPAN TX US	283.5	32.51667	-98.05	19931127	9999	9999	0	0	0
GHCND:USC00415243	LIPAN TX US	283.5	32.51667	-98.05	19931128	9999	9999	0	0	0
GHCND:USC00415243	LIPAN TX US	283.5	32.51667	-98.05	19931129	9999	9999	0	0	0
GHCND:USC00415243	LIPAN TX US	283.5	32.51667	-98.05	19931130	9999	9999	0	0	0
GHCND:USC00415243	LIPAN TX US	283.5	32.51667	-98.05	19931201	9999	9999	0	0	0
GHCND:USC00415243	LIPAN TX US	283.5	32.51667	-98.05	19931202	9999	9999	0	0	0
GHCND:USC00415243	LIPAN TX US	283.5	32.51667	-98.05	19931203	9999	9999	254	0	0
GHCND:USC00415243	LIPAN TX US	283.5	32.51667	-98.05	19931204	9999	9999	0	0	0
GHCND:USC00415243	LIPAN TX US	283.5	32.51667	-98.05	19931205	9999	9999	0	0	0
GHCND:USC00415243	LIPAN TX US	283.5	32.51667	-98.05	19931206	9999	9999	0	0	0
GHCND:USC00415243	LIPAN TX US	283.5	32.51667	-98.05	19931207	9999	9999	0	0	0
GHCND:USC00415243	LIPAN TX US	283.5	32.51667	-98.05	19931208	9999	9999	0	0	0
GHCND:USC00415243	LIPAN TX US	283.5	32.51667	-98.05	19931209	9999	9999	0	0	0
GHCND:USC00415243	LIPAN TX US	283.5	32.51667	-98.05	19931210	9999	9999	0	0	0
GHCND:USC00415243	LIPAN TX US	283.5	32.51667	-98.05	19931211	9999	9999	0	0	0
GHCND:USC00415243	LIPAN TX US	283.5	32.51667	-98.05	19931212	9999	9999	127	0	0
GHCND:USC00415243	LIPAN TX US	283.5	32.51667	-98.05	19931213	9999	9999	0	0	0
GHCND:USC00415243	LIPAN TX US	283.5	32.51667	-98.05	19931214	9999	9999	0	0	0
GHCND:USC00415243	LIPAN TX US	283.5	32.51667	-98.05	19931215	9999	9999	0	0	0
GHCND:USC00415243	LIPAN TX US	283.5	32.51667	-98.05	19931216	9999	9999	0	0	0
GHCND:USC00415243	LIPAN TX US	283.5	32.51667	-98.05	19931217	9999	9999	0	0	0
GHCND:USC00415243	LIPAN TX US	283.5	32.51667	-98.05	19931218	9999	9999	0	0	0
GHCND:USC00415243	LIPAN TX US	283.5	32.51667	-98.05	19931219	9999	9999	0	0	0
GHCND:USC00415243	LIPAN TX US	283.5	32.51667	-98.05	19931220	9999	9999	0	0	0
GHCND:USC00415243	LIPAN TX US	283.5	32.51667	-98.05	19931221	9999	9999	0	0	0
GHCND:USC00415243	LIPAN TX US	283.5	32.51667	-98.05	19931222	9999	9999	254	9999	9999
GHCND:USC00415243	LIPAN TX US	283.5	32.51667	-98.05	19931223	9999	9999	0	0	0
GHCND:USC00415243	LIPAN TX US	283.5	32.51667	-98.05	19931224	9999	9999	0	0	0
GHCND:USC00415243	LIPAN TX US	283.5	32.51667	-98.05	19931225	9999	9999	0	0	0
GHCND:USC00415243	LIPAN TX US	283.5	32.51667	-98.05	19931226	9999	9999	0	0	0
GHCND:USC00415243	LIPAN TX US	283.5	32.51667	-98.05	19931227	9999	9999	0	0	0
GHCND:USC00415243	LIPAN TX US	283.5	32.51667	-98.05	19931228	9999	9999	0	0	0



STATION	STATION_NAME	ELEVATION	LATITUDE	LONGITUDE	DATE	DAPR	MDPR	PRCP	SNOW	SNWD
GHCND:USC00415243	LIPAN TX US	283.5	32.51667	-98.05	19940208	9999	9999	0	0	0
GHCND:USC00415243	LIPAN TX US	283.5	32.51667	-98.05	19940209	9999	9999	0	0	0
GHCND:USC00415243	LIPAN TX US	283.5	32.51667	-98.05	19940210	9999	9999	0	0	0
GHCND:USC00415243	LIPAN TX US	283.5	32.51667	-98.05	19940211	9999	9999	0	0	0
GHCND:USC00415243	LIPAN TX US	283.5	32.51667	-98.05	19940212	9999	9999	0	0	0
GHCND:USC00415243	LIPAN TX US	283.5	32.51667	-98.05	19940213	9999	9999	0	0	0
GHCND:USC00415243	LIPAN TX US	283.5	32.51667	-98.05	19940214	9999	9999	0	0	0
GHCND:USC00415243	LIPAN TX US	283.5	32.51667	-98.05	19940215	9999	9999	0	0	0
GHCND:USC00415243	LIPAN TX US	283.5	32.51667	-98.05	19940216	9999	9999	0	0	0
GHCND:USC00415243	LIPAN TX US	283.5	32.51667	-98.05	19940217	9999	9999	0	0	0
GHCND:USC00415243	LIPAN TX US	283.5	32.51667	-98.05	19940218	9999	9999	0	0	0
GHCND:USC00415243	LIPAN TX US	283.5	32.51667	-98.05	19940219	9999	9999	0	0	0
GHCND:USC00415243	LIPAN TX US	283.5	32.51667	-98.05	19940220	9999	9999	0	0	0
GHCND:USC00415243	LIPAN TX US	283.5	32.51667	-98.05	19940221	9999	9999	0	0	0
GHCND:USC00415243	LIPAN TX US	283.5	32.51667	-98.05	19940222	9999	9999	381	0	0
GHCND:USC00415243	LIPAN TX US	283.5	32.51667	-98.05	19940223	9999	9999	0	0	0
GHCND:USC00415243	LIPAN TX US	283.5	32.51667	-98.05	19940224	9999	9999	0	0	0
GHCND:USC00415243	LIPAN TX US	283.5	32.51667	-98.05	19940225	9999	9999	0	0	0
GHCND:USC00415243	LIPAN TX US	283.5	32.51667	-98.05	19940226	9999	9999	0	0	0
GHCND:USC00415243	LIPAN TX US	283.5	32.51667	-98.05	19940227	9999	9999	0	0	0
GHCND:USC00415243	LIPAN TX US	283.5	32.51667	-98.05	19940228	9999	9999	0	0	0
GHCND:USC00415243	LIPAN TX US	283.5	32.51667	-98.05	19940301	9999	9999	127	0	0
GHCND:USC00415243	LIPAN TX US	283.5	32.51667	-98.05	19940302	9999	9999	0	0	0
GHCND:USC00415243	LIPAN TX US	283.5	32.51667	-98.05	19940303	9999	9999	0	0	0
GHCND:USC00415243	LIPAN TX US	283.5	32.51667	-98.05	19940304	9999	9999	0	0	0
GHCND:USC00415243	LIPAN TX US	283.5	32.51667	-98.05	19940305	9999	9999	0	0	0
GHCND:USC00415243	LIPAN TX US	283.5	32.51667	-98.05	19940306	9999	9999	0	0	0
GHCND:USC00415243	LIPAN TX US	283.5	32.51667	-98.05	19940307	9999	9999	0	0	0
GHCND:USC00415243	LIPAN TX US	283.5	32.51667	-98.05	19940308	9999	9999	0	0	0
GHCND:USC00415243	LIPAN TX US	283.5	32.51667	-98.05	19940309	9999	9999	0	0	0
GHCND:USC00415243	LIPAN TX US	283.5	32.51667	-98.05	19940310	9999	9999	0	0	0
GHCND:USC00415243	LIPAN TX US	283.5	32.51667	-98.05	19940311	9999	9999	102	0	0
GHCND:USC00415243	LIPAN TX US	283.5	32.51667	-98.05	19940312	9999	9999	0	0	0
GHCND:USC00415243	LIPAN TX US	283.5	32.51667	-98.05	19940313	9999	9999	0	0	0
GHCND:USC00415243	LIPAN TX US	283.5	32.51667	-98.05	19940314	9999	9999	0	0	0
GHCND:USC00415243	LIPAN TX US	283.5	32.51667	-98.05	19940315	9999	9999	0	0	0
GHCND:USC00415243	LIPAN TX US	283.5	32.51667	-98.05	19940316	9999	9999	0	0	0
GHCND:USC00415243	LIPAN TX US	283.5	32.51667	-98.05	19940317	9999	9999	0	0	0
GHCND:USC00415243	LIPAN TX US	283.5	32.51667	-98.05	19940318	9999	9999	0	0	0
GHCND:USC00415243	LIPAN TX US	283.5	32.51667	-98.05	19940319	9999	9999	0	0	0
GHCND:USC00415243	LIPAN TX US	283.5	32.51667	-98.05	19940320	9999	9999	0	0	0

STATION	STATION_NAME	ELEVATION	LATITUDE	LONGITUDE	DATE	DAPR	MDPR	PRCP	SNOW	SNWD
GHCND:USC00415243	LIPAN TX US	283.5	32.51667	-98.05	19940321	9999	9999	0	0	0
GHCND:USC00415243	LIPAN TX US	283.5	32.51667	-98.05	19940322	9999	9999	0	0	0
GHCND:USC00415243	LIPAN TX US	283.5	32.51667	-98.05	19940323	9999	9999	0	0	0
GHCND:USC00415243	LIPAN TX US	283.5	32.51667	-98.05	19940324	9999	9999	0	0	0
GHCND:USC00415243	LIPAN TX US	283.5	32.51667	-98.05	19940325	9999	9999	0	0	0
GHCND:USC00415243	LIPAN TX US	283.5	32.51667	-98.05	19940326	9999	9999	254	0	0
GHCND:USC00415243	LIPAN TX US	283.5	32.51667	-98.05	19940327	9999	9999	0	0	0
GHCND:USC00415243	LIPAN TX US	283.5	32.51667	-98.05	19940328	9999	9999	0	0	0
GHCND:USC00415243	LIPAN TX US	283.5	32.51667	-98.05	19940329	9999	9999	0	0	0
GHCND:USC00415243	LIPAN TX US	283.5	32.51667	-98.05	19940330	9999	9999	0	0	0
GHCND:USC00415243	LIPAN TX US	283.5	32.51667	-98.05	19940331	9999	9999	0	0	0
GHCND:USC00415243	LIPAN TX US	283.5	32.51667	-98.05	19940401	9999	9999	0	0	0
GHCND:USC00415243	LIPAN TX US	283.5	32.51667	-98.05	19940402	9999	9999	127	0	0
GHCND:USC00415243	LIPAN TX US	283.5	32.51667	-98.05	19940403	9999	9999	0	0	0
GHCND:USC00415243	LIPAN TX US	283.5	32.51667	-98.05	19940404	9999	9999	0	0	0
GHCND:USC00415243	LIPAN TX US	283.5	32.51667	-98.05	19940405	9999	9999	0	0	0
GHCND:USC00415243	LIPAN TX US	283.5	32.51667	-98.05	19940406	9999	9999	0	0	0
GHCND:USC00415243	LIPAN TX US	283.5	32.51667	-98.05	19940407	9999	9999	0	0	0
GHCND:USC00415243	LIPAN TX US	283.5	32.51667	-98.05	19940408	9999	9999	0	0	0
GHCND:USC00415243	LIPAN TX US	283.5	32.51667	-98.05	19940409	9999	9999	0	0	0
GHCND:USC00415243	LIPAN TX US	283.5	32.51667	-98.05	19940410	9999	9999	0	0	0
GHCND:USC00415243	LIPAN TX US	283.5	32.51667	-98.05	19940411	9999	9999	0	0	0
GHCND:USC00415243	LIPAN TX US	283.5	32.51667	-98.05	19940412	9999	9999	0	0	0
GHCND:USC00415243	LIPAN TX US	283.5	32.51667	-98.05	19940413	9999	9999	0	0	0
GHCND:USC00415243	LIPAN TX US	283.5	32.51667	-98.05	19940414	9999	9999	0	0	0
GHCND:USC00415243	LIPAN TX US	283.5	32.51667	-98.05	19940415	9999	9999	0	0	0
GHCND:USC00415243	LIPAN TX US	283.5	32.51667	-98.05	19940416	9999	9999	0	0	0
GHCND:USC00415243	LIPAN TX US	283.5	32.51667	-98.05	19940417	9999	9999	0	0	0
GHCND:USC00415243	LIPAN TX US	283.5	32.51667	-98.05	19940418	9999	9999	0	0	0
GHCND:USC00415243	LIPAN TX US	283.5	32.51667	-98.05	19940419	9999	9999	0	0	0
GHCND:USC00415243	LIPAN TX US	283.5	32.51667	-98.05	19940420	9999	9999	0	0	0
GHCND:USC00415243	LIPAN TX US	283.5	32.51667	-98.05	19940421	9999	9999	0	0	0
GHCND:USC00415243	LIPAN TX US	283.5	32.51667	-98.05	19940422	9999	9999	0	0	0
GHCND:USC00415243	LIPAN TX US	283.5	32.51667	-98.05	19940423	9999	9999	0	0	0
GHCND:USC00415243	LIPAN TX US	283.5	32.51667	-98.05	19940424	9999	9999	0	0	0
GHCND:USC00415243	LIPAN TX US	283.5	32.51667	-98.05	19940425	9999	9999	0	0	0
GHCND:USC00415243	LIPAN TX US	283.5	32.51667	-98.05	19940426	9999	9999	127	0	0
GHCND:USC00415243	LIPAN TX US	283.5	32.51667	-98.05	19940427	9999	9999	0	0	0
GHCND:USC00415243	LIPAN TX US	283.5	32.51667	-98.05	19940428	9999	9999	152	0	0
GHCND:USC00415243	LIPAN TX US	283.5	32.51667	-98.05	19940429	9999	9999	0	0	0
GHCND:USC00415243	LIPAN TX US	283.5	32.51667	-98.05	19940430	9999	9999	51	0	0



STATION	STATION_NAME	ELEVATION	LATITUDE	LONGITUDE	DATE	DAPR	MDPR	PRCP	SNOW	SNWD
GHCND:USC00415243	LIPAN TX US	283.5	32.51667	-98.05	19940501	9999	9999	0	0	0
GHCND:USC00415243	LIPAN TX US	283.5	32.51667	-98.05	19940502	9999	9999	0	0	0
GHCND:USC00415243	LIPAN TX US	283.5	32.51667	-98.05	19940503	9999	9999	0	0	0
GHCND:USC00415243	LIPAN TX US	283.5	32.51667	-98.05	19940504	9999	9999	0	0	0
GHCND:USC00415243	LIPAN TX US	283.5	32.51667	-98.05	19940505	9999	9999	0	0	0
GHCND:USC00415243	LIPAN TX US	283.5	32.51667	-98.05	19940506	9999	9999	0	0	0
GHCND:USC00415243	LIPAN TX US	283.5	32.51667	-98.05	19940507	9999	9999	0	0	0
GHCND:USC00415243	LIPAN TX US	283.5	32.51667	-98.05	19940508	9999	9999	0	0	0
GHCND:USC00415243	LIPAN TX US	283.5	32.51667	-98.05	19940509	9999	9999	127	0	0
GHCND:USC00415243	LIPAN TX US	283.5	32.51667	-98.05	19940510	9999	9999	0	0	0
GHCND:USC00415243	LIPAN TX US	283.5	32.51667	-98.05	19940511	9999	9999	102	0	0
GHCND:USC00415243	LIPAN TX US	283.5	32.51667	-98.05	19940512	9999	9999	0	0	0
GHCND:USC00415243	LIPAN TX US	283.5	32.51667	-98.05	19940513	9999	9999	0	0	0
GHCND:USC00415243	LIPAN TX US	283.5	32.51667	-98.05	19940514	9999	9999	356	0	0
GHCND:USC00415243	LIPAN TX US	283.5	32.51667	-98.05	19940515	9999	9999	0	0	0
GHCND:USC00415243	LIPAN TX US	283.5	32.51667	-98.05	19940516	9999	9999	0	0	0
GHCND:USC00415243	LIPAN TX US	283.5	32.51667	-98.05	19940517	9999	9999	0	0	0
GHCND:USC00415243	LIPAN TX US	283.5	32.51667	-98.05	19940518	9999	9999	0	0	0
GHCND:USC00415243	LIPAN TX US	283.5	32.51667	-98.05	19940519	9999	9999	0	0	0
GHCND:USC00415243	LIPAN TX US	283.5	32.51667	-98.05	19940520	9999	9999	0	0	0
GHCND:USC00415243	LIPAN TX US	283.5	32.51667	-98.05	19940521	9999	9999	0	0	0
GHCND:USC00415243	LIPAN TX US	283.5	32.51667	-98.05	19940522	9999	9999	0	0	0
GHCND:USC00415243	LIPAN TX US	283.5	32.51667	-98.05	19940523	9999	9999	0	0	0
GHCND:USC00415243	LIPAN TX US	283.5	32.51667	-98.05	19940524	9999	9999	51	0	0
GHCND:USC00415243	LIPAN TX US	283.5	32.51667	-98.05	19940525	9999	9999	0	0	0
GHCND:USC00415243	LIPAN TX US	283.5	32.51667	-98.05	19940526	9999	9999	152	0	0
GHCND:USC00415243	LIPAN TX US	283.5	32.51667	-98.05	19940527	9999	9999	254	0	0
GHCND:USC00415243	LIPAN TX US	283.5	32.51667	-98.05	19940528	9999	9999	0	0	0
GHCND:USC00415243	LIPAN TX US	283.5	32.51667	-98.05	19940529	9999	9999	0	0	0
GHCND:USC00415243	LIPAN TX US	283.5	32.51667	-98.05	19940530	9999	9999	0	0	0
GHCND:USC00415243	LIPAN TX US	283.5	32.51667	-98.05	19940531	9999	9999	0	0	0
GHCND:USC00415243	LIPAN TX US	283.5	32.51667	-98.05	19940801	9999	9999	0	0	0
GHCND:USC00415243	LIPAN TX US	283.5	32.51667	-98.05	19940802	9999	9999	0	0	0
GHCND:USC00415243	LIPAN TX US	283.5	32.51667	-98.05	19940803	9999	9999	0	0	0
GHCND:USC00415243	LIPAN TX US	283.5	32.51667	-98.05	19940804	9999	9999	0	0	0
GHCND:USC00415243	LIPAN TX US	283.5	32.51667	-98.05	19940805	9999	9999	0	0	0
GHCND:USC00415243	LIPAN TX US	283.5	32.51667	-98.05	19940806	9999	9999	0	0	0
GHCND:USC00415243	LIPAN TX US	283.5	32.51667	-98.05	19940807	9999	9999	0	0	0
GHCND:USC00415243	LIPAN TX US	283.5	32.51667	-98.05	19940808	9999	9999	0	0	0
GHCND:USC00415243	LIPAN TX US	283.5	32.51667	-98.05	19940809	9999	9999	0	0	0
GHCND:USC00415243	LIPAN TX US	283.5	32.51667	-98.05	19940810	9999	9999	0	0	0

STATION	STATION_NAME	ELEVATION	LATITUDE	LONGITUDE	DATE	DAPR	MDPR	PRCP	SNOW	SNWD
GHCND:USC00415243	LIPAN TX US	283.5	32.51667	-98.05	19940811	9999	9999	0	0	0
GHCND:USC00415243	LIPAN TX US	283.5	32.51667	-98.05	19940812	9999	9999	0	0	0
GHCND:USC00415243	LIPAN TX US	283.5	32.51667	-98.05	19940813	9999	9999	0	0	0
GHCND:USC00415243	LIPAN TX US	283.5	32.51667	-98.05	19940814	9999	9999	0	0	0
GHCND:USC00415243	LIPAN TX US	283.5	32.51667	-98.05	19940815	9999	9999	0	0	0
GHCND:USC00415243	LIPAN TX US	283.5	32.51667	-98.05	19940816	9999	9999	0	0	0
GHCND:USC00415243	LIPAN TX US	283.5	32.51667	-98.05	19940817	9999	9999	0	0	0
GHCND:USC00415243	LIPAN TX US	283.5	32.51667	-98.05	19940818	9999	9999	0	0	0
GHCND:USC00415243	LIPAN TX US	283.5	32.51667	-98.05	19940819	9999	9999	0	0	0
GHCND:USC00415243	LIPAN TX US	283.5	32.51667	-98.05	19940820	9999	9999	0	0	0
GHCND:USC00415243	LIPAN TX US	283.5	32.51667	-98.05	19940821	9999	9999	320	0	0
GHCND:USC00415243	LIPAN TX US	283.5	32.51667	-98.05	19940822	9999	9999	0	0	0
GHCND:USC00415243	LIPAN TX US	283.5	32.51667	-98.05	19940823	9999	9999	0	0	0
GHCND:USC00415243	LIPAN TX US	283.5	32.51667	-98.05	19940824	9999	9999	0	0	0
GHCND:USC00415243	LIPAN TX US	283.5	32.51667	-98.05	19940825	9999	9999	0	0	0
GHCND:USC00415243	LIPAN TX US	283.5	32.51667	-98.05	19940826	9999	9999	0	0	0
GHCND:USC00415243	LIPAN TX US	283.5	32.51667	-98.05	19940827	9999	9999	0	0	0
GHCND:USC00415243	LIPAN TX US	283.5	32.51667	-98.05	19940828	9999	9999	0	0	0
GHCND:USC00415243	LIPAN TX US	283.5	32.51667	-98.05	19940829	9999	9999	305	0	0
GHCND:USC00415243	LIPAN TX US	283.5	32.51667	-98.05	19940830	9999	9999	51	0	0
GHCND:USC00415243	LIPAN TX US	283.5	32.51667	-98.05	19940831	9999	9999	0	0	0
GHCND:USC00415243	LIPAN TX US	283.5	32.51667	-98.05	19940901	9999	9999	0	0	0
GHCND:USC00415243	LIPAN TX US	283.5	32.51667	-98.05	19940902	9999	9999	305	0	0
GHCND:USC00415243	LIPAN TX US	283.5	32.51667	-98.05	19940903	9999	9999	76	0	0
GHCND:USC00415243	LIPAN TX US	283.5	32.51667	-98.05	19940904	9999	9999	0	0	0
GHCND:USC00415243	LIPAN TX US	283.5	32.51667	-98.05	19940905	9999	9999	0	0	0
GHCND:USC00415243	LIPAN TX US	283.5	32.51667	-98.05	19940906	9999	9999	0	0	0
GHCND:USC00415243	LIPAN TX US	283.5	32.51667	-98.05	19940907	9999	9999	0	0	0
GHCND:USC00415243	LIPAN TX US	283.5	32.51667	-98.05	19940908	9999	9999	0	0	0
GHCND:USC00415243	LIPAN TX US	283.5	32.51667	-98.05	19940909	9999	9999	0	0	0
GHCND:USC00415243	LIPAN TX US	283.5	32.51667	-98.05	19940910	9999	9999	0	0	0
GHCND:USC00415243	LIPAN TX US	283.5	32.51667	-98.05	19940911	9999	9999	0	0	0
GHCND:USC00415243	LIPAN TX US	283.5	32.51667	-98.05	19940912	9999	9999	0	0	0
GHCND:USC00415243	LIPAN TX US	283.5	32.51667	-98.05	19940913	9999	9999	0	0	0
GHCND:USC00415243	LIPAN TX US	283.5	32.51667	-98.05	19940914	9999	9999	0	0	0
GHCND:USC00415243	LIPAN TX US	283.5	32.51667	-98.05	19940915	9999	9999	0	0	0
GHCND:USC00415243	LIPAN TX US	283.5	32.51667	-98.05	19940916	9999	9999	305	0	0
GHCND:USC00415243	LIPAN TX US	283.5	32.51667	-98.05	19940917	9999	9999	0	0	0
GHCND:USC00415243	LIPAN TX US	283.5	32.51667	-98.05	19940918	9999	9999	0	0	0
GHCND:USC00415243	LIPAN TX US	283.5	32.51667	-98.05	19940919	9999	9999	0	0	0
GHCND:USC00415243	LIPAN TX US	283.5	32.51667	-98.05	19940920	9999	9999	0	0	0

STATION	STATION_NAME	ELEVATION	LATITUDE	LONGITUDE	DATE	DAPR	MDPR	PRCP	SNOW	SNWD
GHCND:USC00415243	LIPAN TX US	283.5	32.51667	-98.05	19940921	9999	9999	0	0	0
GHCND:USC00415243	LIPAN TX US	283.5	32.51667	-98.05	19940922	9999	9999	0	0	0
GHCND:USC00415243	LIPAN TX US	283.5	32.51667	-98.05	19940923	9999	9999	0	0	0
GHCND:USC00415243	LIPAN TX US	283.5	32.51667	-98.05	19940924	9999	9999	0	0	0
GHCND:USC00415243	LIPAN TX US	283.5	32.51667	-98.05	19940925	9999	9999	0	0	0
GHCND:USC00415243	LIPAN TX US	283.5	32.51667	-98.05	19940926	9999	9999	0	0	0
GHCND:USC00415243	LIPAN TX US	283.5	32.51667	-98.05	19940927	9999	9999	0	0	0
GHCND:USC00415243	LIPAN TX US	283.5	32.51667	-98.05	19940928	9999	9999	0	0	0
GHCND:USC00415243	LIPAN TX US	283.5	32.51667	-98.05	19940929	9999	9999	0	0	0
GHCND:USC00415243	LIPAN TX US	283.5	32.51667	-98.05	19940930	9999	9999	0	0	0
GHCND:USC00415243	LIPAN TX US	283.5	32.51667	-98.05	19941001	9999	9999	0	0	0
GHCND:USC00415243	LIPAN TX US	283.5	32.51667	-98.05	19941002	9999	9999	0	0	0
GHCND:USC00415243	LIPAN TX US	283.5	32.51667	-98.05	19941003	9999	9999	178	0	0
GHCND:USC00415243	LIPAN TX US	283.5	32.51667	-98.05	19941004	9999	9999	0	0	0
GHCND:USC00415243	LIPAN TX US	283.5	32.51667	-98.05	19941005	9999	9999	0	0	0
GHCND:USC00415243	LIPAN TX US	283.5	32.51667	-98.05	19941006	9999	9999	178	0	0
GHCND:USC00415243	LIPAN TX US	283.5	32.51667	-98.05	19941007	9999	9999	0	0	0
GHCND:USC00415243	LIPAN TX US	283.5	32.51667	-98.05	19941008	9999	9999	0	0	0
GHCND:USC00415243	LIPAN TX US	283.5	32.51667	-98.05	19941009	9999	9999	0	0	0
GHCND:USC00415243	LIPAN TX US	283.5	32.51667	-98.05	19941010	9999	9999	0	0	0
GHCND:USC00415243	LIPAN TX US	283.5	32.51667	-98.05	19941011	9999	9999	0	0	0
GHCND:USC00415243	LIPAN TX US	283.5	32.51667	-98.05	19941012	9999	9999	0	0	0
GHCND:USC00415243	LIPAN TX US	283.5	32.51667	-98.05	19941013	9999	9999	0	0	0
GHCND:USC00415243	LIPAN TX US	283.5	32.51667	-98.05	19941014	9999	9999	0	0	0
GHCND:USC00415243	LIPAN TX US	283.5	32.51667	-98.05	19941015	9999	9999	0	0	0
GHCND:USC00415243	LIPAN TX US	283.5	32.51667	-98.05	19941016	9999	9999	0	0	0
GHCND:USC00415243	LIPAN TX US	283.5	32.51667	-98.05	19941017	9999	9999	0	0	0
GHCND:USC00415243	LIPAN TX US	283.5	32.51667	-98.05	19941018	9999	9999	559	0	0
GHCND:USC00415243	LIPAN TX US	283.5	32.51667	-98.05	19941019	9999	9999	0	0	0
GHCND:USC00415243	LIPAN TX US	283.5	32.51667	-98.05	19941020	9999	9999	457	0	0
GHCND:USC00415243	LIPAN TX US	283.5	32.51667	-98.05	19941021	9999	9999	0	0	0
GHCND:USC00415243	LIPAN TX US	283.5	32.51667	-98.05	19941022	9999	9999	0	0	0
GHCND:USC00415243	LIPAN TX US	283.5	32.51667	-98.05	19941023	9999	9999	0	0	0
GHCND:USC00415243	LIPAN TX US	283.5	32.51667	-98.05	19941024	9999	9999	0	0	0
GHCND:USC00415243	LIPAN TX US	283.5	32.51667	-98.05	19941025	9999	9999	0	0	0
GHCND:USC00415243	LIPAN TX US	283.5	32.51667	-98.05	19941026	9999	9999	0	0	0
GHCND:USC00415243	LIPAN TX US	283.5	32.51667	-98.05	19941027	9999	9999	0	0	0
GHCND:USC00415243	LIPAN TX US	283.5	32.51667	-98.05	19941028	9999	9999	0	0	0
GHCND:USC00415243	LIPAN TX US	283.5	32.51667	-98.05	19941029	9999	9999	0	0	0
GHCND:USC00415243	LIPAN TX US	283.5	32.51667	-98.05	19941030	9999	9999	0	0	0
GHCND:USC00415243	LIPAN TX US	283.5	32.51667	-98.05	19941031	9999	9999	0	0	0

STATION	STATION_NAME	ELEVATION	LATITUDE	LONGITUDE	DATE	DAPR	MDPR	PRCP	SNOW	SNWD
GHCND:USC00415243	LIPAN TX US	283.5	32.51667	-98.05	19941101	9999	9999	0	0	0
GHCND:USC00415243	LIPAN TX US	283.5	32.51667	-98.05	19941102	9999	9999	0	0	0
GHCND:USC00415243	LIPAN TX US	283.5	32.51667	-98.05	19941103	9999	9999	0	0	0
GHCND:USC00415243	LIPAN TX US	283.5	32.51667	-98.05	19941104	9999	9999	0	0	0
GHCND:USC00415243	LIPAN TX US	283.5	32.51667	-98.05	19941105	9999	9999	9999	0	0
GHCND:USC00415243	LIPAN TX US	283.5	32.51667	-98.05	19941106	9999	9999	9999	0	0
GHCND:USC00415243	LIPAN TX US	283.5	32.51667	-98.05	19941107	9999	9999	9999	0	0
GHCND:USC00415243	LIPAN TX US	283.5	32.51667	-98.05	19941108	9999	9999	305	0	0
GHCND:USC00415243	LIPAN TX US	283.5	32.51667	-98.05	19941109	9999	9999	9999	0	0
GHCND:USC00415243	LIPAN TX US	283.5	32.51667	-98.05	19941110	2	305	9999	0	0
GHCND:USC00415243	LIPAN TX US	283.5	32.51667	-98.05	19941111	9999	9999	0	0	0
GHCND:USC00415243	LIPAN TX US	283.5	32.51667	-98.05	19941112	9999	9999	0	0	0
GHCND:USC00415243	LIPAN TX US	283.5	32.51667	-98.05	19941113	9999	9999	0	0	0
GHCND:USC00415243	LIPAN TX US	283.5	32.51667	-98.05	19941114	9999	9999	0	0	0
GHCND:USC00415243	LIPAN TX US	283.5	32.51667	-98.05	19941115	9999	9999	9999	0	0
GHCND:USC00415243	LIPAN TX US	283.5	32.51667	-98.05	19941116	9999	9999	0	0	0
GHCND:USC00415243	LIPAN TX US	283.5	32.51667	-98.05	19941117	9999	9999	0	0	0
GHCND:USC00415243	LIPAN TX US	283.5	32.51667	-98.05	19941118	9999	9999	0	0	0
GHCND:USC00415243	LIPAN TX US	283.5	32.51667	-98.05	19941119	9999	9999	0	0	0
GHCND:USC00415243	LIPAN TX US	283.5	32.51667	-98.05	19941120	9999	9999	406	0	0
GHCND:USC00415243	LIPAN TX US	283.5	32.51667	-98.05	19941121	9999	9999	0	0	0
GHCND:USC00415243	LIPAN TX US	283.5	32.51667	-98.05	19941122	9999	9999	0	0	0
GHCND:USC00415243	LIPAN TX US	283.5	32.51667	-98.05	19941123	9999	9999	0	0	0
GHCND:USC00415243	LIPAN TX US	283.5	32.51667	-98.05	19941124	9999	9999	0	0	0
GHCND:USC00415243	LIPAN TX US	283.5	32.51667	-98.05	19941125	9999	9999	127	0	0
GHCND:USC00415243	LIPAN TX US	283.5	32.51667	-98.05	19941126	9999	9999	0	0	0
GHCND:USC00415243	LIPAN TX US	283.5	32.51667	-98.05	19941127	9999	9999	0	0	0
GHCND:USC00415243	LIPAN TX US	283.5	32.51667	-98.05	19941128	9999	9999	0	0	0
GHCND:USC00415243	LIPAN TX US	283.5	32.51667	-98.05	19941129	9999	9999	0	0	0
GHCND:USC00415243	LIPAN TX US	283.5	32.51667	-98.05	19941130	9999	9999	0	0	0
GHCND:USC00415243	LIPAN TX US	283.5	32.51667	-98.05	19941201	9999	9999	0	0	0
GHCND:USC00415243	LIPAN TX US	283.5	32.51667	-98.05	19941202	9999	9999	0	0	0
GHCND:USC00415243	LIPAN TX US	283.5	32.51667	-98.05	19941203	9999	9999	0	0	0
GHCND:USC00415243	LIPAN TX US	283.5	32.51667	-98.05	19941204	9999	9999	0	0	0
GHCND:USC00415243	LIPAN TX US	283.5	32.51667	-98.05	19941205	9999	9999	0	0	0
GHCND:USC00415243	LIPAN TX US	283.5	32.51667	-98.05	19941206	9999	9999	0	0	0
GHCND:USC00415243	LIPAN TX US	283.5	32.51667	-98.05	19941207	9999	9999	0	0	0
GHCND:USC00415243	LIPAN TX US	283.5	32.51667	-98.05	19941208	9999	9999	0	0	0
GHCND:USC00415243	LIPAN TX US	283.5	32.51667	-98.05	19941209	9999	9999	0	0	0
GHCND:USC00415243	LIPAN TX US	283.5	32.51667	-98.05	19941210	9999	9999	0	0	0
GHCND:USC00415243	LIPAN TX US	283.5	32.51667	-98.05	19941211	9999	9999	0	0	0

STATION	STATION_NAME	ELEVATION	LATITUDE	LONGITUDE	DATE	DAPR	MDPR	PRCP	SNOW	SNWD
GHCND:USC00415243	LIPAN TX US	283.5	32.51667	-98.05	19941212	9999	9999	0	0	0
GHCND:USC00415243	LIPAN TX US	283.5	32.51667	-98.05	19941213	9999	9999	0	0	0
GHCND:USC00415243	LIPAN TX US	283.5	32.51667	-98.05	19941214	9999	9999	0	0	0
GHCND:USC00415243	LIPAN TX US	283.5	32.51667	-98.05	19941215	9999	9999	0	0	0
GHCND:USC00415243	LIPAN TX US	283.5	32.51667	-98.05	19941216	9999	9999	0	0	0
GHCND:USC00415243	LIPAN TX US	283.5	32.51667	-98.05	19941217	9999	9999	0	0	0
GHCND:USC00415243	LIPAN TX US	283.5	32.51667	-98.05	19941218	9999	9999	0	0	0
GHCND:USC00415243	LIPAN TX US	283.5	32.51667	-98.05	19941219	9999	9999	0	0	0
GHCND:USC00415243	LIPAN TX US	283.5	32.51667	-98.05	19941220	9999	9999	0	0	0
GHCND:USC00415243	LIPAN TX US	283.5	32.51667	-98.05	19941221	9999	9999	330	0	0
GHCND:USC00415243	LIPAN TX US	283.5	32.51667	-98.05	19941222	9999	9999	0	0	0
GHCND:USC00415243	LIPAN TX US	283.5	32.51667	-98.05	19941223	9999	9999	0	0	0
GHCND:USC00415243	LIPAN TX US	283.5	32.51667	-98.05	19941224	9999	9999	0	0	0
GHCND:USC00415243	LIPAN TX US	283.5	32.51667	-98.05	19941225	9999	9999	0	0	0
GHCND:USC00415243	LIPAN TX US	283.5	32.51667	-98.05	19941226	9999	9999	0	0	0
GHCND:USC00415243	LIPAN TX US	283.5	32.51667	-98.05	19941227	9999	9999	0	0	0
GHCND:USC00415243	LIPAN TX US	283.5	32.51667	-98.05	19941228	9999	9999	0	0	0
GHCND:USC00415243	LIPAN TX US	283.5	32.51667	-98.05	19941229	9999	9999	0	0	0
GHCND:USC00415243	LIPAN TX US	283.5	32.51667	-98.05	19941230	9999	9999	305	0	0
GHCND:USC00415243	LIPAN TX US	283.5	32.51667	-98.05	19941231	9999	9999	0	0	0
GHCND:USC00415243	LIPAN TX US	283.5	32.51667	-98.05	19950101	9999	9999	0	0	0
GHCND:USC00415243	LIPAN TX US	283.5	32.51667	-98.05	19950102	9999	9999	0	0	0
GHCND:USC00415243	LIPAN TX US	283.5	32.51667	-98.05	19950103	9999	9999	0	0	0
GHCND:USC00415243	LIPAN TX US	283.5	32.51667	-98.05	19950104	9999	9999	0	0	0
GHCND:USC00415243	LIPAN TX US	283.5	32.51667	-98.05	19950105	9999	9999	0	0	0
GHCND:USC00415243	LIPAN TX US	283.5	32.51667	-98.05	19950106	9999	9999	0	0	0
GHCND:USC00415243	LIPAN TX US	283.5	32.51667	-98.05	19950107	9999	9999	0	0	0
GHCND:USC00415243	LIPAN TX US	283.5	32.51667	-98.05	19950108	9999	9999	0	0	0
GHCND:USC00415243	LIPAN TX US	283.5	32.51667	-98.05	19950109	9999	9999	0	0	0
GHCND:USC00415243	LIPAN TX US	283.5	32.51667	-98.05	19950110	9999	9999	0	0	0
GHCND:USC00415243	LIPAN TX US	283.5	32.51667	-98.05	19950111	9999	9999	0	0	0
GHCND:USC00415243	LIPAN TX US	283.5	32.51667	-98.05	19950112	9999	9999	0	0	0
GHCND:USC00415243	LIPAN TX US	283.5	32.51667	-98.05	19950113	9999	9999	0	0	0
GHCND:USC00415243	LIPAN TX US	283.5	32.51667	-98.05	19950114	9999	9999	0	0	0
GHCND:USC00415243	LIPAN TX US	283.5	32.51667	-98.05	19950115	9999	9999	0	0	0
GHCND:USC00415243	LIPAN TX US	283.5	32.51667	-98.05	19950116	9999	9999	0	0	0
GHCND:USC00415243	LIPAN TX US	283.5	32.51667	-98.05	19950117	9999	9999	127	0	0
GHCND:USC00415243	LIPAN TX US	283.5	32.51667	-98.05	19950118	9999	9999	0	0	0
GHCND:USC00415243	LIPAN TX US	283.5	32.51667	-98.05	19950119	9999	9999	0	0	0
GHCND:USC00415243	LIPAN TX US	283.5	32.51667	-98.05	19950120	9999	9999	0	0	0
GHCND:USC00415243	LIPAN TX US	283.5	32.51667	-98.05	19950121	9999	9999	0	0	0

STATION	STATION_NAME	ELEVATION	LATITUDE	LONGITUDE	DATE	DAPR	MDPR	PRCP	SNOW	SNWD
GHCND:USC00415243	LIPAN TX US	283.5	32.51667	-98.05	19950122	9999	9999	152	0	0
GHCND:USC00415243	LIPAN TX US	283.5	32.51667	-98.05	19950123	9999	9999	0	0	0
GHCND:USC00415243	LIPAN TX US	283.5	32.51667	-98.05	19950124	9999	9999	0	0	0
GHCND:USC00415243	LIPAN TX US	283.5	32.51667	-98.05	19950125	9999	9999	0	0	0
GHCND:USC00415243	LIPAN TX US	283.5	32.51667	-98.05	19950126	9999	9999	0	0	0
GHCND:USC00415243	LIPAN TX US	283.5	32.51667	-98.05	19950127	9999	9999	0	0	0
GHCND:USC00415243	LIPAN TX US	283.5	32.51667	-98.05	19950128	9999	9999	0	0	0
GHCND:USC00415243	LIPAN TX US	283.5	32.51667	-98.05	19950129	9999	9999	0	0	0
GHCND:USC00415243	LIPAN TX US	283.5	32.51667	-98.05	19950130	9999	9999	0	0	0
GHCND:USC00415243	LIPAN TX US	283.5	32.51667	-98.05	19950131	9999	9999	0	0	0
GHCND:USC00415243	LIPAN TX US	283.5	32.51667	-98.05	19950201	9999	9999	0	0	0
GHCND:USC00415243	LIPAN TX US	283.5	32.51667	-98.05	19950202	9999	9999	0	0	0
GHCND:USC00415243	LIPAN TX US	283.5	32.51667	-98.05	19950203	9999	9999	0	0	0
GHCND:USC00415243	LIPAN TX US	283.5	32.51667	-98.05	19950204	9999	9999	0	0	0
GHCND:USC00415243	LIPAN TX US	283.5	32.51667	-98.05	19950205	9999	9999	0	0	0
GHCND:USC00415243	LIPAN TX US	283.5	32.51667	-98.05	19950206	9999	9999	0	0	0
GHCND:USC00415243	LIPAN TX US	283.5	32.51667	-98.05	19950207	9999	9999	0	0	0
GHCND:USC00415243	LIPAN TX US	283.5	32.51667	-98.05	19950208	9999	9999	0	0	0
GHCND:USC00415243	LIPAN TX US	283.5	32.51667	-98.05	19950209	9999	9999	0	0	0
GHCND:USC00415243	LIPAN TX US	283.5	32.51667	-98.05	19950210	9999	9999	0	0	0
GHCND:USC00415243	LIPAN TX US	283.5	32.51667	-98.05	19950211	9999	9999	0	0	0
GHCND:USC00415243	LIPAN TX US	283.5	32.51667	-98.05	19950212	9999	9999	0	0	0
GHCND:USC00415243	LIPAN TX US	283.5	32.51667	-98.05	19950213	9999	9999	0	0	0
GHCND:USC00415243	LIPAN TX US	283.5	32.51667	-98.05	19950214	9999	9999	0	0	0
GHCND:USC00415243	LIPAN TX US	283.5	32.51667	-98.05	19950215	9999	9999	0	0	0
GHCND:USC00415243	LIPAN TX US	283.5	32.51667	-98.05	19950216	9999	9999	0	0	0
GHCND:USC00415243	LIPAN TX US	283.5	32.51667	-98.05	19950217	9999	9999	0	0	0
GHCND:USC00415243	LIPAN TX US	283.5	32.51667	-98.05	19950218	9999	9999	0	0	0
GHCND:USC00415243	LIPAN TX US	283.5	32.51667	-98.05	19950219	9999	9999	0	0	0
GHCND:USC00415243	LIPAN TX US	283.5	32.51667	-98.05	19950220	9999	9999	0	0	0
GHCND:USC00415243	LIPAN TX US	283.5	32.51667	-98.05	19950221	9999	9999	0	0	0
GHCND:USC00415243	LIPAN TX US	283.5	32.51667	-98.05	19950222	9999	9999	0	0	0
GHCND:USC00415243	LIPAN TX US	283.5	32.51667	-98.05	19950223	9999	9999	0	0	0
GHCND:USC00415243	LIPAN TX US	283.5	32.51667	-98.05	19950224	9999	9999	0	0	0
GHCND:USC00415243	LIPAN TX US	283.5	32.51667	-98.05	19950225	9999	9999	0	0	0
GHCND:USC00415243	LIPAN TX US	283.5	32.51667	-98.05	19950226	9999	9999	0	0	0
GHCND:USC00415243	LIPAN TX US	283.5	32.51667	-98.05	19950227	9999	9999	0	0	0
GHCND:USC00415243	LIPAN TX US	283.5	32.51667	-98.05	19950228	9999	9999	0	0	0
GHCND:USC00415243	LIPAN TX US	283.5	32.51667	-98.05	19950301	9999	9999	0	0	0
GHCND:USC00415243	LIPAN TX US	283.5	32.51667	-98.05	19950302	9999	9999	102	0	0
GHCND:USC00415243	LIPAN TX US	283.5	32.51667	-98.05	19950303	9999	9999	356	0	0

STATION	STATION_NAME	ELEVATION	LATITUDE	LONGITUDE	DATE	DAPR	MDPR	PRCP	SNOW	SNWD
GHCND:USC00415243	LIPAN TX US	283.5	32.51667	-98.05	19950304	9999	9999	152	0	0
GHCND:USC00415243	LIPAN TX US	283.5	32.51667	-98.05	19950305	9999	9999	102	0	0
GHCND:USC00415243	LIPAN TX US	283.5	32.51667	-98.05	19950306	9999	9999	0	0	0
GHCND:USC00415243	LIPAN TX US	283.5	32.51667	-98.05	19950307	9999	9999	0	0	0
GHCND:USC00415243	LIPAN TX US	283.5	32.51667	-98.05	19950308	9999	9999	0	0	0
GHCND:USC00415243	LIPAN TX US	283.5	32.51667	-98.05	19950309	9999	9999	0	0	0
GHCND:USC00415243	LIPAN TX US	283.5	32.51667	-98.05	19950310	9999	9999	0	0	0
GHCND:USC00415243	LIPAN TX US	283.5	32.51667	-98.05	19950311	9999	9999	0	0	0
GHCND:USC00415243	LIPAN TX US	283.5	32.51667	-98.05	19950312	9999	9999	0	0	0
GHCND:USC00415243	LIPAN TX US	283.5	32.51667	-98.05	19950313	9999	9999	0	0	0
GHCND:USC00415243	LIPAN TX US	283.5	32.51667	-98.05	19950314	9999	9999	0	0	0
GHCND:USC00415243	LIPAN TX US	283.5	32.51667	-98.05	19950315	9999	9999	0	0	0
GHCND:USC00415243	LIPAN TX US	283.5	32.51667	-98.05	19950316	9999	9999	0	0	0
GHCND:USC00415243	LIPAN TX US	283.5	32.51667	-98.05	19950317	9999	9999	0	0	0
GHCND:USC00415243	LIPAN TX US	283.5	32.51667	-98.05	19950318	9999	9999	0	0	0
GHCND:USC00415243	LIPAN TX US	283.5	32.51667	-98.05	19950319	9999	9999	0	0	0
GHCND:USC00415243	LIPAN TX US	283.5	32.51667	-98.05	19950320	9999	9999	0	0	0
GHCND:USC00415243	LIPAN TX US	283.5	32.51667	-98.05	19950321	9999	9999	0	0	0
GHCND:USC00415243	LIPAN TX US	283.5	32.51667	-98.05	19950322	9999	9999	0	0	0
GHCND:USC00415243	LIPAN TX US	283.5	32.51667	-98.05	19950323	9999	9999	0	0	0
GHCND:USC00415243	LIPAN TX US	283.5	32.51667	-98.05	19950324	9999	9999	0	0	0
GHCND:USC00415243	LIPAN TX US	283.5	32.51667	-98.05	19950325	9999	9999	0	0	0
GHCND:USC00415243	LIPAN TX US	283.5	32.51667	-98.05	19950326	9999	9999	0	0	0
GHCND:USC00415243	LIPAN TX US	283.5	32.51667	-98.05	19950327	9999	9999	0	0	0
GHCND:USC00415243	LIPAN TX US	283.5	32.51667	-98.05	19950328	9999	9999	0	0	0
GHCND:USC00415243	LIPAN TX US	283.5	32.51667	-98.05	19950329	9999	9999	0	0	0
GHCND:USC00415243	LIPAN TX US	283.5	32.51667	-98.05	19950330	9999	9999	0	0	0
GHCND:USC00415243	LIPAN TX US	283.5	32.51667	-98.05	19950331	9999	9999	0	0	0
GHCND:USC00415243	LIPAN TX US	283.5	32.51667	-98.05	19950401	9999	9999	0	0	0
GHCND:USC00415243	LIPAN TX US	283.5	32.51667	-98.05	19950402	9999	9999	0	0	0
GHCND:USC00415243	LIPAN TX US	283.5	32.51667	-98.05	19950403	9999	9999	0	0	0
GHCND:USC00415243	LIPAN TX US	283.5	32.51667	-98.05	19950404	9999	9999	0	0	0
GHCND:USC00415243	LIPAN TX US	283.5	32.51667	-98.05	19950405	9999	9999	254	0	0
GHCND:USC00415243	LIPAN TX US	283.5	32.51667	-98.05	19950406	9999	9999	0	0	0
GHCND:USC00415243	LIPAN TX US	283.5	32.51667	-98.05	19950407	9999	9999	0	0	0
GHCND:USC00415243	LIPAN TX US	283.5	32.51667	-98.05	19950408	9999	9999	0	0	0
GHCND:USC00415243	LIPAN TX US	283.5	32.51667	-98.05	19950409	9999	9999	0	0	0
GHCND:USC00415243	LIPAN TX US	283.5	32.51667	-98.05	19950410	9999	9999	51	0	0
GHCND:USC00415243	LIPAN TX US	283.5	32.51667	-98.05	19950411	9999	9999	0	0	0
GHCND:USC00415243	LIPAN TX US	283.5	32.51667	-98.05	19950412	9999	9999	0	0	0
GHCND:USC00415243	LIPAN TX US	283.5	32.51667	-98.05	19950413	9999	9999	0	0	0

STATION	STATION_NAME	ELEVATION	LATITUDE	LONGITUDE	DATE	DAPR	MDPR	PRCP	SNOW	SNWD
GHCND:USC00415243	LIPAN TX US	283.5	32.51667	-98.05	19950414	9999	9999	0	0	0
GHCND:USC00415243	LIPAN TX US	283.5	32.51667	-98.05	19950415	9999	9999	0	0	0
GHCND:USC00415243	LIPAN TX US	283.5	32.51667	-98.05	19950416	9999	9999	0	0	0
GHCND:USC00415243	LIPAN TX US	283.5	32.51667	-98.05	19950417	9999	9999	0	0	0
GHCND:USC00415243	LIPAN TX US	283.5	32.51667	-98.05	19950418	9999	9999	76	0	0
GHCND:USC00415243	LIPAN TX US	283.5	32.51667	-98.05	19950419	9999	9999	0	0	0
GHCND:USC00415243	LIPAN TX US	283.5	32.51667	-98.05	19950420	9999	9999	102	0	0
GHCND:USC00415243	LIPAN TX US	283.5	32.51667	-98.05	19950421	9999	9999	0	0	0
GHCND:USC00415243	LIPAN TX US	283.5	32.51667	-98.05	19950422	9999	9999	0	0	0
GHCND:USC00415243	LIPAN TX US	283.5	32.51667	-98.05	19950423	9999	9999	0	0	0
GHCND:USC00415243	LIPAN TX US	283.5	32.51667	-98.05	19950424	9999	9999	0	0	0
GHCND:USC00415243	LIPAN TX US	283.5	32.51667	-98.05	19950425	9999	9999	0	0	0
GHCND:USC00415243	LIPAN TX US	283.5	32.51667	-98.05	19950426	9999	9999	152	0	0
GHCND:USC00415243	LIPAN TX US	283.5	32.51667	-98.05	19950427	9999	9999	0	0	0
GHCND:USC00415243	LIPAN TX US	283.5	32.51667	-98.05	19950428	9999	9999	0	0	0
GHCND:USC00415243	LIPAN TX US	283.5	32.51667	-98.05	19950429	9999	9999	0	0	0
GHCND:USC00415243	LIPAN TX US	283.5	32.51667	-98.05	19950430	9999	9999	0	0	0
GHCND:USC00415243	LIPAN TX US	283.5	32.51667	-98.05	19950501	9999	9999	0	0	0
GHCND:USC00415243	LIPAN TX US	283.5	32.51667	-98.05	19950502	9999	9999	0	0	0
GHCND:USC00415243	LIPAN TX US	283.5	32.51667	-98.05	19950503	9999	9999	178	0	0
GHCND:USC00415243	LIPAN TX US	283.5	32.51667	-98.05	19950504	9999	9999	0	0	0
GHCND:USC00415243	LIPAN TX US	283.5	32.51667	-98.05	19950505	9999	9999	0	0	0
GHCND:USC00415243	LIPAN TX US	283.5	32.51667	-98.05	19950506	9999	9999	254	0	0
GHCND:USC00415243	LIPAN TX US	283.5	32.51667	-98.05	19950507	9999	9999	0	0	0
GHCND:USC00415243	LIPAN TX US	283.5	32.51667	-98.05	19950508	9999	9999	889	0	0
GHCND:USC00415243	LIPAN TX US	283.5	32.51667	-98.05	19950509	9999	9999	0	0	0
GHCND:USC00415243	LIPAN TX US	283.5	32.51667	-98.05	19950510	9999	9999	0	0	0
GHCND:USC00415243	LIPAN TX US	283.5	32.51667	-98.05	19950511	9999	9999	0	0	0
GHCND:USC00415243	LIPAN TX US	283.5	32.51667	-98.05	19950512	9999	9999	0	0	0
GHCND:USC00415243	LIPAN TX US	283.5	32.51667	-98.05	19950513	9999	9999	0	0	0
GHCND:USC00415243	LIPAN TX US	283.5	32.51667	-98.05	19950514	9999	9999	0	0	0
GHCND:USC00415243	LIPAN TX US	283.5	32.51667	-98.05	19950515	9999	9999	0	0	0
GHCND:USC00415243	LIPAN TX US	283.5	32.51667	-98.05	19950516	9999	9999	0	0	0
GHCND:USC00415243	LIPAN TX US	283.5	32.51667	-98.05	19950517	9999	9999	0	0	0
GHCND:USC00415243	LIPAN TX US	283.5	32.51667	-98.05	19950518	9999	9999	0	0	0
GHCND:USC00415243	LIPAN TX US	283.5	32.51667	-98.05	19950519	9999	9999	0	0	0
GHCND:USC00415243	LIPAN TX US	283.5	32.51667	-98.05	19950520	9999	9999	0	0	0
GHCND:USC00415243	LIPAN TX US	283.5	32.51667	-98.05	19950521	9999	9999	0	0	0
GHCND:USC00415243	LIPAN TX US	283.5	32.51667	-98.05	19950522	9999	9999	0	0	0
GHCND:USC00415243	LIPAN TX US	283.5	32.51667	-98.05	19950523	9999	9999	0	0	0
GHCND:USC00415243	LIPAN TX US	283.5	32.51667	-98.05	19950524	9999	9999	254	0	0



STATION	STATION_NAME	ELEVATION	LATITUDE	LONGITUDE	DATE	DAPR	MDPR	PRCP	SNOW	SNWD
GHCND:USC00415243	LIPAN TX US	283.5	32.51667	-98.05	19950525	9999	9999	0	0	0
GHCND:USC00415243	LIPAN TX US	283.5	32.51667	-98.05	19950526	9999	9999	0	0	0
GHCND:USC00415243	LIPAN TX US	283.5	32.51667	-98.05	19950527	9999	9999	0	0	0
GHCND:USC00415243	LIPAN TX US	283.5	32.51667	-98.05	19950528	9999	9999	0	0	0
GHCND:USC00415243	LIPAN TX US	283.5	32.51667	-98.05	19950529	9999	9999	0	0	0
GHCND:USC00415243	LIPAN TX US	283.5	32.51667	-98.05	19950530	9999	9999	0	0	0
GHCND:USC00415243	LIPAN TX US	283.5	32.51667	-98.05	19950531	9999	9999	0	0	0
GHCND:USC00415243	LIPAN TX US	283.5	32.51667	-98.05	19950601	9999	9999	0	0	0
GHCND:USC00415243	LIPAN TX US	283.5	32.51667	-98.05	19950602	9999	9999	0	0	0
GHCND:USC00415243	LIPAN TX US	283.5	32.51667	-98.05	19950603	9999	9999	0	0	0
GHCND:USC00415243	LIPAN TX US	283.5	32.51667	-98.05	19950604	9999	9999	0	0	0
GHCND:USC00415243	LIPAN TX US	283.5	32.51667	-98.05	19950605	9999	9999	203	0	0
GHCND:USC00415243	LIPAN TX US	283.5	32.51667	-98.05	19950606	9999	9999	0	0	0
GHCND:USC00415243	LIPAN TX US	283.5	32.51667	-98.05	19950607	9999	9999	0	0	0
GHCND:USC00415243	LIPAN TX US	283.5	32.51667	-98.05	19950608	9999	9999	0	0	0
GHCND:USC00415243	LIPAN TX US	283.5	32.51667	-98.05	19950609	9999	9999	0	0	0
GHCND:USC00415243	LIPAN TX US	283.5	32.51667	-98.05	19950610	9999	9999	0	0	0
GHCND:USC00415243	LIPAN TX US	283.5	32.51667	-98.05	19950611	9999	9999	508	0	0
GHCND:USC00415243	LIPAN TX US	283.5	32.51667	-98.05	19950612	9999	9999	0	0	0
GHCND:USC00415243	LIPAN TX US	283.5	32.51667	-98.05	19950613	9999	9999	0	0	0
GHCND:USC00415243	LIPAN TX US	283.5	32.51667	-98.05	19950614	9999	9999	0	0	0
GHCND:USC00415243	LIPAN TX US	283.5	32.51667	-98.05	19950615	9999	9999	0	0	0
GHCND:USC00415243	LIPAN TX US	283.5	32.51667	-98.05	19950616	9999	9999	0	0	0
GHCND:USC00415243	LIPAN TX US	283.5	32.51667	-98.05	19950617	9999	9999	0	0	0
GHCND:USC00415243	LIPAN TX US	283.5	32.51667	-98.05	19950618	9999	9999	0	0	0
GHCND:USC00415243	LIPAN TX US	283.5	32.51667	-98.05	19950619	9999	9999	0	0	0
GHCND:USC00415243	LIPAN TX US	283.5	32.51667	-98.05	19950620	9999	9999	0	0	0
GHCND:USC00415243	LIPAN TX US	283.5	32.51667	-98.05	19950621	9999	9999	0	0	0
GHCND:USC00415243	LIPAN TX US	283.5	32.51667	-98.05	19950622	9999	9999	0	0	0
GHCND:USC00415243	LIPAN TX US	283.5	32.51667	-98.05	19950623	9999	9999	0	0	0
GHCND:USC00415243	LIPAN TX US	283.5	32.51667	-98.05	19950624	9999	9999	0	0	0
GHCND:USC00415243	LIPAN TX US	283.5	32.51667	-98.05	19950625	9999	9999	0	0	0
GHCND:USC00415243	LIPAN TX US	283.5	32.51667	-98.05	19950626	9999	9999	0	0	0
GHCND:USC00415243	LIPAN TX US	283.5	32.51667	-98.05	19950627	9999	9999	0	0	0
GHCND:USC00415243	LIPAN TX US	283.5	32.51667	-98.05	19950628	9999	9999	0	0	0
GHCND:USC00415243	LIPAN TX US	283.5	32.51667	-98.05	19950629	9999	9999	0	0	0
GHCND:USC00415243	LIPAN TX US	283.5	32.51667	-98.05	19950630	9999	9999	0	0	0
GHCND:USC00415243	LIPAN TX US	283.5	32.51667	-98.05	19950701	9999	9999	0	0	0
GHCND:USC00415243	LIPAN TX US	283.5	32.51667	-98.05	19950702	9999	9999	0	0	0
GHCND:USC00415243	LIPAN TX US	283.5	32.51667	-98.05	19950703	9999	9999	0	0	0
GHCND:USC00415243	LIPAN TX US	283.5	32.51667	-98.05	19950704	9999	9999	254	0	0

STATION	STATION_NAME	ELEVATION	LATITUDE	LONGITUDE	DATE	DAPR	MDPR	PRCP	SNOW	SNWD
GHCND:USC00415243	LIPAN TX US	283.5	32.51667	-98.05	19950705	9999	9999	0	0	0
GHCND:USC00415243	LIPAN TX US	283.5	32.51667	-98.05	19950706	9999	9999	0	0	0
GHCND:USC00415243	LIPAN TX US	283.5	32.51667	-98.05	19950707	9999	9999	0	0	0
GHCND:USC00415243	LIPAN TX US	283.5	32.51667	-98.05	19950708	9999	9999	0	0	0
GHCND:USC00415243	LIPAN TX US	283.5	32.51667	-98.05	19950709	9999	9999	0	0	0
GHCND:USC00415243	LIPAN TX US	283.5	32.51667	-98.05	19950710	9999	9999	0	0	0
GHCND:USC00415243	LIPAN TX US	283.5	32.51667	-98.05	19950711	9999	9999	0	0	0
GHCND:USC00415243	LIPAN TX US	283.5	32.51667	-98.05	19950712	9999	9999	0	0	0
GHCND:USC00415243	LIPAN TX US	283.5	32.51667	-98.05	19950713	9999	9999	0	0	0
GHCND:USC00415243	LIPAN TX US	283.5	32.51667	-98.05	19950714	9999	9999	0	0	0
GHCND:USC00415243	LIPAN TX US	283.5	32.51667	-98.05	19950715	9999	9999	0	0	0
GHCND:USC00415243	LIPAN TX US	283.5	32.51667	-98.05	19950716	9999	9999	0	0	0
GHCND:USC00415243	LIPAN TX US	283.5	32.51667	-98.05	19950717	9999	9999	0	0	0
GHCND:USC00415243	LIPAN TX US	283.5	32.51667	-98.05	19950718	9999	9999	0	0	0
GHCND:USC00415243	LIPAN TX US	283.5	32.51667	-98.05	19950719	9999	9999	0	0	0
GHCND:USC00415243	LIPAN TX US	283.5	32.51667	-98.05	19950720	9999	9999	0	0	0
GHCND:USC00415243	LIPAN TX US	283.5	32.51667	-98.05	19950721	9999	9999	0	0	0
GHCND:USC00415243	LIPAN TX US	283.5	32.51667	-98.05	19950722	9999	9999	0	0	0
GHCND:USC00415243	LIPAN TX US	283.5	32.51667	-98.05	19950723	9999	9999	0	0	0
GHCND:USC00415243	LIPAN TX US	283.5	32.51667	-98.05	19950724	9999	9999	102	0	0
GHCND:USC00415243	LIPAN TX US	283.5	32.51667	-98.05	19950725	9999	9999	0	0	0
GHCND:USC00415243	LIPAN TX US	283.5	32.51667	-98.05	19950726	9999	9999	0	0	0
GHCND:USC00415243	LIPAN TX US	283.5	32.51667	-98.05	19950727	9999	9999	0	0	0
GHCND:USC00415243	LIPAN TX US	283.5	32.51667	-98.05	19950728	9999	9999	0	0	0
GHCND:USC00415243	LIPAN TX US	283.5	32.51667	-98.05	19950729	9999	9999	0	0	0
GHCND:USC00415243	LIPAN TX US	283.5	32.51667	-98.05	19950730	9999	9999	0	0	0
GHCND:USC00415243	LIPAN TX US	283.5	32.51667	-98.05	19950731	9999	9999	1918	0	0
GHCND:USC00415243	LIPAN TX US	283.5	32.51667	-98.05	19950801	9999	9999	381	0	0
GHCND:USC00415243	LIPAN TX US	283.5	32.51667	-98.05	19950802	9999	9999	356	0	0
GHCND:USC00415243	LIPAN TX US	283.5	32.51667	-98.05	19950803	9999	9999	0	0	0
GHCND:USC00415243	LIPAN TX US	283.5	32.51667	-98.05	19950804	9999	9999	0	0	0
GHCND:USC00415243	LIPAN TX US	283.5	32.51667	-98.05	19950805	9999	9999	0	0	0
GHCND:USC00415243	LIPAN TX US	283.5	32.51667	-98.05	19950806	9999	9999	0	0	0
GHCND:USC00415243	LIPAN TX US	283.5	32.51667	-98.05	19950807	9999	9999	0	0	0
GHCND:USC00415243	LIPAN TX US	283.5	32.51667	-98.05	19950808	9999	9999	0	0	0
GHCND:USC00415243	LIPAN TX US	283.5	32.51667	-98.05	19950809	9999	9999	0	0	0
GHCND:USC00415243	LIPAN TX US	283.5	32.51667	-98.05	19950810	9999	9999	0	0	0
GHCND:USC00415243	LIPAN TX US	283.5	32.51667	-98.05	19950811	9999	9999	0	0	0
GHCND:USC00415243	LIPAN TX US	283.5	32.51667	-98.05	19950812	9999	9999	0	0	0
GHCND:USC00415243	LIPAN TX US	283.5	32.51667	-98.05	19950813	9999	9999	0	0	0
GHCND:USC00415243	LIPAN TX US	283.5	32.51667	-98.05	19950814	9999	9999	0	0	0

STATION	STATION_NAME	ELEVATION	LATITUDE	LONGITUDE	DATE	DAPR	MDPR	PRCP	SNOW	SNWD
GHCND:USC00415243	LIPAN TX US	283.5	32.51667	-98.05	19950815	9999	9999	0	0	0
GHCND:USC00415243	LIPAN TX US	283.5	32.51667	-98.05	19950816	9999	9999	0	0	0
GHCND:USC00415243	LIPAN TX US	283.5	32.51667	-98.05	19950817	9999	9999	0	0	0
GHCND:USC00415243	LIPAN TX US	283.5	32.51667	-98.05	19950818	9999	9999	0	0	0
GHCND:USC00415243	LIPAN TX US	283.5	32.51667	-98.05	19950819	9999	9999	0	0	0
GHCND:USC00415243	LIPAN TX US	283.5	32.51667	-98.05	19950820	9999	9999	0	0	0
GHCND:USC00415243	LIPAN TX US	283.5	32.51667	-98.05	19950821	9999	9999	0	0	0
GHCND:USC00415243	LIPAN TX US	283.5	32.51667	-98.05	19950822	9999	9999	0	0	0
GHCND:USC00415243	LIPAN TX US	283.5	32.51667	-98.05	19950823	9999	9999	0	0	0
GHCND:USC00415243	LIPAN TX US	283.5	32.51667	-98.05	19950824	9999	9999	0	0	0
GHCND:USC00415243	LIPAN TX US	283.5	32.51667	-98.05	19950825	9999	9999	0	0	0
GHCND:USC00415243	LIPAN TX US	283.5	32.51667	-98.05	19950826	9999	9999	0	0	0
GHCND:USC00415243	LIPAN TX US	283.5	32.51667	-98.05	19950827	9999	9999	0	0	0
GHCND:USC00415243	LIPAN TX US	283.5	32.51667	-98.05	19950828	9999	9999	0	0	0
GHCND:USC00415243	LIPAN TX US	283.5	32.51667	-98.05	19950829	9999	9999	0	0	0
GHCND:USC00415243	LIPAN TX US	283.5	32.51667	-98.05	19950830	9999	9999	0	0	0
GHCND:USC00415243	LIPAN TX US	283.5	32.51667	-98.05	19950831	9999	9999	0	0	0
GHCND:USC00415243	LIPAN TX US	283.5	32.51667	-98.05	19950901	9999	9999	0	0	0
GHCND:USC00415243	LIPAN TX US	283.5	32.51667	-98.05	19950902	9999	9999	0	0	0
GHCND:USC00415243	LIPAN TX US	283.5	32.51667	-98.05	19950903	9999	9999	0	0	0
GHCND:USC00415243	LIPAN TX US	283.5	32.51667	-98.05	19950904	9999	9999	0	0	0
GHCND:USC00415243	LIPAN TX US	283.5	32.51667	-98.05	19950905	9999	9999	0	0	0
GHCND:USC00415243	LIPAN TX US	283.5	32.51667	-98.05	19950906	9999	9999	0	0	0
GHCND:USC00415243	LIPAN TX US	283.5	32.51667	-98.05	19950907	9999	9999	0	0	0
GHCND:USC00415243	LIPAN TX US	283.5	32.51667	-98.05	19950908	9999	9999	0	0	0
GHCND:USC00415243	LIPAN TX US	283.5	32.51667	-98.05	19950909	9999	9999	0	0	0
GHCND:USC00415243	LIPAN TX US	283.5	32.51667	-98.05	19950910	9999	9999	0	0	0
GHCND:USC00415243	LIPAN TX US	283.5	32.51667	-98.05	19950911	9999	9999	0	0	0
GHCND:USC00415243	LIPAN TX US	283.5	32.51667	-98.05	19950912	9999	9999	0	0	0
GHCND:USC00415243	LIPAN TX US	283.5	32.51667	-98.05	19950913	9999	9999	305	0	0
GHCND:USC00415243	LIPAN TX US	283.5	32.51667	-98.05	19950914	9999	9999	0	0	0
GHCND:USC00415243	LIPAN TX US	283.5	32.51667	-98.05	19950915	9999	9999	0	0	0
GHCND:USC00415243	LIPAN TX US	283.5	32.51667	-98.05	19950916	9999	9999	0	0	0
GHCND:USC00415243	LIPAN TX US	283.5	32.51667	-98.05	19950917	9999	9999	0	0	0
GHCND:USC00415243	LIPAN TX US	283.5	32.51667	-98.05	19950918	9999	9999	881	0	0
GHCND:USC00415243	LIPAN TX US	283.5	32.51667	-98.05	19950919	9999	9999	127	0	0
GHCND:USC00415243	LIPAN TX US	283.5	32.51667	-98.05	19950920	9999	9999	0	0	0
GHCND:USC00415243	LIPAN TX US	283.5	32.51667	-98.05	19950921	9999	9999	0	0	0
GHCND:USC00415243	LIPAN TX US	283.5	32.51667	-98.05	19950922	9999	9999	0	0	0
GHCND:USC00415243	LIPAN TX US	283.5	32.51667	-98.05	19950923	9999	9999	0	0	0
GHCND:USC00415243	LIPAN TX US	283.5	32.51667	-98.05	19950924	9999	9999	0	0	0

STATION	STATION_NAME	ELEVATION	LATITUDE	LONGITUDE	DATE	DAPR	MDPR	PRCP	SNOW	SNWD
GHCND:USC00415243	LIPAN TX US	283.5	32.51667	-98.05	19950925	9999	9999	0	0	0
GHCND:USC00415243	LIPAN TX US	283.5	32.51667	-98.05	19950926	9999	9999	0	0	0
GHCND:USC00415243	LIPAN TX US	283.5	32.51667	-98.05	19950927	9999	9999	0	0	0
GHCND:USC00415243	LIPAN TX US	283.5	32.51667	-98.05	19950928	9999	9999	0	0	0
GHCND:USC00415243	LIPAN TX US	283.5	32.51667	-98.05	19950929	9999	9999	0	0	0
GHCND:USC00415243	LIPAN TX US	283.5	32.51667	-98.05	19950930	9999	9999	0	0	0
GHCND:USC00415243	LIPAN TX US	283.5	32.51667	-98.05	19951001	9999	9999	508	0	0
GHCND:USC00415243	LIPAN TX US	283.5	32.51667	-98.05	19951002	9999	9999	0	0	0
GHCND:USC00415243	LIPAN TX US	283.5	32.51667	-98.05	19951003	9999	9999	0	0	0
GHCND:USC00415243	LIPAN TX US	283.5	32.51667	-98.05	19951004	9999	9999	0	0	0
GHCND:USC00415243	LIPAN TX US	283.5	32.51667	-98.05	19951005	9999	9999	0	0	0
GHCND:USC00415243	LIPAN TX US	283.5	32.51667	-98.05	19951006	9999	9999	0	0	0
GHCND:USC00415243	LIPAN TX US	283.5	32.51667	-98.05	19951007	9999	9999	0	0	0
GHCND:USC00415243	LIPAN TX US	283.5	32.51667	-98.05	19951008	9999	9999	0	0	0
GHCND:USC00415243	LIPAN TX US	283.5	32.51667	-98.05	19951009	9999	9999	0	0	0
GHCND:USC00415243	LIPAN TX US	283.5	32.51667	-98.05	19951010	9999	9999	0	0	0
GHCND:USC00415243	LIPAN TX US	283.5	32.51667	-98.05	19951011	9999	9999	0	0	0
GHCND:USC00415243	LIPAN TX US	283.5	32.51667	-98.05	19951012	9999	9999	0	0	0
GHCND:USC00415243	LIPAN TX US	283.5	32.51667	-98.05	19951013	9999	9999	0	0	0
GHCND:USC00415243	LIPAN TX US	283.5	32.51667	-98.05	19951014	9999	9999	0	0	0
GHCND:USC00415243	LIPAN TX US	283.5	32.51667	-98.05	19951015	9999	9999	0	0	0
GHCND:USC00415243	LIPAN TX US	283.5	32.51667	-98.05	19951016	9999	9999	0	0	0
GHCND:USC00415243	LIPAN TX US	283.5	32.51667	-98.05	19951017	9999	9999	0	0	0
GHCND:USC00415243	LIPAN TX US	283.5	32.51667	-98.05	19951018	9999	9999	0	0	0
GHCND:USC00415243	LIPAN TX US	283.5	32.51667	-98.05	19951019	9999	9999	0	0	0
GHCND:USC00415243	LIPAN TX US	283.5	32.51667	-98.05	19951020	9999	9999	0	0	0
GHCND:USC00415243	LIPAN TX US	283.5	32.51667	-98.05	19951021	9999	9999	0	0	0
GHCND:USC00415243	LIPAN TX US	283.5	32.51667	-98.05	19951022	9999	9999	0	0	0
GHCND:USC00415243	LIPAN TX US	283.5	32.51667	-98.05	19951023	9999	9999	0	0	0
GHCND:USC00415243	LIPAN TX US	283.5	32.51667	-98.05	19951024	9999	9999	0	0	0
GHCND:USC00415243	LIPAN TX US	283.5	32.51667	-98.05	19951025	9999	9999	0	0	0
GHCND:USC00415243	LIPAN TX US	283.5	32.51667	-98.05	19951026	9999	9999	0	0	0
GHCND:USC00415243	LIPAN TX US	283.5	32.51667	-98.05	19951027	9999	9999	0	0	0
GHCND:USC00415243	LIPAN TX US	283.5	32.51667	-98.05	19951028	9999	9999	0	0	0
GHCND:USC00415243	LIPAN TX US	283.5	32.51667	-98.05	19951029	9999	9999	0	0	0
GHCND:USC00415243	LIPAN TX US	283.5	32.51667	-98.05	19951030	9999	9999	0	0	0
GHCND:USC00415243	LIPAN TX US	283.5	32.51667	-98.05	19951031	9999	9999	254	0	0
GHCND:USC00415243	LIPAN TX US	283.5	32.51667	-98.05	19951101	9999	9999	127	0	0
GHCND:USC00415243	LIPAN TX US	283.5	32.51667	-98.05	19951102	9999	9999	0	0	0
GHCND:USC00415243	LIPAN TX US	283.5	32.51667	-98.05	19951103	9999	9999	0	0	0
GHCND:USC00415243	LIPAN TX US	283.5	32.51667	-98.05	19951104	9999	9999	0	0	0



STATION	STATION_NAME	ELEVATION	LATITUDE	LONGITUDE	DATE	DAPR	MDPR	PRCP	SNOW	SNWD
GHCND:USC00415243	LIPAN TX US	283.5	32.51667	-98.05	19951216	9999	9999	0	0	0
GHCND:USC00415243	LIPAN TX US	283.5	32.51667	-98.05	19951217	9999	9999	0	0	0
GHCND:USC00415243	LIPAN TX US	283.5	32.51667	-98.05	19951218	9999	9999	178	0	0
GHCND:USC00415243	LIPAN TX US	283.5	32.51667	-98.05	19951219	9999	9999	0	0	0
GHCND:USC00415243	LIPAN TX US	283.5	32.51667	-98.05	19951220	9999	9999	0	0	0
GHCND:USC00415243	LIPAN TX US	283.5	32.51667	-98.05	19951221	9999	9999	0	0	0
GHCND:USC00415243	LIPAN TX US	283.5	32.51667	-98.05	19951222	9999	9999	0	0	0
GHCND:USC00415243	LIPAN TX US	283.5	32.51667	-98.05	19951223	9999	9999	0	0	0
GHCND:USC00415243	LIPAN TX US	283.5	32.51667	-98.05	19951224	9999	9999	0	0	0
GHCND:USC00415243	LIPAN TX US	283.5	32.51667	-98.05	19951225	9999	9999	0	0	0
GHCND:USC00415243	LIPAN TX US	283.5	32.51667	-98.05	19951226	9999	9999	0	0	0
GHCND:USC00415243	LIPAN TX US	283.5	32.51667	-98.05	19951227	9999	9999	0	0	0
GHCND:USC00415243	LIPAN TX US	283.5	32.51667	-98.05	19951228	9999	9999	0	0	0
GHCND:USC00415243	LIPAN TX US	283.5	32.51667	-98.05	19951229	9999	9999	0	0	0
GHCND:USC00415243	LIPAN TX US	283.5	32.51667	-98.05	19951230	9999	9999	0	0	0
GHCND:USC00415243	LIPAN TX US	283.5	32.51667	-98.05	19951231	9999	9999	0	0	0
GHCND:USC00415243	LIPAN TX US	283.5	32.51667	-98.05	19960101	9999	9999	0	0	0
GHCND:USC00415243	LIPAN TX US	283.5	32.51667	-98.05	19960102	9999	9999	0	0	0
GHCND:USC00415243	LIPAN TX US	283.5	32.51667	-98.05	19960103	9999	9999	0	0	0
GHCND:USC00415243	LIPAN TX US	283.5	32.51667	-98.05	19960104	9999	9999	0	0	0
GHCND:USC00415243	LIPAN TX US	283.5	32.51667	-98.05	19960105	9999	9999	0	0	0
GHCND:USC00415243	LIPAN TX US	283.5	32.51667	-98.05	19960106	9999	9999	0	0	0
GHCND:USC00415243	LIPAN TX US	283.5	32.51667	-98.05	19960107	9999	9999	0	0	0
GHCND:USC00415243	LIPAN TX US	283.5	32.51667	-98.05	19960108	9999	9999	0	0	0
GHCND:USC00415243	LIPAN TX US	283.5	32.51667	-98.05	19960109	9999	9999	0	0	0
GHCND:USC00415243	LIPAN TX US	283.5	32.51667	-98.05	19960110	9999	9999	0	0	0
GHCND:USC00415243	LIPAN TX US	283.5	32.51667	-98.05	19960111	9999	9999	0	0	0
GHCND:USC00415243	LIPAN TX US	283.5	32.51667	-98.05	19960112	9999	9999	0	0	0
GHCND:USC00415243	LIPAN TX US	283.5	32.51667	-98.05	19960113	9999	9999	0	0	0
GHCND:USC00415243	LIPAN TX US	283.5	32.51667	-98.05	19960114	9999	9999	0	0	0
GHCND:USC00415243	LIPAN TX US	283.5	32.51667	-98.05	19960115	9999	9999	0	0	0
GHCND:USC00415243	LIPAN TX US	283.5	32.51667	-98.05	19960116	9999	9999	0	0	0
GHCND:USC00415243	LIPAN TX US	283.5	32.51667	-98.05	19960117	9999	9999	254	0	0
GHCND:USC00415243	LIPAN TX US	283.5	32.51667	-98.05	19960118	9999	9999	0	0	0
GHCND:USC00415243	LIPAN TX US	283.5	32.51667	-98.05	19960119	9999	9999	0	0	0
GHCND:USC00415243	LIPAN TX US	283.5	32.51667	-98.05	19960120	9999	9999	0	0	0
GHCND:USC00415243	LIPAN TX US	283.5	32.51667	-98.05	19960121	9999	9999	0	0	0
GHCND:USC00415243	LIPAN TX US	283.5	32.51667	-98.05	19960122	9999	9999	0	0	0
GHCND:USC00415243	LIPAN TX US	283.5	32.51667	-98.05	19960123	9999	9999	0	0	0
GHCND:USC00415243	LIPAN TX US	283.5	32.51667	-98.05	19960124	9999	9999	0	0	0
GHCND:USC00415243	LIPAN TX US	283.5	32.51667	-98.05	19960125	9999	9999	0	0	0

STATION	STATION_NAME	ELEVATION	LATITUDE	LONGITUDE	DATE	DAPR	MDPR	PRCP	SNOW	SNWD
GHCND:USC00415243	LIPAN TX US	283.5	32.51667	-98.05	19960126	9999	9999	0	0	0
GHCND:USC00415243	LIPAN TX US	283.5	32.51667	-98.05	19960127	9999	9999	0	0	0
GHCND:USC00415243	LIPAN TX US	283.5	32.51667	-98.05	19960128	9999	9999	0	0	0
GHCND:USC00415243	LIPAN TX US	283.5	32.51667	-98.05	19960129	9999	9999	0	0	0
GHCND:USC00415243	LIPAN TX US	283.5	32.51667	-98.05	19960130	9999	9999	0	0	0
GHCND:USC00415243	LIPAN TX US	283.5	32.51667	-98.05	19960131	9999	9999	0	0	0
GHCND:USC00415243	LIPAN TX US	283.5	32.51667	-98.05	19960201	9999	9999	0	0	0
GHCND:USC00415243	LIPAN TX US	283.5	32.51667	-98.05	19960202	9999	9999	9999	25	9999
GHCND:USC00415243	LIPAN TX US	283.5	32.51667	-98.05	19960203	9999	9999	9999	25	9999
GHCND:USC00415243	LIPAN TX US	283.5	32.51667	-98.05	19960204	9999	9999	0	0	9999
GHCND:USC00415243	LIPAN TX US	283.5	32.51667	-98.05	19960205	9999	9999	0	0	0
GHCND:USC00415243	LIPAN TX US	283.5	32.51667	-98.05	19960206	9999	9999	0	0	0
GHCND:USC00415243	LIPAN TX US	283.5	32.51667	-98.05	19960207	9999	9999	0	0	0
GHCND:USC00415243	LIPAN TX US	283.5	32.51667	-98.05	19960208	9999	9999	0	0	0
GHCND:USC00415243	LIPAN TX US	283.5	32.51667	-98.05	19960209	9999	9999	0	0	0
GHCND:USC00415243	LIPAN TX US	283.5	32.51667	-98.05	19960210	9999	9999	0	0	0
GHCND:USC00415243	LIPAN TX US	283.5	32.51667	-98.05	19960211	9999	9999	0	0	0
GHCND:USC00415243	LIPAN TX US	283.5	32.51667	-98.05	19960212	9999	9999	0	0	0
GHCND:USC00415243	LIPAN TX US	283.5	32.51667	-98.05	19960213	9999	9999	0	0	0
GHCND:USC00415243	LIPAN TX US	283.5	32.51667	-98.05	19960214	9999	9999	0	0	0
GHCND:USC00415243	LIPAN TX US	283.5	32.51667	-98.05	19960215	9999	9999	0	0	0
GHCND:USC00415243	LIPAN TX US	283.5	32.51667	-98.05	19960216	9999	9999	0	0	0
GHCND:USC00415243	LIPAN TX US	283.5	32.51667	-98.05	19960217	9999	9999	0	0	0
GHCND:USC00415243	LIPAN TX US	283.5	32.51667	-98.05	19960218	9999	9999	0	0	0
GHCND:USC00415243	LIPAN TX US	283.5	32.51667	-98.05	19960219	9999	9999	0	0	0
GHCND:USC00415243	LIPAN TX US	283.5	32.51667	-98.05	19960220	9999	9999	0	0	0
GHCND:USC00415243	LIPAN TX US	283.5	32.51667	-98.05	19960221	9999	9999	0	0	0
GHCND:USC00415243	LIPAN TX US	283.5	32.51667	-98.05	19960222	9999	9999	0	0	0
GHCND:USC00415243	LIPAN TX US	283.5	32.51667	-98.05	19960223	9999	9999	0	0	0
GHCND:USC00415243	LIPAN TX US	283.5	32.51667	-98.05	19960224	9999	9999	0	0	0
GHCND:USC00415243	LIPAN TX US	283.5	32.51667	-98.05	19960225	9999	9999	0	0	0
GHCND:USC00415243	LIPAN TX US	283.5	32.51667	-98.05	19960226	9999	9999	0	0	0
GHCND:USC00415243	LIPAN TX US	283.5	32.51667	-98.05	19960227	9999	9999	0	0	0
GHCND:USC00415243	LIPAN TX US	283.5	32.51667	-98.05	19960228	9999	9999	0	0	0
GHCND:USC00415243	LIPAN TX US	283.5	32.51667	-98.05	19960229	9999	9999	0	0	0
GHCND:USC00415243	LIPAN TX US	283.5	32.51667	-98.05	19960301	9999	9999	0	0	0
GHCND:USC00415243	LIPAN TX US	283.5	32.51667	-98.05	19960302	9999	9999	0	0	0
GHCND:USC00415243	LIPAN TX US	283.5	32.51667	-98.05	19960303	9999	9999	0	0	0
GHCND:USC00415243	LIPAN TX US	283.5	32.51667	-98.05	19960304	9999	9999	0	0	0
GHCND:USC00415243	LIPAN TX US	283.5	32.51667	-98.05	19960305	9999	9999	0	0	0
GHCND:USC00415243	LIPAN TX US	283.5	32.51667	-98.05	19960306	9999	9999	0	0	0

STATION	STATION_NAME	ELEVATION	LATITUDE	LONGITUDE	DATE	DAPR	MDPR	PRCP	SNOW	SNWD
GHCND:USC00415243	LIPAN TX US	283.5	32.51667	-98.05	19960307	9999	9999	0	0	0
GHCND:USC00415243	LIPAN TX US	283.5	32.51667	-98.05	19960308	9999	9999	0	0	0
GHCND:USC00415243	LIPAN TX US	283.5	32.51667	-98.05	19960309	9999	9999	0	0	0
GHCND:USC00415243	LIPAN TX US	283.5	32.51667	-98.05	19960310	9999	9999	0	0	0
GHCND:USC00415243	LIPAN TX US	283.5	32.51667	-98.05	19960311	9999	9999	0	0	0
GHCND:USC00415243	LIPAN TX US	283.5	32.51667	-98.05	19960312	9999	9999	0	0	0
GHCND:USC00415243	LIPAN TX US	283.5	32.51667	-98.05	19960313	9999	9999	0	0	0
GHCND:USC00415243	LIPAN TX US	283.5	32.51667	-98.05	19960314	9999	9999	0	0	0
GHCND:USC00415243	LIPAN TX US	283.5	32.51667	-98.05	19960315	9999	9999	0	0	0
GHCND:USC00415243	LIPAN TX US	283.5	32.51667	-98.05	19960316	9999	9999	0	0	0
GHCND:USC00415243	LIPAN TX US	283.5	32.51667	-98.05	19960317	9999	9999	0	0	0
GHCND:USC00415243	LIPAN TX US	283.5	32.51667	-98.05	19960318	9999	9999	0	0	0
GHCND:USC00415243	LIPAN TX US	283.5	32.51667	-98.05	19960319	9999	9999	0	0	0
GHCND:USC00415243	LIPAN TX US	283.5	32.51667	-98.05	19960320	9999	9999	0	0	0
GHCND:USC00415243	LIPAN TX US	283.5	32.51667	-98.05	19960321	9999	9999	0	0	0
GHCND:USC00415243	LIPAN TX US	283.5	32.51667	-98.05	19960322	9999	9999	0	0	0
GHCND:USC00415243	LIPAN TX US	283.5	32.51667	-98.05	19960323	9999	9999	0	0	0
GHCND:USC00415243	LIPAN TX US	283.5	32.51667	-98.05	19960324	9999	9999	0	0	0
GHCND:USC00415243	LIPAN TX US	283.5	32.51667	-98.05	19960325	9999	9999	0	0	0
GHCND:USC00415243	LIPAN TX US	283.5	32.51667	-98.05	19960326	9999	9999	0	0	0
GHCND:USC00415243	LIPAN TX US	283.5	32.51667	-98.05	19960327	9999	9999	419	0	0
GHCND:USC00415243	LIPAN TX US	283.5	32.51667	-98.05	19960328	9999	9999	0	0	0
GHCND:USC00415243	LIPAN TX US	283.5	32.51667	-98.05	19960329	9999	9999	0	0	0
GHCND:USC00415243	LIPAN TX US	283.5	32.51667	-98.05	19960330	9999	9999	0	0	0
GHCND:USC00415243	LIPAN TX US	283.5	32.51667	-98.05	19960331	9999	9999	0	0	0
GHCND:USC00415243	LIPAN TX US	283.5	32.51667	-98.05	19960401	9999	9999	0	0	0
GHCND:USC00415243	LIPAN TX US	283.5	32.51667	-98.05	19960402	9999	9999	0	0	0
GHCND:USC00415243	LIPAN TX US	283.5	32.51667	-98.05	19960403	9999	9999	0	0	0
GHCND:USC00415243	LIPAN TX US	283.5	32.51667	-98.05	19960404	9999	9999	0	0	0
GHCND:USC00415243	LIPAN TX US	283.5	32.51667	-98.05	19960405	9999	9999	229	0	0
GHCND:USC00415243	LIPAN TX US	283.5	32.51667	-98.05	19960406	9999	9999	279	0	0
GHCND:USC00415243	LIPAN TX US	283.5	32.51667	-98.05	19960407	9999	9999	0	0	0
GHCND:USC00415243	LIPAN TX US	283.5	32.51667	-98.05	19960408	9999	9999	0	0	0
GHCND:USC00415243	LIPAN TX US	283.5	32.51667	-98.05	19960409	9999	9999	0	0	0
GHCND:USC00415243	LIPAN TX US	283.5	32.51667	-98.05	19960410	9999	9999	0	0	0
GHCND:USC00415243	LIPAN TX US	283.5	32.51667	-98.05	19960411	9999	9999	0	0	0
GHCND:USC00415243	LIPAN TX US	283.5	32.51667	-98.05	19960412	9999	9999	0	0	0
GHCND:USC00415243	LIPAN TX US	283.5	32.51667	-98.05	19960413	9999	9999	0	0	0
GHCND:USC00415243	LIPAN TX US	283.5	32.51667	-98.05	19960414	9999	9999	0	0	0
GHCND:USC00415243	LIPAN TX US	283.5	32.51667	-98.05	19960415	9999	9999	0	0	0
GHCND:USC00415243	LIPAN TX US	283.5	32.51667	-98.05	19960416	9999	9999	0	0	0



STATION	STATION_NAME	ELEVATION	LATITUDE	LONGITUDE	DATE	DAPR	MDPR	PRCP	SNOW	SNWD
GHCND:USC00415243	LIPAN TX US	283.5	32.51667	-98.05	19960417	9999	9999	0	0	0
GHCND:USC00415243	LIPAN TX US	283.5	32.51667	-98.05	19960418	9999	9999	0	0	0
GHCND:USC00415243	LIPAN TX US	283.5	32.51667	-98.05	19960419	9999	9999	0	0	0
GHCND:USC00415243	LIPAN TX US	283.5	32.51667	-98.05	19960420	9999	9999	127	0	0
GHCND:USC00415243	LIPAN TX US	283.5	32.51667	-98.05	19960421	9999	9999	0	0	0
GHCND:USC00415243	LIPAN TX US	283.5	32.51667	-98.05	19960422	9999	9999	0	0	0
GHCND:USC00415243	LIPAN TX US	283.5	32.51667	-98.05	19960423	9999	9999	0	0	0
GHCND:USC00415243	LIPAN TX US	283.5	32.51667	-98.05	19960424	9999	9999	0	0	0
GHCND:USC00415243	LIPAN TX US	283.5	32.51667	-98.05	19960425	9999	9999	0	0	0
GHCND:USC00415243	LIPAN TX US	283.5	32.51667	-98.05	19960426	9999	9999	0	0	0
GHCND:USC00415243	LIPAN TX US	283.5	32.51667	-98.05	19960427	9999	9999	0	0	0
GHCND:USC00415243	LIPAN TX US	283.5	32.51667	-98.05	19960428	9999	9999	0	0	0
GHCND:USC00415243	LIPAN TX US	283.5	32.51667	-98.05	19960429	9999	9999	0	0	0
GHCND:USC00415243	LIPAN TX US	283.5	32.51667	-98.05	19960430	9999	9999	0	0	0
GHCND:USC00415243	LIPAN TX US	283.5	32.51667	-98.05	19960501	9999	9999	0	0	0
GHCND:USC00415243	LIPAN TX US	283.5	32.51667	-98.05	19960502	9999	9999	0	0	0
GHCND:USC00415243	LIPAN TX US	283.5	32.51667	-98.05	19960503	9999	9999	0	0	0
GHCND:USC00415243	LIPAN TX US	283.5	32.51667	-98.05	19960504	9999	9999	0	0	0
GHCND:USC00415243	LIPAN TX US	283.5	32.51667	-98.05	19960505	9999	9999	0	0	0
GHCND:USC00415243	LIPAN TX US	283.5	32.51667	-98.05	19960506	9999	9999	0	0	0
GHCND:USC00415243	LIPAN TX US	283.5	32.51667	-98.05	19960507	9999	9999	0	0	0
GHCND:USC00415243	LIPAN TX US	283.5	32.51667	-98.05	19960508	9999	9999	0	0	0
GHCND:USC00415243	LIPAN TX US	283.5	32.51667	-98.05	19960509	9999	9999	0	0	0
GHCND:USC00415243	LIPAN TX US	283.5	32.51667	-98.05	19960510	9999	9999	0	0	0
GHCND:USC00415243	LIPAN TX US	283.5	32.51667	-98.05	19960511	9999	9999	0	0	0
GHCND:USC00415243	LIPAN TX US	283.5	32.51667	-98.05	19960512	9999	9999	0	0	0
GHCND:USC00415243	LIPAN TX US	283.5	32.51667	-98.05	19960513	9999	9999	0	0	0
GHCND:USC00415243	LIPAN TX US	283.5	32.51667	-98.05	19960514	9999	9999	0	0	0
GHCND:USC00415243	LIPAN TX US	283.5	32.51667	-98.05	19960515	9999	9999	0	0	0
GHCND:USC00415243	LIPAN TX US	283.5	32.51667	-98.05	19960516	9999	9999	0	0	0
GHCND:USC00415243	LIPAN TX US	283.5	32.51667	-98.05	19960517	9999	9999	0	0	0
GHCND:USC00415243	LIPAN TX US	283.5	32.51667	-98.05	19960518	9999	9999	0	0	0
GHCND:USC00415243	LIPAN TX US	283.5	32.51667	-98.05	19960519	9999	9999	0	0	0
GHCND:USC00415243	LIPAN TX US	283.5	32.51667	-98.05	19960520	9999	9999	0	0	0
GHCND:USC00415243	LIPAN TX US	283.5	32.51667	-98.05	19960521	9999	9999	0	0	0
GHCND:USC00415243	LIPAN TX US	283.5	32.51667	-98.05	19960522	9999	9999	0	0	0
GHCND:USC00415243	LIPAN TX US	283.5	32.51667	-98.05	19960523	9999	9999	0	0	0
GHCND:USC00415243	LIPAN TX US	283.5	32.51667	-98.05	19960524	9999	9999	0	0	0
GHCND:USC00415243	LIPAN TX US	283.5	32.51667	-98.05	19960525	9999	9999	0	0	0
GHCND:USC00415243	LIPAN TX US	283.5	32.51667	-98.05	19960526	9999	9999	0	0	0
GHCND:USC00415243	LIPAN TX US	283.5	32.51667	-98.05	19960527	9999	9999	0	0	0

STATION	STATION_NAME	ELEVATION	LATITUDE	LONGITUDE	DATE	DAPR	MDPR	PRCP	SNOW	SNWD
GHCND:USC00415243	LIPAN TX US	283.5	32.51667	-98.05	19960528	9999	9999	0	0	0
GHCND:USC00415243	LIPAN TX US	283.5	32.51667	-98.05	19960529	9999	9999	0	0	0
GHCND:USC00415243	LIPAN TX US	283.5	32.51667	-98.05	19960530	9999	9999	0	0	0
GHCND:USC00415243	LIPAN TX US	283.5	32.51667	-98.05	19960531	9999	9999	940	0	0
GHCND:USC00415243	LIPAN TX US	283.5	32.51667	-98.05	19960601	9999	9999	0	0	0
GHCND:USC00415243	LIPAN TX US	283.5	32.51667	-98.05	19960602	9999	9999	0	0	0
GHCND:USC00415243	LIPAN TX US	283.5	32.51667	-98.05	19960603	9999	9999	102	0	0
GHCND:USC00415243	LIPAN TX US	283.5	32.51667	-98.05	19960604	9999	9999	0	0	0
GHCND:USC00415243	LIPAN TX US	283.5	32.51667	-98.05	19960605	9999	9999	0	0	0
GHCND:USC00415243	LIPAN TX US	283.5	32.51667	-98.05	19960606	9999	9999	0	0	0
GHCND:USC00415243	LIPAN TX US	283.5	32.51667	-98.05	19960607	9999	9999	229	0	0
GHCND:USC00415243	LIPAN TX US	283.5	32.51667	-98.05	19960608	9999	9999	0	0	0
GHCND:USC00415243	LIPAN TX US	283.5	32.51667	-98.05	19960609	9999	9999	0	0	0
GHCND:USC00415243	LIPAN TX US	283.5	32.51667	-98.05	19960610	9999	9999	0	0	0
GHCND:USC00415243	LIPAN TX US	283.5	32.51667	-98.05	19960611	9999	9999	0	0	0
GHCND:USC00415243	LIPAN TX US	283.5	32.51667	-98.05	19960612	9999	9999	0	0	0
GHCND:USC00415243	LIPAN TX US	283.5	32.51667	-98.05	19960613	9999	9999	0	0	0
GHCND:USC00415243	LIPAN TX US	283.5	32.51667	-98.05	19960614	9999	9999	0	0	0
GHCND:USC00415243	LIPAN TX US	283.5	32.51667	-98.05	19960615	9999	9999	0	0	0
GHCND:USC00415243	LIPAN TX US	283.5	32.51667	-98.05	19960616	9999	9999	0	0	0
GHCND:USC00415243	LIPAN TX US	283.5	32.51667	-98.05	19960617	9999	9999	0	0	0
GHCND:USC00415243	LIPAN TX US	283.5	32.51667	-98.05	19960618	9999	9999	0	0	0
GHCND:USC00415243	LIPAN TX US	283.5	32.51667	-98.05	19960619	9999	9999	0	0	0
GHCND:USC00415243	LIPAN TX US	283.5	32.51667	-98.05	19960620	9999	9999	0	0	0
GHCND:USC00415243	LIPAN TX US	283.5	32.51667	-98.05	19960621	9999	9999	0	0	0
GHCND:USC00415243	LIPAN TX US	283.5	32.51667	-98.05	19960622	9999	9999	0	0	0
GHCND:USC00415243	LIPAN TX US	283.5	32.51667	-98.05	19960623	9999	9999	0	0	0
GHCND:USC00415243	LIPAN TX US	283.5	32.51667	-98.05	19960624	9999	9999	0	0	0
GHCND:USC00415243	LIPAN TX US	283.5	32.51667	-98.05	19960625	9999	9999	0	0	0
GHCND:USC00415243	LIPAN TX US	283.5	32.51667	-98.05	19960626	9999	9999	0	0	0
GHCND:USC00415243	LIPAN TX US	283.5	32.51667	-98.05	19960627	9999	9999	0	0	0
GHCND:USC00415243	LIPAN TX US	283.5	32.51667	-98.05	19960628	9999	9999	0	0	0
GHCND:USC00415243	LIPAN TX US	283.5	32.51667	-98.05	19960629	9999	9999	0	0	0
GHCND:USC00415243	LIPAN TX US	283.5	32.51667	-98.05	19960630	9999	9999	0	0	0
GHCND:USC00415243	LIPAN TX US	283.5	32.51667	-98.05	19960701	9999	9999	0	0	0
GHCND:USC00415243	LIPAN TX US	283.5	32.51667	-98.05	19960702	9999	9999	0	0	0
GHCND:USC00415243	LIPAN TX US	283.5	32.51667	-98.05	19960703	9999	9999	0	0	0
GHCND:USC00415243	LIPAN TX US	283.5	32.51667	-98.05	19960704	9999	9999	0	0	0
GHCND:USC00415243	LIPAN TX US	283.5	32.51667	-98.05	19960705	9999	9999	0	0	0
GHCND:USC00415243	LIPAN TX US	283.5	32.51667	-98.05	19960706	9999	9999	0	0	0
GHCND:USC00415243	LIPAN TX US	283.5	32.51667	-98.05	19960707	9999	9999	0	0	0

STATION	STATION_NAME	ELEVATION	LATITUDE	LONGITUDE	DATE	DAPR	MDPR	PRCP	SNOW	SNWD
GHCND:USC00415243	LIPAN TX US	283.5	32.51667	-98.05	19960708	9999	9999	0	0	0
GHCND:USC00415243	LIPAN TX US	283.5	32.51667	-98.05	19960709	9999	9999	0	0	0
GHCND:USC00415243	LIPAN TX US	283.5	32.51667	-98.05	19960710	9999	9999	0	0	0
GHCND:USC00415243	LIPAN TX US	283.5	32.51667	-98.05	19960711	9999	9999	0	0	0
GHCND:USC00415243	LIPAN TX US	283.5	32.51667	-98.05	19960712	9999	9999	102	0	0
GHCND:USC00415243	LIPAN TX US	283.5	32.51667	-98.05	19960713	9999	9999	152	0	0
GHCND:USC00415243	LIPAN TX US	283.5	32.51667	-98.05	19960714	9999	9999	76	0	0
GHCND:USC00415243	LIPAN TX US	283.5	32.51667	-98.05	19960715	9999	9999	229	0	0
GHCND:USC00415243	LIPAN TX US	283.5	32.51667	-98.05	19960716	9999	9999	0	0	0
GHCND:USC00415243	LIPAN TX US	283.5	32.51667	-98.05	19960717	9999	9999	0	0	0
GHCND:USC00415243	LIPAN TX US	283.5	32.51667	-98.05	19960718	9999	9999	0	0	0
GHCND:USC00415243	LIPAN TX US	283.5	32.51667	-98.05	19960719	9999	9999	0	0	0
GHCND:USC00415243	LIPAN TX US	283.5	32.51667	-98.05	19960720	9999	9999	0	0	0
GHCND:USC00415243	LIPAN TX US	283.5	32.51667	-98.05	19960721	9999	9999	0	0	0
GHCND:USC00415243	LIPAN TX US	283.5	32.51667	-98.05	19960722	9999	9999	0	0	0
GHCND:USC00415243	LIPAN TX US	283.5	32.51667	-98.05	19960723	9999	9999	0	0	0
GHCND:USC00415243	LIPAN TX US	283.5	32.51667	-98.05	19960724	9999	9999	0	0	0
GHCND:USC00415243	LIPAN TX US	283.5	32.51667	-98.05	19960725	9999	9999	0	0	0
GHCND:USC00415243	LIPAN TX US	283.5	32.51667	-98.05	19960726	9999	9999	0	0	0
GHCND:USC00415243	LIPAN TX US	283.5	32.51667	-98.05	19960727	9999	9999	0	0	0
GHCND:USC00415243	LIPAN TX US	283.5	32.51667	-98.05	19960728	9999	9999	0	0	0
GHCND:USC00415243	LIPAN TX US	283.5	32.51667	-98.05	19960729	9999	9999	0	0	0
GHCND:USC00415243	LIPAN TX US	283.5	32.51667	-98.05	19960730	9999	9999	0	0	0
GHCND:USC00415243	LIPAN TX US	283.5	32.51667	-98.05	19960731	9999	9999	0	0	0
GHCND:USC00415243	LIPAN TX US	283.5	32.51667	-98.05	19960801	9999	9999	0	0	0
GHCND:USC00415243	LIPAN TX US	283.5	32.51667	-98.05	19960802	9999	9999	0	0	0
GHCND:USC00415243	LIPAN TX US	283.5	32.51667	-98.05	19960803	9999	9999	0	0	0
GHCND:USC00415243	LIPAN TX US	283.5	32.51667	-98.05	19960804	9999	9999	0	0	0
GHCND:USC00415243	LIPAN TX US	283.5	32.51667	-98.05	19960805	9999	9999	0	0	0
GHCND:USC00415243	LIPAN TX US	283.5	32.51667	-98.05	19960806	9999	9999	0	0	0
GHCND:USC00415243	LIPAN TX US	283.5	32.51667	-98.05	19960807	9999	9999	0	0	0
GHCND:USC00415243	LIPAN TX US	283.5	32.51667	-98.05	19960808	9999	9999	0	0	0
GHCND:USC00415243	LIPAN TX US	283.5	32.51667	-98.05	19960809	9999	9999	0	0	0
GHCND:USC00415243	LIPAN TX US	283.5	32.51667	-98.05	19960810	9999	9999	0	0	0
GHCND:USC00415243	LIPAN TX US	283.5	32.51667	-98.05	19960811	9999	9999	0	0	0
GHCND:USC00415243	LIPAN TX US	283.5	32.51667	-98.05	19960812	9999	9999	0	0	0
GHCND:USC00415243	LIPAN TX US	283.5	32.51667	-98.05	19960813	9999	9999	0	0	0
GHCND:USC00415243	LIPAN TX US	283.5	32.51667	-98.05	19960814	9999	9999	0	0	0
GHCND:USC00415243	LIPAN TX US	283.5	32.51667	-98.05	19960815	9999	9999	0	0	0
GHCND:USC00415243	LIPAN TX US	283.5	32.51667	-98.05	19960816	9999	9999	102	0	0
GHCND:USC00415243	LIPAN TX US	283.5	32.51667	-98.05	19960817	9999	9999	25	0	0

STATION	STATION_NAME	ELEVATION	LATITUDE	LONGITUDE	DATE	DAPR	MDPR	PRCP	SNOW	SNWD
GHCND:USC00415243	LIPAN TX US	283.5	32.51667	-98.05	19960818	9999	9999	0	0	0
GHCND:USC00415243	LIPAN TX US	283.5	32.51667	-98.05	19960819	9999	9999	0	0	0
GHCND:USC00415243	LIPAN TX US	283.5	32.51667	-98.05	19960820	9999	9999	0	0	0
GHCND:USC00415243	LIPAN TX US	283.5	32.51667	-98.05	19960821	9999	9999	0	0	0
GHCND:USC00415243	LIPAN TX US	283.5	32.51667	-98.05	19960822	9999	9999	0	0	0
GHCND:USC00415243	LIPAN TX US	283.5	32.51667	-98.05	19960823	9999	9999	0	0	0
GHCND:USC00415243	LIPAN TX US	283.5	32.51667	-98.05	19960824	9999	9999	0	0	0
GHCND:USC00415243	LIPAN TX US	283.5	32.51667	-98.05	19960825	9999	9999	203	0	0
GHCND:USC00415243	LIPAN TX US	283.5	32.51667	-98.05	19960826	9999	9999	0	0	0
GHCND:USC00415243	LIPAN TX US	283.5	32.51667	-98.05	19960827	9999	9999	457	0	0
GHCND:USC00415243	LIPAN TX US	283.5	32.51667	-98.05	19960828	9999	9999	533	0	0
GHCND:USC00415243	LIPAN TX US	283.5	32.51667	-98.05	19960829	9999	9999	483	0	0
GHCND:USC00415243	LIPAN TX US	283.5	32.51667	-98.05	19960830	9999	9999	0	0	0
GHCND:USC00415243	LIPAN TX US	283.5	32.51667	-98.05	19960831	9999	9999	0	0	0
GHCND:USC00415243	LIPAN TX US	283.5	32.51667	-98.05	19960901	9999	9999	102	0	0
GHCND:USC00415243	LIPAN TX US	283.5	32.51667	-98.05	19960902	9999	9999	0	0	0
GHCND:USC00415243	LIPAN TX US	283.5	32.51667	-98.05	19960903	9999	9999	0	0	0
GHCND:USC00415243	LIPAN TX US	283.5	32.51667	-98.05	19960904	9999	9999	0	0	0
GHCND:USC00415243	LIPAN TX US	283.5	32.51667	-98.05	19960905	9999	9999	0	0	0
GHCND:USC00415243	LIPAN TX US	283.5	32.51667	-98.05	19960906	9999	9999	0	0	0
GHCND:USC00415243	LIPAN TX US	283.5	32.51667	-98.05	19960907	9999	9999	0	0	0
GHCND:USC00415243	LIPAN TX US	283.5	32.51667	-98.05	19960908	9999	9999	0	0	0
GHCND:USC00415243	LIPAN TX US	283.5	32.51667	-98.05	19960909	9999	9999	0	0	0
GHCND:USC00415243	LIPAN TX US	283.5	32.51667	-98.05	19960910	9999	9999	0	0	0
GHCND:USC00415243	LIPAN TX US	283.5	32.51667	-98.05	19960911	9999	9999	0	0	0
GHCND:USC00415243	LIPAN TX US	283.5	32.51667	-98.05	19960912	9999	9999	0	0	0
GHCND:USC00415243	LIPAN TX US	283.5	32.51667	-98.05	19960913	9999	9999	0	0	0
GHCND:USC00415243	LIPAN TX US	283.5	32.51667	-98.05	19960914	9999	9999	0	0	0
GHCND:USC00415243	LIPAN TX US	283.5	32.51667	-98.05	19960915	9999	9999	356	0	0
GHCND:USC00415243	LIPAN TX US	283.5	32.51667	-98.05	19960916	9999	9999	0	0	0
GHCND:USC00415243	LIPAN TX US	283.5	32.51667	-98.05	19960917	9999	9999	0	0	0
GHCND:USC00415243	LIPAN TX US	283.5	32.51667	-98.05	19960918	9999	9999	203	0	0
GHCND:USC00415243	LIPAN TX US	283.5	32.51667	-98.05	19960919	9999	9999	279	0	0
GHCND:USC00415243	LIPAN TX US	283.5	32.51667	-98.05	19960920	9999	9999	0	0	0
GHCND:USC00415243	LIPAN TX US	283.5	32.51667	-98.05	19960921	9999	9999	0	0	0
GHCND:USC00415243	LIPAN TX US	283.5	32.51667	-98.05	19960922	9999	9999	0	0	0
GHCND:USC00415243	LIPAN TX US	283.5	32.51667	-98.05	19960923	9999	9999	0	0	0
GHCND:USC00415243	LIPAN TX US	283.5	32.51667	-98.05	19960924	9999	9999	0	0	0
GHCND:USC00415243	LIPAN TX US	283.5	32.51667	-98.05	19960925	9999	9999	0	0	0
GHCND:USC00415243	LIPAN TX US	283.5	32.51667	-98.05	19960926	9999	9999	0	0	0
GHCND:USC00415243	LIPAN TX US	283.5	32.51667	-98.05	19960927	9999	9999	0	0	0

STATION	STATION_NAME	ELEVATION	LATITUDE	LONGITUDE	DATE	DAPR	MDPR	PRCP	SNOW	SNWD
GHCND:USC00415243	LIPAN TX US	283.5	32.51667	-98.05	19960928	9999	9999	0	0	0
GHCND:USC00415243	LIPAN TX US	283.5	32.51667	-98.05	19960929	9999	9999	0	0	0
GHCND:USC00415243	LIPAN TX US	283.5	32.51667	-98.05	19960930	9999	9999	0	0	0
GHCND:USC00415243	LIPAN TX US	283.5	32.51667	-98.05	19961001	9999	9999	0	0	0
GHCND:USC00415243	LIPAN TX US	283.5	32.51667	-98.05	19961002	9999	9999	0	0	0
GHCND:USC00415243	LIPAN TX US	283.5	32.51667	-98.05	19961003	9999	9999	0	0	0
GHCND:USC00415243	LIPAN TX US	283.5	32.51667	-98.05	19961004	9999	9999	0	0	0
GHCND:USC00415243	LIPAN TX US	283.5	32.51667	-98.05	19961005	9999	9999	0	0	0
GHCND:USC00415243	LIPAN TX US	283.5	32.51667	-98.05	19961006	9999	9999	0	0	0
GHCND:USC00415243	LIPAN TX US	283.5	32.51667	-98.05	19961007	9999	9999	0	0	0
GHCND:USC00415243	LIPAN TX US	283.5	32.51667	-98.05	19961008	9999	9999	0	0	0
GHCND:USC00415243	LIPAN TX US	283.5	32.51667	-98.05	19961009	9999	9999	0	0	0
GHCND:USC00415243	LIPAN TX US	283.5	32.51667	-98.05	19961010	9999	9999	0	0	0
GHCND:USC00415243	LIPAN TX US	283.5	32.51667	-98.05	19961011	9999	9999	0	0	0
GHCND:USC00415243	LIPAN TX US	283.5	32.51667	-98.05	19961012	9999	9999	0	0	0
GHCND:USC00415243	LIPAN TX US	283.5	32.51667	-98.05	19961013	9999	9999	0	0	0
GHCND:USC00415243	LIPAN TX US	283.5	32.51667	-98.05	19961014	9999	9999	0	0	0
GHCND:USC00415243	LIPAN TX US	283.5	32.51667	-98.05	19961015	9999	9999	0	0	0
GHCND:USC00415243	LIPAN TX US	283.5	32.51667	-98.05	19961016	9999	9999	0	0	0
GHCND:USC00415243	LIPAN TX US	283.5	32.51667	-98.05	19961017	9999	9999	0	0	0
GHCND:USC00415243	LIPAN TX US	283.5	32.51667	-98.05	19961018	9999	9999	0	0	0
GHCND:USC00415243	LIPAN TX US	283.5	32.51667	-98.05	19961019	9999	9999	0	0	0
GHCND:USC00415243	LIPAN TX US	283.5	32.51667	-98.05	19961020	9999	9999	0	0	0
GHCND:USC00415243	LIPAN TX US	283.5	32.51667	-98.05	19961021	9999	9999	140	0	0
GHCND:USC00415243	LIPAN TX US	283.5	32.51667	-98.05	19961022	9999	9999	0	0	0
GHCND:USC00415243	LIPAN TX US	283.5	32.51667	-98.05	19961023	9999	9999	0	0	0
GHCND:USC00415243	LIPAN TX US	283.5	32.51667	-98.05	19961024	9999	9999	0	0	0
GHCND:USC00415243	LIPAN TX US	283.5	32.51667	-98.05	19961025	9999	9999	0	0	0
GHCND:USC00415243	LIPAN TX US	283.5	32.51667	-98.05	19961026	9999	9999	0	0	0
GHCND:USC00415243	LIPAN TX US	283.5	32.51667	-98.05	19961027	9999	9999	0	0	0
GHCND:USC00415243	LIPAN TX US	283.5	32.51667	-98.05	19961028	9999	9999	508	0	0
GHCND:USC00415243	LIPAN TX US	283.5	32.51667	-98.05	19961029	9999	9999	0	0	0
GHCND:USC00415243	LIPAN TX US	283.5	32.51667	-98.05	19961030	9999	9999	0	0	0
GHCND:USC00415243	LIPAN TX US	283.5	32.51667	-98.05	19961031	9999	9999	0	0	0
GHCND:USC00415243	LIPAN TX US	283.5	32.51667	-98.05	19961101	9999	9999	0	0	0
GHCND:USC00415243	LIPAN TX US	283.5	32.51667	-98.05	19961102	9999	9999	0	0	0
GHCND:USC00415243	LIPAN TX US	283.5	32.51667	-98.05	19961103	9999	9999	0	0	0
GHCND:USC00415243	LIPAN TX US	283.5	32.51667	-98.05	19961104	9999	9999	0	0	0
GHCND:USC00415243	LIPAN TX US	283.5	32.51667	-98.05	19961105	9999	9999	0	0	0
GHCND:USC00415243	LIPAN TX US	283.5	32.51667	-98.05	19961106	9999	9999	0	0	0
GHCND:USC00415243	LIPAN TX US	283.5	32.51667	-98.05	19961107	9999	9999	508	0	0

STATION	STATION_NAME	ELEVATION	LATITUDE	LONGITUDE	DATE	DAPR	MDPR	PRCP	SNOW	SNWD
GHCND:USC00415243	LIPAN TX US	283.5	32.51667	-98.05	19961108	9999	9999	0	0	0
GHCND:USC00415243	LIPAN TX US	283.5	32.51667	-98.05	19961109	9999	9999	0	0	0
GHCND:USC00415243	LIPAN TX US	283.5	32.51667	-98.05	19961110	9999	9999	0	0	0
GHCND:USC00415243	LIPAN TX US	283.5	32.51667	-98.05	19961111	9999	9999	0	0	0
GHCND:USC00415243	LIPAN TX US	283.5	32.51667	-98.05	19961112	9999	9999	0	0	0
GHCND:USC00415243	LIPAN TX US	283.5	32.51667	-98.05	19961113	9999	9999	0	0	0
GHCND:USC00415243	LIPAN TX US	283.5	32.51667	-98.05	19961114	9999	9999	0	0	0
GHCND:USC00415243	LIPAN TX US	283.5	32.51667	-98.05	19961115	9999	9999	0	0	0
GHCND:USC00415243	LIPAN TX US	283.5	32.51667	-98.05	19961116	9999	9999	0	0	0
GHCND:USC00415243	LIPAN TX US	283.5	32.51667	-98.05	19961117	9999	9999	0	0	0
GHCND:USC00415243	LIPAN TX US	283.5	32.51667	-98.05	19961118	9999	9999	0	0	0
GHCND:USC00415243	LIPAN TX US	283.5	32.51667	-98.05	19961119	9999	9999	0	0	0
GHCND:USC00415243	LIPAN TX US	283.5	32.51667	-98.05	19961120	9999	9999	0	0	0
GHCND:USC00415243	LIPAN TX US	283.5	32.51667	-98.05	19961121	9999	9999	0	0	0
GHCND:USC00415243	LIPAN TX US	283.5	32.51667	-98.05	19961122	9999	9999	0	0	0
GHCND:USC00415243	LIPAN TX US	283.5	32.51667	-98.05	19961123	9999	9999	0	0	0
GHCND:USC00415243	LIPAN TX US	283.5	32.51667	-98.05	19961124	9999	9999	533	0	0
GHCND:USC00415243	LIPAN TX US	283.5	32.51667	-98.05	19961125	9999	9999	0	0	0
GHCND:USC00415243	LIPAN TX US	283.5	32.51667	-98.05	19961126	9999	9999	0	0	0
GHCND:USC00415243	LIPAN TX US	283.5	32.51667	-98.05	19961127	9999	9999	0	0	0
GHCND:USC00415243	LIPAN TX US	283.5	32.51667	-98.05	19961128	9999	9999	0	0	0
GHCND:USC00415243	LIPAN TX US	283.5	32.51667	-98.05	19961129	9999	9999	508	0	0
GHCND:USC00415243	LIPAN TX US	283.5	32.51667	-98.05	19961130	9999	9999	0	0	0
GHCND:USC00415243	LIPAN TX US	283.5	32.51667	-98.05	19961201	9999	9999	0	0	0
GHCND:USC00415243	LIPAN TX US	283.5	32.51667	-98.05	19961202	9999	9999	0	0	0
GHCND:USC00415243	LIPAN TX US	283.5	32.51667	-98.05	19961203	9999	9999	0	0	0
GHCND:USC00415243	LIPAN TX US	283.5	32.51667	-98.05	19961204	9999	9999	0	0	0
GHCND:USC00415243	LIPAN TX US	283.5	32.51667	-98.05	19961205	9999	9999	0	0	0
GHCND:USC00415243	LIPAN TX US	283.5	32.51667	-98.05	19961206	9999	9999	0	0	0
GHCND:USC00415243	LIPAN TX US	283.5	32.51667	-98.05	19961207	9999	9999	0	0	0
GHCND:USC00415243	LIPAN TX US	283.5	32.51667	-98.05	19961208	9999	9999	0	0	0
GHCND:USC00415243	LIPAN TX US	283.5	32.51667	-98.05	19961209	9999	9999	0	0	0
GHCND:USC00415243	LIPAN TX US	283.5	32.51667	-98.05	19961210	9999	9999	0	0	0
GHCND:USC00415243	LIPAN TX US	283.5	32.51667	-98.05	19961211	9999	9999	0	0	0
GHCND:USC00415243	LIPAN TX US	283.5	32.51667	-98.05	19961212	9999	9999	0	0	0
GHCND:USC00415243	LIPAN TX US	283.5	32.51667	-98.05	19961213	9999	9999	0	0	0
GHCND:USC00415243	LIPAN TX US	283.5	32.51667	-98.05	19961214	9999	9999	0	0	0
GHCND:USC00415243	LIPAN TX US	283.5	32.51667	-98.05	19961215	9999	9999	0	0	0
GHCND:USC00415243	LIPAN TX US	283.5	32.51667	-98.05	19961216	9999	9999	0	0	0
GHCND:USC00415243	LIPAN TX US	283.5	32.51667	-98.05	19961217	9999	9999	0	0	0
GHCND:USC00415243	LIPAN TX US	283.5	32.51667	-98.05	19961218	9999	9999	0	0	0

STATION	STATION_NAME	ELEVATION	LATITUDE	LONGITUDE	DATE	DAPR	MDPR	PRCP	SNOW	SNWD
GHCND:USC00415243	LIPAN TX US	283.5	32.51667	-98.05	19961219	9999	9999	0	0	0
GHCND:USC00415243	LIPAN TX US	283.5	32.51667	-98.05	19961220	9999	9999	0	0	0
GHCND:USC00415243	LIPAN TX US	283.5	32.51667	-98.05	19961221	9999	9999	0	0	0
GHCND:USC00415243	LIPAN TX US	283.5	32.51667	-98.05	19961222	9999	9999	0	0	0
GHCND:USC00415243	LIPAN TX US	283.5	32.51667	-98.05	19961223	9999	9999	0	0	0
GHCND:USC00415243	LIPAN TX US	283.5	32.51667	-98.05	19961224	9999	9999	0	0	0
GHCND:USC00415243	LIPAN TX US	283.5	32.51667	-98.05	19961225	9999	9999	0	0	0
GHCND:USC00415243	LIPAN TX US	283.5	32.51667	-98.05	19961226	9999	9999	0	0	0
GHCND:USC00415243	LIPAN TX US	283.5	32.51667	-98.05	19961227	9999	9999	0	0	0
GHCND:USC00415243	LIPAN TX US	283.5	32.51667	-98.05	19961228	9999	9999	0	0	0
GHCND:USC00415243	LIPAN TX US	283.5	32.51667	-98.05	19961229	9999	9999	0	0	0
GHCND:USC00415243	LIPAN TX US	283.5	32.51667	-98.05	19961230	9999	9999	0	0	0
GHCND:USC00415243	LIPAN TX US	283.5	32.51667	-98.05	19961231	9999	9999	0	0	0
GHCND:USC00415243	LIPAN TX US	283.5	32.51667	-98.05	19970101	9999	9999	0	0	0
GHCND:USC00415243	LIPAN TX US	283.5	32.51667	-98.05	19970102	9999	9999	0	0	0
GHCND:USC00415243	LIPAN TX US	283.5	32.51667	-98.05	19970103	9999	9999	0	0	0
GHCND:USC00415243	LIPAN TX US	283.5	32.51667	-98.05	19970104	9999	9999	0	0	0
GHCND:USC00415243	LIPAN TX US	283.5	32.51667	-98.05	19970105	9999	9999	13	0	0
GHCND:USC00415243	LIPAN TX US	283.5	32.51667	-98.05	19970106	9999	9999	0	0	0
GHCND:USC00415243	LIPAN TX US	283.5	32.51667	-98.05	19970107	9999	9999	0	0	0
GHCND:USC00415243	LIPAN TX US	283.5	32.51667	-98.05	19970108	9999	9999	0	0	0
GHCND:USC00415243	LIPAN TX US	283.5	32.51667	-98.05	19970109	9999	9999	0	0	0
GHCND:USC00415243	LIPAN TX US	283.5	32.51667	-98.05	19970110	9999	9999	0	0	0
GHCND:USC00415243	LIPAN TX US	283.5	32.51667	-98.05	19970111	9999	9999	0	0	0
GHCND:USC00415243	LIPAN TX US	283.5	32.51667	-98.05	19970112	9999	9999	0	0	0
GHCND:USC00415243	LIPAN TX US	283.5	32.51667	-98.05	19970113	9999	9999	0	0	0
GHCND:USC00415243	LIPAN TX US	283.5	32.51667	-98.05	19970114	9999	9999	0	0	0
GHCND:USC00415243	LIPAN TX US	283.5	32.51667	-98.05	19970115	9999	9999	15	0	0
GHCND:USC00415243	LIPAN TX US	283.5	32.51667	-98.05	19970116	9999	9999	0	0	0
GHCND:USC00415243	LIPAN TX US	283.5	32.51667	-98.05	19970117	9999	9999	0	0	0
GHCND:USC00415243	LIPAN TX US	283.5	32.51667	-98.05	19970118	9999	9999	0	0	0
GHCND:USC00415243	LIPAN TX US	283.5	32.51667	-98.05	19970119	9999	9999	0	0	0
GHCND:USC00415243	LIPAN TX US	283.5	32.51667	-98.05	19970120	9999	9999	0	0	0
GHCND:USC00415243	LIPAN TX US	283.5	32.51667	-98.05	19970121	9999	9999	0	0	0
GHCND:USC00415243	LIPAN TX US	283.5	32.51667	-98.05	19970122	9999	9999	0	0	0
GHCND:USC00415243	LIPAN TX US	283.5	32.51667	-98.05	19970123	9999	9999	0	0	0
GHCND:USC00415243	LIPAN TX US	283.5	32.51667	-98.05	19970124	9999	9999	0	0	0
GHCND:USC00415243	LIPAN TX US	283.5	32.51667	-98.05	19970125	9999	9999	0	0	0
GHCND:USC00415243	LIPAN TX US	283.5	32.51667	-98.05	19970126	9999	9999	0	0	0
GHCND:USC00415243	LIPAN TX US	283.5	32.51667	-98.05	19970127	9999	9999	0	0	0
GHCND:USC00415243	LIPAN TX US	283.5	32.51667	-98.05	19970128	9999	9999	0	0	0

STATION	STATION_NAME	ELEVATION	LATITUDE	LONGITUDE	DATE	DAPR	MDPR	PRCP	SNOW	SNWD
GHCND:USC00415243	LIPAN TX US	283.5	32.51667	-98.05	19970129	9999	9999	0	0	0
GHCND:USC00415243	LIPAN TX US	283.5	32.51667	-98.05	19970130	9999	9999	0	0	0
GHCND:USC00415243	LIPAN TX US	283.5	32.51667	-98.05	19970131	9999	9999	0	0	0
GHCND:USC00415243	LIPAN TX US	283.5	32.51667	-98.05	19970201	9999	9999	0	0	0
GHCND:USC00415243	LIPAN TX US	283.5	32.51667	-98.05	19970202	9999	9999	0	0	0
GHCND:USC00415243	LIPAN TX US	283.5	32.51667	-98.05	19970203	9999	9999	0	0	0
GHCND:USC00415243	LIPAN TX US	283.5	32.51667	-98.05	19970204	9999	9999	0	0	0
GHCND:USC00415243	LIPAN TX US	283.5	32.51667	-98.05	19970205	9999	9999	0	0	0
GHCND:USC00415243	LIPAN TX US	283.5	32.51667	-98.05	19970206	9999	9999	0	0	0
GHCND:USC00415243	LIPAN TX US	283.5	32.51667	-98.05	19970207	9999	9999	457	0	0
GHCND:USC00415243	LIPAN TX US	283.5	32.51667	-98.05	19970208	9999	9999	152	0	0
GHCND:USC00415243	LIPAN TX US	283.5	32.51667	-98.05	19970209	9999	9999	0	0	0
GHCND:USC00415243	LIPAN TX US	283.5	32.51667	-98.05	19970210	9999	9999	0	0	0
GHCND:USC00415243	LIPAN TX US	283.5	32.51667	-98.05	19970211	9999	9999	0	0	0
GHCND:USC00415243	LIPAN TX US	283.5	32.51667	-98.05	19970212	9999	9999	432	0	0
GHCND:USC00415243	LIPAN TX US	283.5	32.51667	-98.05	19970213	9999	9999	0	0	0
GHCND:USC00415243	LIPAN TX US	283.5	32.51667	-98.05	19970214	9999	9999	0	0	0
GHCND:USC00415243	LIPAN TX US	283.5	32.51667	-98.05	19970215	9999	9999	0	0	0
GHCND:USC00415243	LIPAN TX US	283.5	32.51667	-98.05	19970216	9999	9999	0	0	0
GHCND:USC00415243	LIPAN TX US	283.5	32.51667	-98.05	19970217	9999	9999	0	0	0
GHCND:USC00415243	LIPAN TX US	283.5	32.51667	-98.05	19970218	9999	9999	0	0	0
GHCND:USC00415243	LIPAN TX US	283.5	32.51667	-98.05	19970219	9999	9999	330	0	0
GHCND:USC00415243	LIPAN TX US	283.5	32.51667	-98.05	19970220	9999	9999	0	0	0
GHCND:USC00415243	LIPAN TX US	283.5	32.51667	-98.05	19970221	9999	9999	0	0	0
GHCND:USC00415243	LIPAN TX US	283.5	32.51667	-98.05	19970222	9999	9999	0	0	0
GHCND:USC00415243	LIPAN TX US	283.5	32.51667	-98.05	19970223	9999	9999	0	0	0
GHCND:USC00415243	LIPAN TX US	283.5	32.51667	-98.05	19970224	9999	9999	127	0	0
GHCND:USC00415243	LIPAN TX US	283.5	32.51667	-98.05	19970225	9999	9999	152	0	0
GHCND:USC00415243	LIPAN TX US	283.5	32.51667	-98.05	19970226	9999	9999	0	0	0
GHCND:USC00415243	LIPAN TX US	283.5	32.51667	-98.05	19970227	9999	9999	0	0	0
GHCND:USC00415243	LIPAN TX US	283.5	32.51667	-98.05	19970228	9999	9999	0	0	0
GHCND:USC00415243	LIPAN TX US	283.5	32.51667	-98.05	19970301	9999	9999	0	0	0
GHCND:USC00415243	LIPAN TX US	283.5	32.51667	-98.05	19970302	9999	9999	406	0	0
GHCND:USC00415243	LIPAN TX US	283.5	32.51667	-98.05	19970303	9999	9999	0	0	0
GHCND:USC00415243	LIPAN TX US	283.5	32.51667	-98.05	19970304	9999	9999	0	0	0
GHCND:USC00415243	LIPAN TX US	283.5	32.51667	-98.05	19970305	9999	9999	0	0	0
GHCND:USC00415243	LIPAN TX US	283.5	32.51667	-98.05	19970306	9999	9999	0	0	0
GHCND:USC00415243	LIPAN TX US	283.5	32.51667	-98.05	19970307	9999	9999	0	0	0
GHCND:USC00415243	LIPAN TX US	283.5	32.51667	-98.05	19970308	9999	9999	0	0	0
GHCND:USC00415243	LIPAN TX US	283.5	32.51667	-98.05	19970309	9999	9999	0	0	0
GHCND:USC00415243	LIPAN TX US	283.5	32.51667	-98.05	19970310	9999	9999	0	0	0



STATION	STATION_NAME	ELEVATION	LATITUDE	LONGITUDE	DATE	DAPR	MDPR	PRCP	SNOW	SNWD
GHCND:USC00415243	LIPAN TX US	283.5	32.51667	-98.05	19970311	9999	9999	0	0	0
GHCND:USC00415243	LIPAN TX US	283.5	32.51667	-98.05	19970312	9999	9999	152	0	0
GHCND:USC00415243	LIPAN TX US	283.5	32.51667	-98.05	19970313	9999	9999	0	0	0
GHCND:USC00415243	LIPAN TX US	283.5	32.51667	-98.05	19970314	9999	9999	0	0	0
GHCND:USC00415243	LIPAN TX US	283.5	32.51667	-98.05	19970315	9999	9999	0	0	0
GHCND:USC00415243	LIPAN TX US	283.5	32.51667	-98.05	19970316	9999	9999	0	0	0
GHCND:USC00415243	LIPAN TX US	283.5	32.51667	-98.05	19970317	9999	9999	0	0	0
GHCND:USC00415243	LIPAN TX US	283.5	32.51667	-98.05	19970318	9999	9999	0	0	0
GHCND:USC00415243	LIPAN TX US	283.5	32.51667	-98.05	19970319	9999	9999	0	0	0
GHCND:USC00415243	LIPAN TX US	283.5	32.51667	-98.05	19970320	9999	9999	0	0	0
GHCND:USC00415243	LIPAN TX US	283.5	32.51667	-98.05	19970321	9999	9999	0	0	0
GHCND:USC00415243	LIPAN TX US	283.5	32.51667	-98.05	19970322	9999	9999	0	0	0
GHCND:USC00415243	LIPAN TX US	283.5	32.51667	-98.05	19970323	9999	9999	178	0	0
GHCND:USC00415243	LIPAN TX US	283.5	32.51667	-98.05	19970324	9999	9999	0	0	0
GHCND:USC00415243	LIPAN TX US	283.5	32.51667	-98.05	19970325	9999	9999	0	0	0
GHCND:USC00415243	LIPAN TX US	283.5	32.51667	-98.05	19970326	9999	9999	0	0	0
GHCND:USC00415243	LIPAN TX US	283.5	32.51667	-98.05	19970327	9999	9999	0	0	0
GHCND:USC00415243	LIPAN TX US	283.5	32.51667	-98.05	19970328	9999	9999	0	0	0
GHCND:USC00415243	LIPAN TX US	283.5	32.51667	-98.05	19970329	9999	9999	0	0	0
GHCND:USC00415243	LIPAN TX US	283.5	32.51667	-98.05	19970330	9999	9999	0	0	0
GHCND:USC00415243	LIPAN TX US	283.5	32.51667	-98.05	19970331	9999	9999	0	0	0
GHCND:USC00415243	LIPAN TX US	283.5	32.51667	-98.05	19970401	9999	9999	0	0	0
GHCND:USC00415243	LIPAN TX US	283.5	32.51667	-98.05	19970402	9999	9999	0	0	0
GHCND:USC00415243	LIPAN TX US	283.5	32.51667	-98.05	19970403	9999	9999	0	0	0
GHCND:USC00415243	LIPAN TX US	283.5	32.51667	-98.05	19970404	9999	9999	584	0	0
GHCND:USC00415243	LIPAN TX US	283.5	32.51667	-98.05	19970405	9999	9999	152	0	0
GHCND:USC00415243	LIPAN TX US	283.5	32.51667	-98.05	19970406	9999	9999	0	0	0
GHCND:USC00415243	LIPAN TX US	283.5	32.51667	-98.05	19970407	9999	9999	0	0	0
GHCND:USC00415243	LIPAN TX US	283.5	32.51667	-98.05	19970408	9999	9999	0	0	0
GHCND:USC00415243	LIPAN TX US	283.5	32.51667	-98.05	19970409	9999	9999	0	0	0
GHCND:USC00415243	LIPAN TX US	283.5	32.51667	-98.05	19970410	9999	9999	0	0	0
GHCND:USC00415243	LIPAN TX US	283.5	32.51667	-98.05	19970411	9999	9999	0	0	0
GHCND:USC00415243	LIPAN TX US	283.5	32.51667	-98.05	19970412	9999	9999	0	0	0
GHCND:USC00415243	LIPAN TX US	283.5	32.51667	-98.05	19970413	9999	9999	0	0	0
GHCND:USC00415243	LIPAN TX US	283.5	32.51667	-98.05	19970414	9999	9999	0	0	0
GHCND:USC00415243	LIPAN TX US	283.5	32.51667	-98.05	19970415	9999	9999	0	0	0
GHCND:USC00415243	LIPAN TX US	283.5	32.51667	-98.05	19970416	9999	9999	0	0	0
GHCND:USC00415243	LIPAN TX US	283.5	32.51667	-98.05	19970417	9999	9999	0	0	0
GHCND:USC00415243	LIPAN TX US	283.5	32.51667	-98.05	19970418	9999	9999	0	0	0
GHCND:USC00415243	LIPAN TX US	283.5	32.51667	-98.05	19970419	9999	9999	0	0	0
GHCND:USC00415243	LIPAN TX US	283.5	32.51667	-98.05	19970420	9999	9999	0	0	0

STATION	STATION_NAME	ELEVATION	LATITUDE	LONGITUDE	DATE	DAPR	MDPR	PRCP	SNOW	SNWD
GHCND:USC00415243	LIPAN TX US	283.5	32.51667	-98.05	19970421	9999	9999	51	0	0
GHCND:USC00415243	LIPAN TX US	283.5	32.51667	-98.05	19970422	9999	9999	0	0	0
GHCND:USC00415243	LIPAN TX US	283.5	32.51667	-98.05	19970423	9999	9999	0	0	0
GHCND:USC00415243	LIPAN TX US	283.5	32.51667	-98.05	19970424	9999	9999	0	0	0
GHCND:USC00415243	LIPAN TX US	283.5	32.51667	-98.05	19970425	9999	9999	381	0	0
GHCND:USC00415243	LIPAN TX US	283.5	32.51667	-98.05	19970426	9999	9999	51	0	0
GHCND:USC00415243	LIPAN TX US	283.5	32.51667	-98.05	19970427	9999	9999	0	0	0
GHCND:USC00415243	LIPAN TX US	283.5	32.51667	-98.05	19970428	9999	9999	0	0	0
GHCND:USC00415243	LIPAN TX US	283.5	32.51667	-98.05	19970429	9999	9999	0	0	0
GHCND:USC00415243	LIPAN TX US	283.5	32.51667	-98.05	19970430	9999	9999	0	0	0
GHCND:USC00415243	LIPAN TX US	283.5	32.51667	-98.05	19970501	9999	9999	0	0	0
GHCND:USC00415243	LIPAN TX US	283.5	32.51667	-98.05	19970502	9999	9999	0	0	0
GHCND:USC00415243	LIPAN TX US	283.5	32.51667	-98.05	19970503	9999	9999	0	0	0
GHCND:USC00415243	LIPAN TX US	283.5	32.51667	-98.05	19970504	9999	9999	0	0	0
GHCND:USC00415243	LIPAN TX US	283.5	32.51667	-98.05	19970505	9999	9999	0	0	0
GHCND:USC00415243	LIPAN TX US	283.5	32.51667	-98.05	19970506	9999	9999	0	0	0
GHCND:USC00415243	LIPAN TX US	283.5	32.51667	-98.05	19970507	9999	9999	0	0	0
GHCND:USC00415243	LIPAN TX US	283.5	32.51667	-98.05	19970508	9999	9999	0	0	0
GHCND:USC00415243	LIPAN TX US	283.5	32.51667	-98.05	19970509	9999	9999	838	0	0
GHCND:USC00415243	LIPAN TX US	283.5	32.51667	-98.05	19970510	9999	9999	0	0	0
GHCND:USC00415243	LIPAN TX US	283.5	32.51667	-98.05	19970511	9999	9999	0	0	0
GHCND:USC00415243	LIPAN TX US	283.5	32.51667	-98.05	19970512	9999	9999	0	0	0
GHCND:USC00415243	LIPAN TX US	283.5	32.51667	-98.05	19970513	9999	9999	0	0	0
GHCND:USC00415243	LIPAN TX US	283.5	32.51667	-98.05	19970514	9999	9999	0	0	0
GHCND:USC00415243	LIPAN TX US	283.5	32.51667	-98.05	19970515	9999	9999	0	0	0
GHCND:USC00415243	LIPAN TX US	283.5	32.51667	-98.05	19970516	9999	9999	0	0	0
GHCND:USC00415243	LIPAN TX US	283.5	32.51667	-98.05	19970517	9999	9999	0	0	0
GHCND:USC00415243	LIPAN TX US	283.5	32.51667	-98.05	19970518	9999	9999	0	0	0
GHCND:USC00415243	LIPAN TX US	283.5	32.51667	-98.05	19970519	9999	9999	0	0	0
GHCND:USC00415243	LIPAN TX US	283.5	32.51667	-98.05	19970520	9999	9999	0	0	0
GHCND:USC00415243	LIPAN TX US	283.5	32.51667	-98.05	19970521	9999	9999	559	0	0
GHCND:USC00415243	LIPAN TX US	283.5	32.51667	-98.05	19970522	9999	9999	0	0	0
GHCND:USC00415243	LIPAN TX US	283.5	32.51667	-98.05	19970523	9999	9999	0	0	0
GHCND:USC00415243	LIPAN TX US	283.5	32.51667	-98.05	19970524	9999	9999	0	0	0
GHCND:USC00415243	LIPAN TX US	283.5	32.51667	-98.05	19970525	9999	9999	0	0	0
GHCND:USC00415243	LIPAN TX US	283.5	32.51667	-98.05	19970526	9999	9999	0	0	0
GHCND:USC00415243	LIPAN TX US	283.5	32.51667	-98.05	19970527	9999	9999	0	0	0
GHCND:USC00415243	LIPAN TX US	283.5	32.51667	-98.05	19970528	9999	9999	0	0	0
GHCND:USC00415243	LIPAN TX US	283.5	32.51667	-98.05	19970529	9999	9999	0	0	0
GHCND:USC00415243	LIPAN TX US	283.5	32.51667	-98.05	19970530	9999	9999	0	0	0
GHCND:USC00415243	LIPAN TX US	283.5	32.51667	-98.05	19970531	9999	9999	0	0	0

STATION	STATION_NAME	ELEVATION	LATITUDE	LONGITUDE	DATE	DAPR	MDPR	PRCP	SNOW	SNWD
GHCND:USC00415243	LIPAN TX US	283.5	32.51667	-98.05	19970601	9999	9999	0	0	0
GHCND:USC00415243	LIPAN TX US	283.5	32.51667	-98.05	19970602	9999	9999	0	0	0
GHCND:USC00415243	LIPAN TX US	283.5	32.51667	-98.05	19970603	9999	9999	0	0	0
GHCND:USC00415243	LIPAN TX US	283.5	32.51667	-98.05	19970604	9999	9999	0	0	0
GHCND:USC00415243	LIPAN TX US	283.5	32.51667	-98.05	19970605	9999	9999	0	0	0
GHCND:USC00415243	LIPAN TX US	283.5	32.51667	-98.05	19970606	9999	9999	0	0	0
GHCND:USC00415243	LIPAN TX US	283.5	32.51667	-98.05	19970607	9999	9999	0	0	0
GHCND:USC00415243	LIPAN TX US	283.5	32.51667	-98.05	19970608	9999	9999	0	0	0
GHCND:USC00415243	LIPAN TX US	283.5	32.51667	-98.05	19970609	9999	9999	127	0	0
GHCND:USC00415243	LIPAN TX US	283.5	32.51667	-98.05	19970610	9999	9999	0	0	0
GHCND:USC00415243	LIPAN TX US	283.5	32.51667	-98.05	19970611	9999	9999	0	0	0
GHCND:USC00415243	LIPAN TX US	283.5	32.51667	-98.05	19970612	9999	9999	0	0	0
GHCND:USC00415243	LIPAN TX US	283.5	32.51667	-98.05	19970613	9999	9999	0	0	0
GHCND:USC00415243	LIPAN TX US	283.5	32.51667	-98.05	19970614	9999	9999	0	0	0
GHCND:USC00415243	LIPAN TX US	283.5	32.51667	-98.05	19970615	9999	9999	432	0	0
GHCND:USC00415243	LIPAN TX US	283.5	32.51667	-98.05	19970616	9999	9999	178	0	0
GHCND:USC00415243	LIPAN TX US	283.5	32.51667	-98.05	19970617	9999	9999	0	0	0
GHCND:USC00415243	LIPAN TX US	283.5	32.51667	-98.05	19970618	9999	9999	0	0	0
GHCND:USC00415243	LIPAN TX US	283.5	32.51667	-98.05	19970619	9999	9999	0	0	0
GHCND:USC00415243	LIPAN TX US	283.5	32.51667	-98.05	19970620	9999	9999	0	0	0
GHCND:USC00415243	LIPAN TX US	283.5	32.51667	-98.05	19970621	9999	9999	0	0	0
GHCND:USC00415243	LIPAN TX US	283.5	32.51667	-98.05	19970622	9999	9999	686	0	0
GHCND:USC00415243	LIPAN TX US	283.5	32.51667	-98.05	19970623	9999	9999	0	0	0
GHCND:USC00415243	LIPAN TX US	283.5	32.51667	-98.05	19970624	9999	9999	0	0	0
GHCND:USC00415243	LIPAN TX US	283.5	32.51667	-98.05	19970625	9999	9999	0	0	0
GHCND:USC00415243	LIPAN TX US	283.5	32.51667	-98.05	19970626	9999	9999	0	0	0
GHCND:USC00415243	LIPAN TX US	283.5	32.51667	-98.05	19970627	9999	9999	0	0	0
GHCND:USC00415243	LIPAN TX US	283.5	32.51667	-98.05	19970628	9999	9999	0	0	0
GHCND:USC00415243	LIPAN TX US	283.5	32.51667	-98.05	19970629	9999	9999	0	0	0
GHCND:USC00415243	LIPAN TX US	283.5	32.51667	-98.05	19970630	9999	9999	0	0	0
GHCND:USC00415243	LIPAN TX US	283.5	32.51667	-98.05	19970701	9999	9999	0	0	0
GHCND:USC00415243	LIPAN TX US	283.5	32.51667	-98.05	19970702	9999	9999	0	0	0
GHCND:USC00415243	LIPAN TX US	283.5	32.51667	-98.05	19970703	9999	9999	0	0	0
GHCND:USC00415243	LIPAN TX US	283.5	32.51667	-98.05	19970704	9999	9999	178	0	0
GHCND:USC00415243	LIPAN TX US	283.5	32.51667	-98.05	19970705	9999	9999	0	0	0
GHCND:USC00415243	LIPAN TX US	283.5	32.51667	-98.05	19970706	9999	9999	51	0	0
GHCND:USC00415243	LIPAN TX US	283.5	32.51667	-98.05	19970707	9999	9999	0	0	0
GHCND:USC00415243	LIPAN TX US	283.5	32.51667	-98.05	19970708	9999	9999	0	0	0
GHCND:USC00415243	LIPAN TX US	283.5	32.51667	-98.05	19970709	9999	9999	0	0	0
GHCND:USC00415243	LIPAN TX US	283.5	32.51667	-98.05	19970710	9999	9999	0	0	0
GHCND:USC00415243	LIPAN TX US	283.5	32.51667	-98.05	19970711	9999	9999	0	0	0

STATION	STATION_NAME	ELEVATION	LATITUDE	LONGITUDE	DATE	DAPR	MDPR	PRCP	SNOW	SNWD
GHCND:USC00415243	LIPAN TX US	283.5	32.51667	-98.05	19970712	9999	9999	0	0	0
GHCND:USC00415243	LIPAN TX US	283.5	32.51667	-98.05	19970713	9999	9999	0	0	0
GHCND:USC00415243	LIPAN TX US	283.5	32.51667	-98.05	19970714	9999	9999	0	0	0
GHCND:USC00415243	LIPAN TX US	283.5	32.51667	-98.05	19970715	9999	9999	0	0	0
GHCND:USC00415243	LIPAN TX US	283.5	32.51667	-98.05	19970716	9999	9999	0	0	0
GHCND:USC00415243	LIPAN TX US	283.5	32.51667	-98.05	19970717	9999	9999	0	0	0
GHCND:USC00415243	LIPAN TX US	283.5	32.51667	-98.05	19970718	9999	9999	0	0	0
GHCND:USC00415243	LIPAN TX US	283.5	32.51667	-98.05	19970719	9999	9999	0	0	0
GHCND:USC00415243	LIPAN TX US	283.5	32.51667	-98.05	19970720	9999	9999	0	0	0
GHCND:USC00415243	LIPAN TX US	283.5	32.51667	-98.05	19970721	9999	9999	0	0	0
GHCND:USC00415243	LIPAN TX US	283.5	32.51667	-98.05	19970722	9999	9999	0	0	0
GHCND:USC00415243	LIPAN TX US	283.5	32.51667	-98.05	19970723	9999	9999	0	0	0
GHCND:USC00415243	LIPAN TX US	283.5	32.51667	-98.05	19970724	9999	9999	0	0	0
GHCND:USC00415243	LIPAN TX US	283.5	32.51667	-98.05	19970725	9999	9999	0	0	0
GHCND:USC00415243	LIPAN TX US	283.5	32.51667	-98.05	19970726	9999	9999	0	0	0
GHCND:USC00415243	LIPAN TX US	283.5	32.51667	-98.05	19970727	9999	9999	0	0	0
GHCND:USC00415243	LIPAN TX US	283.5	32.51667	-98.05	19970728	9999	9999	0	0	0
GHCND:USC00415243	LIPAN TX US	283.5	32.51667	-98.05	19970729	9999	9999	0	0	0
GHCND:USC00415243	LIPAN TX US	283.5	32.51667	-98.05	19970730	9999	9999	0	0	0
GHCND:USC00415243	LIPAN TX US	283.5	32.51667	-98.05	19970731	9999	9999	0	0	0
GHCND:USC00415243	LIPAN TX US	283.5	32.51667	-98.05	19970801	9999	9999	0	0	9999
GHCND:USC00415243	LIPAN TX US	283.5	32.51667	-98.05	19970802	9999	9999	0	0	0
GHCND:USC00415243	LIPAN TX US	283.5	32.51667	-98.05	19970803	9999	9999	0	0	0
GHCND:USC00415243	LIPAN TX US	283.5	32.51667	-98.05	19970804	9999	9999	0	0	0
GHCND:USC00415243	LIPAN TX US	283.5	32.51667	-98.05	19970805	9999	9999	0	0	0
GHCND:USC00415243	LIPAN TX US	283.5	32.51667	-98.05	19970806	9999	9999	0	0	0
GHCND:USC00415243	LIPAN TX US	283.5	32.51667	-98.05	19970807	9999	9999	660	0	0
GHCND:USC00415243	LIPAN TX US	283.5	32.51667	-98.05	19970808	9999	9999	0	0	0
GHCND:USC00415243	LIPAN TX US	283.5	32.51667	-98.05	19970809	9999	9999	0	0	0
GHCND:USC00415243	LIPAN TX US	283.5	32.51667	-98.05	19970810	9999	9999	0	0	0
GHCND:USC00415243	LIPAN TX US	283.5	32.51667	-98.05	19970811	9999	9999	0	0	0
GHCND:USC00415243	LIPAN TX US	283.5	32.51667	-98.05	19970812	9999	9999	0	0	0
GHCND:USC00415243	LIPAN TX US	283.5	32.51667	-98.05	19970813	9999	9999	0	0	0
GHCND:USC00415243	LIPAN TX US	283.5	32.51667	-98.05	19970814	9999	9999	0	0	0
GHCND:USC00415243	LIPAN TX US	283.5	32.51667	-98.05	19970815	9999	9999	0	0	0
GHCND:USC00415243	LIPAN TX US	283.5	32.51667	-98.05	19970816	9999	9999	0	0	0
GHCND:USC00415243	LIPAN TX US	283.5	32.51667	-98.05	19970817	9999	9999	0	0	0
GHCND:USC00415243	LIPAN TX US	283.5	32.51667	-98.05	19970818	9999	9999	0	0	0
GHCND:USC00415243	LIPAN TX US	283.5	32.51667	-98.05	19970819	9999	9999	0	0	0
GHCND:USC00415243	LIPAN TX US	283.5	32.51667	-98.05	19970820	9999	9999	0	0	0
GHCND:USC00415243	LIPAN TX US	283.5	32.51667	-98.05	19970821	9999	9999	0	0	0



STATION	STATION_NAME	ELEVATION	LATITUDE	LONGITUDE	DATE	DAPR	MDPR	PRCP	SNOW	SNWD
GHCND:USC00415243	LIPAN TX US	283.5	32.51667	-98.05	19971002	9999	9999	0	0	0
GHCND:USC00415243	LIPAN TX US	283.5	32.51667	-98.05	19971003	9999	9999	0	0	0
GHCND:USC00415243	LIPAN TX US	283.5	32.51667	-98.05	19971004	9999	9999	0	0	0
GHCND:USC00415243	LIPAN TX US	283.5	32.51667	-98.05	19971005	9999	9999	0	0	0
GHCND:USC00415243	LIPAN TX US	283.5	32.51667	-98.05	19971006	9999	9999	0	0	0
GHCND:USC00415243	LIPAN TX US	283.5	32.51667	-98.05	19971007	9999	9999	102	0	0
GHCND:USC00415243	LIPAN TX US	283.5	32.51667	-98.05	19971008	9999	9999	76	0	0
GHCND:USC00415243	LIPAN TX US	283.5	32.51667	-98.05	19971009	9999	9999	0	0	0
GHCND:USC00415243	LIPAN TX US	283.5	32.51667	-98.05	19971010	9999	9999	127	0	0
GHCND:USC00415243	LIPAN TX US	283.5	32.51667	-98.05	19971011	9999	9999	102	0	0
GHCND:USC00415243	LIPAN TX US	283.5	32.51667	-98.05	19971012	9999	9999	0	0	0
GHCND:USC00415243	LIPAN TX US	283.5	32.51667	-98.05	19971013	9999	9999	0	0	0
GHCND:USC00415243	LIPAN TX US	283.5	32.51667	-98.05	19971014	9999	9999	0	0	0
GHCND:USC00415243	LIPAN TX US	283.5	32.51667	-98.05	19971015	9999	9999	0	0	0
GHCND:USC00415243	LIPAN TX US	283.5	32.51667	-98.05	19971016	9999	9999	0	0	0
GHCND:USC00415243	LIPAN TX US	283.5	32.51667	-98.05	19971017	9999	9999	0	0	0
GHCND:USC00415243	LIPAN TX US	283.5	32.51667	-98.05	19971018	9999	9999	0	0	0
GHCND:USC00415243	LIPAN TX US	283.5	32.51667	-98.05	19971019	9999	9999	0	0	0
GHCND:USC00415243	LIPAN TX US	283.5	32.51667	-98.05	19971020	9999	9999	0	0	0
GHCND:USC00415243	LIPAN TX US	283.5	32.51667	-98.05	19971021	9999	9999	0	0	0
GHCND:USC00415243	LIPAN TX US	283.5	32.51667	-98.05	19971022	9999	9999	0	0	0
GHCND:USC00415243	LIPAN TX US	283.5	32.51667	-98.05	19971023	9999	9999	305	0	0
GHCND:USC00415243	LIPAN TX US	283.5	32.51667	-98.05	19971024	9999	9999	0	0	0
GHCND:USC00415243	LIPAN TX US	283.5	32.51667	-98.05	19971025	9999	9999	0	0	0
GHCND:USC00415243	LIPAN TX US	283.5	32.51667	-98.05	19971026	9999	9999	0	0	0
GHCND:USC00415243	LIPAN TX US	283.5	32.51667	-98.05	19971027	9999	9999	0	0	0
GHCND:USC00415243	LIPAN TX US	283.5	32.51667	-98.05	19971028	9999	9999	0	0	0
GHCND:USC00415243	LIPAN TX US	283.5	32.51667	-98.05	19971029	9999	9999	0	0	0
GHCND:USC00415243	LIPAN TX US	283.5	32.51667	-98.05	19971030	9999	9999	0	0	0
GHCND:USC00415243	LIPAN TX US	283.5	32.51667	-98.05	19971031	9999	9999	0	0	0
GHCND:USC00415243	LIPAN TX US	283.5	32.51667	-98.05	19971101	9999	9999	0	0	0
GHCND:USC00415243	LIPAN TX US	283.5	32.51667	-98.05	19971102	9999	9999	0	0	0
GHCND:USC00415243	LIPAN TX US	283.5	32.51667	-98.05	19971103	9999	9999	0	0	0
GHCND:USC00415243	LIPAN TX US	283.5	32.51667	-98.05	19971104	9999	9999	0	0	0
GHCND:USC00415243	LIPAN TX US	283.5	32.51667	-98.05	19971105	9999	9999	0	0	0
GHCND:USC00415243	LIPAN TX US	283.5	32.51667	-98.05	19971106	9999	9999	0	0	0
GHCND:USC00415243	LIPAN TX US	283.5	32.51667	-98.05	19971107	9999	9999	0	0	0
GHCND:USC00415243	LIPAN TX US	283.5	32.51667	-98.05	19971108	9999	9999	0	0	0
GHCND:USC00415243	LIPAN TX US	283.5	32.51667	-98.05	19971109	9999	9999	0	0	0
GHCND:USC00415243	LIPAN TX US	283.5	32.51667	-98.05	19971110	9999	9999	0	0	0
GHCND:USC00415243	LIPAN TX US	283.5	32.51667	-98.05	19971111	9999	9999	0	0	0

STATION	STATION_NAME	ELEVATION	LATITUDE	LONGITUDE	DATE	DAPR	MDPR	PRCP	SNOW	SNWD
GHCND:USC00415243	LIPAN TX US	283.5	32.51667	-98.05	19971112	9999	9999	152	0	0
GHCND:USC00415243	LIPAN TX US	283.5	32.51667	-98.05	19971113	9999	9999	0	0	0
GHCND:USC00415243	LIPAN TX US	283.5	32.51667	-98.05	19971114	9999	9999	0	0	0
GHCND:USC00415243	LIPAN TX US	283.5	32.51667	-98.05	19971115	9999	9999	127	0	0
GHCND:USC00415243	LIPAN TX US	283.5	32.51667	-98.05	19971116	9999	9999	0	0	0
GHCND:USC00415243	LIPAN TX US	283.5	32.51667	-98.05	19971117	9999	9999	0	0	0
GHCND:USC00415243	LIPAN TX US	283.5	32.51667	-98.05	19971118	9999	9999	0	0	0
GHCND:USC00415243	LIPAN TX US	283.5	32.51667	-98.05	19971119	9999	9999	0	0	0
GHCND:USC00415243	LIPAN TX US	283.5	32.51667	-98.05	19971120	9999	9999	0	0	0
GHCND:USC00415243	LIPAN TX US	283.5	32.51667	-98.05	19971121	9999	9999	0	0	0
GHCND:USC00415243	LIPAN TX US	283.5	32.51667	-98.05	19971122	9999	9999	0	0	0
GHCND:USC00415243	LIPAN TX US	283.5	32.51667	-98.05	19971123	9999	9999	0	0	0
GHCND:USC00415243	LIPAN TX US	283.5	32.51667	-98.05	19971124	9999	9999	0	0	0
GHCND:USC00415243	LIPAN TX US	283.5	32.51667	-98.05	19971125	9999	9999	0	0	0
GHCND:USC00415243	LIPAN TX US	283.5	32.51667	-98.05	19971126	9999	9999	0	0	0
GHCND:USC00415243	LIPAN TX US	283.5	32.51667	-98.05	19971127	9999	9999	0	0	0
GHCND:USC00415243	LIPAN TX US	283.5	32.51667	-98.05	19971128	9999	9999	25	0	0
GHCND:USC00415243	LIPAN TX US	283.5	32.51667	-98.05	19971129	9999	9999	0	0	0
GHCND:USC00415243	LIPAN TX US	283.5	32.51667	-98.05	19971130	9999	9999	0	0	0
GHCND:USC00415243	LIPAN TX US	283.5	32.51667	-98.05	19971201	9999	9999	0	0	0
GHCND:USC00415243	LIPAN TX US	283.5	32.51667	-98.05	19971202	9999	9999	0	0	0
GHCND:USC00415243	LIPAN TX US	283.5	32.51667	-98.05	19971203	9999	9999	0	0	0
GHCND:USC00415243	LIPAN TX US	283.5	32.51667	-98.05	19971204	9999	9999	0	0	0
GHCND:USC00415243	LIPAN TX US	283.5	32.51667	-98.05	19971205	9999	9999	254	0	0
GHCND:USC00415243	LIPAN TX US	283.5	32.51667	-98.05	19971206	9999	9999	0	0	0
GHCND:USC00415243	LIPAN TX US	283.5	32.51667	-98.05	19971207	9999	9999	0	0	0
GHCND:USC00415243	LIPAN TX US	283.5	32.51667	-98.05	19971208	9999	9999	0	0	0
GHCND:USC00415243	LIPAN TX US	283.5	32.51667	-98.05	19971209	9999	9999	0	0	0
GHCND:USC00415243	LIPAN TX US	283.5	32.51667	-98.05	19971210	9999	9999	0	0	0
GHCND:USC00415243	LIPAN TX US	283.5	32.51667	-98.05	19971211	9999	9999	0	0	0
GHCND:USC00415243	LIPAN TX US	283.5	32.51667	-98.05	19971212	9999	9999	152	0	0
GHCND:USC00415243	LIPAN TX US	283.5	32.51667	-98.05	19971213	9999	9999	0	0	0
GHCND:USC00415243	LIPAN TX US	283.5	32.51667	-98.05	19971214	9999	9999	0	0	0
GHCND:USC00415243	LIPAN TX US	283.5	32.51667	-98.05	19971215	9999	9999	0	0	0
GHCND:USC00415243	LIPAN TX US	283.5	32.51667	-98.05	19971216	9999	9999	0	0	0
GHCND:USC00415243	LIPAN TX US	283.5	32.51667	-98.05	19971217	9999	9999	0	0	0
GHCND:USC00415243	LIPAN TX US	283.5	32.51667	-98.05	19971218	9999	9999	0	0	0
GHCND:USC00415243	LIPAN TX US	283.5	32.51667	-98.05	19971219	9999	9999	0	0	0
GHCND:USC00415243	LIPAN TX US	283.5	32.51667	-98.05	19971220	9999	9999	0	0	0
GHCND:USC00415243	LIPAN TX US	283.5	32.51667	-98.05	19971221	9999	9999	0	0	0
GHCND:USC00415243	LIPAN TX US	283.5	32.51667	-98.05	19971222	9999	9999	0	0	0

STATION	STATION_NAME	ELEVATION	LATITUDE	LONGITUDE	DATE	DAPR	MDPR	PRCP	SNOW	SNWD
GHCND:USC00415243	LIPAN TX US	283.5	32.51667	-98.05	19971223	9999	9999	406	0	0
GHCND:USC00415243	LIPAN TX US	283.5	32.51667	-98.05	19971224	9999	9999	0	0	0
GHCND:USC00415243	LIPAN TX US	283.5	32.51667	-98.05	19971225	9999	9999	0	0	0
GHCND:USC00415243	LIPAN TX US	283.5	32.51667	-98.05	19971226	9999	9999	0	0	0
GHCND:USC00415243	LIPAN TX US	283.5	32.51667	-98.05	19971227	9999	9999	102	0	0
GHCND:USC00415243	LIPAN TX US	283.5	32.51667	-98.05	19971228	9999	9999	0	0	0
GHCND:USC00415243	LIPAN TX US	283.5	32.51667	-98.05	19971229	9999	9999	0	0	0
GHCND:USC00415243	LIPAN TX US	283.5	32.51667	-98.05	19971230	9999	9999	0	0	0
GHCND:USC00415243	LIPAN TX US	283.5	32.51667	-98.05	19971231	9999	9999	0	0	0
GHCND:USC00415243	LIPAN TX US	283.5	32.51667	-98.05	19980101	9999	9999	0	0	0
GHCND:USC00415243	LIPAN TX US	283.5	32.51667	-98.05	19980102	9999	9999	0	0	0
GHCND:USC00415243	LIPAN TX US	283.5	32.51667	-98.05	19980103	9999	9999	76	0	0
GHCND:USC00415243	LIPAN TX US	283.5	32.51667	-98.05	19980104	9999	9999	76	0	0
GHCND:USC00415243	LIPAN TX US	283.5	32.51667	-98.05	19980105	9999	9999	0	0	0
GHCND:USC00415243	LIPAN TX US	283.5	32.51667	-98.05	19980106	9999	9999	0	0	0
GHCND:USC00415243	LIPAN TX US	283.5	32.51667	-98.05	19980107	9999	9999	178	0	0
GHCND:USC00415243	LIPAN TX US	283.5	32.51667	-98.05	19980108	9999	9999	0	0	0
GHCND:USC00415243	LIPAN TX US	283.5	32.51667	-98.05	19980109	9999	9999	0	0	0
GHCND:USC00415243	LIPAN TX US	283.5	32.51667	-98.05	19980110	9999	9999	0	0	0
GHCND:USC00415243	LIPAN TX US	283.5	32.51667	-98.05	19980111	9999	9999	0	0	0
GHCND:USC00415243	LIPAN TX US	283.5	32.51667	-98.05	19980112	9999	9999	0	0	0
GHCND:USC00415243	LIPAN TX US	283.5	32.51667	-98.05	19980113	9999	9999	0	0	0
GHCND:USC00415243	LIPAN TX US	283.5	32.51667	-98.05	19980114	9999	9999	0	0	0
GHCND:USC00415243	LIPAN TX US	283.5	32.51667	-98.05	19980115	9999	9999	0	0	0
GHCND:USC00415243	LIPAN TX US	283.5	32.51667	-98.05	19980116	9999	9999	0	0	0
GHCND:USC00415243	LIPAN TX US	283.5	32.51667	-98.05	19980117	9999	9999	0	0	0
GHCND:USC00415243	LIPAN TX US	283.5	32.51667	-98.05	19980118	9999	9999	0	0	0
GHCND:USC00415243	LIPAN TX US	283.5	32.51667	-98.05	19980119	9999	9999	0	0	0
GHCND:USC00415243	LIPAN TX US	283.5	32.51667	-98.05	19980120	9999	9999	0	0	0
GHCND:USC00415243	LIPAN TX US	283.5	32.51667	-98.05	19980121	9999	9999	0	0	0
GHCND:USC00415243	LIPAN TX US	283.5	32.51667	-98.05	19980122	9999	9999	0	0	0
GHCND:USC00415243	LIPAN TX US	283.5	32.51667	-98.05	19980123	9999	9999	0	0	0
GHCND:USC00415243	LIPAN TX US	283.5	32.51667	-98.05	19980124	9999	9999	0	0	0
GHCND:USC00415243	LIPAN TX US	283.5	32.51667	-98.05	19980125	9999	9999	0	0	0
GHCND:USC00415243	LIPAN TX US	283.5	32.51667	-98.05	19980126	9999	9999	76	0	0
GHCND:USC00415243	LIPAN TX US	283.5	32.51667	-98.05	19980127	9999	9999	0	0	0
GHCND:USC00415243	LIPAN TX US	283.5	32.51667	-98.05	19980128	9999	9999	0	0	0
GHCND:USC00415243	LIPAN TX US	283.5	32.51667	-98.05	19980129	9999	9999	0	0	0
GHCND:USC00415243	LIPAN TX US	283.5	32.51667	-98.05	19980130	9999	9999	0	0	0
GHCND:USC00415243	LIPAN TX US	283.5	32.51667	-98.05	19980131	9999	9999	102	0	0
GHCND:USC00415243	LIPAN TX US	283.5	32.51667	-98.05	19980201	9999	9999	0	0	0



STATION	STATION_NAME	ELEVATION	LATITUDE	LONGITUDE	DATE	DAPR	MDPR	PRCP	SNOW	SNWD
GHCND:USC00415243	LIPAN TX US	283.5	32.51667	-98.05	19980202	9999	9999	0	0	0
GHCND:USC00415243	LIPAN TX US	283.5	32.51667	-98.05	19980203	9999	9999	0	0	0
GHCND:USC00415243	LIPAN TX US	283.5	32.51667	-98.05	19980204	9999	9999	0	0	0
GHCND:USC00415243	LIPAN TX US	283.5	32.51667	-98.05	19980205	9999	9999	0	0	0
GHCND:USC00415243	LIPAN TX US	283.5	32.51667	-98.05	19980206	9999	9999	0	0	0
GHCND:USC00415243	LIPAN TX US	283.5	32.51667	-98.05	19980207	9999	9999	0	0	0
GHCND:USC00415243	LIPAN TX US	283.5	32.51667	-98.05	19980208	9999	9999	0	0	0
GHCND:USC00415243	LIPAN TX US	283.5	32.51667	-98.05	19980209	9999	9999	0	0	0
GHCND:USC00415243	LIPAN TX US	283.5	32.51667	-98.05	19980210	9999	9999	0	0	0
GHCND:USC00415243	LIPAN TX US	283.5	32.51667	-98.05	19980211	9999	9999	0	0	0
GHCND:USC00415243	LIPAN TX US	283.5	32.51667	-98.05	19980212	9999	9999	0	0	0
GHCND:USC00415243	LIPAN TX US	283.5	32.51667	-98.05	19980213	9999	9999	127	0	0
GHCND:USC00415243	LIPAN TX US	283.5	32.51667	-98.05	19980214	9999	9999	0	0	0
GHCND:USC00415243	LIPAN TX US	283.5	32.51667	-98.05	19980215	9999	9999	0	0	0
GHCND:USC00415243	LIPAN TX US	283.5	32.51667	-98.05	19980216	9999	9999	0	0	0
GHCND:USC00415243	LIPAN TX US	283.5	32.51667	-98.05	19980217	9999	9999	0	0	0
GHCND:USC00415243	LIPAN TX US	283.5	32.51667	-98.05	19980218	9999	9999	76	0	0
GHCND:USC00415243	LIPAN TX US	283.5	32.51667	-98.05	19980219	9999	9999	0	0	0
GHCND:USC00415243	LIPAN TX US	283.5	32.51667	-98.05	19980220	9999	9999	0	0	0
GHCND:USC00415243	LIPAN TX US	283.5	32.51667	-98.05	19980221	9999	9999	381	0	0
GHCND:USC00415243	LIPAN TX US	283.5	32.51667	-98.05	19980222	9999	9999	0	0	0
GHCND:USC00415243	LIPAN TX US	283.5	32.51667	-98.05	19980223	9999	9999	0	0	0
GHCND:USC00415243	LIPAN TX US	283.5	32.51667	-98.05	19980224	9999	9999	0	0	0
GHCND:USC00415243	LIPAN TX US	283.5	32.51667	-98.05	19980225	9999	9999	0	0	0
GHCND:USC00415243	LIPAN TX US	283.5	32.51667	-98.05	19980226	9999	9999	0	0	0
GHCND:USC00415243	LIPAN TX US	283.5	32.51667	-98.05	19980227	9999	9999	0	0	0
GHCND:USC00415243	LIPAN TX US	283.5	32.51667	-98.05	19980228	9999	9999	0	0	0
GHCND:USC00415243	LIPAN TX US	283.5	32.51667	-98.05	19980301	9999	9999	0	0	0
GHCND:USC00415243	LIPAN TX US	283.5	32.51667	-98.05	19980302	9999	9999	0	0	0
GHCND:USC00415243	LIPAN TX US	283.5	32.51667	-98.05	19980303	9999	9999	0	0	0
GHCND:USC00415243	LIPAN TX US	283.5	32.51667	-98.05	19980304	9999	9999	0	0	0
GHCND:USC00415243	LIPAN TX US	283.5	32.51667	-98.05	19980305	9999	9999	0	0	0
GHCND:USC00415243	LIPAN TX US	283.5	32.51667	-98.05	19980306	9999	9999	305	0	0
GHCND:USC00415243	LIPAN TX US	283.5	32.51667	-98.05	19980307	9999	9999	0	0	0
GHCND:USC00415243	LIPAN TX US	283.5	32.51667	-98.05	19980308	9999	9999	0	0	0
GHCND:USC00415243	LIPAN TX US	283.5	32.51667	-98.05	19980309	9999	9999	0	0	0
GHCND:USC00415243	LIPAN TX US	283.5	32.51667	-98.05	19980310	9999	9999	0	0	0
GHCND:USC00415243	LIPAN TX US	283.5	32.51667	-98.05	19980311	9999	9999	0	0	0
GHCND:USC00415243	LIPAN TX US	283.5	32.51667	-98.05	19980312	9999	9999	0	0	0
GHCND:USC00415243	LIPAN TX US	283.5	32.51667	-98.05	19980313	9999	9999	0	0	0
GHCND:USC00415243	LIPAN TX US	283.5	32.51667	-98.05	19980314	9999	9999	0	0	0

STATION	STATION_NAME	ELEVATION	LATITUDE	LONGITUDE	DATE	DAPR	MDPR	PRCP	SNOW	SNWD
GHCND:USC00415243	LIPAN TX US	283.5	32.51667	-98.05	19980315	9999	9999	0	0	0
GHCND:USC00415243	LIPAN TX US	283.5	32.51667	-98.05	19980316	9999	9999	737	0	0
GHCND:USC00415243	LIPAN TX US	283.5	32.51667	-98.05	19980317	9999	9999	0	0	0
GHCND:USC00415243	LIPAN TX US	283.5	32.51667	-98.05	19980318	9999	9999	0	0	0
GHCND:USC00415243	LIPAN TX US	283.5	32.51667	-98.05	19980319	9999	9999	0	0	0
GHCND:USC00415243	LIPAN TX US	283.5	32.51667	-98.05	19980320	9999	9999	0	0	0
GHCND:USC00415243	LIPAN TX US	283.5	32.51667	-98.05	19980321	9999	9999	0	0	0
GHCND:USC00415243	LIPAN TX US	283.5	32.51667	-98.05	19980322	9999	9999	0	0	0
GHCND:USC00415243	LIPAN TX US	283.5	32.51667	-98.05	19980323	9999	9999	0	0	0
GHCND:USC00415243	LIPAN TX US	283.5	32.51667	-98.05	19980324	9999	9999	0	0	0
GHCND:USC00415243	LIPAN TX US	283.5	32.51667	-98.05	19980325	9999	9999	0	0	0
GHCND:USC00415243	LIPAN TX US	283.5	32.51667	-98.05	19980326	9999	9999	0	0	0
GHCND:USC00415243	LIPAN TX US	283.5	32.51667	-98.05	19980327	9999	9999	0	0	0
GHCND:USC00415243	LIPAN TX US	283.5	32.51667	-98.05	19980328	9999	9999	0	0	0
GHCND:USC00415243	LIPAN TX US	283.5	32.51667	-98.05	19980329	9999	9999	0	0	0
GHCND:USC00415243	LIPAN TX US	283.5	32.51667	-98.05	19980330	9999	9999	0	0	0
GHCND:USC00415243	LIPAN TX US	283.5	32.51667	-98.05	19980331	9999	9999	0	0	0
GHCND:USC00415243	LIPAN TX US	283.5	32.51667	-98.05	19980401	9999	9999	0	0	0
GHCND:USC00415243	LIPAN TX US	283.5	32.51667	-98.05	19980402	9999	9999	0	0	0
GHCND:USC00415243	LIPAN TX US	283.5	32.51667	-98.05	19980403	9999	9999	0	0	0
GHCND:USC00415243	LIPAN TX US	283.5	32.51667	-98.05	19980404	9999	9999	0	0	0
GHCND:USC00415243	LIPAN TX US	283.5	32.51667	-98.05	19980405	9999	9999	0	0	0
GHCND:USC00415243	LIPAN TX US	283.5	32.51667	-98.05	19980406	9999	9999	0	0	0
GHCND:USC00415243	LIPAN TX US	283.5	32.51667	-98.05	19980407	9999	9999	0	0	0
GHCND:USC00415243	LIPAN TX US	283.5	32.51667	-98.05	19980408	9999	9999	0	0	0
GHCND:USC00415243	LIPAN TX US	283.5	32.51667	-98.05	19980409	9999	9999	0	0	0
GHCND:USC00415243	LIPAN TX US	283.5	32.51667	-98.05	19980410	9999	9999	0	0	0
GHCND:USC00415243	LIPAN TX US	283.5	32.51667	-98.05	19980411	9999	9999	0	0	0
GHCND:USC00415243	LIPAN TX US	283.5	32.51667	-98.05	19980412	9999	9999	0	0	0
GHCND:USC00415243	LIPAN TX US	283.5	32.51667	-98.05	19980413	9999	9999	0	0	0
GHCND:USC00415243	LIPAN TX US	283.5	32.51667	-98.05	19980414	9999	9999	0	0	0
GHCND:USC00415243	LIPAN TX US	283.5	32.51667	-98.05	19980415	9999	9999	0	0	0
GHCND:USC00415243	LIPAN TX US	283.5	32.51667	-98.05	19980416	9999	9999	0	0	0
GHCND:USC00415243	LIPAN TX US	283.5	32.51667	-98.05	19980417	9999	9999	0	0	0
GHCND:USC00415243	LIPAN TX US	283.5	32.51667	-98.05	19980418	9999	9999	0	0	0
GHCND:USC00415243	LIPAN TX US	283.5	32.51667	-98.05	19980419	9999	9999	0	0	0
GHCND:USC00415243	LIPAN TX US	283.5	32.51667	-98.05	19980420	9999	9999	0	0	0
GHCND:USC00415243	LIPAN TX US	283.5	32.51667	-98.05	19980421	9999	9999	0	0	0
GHCND:USC00415243	LIPAN TX US	283.5	32.51667	-98.05	19980422	9999	9999	0	0	0
GHCND:USC00415243	LIPAN TX US	283.5	32.51667	-98.05	19980423	9999	9999	0	0	0
GHCND:USC00415243	LIPAN TX US	283.5	32.51667	-98.05	19980424	9999	9999	0	0	0

STATION	STATION_NAME	ELEVATION	LATITUDE	LONGITUDE	DATE	DAPR	MDPR	PRCP	SNOW	SNWD
GHCND:USC00415243	LIPAN TX US	283.5	32.51667	-98.05	19980425	9999	9999	0	0	0
GHCND:USC00415243	LIPAN TX US	283.5	32.51667	-98.05	19980426	9999	9999	102	0	0
GHCND:USC00415243	LIPAN TX US	283.5	32.51667	-98.05	19980427	9999	9999	0	0	0
GHCND:USC00415243	LIPAN TX US	283.5	32.51667	-98.05	19980428	9999	9999	0	0	0
GHCND:USC00415243	LIPAN TX US	283.5	32.51667	-98.05	19980429	9999	9999	0	0	0
GHCND:USC00415243	LIPAN TX US	283.5	32.51667	-98.05	19980430	9999	9999	0	0	0
GHCND:USC00415243	LIPAN TX US	283.5	32.51667	-98.05	19980501	9999	9999	0	0	0
GHCND:USC00415243	LIPAN TX US	283.5	32.51667	-98.05	19980502	9999	9999	0	0	0
GHCND:USC00415243	LIPAN TX US	283.5	32.51667	-98.05	19980503	9999	9999	0	0	0
GHCND:USC00415243	LIPAN TX US	283.5	32.51667	-98.05	19980504	9999	9999	0	0	0
GHCND:USC00415243	LIPAN TX US	283.5	32.51667	-98.05	19980505	9999	9999	0	0	0
GHCND:USC00415243	LIPAN TX US	283.5	32.51667	-98.05	19980506	9999	9999	0	0	0
GHCND:USC00415243	LIPAN TX US	283.5	32.51667	-98.05	19980507	9999	9999	0	0	0
GHCND:USC00415243	LIPAN TX US	283.5	32.51667	-98.05	19980508	9999	9999	0	0	0
GHCND:USC00415243	LIPAN TX US	283.5	32.51667	-98.05	19980509	9999	9999	0	0	0
GHCND:USC00415243	LIPAN TX US	283.5	32.51667	-98.05	19980510	9999	9999	0	0	0
GHCND:USC00415243	LIPAN TX US	283.5	32.51667	-98.05	19980511	9999	9999	0	0	0
GHCND:USC00415243	LIPAN TX US	283.5	32.51667	-98.05	19980512	9999	9999	0	0	0
GHCND:USC00415243	LIPAN TX US	283.5	32.51667	-98.05	19980513	9999	9999	0	0	0
GHCND:USC00415243	LIPAN TX US	283.5	32.51667	-98.05	19980514	9999	9999	0	0	0
GHCND:USC00415243	LIPAN TX US	283.5	32.51667	-98.05	19980515	9999	9999	0	0	0
GHCND:USC00415243	LIPAN TX US	283.5	32.51667	-98.05	19980516	9999	9999	0	0	0
GHCND:USC00415243	LIPAN TX US	283.5	32.51667	-98.05	19980517	9999	9999	0	0	0
GHCND:USC00415243	LIPAN TX US	283.5	32.51667	-98.05	19980518	9999	9999	0	0	0
GHCND:USC00415243	LIPAN TX US	283.5	32.51667	-98.05	19980519	9999	9999	0	0	0
GHCND:USC00415243	LIPAN TX US	283.5	32.51667	-98.05	19980520	9999	9999	0	0	0
GHCND:USC00415243	LIPAN TX US	283.5	32.51667	-98.05	19980521	9999	9999	0	0	0
GHCND:USC00415243	LIPAN TX US	283.5	32.51667	-98.05	19980522	9999	9999	0	0	0
GHCND:USC00415243	LIPAN TX US	283.5	32.51667	-98.05	19980523	9999	9999	0	0	0
GHCND:USC00415243	LIPAN TX US	283.5	32.51667	-98.05	19980524	9999	9999	0	0	0
GHCND:USC00415243	LIPAN TX US	283.5	32.51667	-98.05	19980525	9999	9999	102	0	0
GHCND:USC00415243	LIPAN TX US	283.5	32.51667	-98.05	19980526	9999	9999	406	0	0
GHCND:USC00415243	LIPAN TX US	283.5	32.51667	-98.05	19980527	9999	9999	0	0	0
GHCND:USC00415243	LIPAN TX US	283.5	32.51667	-98.05	19980528	9999	9999	0	0	0
GHCND:USC00415243	LIPAN TX US	283.5	32.51667	-98.05	19980529	9999	9999	0	0	0
GHCND:USC00415243	LIPAN TX US	283.5	32.51667	-98.05	19980530	9999	9999	0	0	0
GHCND:USC00415243	LIPAN TX US	283.5	32.51667	-98.05	19980531	9999	9999	0	0	0
GHCND:USC00415243	LIPAN TX US	283.5	32.51667	-98.05	19980601	9999	9999	0	0	0
GHCND:USC00415243	LIPAN TX US	283.5	32.51667	-98.05	19980602	9999	9999	0	0	0
GHCND:USC00415243	LIPAN TX US	283.5	32.51667	-98.05	19980603	9999	9999	0	0	0
GHCND:USC00415243	LIPAN TX US	283.5	32.51667	-98.05	19980604	9999	9999	0	0	0

STATION	STATION_NAME	ELEVATION	LATITUDE	LONGITUDE	DATE	DAPR	MDPR	PRCP	SNOW	SNWD
GHCND:USC00415243	LIPAN TX US	283.5	32.51667	-98.05	19980605	9999	9999	0	0	0
GHCND:USC00415243	LIPAN TX US	283.5	32.51667	-98.05	19980606	9999	9999	0	0	0
GHCND:USC00415243	LIPAN TX US	283.5	32.51667	-98.05	19980607	9999	9999	51	0	0
GHCND:USC00415243	LIPAN TX US	283.5	32.51667	-98.05	19980608	9999	9999	0	0	0
GHCND:USC00415243	LIPAN TX US	283.5	32.51667	-98.05	19980609	9999	9999	0	0	0
GHCND:USC00415243	LIPAN TX US	283.5	32.51667	-98.05	19980610	9999	9999	152	0	0
GHCND:USC00415243	LIPAN TX US	283.5	32.51667	-98.05	19980611	9999	9999	178	0	0
GHCND:USC00415243	LIPAN TX US	283.5	32.51667	-98.05	19980612	9999	9999	0	0	0
GHCND:USC00415243	LIPAN TX US	283.5	32.51667	-98.05	19980613	9999	9999	0	0	0
GHCND:USC00415243	LIPAN TX US	283.5	32.51667	-98.05	19980614	9999	9999	0	0	0
GHCND:USC00415243	LIPAN TX US	283.5	32.51667	-98.05	19980615	9999	9999	0	0	0
GHCND:USC00415243	LIPAN TX US	283.5	32.51667	-98.05	19980616	9999	9999	0	0	0
GHCND:USC00415243	LIPAN TX US	283.5	32.51667	-98.05	19980617	9999	9999	0	0	0
GHCND:USC00415243	LIPAN TX US	283.5	32.51667	-98.05	19980618	9999	9999	0	0	0
GHCND:USC00415243	LIPAN TX US	283.5	32.51667	-98.05	19980619	9999	9999	0	0	0
GHCND:USC00415243	LIPAN TX US	283.5	32.51667	-98.05	19980620	9999	9999	0	0	0
GHCND:USC00415243	LIPAN TX US	283.5	32.51667	-98.05	19980621	9999	9999	0	0	0
GHCND:USC00415243	LIPAN TX US	283.5	32.51667	-98.05	19980622	9999	9999	0	0	0
GHCND:USC00415243	LIPAN TX US	283.5	32.51667	-98.05	19980623	9999	9999	0	0	0
GHCND:USC00415243	LIPAN TX US	283.5	32.51667	-98.05	19980624	9999	9999	0	0	0
GHCND:USC00415243	LIPAN TX US	283.5	32.51667	-98.05	19980625	9999	9999	0	0	0
GHCND:USC00415243	LIPAN TX US	283.5	32.51667	-98.05	19980626	9999	9999	0	0	0
GHCND:USC00415243	LIPAN TX US	283.5	32.51667	-98.05	19980627	9999	9999	0	0	0
GHCND:USC00415243	LIPAN TX US	283.5	32.51667	-98.05	19980628	9999	9999	0	0	0
GHCND:USC00415243	LIPAN TX US	283.5	32.51667	-98.05	19980629	9999	9999	0	0	0
GHCND:USC00415243	LIPAN TX US	283.5	32.51667	-98.05	19980630	9999	9999	0	0	0
GHCND:USC00415243	LIPAN TX US	283.5	32.51667	-98.05	19980701	9999	9999	0	0	0
GHCND:USC00415243	LIPAN TX US	283.5	32.51667	-98.05	19980702	9999	9999	0	0	0
GHCND:USC00415243	LIPAN TX US	283.5	32.51667	-98.05	19980703	9999	9999	0	0	0
GHCND:USC00415243	LIPAN TX US	283.5	32.51667	-98.05	19980704	9999	9999	0	0	0
GHCND:USC00415243	LIPAN TX US	283.5	32.51667	-98.05	19980705	9999	9999	0	0	0
GHCND:USC00415243	LIPAN TX US	283.5	32.51667	-98.05	19980706	9999	9999	0	0	0
GHCND:USC00415243	LIPAN TX US	283.5	32.51667	-98.05	19980707	9999	9999	0	0	0
GHCND:USC00415243	LIPAN TX US	283.5	32.51667	-98.05	19980708	9999	9999	0	0	0
GHCND:USC00415243	LIPAN TX US	283.5	32.51667	-98.05	19980709	9999	9999	0	0	0
GHCND:USC00415243	LIPAN TX US	283.5	32.51667	-98.05	19980710	9999	9999	0	0	0
GHCND:USC00415243	LIPAN TX US	283.5	32.51667	-98.05	19980711	9999	9999	0	0	0
GHCND:USC00415243	LIPAN TX US	283.5	32.51667	-98.05	19980712	9999	9999	0	0	0
GHCND:USC00415243	LIPAN TX US	283.5	32.51667	-98.05	19980713	9999	9999	0	0	0
GHCND:USC00415243	LIPAN TX US	283.5	32.51667	-98.05	19980714	9999	9999	0	0	0
GHCND:USC00415243	LIPAN TX US	283.5	32.51667	-98.05	19980715	9999	9999	0	0	0

STATION	STATION_NAME	ELEVATION	LATITUDE	LONGITUDE	DATE	DAPR	MDPR	PRCP	SNOW	SNWD
GHCND:USC00415243	LIPAN TX US	283.5	32.51667	-98.05	19980716	9999	9999	0	0	0
GHCND:USC00415243	LIPAN TX US	283.5	32.51667	-98.05	19980717	9999	9999	0	0	0
GHCND:USC00415243	LIPAN TX US	283.5	32.51667	-98.05	19980718	9999	9999	0	0	0
GHCND:USC00415243	LIPAN TX US	283.5	32.51667	-98.05	19980719	9999	9999	0	0	0
GHCND:USC00415243	LIPAN TX US	283.5	32.51667	-98.05	19980720	9999	9999	0	0	0
GHCND:USC00415243	LIPAN TX US	283.5	32.51667	-98.05	19980721	9999	9999	0	0	0
GHCND:USC00415243	LIPAN TX US	283.5	32.51667	-98.05	19980722	9999	9999	0	0	0
GHCND:USC00415243	LIPAN TX US	283.5	32.51667	-98.05	19980723	9999	9999	0	0	0
GHCND:USC00415243	LIPAN TX US	283.5	32.51667	-98.05	19980724	9999	9999	0	0	0
GHCND:USC00415243	LIPAN TX US	283.5	32.51667	-98.05	19980725	9999	9999	0	0	0
GHCND:USC00415243	LIPAN TX US	283.5	32.51667	-98.05	19980726	9999	9999	0	0	0
GHCND:USC00415243	LIPAN TX US	283.5	32.51667	-98.05	19980727	9999	9999	0	0	0
GHCND:USC00415243	LIPAN TX US	283.5	32.51667	-98.05	19980728	9999	9999	0	0	0
GHCND:USC00415243	LIPAN TX US	283.5	32.51667	-98.05	19980729	9999	9999	0	0	0
GHCND:USC00415243	LIPAN TX US	283.5	32.51667	-98.05	19980730	9999	9999	0	0	0
GHCND:USC00415243	LIPAN TX US	283.5	32.51667	-98.05	19980731	9999	9999	0	0	0
GHCND:USC00415243	LIPAN TX US	283.5	32.51667	-98.05	19980801	9999	9999	0	0	0
GHCND:USC00415243	LIPAN TX US	283.5	32.51667	-98.05	19980802	9999	9999	0	0	0
GHCND:USC00415243	LIPAN TX US	283.5	32.51667	-98.05	19980803	9999	9999	229	0	0
GHCND:USC00415243	LIPAN TX US	283.5	32.51667	-98.05	19980804	9999	9999	25	0	0
GHCND:USC00415243	LIPAN TX US	283.5	32.51667	-98.05	19980805	9999	9999	25	0	0
GHCND:USC00415243	LIPAN TX US	283.5	32.51667	-98.05	19980806	9999	9999	0	0	0
GHCND:USC00415243	LIPAN TX US	283.5	32.51667	-98.05	19980807	9999	9999	0	0	0
GHCND:USC00415243	LIPAN TX US	283.5	32.51667	-98.05	19980808	9999	9999	0	0	0
GHCND:USC00415243	LIPAN TX US	283.5	32.51667	-98.05	19980809	9999	9999	0	0	0
GHCND:USC00415243	LIPAN TX US	283.5	32.51667	-98.05	19980810	9999	9999	0	0	0
GHCND:USC00415243	LIPAN TX US	283.5	32.51667	-98.05	19980811	9999	9999	0	0	0
GHCND:USC00415243	LIPAN TX US	283.5	32.51667	-98.05	19980812	9999	9999	0	0	0
GHCND:USC00415243	LIPAN TX US	283.5	32.51667	-98.05	19980813	9999	9999	0	0	0
GHCND:USC00415243	LIPAN TX US	283.5	32.51667	-98.05	19980814	9999	9999	0	0	0
GHCND:USC00415243	LIPAN TX US	283.5	32.51667	-98.05	19980815	9999	9999	0	0	0
GHCND:USC00415243	LIPAN TX US	283.5	32.51667	-98.05	19980816	9999	9999	0	0	0
GHCND:USC00415243	LIPAN TX US	283.5	32.51667	-98.05	19980817	9999	9999	0	0	0
GHCND:USC00415243	LIPAN TX US	283.5	32.51667	-98.05	19980818	9999	9999	0	0	0
GHCND:USC00415243	LIPAN TX US	283.5	32.51667	-98.05	19980819	9999	9999	0	0	0
GHCND:USC00415243	LIPAN TX US	283.5	32.51667	-98.05	19980820	9999	9999	0	0	0
GHCND:USC00415243	LIPAN TX US	283.5	32.51667	-98.05	19980821	9999	9999	0	0	0
GHCND:USC00415243	LIPAN TX US	283.5	32.51667	-98.05	19980822	9999	9999	0	0	0
GHCND:USC00415243	LIPAN TX US	283.5	32.51667	-98.05	19980823	9999	9999	0	0	0
GHCND:USC00415243	LIPAN TX US	283.5	32.51667	-98.05	19980824	9999	9999	0	0	0
GHCND:USC00415243	LIPAN TX US	283.5	32.51667	-98.05	19980825	9999	9999	0	0	0

STATION	STATION_NAME	ELEVATION	LATITUDE	LONGITUDE	DATE	DAPR	MDPR	PRCP	SNOW	SNWD
GHCND:USC00415243	LIPAN TX US	283.5	32.51667	-98.05	19980826	9999	9999	0	0	0
GHCND:USC00415243	LIPAN TX US	283.5	32.51667	-98.05	19980827	9999	9999	0	0	0
GHCND:USC00415243	LIPAN TX US	283.5	32.51667	-98.05	19980828	9999	9999	0	0	0
GHCND:USC00415243	LIPAN TX US	283.5	32.51667	-98.05	19980829	9999	9999	0	0	0
GHCND:USC00415243	LIPAN TX US	283.5	32.51667	-98.05	19980830	9999	9999	0	0	0
GHCND:USC00415243	LIPAN TX US	283.5	32.51667	-98.05	19980831	9999	9999	0	0	0
GHCND:USC00415243	LIPAN TX US	283.5	32.51667	-98.05	19980901	9999	9999	0	0	0
GHCND:USC00415243	LIPAN TX US	283.5	32.51667	-98.05	19980902	9999	9999	0	0	0
GHCND:USC00415243	LIPAN TX US	283.5	32.51667	-98.05	19980903	9999	9999	0	0	0
GHCND:USC00415243	LIPAN TX US	283.5	32.51667	-98.05	19980904	9999	9999	0	0	0
GHCND:USC00415243	LIPAN TX US	283.5	32.51667	-98.05	19980905	9999	9999	0	0	0
GHCND:USC00415243	LIPAN TX US	283.5	32.51667	-98.05	19980906	9999	9999	0	0	0
GHCND:USC00415243	LIPAN TX US	283.5	32.51667	-98.05	19980907	9999	9999	0	0	0
GHCND:USC00415243	LIPAN TX US	283.5	32.51667	-98.05	19980908	9999	9999	0	0	0
GHCND:USC00415243	LIPAN TX US	283.5	32.51667	-98.05	19980909	9999	9999	0	0	0
GHCND:USC00415243	LIPAN TX US	283.5	32.51667	-98.05	19980910	9999	9999	0	0	0
GHCND:USC00415243	LIPAN TX US	283.5	32.51667	-98.05	19980911	9999	9999	76	0	0
GHCND:USC00415243	LIPAN TX US	283.5	32.51667	-98.05	19980912	9999	9999	0	0	0
GHCND:USC00415243	LIPAN TX US	283.5	32.51667	-98.05	19980913	9999	9999	0	0	0
GHCND:USC00415243	LIPAN TX US	283.5	32.51667	-98.05	19980914	9999	9999	254	0	0
GHCND:USC00415243	LIPAN TX US	283.5	32.51667	-98.05	19980915	9999	9999	0	0	0
GHCND:USC00415243	LIPAN TX US	283.5	32.51667	-98.05	19980916	9999	9999	0	0	0
GHCND:USC00415243	LIPAN TX US	283.5	32.51667	-98.05	19980917	9999	9999	0	0	0
GHCND:USC00415243	LIPAN TX US	283.5	32.51667	-98.05	19980918	9999	9999	0	0	0
GHCND:USC00415243	LIPAN TX US	283.5	32.51667	-98.05	19980919	9999	9999	0	0	0
GHCND:USC00415243	LIPAN TX US	283.5	32.51667	-98.05	19980920	9999	9999	0	0	0
GHCND:USC00415243	LIPAN TX US	283.5	32.51667	-98.05	19980921	9999	9999	0	0	0
GHCND:USC00415243	LIPAN TX US	283.5	32.51667	-98.05	19980922	9999	9999	0	0	0
GHCND:USC00415243	LIPAN TX US	283.5	32.51667	-98.05	19980923	9999	9999	0	0	0
GHCND:USC00415243	LIPAN TX US	283.5	32.51667	-98.05	19980924	9999	9999	0	0	0
GHCND:USC00415243	LIPAN TX US	283.5	32.51667	-98.05	19980925	9999	9999	0	0	0
GHCND:USC00415243	LIPAN TX US	283.5	32.51667	-98.05	19980926	9999	9999	0	0	0
GHCND:USC00415243	LIPAN TX US	283.5	32.51667	-98.05	19980927	9999	9999	0	0	0
GHCND:USC00415243	LIPAN TX US	283.5	32.51667	-98.05	19980928	9999	9999	0	0	0
GHCND:USC00415243	LIPAN TX US	283.5	32.51667	-98.05	19980929	9999	9999	0	0	0
GHCND:USC00415243	LIPAN TX US	283.5	32.51667	-98.05	19980930	9999	9999	0	0	0
GHCND:USC00415243	LIPAN TX US	283.5	32.51667	-98.05	19981001	9999	9999	0	0	9999
GHCND:USC00415243	LIPAN TX US	283.5	32.51667	-98.05	19981002	9999	9999	0	0	9999
GHCND:USC00415243	LIPAN TX US	283.5	32.51667	-98.05	19981003	9999	9999	178	0	9999
GHCND:USC00415243	LIPAN TX US	283.5	32.51667	-98.05	19981004	9999	9999	0	0	9999
GHCND:USC00415243	LIPAN TX US	283.5	32.51667	-98.05	19981005	9999	9999	178	0	9999

STATION	STATION_NAME	ELEVATION	LATITUDE	LONGITUDE	DATE	DAPR	MDPR	PRCP	SNOW	SNWD
GHCND:USC00415243	LIPAN TX US	283.5	32.51667	-98.05	19981006	9999	9999	0	0	9999
GHCND:USC00415243	LIPAN TX US	283.5	32.51667	-98.05	19981007	9999	9999	0	0	9999
GHCND:USC00415243	LIPAN TX US	283.5	32.51667	-98.05	19981008	9999	9999	0	0	9999
GHCND:USC00415243	LIPAN TX US	283.5	32.51667	-98.05	19981009	9999	9999	0	0	9999
GHCND:USC00415243	LIPAN TX US	283.5	32.51667	-98.05	19981010	9999	9999	0	0	9999
GHCND:USC00415243	LIPAN TX US	283.5	32.51667	-98.05	19981011	9999	9999	0	0	9999
GHCND:USC00415243	LIPAN TX US	283.5	32.51667	-98.05	19981012	9999	9999	0	0	9999
GHCND:USC00415243	LIPAN TX US	283.5	32.51667	-98.05	19981013	9999	9999	0	0	9999
GHCND:USC00415243	LIPAN TX US	283.5	32.51667	-98.05	19981014	9999	9999	0	0	9999
GHCND:USC00415243	LIPAN TX US	283.5	32.51667	-98.05	19981015	9999	9999	0	0	9999
GHCND:USC00415243	LIPAN TX US	283.5	32.51667	-98.05	19981016	9999	9999	0	0	9999
GHCND:USC00415243	LIPAN TX US	283.5	32.51667	-98.05	19981017	9999	9999	0	0	9999
GHCND:USC00415243	LIPAN TX US	283.5	32.51667	-98.05	19981018	9999	9999	0	0	9999
GHCND:USC00415243	LIPAN TX US	283.5	32.51667	-98.05	19981019	9999	9999	102	0	9999
GHCND:USC00415243	LIPAN TX US	283.5	32.51667	-98.05	19981020	9999	9999	0	0	9999
GHCND:USC00415243	LIPAN TX US	283.5	32.51667	-98.05	19981021	9999	9999	0	0	9999
GHCND:USC00415243	LIPAN TX US	283.5	32.51667	-98.05	19981022	9999	9999	0	0	9999
GHCND:USC00415243	LIPAN TX US	283.5	32.51667	-98.05	19981023	9999	9999	178	0	9999
GHCND:USC00415243	LIPAN TX US	283.5	32.51667	-98.05	19981024	9999	9999	0	0	9999
GHCND:USC00415243	LIPAN TX US	283.5	32.51667	-98.05	19981025	9999	9999	0	0	9999
GHCND:USC00415243	LIPAN TX US	283.5	32.51667	-98.05	19981026	9999	9999	0	0	9999
GHCND:USC00415243	LIPAN TX US	283.5	32.51667	-98.05	19981027	9999	9999	0	0	9999
GHCND:USC00415243	LIPAN TX US	283.5	32.51667	-98.05	19981028	9999	9999	0	0	9999
GHCND:USC00415243	LIPAN TX US	283.5	32.51667	-98.05	19981029	9999	9999	0	0	9999
GHCND:USC00415243	LIPAN TX US	283.5	32.51667	-98.05	19981030	9999	9999	0	0	9999
GHCND:USC00415243	LIPAN TX US	283.5	32.51667	-98.05	19981031	9999	9999	0	0	9999
GHCND:USC00415243	LIPAN TX US	283.5	32.51667	-98.05	19981101	9999	9999	432	0	0
GHCND:USC00415243	LIPAN TX US	283.5	32.51667	-98.05	19981102	9999	9999	0	0	0
GHCND:USC00415243	LIPAN TX US	283.5	32.51667	-98.05	19981103	9999	9999	0	0	0
GHCND:USC00415243	LIPAN TX US	283.5	32.51667	-98.05	19981104	9999	9999	0	0	0
GHCND:USC00415243	LIPAN TX US	283.5	32.51667	-98.05	19981105	9999	9999	0	0	0
GHCND:USC00415243	LIPAN TX US	283.5	32.51667	-98.05	19981106	9999	9999	0	0	0
GHCND:USC00415243	LIPAN TX US	283.5	32.51667	-98.05	19981107	9999	9999	0	0	0
GHCND:USC00415243	LIPAN TX US	283.5	32.51667	-98.05	19981108	9999	9999	0	0	0
GHCND:USC00415243	LIPAN TX US	283.5	32.51667	-98.05	19981109	9999	9999	0	0	0
GHCND:USC00415243	LIPAN TX US	283.5	32.51667	-98.05	19981110	9999	9999	0	0	0
GHCND:USC00415243	LIPAN TX US	283.5	32.51667	-98.05	19981111	9999	9999	0	0	0
GHCND:USC00415243	LIPAN TX US	283.5	32.51667	-98.05	19981112	9999	9999	0	0	0
GHCND:USC00415243	LIPAN TX US	283.5	32.51667	-98.05	19981113	9999	9999	483	0	0
GHCND:USC00415243	LIPAN TX US	283.5	32.51667	-98.05	19981114	9999	9999	0	0	0
GHCND:USC00415243	LIPAN TX US	283.5	32.51667	-98.05	19981115	9999	9999	0	0	0

STATION	STATION_NAME	ELEVATION	LATITUDE	LONGITUDE	DATE	DAPR	MDPR	PRCP	SNOW	SNWD
GHCND:USC00415243	LIPAN TX US	283.5	32.51667	-98.05	19981116	9999	9999	0	0	0
GHCND:USC00415243	LIPAN TX US	283.5	32.51667	-98.05	19981117	9999	9999	0	0	0
GHCND:USC00415243	LIPAN TX US	283.5	32.51667	-98.05	19981118	9999	9999	0	0	0
GHCND:USC00415243	LIPAN TX US	283.5	32.51667	-98.05	19981119	9999	9999	0	0	0
GHCND:USC00415243	LIPAN TX US	283.5	32.51667	-98.05	19981120	9999	9999	0	0	0
GHCND:USC00415243	LIPAN TX US	283.5	32.51667	-98.05	19981121	9999	9999	0	0	0
GHCND:USC00415243	LIPAN TX US	283.5	32.51667	-98.05	19981122	9999	9999	0	0	0
GHCND:USC00415243	LIPAN TX US	283.5	32.51667	-98.05	19981123	9999	9999	0	0	0
GHCND:USC00415243	LIPAN TX US	283.5	32.51667	-98.05	19981124	9999	9999	0	0	0
GHCND:USC00415243	LIPAN TX US	283.5	32.51667	-98.05	19981125	9999	9999	0	0	0
GHCND:USC00415243	LIPAN TX US	283.5	32.51667	-98.05	19981126	9999	9999	0	0	0
GHCND:USC00415243	LIPAN TX US	283.5	32.51667	-98.05	19981127	9999	9999	0	0	0
GHCND:USC00415243	LIPAN TX US	283.5	32.51667	-98.05	19981128	9999	9999	0	0	0
GHCND:USC00415243	LIPAN TX US	283.5	32.51667	-98.05	19981129	9999	9999	127	0	0
GHCND:USC00415243	LIPAN TX US	283.5	32.51667	-98.05	19981130	9999	9999	0	0	0
GHCND:USC00415243	LIPAN TX US	283.5	32.51667	-98.05	19981201	9999	9999	0	0	0
GHCND:USC00415243	LIPAN TX US	283.5	32.51667	-98.05	19981202	9999	9999	0	0	0
GHCND:USC00415243	LIPAN TX US	283.5	32.51667	-98.05	19981203	9999	9999	203	0	0
GHCND:USC00415243	LIPAN TX US	283.5	32.51667	-98.05	19981204	9999	9999	0	0	0
GHCND:USC00415243	LIPAN TX US	283.5	32.51667	-98.05	19981205	9999	9999	0	0	0
GHCND:USC00415243	LIPAN TX US	283.5	32.51667	-98.05	19981206	9999	9999	0	0	0
GHCND:USC00415243	LIPAN TX US	283.5	32.51667	-98.05	19981207	9999	9999	0	0	0
GHCND:USC00415243	LIPAN TX US	283.5	32.51667	-98.05	19981208	9999	9999	0	0	0
GHCND:USC00415243	LIPAN TX US	283.5	32.51667	-98.05	19981209	9999	9999	0	0	0
GHCND:USC00415243	LIPAN TX US	283.5	32.51667	-98.05	19981210	9999	9999	0	0	0
GHCND:USC00415243	LIPAN TX US	283.5	32.51667	-98.05	19981211	9999	9999	0	0	0
GHCND:USC00415243	LIPAN TX US	283.5	32.51667	-98.05	19981212	9999	9999	0	0	0
GHCND:USC00415243	LIPAN TX US	283.5	32.51667	-98.05	19981213	9999	9999	178	0	0
GHCND:USC00415243	LIPAN TX US	283.5	32.51667	-98.05	19981214	9999	9999	51	0	0
GHCND:USC00415243	LIPAN TX US	283.5	32.51667	-98.05	19981215	9999	9999	0	0	0
GHCND:USC00415243	LIPAN TX US	283.5	32.51667	-98.05	19981216	9999	9999	0	0	0
GHCND:USC00415243	LIPAN TX US	283.5	32.51667	-98.05	19981217	9999	9999	0	0	0
GHCND:USC00415243	LIPAN TX US	283.5	32.51667	-98.05	19981218	9999	9999	305	0	0
GHCND:USC00415243	LIPAN TX US	283.5	32.51667	-98.05	19981219	9999	9999	0	0	0
GHCND:USC00415243	LIPAN TX US	283.5	32.51667	-98.05	19981220	9999	9999	0	0	0
GHCND:USC00415243	LIPAN TX US	283.5	32.51667	-98.05	19981221	9999	9999	0	0	0
GHCND:USC00415243	LIPAN TX US	283.5	32.51667	-98.05	19981222	9999	9999	0	0	0
GHCND:USC00415243	LIPAN TX US	283.5	32.51667	-98.05	19981223	9999	9999	0	0	0
GHCND:USC00415243	LIPAN TX US	283.5	32.51667	-98.05	19981224	9999	9999	0	0	0
GHCND:USC00415243	LIPAN TX US	283.5	32.51667	-98.05	19981225	9999	9999	0	0	0
GHCND:USC00415243	LIPAN TX US	283.5	32.51667	-98.05	19981226	9999	9999	0	0	0



STATION	STATION_NAME	ELEVATION	LATITUDE	LONGITUDE	DATE	DAPR	MDPR	PRCP	SNOW	SNWD
GHCND:USC00415243	LIPAN TX US	283.5	32.51667	-98.05	19981227	9999	9999	0	0	0
GHCND:USC00415243	LIPAN TX US	283.5	32.51667	-98.05	19981228	9999	9999	0	0	0
GHCND:USC00415243	LIPAN TX US	283.5	32.51667	-98.05	19981229	9999	9999	0	0	0
GHCND:USC00415243	LIPAN TX US	283.5	32.51667	-98.05	19981230	9999	9999	0	0	0
GHCND:USC00415243	LIPAN TX US	283.5	32.51667	-98.05	19981231	9999	9999	0	0	0
GHCND:USC00415243	LIPAN TX US	283.5	32.51667	-98.05	19990101	9999	9999	0	0	0
GHCND:USC00415243	LIPAN TX US	283.5	32.51667	-98.05	19990102	9999	9999	0	0	0
GHCND:USC00415243	LIPAN TX US	283.5	32.51667	-98.05	19990103	9999	9999	0	0	0
GHCND:USC00415243	LIPAN TX US	283.5	32.51667	-98.05	19990104	9999	9999	0	0	0
GHCND:USC00415243	LIPAN TX US	283.5	32.51667	-98.05	19990105	9999	9999	0	0	0
GHCND:USC00415243	LIPAN TX US	283.5	32.51667	-98.05	19990106	9999	9999	0	0	0
GHCND:USC00415243	LIPAN TX US	283.5	32.51667	-98.05	19990107	9999	9999	0	0	0
GHCND:USC00415243	LIPAN TX US	283.5	32.51667	-98.05	19990108	9999	9999	0	0	0
GHCND:USC00415243	LIPAN TX US	283.5	32.51667	-98.05	19990109	9999	9999	0	0	0
GHCND:USC00415243	LIPAN TX US	283.5	32.51667	-98.05	19990110	9999	9999	0	0	0
GHCND:USC00415243	LIPAN TX US	283.5	32.51667	-98.05	19990111	9999	9999	0	0	0
GHCND:USC00415243	LIPAN TX US	283.5	32.51667	-98.05	19990112	9999	9999	0	0	0
GHCND:USC00415243	LIPAN TX US	283.5	32.51667	-98.05	19990113	9999	9999	0	0	0
GHCND:USC00415243	LIPAN TX US	283.5	32.51667	-98.05	19990114	9999	9999	0	0	0
GHCND:USC00415243	LIPAN TX US	283.5	32.51667	-98.05	19990115	9999	9999	0	0	0
GHCND:USC00415243	LIPAN TX US	283.5	32.51667	-98.05	19990116	9999	9999	0	0	0
GHCND:USC00415243	LIPAN TX US	283.5	32.51667	-98.05	19990117	9999	9999	0	0	0
GHCND:USC00415243	LIPAN TX US	283.5	32.51667	-98.05	19990118	9999	9999	0	0	0
GHCND:USC00415243	LIPAN TX US	283.5	32.51667	-98.05	19990119	9999	9999	0	0	0
GHCND:USC00415243	LIPAN TX US	283.5	32.51667	-98.05	19990120	9999	9999	0	0	0
GHCND:USC00415243	LIPAN TX US	283.5	32.51667	-98.05	19990121	9999	9999	0	0	0
GHCND:USC00415243	LIPAN TX US	283.5	32.51667	-98.05	19990122	9999	9999	0	0	0
GHCND:USC00415243	LIPAN TX US	283.5	32.51667	-98.05	19990123	9999	9999	0	0	0
GHCND:USC00415243	LIPAN TX US	283.5	32.51667	-98.05	19990124	9999	9999	0	0	0
GHCND:USC00415243	LIPAN TX US	283.5	32.51667	-98.05	19990125	9999	9999	0	0	0
GHCND:USC00415243	LIPAN TX US	283.5	32.51667	-98.05	19990126	9999	9999	0	0	0
GHCND:USC00415243	LIPAN TX US	283.5	32.51667	-98.05	19990127	9999	9999	0	0	0
GHCND:USC00415243	LIPAN TX US	283.5	32.51667	-98.05	19990128	9999	9999	356	0	0
GHCND:USC00415243	LIPAN TX US	283.5	32.51667	-98.05	19990129	9999	9999	152	0	0
GHCND:USC00415243	LIPAN TX US	283.5	32.51667	-98.05	19990130	9999	9999	0	0	0
GHCND:USC00415243	LIPAN TX US	283.5	32.51667	-98.05	19990131	9999	9999	0	0	0
GHCND:USC00415243	LIPAN TX US	283.5	32.51667	-98.05	19990201	9999	9999	0	0	0
GHCND:USC00415243	LIPAN TX US	283.5	32.51667	-98.05	19990202	9999	9999	0	0	0
GHCND:USC00415243	LIPAN TX US	283.5	32.51667	-98.05	19990203	9999	9999	0	0	0
GHCND:USC00415243	LIPAN TX US	283.5	32.51667	-98.05	19990204	9999	9999	0	0	0
GHCND:USC00415243	LIPAN TX US	283.5	32.51667	-98.05	19990205	9999	9999	0	0	0



STATION	STATION_NAME	ELEVATION	LATITUDE	LONGITUDE	DATE	DAPR	MDPR	PRCP	SNOW	SNWD
GHCND:USC00415243	LIPAN TX US	283.5	32.51667	-98.05	19990319	9999	9999	0	0	0
GHCND:USC00415243	LIPAN TX US	283.5	32.51667	-98.05	19990320	9999	9999	0	0	0
GHCND:USC00415243	LIPAN TX US	283.5	32.51667	-98.05	19990321	9999	9999	0	0	0
GHCND:USC00415243	LIPAN TX US	283.5	32.51667	-98.05	19990322	9999	9999	0	0	0
GHCND:USC00415243	LIPAN TX US	283.5	32.51667	-98.05	19990323	9999	9999	0	0	0
GHCND:USC00415243	LIPAN TX US	283.5	32.51667	-98.05	19990324	9999	9999	0	0	0
GHCND:USC00415243	LIPAN TX US	283.5	32.51667	-98.05	19990325	9999	9999	0	0	0
GHCND:USC00415243	LIPAN TX US	283.5	32.51667	-98.05	19990326	9999	9999	0	0	0
GHCND:USC00415243	LIPAN TX US	283.5	32.51667	-98.05	19990327	9999	9999	0	0	0
GHCND:USC00415243	LIPAN TX US	283.5	32.51667	-98.05	19990328	9999	9999	102	0	0
GHCND:USC00415243	LIPAN TX US	283.5	32.51667	-98.05	19990329	9999	9999	0	0	0
GHCND:USC00415243	LIPAN TX US	283.5	32.51667	-98.05	19990330	9999	9999	0	0	0
GHCND:USC00415243	LIPAN TX US	283.5	32.51667	-98.05	19990331	9999	9999	0	0	0
GHCND:USC00415243	LIPAN TX US	283.5	32.51667	-98.05	19990401	9999	9999	0	0	0
GHCND:USC00415243	LIPAN TX US	283.5	32.51667	-98.05	19990402	9999	9999	0	0	0
GHCND:USC00415243	LIPAN TX US	283.5	32.51667	-98.05	19990403	9999	9999	0	0	0
GHCND:USC00415243	LIPAN TX US	283.5	32.51667	-98.05	19990404	9999	9999	51	0	0
GHCND:USC00415243	LIPAN TX US	283.5	32.51667	-98.05	19990405	9999	9999	0	0	0
GHCND:USC00415243	LIPAN TX US	283.5	32.51667	-98.05	19990406	9999	9999	0	0	0
GHCND:USC00415243	LIPAN TX US	283.5	32.51667	-98.05	19990407	9999	9999	0	0	0
GHCND:USC00415243	LIPAN TX US	283.5	32.51667	-98.05	19990408	9999	9999	0	0	0
GHCND:USC00415243	LIPAN TX US	283.5	32.51667	-98.05	19990409	9999	9999	152	0	0
GHCND:USC00415243	LIPAN TX US	283.5	32.51667	-98.05	19990410	9999	9999	0	0	0
GHCND:USC00415243	LIPAN TX US	283.5	32.51667	-98.05	19990411	9999	9999	0	0	0
GHCND:USC00415243	LIPAN TX US	283.5	32.51667	-98.05	19990412	9999	9999	0	0	0
GHCND:USC00415243	LIPAN TX US	283.5	32.51667	-98.05	19990413	9999	9999	0	0	0
GHCND:USC00415243	LIPAN TX US	283.5	32.51667	-98.05	19990414	9999	9999	0	0	0
GHCND:USC00415243	LIPAN TX US	283.5	32.51667	-98.05	19990415	9999	9999	0	0	0
GHCND:USC00415243	LIPAN TX US	283.5	32.51667	-98.05	19990416	9999	9999	0	0	0
GHCND:USC00415243	LIPAN TX US	283.5	32.51667	-98.05	19990417	9999	9999	0	0	0
GHCND:USC00415243	LIPAN TX US	283.5	32.51667	-98.05	19990418	9999	9999	0	0	0
GHCND:USC00415243	LIPAN TX US	283.5	32.51667	-98.05	19990419	9999	9999	0	0	0
GHCND:USC00415243	LIPAN TX US	283.5	32.51667	-98.05	19990420	9999	9999	0	0	0
GHCND:USC00415243	LIPAN TX US	283.5	32.51667	-98.05	19990421	9999	9999	0	0	0
GHCND:USC00415243	LIPAN TX US	283.5	32.51667	-98.05	19990422	9999	9999	0	0	0
GHCND:USC00415243	LIPAN TX US	283.5	32.51667	-98.05	19990423	9999	9999	0	0	0
GHCND:USC00415243	LIPAN TX US	283.5	32.51667	-98.05	19990424	9999	9999	0	0	0
GHCND:USC00415243	LIPAN TX US	283.5	32.51667	-98.05	19990425	9999	9999	508	0	0
GHCND:USC00415243	LIPAN TX US	283.5	32.51667	-98.05	19990426	9999	9999	0	0	0
GHCND:USC00415243	LIPAN TX US	283.5	32.51667	-98.05	19990427	9999	9999	0	0	0
GHCND:USC00415243	LIPAN TX US	283.5	32.51667	-98.05	19990428	9999	9999	0	0	0

STATION	STATION_NAME	ELEVATION	LATITUDE	LONGITUDE	DATE	DAPR	MDPR	PRCP	SNOW	SNWD
GHCND:USC00415243	LIPAN TX US	283.5	32.51667	-98.05	19990429	9999	9999	0	0	0
GHCND:USC00415243	LIPAN TX US	283.5	32.51667	-98.05	19990430	9999	9999	0	0	0
GHCND:USC00415243	LIPAN TX US	283.5	32.51667	-98.05	19990501	9999	9999	0	0	0
GHCND:USC00415243	LIPAN TX US	283.5	32.51667	-98.05	19990502	9999	9999	203	0	0
GHCND:USC00415243	LIPAN TX US	283.5	32.51667	-98.05	19990503	9999	9999	0	0	0
GHCND:USC00415243	LIPAN TX US	283.5	32.51667	-98.05	19990504	9999	9999	0	0	0
GHCND:USC00415243	LIPAN TX US	283.5	32.51667	-98.05	19990505	9999	9999	0	0	0
GHCND:USC00415243	LIPAN TX US	283.5	32.51667	-98.05	19990506	9999	9999	0	0	0
GHCND:USC00415243	LIPAN TX US	283.5	32.51667	-98.05	19990507	9999	9999	0	0	0
GHCND:USC00415243	LIPAN TX US	283.5	32.51667	-98.05	19990508	9999	9999	0	0	0
GHCND:USC00415243	LIPAN TX US	283.5	32.51667	-98.05	19990509	9999	9999	0	0	0
GHCND:USC00415243	LIPAN TX US	283.5	32.51667	-98.05	19990510	9999	9999	406	0	0
GHCND:USC00415243	LIPAN TX US	283.5	32.51667	-98.05	19990511	9999	9999	0	0	0
GHCND:USC00415243	LIPAN TX US	283.5	32.51667	-98.05	19990512	9999	9999	0	0	0
GHCND:USC00415243	LIPAN TX US	283.5	32.51667	-98.05	19990513	9999	9999	0	0	0
GHCND:USC00415243	LIPAN TX US	283.5	32.51667	-98.05	19990514	9999	9999	0	0	0
GHCND:USC00415243	LIPAN TX US	283.5	32.51667	-98.05	19990515	9999	9999	0	0	0
GHCND:USC00415243	LIPAN TX US	283.5	32.51667	-98.05	19990516	9999	9999	0	0	0
GHCND:USC00415243	LIPAN TX US	283.5	32.51667	-98.05	19990517	9999	9999	0	0	0
GHCND:USC00415243	LIPAN TX US	283.5	32.51667	-98.05	19990518	9999	9999	0	0	0
GHCND:USC00415243	LIPAN TX US	283.5	32.51667	-98.05	19990519	9999	9999	0	0	0
GHCND:USC00415243	LIPAN TX US	283.5	32.51667	-98.05	19990520	9999	9999	0	0	0
GHCND:USC00415243	LIPAN TX US	283.5	32.51667	-98.05	19990521	9999	9999	0	0	0
GHCND:USC00415243	LIPAN TX US	283.5	32.51667	-98.05	19990522	9999	9999	0	0	0
GHCND:USC00415243	LIPAN TX US	283.5	32.51667	-98.05	19990523	9999	9999	0	0	0
GHCND:USC00415243	LIPAN TX US	283.5	32.51667	-98.05	19990524	9999	9999	0	0	0
GHCND:USC00415243	LIPAN TX US	283.5	32.51667	-98.05	19990525	9999	9999	0	0	0
GHCND:USC00415243	LIPAN TX US	283.5	32.51667	-98.05	19990526	9999	9999	0	0	0
GHCND:USC00415243	LIPAN TX US	283.5	32.51667	-98.05	19990527	9999	9999	0	0	0
GHCND:USC00415243	LIPAN TX US	283.5	32.51667	-98.05	19990528	9999	9999	0	0	0
GHCND:USC00415243	LIPAN TX US	283.5	32.51667	-98.05	19990529	9999	9999	0	0	0
GHCND:USC00415243	LIPAN TX US	283.5	32.51667	-98.05	19990530	9999	9999	127	0	0
GHCND:USC00415243	LIPAN TX US	283.5	32.51667	-98.05	19990531	9999	9999	0	0	0
GHCND:USC00415243	LIPAN TX US	283.5	32.51667	-98.05	19990601	9999	9999	0	0	0
GHCND:USC00415243	LIPAN TX US	283.5	32.51667	-98.05	19990602	9999	9999	152	0	0
GHCND:USC00415243	LIPAN TX US	283.5	32.51667	-98.05	19990603	9999	9999	0	0	0
GHCND:USC00415243	LIPAN TX US	283.5	32.51667	-98.05	19990604	9999	9999	0	0	0
GHCND:USC00415243	LIPAN TX US	283.5	32.51667	-98.05	19990605	9999	9999	0	0	0
GHCND:USC00415243	LIPAN TX US	283.5	32.51667	-98.05	19990606	9999	9999	0	0	0
GHCND:USC00415243	LIPAN TX US	283.5	32.51667	-98.05	19990607	9999	9999	0	0	0
GHCND:USC00415243	LIPAN TX US	283.5	32.51667	-98.05	19990608	9999	9999	0	0	0

STATION	STATION_NAME	ELEVATION	LATITUDE	LONGITUDE	DATE	DAPR	MDPR	PRCP	SNOW	SNWD
GHCND:USC00415243	LIPAN TX US	283.5	32.51667	-98.05	19990609	9999	9999	0	0	0
GHCND:USC00415243	LIPAN TX US	283.5	32.51667	-98.05	19990610	9999	9999	0	0	0
GHCND:USC00415243	LIPAN TX US	283.5	32.51667	-98.05	19990611	9999	9999	0	0	0
GHCND:USC00415243	LIPAN TX US	283.5	32.51667	-98.05	19990612	9999	9999	0	0	0
GHCND:USC00415243	LIPAN TX US	283.5	32.51667	-98.05	19990613	9999	9999	0	0	0
GHCND:USC00415243	LIPAN TX US	283.5	32.51667	-98.05	19990614	9999	9999	0	0	0
GHCND:USC00415243	LIPAN TX US	283.5	32.51667	-98.05	19990615	9999	9999	0	0	0
GHCND:USC00415243	LIPAN TX US	283.5	32.51667	-98.05	19990616	9999	9999	0	0	0
GHCND:USC00415243	LIPAN TX US	283.5	32.51667	-98.05	19990617	9999	9999	0	0	0
GHCND:USC00415243	LIPAN TX US	283.5	32.51667	-98.05	19990618	9999	9999	0	0	0
GHCND:USC00415243	LIPAN TX US	283.5	32.51667	-98.05	19990619	9999	9999	0	0	0
GHCND:USC00415243	LIPAN TX US	283.5	32.51667	-98.05	19990620	9999	9999	152	0	0
GHCND:USC00415243	LIPAN TX US	283.5	32.51667	-98.05	19990621	9999	9999	0	0	0
GHCND:USC00415243	LIPAN TX US	283.5	32.51667	-98.05	19990622	9999	9999	0	0	0
GHCND:USC00415243	LIPAN TX US	283.5	32.51667	-98.05	19990623	9999	9999	0	0	0
GHCND:USC00415243	LIPAN TX US	283.5	32.51667	-98.05	19990624	9999	9999	178	0	0
GHCND:USC00415243	LIPAN TX US	283.5	32.51667	-98.05	19990625	9999	9999	0	0	0
GHCND:USC00415243	LIPAN TX US	283.5	32.51667	-98.05	19990626	9999	9999	0	0	0
GHCND:USC00415243	LIPAN TX US	283.5	32.51667	-98.05	19990627	9999	9999	0	0	0
GHCND:USC00415243	LIPAN TX US	283.5	32.51667	-98.05	19990628	9999	9999	0	0	0
GHCND:USC00415243	LIPAN TX US	283.5	32.51667	-98.05	19990629	9999	9999	0	0	0
GHCND:USC00415243	LIPAN TX US	283.5	32.51667	-98.05	19990630	9999	9999	0	0	0
GHCND:USC00415243	LIPAN TX US	283.5	32.51667	-98.05	19990701	9999	9999	0	0	0
GHCND:USC00415243	LIPAN TX US	283.5	32.51667	-98.05	19990702	9999	9999	0	0	0
GHCND:USC00415243	LIPAN TX US	283.5	32.51667	-98.05	19990703	9999	9999	0	0	0
GHCND:USC00415243	LIPAN TX US	283.5	32.51667	-98.05	19990704	9999	9999	0	0	0
GHCND:USC00415243	LIPAN TX US	283.5	32.51667	-98.05	19990705	9999	9999	0	0	0
GHCND:USC00415243	LIPAN TX US	283.5	32.51667	-98.05	19990706	9999	9999	0	0	0
GHCND:USC00415243	LIPAN TX US	283.5	32.51667	-98.05	19990707	9999	9999	0	0	0
GHCND:USC00415243	LIPAN TX US	283.5	32.51667	-98.05	19990708	9999	9999	0	0	0
GHCND:USC00415243	LIPAN TX US	283.5	32.51667	-98.05	19990709	9999	9999	0	0	0
GHCND:USC00415243	LIPAN TX US	283.5	32.51667	-98.05	19990710	9999	9999	0	0	0
GHCND:USC00415243	LIPAN TX US	283.5	32.51667	-98.05	19990711	9999	9999	0	0	0
GHCND:USC00415243	LIPAN TX US	283.5	32.51667	-98.05	19990712	9999	9999	0	0	0
GHCND:USC00415243	LIPAN TX US	283.5	32.51667	-98.05	19990713	9999	9999	0	0	0
GHCND:USC00415243	LIPAN TX US	283.5	32.51667	-98.05	19990714	9999	9999	0	0	0
GHCND:USC00415243	LIPAN TX US	283.5	32.51667	-98.05	19990715	9999	9999	0	0	0
GHCND:USC00415243	LIPAN TX US	283.5	32.51667	-98.05	19990716	9999	9999	0	0	0
GHCND:USC00415243	LIPAN TX US	283.5	32.51667	-98.05	19990717	9999	9999	0	0	0
GHCND:USC00415243	LIPAN TX US	283.5	32.51667	-98.05	19990718	9999	9999	0	0	0
GHCND:USC00415243	LIPAN TX US	283.5	32.51667	-98.05	19990719	9999	9999	0	0	0



STATION	STATION_NAME	ELEVATION	LATITUDE	LONGITUDE	DATE	DAPR	MDPR	PRCP	SNOW	SNWD
GHCND:USC00415243	LIPAN TX US	283.5	32.51667	-98.05	19990830	9999	9999	0	0	0
GHCND:USC00415243	LIPAN TX US	283.5	32.51667	-98.05	19990831	9999	9999	0	0	0
GHCND:USC00415243	LIPAN TX US	283.5	32.51667	-98.05	19990901	9999	9999	0	0	0
GHCND:USC00415243	LIPAN TX US	283.5	32.51667	-98.05	19990902	9999	9999	0	0	0
GHCND:USC00415243	LIPAN TX US	283.5	32.51667	-98.05	19990903	9999	9999	0	0	0
GHCND:USC00415243	LIPAN TX US	283.5	32.51667	-98.05	19990904	9999	9999	0	0	0
GHCND:USC00415243	LIPAN TX US	283.5	32.51667	-98.05	19990905	9999	9999	0	0	0
GHCND:USC00415243	LIPAN TX US	283.5	32.51667	-98.05	19990906	9999	9999	457	0	0
GHCND:USC00415243	LIPAN TX US	283.5	32.51667	-98.05	19990907	9999	9999	0	0	0
GHCND:USC00415243	LIPAN TX US	283.5	32.51667	-98.05	19990908	9999	9999	0	0	0
GHCND:USC00415243	LIPAN TX US	283.5	32.51667	-98.05	19990909	9999	9999	0	0	0
GHCND:USC00415243	LIPAN TX US	283.5	32.51667	-98.05	19990910	9999	9999	0	0	0
GHCND:USC00415243	LIPAN TX US	283.5	32.51667	-98.05	19990911	9999	9999	0	0	0
GHCND:USC00415243	LIPAN TX US	283.5	32.51667	-98.05	19990912	9999	9999	0	0	0
GHCND:USC00415243	LIPAN TX US	283.5	32.51667	-98.05	19990913	9999	9999	0	0	0
GHCND:USC00415243	LIPAN TX US	283.5	32.51667	-98.05	19990914	9999	9999	0	0	0
GHCND:USC00415243	LIPAN TX US	283.5	32.51667	-98.05	19990915	9999	9999	0	0	0
GHCND:USC00415243	LIPAN TX US	283.5	32.51667	-98.05	19990916	9999	9999	0	0	0
GHCND:USC00415243	LIPAN TX US	283.5	32.51667	-98.05	19990917	9999	9999	0	0	0
GHCND:USC00415243	LIPAN TX US	283.5	32.51667	-98.05	19990918	9999	9999	0	0	0
GHCND:USC00415243	LIPAN TX US	283.5	32.51667	-98.05	19990919	9999	9999	0	0	0
GHCND:USC00415243	LIPAN TX US	283.5	32.51667	-98.05	19990920	9999	9999	0	0	0
GHCND:USC00415243	LIPAN TX US	283.5	32.51667	-98.05	19990921	9999	9999	0	0	0
GHCND:USC00415243	LIPAN TX US	283.5	32.51667	-98.05	19990922	9999	9999	0	0	0
GHCND:USC00415243	LIPAN TX US	283.5	32.51667	-98.05	19990923	9999	9999	0	0	0
GHCND:USC00415243	LIPAN TX US	283.5	32.51667	-98.05	19990924	9999	9999	0	0	0
GHCND:USC00415243	LIPAN TX US	283.5	32.51667	-98.05	19990925	9999	9999	0	0	0
GHCND:USC00415243	LIPAN TX US	283.5	32.51667	-98.05	19990926	9999	9999	0	0	0
GHCND:USC00415243	LIPAN TX US	283.5	32.51667	-98.05	19990927	9999	9999	0	0	0
GHCND:USC00415243	LIPAN TX US	283.5	32.51667	-98.05	19990928	9999	9999	0	0	0
GHCND:USC00415243	LIPAN TX US	283.5	32.51667	-98.05	19990929	9999	9999	0	0	0
GHCND:USC00415243	LIPAN TX US	283.5	32.51667	-98.05	19990930	9999	9999	0	0	0
GHCND:USC00415243	LIPAN TX US	283.5	32.51667	-98.05	19991001	9999	9999	0	0	0
GHCND:USC00415243	LIPAN TX US	283.5	32.51667	-98.05	19991002	9999	9999	0	0	0
GHCND:USC00415243	LIPAN TX US	283.5	32.51667	-98.05	19991003	9999	9999	0	0	0
GHCND:USC00415243	LIPAN TX US	283.5	32.51667	-98.05	19991004	9999	9999	0	0	0
GHCND:USC00415243	LIPAN TX US	283.5	32.51667	-98.05	19991005	9999	9999	0	0	0
GHCND:USC00415243	LIPAN TX US	283.5	32.51667	-98.05	19991006	9999	9999	0	0	0
GHCND:USC00415243	LIPAN TX US	283.5	32.51667	-98.05	19991007	9999	9999	0	0	0
GHCND:USC00415243	LIPAN TX US	283.5	32.51667	-98.05	19991008	9999	9999	0	0	0
GHCND:USC00415243	LIPAN TX US	283.5	32.51667	-98.05	19991009	9999	9999	0	0	0







STATION	STATION_NAME	ELEVATION	LATITUDE	LONGITUDE	DATE	DAPR	MDPR	PRCP	SNOW	SNWD
GHCND:USC00415243	LIPAN TX US	283.5	32.51667	-98.05	19991231	9999	9999	0	0	0
GHCND:USC00415243	LIPAN TX US	283.5	32.51667	-98.05	20000101	9999	9999	0	0	0
GHCND:USC00415243	LIPAN TX US	283.5	32.51667	-98.05	20000102	9999	9999	0	0	0
GHCND:USC00415243	LIPAN TX US	283.5	32.51667	-98.05	20000103	9999	9999	0	0	0
GHCND:USC00415243	LIPAN TX US	283.5	32.51667	-98.05	20000104	9999	9999	0	0	0
GHCND:USC00415243	LIPAN TX US	283.5	32.51667	-98.05	20000105	9999	9999	0	0	0
GHCND:USC00415243	LIPAN TX US	283.5	32.51667	-98.05	20000106	9999	9999	0	0	0
GHCND:USC00415243	LIPAN TX US	283.5	32.51667	-98.05	20000107	9999	9999	508	0	0
GHCND:USC00415243	LIPAN TX US	283.5	32.51667	-98.05	20000108	9999	9999	0	0	0
GHCND:USC00415243	LIPAN TX US	283.5	32.51667	-98.05	20000109	9999	9999	0	0	0
GHCND:USC00415243	LIPAN TX US	283.5	32.51667	-98.05	20000110	9999	9999	0	0	0
GHCND:USC00415243	LIPAN TX US	283.5	32.51667	-98.05	20000111	9999	9999	0	0	0
GHCND:USC00415243	LIPAN TX US	283.5	32.51667	-98.05	20000112	9999	9999	0	0	0
GHCND:USC00415243	LIPAN TX US	283.5	32.51667	-98.05	20000113	9999	9999	0	0	0
GHCND:USC00415243	LIPAN TX US	283.5	32.51667	-98.05	20000114	9999	9999	0	0	0
GHCND:USC00415243	LIPAN TX US	283.5	32.51667	-98.05	20000115	9999	9999	0	0	0
GHCND:USC00415243	LIPAN TX US	283.5	32.51667	-98.05	20000116	9999	9999	0	0	0
GHCND:USC00415243	LIPAN TX US	283.5	32.51667	-98.05	20000117	9999	9999	0	0	0
GHCND:USC00415243	LIPAN TX US	283.5	32.51667	-98.05	20000118	9999	9999	0	0	0
GHCND:USC00415243	LIPAN TX US	283.5	32.51667	-98.05	20000119	9999	9999	0	0	0
GHCND:USC00415243	LIPAN TX US	283.5	32.51667	-98.05	20000120	9999	9999	0	0	0
GHCND:USC00415243	LIPAN TX US	283.5	32.51667	-98.05	20000121	9999	9999	0	0	0
GHCND:USC00415243	LIPAN TX US	283.5	32.51667	-98.05	20000122	9999	9999	0	0	0
GHCND:USC00415243	LIPAN TX US	283.5	32.51667	-98.05	20000123	9999	9999	0	0	0
GHCND:USC00415243	LIPAN TX US	283.5	32.51667	-98.05	20000124	9999	9999	0	0	0
GHCND:USC00415243	LIPAN TX US	283.5	32.51667	-98.05	20000125	9999	9999	0	0	0
GHCND:USC00415243	LIPAN TX US	283.5	32.51667	-98.05	20000126	9999	9999	0	0	0
GHCND:USC00415243	LIPAN TX US	283.5	32.51667	-98.05	20000127	9999	9999	9999	5	0
GHCND:USC00415243	LIPAN TX US	283.5	32.51667	-98.05	20000128	9999	9999	0	0	0
GHCND:USC00415243	LIPAN TX US	283.5	32.51667	-98.05	20000129	9999	9999	0	0	0
GHCND:USC00415243	LIPAN TX US	283.5	32.51667	-98.05	20000130	9999	9999	0	0	0
GHCND:USC00415243	LIPAN TX US	283.5	32.51667	-98.05	20000131	9999	9999	0	0	0
GHCND:USC00415243	LIPAN TX US	283.5	32.51667	-98.05	20000201	9999	9999	0	0	0
GHCND:USC00415243	LIPAN TX US	283.5	32.51667	-98.05	20000202	9999	9999	0	0	0
GHCND:USC00415243	LIPAN TX US	283.5	32.51667	-98.05	20000203	9999	9999	0	0	0
GHCND:USC00415243	LIPAN TX US	283.5	32.51667	-98.05	20000204	9999	9999	0	0	0
GHCND:USC00415243	LIPAN TX US	283.5	32.51667	-98.05	20000205	9999	9999	0	0	0
GHCND:USC00415243	LIPAN TX US	283.5	32.51667	-98.05	20000206	9999	9999	0	0	0
GHCND:USC00415243	LIPAN TX US	283.5	32.51667	-98.05	20000207	9999	9999	0	0	0
GHCND:USC00415243	LIPAN TX US	283.5	32.51667	-98.05	20000208	9999	9999	0	0	0
GHCND:USC00415243	LIPAN TX US	283.5	32.51667	-98.05	20000209	9999	9999	0	0	0



STATION	STATION_NAME	ELEVATION	LATITUDE	LONGITUDE	DATE	DAPR	MDPR	PRCP	SNOW	SNWD
GHCND:USC00415243	LIPAN TX US	283.5	32.51667	-98.05	20000322	9999	9999	0	0	0
GHCND:USC00415243	LIPAN TX US	283.5	32.51667	-98.05	20000323	9999	9999	102	0	0
GHCND:USC00415243	LIPAN TX US	283.5	32.51667	-98.05	20000324	9999	9999	0	0	0
GHCND:USC00415243	LIPAN TX US	283.5	32.51667	-98.05	20000325	9999	9999	0	0	0
GHCND:USC00415243	LIPAN TX US	283.5	32.51667	-98.05	20000326	9999	9999	46	0	0
GHCND:USC00415243	LIPAN TX US	283.5	32.51667	-98.05	20000327	9999	9999	0	0	0
GHCND:USC00415243	LIPAN TX US	283.5	32.51667	-98.05	20000328	9999	9999	0	0	0
GHCND:USC00415243	LIPAN TX US	283.5	32.51667	-98.05	20000329	9999	9999	0	0	0
GHCND:USC00415243	LIPAN TX US	283.5	32.51667	-98.05	20000330	9999	9999	0	0	0
GHCND:USC00415243	LIPAN TX US	283.5	32.51667	-98.05	20000331	9999	9999	0	0	0
GHCND:USC00415243	LIPAN TX US	283.5	32.51667	-98.05	20000401	9999	9999	203	0	0
GHCND:USC00415243	LIPAN TX US	283.5	32.51667	-98.05	20000402	9999	9999	0	0	0
GHCND:USC00415243	LIPAN TX US	283.5	32.51667	-98.05	20000403	9999	9999	0	0	0
GHCND:USC00415243	LIPAN TX US	283.5	32.51667	-98.05	20000404	9999	9999	0	0	0
GHCND:USC00415243	LIPAN TX US	283.5	32.51667	-98.05	20000405	9999	9999	0	0	0
GHCND:USC00415243	LIPAN TX US	283.5	32.51667	-98.05	20000406	9999	9999	0	0	0
GHCND:USC00415243	LIPAN TX US	283.5	32.51667	-98.05	20000407	9999	9999	0	0	0
GHCND:USC00415243	LIPAN TX US	283.5	32.51667	-98.05	20000408	9999	9999	0	0	0
GHCND:USC00415243	LIPAN TX US	283.5	32.51667	-98.05	20000409	9999	9999	0	0	0
GHCND:USC00415243	LIPAN TX US	283.5	32.51667	-98.05	20000410	9999	9999	0	0	0
GHCND:USC00415243	LIPAN TX US	283.5	32.51667	-98.05	20000411	9999	9999	0	0	0
GHCND:USC00415243	LIPAN TX US	283.5	32.51667	-98.05	20000412	9999	9999	178	0	0
GHCND:USC00415243	LIPAN TX US	283.5	32.51667	-98.05	20000413	9999	9999	0	0	0
GHCND:USC00415243	LIPAN TX US	283.5	32.51667	-98.05	20000414	9999	9999	0	0	0
GHCND:USC00415243	LIPAN TX US	283.5	32.51667	-98.05	20000415	9999	9999	0	0	0
GHCND:USC00415243	LIPAN TX US	283.5	32.51667	-98.05	20000416	9999	9999	0	0	0
GHCND:USC00415243	LIPAN TX US	283.5	32.51667	-98.05	20000417	9999	9999	0	0	0
GHCND:USC00415243	LIPAN TX US	283.5	32.51667	-98.05	20000418	9999	9999	0	0	0
GHCND:USC00415243	LIPAN TX US	283.5	32.51667	-98.05	20000419	9999	9999	0	0	0
GHCND:USC00415243	LIPAN TX US	283.5	32.51667	-98.05	20000420	9999	9999	0	0	0
GHCND:USC00415243	LIPAN TX US	283.5	32.51667	-98.05	20000421	9999	9999	0	0	0
GHCND:USC00415243	LIPAN TX US	283.5	32.51667	-98.05	20000422	9999	9999	0	0	0
GHCND:USC00415243	LIPAN TX US	283.5	32.51667	-98.05	20000423	9999	9999	0	0	0
GHCND:USC00415243	LIPAN TX US	283.5	32.51667	-98.05	20000424	9999	9999	0	0	0
GHCND:USC00415243	LIPAN TX US	283.5	32.51667	-98.05	20000425	9999	9999	0	0	0
GHCND:USC00415243	LIPAN TX US	283.5	32.51667	-98.05	20000426	9999	9999	0	0	0
GHCND:USC00415243	LIPAN TX US	283.5	32.51667	-98.05	20000427	9999	9999	0	0	0
GHCND:USC00415243	LIPAN TX US	283.5	32.51667	-98.05	20000428	9999	9999	0	0	0
GHCND:USC00415243	LIPAN TX US	283.5	32.51667	-98.05	20000429	9999	9999	0	0	0
GHCND:USC00415243	LIPAN TX US	283.5	32.51667	-98.05	20000430	9999	9999	0	0	0
GHCND:USC00415243	LIPAN TX US	283.5	32.51667	-98.05	20000501	9999	9999	178	0	0

STATION	STATION_NAME	ELEVATION	LATITUDE	LONGITUDE	DATE	DAPR	MDPR	PRCP	SNOW	SNWD
GHCND:USC00415243	LIPAN TX US	283.5	32.51667	-98.05	20000502	9999	9999	0	0	0
GHCND:USC00415243	LIPAN TX US	283.5	32.51667	-98.05	20000503	9999	9999	0	0	0
GHCND:USC00415243	LIPAN TX US	283.5	32.51667	-98.05	20000504	9999	9999	432	0	0
GHCND:USC00415243	LIPAN TX US	283.5	32.51667	-98.05	20000505	9999	9999	0	0	0
GHCND:USC00415243	LIPAN TX US	283.5	32.51667	-98.05	20000506	9999	9999	0	0	0
GHCND:USC00415243	LIPAN TX US	283.5	32.51667	-98.05	20000507	9999	9999	0	0	0
GHCND:USC00415243	LIPAN TX US	283.5	32.51667	-98.05	20000508	9999	9999	0	0	0
GHCND:USC00415243	LIPAN TX US	283.5	32.51667	-98.05	20000509	9999	9999	0	0	0
GHCND:USC00415243	LIPAN TX US	283.5	32.51667	-98.05	20000510	9999	9999	0	0	0
GHCND:USC00415243	LIPAN TX US	283.5	32.51667	-98.05	20000511	9999	9999	0	0	0
GHCND:USC00415243	LIPAN TX US	283.5	32.51667	-98.05	20000512	9999	9999	0	0	0
GHCND:USC00415243	LIPAN TX US	283.5	32.51667	-98.05	20000513	9999	9999	0	0	0
GHCND:USC00415243	LIPAN TX US	283.5	32.51667	-98.05	20000514	9999	9999	0	0	0
GHCND:USC00415243	LIPAN TX US	283.5	32.51667	-98.05	20000515	9999	9999	0	0	0
GHCND:USC00415243	LIPAN TX US	283.5	32.51667	-98.05	20000516	9999	9999	0	0	0
GHCND:USC00415243	LIPAN TX US	283.5	32.51667	-98.05	20000517	9999	9999	0	0	0
GHCND:USC00415243	LIPAN TX US	283.5	32.51667	-98.05	20000518	9999	9999	0	0	0
GHCND:USC00415243	LIPAN TX US	283.5	32.51667	-98.05	20000519	9999	9999	508	0	0
GHCND:USC00415243	LIPAN TX US	283.5	32.51667	-98.05	20000520	9999	9999	0	0	0
GHCND:USC00415243	LIPAN TX US	283.5	32.51667	-98.05	20000521	9999	9999	0	0	0
GHCND:USC00415243	LIPAN TX US	283.5	32.51667	-98.05	20000522	9999	9999	0	0	0
GHCND:USC00415243	LIPAN TX US	283.5	32.51667	-98.05	20000523	9999	9999	0	0	0
GHCND:USC00415243	LIPAN TX US	283.5	32.51667	-98.05	20000524	9999	9999	0	0	0
GHCND:USC00415243	LIPAN TX US	283.5	32.51667	-98.05	20000525	9999	9999	0	0	0
GHCND:USC00415243	LIPAN TX US	283.5	32.51667	-98.05	20000526	9999	9999	0	0	0
GHCND:USC00415243	LIPAN TX US	283.5	32.51667	-98.05	20000527	9999	9999	0	0	0
GHCND:USC00415243	LIPAN TX US	283.5	32.51667	-98.05	20000528	9999	9999	0	0	0
GHCND:USC00415243	LIPAN TX US	283.5	32.51667	-98.05	20000529	9999	9999	0	0	0
GHCND:USC00415243	LIPAN TX US	283.5	32.51667	-98.05	20000530	9999	9999	0	0	0
GHCND:USC00415243	LIPAN TX US	283.5	32.51667	-98.05	20000531	9999	9999	0	0	0
GHCND:USC00415243	LIPAN TX US	283.5	32.51667	-98.05	20000601	9999	9999	762	0	0
GHCND:USC00415243	LIPAN TX US	283.5	32.51667	-98.05	20000602	9999	9999	1016	0	0
GHCND:USC00415243	LIPAN TX US	283.5	32.51667	-98.05	20000603	9999	9999	0	0	0
GHCND:USC00415243	LIPAN TX US	283.5	32.51667	-98.05	20000604	9999	9999	0	0	0
GHCND:USC00415243	LIPAN TX US	283.5	32.51667	-98.05	20000605	9999	9999	0	0	0
GHCND:USC00415243	LIPAN TX US	283.5	32.51667	-98.05	20000606	9999	9999	0	0	0
GHCND:USC00415243	LIPAN TX US	283.5	32.51667	-98.05	20000607	9999	9999	0	0	0
GHCND:USC00415243	LIPAN TX US	283.5	32.51667	-98.05	20000608	9999	9999	0	0	0
GHCND:USC00415243	LIPAN TX US	283.5	32.51667	-98.05	20000609	9999	9999	508	0	0
GHCND:USC00415243	LIPAN TX US	283.5	32.51667	-98.05	20000610	9999	9999	0	0	0
GHCND:USC00415243	LIPAN TX US	283.5	32.51667	-98.05	20000611	9999	9999	76	0	0









STATION	STATION_NAME	ELEVATION	LATITUDE	LONGITUDE	DATE	DAPR	MDPR	PRCP	SNOW	SNWD
GHCND:USC00415243	LIPAN TX US	283.5	32.51667	-98.05	20001013	9999	9999	0	0	0
GHCND:USC00415243	LIPAN TX US	283.5	32.51667	-98.05	20001014	9999	9999	0	0	0
GHCND:USC00415243	LIPAN TX US	283.5	32.51667	-98.05	20001015	9999	9999	46	0	0
GHCND:USC00415243	LIPAN TX US	283.5	32.51667	-98.05	20001016	9999	9999	5	0	0
GHCND:USC00415243	LIPAN TX US	283.5	32.51667	-98.05	20001017	9999	9999	0	0	0
GHCND:USC00415243	LIPAN TX US	283.5	32.51667	-98.05	20001018	9999	9999	0	0	0
GHCND:USC00415243	LIPAN TX US	283.5	32.51667	-98.05	20001019	9999	9999	0	0	0
GHCND:USC00415243	LIPAN TX US	283.5	32.51667	-98.05	20001020	9999	9999	0	0	0
GHCND:USC00415243	LIPAN TX US	283.5	32.51667	-98.05	20001021	9999	9999	0	0	0
GHCND:USC00415243	LIPAN TX US	283.5	32.51667	-98.05	20001022	9999	9999	0	0	0
GHCND:USC00415243	LIPAN TX US	283.5	32.51667	-98.05	20001023	9999	9999	0	0	0
GHCND:USC00415243	LIPAN TX US	283.5	32.51667	-98.05	20001024	9999	9999	0	0	0
GHCND:USC00415243	LIPAN TX US	283.5	32.51667	-98.05	20001025	9999	9999	0	0	0
GHCND:USC00415243	LIPAN TX US	283.5	32.51667	-98.05	20001026	9999	9999	0	0	0
GHCND:USC00415243	LIPAN TX US	283.5	32.51667	-98.05	20001027	9999	9999	0	0	0
GHCND:USC00415243	LIPAN TX US	283.5	32.51667	-98.05	20001028	9999	9999	0	0	0
GHCND:USC00415243	LIPAN TX US	283.5	32.51667	-98.05	20001029	9999	9999	0	0	0
GHCND:USC00415243	LIPAN TX US	283.5	32.51667	-98.05	20001030	9999	9999	0	0	0
GHCND:USC00415243	LIPAN TX US	283.5	32.51667	-98.05	20001031	9999	9999	0	0	0
GHCND:USC00415243	LIPAN TX US	283.5	32.51667	-98.05	20001101	9999	9999	356	0	0
GHCND:USC00415243	LIPAN TX US	283.5	32.51667	-98.05	20001102	9999	9999	9999	0	0
GHCND:USC00415243	LIPAN TX US	283.5	32.51667	-98.05	20001103	9999	9999	9999	0	0
GHCND:USC00415243	LIPAN TX US	283.5	32.51667	-98.05	20001104	9999	9999	9999	0	0
GHCND:USC00415243	LIPAN TX US	283.5	32.51667	-98.05	20001105	9999	9999	9999	0	0
GHCND:USC00415243	LIPAN TX US	283.5	32.51667	-98.05	20001106	9999	9999	9999	0	0
GHCND:USC00415243	LIPAN TX US	283.5	32.51667	-98.05	20001107	9999	9999	9999	0	0
GHCND:USC00415243	LIPAN TX US	283.5	32.51667	-98.05	20001108	7	178	9999	0	0
GHCND:USC00415243	LIPAN TX US	283.5	32.51667	-98.05	20001109	9999	9999	9999	0	0
GHCND:USC00415243	LIPAN TX US	283.5	32.51667	-98.05	20001110	9999	9999	9999	0	0
GHCND:USC00415243	LIPAN TX US	283.5	32.51667	-98.05	20001111	9999	9999	9999	0	0
GHCND:USC00415243	LIPAN TX US	283.5	32.51667	-98.05	20001112	9999	9999	9999	0	0
GHCND:USC00415243	LIPAN TX US	283.5	32.51667	-98.05	20001113	5	178	9999	0	0
GHCND:USC00415243	LIPAN TX US	283.5	32.51667	-98.05	20001114	9999	9999	0	0	0
GHCND:USC00415243	LIPAN TX US	283.5	32.51667	-98.05	20001115	9999	9999	0	0	0
GHCND:USC00415243	LIPAN TX US	283.5	32.51667	-98.05	20001116	9999	9999	0	0	0
GHCND:USC00415243	LIPAN TX US	283.5	32.51667	-98.05	20001117	9999	9999	0	0	0
GHCND:USC00415243	LIPAN TX US	283.5	32.51667	-98.05	20001118	9999	9999	0	0	0
GHCND:USC00415243	LIPAN TX US	283.5	32.51667	-98.05	20001119	9999	9999	0	0	0
GHCND:USC00415243	LIPAN TX US	283.5	32.51667	-98.05	20001120	9999	9999	0	0	0
GHCND:USC00415243	LIPAN TX US	283.5	32.51667	-98.05	20001121	9999	9999	0	0	0
GHCND:USC00415243	LIPAN TX US	283.5	32.51667	-98.05	20001122	9999	9999	0	0	0

STATION	STATION_NAME	ELEVATION	LATITUDE	LONGITUDE	DATE	DAPR	MDPR	PRCP	SNOW	SNWD
GHCND:USC00415243	LIPAN TX US	283.5	32.51667	-98.05	20001123	9999	9999	0	0	0
GHCND:USC00415243	LIPAN TX US	283.5	32.51667	-98.05	20001124	9999	9999	0	0	0
GHCND:USC00415243	LIPAN TX US	283.5	32.51667	-98.05	20001125	9999	9999	0	0	0
GHCND:USC00415243	LIPAN TX US	283.5	32.51667	-98.05	20001126	9999	9999	0	0	0
GHCND:USC00415243	LIPAN TX US	283.5	32.51667	-98.05	20001127	9999	9999	0	0	0
GHCND:USC00415243	LIPAN TX US	283.5	32.51667	-98.05	20001128	9999	9999	0	0	0
GHCND:USC00415243	LIPAN TX US	283.5	32.51667	-98.05	20001129	9999	9999	0	0	0
GHCND:USC00415243	LIPAN TX US	283.5	32.51667	-98.05	20001130	9999	9999	0	0	0
GHCND:USC00415243	LIPAN TX US	283.5	32.51667	-98.05	20001201	9999	9999	0	0	0
GHCND:USC00415243	LIPAN TX US	283.5	32.51667	-98.05	20001202	9999	9999	0	0	0
GHCND:USC00415243	LIPAN TX US	283.5	32.51667	-98.05	20001203	9999	9999	0	0	0
GHCND:USC00415243	LIPAN TX US	283.5	32.51667	-98.05	20001204	9999	9999	0	0	0
GHCND:USC00415243	LIPAN TX US	283.5	32.51667	-98.05	20001205	9999	9999	0	0	0
GHCND:USC00415243	LIPAN TX US	283.5	32.51667	-98.05	20001206	9999	9999	0	0	0
GHCND:USC00415243	LIPAN TX US	283.5	32.51667	-98.05	20001207	9999	9999	0	0	0
GHCND:USC00415243	LIPAN TX US	283.5	32.51667	-98.05	20001208	9999	9999	0	0	0
GHCND:USC00415243	LIPAN TX US	283.5	32.51667	-98.05	20001209	9999	9999	0	0	0
GHCND:USC00415243	LIPAN TX US	283.5	32.51667	-98.05	20001210	9999	9999	0	0	0
GHCND:USC00415243	LIPAN TX US	283.5	32.51667	-98.05	20001211	9999	9999	0	0	0
GHCND:USC00415243	LIPAN TX US	283.5	32.51667	-98.05	20001212	9999	9999	0	0	0
GHCND:USC00415243	LIPAN TX US	283.5	32.51667	-98.05	20001213	9999	9999	0	0	0
GHCND:USC00415243	LIPAN TX US	283.5	32.51667	-98.05	20001214	9999	9999	0	0	0
GHCND:USC00415243	LIPAN TX US	283.5	32.51667	-98.05	20001215	9999	9999	0	0	0
GHCND:USC00415243	LIPAN TX US	283.5	32.51667	-98.05	20001216	9999	9999	0	0	0
GHCND:USC00415243	LIPAN TX US	283.5	32.51667	-98.05	20001217	9999	9999	0	0	0
GHCND:USC00415243	LIPAN TX US	283.5	32.51667	-98.05	20001218	9999	9999	0	0	0
GHCND:USC00415243	LIPAN TX US	283.5	32.51667	-98.05	20001219	9999	9999	0	0	0
GHCND:USC00415243	LIPAN TX US	283.5	32.51667	-98.05	20001220	9999	9999	0	0	0
GHCND:USC00415243	LIPAN TX US	283.5	32.51667	-98.05	20001221	9999	9999	0	0	0
GHCND:USC00415243	LIPAN TX US	283.5	32.51667	-98.05	20001222	9999	9999	0	0	0
GHCND:USC00415243	LIPAN TX US	283.5	32.51667	-98.05	20001223	9999	9999	0	0	0
GHCND:USC00415243	LIPAN TX US	283.5	32.51667	-98.05	20001224	9999	9999	0	0	0
GHCND:USC00415243	LIPAN TX US	283.5	32.51667	-98.05	20001225	9999	9999	0	0	0
GHCND:USC00415243	LIPAN TX US	283.5	32.51667	-98.05	20001226	9999	9999	508	9999	9999
GHCND:USC00415243	LIPAN TX US	283.5	32.51667	-98.05	20001227	9999	9999	0	0	51
GHCND:USC00415243	LIPAN TX US	283.5	32.51667	-98.05	20001228	9999	9999	0	0	9999
GHCND:USC00415243	LIPAN TX US	283.5	32.51667	-98.05	20001229	9999	9999	0	0	9999
GHCND:USC00415243	LIPAN TX US	283.5	32.51667	-98.05	20001230	9999	9999	0	0	0
GHCND:USC00415243	LIPAN TX US	283.5	32.51667	-98.05	20001231	9999	9999	0	0	0
GHCND:USC00415243	LIPAN TX US	283.5	32.51667	-98.05	20010101	9999	9999	0	0	0
GHCND:USC00415243	LIPAN TX US	283.5	32.51667	-98.05	20010102	9999	9999	0	0	0



STATION	STATION_NAME	ELEVATION	LATITUDE	LONGITUDE	DATE	DAPR	MDPR	PRCP	SNOW	SNWD
GHCND:USC00415243	LIPAN TX US	283.5	32.51667	-98.05	20010213	9999	9999	0	0	0
GHCND:USC00415243	LIPAN TX US	283.5	32.51667	-98.05	20010214	9999	9999	0	0	0
GHCND:USC00415243	LIPAN TX US	283.5	32.51667	-98.05	20010215	9999	9999	0	0	0
GHCND:USC00415243	LIPAN TX US	283.5	32.51667	-98.05	20010216	9999	9999	0	0	0
GHCND:USC00415243	LIPAN TX US	283.5	32.51667	-98.05	20010217	9999	9999	0	0	0
GHCND:USC00415243	LIPAN TX US	283.5	32.51667	-98.05	20010218	9999	9999	0	0	0
GHCND:USC00415243	LIPAN TX US	283.5	32.51667	-98.05	20010219	9999	9999	0	0	0
GHCND:USC00415243	LIPAN TX US	283.5	32.51667	-98.05	20010220	9999	9999	0	0	0
GHCND:USC00415243	LIPAN TX US	283.5	32.51667	-98.05	20010221	9999	9999	0	0	0
GHCND:USC00415243	LIPAN TX US	283.5	32.51667	-98.05	20010222	9999	9999	0	0	0
GHCND:USC00415243	LIPAN TX US	283.5	32.51667	-98.05	20010223	9999	9999	0	0	0
GHCND:USC00415243	LIPAN TX US	283.5	32.51667	-98.05	20010224	9999	9999	610	0	0
GHCND:USC00415243	LIPAN TX US	283.5	32.51667	-98.05	20010225	9999	9999	0	0	0
GHCND:USC00415243	LIPAN TX US	283.5	32.51667	-98.05	20010226	9999	9999	0	0	0
GHCND:USC00415243	LIPAN TX US	283.5	32.51667	-98.05	20010227	9999	9999	432	0	0
GHCND:USC00415243	LIPAN TX US	283.5	32.51667	-98.05	20010228	9999	9999	0	0	0
GHCND:USC00415243	LIPAN TX US	283.5	32.51667	-98.05	20010301	9999	9999	0	0	0
GHCND:USC00415243	LIPAN TX US	283.5	32.51667	-98.05	20010302	9999	9999	0	0	0
GHCND:USC00415243	LIPAN TX US	283.5	32.51667	-98.05	20010303	9999	9999	0	0	0
GHCND:USC00415243	LIPAN TX US	283.5	32.51667	-98.05	20010304	9999	9999	0	0	0
GHCND:USC00415243	LIPAN TX US	283.5	32.51667	-98.05	20010305	9999	9999	0	0	0
GHCND:USC00415243	LIPAN TX US	283.5	32.51667	-98.05	20010306	9999	9999	0	0	0
GHCND:USC00415243	LIPAN TX US	283.5	32.51667	-98.05	20010307	9999	9999	0	0	0
GHCND:USC00415243	LIPAN TX US	283.5	32.51667	-98.05	20010308	9999	9999	406	0	0
GHCND:USC00415243	LIPAN TX US	283.5	32.51667	-98.05	20010309	9999	9999	0	0	0
GHCND:USC00415243	LIPAN TX US	283.5	32.51667	-98.05	20010310	9999	9999	0	0	0
GHCND:USC00415243	LIPAN TX US	283.5	32.51667	-98.05	20010311	9999	9999	0	0	0
GHCND:USC00415243	LIPAN TX US	283.5	32.51667	-98.05	20010312	9999	9999	0	0	0
GHCND:USC00415243	LIPAN TX US	283.5	32.51667	-98.05	20010313	9999	9999	0	0	0
GHCND:USC00415243	LIPAN TX US	283.5	32.51667	-98.05	20010314	9999	9999	0	0	0
GHCND:USC00415243	LIPAN TX US	283.5	32.51667	-98.05	20010315	9999	9999	0	0	0
GHCND:USC00415243	LIPAN TX US	283.5	32.51667	-98.05	20010316	9999	9999	0	0	0
GHCND:USC00415243	LIPAN TX US	283.5	32.51667	-98.05	20010317	9999	9999	0	0	0
GHCND:USC00415243	LIPAN TX US	283.5	32.51667	-98.05	20010318	9999	9999	0	0	0
GHCND:USC00415243	LIPAN TX US	283.5	32.51667	-98.05	20010319	9999	9999	0	0	0
GHCND:USC00415243	LIPAN TX US	283.5	32.51667	-98.05	20010320	9999	9999	0	0	0
GHCND:USC00415243	LIPAN TX US	283.5	32.51667	-98.05	20010321	9999	9999	0	0	0
GHCND:USC00415243	LIPAN TX US	283.5	32.51667	-98.05	20010322	9999	9999	0	0	0
GHCND:USC00415243	LIPAN TX US	283.5	32.51667	-98.05	20010323	9999	9999	0	0	0
GHCND:USC00415243	LIPAN TX US	283.5	32.51667	-98.05	20010324	9999	9999	0	0	0
GHCND:USC00415243	LIPAN TX US	283.5	32.51667	-98.05	20010325	9999	9999	0	0	0



STATION	STATION_NAME	ELEVATION	LATITUDE	LONGITUDE	DATE	DAPR	MDPR	PRCP	SNOW	SNWD
GHCND:USC00415243	LIPAN TX US	283.5	32.51667	-98.05	20010506	9999	9999	432	0	0
GHCND:USC00415243	LIPAN TX US	283.5	32.51667	-98.05	20010507	9999	9999	432	0	0
GHCND:USC00415243	LIPAN TX US	283.5	32.51667	-98.05	20010508	9999	9999	0	0	0
GHCND:USC00415243	LIPAN TX US	283.5	32.51667	-98.05	20010509	9999	9999	0	0	0
GHCND:USC00415243	LIPAN TX US	283.5	32.51667	-98.05	20010510	9999	9999	0	0	0
GHCND:USC00415243	LIPAN TX US	283.5	32.51667	-98.05	20010511	9999	9999	0	0	0
GHCND:USC00415243	LIPAN TX US	283.5	32.51667	-98.05	20010512	9999	9999	0	0	0
GHCND:USC00415243	LIPAN TX US	283.5	32.51667	-98.05	20010513	9999	9999	0	0	0
GHCND:USC00415243	LIPAN TX US	283.5	32.51667	-98.05	20010514	9999	9999	0	0	0
GHCND:USC00415243	LIPAN TX US	283.5	32.51667	-98.05	20010515	9999	9999	0	0	0
GHCND:USC00415243	LIPAN TX US	283.5	32.51667	-98.05	20010516	9999	9999	0	0	0
GHCND:USC00415243	LIPAN TX US	283.5	32.51667	-98.05	20010517	9999	9999	0	0	0
GHCND:USC00415243	LIPAN TX US	283.5	32.51667	-98.05	20010518	9999	9999	0	0	0
GHCND:USC00415243	LIPAN TX US	283.5	32.51667	-98.05	20010519	9999	9999	0	0	0
GHCND:USC00415243	LIPAN TX US	283.5	32.51667	-98.05	20010520	9999	9999	0	0	0
GHCND:USC00415243	LIPAN TX US	283.5	32.51667	-98.05	20010521	9999	9999	0	0	0
GHCND:USC00415243	LIPAN TX US	283.5	32.51667	-98.05	20010522	9999	9999	0	0	0
GHCND:USC00415243	LIPAN TX US	283.5	32.51667	-98.05	20010523	9999	9999	0	0	0
GHCND:USC00415243	LIPAN TX US	283.5	32.51667	-98.05	20010524	9999	9999	0	0	0
GHCND:USC00415243	LIPAN TX US	283.5	32.51667	-98.05	20010525	9999	9999	178	0	0
GHCND:USC00415243	LIPAN TX US	283.5	32.51667	-98.05	20010526	9999	9999	0	0	0
GHCND:USC00415243	LIPAN TX US	283.5	32.51667	-98.05	20010527	9999	9999	0	0	0
GHCND:USC00415243	LIPAN TX US	283.5	32.51667	-98.05	20010528	9999	9999	0	0	0
GHCND:USC00415243	LIPAN TX US	283.5	32.51667	-98.05	20010529	9999	9999	0	0	0
GHCND:USC00415243	LIPAN TX US	283.5	32.51667	-98.05	20010530	9999	9999	0	0	0
GHCND:USC00415243	LIPAN TX US	283.5	32.51667	-98.05	20010531	9999	9999	0	0	0
GHCND:USC00415243	LIPAN TX US	283.5	32.51667	-98.05	20010601	9999	9999	0	0	0
GHCND:USC00415243	LIPAN TX US	283.5	32.51667	-98.05	20010602	9999	9999	0	0	0
GHCND:USC00415243	LIPAN TX US	283.5	32.51667	-98.05	20010603	9999	9999	0	0	0
GHCND:USC00415243	LIPAN TX US	283.5	32.51667	-98.05	20010604	9999	9999	0	0	0
GHCND:USC00415243	LIPAN TX US	283.5	32.51667	-98.05	20010605	9999	9999	0	0	0
GHCND:USC00415243	LIPAN TX US	283.5	32.51667	-98.05	20010606	9999	9999	0	0	0
GHCND:USC00415243	LIPAN TX US	283.5	32.51667	-98.05	20010607	9999	9999	0	0	0
GHCND:USC00415243	LIPAN TX US	283.5	32.51667	-98.05	20010608	9999	9999	0	0	0
GHCND:USC00415243	LIPAN TX US	283.5	32.51667	-98.05	20010609	9999	9999	0	0	0
GHCND:USC00415243	LIPAN TX US	283.5	32.51667	-98.05	20010610	9999	9999	0	0	0
GHCND:USC00415243	LIPAN TX US	283.5	32.51667	-98.05	20010611	9999	9999	0	0	0
GHCND:USC00415243	LIPAN TX US	283.5	32.51667	-98.05	20010612	9999	9999	0	0	0
GHCND:USC00415243	LIPAN TX US	283.5	32.51667	-98.05	20010613	9999	9999	0	0	0
GHCND:USC00415243	LIPAN TX US	283.5	32.51667	-98.05	20010614	9999	9999	0	0	0
GHCND:USC00415243	LIPAN TX US	283.5	32.51667	-98.05	20010615	9999	9999	0	0	0



STATION	STATION_NAME	ELEVATION	LATITUDE	LONGITUDE	DATE	DAPR	MDPR	PRCP	SNOW	SNWD
GHCND:USC00415243	LIPAN TX US	283.5	32.51667	-98.05	20010727	9999	9999	0	0	0
GHCND:USC00415243	LIPAN TX US	283.5	32.51667	-98.05	20010728	9999	9999	0	0	0
GHCND:USC00415243	LIPAN TX US	283.5	32.51667	-98.05	20010729	9999	9999	0	0	0
GHCND:USC00415243	LIPAN TX US	283.5	32.51667	-98.05	20010730	9999	9999	0	0	0
GHCND:USC00415243	LIPAN TX US	283.5	32.51667	-98.05	20010731	9999	9999	0	0	0
GHCND:USC00415243	LIPAN TX US	283.5	32.51667	-98.05	20010801	9999	9999	0	0	0
GHCND:USC00415243	LIPAN TX US	283.5	32.51667	-98.05	20010802	9999	9999	0	0	0
GHCND:USC00415243	LIPAN TX US	283.5	32.51667	-98.05	20010803	9999	9999	0	0	0
GHCND:USC00415243	LIPAN TX US	283.5	32.51667	-98.05	20010804	9999	9999	0	0	0
GHCND:USC00415243	LIPAN TX US	283.5	32.51667	-98.05	20010805	9999	9999	0	0	0
GHCND:USC00415243	LIPAN TX US	283.5	32.51667	-98.05	20010806	9999	9999	0	0	0
GHCND:USC00415243	LIPAN TX US	283.5	32.51667	-98.05	20010807	9999	9999	0	0	0
GHCND:USC00415243	LIPAN TX US	283.5	32.51667	-98.05	20010808	9999	9999	0	0	0
GHCND:USC00415243	LIPAN TX US	283.5	32.51667	-98.05	20010809	9999	9999	0	0	0
GHCND:USC00415243	LIPAN TX US	283.5	32.51667	-98.05	20010810	9999	9999	432	0	0
GHCND:USC00415243	LIPAN TX US	283.5	32.51667	-98.05	20010811	9999	9999	0	0	0
GHCND:USC00415243	LIPAN TX US	283.5	32.51667	-98.05	20010812	9999	9999	0	0	0
GHCND:USC00415243	LIPAN TX US	283.5	32.51667	-98.05	20010813	9999	9999	152	0	0
GHCND:USC00415243	LIPAN TX US	283.5	32.51667	-98.05	20010814	9999	9999	0	0	0
GHCND:USC00415243	LIPAN TX US	283.5	32.51667	-98.05	20010815	9999	9999	0	0	0
GHCND:USC00415243	LIPAN TX US	283.5	32.51667	-98.05	20010816	9999	9999	102	0	0
GHCND:USC00415243	LIPAN TX US	283.5	32.51667	-98.05	20010817	9999	9999	0	0	0
GHCND:USC00415243	LIPAN TX US	283.5	32.51667	-98.05	20010818	9999	9999	0	0	0
GHCND:USC00415243	LIPAN TX US	283.5	32.51667	-98.05	20010819	9999	9999	0	0	0
GHCND:USC00415243	LIPAN TX US	283.5	32.51667	-98.05	20010820	9999	9999	0	0	0
GHCND:USC00415243	LIPAN TX US	283.5	32.51667	-98.05	20010821	9999	9999	0	0	0
GHCND:USC00415243	LIPAN TX US	283.5	32.51667	-98.05	20010822	9999	9999	0	0	0
GHCND:USC00415243	LIPAN TX US	283.5	32.51667	-98.05	20010823	9999	9999	0	0	0
GHCND:USC00415243	LIPAN TX US	283.5	32.51667	-98.05	20010824	9999	9999	0	0	0
GHCND:USC00415243	LIPAN TX US	283.5	32.51667	-98.05	20010825	9999	9999	0	0	0
GHCND:USC00415243	LIPAN TX US	283.5	32.51667	-98.05	20010826	9999	9999	0	0	0
GHCND:USC00415243	LIPAN TX US	283.5	32.51667	-98.05	20010827	9999	9999	0	0	0
GHCND:USC00415243	LIPAN TX US	283.5	32.51667	-98.05	20010828	9999	9999	0	0	0
GHCND:USC00415243	LIPAN TX US	283.5	32.51667	-98.05	20010829	9999	9999	0	0	0
GHCND:USC00415243	LIPAN TX US	283.5	32.51667	-98.05	20010830	9999	9999	0	0	0
GHCND:USC00415243	LIPAN TX US	283.5	32.51667	-98.05	20010831	9999	9999	0	0	0
GHCND:USC00415243	LIPAN TX US	283.5	32.51667	-98.05	20010901	9999	9999	0	0	0
GHCND:USC00415243	LIPAN TX US	283.5	32.51667	-98.05	20010902	9999	9999	0	0	0
GHCND:USC00415243	LIPAN TX US	283.5	32.51667	-98.05	20010903	9999	9999	0	0	0
GHCND:USC00415243	LIPAN TX US	283.5	32.51667	-98.05	20010904	9999	9999	432	0	0
GHCND:USC00415243	LIPAN TX US	283.5	32.51667	-98.05	20010905	9999	9999	178	0	0





STATION	STATION_NAME	ELEVATION	LATITUDE	LONGITUDE	DATE	DAPR	MDPR	PRCP	SNOW	SNWD
GHCND:USC00415243	LIPAN TX US	283.5	32.51667	-98.05	20011017	9999	9999	0	0	0
GHCND:USC00415243	LIPAN TX US	283.5	32.51667	-98.05	20011018	9999	9999	0	0	0
GHCND:USC00415243	LIPAN TX US	283.5	32.51667	-98.05	20011019	9999	9999	0	0	0
GHCND:USC00415243	LIPAN TX US	283.5	32.51667	-98.05	20011020	9999	9999	0	0	0
GHCND:USC00415243	LIPAN TX US	283.5	32.51667	-98.05	20011021	9999	9999	0	0	0
GHCND:USC00415243	LIPAN TX US	283.5	32.51667	-98.05	20011022	9999	9999	0	0	0
GHCND:USC00415243	LIPAN TX US	283.5	32.51667	-98.05	20011023	9999	9999	0	0	0
GHCND:USC00415243	LIPAN TX US	283.5	32.51667	-98.05	20011024	9999	9999	0	0	0
GHCND:USC00415243	LIPAN TX US	283.5	32.51667	-98.05	20011025	9999	9999	0	0	0
GHCND:USC00415243	LIPAN TX US	283.5	32.51667	-98.05	20011026	9999	9999	0	0	0
GHCND:USC00415243	LIPAN TX US	283.5	32.51667	-98.05	20011027	9999	9999	0	0	0
GHCND:USC00415243	LIPAN TX US	283.5	32.51667	-98.05	20011028	9999	9999	0	0	0
GHCND:USC00415243	LIPAN TX US	283.5	32.51667	-98.05	20011029	9999	9999	0	0	0
GHCND:USC00415243	LIPAN TX US	283.5	32.51667	-98.05	20011030	9999	9999	0	0	0
GHCND:USC00415243	LIPAN TX US	283.5	32.51667	-98.05	20011031	9999	9999	0	0	0
GHCND:USC00415243	LIPAN TX US	283.5	32.51667	-98.05	20011101	9999	9999	0	0	0
GHCND:USC00415243	LIPAN TX US	283.5	32.51667	-98.05	20011102	9999	9999	0	0	0
GHCND:USC00415243	LIPAN TX US	283.5	32.51667	-98.05	20011103	9999	9999	0	0	0
GHCND:USC00415243	LIPAN TX US	283.5	32.51667	-98.05	20011104	9999	9999	0	0	0
GHCND:USC00415243	LIPAN TX US	283.5	32.51667	-98.05	20011105	9999	9999	0	0	0
GHCND:USC00415243	LIPAN TX US	283.5	32.51667	-98.05	20011106	9999	9999	0	0	0
GHCND:USC00415243	LIPAN TX US	283.5	32.51667	-98.05	20011107	9999	9999	0	0	0
GHCND:USC00415243	LIPAN TX US	283.5	32.51667	-98.05	20011108	9999	9999	0	0	0
GHCND:USC00415243	LIPAN TX US	283.5	32.51667	-98.05	20011109	9999	9999	0	0	0
GHCND:USC00415243	LIPAN TX US	283.5	32.51667	-98.05	20011110	9999	9999	0	0	0
GHCND:USC00415243	LIPAN TX US	283.5	32.51667	-98.05	20011111	9999	9999	635	0	0
GHCND:USC00415243	LIPAN TX US	283.5	32.51667	-98.05	20011112	9999	9999	0	0	0
GHCND:USC00415243	LIPAN TX US	283.5	32.51667	-98.05	20011113	9999	9999	508	0	0
GHCND:USC00415243	LIPAN TX US	283.5	32.51667	-98.05	20011114	9999	9999	0	0	0
GHCND:USC00415243	LIPAN TX US	283.5	32.51667	-98.05	20011115	9999	9999	0	0	0
GHCND:USC00415243	LIPAN TX US	283.5	32.51667	-98.05	20011116	9999	9999	0	0	0
GHCND:USC00415243	LIPAN TX US	283.5	32.51667	-98.05	20011117	9999	9999	0	0	0
GHCND:USC00415243	LIPAN TX US	283.5	32.51667	-98.05	20011118	9999	9999	0	0	0
GHCND:USC00415243	LIPAN TX US	283.5	32.51667	-98.05	20011119	9999	9999	0	0	0
GHCND:USC00415243	LIPAN TX US	283.5	32.51667	-98.05	20011120	9999	9999	0	0	0
GHCND:USC00415243	LIPAN TX US	283.5	32.51667	-98.05	20011121	9999	9999	0	0	0
GHCND:USC00415243	LIPAN TX US	283.5	32.51667	-98.05	20011122	9999	9999	0	0	0
GHCND:USC00415243	LIPAN TX US	283.5	32.51667	-98.05	20011123	9999	9999	0	0	0
GHCND:USC00415243	LIPAN TX US	283.5	32.51667	-98.05	20011124	9999	9999	0	0	0
GHCND:USC00415243	LIPAN TX US	283.5	32.51667	-98.05	20011125	9999	9999	0	0	0
GHCND:USC00415243	LIPAN TX US	283.5	32.51667	-98.05	20011126	9999	9999	0	0	0

STATION	STATION_NAME	ELEVATION	LATITUDE	LONGITUDE	DATE	DAPR	MDPR	PRCP	SNOW	SNWD
GHCND:USC00415243	LIPAN TX US	283.5	32.51667	-98.05	20011127	9999	9999	0	0	0
GHCND:USC00415243	LIPAN TX US	283.5	32.51667	-98.05	20011128	9999	9999	0	0	0
GHCND:USC00415243	LIPAN TX US	283.5	32.51667	-98.05	20011129	9999	9999	0	0	0
GHCND:USC00415243	LIPAN TX US	283.5	32.51667	-98.05	20011130	9999	9999	0	0	0
GHCND:USC00415243	LIPAN TX US	283.5	32.51667	-98.05	20011201	9999	9999	0	0	9999
GHCND:USC00415243	LIPAN TX US	283.5	32.51667	-98.05	20011202	9999	9999	0	0	0
GHCND:USC00415243	LIPAN TX US	283.5	32.51667	-98.05	20011203	9999	9999	0	0	0
GHCND:USC00415243	LIPAN TX US	283.5	32.51667	-98.05	20011204	9999	9999	0	0	0
GHCND:USC00415243	LIPAN TX US	283.5	32.51667	-98.05	20011205	9999	9999	0	0	0
GHCND:USC00415243	LIPAN TX US	283.5	32.51667	-98.05	20011206	9999	9999	0	0	0
GHCND:USC00415243	LIPAN TX US	283.5	32.51667	-98.05	20011207	9999	9999	0	0	0
GHCND:USC00415243	LIPAN TX US	283.5	32.51667	-98.05	20011208	9999	9999	0	0	0
GHCND:USC00415243	LIPAN TX US	283.5	32.51667	-98.05	20011209	9999	9999	0	0	0
GHCND:USC00415243	LIPAN TX US	283.5	32.51667	-98.05	20011210	9999	9999	0	0	0
GHCND:USC00415243	LIPAN TX US	283.5	32.51667	-98.05	20011211	9999	9999	0	0	0
GHCND:USC00415243	LIPAN TX US	283.5	32.51667	-98.05	20011212	9999	9999	0	0	0
GHCND:USC00415243	LIPAN TX US	283.5	32.51667	-98.05	20011213	9999	9999	0	0	0
GHCND:USC00415243	LIPAN TX US	283.5	32.51667	-98.05	20011214	9999	9999	0	0	0
GHCND:USC00415243	LIPAN TX US	283.5	32.51667	-98.05	20011215	9999	9999	0	0	0
GHCND:USC00415243	LIPAN TX US	283.5	32.51667	-98.05	20011216	9999	9999	0	0	0
GHCND:USC00415243	LIPAN TX US	283.5	32.51667	-98.05	20011217	9999	9999	0	0	0
GHCND:USC00415243	LIPAN TX US	283.5	32.51667	-98.05	20011218	9999	9999	0	0	0
GHCND:USC00415243	LIPAN TX US	283.5	32.51667	-98.05	20011219	9999	9999	0	0	0
GHCND:USC00415243	LIPAN TX US	283.5	32.51667	-98.05	20011220	9999	9999	0	0	0
GHCND:USC00415243	LIPAN TX US	283.5	32.51667	-98.05	20011221	9999	9999	0	0	0
GHCND:USC00415243	LIPAN TX US	283.5	32.51667	-98.05	20011222	9999	9999	0	0	0
GHCND:USC00415243	LIPAN TX US	283.5	32.51667	-98.05	20011223	9999	9999	0	0	0
GHCND:USC00415243	LIPAN TX US	283.5	32.51667	-98.05	20011224	9999	9999	0	0	0
GHCND:USC00415243	LIPAN TX US	283.5	32.51667	-98.05	20011225	9999	9999	0	0	0
GHCND:USC00415243	LIPAN TX US	283.5	32.51667	-98.05	20011226	9999	9999	0	0	0
GHCND:USC00415243	LIPAN TX US	283.5	32.51667	-98.05	20011227	9999	9999	0	0	0
GHCND:USC00415243	LIPAN TX US	283.5	32.51667	-98.05	20011228	9999	9999	0	0	0
GHCND:USC00415243	LIPAN TX US	283.5	32.51667	-98.05	20011229	9999	9999	0	0	0
GHCND:USC00415243	LIPAN TX US	283.5	32.51667	-98.05	20011230	9999	9999	0	0	0
GHCND:USC00415243	LIPAN TX US	283.5	32.51667	-98.05	20011231	9999	9999	0	0	0
GHCND:USC00415243	LIPAN TX US	283.5	32.51667	-98.05	20020101	9999	9999	0	0	0
GHCND:USC00415243	LIPAN TX US	283.5	32.51667	-98.05	20020102	9999	9999	0	0	0
GHCND:USC00415243	LIPAN TX US	283.5	32.51667	-98.05	20020103	9999	9999	0	0	0
GHCND:USC00415243	LIPAN TX US	283.5	32.51667	-98.05	20020104	9999	9999	0	0	0
GHCND:USC00415243	LIPAN TX US	283.5	32.51667	-98.05	20020105	9999	9999	0	0	0
GHCND:USC00415243	LIPAN TX US	283.5	32.51667	-98.05	20020106	9999	9999	0	0	0

STATION	STATION_NAME	ELEVATION	LATITUDE	LONGITUDE	DATE	DAPR	MDPR	PRCP	SNOW	SNWD
GHCND:USC00415243	LIPAN TX US	283.5	32.51667	-98.05	20020107	9999	9999	0	0	0
GHCND:USC00415243	LIPAN TX US	283.5	32.51667	-98.05	20020108	9999	9999	0	0	0
GHCND:USC00415243	LIPAN TX US	283.5	32.51667	-98.05	20020109	9999	9999	0	0	0
GHCND:USC00415243	LIPAN TX US	283.5	32.51667	-98.05	20020110	9999	9999	0	0	0
GHCND:USC00415243	LIPAN TX US	283.5	32.51667	-98.05	20020111	9999	9999	0	0	0
GHCND:USC00415243	LIPAN TX US	283.5	32.51667	-98.05	20020112	9999	9999	0	0	0
GHCND:USC00415243	LIPAN TX US	283.5	32.51667	-98.05	20020113	9999	9999	0	0	0
GHCND:USC00415243	LIPAN TX US	283.5	32.51667	-98.05	20020114	9999	9999	0	0	0
GHCND:USC00415243	LIPAN TX US	283.5	32.51667	-98.05	20020115	9999	9999	0	0	0
GHCND:USC00415243	LIPAN TX US	283.5	32.51667	-98.05	20020116	9999	9999	0	0	0
GHCND:USC00415243	LIPAN TX US	283.5	32.51667	-98.05	20020117	9999	9999	0	0	0
GHCND:USC00415243	LIPAN TX US	283.5	32.51667	-98.05	20020118	9999	9999	0	0	0
GHCND:USC00415243	LIPAN TX US	283.5	32.51667	-98.05	20020119	9999	9999	0	0	0
GHCND:USC00415243	LIPAN TX US	283.5	32.51667	-98.05	20020120	9999	9999	0	0	0
GHCND:USC00415243	LIPAN TX US	283.5	32.51667	-98.05	20020121	9999	9999	0	0	0
GHCND:USC00415243	LIPAN TX US	283.5	32.51667	-98.05	20020122	9999	9999	0	0	0
GHCND:USC00415243	LIPAN TX US	283.5	32.51667	-98.05	20020123	9999	9999	0	0	0
GHCND:USC00415243	LIPAN TX US	283.5	32.51667	-98.05	20020124	9999	9999	0	0	0
GHCND:USC00415243	LIPAN TX US	283.5	32.51667	-98.05	20020125	9999	9999	0	0	0
GHCND:USC00415243	LIPAN TX US	283.5	32.51667	-98.05	20020126	9999	9999	0	0	0
GHCND:USC00415243	LIPAN TX US	283.5	32.51667	-98.05	20020127	9999	9999	0	0	0
GHCND:USC00415243	LIPAN TX US	283.5	32.51667	-98.05	20020128	9999	9999	0	0	0
GHCND:USC00415243	LIPAN TX US	283.5	32.51667	-98.05	20020129	9999	9999	0	0	0
GHCND:USC00415243	LIPAN TX US	283.5	32.51667	-98.05	20020130	9999	9999	198	0	0
GHCND:USC00415243	LIPAN TX US	283.5	32.51667	-98.05	20020131	9999	9999	0	0	0
GHCND:USC00415243	LIPAN TX US	283.5	32.51667	-98.05	20020201	9999	9999	5	0	0
GHCND:USC00415243	LIPAN TX US	283.5	32.51667	-98.05	20020202	9999	9999	0	0	0
GHCND:USC00415243	LIPAN TX US	283.5	32.51667	-98.05	20020203	9999	9999	0	0	0
GHCND:USC00415243	LIPAN TX US	283.5	32.51667	-98.05	20020204	9999	9999	0	0	0
GHCND:USC00415243	LIPAN TX US	283.5	32.51667	-98.05	20020205	9999	9999	0	0	0
GHCND:USC00415243	LIPAN TX US	283.5	32.51667	-98.05	20020206	9999	9999	198	0	0
GHCND:USC00415243	LIPAN TX US	283.5	32.51667	-98.05	20020207	9999	9999	203	0	0
GHCND:USC00415243	LIPAN TX US	283.5	32.51667	-98.05	20020208	9999	9999	0	0	0
GHCND:USC00415243	LIPAN TX US	283.5	32.51667	-98.05	20020209	9999	9999	0	0	0
GHCND:USC00415243	LIPAN TX US	283.5	32.51667	-98.05	20020210	9999	9999	0	0	0
GHCND:USC00415243	LIPAN TX US	283.5	32.51667	-98.05	20020211	9999	9999	0	0	0
GHCND:USC00415243	LIPAN TX US	283.5	32.51667	-98.05	20020212	9999	9999	0	0	0
GHCND:USC00415243	LIPAN TX US	283.5	32.51667	-98.05	20020213	9999	9999	0	0	0
GHCND:USC00415243	LIPAN TX US	283.5	32.51667	-98.05	20020214	9999	9999	0	0	0
GHCND:USC00415243	LIPAN TX US	283.5	32.51667	-98.05	20020215	9999	9999	0	0	0
GHCND:USC00415243	LIPAN TX US	283.5	32.51667	-98.05	20020216	9999	9999	0	0	0

STATION	STATION_NAME	ELEVATION	LATITUDE	LONGITUDE	DATE	DAPR	MDPR	PRCP	SNOW	SNWD
GHCND:USC00415243	LIPAN TX US	283.5	32.51667	-98.05	20020217	9999	9999	0	0	0
GHCND:USC00415243	LIPAN TX US	283.5	32.51667	-98.05	20020218	9999	9999	0	0	0
GHCND:USC00415243	LIPAN TX US	283.5	32.51667	-98.05	20020219	9999	9999	0	0	0
GHCND:USC00415243	LIPAN TX US	283.5	32.51667	-98.05	20020220	9999	9999	0	0	0
GHCND:USC00415243	LIPAN TX US	283.5	32.51667	-98.05	20020221	9999	9999	0	0	0
GHCND:USC00415243	LIPAN TX US	283.5	32.51667	-98.05	20020222	9999	9999	0	0	0
GHCND:USC00415243	LIPAN TX US	283.5	32.51667	-98.05	20020223	9999	9999	0	0	0
GHCND:USC00415243	LIPAN TX US	283.5	32.51667	-98.05	20020224	9999	9999	0	0	0
GHCND:USC00415243	LIPAN TX US	283.5	32.51667	-98.05	20020225	9999	9999	0	0	0
GHCND:USC00415243	LIPAN TX US	283.5	32.51667	-98.05	20020226	9999	9999	0	0	0
GHCND:USC00415243	LIPAN TX US	283.5	32.51667	-98.05	20020227	9999	9999	0	0	0
GHCND:USC00415243	LIPAN TX US	283.5	32.51667	-98.05	20020228	9999	9999	0	0	0
GHCND:USC00415243	LIPAN TX US	283.5	32.51667	-98.05	20020301	9999	9999	0	0	0
GHCND:USC00415243	LIPAN TX US	283.5	32.51667	-98.05	20020302	9999	9999	0	0	0
GHCND:USC00415243	LIPAN TX US	283.5	32.51667	-98.05	20020303	9999	9999	0	0	0
GHCND:USC00415243	LIPAN TX US	283.5	32.51667	-98.05	20020304	9999	9999	0	0	0
GHCND:USC00415243	LIPAN TX US	283.5	32.51667	-98.05	20020305	9999	9999	0	0	0
GHCND:USC00415243	LIPAN TX US	283.5	32.51667	-98.05	20020306	9999	9999	0	0	0
GHCND:USC00415243	LIPAN TX US	283.5	32.51667	-98.05	20020307	9999	9999	0	0	0
GHCND:USC00415243	LIPAN TX US	283.5	32.51667	-98.05	20020308	9999	9999	0	0	0
GHCND:USC00415243	LIPAN TX US	283.5	32.51667	-98.05	20020309	9999	9999	0	0	0
GHCND:USC00415243	LIPAN TX US	283.5	32.51667	-98.05	20020310	9999	9999	0	0	0
GHCND:USC00415243	LIPAN TX US	283.5	32.51667	-98.05	20020311	9999	9999	0	0	0
GHCND:USC00415243	LIPAN TX US	283.5	32.51667	-98.05	20020312	9999	9999	0	0	0
GHCND:USC00415243	LIPAN TX US	283.5	32.51667	-98.05	20020313	9999	9999	0	0	0
GHCND:USC00415243	LIPAN TX US	283.5	32.51667	-98.05	20020314	9999	9999	0	0	0
GHCND:USC00415243	LIPAN TX US	283.5	32.51667	-98.05	20020315	9999	9999	0	0	0
GHCND:USC00415243	LIPAN TX US	283.5	32.51667	-98.05	20020316	9999	9999	0	0	0
GHCND:USC00415243	LIPAN TX US	283.5	32.51667	-98.05	20020317	9999	9999	0	0	0
GHCND:USC00415243	LIPAN TX US	283.5	32.51667	-98.05	20020318	9999	9999	0	0	0
GHCND:USC00415243	LIPAN TX US	283.5	32.51667	-98.05	20020319	9999	9999	508	0	0
GHCND:USC00415243	LIPAN TX US	283.5	32.51667	-98.05	20020320	9999	9999	889	0	0
GHCND:USC00415243	LIPAN TX US	283.5	32.51667	-98.05	20020321	9999	9999	0	0	0
GHCND:USC00415243	LIPAN TX US	283.5	32.51667	-98.05	20020322	9999	9999	0	0	0
GHCND:USC00415243	LIPAN TX US	283.5	32.51667	-98.05	20020323	9999	9999	0	0	0
GHCND:USC00415243	LIPAN TX US	283.5	32.51667	-98.05	20020324	9999	9999	0	0	0
GHCND:USC00415243	LIPAN TX US	283.5	32.51667	-98.05	20020325	9999	9999	0	0	0
GHCND:USC00415243	LIPAN TX US	283.5	32.51667	-98.05	20020326	9999	9999	0	0	0
GHCND:USC00415243	LIPAN TX US	283.5	32.51667	-98.05	20020327	9999	9999	0	0	0
GHCND:USC00415243	LIPAN TX US	283.5	32.51667	-98.05	20020328	9999	9999	0	0	0
GHCND:USC00415243	LIPAN TX US	283.5	32.51667	-98.05	20020329	9999	9999	0	0	0

STATION	STATION_NAME	ELEVATION	LATITUDE	LONGITUDE	DATE	DAPR	MDPR	PRCP	SNOW	SNWD
GHCND:USC00415243	LIPAN TX US	283.5	32.51667	-98.05	20020330	9999	9999	254	0	0
GHCND:USC00415243	LIPAN TX US	283.5	32.51667	-98.05	20020331	9999	9999	0	0	0
GHCND:USC00415243	LIPAN TX US	283.5	32.51667	-98.05	20020401	9999	9999	0	0	0
GHCND:USC00415243	LIPAN TX US	283.5	32.51667	-98.05	20020402	9999	9999	0	0	0
GHCND:USC00415243	LIPAN TX US	283.5	32.51667	-98.05	20020403	9999	9999	0	0	0
GHCND:USC00415243	LIPAN TX US	283.5	32.51667	-98.05	20020404	9999	9999	0	0	0
GHCND:USC00415243	LIPAN TX US	283.5	32.51667	-98.05	20020405	9999	9999	0	0	0
GHCND:USC00415243	LIPAN TX US	283.5	32.51667	-98.05	20020406	9999	9999	381	0	0
GHCND:USC00415243	LIPAN TX US	283.5	32.51667	-98.05	20020407	9999	9999	0	0	0
GHCND:USC00415243	LIPAN TX US	283.5	32.51667	-98.05	20020408	9999	9999	635	0	0
GHCND:USC00415243	LIPAN TX US	283.5	32.51667	-98.05	20020409	9999	9999	0	0	0
GHCND:USC00415243	LIPAN TX US	283.5	32.51667	-98.05	20020410	9999	9999	0	0	0
GHCND:USC00415243	LIPAN TX US	283.5	32.51667	-98.05	20020411	9999	9999	0	0	0
GHCND:USC00415243	LIPAN TX US	283.5	32.51667	-98.05	20020412	9999	9999	0	0	0
GHCND:USC00415243	LIPAN TX US	283.5	32.51667	-98.05	20020413	9999	9999	0	0	0
GHCND:USC00415243	LIPAN TX US	283.5	32.51667	-98.05	20020414	9999	9999	0	0	0
GHCND:USC00415243	LIPAN TX US	283.5	32.51667	-98.05	20020415	9999	9999	0	0	0
GHCND:USC00415243	LIPAN TX US	283.5	32.51667	-98.05	20020416	9999	9999	0	0	0
GHCND:USC00415243	LIPAN TX US	283.5	32.51667	-98.05	20020417	9999	9999	0	0	0
GHCND:USC00415243	LIPAN TX US	283.5	32.51667	-98.05	20020418	9999	9999	0	0	0
GHCND:USC00415243	LIPAN TX US	283.5	32.51667	-98.05	20020419	9999	9999	0	0	0
GHCND:USC00415243	LIPAN TX US	283.5	32.51667	-98.05	20020420	9999	9999	0	0	0
GHCND:USC00415243	LIPAN TX US	283.5	32.51667	-98.05	20020421	9999	9999	0	0	0
GHCND:USC00415243	LIPAN TX US	283.5	32.51667	-98.05	20020422	9999	9999	0	0	0
GHCND:USC00415243	LIPAN TX US	283.5	32.51667	-98.05	20020423	9999	9999	0	0	0
GHCND:USC00415243	LIPAN TX US	283.5	32.51667	-98.05	20020424	9999	9999	0	0	0
GHCND:USC00415243	LIPAN TX US	283.5	32.51667	-98.05	20020425	9999	9999	0	0	0
GHCND:USC00415243	LIPAN TX US	283.5	32.51667	-98.05	20020426	9999	9999	0	0	0
GHCND:USC00415243	LIPAN TX US	283.5	32.51667	-98.05	20020427	9999	9999	0	0	0
GHCND:USC00415243	LIPAN TX US	283.5	32.51667	-98.05	20020428	9999	9999	0	0	0
GHCND:USC00415243	LIPAN TX US	283.5	32.51667	-98.05	20020429	9999	9999	0	0	0
GHCND:USC00415243	LIPAN TX US	283.5	32.51667	-98.05	20020430	9999	9999	0	0	0
GHCND:USC00415243	LIPAN TX US	283.5	32.51667	-98.05	20020501	9999	9999	9999	0	0
GHCND:USC00415243	LIPAN TX US	283.5	32.51667	-98.05	20020502	9999	9999	9999	0	0
GHCND:USC00415243	LIPAN TX US	283.5	32.51667	-98.05	20020503	9999	9999	9999	0	0
GHCND:USC00415243	LIPAN TX US	283.5	32.51667	-98.05	20020504	9999	9999	254	0	0
GHCND:USC00415243	LIPAN TX US	283.5	32.51667	-98.05	20020505	9999	9999	9999	0	0
GHCND:USC00415243	LIPAN TX US	283.5	32.51667	-98.05	20020506	9999	9999	9999	0	0
GHCND:USC00415243	LIPAN TX US	283.5	32.51667	-98.05	20020507	9999	9999	9999	0	0
GHCND:USC00415243	LIPAN TX US	283.5	32.51667	-98.05	20020508	9999	9999	9999	0	0
GHCND:USC00415243	LIPAN TX US	283.5	32.51667	-98.05	20020509	9999	9999	9999	0	0

STATION	STATION_NAME	ELEVATION	LATITUDE	LONGITUDE	DATE	DAPR	MDPR	PRCP	SNOW	SNWD
GHCND:USC00415243	LIPAN TX US	283.5	32.51667	-98.05	20020510	9999	9999	9999	0	0
GHCND:USC00415243	LIPAN TX US	283.5	32.51667	-98.05	20020511	9999	9999	635	0	0
GHCND:USC00415243	LIPAN TX US	283.5	32.51667	-98.05	20020512	9999	9999	9999	0	0
GHCND:USC00415243	LIPAN TX US	283.5	32.51667	-98.05	20020513	9999	9999	9999	0	0
GHCND:USC00415243	LIPAN TX US	283.5	32.51667	-98.05	20020514	9999	9999	9999	0	0
GHCND:USC00415243	LIPAN TX US	283.5	32.51667	-98.05	20020515	9999	9999	9999	0	0
GHCND:USC00415243	LIPAN TX US	283.5	32.51667	-98.05	20020516	9999	9999	9999	0	0
GHCND:USC00415243	LIPAN TX US	283.5	32.51667	-98.05	20020517	9999	9999	9999	0	0
GHCND:USC00415243	LIPAN TX US	283.5	32.51667	-98.05	20020518	9999	9999	9999	0	0
GHCND:USC00415243	LIPAN TX US	283.5	32.51667	-98.05	20020519	9999	9999	9999	0	0
GHCND:USC00415243	LIPAN TX US	283.5	32.51667	-98.05	20020520	9999	9999	9999	0	0
GHCND:USC00415243	LIPAN TX US	283.5	32.51667	-98.05	20020521	9999	9999	9999	0	0
GHCND:USC00415243	LIPAN TX US	283.5	32.51667	-98.05	20020522	9999	9999	9999	0	0
GHCND:USC00415243	LIPAN TX US	283.5	32.51667	-98.05	20020523	9999	9999	9999	0	0
GHCND:USC00415243	LIPAN TX US	283.5	32.51667	-98.05	20020524	9999	9999	9999	0	0
GHCND:USC00415243	LIPAN TX US	283.5	32.51667	-98.05	20020525	9999	9999	9999	0	0
GHCND:USC00415243	LIPAN TX US	283.5	32.51667	-98.05	20020526	9999	9999	1270	0	0
GHCND:USC00415243	LIPAN TX US	283.5	32.51667	-98.05	20020527	9999	9999	762	0	0
GHCND:USC00415243	LIPAN TX US	283.5	32.51667	-98.05	20020528	9999	9999	9999	0	0
GHCND:USC00415243	LIPAN TX US	283.5	32.51667	-98.05	20020529	9999	9999	9999	0	0
GHCND:USC00415243	LIPAN TX US	283.5	32.51667	-98.05	20020530	9999	9999	9999	0	0
GHCND:USC00415243	LIPAN TX US	283.5	32.51667	-98.05	20020531	9999	9999	9999	0	0
GHCND:USC00415243	LIPAN TX US	283.5	32.51667	-98.05	20020601	9999	9999	0	0	0
GHCND:USC00415243	LIPAN TX US	283.5	32.51667	-98.05	20020602	9999	9999	0	0	0
GHCND:USC00415243	LIPAN TX US	283.5	32.51667	-98.05	20020603	9999	9999	0	0	0
GHCND:USC00415243	LIPAN TX US	283.5	32.51667	-98.05	20020604	9999	9999	0	0	0
GHCND:USC00415243	LIPAN TX US	283.5	32.51667	-98.05	20020605	9999	9999	0	0	0
GHCND:USC00415243	LIPAN TX US	283.5	32.51667	-98.05	20020606	9999	9999	0	0	0
GHCND:USC00415243	LIPAN TX US	283.5	32.51667	-98.05	20020607	9999	9999	0	0	0
GHCND:USC00415243	LIPAN TX US	283.5	32.51667	-98.05	20020608	9999	9999	0	0	0
GHCND:USC00415243	LIPAN TX US	283.5	32.51667	-98.05	20020609	9999	9999	0	0	0
GHCND:USC00415243	LIPAN TX US	283.5	32.51667	-98.05	20020610	9999	9999	0	0	0
GHCND:USC00415243	LIPAN TX US	283.5	32.51667	-98.05	20020611	9999	9999	0	0	0
GHCND:USC00415243	LIPAN TX US	283.5	32.51667	-98.05	20020612	9999	9999	305	0	0
GHCND:USC00415243	LIPAN TX US	283.5	32.51667	-98.05	20020613	9999	9999	0	0	0
GHCND:USC00415243	LIPAN TX US	283.5	32.51667	-98.05	20020614	9999	9999	0	0	0
GHCND:USC00415243	LIPAN TX US	283.5	32.51667	-98.05	20020615	9999	9999	0	0	0
GHCND:USC00415243	LIPAN TX US	283.5	32.51667	-98.05	20020616	9999	9999	0	0	0
GHCND:USC00415243	LIPAN TX US	283.5	32.51667	-98.05	20020617	9999	9999	0	0	0
GHCND:USC00415243	LIPAN TX US	283.5	32.51667	-98.05	20020618	9999	9999	0	0	0
GHCND:USC00415243	LIPAN TX US	283.5	32.51667	-98.05	20020619	9999	9999	0	0	0

STATION	STATION_NAME	ELEVATION	LATITUDE	LONGITUDE	DATE	DAPR	MDPR	PRCP	SNOW	SNWD
GHCND:USC00415243	LIPAN TX US	283.5	32.51667	-98.05	20020620	9999	9999	0	0	0
GHCND:USC00415243	LIPAN TX US	283.5	32.51667	-98.05	20020621	9999	9999	0	0	0
GHCND:USC00415243	LIPAN TX US	283.5	32.51667	-98.05	20020622	9999	9999	0	0	0
GHCND:USC00415243	LIPAN TX US	283.5	32.51667	-98.05	20020623	9999	9999	0	0	0
GHCND:USC00415243	LIPAN TX US	283.5	32.51667	-98.05	20020624	9999	9999	0	0	0
GHCND:USC00415243	LIPAN TX US	283.5	32.51667	-98.05	20020625	9999	9999	0	0	0
GHCND:USC00415243	LIPAN TX US	283.5	32.51667	-98.05	20020626	9999	9999	0	0	0
GHCND:USC00415243	LIPAN TX US	283.5	32.51667	-98.05	20020627	9999	9999	0	0	0
GHCND:USC00415243	LIPAN TX US	283.5	32.51667	-98.05	20020628	9999	9999	0	0	0
GHCND:USC00415243	LIPAN TX US	283.5	32.51667	-98.05	20020629	9999	9999	0	0	0
GHCND:USC00415243	LIPAN TX US	283.5	32.51667	-98.05	20020630	9999	9999	279	0	0
GHCND:USC00415243	LIPAN TX US	283.5	32.51667	-98.05	20020701	9999	9999	0	0	0
GHCND:USC00415243	LIPAN TX US	283.5	32.51667	-98.05	20020702	9999	9999	0	0	0
GHCND:USC00415243	LIPAN TX US	283.5	32.51667	-98.05	20020703	9999	9999	0	0	0
GHCND:USC00415243	LIPAN TX US	283.5	32.51667	-98.05	20020704	9999	9999	0	0	0
GHCND:USC00415243	LIPAN TX US	283.5	32.51667	-98.05	20020705	9999	9999	254	0	0
GHCND:USC00415243	LIPAN TX US	283.5	32.51667	-98.05	20020706	9999	9999	0	0	0
GHCND:USC00415243	LIPAN TX US	283.5	32.51667	-98.05	20020707	9999	9999	0	0	0
GHCND:USC00415243	LIPAN TX US	283.5	32.51667	-98.05	20020708	9999	9999	0	0	0
GHCND:USC00415243	LIPAN TX US	283.5	32.51667	-98.05	20020709	9999	9999	0	0	0
GHCND:USC00415243	LIPAN TX US	283.5	32.51667	-98.05	20020710	9999	9999	0	0	0
GHCND:USC00415243	LIPAN TX US	283.5	32.51667	-98.05	20020711	9999	9999	0	0	0
GHCND:USC00415243	LIPAN TX US	283.5	32.51667	-98.05	20020712	9999	9999	0	0	0
GHCND:USC00415243	LIPAN TX US	283.5	32.51667	-98.05	20020713	9999	9999	0	0	0
GHCND:USC00415243	LIPAN TX US	283.5	32.51667	-98.05	20020714	9999	9999	0	0	0
GHCND:USC00415243	LIPAN TX US	283.5	32.51667	-98.05	20020715	9999	9999	0	0	0
GHCND:USC00415243	LIPAN TX US	283.5	32.51667	-98.05	20020716	9999	9999	0	0	0
GHCND:USC00415243	LIPAN TX US	283.5	32.51667	-98.05	20020717	9999	9999	0	0	0
GHCND:USC00415243	LIPAN TX US	283.5	32.51667	-98.05	20020718	9999	9999	0	0	0
GHCND:USC00415243	LIPAN TX US	283.5	32.51667	-98.05	20020719	9999	9999	0	0	0
GHCND:USC00415243	LIPAN TX US	283.5	32.51667	-98.05	20020720	9999	9999	0	0	0
GHCND:USC00415243	LIPAN TX US	283.5	32.51667	-98.05	20020721	9999	9999	0	0	0
GHCND:USC00415243	LIPAN TX US	283.5	32.51667	-98.05	20020722	9999	9999	0	0	0
GHCND:USC00415243	LIPAN TX US	283.5	32.51667	-98.05	20020723	9999	9999	0	0	0
GHCND:USC00415243	LIPAN TX US	283.5	32.51667	-98.05	20020724	9999	9999	0	0	0
GHCND:USC00415243	LIPAN TX US	283.5	32.51667	-98.05	20020725	9999	9999	0	0	0
GHCND:USC00415243	LIPAN TX US	283.5	32.51667	-98.05	20020726	9999	9999	0	0	0
GHCND:USC00415243	LIPAN TX US	283.5	32.51667	-98.05	20020727	9999	9999	0	0	0
GHCND:USC00415243	LIPAN TX US	283.5	32.51667	-98.05	20020728	9999	9999	0	0	0
GHCND:USC00415243	LIPAN TX US	283.5	32.51667	-98.05	20020729	9999	9999	0	0	0
GHCND:USC00415243	LIPAN TX US	283.5	32.51667	-98.05	20020730	9999	9999	152	0	0



STATION	STATION_NAME	ELEVATION	LATITUDE	LONGITUDE	DATE	DAPR	MDPR	PRCP	SNOW	SNWD
GHCND:USC00415243	LIPAN TX US	283.5	32.51667	-98.05	20020731	9999	9999	0	0	0
GHCND:USC00415243	LIPAN TX US	283.5	32.51667	-98.05	20020801	9999	9999	0	0	0
GHCND:USC00415243	LIPAN TX US	283.5	32.51667	-98.05	20020802	9999	9999	0	0	0
GHCND:USC00415243	LIPAN TX US	283.5	32.51667	-98.05	20020803	9999	9999	0	0	0
GHCND:USC00415243	LIPAN TX US	283.5	32.51667	-98.05	20020804	9999	9999	0	0	0
GHCND:USC00415243	LIPAN TX US	283.5	32.51667	-98.05	20020805	9999	9999	51	0	0
GHCND:USC00415243	LIPAN TX US	283.5	32.51667	-98.05	20020806	9999	9999	0	0	0
GHCND:USC00415243	LIPAN TX US	283.5	32.51667	-98.05	20020807	9999	9999	0	0	0
GHCND:USC00415243	LIPAN TX US	283.5	32.51667	-98.05	20020808	9999	9999	0	0	0
GHCND:USC00415243	LIPAN TX US	283.5	32.51667	-98.05	20020809	9999	9999	0	0	0
GHCND:USC00415243	LIPAN TX US	283.5	32.51667	-98.05	20020810	9999	9999	0	0	0
GHCND:USC00415243	LIPAN TX US	283.5	32.51667	-98.05	20020811	9999	9999	0	0	0
GHCND:USC00415243	LIPAN TX US	283.5	32.51667	-98.05	20020812	9999	9999	0	0	0
GHCND:USC00415243	LIPAN TX US	283.5	32.51667	-98.05	20020813	9999	9999	0	0	0
GHCND:USC00415243	LIPAN TX US	283.5	32.51667	-98.05	20020814	9999	9999	0	0	0
GHCND:USC00415243	LIPAN TX US	283.5	32.51667	-98.05	20020815	9999	9999	0	0	0
GHCND:USC00415243	LIPAN TX US	283.5	32.51667	-98.05	20020816	9999	9999	0	0	0
GHCND:USC00415243	LIPAN TX US	283.5	32.51667	-98.05	20020817	9999	9999	0	0	0
GHCND:USC00415243	LIPAN TX US	283.5	32.51667	-98.05	20020818	9999	9999	0	0	0
GHCND:USC00415243	LIPAN TX US	283.5	32.51667	-98.05	20020819	9999	9999	0	0	0
GHCND:USC00415243	LIPAN TX US	283.5	32.51667	-98.05	20020820	9999	9999	0	0	0
GHCND:USC00415243	LIPAN TX US	283.5	32.51667	-98.05	20020821	9999	9999	0	0	0
GHCND:USC00415243	LIPAN TX US	283.5	32.51667	-98.05	20020822	9999	9999	0	0	0
GHCND:USC00415243	LIPAN TX US	283.5	32.51667	-98.05	20020823	9999	9999	0	0	0
GHCND:USC00415243	LIPAN TX US	283.5	32.51667	-98.05	20020824	9999	9999	0	0	0
GHCND:USC00415243	LIPAN TX US	283.5	32.51667	-98.05	20020825	9999	9999	0	0	0
GHCND:USC00415243	LIPAN TX US	283.5	32.51667	-98.05	20020826	9999	9999	0	0	0
GHCND:USC00415243	LIPAN TX US	283.5	32.51667	-98.05	20020827	9999	9999	0	0	0
GHCND:USC00415243	LIPAN TX US	283.5	32.51667	-98.05	20020828	9999	9999	0	0	0
GHCND:USC00415243	LIPAN TX US	283.5	32.51667	-98.05	20020829	9999	9999	0	0	0
GHCND:USC00415243	LIPAN TX US	283.5	32.51667	-98.05	20020830	9999	9999	0	0	0
GHCND:USC00415243	LIPAN TX US	283.5	32.51667	-98.05	20020831	9999	9999	0	0	0
GHCND:USC00415243	LIPAN TX US	283.5	32.51667	-98.05	20020901	9999	9999	0	0	0
GHCND:USC00415243	LIPAN TX US	283.5	32.51667	-98.05	20020902	9999	9999	0	0	0
GHCND:USC00415243	LIPAN TX US	283.5	32.51667	-98.05	20020903	9999	9999	0	0	0
GHCND:USC00415243	LIPAN TX US	283.5	32.51667	-98.05	20020904	9999	9999	0	0	0
GHCND:USC00415243	LIPAN TX US	283.5	32.51667	-98.05	20020905	9999	9999	0	0	0
GHCND:USC00415243	LIPAN TX US	283.5	32.51667	-98.05	20020906	9999	9999	0	0	0
GHCND:USC00415243	LIPAN TX US	283.5	32.51667	-98.05	20020907	9999	9999	178	0	0
GHCND:USC00415243	LIPAN TX US	283.5	32.51667	-98.05	20020908	9999	9999	0	0	0
GHCND:USC00415243	LIPAN TX US	283.5	32.51667	-98.05	20020909	9999	9999	0	0	0

STATION	STATION_NAME	ELEVATION	LATITUDE	LONGITUDE	DATE	DAPR	MDPR	PRCP	SNOW	SNWD
GHCND:USC00415243	LIPAN TX US	283.5	32.51667	-98.05	20020910	9999	9999	0	0	0
GHCND:USC00415243	LIPAN TX US	283.5	32.51667	-98.05	20020911	9999	9999	0	0	0
GHCND:USC00415243	LIPAN TX US	283.5	32.51667	-98.05	20020912	9999	9999	0	0	0
GHCND:USC00415243	LIPAN TX US	283.5	32.51667	-98.05	20020913	9999	9999	0	0	0
GHCND:USC00415243	LIPAN TX US	283.5	32.51667	-98.05	20020914	9999	9999	0	0	0
GHCND:USC00415243	LIPAN TX US	283.5	32.51667	-98.05	20020915	9999	9999	0	0	0
GHCND:USC00415243	LIPAN TX US	283.5	32.51667	-98.05	20020916	9999	9999	0	0	0
GHCND:USC00415243	LIPAN TX US	283.5	32.51667	-98.05	20020917	9999	9999	0	0	0
GHCND:USC00415243	LIPAN TX US	283.5	32.51667	-98.05	20020918	9999	9999	0	0	0
GHCND:USC00415243	LIPAN TX US	283.5	32.51667	-98.05	20020919	9999	9999	0	0	0
GHCND:USC00415243	LIPAN TX US	283.5	32.51667	-98.05	20020920	9999	9999	0	0	0
GHCND:USC00415243	LIPAN TX US	283.5	32.51667	-98.05	20020921	9999	9999	0	0	0
GHCND:USC00415243	LIPAN TX US	283.5	32.51667	-98.05	20020922	9999	9999	0	0	0
GHCND:USC00415243	LIPAN TX US	283.5	32.51667	-98.05	20020923	9999	9999	0	0	0
GHCND:USC00415243	LIPAN TX US	283.5	32.51667	-98.05	20020924	9999	9999	0	0	0
GHCND:USC00415243	LIPAN TX US	283.5	32.51667	-98.05	20020925	9999	9999	0	0	0
GHCND:USC00415243	LIPAN TX US	283.5	32.51667	-98.05	20020926	9999	9999	0	0	0
GHCND:USC00415243	LIPAN TX US	283.5	32.51667	-98.05	20020927	9999	9999	0	0	0
GHCND:USC00415243	LIPAN TX US	283.5	32.51667	-98.05	20020928	9999	9999	0	0	0
GHCND:USC00415243	LIPAN TX US	283.5	32.51667	-98.05	20020929	9999	9999	0	0	0
GHCND:USC00415243	LIPAN TX US	283.5	32.51667	-98.05	20020930	9999	9999	0	0	0
GHCND:USC00415243	LIPAN TX US	283.5	32.51667	-98.05	20021001	9999	9999	0	0	0
GHCND:USC00415243	LIPAN TX US	283.5	32.51667	-98.05	20021002	9999	9999	0	0	0
GHCND:USC00415243	LIPAN TX US	283.5	32.51667	-98.05	20021003	9999	9999	0	0	0
GHCND:USC00415243	LIPAN TX US	283.5	32.51667	-98.05	20021004	9999	9999	0	0	0
GHCND:USC00415243	LIPAN TX US	283.5	32.51667	-98.05	20021005	9999	9999	0	0	0
GHCND:USC00415243	LIPAN TX US	283.5	32.51667	-98.05	20021006	9999	9999	0	0	0
GHCND:USC00415243	LIPAN TX US	283.5	32.51667	-98.05	20021007	9999	9999	9999	0	0
GHCND:USC00415243	LIPAN TX US	283.5	32.51667	-98.05	20021008	9999	9999	9999	0	0
GHCND:USC00415243	LIPAN TX US	283.5	32.51667	-98.05	20021009	9999	9999	9999	0	0
GHCND:USC00415243	LIPAN TX US	283.5	32.51667	-98.05	20021010	9999	9999	0	0	0
GHCND:USC00415243	LIPAN TX US	283.5	32.51667	-98.05	20021011	9999	9999	0	0	0
GHCND:USC00415243	LIPAN TX US	283.5	32.51667	-98.05	20021012	9999	9999	0	0	0
GHCND:USC00415243	LIPAN TX US	283.5	32.51667	-98.05	20021013	9999	9999	0	0	0
GHCND:USC00415243	LIPAN TX US	283.5	32.51667	-98.05	20021014	9999	9999	0	0	0
GHCND:USC00415243	LIPAN TX US	283.5	32.51667	-98.05	20021015	9999	9999	0	0	0
GHCND:USC00415243	LIPAN TX US	283.5	32.51667	-98.05	20021016	9999	9999	0	0	0
GHCND:USC00415243	LIPAN TX US	283.5	32.51667	-98.05	20021017	9999	9999	0	0	0
GHCND:USC00415243	LIPAN TX US	283.5	32.51667	-98.05	20021018	9999	9999	0	0	0
GHCND:USC00415243	LIPAN TX US	283.5	32.51667	-98.05	20021019	9999	9999	9999	0	0
GHCND:USC00415243	LIPAN TX US	283.5	32.51667	-98.05	20021020	9999	9999	0	0	0

STATION	STATION_NAME	ELEVATION	LATITUDE	LONGITUDE	DATE	DAPR	MDPR	PRCP	SNOW	SNWD
GHCND:USC00415243	LIPAN TX US	283.5	32.51667	-98.05	20021021	9999	9999	0	0	0
GHCND:USC00415243	LIPAN TX US	283.5	32.51667	-98.05	20021022	9999	9999	0	0	0
GHCND:USC00415243	LIPAN TX US	283.5	32.51667	-98.05	20021023	9999	9999	0	0	0
GHCND:USC00415243	LIPAN TX US	283.5	32.51667	-98.05	20021024	9999	9999	0	0	0
GHCND:USC00415243	LIPAN TX US	283.5	32.51667	-98.05	20021025	9999	9999	0	0	0
GHCND:USC00415243	LIPAN TX US	283.5	32.51667	-98.05	20021026	9999	9999	0	0	0
GHCND:USC00415243	LIPAN TX US	283.5	32.51667	-98.05	20021027	9999	9999	0	0	0
GHCND:USC00415243	LIPAN TX US	283.5	32.51667	-98.05	20021028	9999	9999	0	0	0
GHCND:USC00415243	LIPAN TX US	283.5	32.51667	-98.05	20021029	9999	9999	0	0	0
GHCND:USC00415243	LIPAN TX US	283.5	32.51667	-98.05	20021030	9999	178	9999	0	0
GHCND:USC00415243	LIPAN TX US	283.5	32.51667	-98.05	20021031	9999	9999	203	0	0
GHCND:USC00415243	LIPAN TX US	283.5	32.51667	-98.05	20021101	9999	9999	9999	76	9999
GHCND:USC00415243	LIPAN TX US	283.5	32.51667	-98.05	20021102	9999	9999	9999	89	9999
GHCND:USC00415243	LIPAN TX US	283.5	32.51667	-98.05	20021103	9999	9999	0	0	9999
GHCND:USC00415243	LIPAN TX US	283.5	32.51667	-98.05	20021104	9999	9999	0	0	9999
GHCND:USC00415243	LIPAN TX US	283.5	32.51667	-98.05	20021105	9999	9999	0	0	9999
GHCND:USC00415243	LIPAN TX US	283.5	32.51667	-98.05	20021106	9999	9999	0	0	0
GHCND:USC00415243	LIPAN TX US	283.5	32.51667	-98.05	20021107	9999	9999	0	0	0
GHCND:USC00415243	LIPAN TX US	283.5	32.51667	-98.05	20021108	9999	9999	0	0	0
GHCND:USC00415243	LIPAN TX US	283.5	32.51667	-98.05	20021109	9999	9999	0	0	0
GHCND:USC00415243	LIPAN TX US	283.5	32.51667	-98.05	20021110	9999	9999	0	0	0
GHCND:USC00415243	LIPAN TX US	283.5	32.51667	-98.05	20021111	9999	9999	0	0	0
GHCND:USC00415243	LIPAN TX US	283.5	32.51667	-98.05	20021112	9999	9999	0	0	0
GHCND:USC00415243	LIPAN TX US	283.5	32.51667	-98.05	20021113	9999	9999	0	0	0
GHCND:USC00415243	LIPAN TX US	283.5	32.51667	-98.05	20021114	9999	9999	0	0	0
GHCND:USC00415243	LIPAN TX US	283.5	32.51667	-98.05	20021115	9999	9999	0	0	0
GHCND:USC00415243	LIPAN TX US	283.5	32.51667	-98.05	20021116	9999	9999	0	0	0
GHCND:USC00415243	LIPAN TX US	283.5	32.51667	-98.05	20021117	9999	9999	0	0	0
GHCND:USC00415243	LIPAN TX US	283.5	32.51667	-98.05	20021118	9999	9999	0	0	0
GHCND:USC00415243	LIPAN TX US	283.5	32.51667	-98.05	20021119	9999	9999	0	0	0
GHCND:USC00415243	LIPAN TX US	283.5	32.51667	-98.05	20021120	9999	9999	0	0	0
GHCND:USC00415243	LIPAN TX US	283.5	32.51667	-98.05	20021121	9999	9999	0	0	0
GHCND:USC00415243	LIPAN TX US	283.5	32.51667	-98.05	20021122	9999	9999	0	0	0
GHCND:USC00415243	LIPAN TX US	283.5	32.51667	-98.05	20021123	9999	9999	0	0	0
GHCND:USC00415243	LIPAN TX US	283.5	32.51667	-98.05	20021124	9999	9999	0	0	0
GHCND:USC00415243	LIPAN TX US	283.5	32.51667	-98.05	20021125	9999	9999	0	0	0
GHCND:USC00415243	LIPAN TX US	283.5	32.51667	-98.05	20021126	9999	9999	0	0	0
GHCND:USC00415243	LIPAN TX US	283.5	32.51667	-98.05	20021127	9999	9999	0	0	0
GHCND:USC00415243	LIPAN TX US	283.5	32.51667	-98.05	20021128	9999	9999	0	0	0
GHCND:USC00415243	LIPAN TX US	283.5	32.51667	-98.05	20021129	9999	9999	0	0	0
GHCND:USC00415243	LIPAN TX US	283.5	32.51667	-98.05	20021130	9999	9999	0	0	0

STATION	STATION_NAME	ELEVATION	LATITUDE	LONGITUDE	DATE	DAPR	MDPR	PRCP	SNOW	SNWD
GHCND:USC00415243	LIPAN TX US	283.5	32.51083	-98.04417	20030501	9999	9999	0	0	9999
GHCND:USC00415243	LIPAN TX US	283.5	32.51083	-98.04417	20030502	9999	9999	0	0	0
GHCND:USC00415243	LIPAN TX US	283.5	32.51083	-98.04417	20030503	9999	9999	0	0	0
GHCND:USC00415243	LIPAN TX US	283.5	32.51083	-98.04417	20030504	9999	9999	0	0	0
GHCND:USC00415243	LIPAN TX US	283.5	32.51083	-98.04417	20030505	9999	9999	610	0	0
GHCND:USC00415243	LIPAN TX US	283.5	32.51083	-98.04417	20030506	9999	9999	0	0	0
GHCND:USC00415243	LIPAN TX US	283.5	32.51083	-98.04417	20030507	9999	9999	0	0	0
GHCND:USC00415243	LIPAN TX US	283.5	32.51083	-98.04417	20030508	9999	9999	0	0	0
GHCND:USC00415243	LIPAN TX US	283.5	32.51083	-98.04417	20030509	9999	9999	0	0	0
GHCND:USC00415243	LIPAN TX US	283.5	32.51083	-98.04417	20030510	9999	9999	0	0	0
GHCND:USC00415243	LIPAN TX US	283.5	32.51083	-98.04417	20030511	9999	9999	0	0	0
GHCND:USC00415243	LIPAN TX US	283.5	32.51083	-98.04417	20030512	9999	9999	0	0	0
GHCND:USC00415243	LIPAN TX US	283.5	32.51083	-98.04417	20030513	9999	9999	0	0	0
GHCND:USC00415243	LIPAN TX US	283.5	32.51083	-98.04417	20030514	9999	9999	0	0	0
GHCND:USC00415243	LIPAN TX US	283.5	32.51083	-98.04417	20030515	9999	9999	0	0	0
GHCND:USC00415243	LIPAN TX US	283.5	32.51083	-98.04417	20030516	9999	9999	0	0	0
GHCND:USC00415243	LIPAN TX US	283.5	32.51083	-98.04417	20030517	9999	9999	0	0	0
GHCND:USC00415243	LIPAN TX US	283.5	32.51083	-98.04417	20030518	9999	9999	0	0	0
GHCND:USC00415243	LIPAN TX US	283.5	32.51083	-98.04417	20030519	9999	9999	0	0	0
GHCND:USC00415243	LIPAN TX US	283.5	32.51083	-98.04417	20030520	9999	9999	0	0	0
GHCND:USC00415243	LIPAN TX US	283.5	32.51083	-98.04417	20030521	9999	9999	76	0	0
GHCND:USC00415243	LIPAN TX US	283.5	32.51083	-98.04417	20030522	9999	9999	0	0	0
GHCND:USC00415243	LIPAN TX US	283.5	32.51083	-98.04417	20030523	9999	9999	0	0	0
GHCND:USC00415243	LIPAN TX US	283.5	32.51083	-98.04417	20030524	9999	9999	0	0	0
GHCND:USC00415243	LIPAN TX US	283.5	32.51083	-98.04417	20030525	9999	9999	0	0	0
GHCND:USC00415243	LIPAN TX US	283.5	32.51083	-98.04417	20030526	9999	9999	0	0	0
GHCND:USC00415243	LIPAN TX US	283.5	32.51083	-98.04417	20030527	9999	9999	0	0	0
GHCND:USC00415243	LIPAN TX US	283.5	32.51083	-98.04417	20030528	9999	9999	0	0	0
GHCND:USC00415243	LIPAN TX US	283.5	32.51083	-98.04417	20030529	9999	9999	0	0	0
GHCND:USC00415243	LIPAN TX US	283.5	32.51083	-98.04417	20030530	9999	9999	0	0	0
GHCND:USC00415243	LIPAN TX US	283.5	32.51083	-98.04417	20030531	9999	9999	0	0	0
GHCND:USC00415243	LIPAN TX US	283.5	32.51083	-98.04417	20030601	9999	9999	0	0	0
GHCND:USC00415243	LIPAN TX US	283.5	32.51083	-98.04417	20030602	9999	9999	0	0	0
GHCND:USC00415243	LIPAN TX US	283.5	32.51083	-98.04417	20030603	9999	9999	0	0	0
GHCND:USC00415243	LIPAN TX US	283.5	32.51083	-98.04417	20030604	9999	9999	0	0	0
GHCND:USC00415243	LIPAN TX US	283.5	32.51083	-98.04417	20030605	9999	9999	107	0	0
GHCND:USC00415243	LIPAN TX US	283.5	32.51083	-98.04417	20030606	9999	9999	450	0	0
GHCND:USC00415243	LIPAN TX US	283.5	32.51083	-98.04417	20030607	9999	9999	0	0	0
GHCND:USC00415243	LIPAN TX US	283.5	32.51083	-98.04417	20030608	9999	9999	257	0	0
GHCND:USC00415243	LIPAN TX US	283.5	32.51083	-98.04417	20030609	9999	9999	0	0	0
GHCND:USC00415243	LIPAN TX US	283.5	32.51083	-98.04417	20030610	9999	9999	0	0	0

STATION	STATION_NAME	ELEVATION	LATITUDE	LONGITUDE	DATE	DAPR	MDPR	PRCP	SNOW	SNWD
GHCND:USC00415243	LIPAN TX US	283.5	32.51083	-98.04417	20030611	9999	9999	0	0	0
GHCND:USC00415243	LIPAN TX US	283.5	32.51083	-98.04417	20030612	9999	9999	178	0	0
GHCND:USC00415243	LIPAN TX US	283.5	32.51083	-98.04417	20030613	9999	9999	69	0	0
GHCND:USC00415243	LIPAN TX US	283.5	32.51083	-98.04417	20030614	9999	9999	150	0	0
GHCND:USC00415243	LIPAN TX US	283.5	32.51083	-98.04417	20030615	9999	9999	28	0	0
GHCND:USC00415243	LIPAN TX US	283.5	32.51083	-98.04417	20030616	9999	9999	160	0	0
GHCND:USC00415243	LIPAN TX US	283.5	32.51083	-98.04417	20030617	9999	9999	0	0	0
GHCND:USC00415243	LIPAN TX US	283.5	32.51083	-98.04417	20030618	9999	9999	0	0	0
GHCND:USC00415243	LIPAN TX US	283.5	32.51083	-98.04417	20030619	9999	9999	0	0	0
GHCND:USC00415243	LIPAN TX US	283.5	32.51083	-98.04417	20030620	9999	9999	0	0	0
GHCND:USC00415243	LIPAN TX US	283.5	32.51083	-98.04417	20030621	9999	9999	28	0	0
GHCND:USC00415243	LIPAN TX US	283.5	32.51083	-98.04417	20030622	9999	9999	84	0	0
GHCND:USC00415243	LIPAN TX US	283.5	32.51083	-98.04417	20030623	9999	9999	0	0	0
GHCND:USC00415243	LIPAN TX US	283.5	32.51083	-98.04417	20030624	9999	9999	0	0	0
GHCND:USC00415243	LIPAN TX US	283.5	32.51083	-98.04417	20030625	9999	9999	0	0	0
GHCND:USC00415243	LIPAN TX US	283.5	32.51083	-98.04417	20030626	9999	9999	0	0	0
GHCND:USC00415243	LIPAN TX US	283.5	32.51083	-98.04417	20030627	9999	9999	330	0	0
GHCND:USC00415243	LIPAN TX US	283.5	32.51083	-98.04417	20030628	9999	9999	0	0	0
GHCND:USC00415243	LIPAN TX US	283.5	32.51083	-98.04417	20030629	9999	9999	0	0	0
GHCND:USC00415243	LIPAN TX US	283.5	32.51083	-98.04417	20030630	9999	9999	0	0	0
GHCND:USC00415243	LIPAN TX US	283.5	32.51083	-98.04417	20030701	9999	9999	0	0	0
GHCND:USC00415243	LIPAN TX US	283.5	32.51083	-98.04417	20030702	9999	9999	0	0	0
GHCND:USC00415243	LIPAN TX US	283.5	32.51083	-98.04417	20030703	9999	9999	0	0	0
GHCND:USC00415243	LIPAN TX US	283.5	32.51083	-98.04417	20030704	9999	9999	0	0	0
GHCND:USC00415243	LIPAN TX US	283.5	32.51083	-98.04417	20030705	9999	9999	0	0	0
GHCND:USC00415243	LIPAN TX US	283.5	32.51083	-98.04417	20030706	9999	9999	0	0	0
GHCND:USC00415243	LIPAN TX US	283.5	32.51083	-98.04417	20030707	9999	9999	0	0	0
GHCND:USC00415243	LIPAN TX US	283.5	32.51083	-98.04417	20030708	9999	9999	0	0	0
GHCND:USC00415243	LIPAN TX US	283.5	32.51083	-98.04417	20030709	9999	9999	0	0	0
GHCND:USC00415243	LIPAN TX US	283.5	32.51083	-98.04417	20030710	9999	9999	0	0	0
GHCND:USC00415243	LIPAN TX US	283.5	32.51083	-98.04417	20030711	9999	9999	0	0	0
GHCND:USC00415243	LIPAN TX US	283.5	32.51083	-98.04417	20030712	9999	9999	0	0	0
GHCND:USC00415243	LIPAN TX US	283.5	32.51083	-98.04417	20030713	9999	9999	0	0	0
GHCND:USC00415243	LIPAN TX US	283.5	32.51083	-98.04417	20030714	9999	9999	0	0	0
GHCND:USC00415243	LIPAN TX US	283.5	32.51083	-98.04417	20030715	9999	9999	0	0	0
GHCND:USC00415243	LIPAN TX US	283.5	32.51083	-98.04417	20030716	9999	9999	0	0	0
GHCND:USC00415243	LIPAN TX US	283.5	32.51083	-98.04417	20030717	9999	9999	0	0	0
GHCND:USC00415243	LIPAN TX US	283.5	32.51083	-98.04417	20030718	9999	9999	0	0	0
GHCND:USC00415243	LIPAN TX US	283.5	32.51083	-98.04417	20030719	9999	9999	0	0	0
GHCND:USC00415243	LIPAN TX US	283.5	32.51083	-98.04417	20030720	9999	9999	0	0	0
GHCND:USC00415243	LIPAN TX US	283.5	32.51083	-98.04417	20030721	9999	9999	0	0	0

STATION	STATION_NAME	ELEVATION	LATITUDE	LONGITUDE	DATE	DAPR	MDPR	PRCP	SNOW	SNWD
GHCND:USC00415243	LIPAN TX US	283.5	32.51083	-98.04417	20030722	9999	9999	0	0	0
GHCND:USC00415243	LIPAN TX US	283.5	32.51083	-98.04417	20030723	9999	9999	0	0	0
GHCND:USC00415243	LIPAN TX US	283.5	32.51083	-98.04417	20030724	9999	9999	0	0	0
GHCND:USC00415243	LIPAN TX US	283.5	32.51083	-98.04417	20030725	9999	9999	0	0	0
GHCND:USC00415243	LIPAN TX US	283.5	32.51083	-98.04417	20030726	9999	9999	0	0	0
GHCND:USC00415243	LIPAN TX US	283.5	32.51083	-98.04417	20030727	9999	9999	0	0	0
GHCND:USC00415243	LIPAN TX US	283.5	32.51083	-98.04417	20030728	9999	9999	0	0	0
GHCND:USC00415243	LIPAN TX US	283.5	32.51083	-98.04417	20030729	9999	9999	0	0	0
GHCND:USC00415243	LIPAN TX US	283.5	32.51083	-98.04417	20030730	9999	9999	0	0	0
GHCND:USC00415243	LIPAN TX US	283.5	32.51083	-98.04417	20030731	9999	9999	102	0	0
GHCND:USC00415243	LIPAN TX US	283.5	32.51083	-98.04417	20030801	9999	9999	0	0	0
GHCND:USC00415243	LIPAN TX US	283.5	32.51083	-98.04417	20030802	9999	9999	0	0	0
GHCND:USC00415243	LIPAN TX US	283.5	32.51083	-98.04417	20030803	9999	9999	0	0	0
GHCND:USC00415243	LIPAN TX US	283.5	32.51083	-98.04417	20030804	9999	9999	0	0	0
GHCND:USC00415243	LIPAN TX US	283.5	32.51083	-98.04417	20030805	9999	9999	0	0	0
GHCND:USC00415243	LIPAN TX US	283.5	32.51083	-98.04417	20030806	9999	9999	0	0	0
GHCND:USC00415243	LIPAN TX US	283.5	32.51083	-98.04417	20030807	9999	9999	0	0	0
GHCND:USC00415243	LIPAN TX US	283.5	32.51083	-98.04417	20030808	9999	9999	0	0	0
GHCND:USC00415243	LIPAN TX US	283.5	32.51083	-98.04417	20030809	9999	9999	0	0	0
GHCND:USC00415243	LIPAN TX US	283.5	32.51083	-98.04417	20030810	9999	9999	0	0	0
GHCND:USC00415243	LIPAN TX US	283.5	32.51083	-98.04417	20030811	9999	9999	178	0	0
GHCND:USC00415243	LIPAN TX US	283.5	32.51083	-98.04417	20030812	9999	9999	0	0	0
GHCND:USC00415243	LIPAN TX US	283.5	32.51083	-98.04417	20030813	9999	9999	0	0	0
GHCND:USC00415243	LIPAN TX US	283.5	32.51083	-98.04417	20030814	9999	9999	0	0	0
GHCND:USC00415243	LIPAN TX US	283.5	32.51083	-98.04417	20030815	9999	9999	0	0	0
GHCND:USC00415243	LIPAN TX US	283.5	32.51083	-98.04417	20030816	9999	9999	0	0	0
GHCND:USC00415243	LIPAN TX US	283.5	32.51083	-98.04417	20030817	9999	9999	0	0	0
GHCND:USC00415243	LIPAN TX US	283.5	32.51083	-98.04417	20030818	9999	9999	0	0	0
GHCND:USC00415243	LIPAN TX US	283.5	32.51083	-98.04417	20030819	9999	9999	0	0	0
GHCND:USC00415243	LIPAN TX US	283.5	32.51083	-98.04417	20030820	9999	9999	0	0	0
GHCND:USC00415243	LIPAN TX US	283.5	32.51083	-98.04417	20030821	9999	9999	0	0	0
GHCND:USC00415243	LIPAN TX US	283.5	32.51083	-98.04417	20030822	9999	9999	0	0	0
GHCND:USC00415243	LIPAN TX US	283.5	32.51083	-98.04417	20030823	9999	9999	0	0	0
GHCND:USC00415243	LIPAN TX US	283.5	32.51083	-98.04417	20030824	9999	9999	0	0	0
GHCND:USC00415243	LIPAN TX US	283.5	32.51083	-98.04417	20030825	9999	9999	0	0	0
GHCND:USC00415243	LIPAN TX US	283.5	32.51083	-98.04417	20030826	9999	9999	0	0	0
GHCND:USC00415243	LIPAN TX US	283.5	32.51083	-98.04417	20030827	9999	9999	38	0	0
GHCND:USC00415243	LIPAN TX US	283.5	32.51083	-98.04417	20030828	9999	9999	0	0	0
GHCND:USC00415243	LIPAN TX US	283.5	32.51083	-98.04417	20030829	9999	9999	0	0	0
GHCND:USC00415243	LIPAN TX US	283.5	32.51083	-98.04417	20030830	9999	9999	178	0	0
GHCND:USC00415243	LIPAN TX US	283.5	32.51083	-98.04417	20030831	9999	9999	0	0	0

STATION	STATION_NAME	ELEVATION	LATITUDE	LONGITUDE	DATE	DAPR	MDPR	PRCP	SNOW	SNWD
GHCND:USC00415243	LIPAN TX US	283.5	32.51083	-98.04417	20030901	9999	9999	9999	0	0
GHCND:USC00415243	LIPAN TX US	283.5	32.51083	-98.04417	20030902	9999	9999	0	0	0
GHCND:USC00415243	LIPAN TX US	283.5	32.51083	-98.04417	20030903	9999	9999	0	0	0
GHCND:USC00415243	LIPAN TX US	283.5	32.51083	-98.04417	20030904	9999	9999	0	0	0
GHCND:USC00415243	LIPAN TX US	283.5	32.51083	-98.04417	20030905	9999	9999	0	0	0
GHCND:USC00415243	LIPAN TX US	283.5	32.51083	-98.04417	20030906	9999	9999	0	0	0
GHCND:USC00415243	LIPAN TX US	283.5	32.51083	-98.04417	20030907	9999	9999	0	0	0
GHCND:USC00415243	LIPAN TX US	283.5	32.51083	-98.04417	20030908	9999	9999	0	0	0
GHCND:USC00415243	LIPAN TX US	283.5	32.51083	-98.04417	20030909	9999	9999	0	0	0
GHCND:USC00415243	LIPAN TX US	283.5	32.51083	-98.04417	20030910	9999	9999	0	0	0
GHCND:USC00415243	LIPAN TX US	283.5	32.51083	-98.04417	20030911	9999	9999	0	0	0
GHCND:USC00415243	LIPAN TX US	283.5	32.51083	-98.04417	20030912	9999	9999	229	0	0
GHCND:USC00415243	LIPAN TX US	283.5	32.51083	-98.04417	20030913	9999	9999	203	0	0
GHCND:USC00415243	LIPAN TX US	283.5	32.51083	-98.04417	20030914	9999	9999	0	0	0
GHCND:USC00415243	LIPAN TX US	283.5	32.51083	-98.04417	20030915	9999	9999	0	0	0
GHCND:USC00415243	LIPAN TX US	283.5	32.51083	-98.04417	20030916	9999	9999	0	0	0
GHCND:USC00415243	LIPAN TX US	283.5	32.51083	-98.04417	20030917	9999	9999	0	0	0
GHCND:USC00415243	LIPAN TX US	283.5	32.51083	-98.04417	20030918	9999	9999	0	0	0
GHCND:USC00415243	LIPAN TX US	283.5	32.51083	-98.04417	20030919	9999	9999	457	0	0
GHCND:USC00415243	LIPAN TX US	283.5	32.51083	-98.04417	20030920	9999	9999	0	0	0
GHCND:USC00415243	LIPAN TX US	283.5	32.51083	-98.04417	20030921	9999	9999	0	0	0
GHCND:USC00415243	LIPAN TX US	283.5	32.51083	-98.04417	20030922	9999	9999	0	0	0
GHCND:USC00415243	LIPAN TX US	283.5	32.51083	-98.04417	20030923	9999	9999	0	0	0
GHCND:USC00415243	LIPAN TX US	283.5	32.51083	-98.04417	20030924	9999	9999	0	0	0
GHCND:USC00415243	LIPAN TX US	283.5	32.51083	-98.04417	20030925	9999	9999	0	0	0
GHCND:USC00415243	LIPAN TX US	283.5	32.51083	-98.04417	20030926	9999	9999	0	0	0
GHCND:USC00415243	LIPAN TX US	283.5	32.51083	-98.04417	20030927	9999	9999	0	0	0
GHCND:USC00415243	LIPAN TX US	283.5	32.51083	-98.04417	20030928	9999	9999	0	0	0
GHCND:USC00415243	LIPAN TX US	283.5	32.51083	-98.04417	20030929	9999	9999	0	0	0
GHCND:USC00415243	LIPAN TX US	283.5	32.51083	-98.04417	20030930	9999	9999	0	0	0
GHCND:USC00415243	LIPAN TX US	283.5	32.51083	-98.04417	20031001	9999	9999	0	0	0
GHCND:USC00415243	LIPAN TX US	283.5	32.51083	-98.04417	20031002	9999	9999	0	0	0
GHCND:USC00415243	LIPAN TX US	283.5	32.51083	-98.04417	20031003	9999	9999	0	0	0
GHCND:USC00415243	LIPAN TX US	283.5	32.51083	-98.04417	20031004	9999	9999	0	0	0
GHCND:USC00415243	LIPAN TX US	283.5	32.51083	-98.04417	20031005	9999	9999	0	0	0
GHCND:USC00415243	LIPAN TX US	283.5	32.51083	-98.04417	20031006	9999	9999	0	0	0
GHCND:USC00415243	LIPAN TX US	283.5	32.51083	-98.04417	20031007	9999	9999	0	0	0
GHCND:USC00415243	LIPAN TX US	283.5	32.51083	-98.04417	20031008	9999	9999	0	0	0
GHCND:USC00415243	LIPAN TX US	283.5	32.51083	-98.04417	20031009	9999	9999	132	0	0
GHCND:USC00415243	LIPAN TX US	283.5	32.51083	-98.04417	20031010	9999	9999	0	0	0
GHCND:USC00415243	LIPAN TX US	283.5	32.51083	-98.04417	20031011	9999	9999	0	0	0







STATION	STATION_NAME	ELEVATION	LATITUDE	LONGITUDE	DATE	DAPR	MDPR	PRCP	SNOW	SNWD
GHCND:USC00415243	LIPAN TX US	283.5	32.51083	-98.04417	20040102	9999	9999	0	0	0
GHCND:USC00415243	LIPAN TX US	283.5	32.51083	-98.04417	20040103	9999	9999	0	0	0
GHCND:USC00415243	LIPAN TX US	283.5	32.51083	-98.04417	20040104	9999	9999	0	0	0
GHCND:USC00415243	LIPAN TX US	283.5	32.51083	-98.04417	20040105	9999	9999	0	0	0
GHCND:USC00415243	LIPAN TX US	283.5	32.51083	-98.04417	20040106	9999	9999	0	0	0
GHCND:USC00415243	LIPAN TX US	283.5	32.51083	-98.04417	20040107	9999	9999	0	0	0
GHCND:USC00415243	LIPAN TX US	283.5	32.51083	-98.04417	20040108	9999	9999	0	0	0
GHCND:USC00415243	LIPAN TX US	283.5	32.51083	-98.04417	20040109	9999	9999	0	0	0
GHCND:USC00415243	LIPAN TX US	283.5	32.51083	-98.04417	20040110	9999	9999	0	0	0
GHCND:USC00415243	LIPAN TX US	283.5	32.51083	-98.04417	20040111	9999	9999	0	0	0
GHCND:USC00415243	LIPAN TX US	283.5	32.51083	-98.04417	20040112	9999	9999	0	0	0
GHCND:USC00415243	LIPAN TX US	283.5	32.51083	-98.04417	20040113	9999	9999	0	0	0
GHCND:USC00415243	LIPAN TX US	283.5	32.51083	-98.04417	20040114	9999	9999	0	0	0
GHCND:USC00415243	LIPAN TX US	283.5	32.51083	-98.04417	20040115	9999	9999	64	0	0
GHCND:USC00415243	LIPAN TX US	283.5	32.51083	-98.04417	20040116	9999	9999	0	0	0
GHCND:USC00415243	LIPAN TX US	283.5	32.51083	-98.04417	20040117	9999	9999	191	0	0
GHCND:USC00415243	LIPAN TX US	283.5	32.51083	-98.04417	20040118	9999	9999	0	0	0
GHCND:USC00415243	LIPAN TX US	283.5	32.51083	-98.04417	20040119	9999	9999	0	0	0
GHCND:USC00415243	LIPAN TX US	283.5	32.51083	-98.04417	20040120	9999	9999	0	0	0
GHCND:USC00415243	LIPAN TX US	283.5	32.51083	-98.04417	20040121	9999	9999	0	0	0
GHCND:USC00415243	LIPAN TX US	283.5	32.51083	-98.04417	20040122	9999	9999	0	0	0
GHCND:USC00415243	LIPAN TX US	283.5	32.51083	-98.04417	20040123	9999	9999	0	0	0
GHCND:USC00415243	LIPAN TX US	283.5	32.51083	-98.04417	20040124	9999	9999	20	0	0
GHCND:USC00415243	LIPAN TX US	283.5	32.51083	-98.04417	20040125	9999	9999	0	0	0
GHCND:USC00415243	LIPAN TX US	283.5	32.51083	-98.04417	20040126	9999	9999	0	0	0
GHCND:USC00415243	LIPAN TX US	283.5	32.51083	-98.04417	20040127	9999	9999	0	0	0
GHCND:USC00415243	LIPAN TX US	283.5	32.51083	-98.04417	20040128	9999	9999	0	0	0
GHCND:USC00415243	LIPAN TX US	283.5	32.51083	-98.04417	20040129	9999	9999	0	0	0
GHCND:USC00415243	LIPAN TX US	283.5	32.51083	-98.04417	20040130	9999	9999	0	0	0
GHCND:USC00415243	LIPAN TX US	283.5	32.51083	-98.04417	20040131	9999	9999	0	0	0
GHCND:USC00415243	LIPAN TX US	283.5	32.51083	-98.04417	20040201	9999	9999	102	0	0
GHCND:USC00415243	LIPAN TX US	283.5	32.51083	-98.04417	20040202	9999	9999	0	0	0
GHCND:USC00415243	LIPAN TX US	283.5	32.51083	-98.04417	20040203	9999	9999	0	0	0
GHCND:USC00415243	LIPAN TX US	283.5	32.51083	-98.04417	20040204	9999	9999	51	0	0
GHCND:USC00415243	LIPAN TX US	283.5	32.51083	-98.04417	20040205	9999	9999	0	0	0
GHCND:USC00415243	LIPAN TX US	283.5	32.51083	-98.04417	20040206	9999	9999	0	0	0
GHCND:USC00415243	LIPAN TX US	283.5	32.51083	-98.04417	20040207	9999	9999	0	0	0
GHCND:USC00415243	LIPAN TX US	283.5	32.51083	-98.04417	20040208	9999	9999	0	0	0
GHCND:USC00415243	LIPAN TX US	283.5	32.51083	-98.04417	20040209	9999	9999	0	0	0
GHCND:USC00415243	LIPAN TX US	283.5	32.51083	-98.04417	20040210	9999	9999	0	0	0
GHCND:USC00415243	LIPAN TX US	283.5	32.51083	-98.04417	20040211	9999	9999	76	0	0

STATION	STATION_NAME	ELEVATION	LATITUDE	LONGITUDE	DATE	DAPR	MDPR	PRCP	SNOW	SNWD
GHCND:USC00415243	LIPAN TX US	283.5	32.51083	-98.04417	20040212	9999	9999	0	0	0
GHCND:USC00415243	LIPAN TX US	283.5	32.51083	-98.04417	20040213	9999	9999	0	0	0
GHCND:USC00415243	LIPAN TX US	283.5	32.51083	-98.04417	20040214	9999	9999	51	0	0
GHCND:USC00415243	LIPAN TX US	283.5	32.51083	-98.04417	20040215	9999	9999	0	0	0
GHCND:USC00415243	LIPAN TX US	283.5	32.51083	-98.04417	20040216	9999	9999	0	0	0
GHCND:USC00415243	LIPAN TX US	283.5	32.51083	-98.04417	20040217	9999	9999	0	0	0
GHCND:USC00415243	LIPAN TX US	283.5	32.51083	-98.04417	20040218	9999	9999	0	0	0
GHCND:USC00415243	LIPAN TX US	283.5	32.51083	-98.04417	20040219	9999	9999	0	0	0
GHCND:USC00415243	LIPAN TX US	283.5	32.51083	-98.04417	20040220	9999	9999	0	0	0
GHCND:USC00415243	LIPAN TX US	283.5	32.51083	-98.04417	20040221	9999	9999	0	0	0
GHCND:USC00415243	LIPAN TX US	283.5	32.51083	-98.04417	20040222	9999	9999	0	0	0
GHCND:USC00415243	LIPAN TX US	283.5	32.51083	-98.04417	20040223	9999	9999	0	0	0
GHCND:USC00415243	LIPAN TX US	283.5	32.51083	-98.04417	20040224	9999	9999	9999	0	0
GHCND:USC00415243	LIPAN TX US	283.5	32.51083	-98.04417	20040225	2	635	9999	0	0
GHCND:USC00415243	LIPAN TX US	283.5	32.51083	-98.04417	20040226	9999	9999	0	0	0
GHCND:USC00415243	LIPAN TX US	283.5	32.51083	-98.04417	20040227	9999	9999	0	0	0
GHCND:USC00415243	LIPAN TX US	283.5	32.51083	-98.04417	20040228	9999	9999	0	0	0
GHCND:USC00415243	LIPAN TX US	283.5	32.51083	-98.04417	20040229	9999	9999	0	0	0
GHCND:USC00415243	LIPAN TX US	283.5	32.51083	-98.04417	20040301	9999	9999	0	0	0
GHCND:USC00415243	LIPAN TX US	283.5	32.51083	-98.04417	20040302	9999	9999	0	0	0
GHCND:USC00415243	LIPAN TX US	283.5	32.51083	-98.04417	20040303	9999	9999	203	0	0
GHCND:USC00415243	LIPAN TX US	283.5	32.51083	-98.04417	20040304	9999	9999	0	0	0
GHCND:USC00415243	LIPAN TX US	283.5	32.51083	-98.04417	20040305	9999	9999	0	0	0
GHCND:USC00415243	LIPAN TX US	283.5	32.51083	-98.04417	20040306	9999	9999	0	0	0
GHCND:USC00415243	LIPAN TX US	283.5	32.51083	-98.04417	20040307	9999	9999	0	0	0
GHCND:USC00415243	LIPAN TX US	283.5	32.51083	-98.04417	20040308	9999	9999	0	0	0
GHCND:USC00415243	LIPAN TX US	283.5	32.51083	-98.04417	20040309	9999	9999	0	0	0
GHCND:USC00415243	LIPAN TX US	283.5	32.51083	-98.04417	20040310	9999	9999	0	0	0
GHCND:USC00415243	LIPAN TX US	283.5	32.51083	-98.04417	20040311	9999	9999	0	0	0
GHCND:USC00415243	LIPAN TX US	283.5	32.51083	-98.04417	20040312	9999	9999	0	0	0
GHCND:USC00415243	LIPAN TX US	283.5	32.51083	-98.04417	20040313	9999	9999	0	0	0
GHCND:USC00415243	LIPAN TX US	283.5	32.51083	-98.04417	20040314	9999	9999	76	0	0
GHCND:USC00415243	LIPAN TX US	283.5	32.51083	-98.04417	20040315	9999	9999	0	0	0
GHCND:USC00415243	LIPAN TX US	283.5	32.51083	-98.04417	20040316	9999	9999	0	0	0
GHCND:USC00415243	LIPAN TX US	283.5	32.51083	-98.04417	20040317	9999	9999	0	0	0
GHCND:USC00415243	LIPAN TX US	283.5	32.51083	-98.04417	20040318	9999	9999	0	0	0
GHCND:USC00415243	LIPAN TX US	283.5	32.51083	-98.04417	20040319	9999	9999	0	0	0
GHCND:USC00415243	LIPAN TX US	283.5	32.51083	-98.04417	20040320	9999	9999	279	0	0
GHCND:USC00415243	LIPAN TX US	283.5	32.51083	-98.04417	20040321	9999	9999	0	0	0
GHCND:USC00415243	LIPAN TX US	283.5	32.51083	-98.04417	20040322	9999	9999	0	0	0
GHCND:USC00415243	LIPAN TX US	283.5	32.51083	-98.04417	20040323	9999	9999	0	0	0

STATION	STATION_NAME	ELEVATION	LATITUDE	LONGITUDE	DATE	DAPR	MDPR	PRCP	SNOW	SNWD
GHCND:USC00415243	LIPAN TX US	283.5	32.51083	-98.04417	20040324	9999	9999	0	0	0
GHCND:USC00415243	LIPAN TX US	283.5	32.51083	-98.04417	20040325	9999	9999	0	0	0
GHCND:USC00415243	LIPAN TX US	283.5	32.51083	-98.04417	20040326	9999	9999	0	0	0
GHCND:USC00415243	LIPAN TX US	283.5	32.51083	-98.04417	20040327	9999	9999	0	0	0
GHCND:USC00415243	LIPAN TX US	283.5	32.51083	-98.04417	20040328	9999	9999	0	0	0
GHCND:USC00415243	LIPAN TX US	283.5	32.51083	-98.04417	20040329	9999	9999	0	0	0
GHCND:USC00415243	LIPAN TX US	283.5	32.51083	-98.04417	20040330	9999	9999	0	0	0
GHCND:USC00415243	LIPAN TX US	283.5	32.51083	-98.04417	20040331	9999	9999	0	0	0
GHCND:USC00415243	LIPAN TX US	283.5	32.51083	-98.04417	20040401	9999	9999	0	0	0
GHCND:USC00415243	LIPAN TX US	283.5	32.51083	-98.04417	20040402	9999	9999	51	0	0
GHCND:USC00415243	LIPAN TX US	283.5	32.51083	-98.04417	20040403	9999	9999	0	0	0
GHCND:USC00415243	LIPAN TX US	283.5	32.51083	-98.04417	20040404	9999	9999	0	0	0
GHCND:USC00415243	LIPAN TX US	283.5	32.51083	-98.04417	20040405	9999	9999	0	0	0
GHCND:USC00415243	LIPAN TX US	283.5	32.51083	-98.04417	20040406	9999	9999	127	0	0
GHCND:USC00415243	LIPAN TX US	283.5	32.51083	-98.04417	20040407	9999	9999	0	0	0
GHCND:USC00415243	LIPAN TX US	283.5	32.51083	-98.04417	20040408	9999	9999	0	0	0
GHCND:USC00415243	LIPAN TX US	283.5	32.51083	-98.04417	20040409	9999	9999	0	0	0
GHCND:USC00415243	LIPAN TX US	283.5	32.51083	-98.04417	20040410	9999	9999	0	0	0
GHCND:USC00415243	LIPAN TX US	283.5	32.51083	-98.04417	20040411	9999	9999	0	0	0
GHCND:USC00415243	LIPAN TX US	283.5	32.51083	-98.04417	20040412	9999	9999	0	0	0
GHCND:USC00415243	LIPAN TX US	283.5	32.51083	-98.04417	20040413	9999	9999	0	0	0
GHCND:USC00415243	LIPAN TX US	283.5	32.51083	-98.04417	20040414	9999	9999	0	0	0
GHCND:USC00415243	LIPAN TX US	283.5	32.51083	-98.04417	20040415	9999	9999	0	0	0
GHCND:USC00415243	LIPAN TX US	283.5	32.51083	-98.04417	20040416	9999	9999	0	0	0
GHCND:USC00415243	LIPAN TX US	283.5	32.51083	-98.04417	20040417	9999	9999	0	0	0
GHCND:USC00415243	LIPAN TX US	283.5	32.51083	-98.04417	20040418	9999	9999	0	0	0
GHCND:USC00415243	LIPAN TX US	283.5	32.51083	-98.04417	20040419	9999	9999	0	0	0
GHCND:USC00415243	LIPAN TX US	283.5	32.51083	-98.04417	20040420	9999	9999	0	0	0
GHCND:USC00415243	LIPAN TX US	283.5	32.51083	-98.04417	20040421	9999	9999	0	0	0
GHCND:USC00415243	LIPAN TX US	283.5	32.51083	-98.04417	20040422	9999	9999	0	0	0
GHCND:USC00415243	LIPAN TX US	283.5	32.51083	-98.04417	20040423	9999	9999	432	0	0
GHCND:USC00415243	LIPAN TX US	283.5	32.51083	-98.04417	20040424	9999	9999	0	0	0
GHCND:USC00415243	LIPAN TX US	283.5	32.51083	-98.04417	20040425	9999	9999	51	0	0
GHCND:USC00415243	LIPAN TX US	283.5	32.51083	-98.04417	20040426	9999	9999	0	0	0
GHCND:USC00415243	LIPAN TX US	283.5	32.51083	-98.04417	20040427	9999	9999	0	0	0
GHCND:USC00415243	LIPAN TX US	283.5	32.51083	-98.04417	20040428	9999	9999	0	0	0
GHCND:USC00415243	LIPAN TX US	283.5	32.51083	-98.04417	20040429	9999	9999	0	0	0
GHCND:USC00415243	LIPAN TX US	283.5	32.51083	-98.04417	20040430	9999	9999	0	0	0
GHCND:USC00415243	LIPAN TX US	283.5	32.51083	-98.04417	20040501	9999	9999	457	0	0
GHCND:USC00415243	LIPAN TX US	283.5	32.51083	-98.04417	20040502	9999	9999	0	0	0
GHCND:USC00415243	LIPAN TX US	283.5	32.51083	-98.04417	20040503	9999	9999	0	0	0

STATION	STATION_NAME	ELEVATION	LATITUDE	LONGITUDE	DATE	DAPR	MDPR	PRCP	SNOW	SNWD
GHCND:USC00415243	LIPAN TX US	283.5	32.51083	-98.04417	20040504	9999	9999	0	0	0
GHCND:USC00415243	LIPAN TX US	283.5	32.51083	-98.04417	20040505	9999	9999	0	0	0
GHCND:USC00415243	LIPAN TX US	283.5	32.51083	-98.04417	20040506	9999	9999	0	0	0
GHCND:USC00415243	LIPAN TX US	283.5	32.51083	-98.04417	20040507	9999	9999	0	0	0
GHCND:USC00415243	LIPAN TX US	283.5	32.51083	-98.04417	20040508	9999	9999	0	0	0
GHCND:USC00415243	LIPAN TX US	283.5	32.51083	-98.04417	20040509	9999	9999	0	0	0
GHCND:USC00415243	LIPAN TX US	283.5	32.51083	-98.04417	20040510	9999	9999	0	0	0
GHCND:USC00415243	LIPAN TX US	283.5	32.51083	-98.04417	20040511	9999	9999	0	0	0
GHCND:USC00415243	LIPAN TX US	283.5	32.51083	-98.04417	20040512	9999	9999	0	0	0
GHCND:USC00415243	LIPAN TX US	283.5	32.51083	-98.04417	20040513	9999	9999	0	0	0
GHCND:USC00415243	LIPAN TX US	283.5	32.51083	-98.04417	20040514	9999	9999	0	0	0
GHCND:USC00415243	LIPAN TX US	283.5	32.51083	-98.04417	20040515	9999	9999	0	0	0
GHCND:USC00415243	LIPAN TX US	283.5	32.51083	-98.04417	20040516	9999	9999	0	0	0
GHCND:USC00415243	LIPAN TX US	283.5	32.51083	-98.04417	20040517	9999	9999	0	0	0
GHCND:USC00415243	LIPAN TX US	283.5	32.51083	-98.04417	20040518	9999	9999	0	0	0
GHCND:USC00415243	LIPAN TX US	283.5	32.51083	-98.04417	20040519	9999	9999	0	0	0
GHCND:USC00415243	LIPAN TX US	283.5	32.51083	-98.04417	20040520	9999	9999	0	0	0
GHCND:USC00415243	LIPAN TX US	283.5	32.51083	-98.04417	20040521	9999	9999	0	0	0
GHCND:USC00415243	LIPAN TX US	283.5	32.51083	-98.04417	20040522	9999	9999	0	0	0
GHCND:USC00415243	LIPAN TX US	283.5	32.51083	-98.04417	20040523	9999	9999	0	0	0
GHCND:USC00415243	LIPAN TX US	283.5	32.51083	-98.04417	20040524	9999	9999	0	0	0
GHCND:USC00415243	LIPAN TX US	283.5	32.51083	-98.04417	20040525	9999	9999	0	0	0
GHCND:USC00415243	LIPAN TX US	283.5	32.51083	-98.04417	20040526	9999	9999	0	0	0
GHCND:USC00415243	LIPAN TX US	283.5	32.51083	-98.04417	20040527	9999	9999	305	0	0
GHCND:USC00415243	LIPAN TX US	283.5	32.51083	-98.04417	20040528	9999	9999	9999	0	0
GHCND:USC00415243	LIPAN TX US	283.5	32.51083	-98.04417	20040529	9999	9999	0	0	0
GHCND:USC00415243	LIPAN TX US	283.5	32.51083	-98.04417	20040530	9999	9999	0	0	0
GHCND:USC00415243	LIPAN TX US	283.5	32.51083	-98.04417	20040531	9999	9999	127	0	0
GHCND:USC00415243	LIPAN TX US	283.5	32.51083	-98.04417	20040601	9999	9999	9999	0	0
GHCND:USC00415243	LIPAN TX US	283.5	32.51083	-98.04417	20040602	9999	9999	330	0	0
GHCND:USC00415243	LIPAN TX US	283.5	32.51083	-98.04417	20040603	9999	9999	9999	0	0
GHCND:USC00415243	LIPAN TX US	283.5	32.51083	-98.04417	20040604	9999	9999	9999	0	0
GHCND:USC00415243	LIPAN TX US	283.5	32.51083	-98.04417	20040605	9999	9999	9999	0	0
GHCND:USC00415243	LIPAN TX US	283.5	32.51083	-98.04417	20040606	9999	9999	9999	0	0
GHCND:USC00415243	LIPAN TX US	283.5	32.51083	-98.04417	20040607	9999	9999	9999	0	0
GHCND:USC00415243	LIPAN TX US	283.5	32.51083	-98.04417	20040608	9999	9999	610	0	0
GHCND:USC00415243	LIPAN TX US	283.5	32.51083	-98.04417	20040609	9999	9999	229	0	0
GHCND:USC00415243	LIPAN TX US	283.5	32.51083	-98.04417	20040610	9999	9999	9999	0	0
GHCND:USC00415243	LIPAN TX US	283.5	32.51083	-98.04417	20040611	9999	9999	0	0	0
GHCND:USC00415243	LIPAN TX US	283.5	32.51083	-98.04417	20040612	9999	9999	0	0	0
GHCND:USC00415243	LIPAN TX US	283.5	32.51083	-98.04417	20040613	9999	9999	0	0	0





STATION	STATION_NAME	ELEVATION	LATITUDE	LONGITUDE	DATE	DAPR	MDPR	PRCP	SNOW	SNWD
GHCND:USC00415243	LIPAN TX US	283.5	32.51083	-98.04417	20040904	9999	9999	0	0	0
GHCND:USC00415243	LIPAN TX US	283.5	32.51083	-98.04417	20040905	9999	9999	0	0	0
GHCND:USC00415243	LIPAN TX US	283.5	32.51083	-98.04417	20040906	9999	9999	0	0	0
GHCND:USC00415243	LIPAN TX US	283.5	32.51083	-98.04417	20040907	9999	9999	0	0	0
GHCND:USC00415243	LIPAN TX US	283.5	32.51083	-98.04417	20040908	9999	9999	0	0	0
GHCND:USC00415243	LIPAN TX US	283.5	32.51083	-98.04417	20040909	9999	9999	0	0	0
GHCND:USC00415243	LIPAN TX US	283.5	32.51083	-98.04417	20040910	9999	9999	0	0	0
GHCND:USC00415243	LIPAN TX US	283.5	32.51083	-98.04417	20040911	9999	9999	0	0	0
GHCND:USC00415243	LIPAN TX US	283.5	32.51083	-98.04417	20040912	9999	9999	0	0	0
GHCND:USC00415243	LIPAN TX US	283.5	32.51083	-98.04417	20040913	9999	9999	0	0	0
GHCND:USC00415243	LIPAN TX US	283.5	32.51083	-98.04417	20040914	9999	9999	140	0	0
GHCND:USC00415243	LIPAN TX US	283.5	32.51083	-98.04417	20040915	9999	9999	0	0	0
GHCND:USC00415243	LIPAN TX US	283.5	32.51083	-98.04417	20040916	9999	9999	0	0	0
GHCND:USC00415243	LIPAN TX US	283.5	32.51083	-98.04417	20040917	9999	9999	0	0	0
GHCND:USC00415243	LIPAN TX US	283.5	32.51083	-98.04417	20040918	9999	9999	0	0	0
GHCND:USC00415243	LIPAN TX US	283.5	32.51083	-98.04417	20040919	9999	9999	0	0	0
GHCND:USC00415243	LIPAN TX US	283.5	32.51083	-98.04417	20040920	9999	9999	0	0	0
GHCND:USC00415243	LIPAN TX US	283.5	32.51083	-98.04417	20040921	9999	9999	0	0	0
GHCND:USC00415243	LIPAN TX US	283.5	32.51083	-98.04417	20040922	9999	9999	0	0	0
GHCND:USC00415243	LIPAN TX US	283.5	32.51083	-98.04417	20040923	9999	9999	0	0	0
GHCND:USC00415243	LIPAN TX US	283.5	32.51083	-98.04417	20040924	9999	9999	0	0	0
GHCND:USC00415243	LIPAN TX US	283.5	32.51083	-98.04417	20040925	9999	9999	0	0	0
GHCND:USC00415243	LIPAN TX US	283.5	32.51083	-98.04417	20040926	9999	9999	0	0	0
GHCND:USC00415243	LIPAN TX US	283.5	32.51083	-98.04417	20040927	9999	9999	0	0	0
GHCND:USC00415243	LIPAN TX US	283.5	32.51083	-98.04417	20040928	9999	9999	0	0	0
GHCND:USC00415243	LIPAN TX US	283.5	32.51083	-98.04417	20040929	9999	9999	0	0	0
GHCND:USC00415243	LIPAN TX US	283.5	32.51083	-98.04417	20040930	9999	9999	0	0	0
GHCND:USC00415243	LIPAN TX US	283.5	32.51083	-98.04417	20041001	9999	9999	191	0	0
GHCND:USC00415243	LIPAN TX US	283.5	32.51083	-98.04417	20041002	9999	9999	0	0	0
GHCND:USC00415243	LIPAN TX US	283.5	32.51083	-98.04417	20041003	9999	9999	64	0	0
GHCND:USC00415243	LIPAN TX US	283.5	32.51083	-98.04417	20041004	9999	9999	381	0	0
GHCND:USC00415243	LIPAN TX US	283.5	32.51083	-98.04417	20041005	9999	9999	0	0	0
GHCND:USC00415243	LIPAN TX US	283.5	32.51083	-98.04417	20041006	9999	9999	0	0	0
GHCND:USC00415243	LIPAN TX US	283.5	32.51083	-98.04417	20041007	9999	9999	0	0	0
GHCND:USC00415243	LIPAN TX US	283.5	32.51083	-98.04417	20041008	9999	9999	0	0	0
GHCND:USC00415243	LIPAN TX US	283.5	32.51083	-98.04417	20041009	9999	9999	0	0	0
GHCND:USC00415243	LIPAN TX US	283.5	32.51083	-98.04417	20041010	9999	9999	51	0	0
GHCND:USC00415243	LIPAN TX US	283.5	32.51083	-98.04417	20041011	9999	9999	0	0	0
GHCND:USC00415243	LIPAN TX US	283.5	32.51083	-98.04417	20041012	9999	9999	0	0	0
GHCND:USC00415243	LIPAN TX US	283.5	32.51083	-98.04417	20041013	9999	9999	0	0	0
GHCND:USC00415243	LIPAN TX US	283.5	32.51083	-98.04417	20041014	9999	9999	0	0	0



STATION	STATION_NAME	ELEVATION	LATITUDE	LONGITUDE	DATE	DAPR	MDPR	PRCP	SNOW	SNWD
GHCND:USC00415243	LIPAN TX US	283.5	32.51083	-98.04417	20041015	9999	9999	0	0	0
GHCND:USC00415243	LIPAN TX US	283.5	32.51083	-98.04417	20041016	9999	9999	0	0	0
GHCND:USC00415243	LIPAN TX US	283.5	32.51083	-98.04417	20041017	9999	9999	0	0	0
GHCND:USC00415243	LIPAN TX US	283.5	32.51083	-98.04417	20041018	9999	9999	0	0	0
GHCND:USC00415243	LIPAN TX US	283.5	32.51083	-98.04417	20041019	9999	9999	0	0	0
GHCND:USC00415243	LIPAN TX US	283.5	32.51083	-98.04417	20041020	9999	9999	0	0	0
GHCND:USC00415243	LIPAN TX US	283.5	32.51083	-98.04417	20041021	9999	9999	0	0	0
GHCND:USC00415243	LIPAN TX US	283.5	32.51083	-98.04417	20041022	9999	9999	76	0	0
GHCND:USC00415243	LIPAN TX US	283.5	32.51083	-98.04417	20041023	9999	9999	0	0	0
GHCND:USC00415243	LIPAN TX US	283.5	32.51083	-98.04417	20041024	9999	9999	0	0	0
GHCND:USC00415243	LIPAN TX US	283.5	32.51083	-98.04417	20041025	9999	9999	0	0	0
GHCND:USC00415243	LIPAN TX US	283.5	32.51083	-98.04417	20041026	9999	9999	0	0	0
GHCND:USC00415243	LIPAN TX US	283.5	32.51083	-98.04417	20041027	9999	9999	0	0	0
GHCND:USC00415243	LIPAN TX US	283.5	32.51083	-98.04417	20041028	9999	9999	0	0	0
GHCND:USC00415243	LIPAN TX US	283.5	32.51083	-98.04417	20041029	9999	9999	0	0	0
GHCND:USC00415243	LIPAN TX US	283.5	32.51083	-98.04417	20041030	9999	9999	229	0	0
GHCND:USC00415243	LIPAN TX US	283.5	32.51083	-98.04417	20041031	9999	9999	152	0	0
GHCND:USC00415243	LIPAN TX US	283.5	32.51083	-98.04417	20041101	9999	9999	0	0	0
GHCND:USC00415243	LIPAN TX US	283.5	32.51083	-98.04417	20041102	9999	9999	229	0	0
GHCND:USC00415243	LIPAN TX US	283.5	32.51083	-98.04417	20041103	9999	9999	0	0	0
GHCND:USC00415243	LIPAN TX US	283.5	32.51083	-98.04417	20041104	9999	9999	0	0	0
GHCND:USC00415243	LIPAN TX US	283.5	32.51083	-98.04417	20041105	9999	9999	0	0	0
GHCND:USC00415243	LIPAN TX US	283.5	32.51083	-98.04417	20041106	9999	9999	0	0	0
GHCND:USC00415243	LIPAN TX US	283.5	32.51083	-98.04417	20041107	9999	9999	0	0	0
GHCND:USC00415243	LIPAN TX US	283.5	32.51083	-98.04417	20041108	9999	9999	0	0	0
GHCND:USC00415243	LIPAN TX US	283.5	32.51083	-98.04417	20041109	9999	9999	0	0	0
GHCND:USC00415243	LIPAN TX US	283.5	32.51083	-98.04417	20041110	9999	9999	0	0	0
GHCND:USC00415243	LIPAN TX US	283.5	32.51083	-98.04417	20041111	9999	9999	0	0	0
GHCND:USC00415243	LIPAN TX US	283.5	32.51083	-98.04417	20041112	9999	9999	0	0	0
GHCND:USC00415243	LIPAN TX US	283.5	32.51083	-98.04417	20041113	9999	9999	89	0	0
GHCND:USC00415243	LIPAN TX US	283.5	32.51083	-98.04417	20041114	9999	9999	0	0	0
GHCND:USC00415243	LIPAN TX US	283.5	32.51083	-98.04417	20041115	9999	9999	457	0	0
GHCND:USC00415243	LIPAN TX US	283.5	32.51083	-98.04417	20041116	9999	9999	0	0	0
GHCND:USC00415243	LIPAN TX US	283.5	32.51083	-98.04417	20041117	9999	9999	318	0	0
GHCND:USC00415243	LIPAN TX US	283.5	32.51083	-98.04417	20041118	9999	9999	0	0	0
GHCND:USC00415243	LIPAN TX US	283.5	32.51083	-98.04417	20041119	9999	9999	0	0	0
GHCND:USC00415243	LIPAN TX US	283.5	32.51083	-98.04417	20041120	9999	9999	292	0	0
GHCND:USC00415243	LIPAN TX US	283.5	32.51083	-98.04417	20041121	9999	9999	178	0	0
GHCND:USC00415243	LIPAN TX US	283.5	32.51083	-98.04417	20041122	9999	9999	0	0	0
GHCND:USC00415243	LIPAN TX US	283.5	32.51083	-98.04417	20041123	9999	9999	0	0	0
GHCND:USC00415243	LIPAN TX US	283.5	32.51083	-98.04417	20041124	9999	9999	0	0	0

STATION	STATION_NAME	ELEVATION	LATITUDE	LONGITUDE	DATE	DAPR	MDPR	PRCP	SNOW	SNWD
GHCND:USC00415243	LIPAN TX US	283.5	32.51083	-98.04417	20041125	9999	9999	0	0	0
GHCND:USC00415243	LIPAN TX US	283.5	32.51083	-98.04417	20041126	9999	9999	0	0	0
GHCND:USC00415243	LIPAN TX US	283.5	32.51083	-98.04417	20041127	9999	9999	0	0	0
GHCND:USC00415243	LIPAN TX US	283.5	32.51083	-98.04417	20041128	9999	9999	0	0	0
GHCND:USC00415243	LIPAN TX US	283.5	32.51083	-98.04417	20041129	9999	9999	191	0	0
GHCND:USC00415243	LIPAN TX US	283.5	32.51083	-98.04417	20041130	9999	9999	0	0	0
GHCND:USC00415243	LIPAN TX US	283.5	32.51083	-98.04417	20041201	9999	9999	0	0	0
GHCND:USC00415243	LIPAN TX US	283.5	32.51083	-98.04417	20041202	9999	9999	0	0	0
GHCND:USC00415243	LIPAN TX US	283.5	32.51083	-98.04417	20041203	9999	9999	0	0	0
GHCND:USC00415243	LIPAN TX US	283.5	32.51083	-98.04417	20041204	9999	9999	0	0	0
GHCND:USC00415243	LIPAN TX US	283.5	32.51083	-98.04417	20041205	9999	9999	0	0	0
GHCND:USC00415243	LIPAN TX US	283.5	32.51083	-98.04417	20041206	9999	9999	127	0	0
GHCND:USC00415243	LIPAN TX US	283.5	32.51083	-98.04417	20041207	9999	9999	0	0	0
GHCND:USC00415243	LIPAN TX US	283.5	32.51083	-98.04417	20041208	9999	9999	0	0	0
GHCND:USC00415243	LIPAN TX US	283.5	32.51083	-98.04417	20041209	9999	9999	0	0	0
GHCND:USC00415243	LIPAN TX US	283.5	32.51083	-98.04417	20041210	9999	9999	0	0	0
GHCND:USC00415243	LIPAN TX US	283.5	32.51083	-98.04417	20041211	9999	9999	0	0	0
GHCND:USC00415243	LIPAN TX US	283.5	32.51083	-98.04417	20041212	9999	9999	0	0	0
GHCND:USC00415243	LIPAN TX US	283.5	32.51083	-98.04417	20041213	9999	9999	0	0	0
GHCND:USC00415243	LIPAN TX US	283.5	32.51083	-98.04417	20041214	9999	9999	0	0	0
GHCND:USC00415243	LIPAN TX US	283.5	32.51083	-98.04417	20041215	9999	9999	0	0	0
GHCND:USC00415243	LIPAN TX US	283.5	32.51083	-98.04417	20041216	9999	9999	0	0	0
GHCND:USC00415243	LIPAN TX US	283.5	32.51083	-98.04417	20041217	9999	9999	0	0	0
GHCND:USC00415243	LIPAN TX US	283.5	32.51083	-98.04417	20041218	9999	9999	0	0	0
GHCND:USC00415243	LIPAN TX US	283.5	32.51083	-98.04417	20041219	9999	9999	0	0	0
GHCND:USC00415243	LIPAN TX US	283.5	32.51083	-98.04417	20041220	9999	9999	0	0	0
GHCND:USC00415243	LIPAN TX US	283.5	32.51083	-98.04417	20041221	9999	9999	0	0	0
GHCND:USC00415243	LIPAN TX US	283.5	32.51083	-98.04417	20041222	9999	9999	0	0	0
GHCND:USC00415243	LIPAN TX US	283.5	32.51083	-98.04417	20041223	9999	9999	0	0	0
GHCND:USC00415243	LIPAN TX US	283.5	32.51083	-98.04417	20041224	9999	9999	0	0	0
GHCND:USC00415243	LIPAN TX US	283.5	32.51083	-98.04417	20041225	9999	9999	0	0	0
GHCND:USC00415243	LIPAN TX US	283.5	32.51083	-98.04417	20041226	9999	9999	0	0	0
GHCND:USC00415243	LIPAN TX US	283.5	32.51083	-98.04417	20041227	9999	9999	0	0	0
GHCND:USC00415243	LIPAN TX US	283.5	32.51083	-98.04417	20041228	9999	9999	0	0	0
GHCND:USC00415243	LIPAN TX US	283.5	32.51083	-98.04417	20041229	9999	9999	0	0	0
GHCND:USC00415243	LIPAN TX US	283.5	32.51083	-98.04417	20041230	9999	9999	0	0	0
GHCND:USC00415243	LIPAN TX US	283.5	32.51083	-98.04417	20041231	9999	9999	0	0	0
GHCND:USC00415243	LIPAN TX US	283.5	32.51083	-98.04417	20050201	9999	9999	0	0	9999
GHCND:USC00415243	LIPAN TX US	283.5	32.51083	-98.04417	20050202	9999	9999	0	0	0
GHCND:USC00415243	LIPAN TX US	283.5	32.51083	-98.04417	20050203	9999	9999	0	0	0
GHCND:USC00415243	LIPAN TX US	283.5	32.51083	-98.04417	20050204	9999	9999	0	0	0





STATION	STATION_NAME	ELEVATION	LATITUDE	LONGITUDE	DATE	DAPR	MDPR	PRCP	SNOW	SNWD
GHCND:USC00415243	LIPAN TX US	283.5	32.51083	-98.04417	20050428	9999	9999	0	0	0
GHCND:USC00415243	LIPAN TX US	283.5	32.51083	-98.04417	20050429	9999	9999	0	0	0
GHCND:USC00415243	LIPAN TX US	283.5	32.51083	-98.04417	20050430	9999	9999	0	0	0
GHCND:USC00415243	LIPAN TX US	301.1	32.56833	-98.08194	20070501	9999	9999	9999	0	0
GHCND:USC00415243	LIPAN TX US	301.1	32.56833	-98.08194	20070502	9999	9999	9999	0	0
GHCND:USC00415243	LIPAN TX US	301.1	32.56833	-98.08194	20070503	9999	9999	9999	0	0
GHCND:USC00415243	LIPAN TX US	301.1	32.56833	-98.08194	20070504	9999	9999	9999	0	0
GHCND:USC00415243	LIPAN TX US	301.1	32.56833	-98.08194	20070505	9999	9999	0	0	0
GHCND:USC00415243	LIPAN TX US	301.1	32.56833	-98.08194	20070506	9999	9999	8	0	0
GHCND:USC00415243	LIPAN TX US	301.1	32.56833	-98.08194	20070507	9999	9999	0	0	0
GHCND:USC00415243	LIPAN TX US	301.1	32.56833	-98.08194	20070508	9999	9999	13	0	0
GHCND:USC00415243	LIPAN TX US	301.1	32.56833	-98.08194	20070509	9999	9999	51	0	0
GHCND:USC00415243	LIPAN TX US	301.1	32.56833	-98.08194	20070510	9999	9999	15	0	0
GHCND:USC00415243	LIPAN TX US	301.1	32.56833	-98.08194	20070511	9999	9999	135	0	0
GHCND:USC00415243	LIPAN TX US	301.1	32.56833	-98.08194	20070512	9999	9999	0	0	0
GHCND:USC00415243	LIPAN TX US	301.1	32.56833	-98.08194	20070513	9999	9999	15	0	0
GHCND:USC00415243	LIPAN TX US	301.1	32.56833	-98.08194	20070514	9999	9999	0	0	0
GHCND:USC00415243	LIPAN TX US	301.1	32.56833	-98.08194	20070515	9999	9999	33	0	0
GHCND:USC00415243	LIPAN TX US	301.1	32.56833	-98.08194	20070516	9999	9999	56	0	0
GHCND:USC00415243	LIPAN TX US	301.1	32.56833	-98.08194	20070517	9999	9999	0	0	0
GHCND:USC00415243	LIPAN TX US	301.1	32.56833	-98.08194	20070518	9999	9999	0	0	0
GHCND:USC00415243	LIPAN TX US	301.1	32.56833	-98.08194	20070519	9999	9999	0	0	0
GHCND:USC00415243	LIPAN TX US	301.1	32.56833	-98.08194	20070520	9999	9999	0	0	0
GHCND:USC00415243	LIPAN TX US	301.1	32.56833	-98.08194	20070521	9999	9999	0	0	0
GHCND:USC00415243	LIPAN TX US	301.1	32.56833	-98.08194	20070522	9999	9999	0	0	0
GHCND:USC00415243	LIPAN TX US	301.1	32.56833	-98.08194	20070523	9999	9999	0	0	0
GHCND:USC00415243	LIPAN TX US	301.1	32.56833	-98.08194	20070524	9999	9999	0	0	0
GHCND:USC00415243	LIPAN TX US	301.1	32.56833	-98.08194	20070525	9999	9999	150	0	0
GHCND:USC00415243	LIPAN TX US	301.1	32.56833	-98.08194	20070526	9999	9999	262	0	0
GHCND:USC00415243	LIPAN TX US	301.1	32.56833	-98.08194	20070527	9999	9999	0	0	0
GHCND:USC00415243	LIPAN TX US	301.1	32.56833	-98.08194	20070528	9999	9999	0	0	0
GHCND:USC00415243	LIPAN TX US	301.1	32.56833	-98.08194	20070529	9999	9999	51	0	0
GHCND:USC00415243	LIPAN TX US	301.1	32.56833	-98.08194	20070530	9999	9999	445	0	0
GHCND:USC00415243	LIPAN TX US	301.1	32.56833	-98.08194	20070531	9999	9999	20	0	0
GHCND:USC00415243	LIPAN TX US	301.1	32.56833	-98.08194	20070601	9999	9999	0	0	0
GHCND:USC00415243	LIPAN TX US	301.1	32.56833	-98.08194	20070602	9999	9999	208	0	0
GHCND:USC00415243	LIPAN TX US	301.1	32.56833	-98.08194	20070603	9999	9999	0	0	0
GHCND:USC00415243	LIPAN TX US	301.1	32.56833	-98.08194	20070604	9999	9999	124	0	0
GHCND:USC00415243	LIPAN TX US	301.1	32.56833	-98.08194	20070605	9999	9999	0	0	0
GHCND:USC00415243	LIPAN TX US	301.1	32.56833	-98.08194	20070606	9999	9999	0	0	0
GHCND:USC00415243	LIPAN TX US	301.1	32.56833	-98.08194	20070607	9999	9999	0	0	0

STATION	STATION_NAME	ELEVATION	LATITUDE	LONGITUDE	DATE	DAPR	MDPR	PRCP	SNOW	SNWD
GHCND:USC00415243	LIPAN TX US	301.1	32.56833	-98.08194	20070608	9999	9999	0	0	0
GHCND:USC00415243	LIPAN TX US	301.1	32.56833	-98.08194	20070609	9999	9999	0	0	0
GHCND:USC00415243	LIPAN TX US	301.1	32.56833	-98.08194	20070610	9999	9999	0	0	0
GHCND:USC00415243	LIPAN TX US	301.1	32.56833	-98.08194	20070611	9999	9999	0	0	0
GHCND:USC00415243	LIPAN TX US	301.1	32.56833	-98.08194	20070612	9999	9999	0	0	0
GHCND:USC00415243	LIPAN TX US	301.1	32.56833	-98.08194	20070613	9999	9999	0	0	0
GHCND:USC00415243	LIPAN TX US	301.1	32.56833	-98.08194	20070614	9999	9999	25	0	0
GHCND:USC00415243	LIPAN TX US	301.1	32.56833	-98.08194	20070615	9999	9999	826	0	0
GHCND:USC00415243	LIPAN TX US	301.1	32.56833	-98.08194	20070616	9999	9999	660	0	0
GHCND:USC00415243	LIPAN TX US	301.1	32.56833	-98.08194	20070617	9999	9999	498	0	0
GHCND:USC00415243	LIPAN TX US	301.1	32.56833	-98.08194	20070618	9999	9999	91	0	0
GHCND:USC00415243	LIPAN TX US	301.1	32.56833	-98.08194	20070619	9999	9999	0	0	0
GHCND:USC00415243	LIPAN TX US	301.1	32.56833	-98.08194	20070620	9999	9999	71	0	0
GHCND:USC00415243	LIPAN TX US	301.1	32.56833	-98.08194	20070621	9999	9999	0	0	0
GHCND:USC00415243	LIPAN TX US	301.1	32.56833	-98.08194	20070622	9999	9999	0	0	0
GHCND:USC00415243	LIPAN TX US	301.1	32.56833	-98.08194	20070623	9999	9999	0	0	0
GHCND:USC00415243	LIPAN TX US	301.1	32.56833	-98.08194	20070624	9999	9999	0	0	0
GHCND:USC00415243	LIPAN TX US	301.1	32.56833	-98.08194	20070625	9999	9999	0	0	0
GHCND:USC00415243	LIPAN TX US	301.1	32.56833	-98.08194	20070626	9999	9999	46	0	0
GHCND:USC00415243	LIPAN TX US	301.1	32.56833	-98.08194	20070627	9999	9999	493	0	0
GHCND:USC00415243	LIPAN TX US	301.1	32.56833	-98.08194	20070628	9999	9999	81	0	0
GHCND:USC00415243	LIPAN TX US	301.1	32.56833	-98.08194	20070629	9999	9999	18	0	0
GHCND:USC00415243	LIPAN TX US	301.1	32.56833	-98.08194	20070630	9999	9999	94	0	0
GHCND:USC00415243	LIPAN TX US	301.1	32.56833	-98.08194	20070701	9999	9999	0	0	0
GHCND:USC00415243	LIPAN TX US	301.1	32.56833	-98.08194	20070702	9999	9999	112	0	0
GHCND:USC00415243	LIPAN TX US	301.1	32.56833	-98.08194	20070703	9999	9999	23	0	0
GHCND:USC00415243	LIPAN TX US	301.1	32.56833	-98.08194	20070704	9999	9999	18	0	0
GHCND:USC00415243	LIPAN TX US	301.1	32.56833	-98.08194	20070705	9999	9999	0	0	0
GHCND:USC00415243	LIPAN TX US	301.1	32.56833	-98.08194	20070706	9999	9999	15	0	0
GHCND:USC00415243	LIPAN TX US	301.1	32.56833	-98.08194	20070707	9999	9999	0	0	0
GHCND:USC00415243	LIPAN TX US	301.1	32.56833	-98.08194	20070708	9999	9999	0	0	0
GHCND:USC00415243	LIPAN TX US	301.1	32.56833	-98.08194	20070709	9999	9999	0	0	0
GHCND:USC00415243	LIPAN TX US	301.1	32.56833	-98.08194	20070710	9999	9999	0	0	0
GHCND:USC00415243	LIPAN TX US	301.1	32.56833	-98.08194	20070711	9999	9999	0	0	0
GHCND:USC00415243	LIPAN TX US	301.1	32.56833	-98.08194	20070712	9999	9999	0	0	0
GHCND:USC00415243	LIPAN TX US	301.1	32.56833	-98.08194	20070713	9999	9999	0	0	0
GHCND:USC00415243	LIPAN TX US	301.1	32.56833	-98.08194	20070714	9999	9999	8	0	0
GHCND:USC00415243	LIPAN TX US	301.1	32.56833	-98.08194	20070715	9999	9999	0	0	0
GHCND:USC00415243	LIPAN TX US	301.1	32.56833	-98.08194	20070716	9999	9999	0	0	0
GHCND:USC00415243	LIPAN TX US	301.1	32.56833	-98.08194	20070717	9999	9999	0	0	0
GHCND:USC00415243	LIPAN TX US	301.1	32.56833	-98.08194	20070718	9999	9999	0	0	0

STATION	STATION_NAME	ELEVATION	LATITUDE	LONGITUDE	DATE	DAPR	MDPR	PRCP	SNOW	SNWD
GHCND:USC00415243	LIPAN TX US	301.1	32.56833	-98.08194	20070719	9999	9999	0	0	0
GHCND:USC00415243	LIPAN TX US	301.1	32.56833	-98.08194	20070720	9999	9999	0	0	0
GHCND:USC00415243	LIPAN TX US	301.1	32.56833	-98.08194	20070721	9999	9999	127	0	0
GHCND:USC00415243	LIPAN TX US	301.1	32.56833	-98.08194	20070722	9999	9999	0	0	0
GHCND:USC00415243	LIPAN TX US	301.1	32.56833	-98.08194	20070723	9999	9999	0	0	0
GHCND:USC00415243	LIPAN TX US	301.1	32.56833	-98.08194	20070724	9999	9999	140	0	0
GHCND:USC00415243	LIPAN TX US	301.1	32.56833	-98.08194	20070725	9999	9999	0	0	0
GHCND:USC00415243	LIPAN TX US	301.1	32.56833	-98.08194	20070726	9999	9999	0	0	0
GHCND:USC00415243	LIPAN TX US	301.1	32.56833	-98.08194	20070727	9999	9999	290	0	0
GHCND:USC00415243	LIPAN TX US	301.1	32.56833	-98.08194	20070728	9999	9999	0	0	0
GHCND:USC00415243	LIPAN TX US	301.1	32.56833	-98.08194	20070729	9999	9999	0	0	0
GHCND:USC00415243	LIPAN TX US	301.1	32.56833	-98.08194	20070730	9999	9999	0	0	0
GHCND:USC00415243	LIPAN TX US	301.1	32.56833	-98.08194	20070731	9999	9999	0	0	0
GHCND:USC00415243	LIPAN TX US	301.1	32.56833	-98.08194	20070801	9999	9999	0	0	0
GHCND:USC00415243	LIPAN TX US	301.1	32.56833	-98.08194	20070802	9999	9999	0	0	0
GHCND:USC00415243	LIPAN TX US	301.1	32.56833	-98.08194	20070803	9999	9999	117	0	0
GHCND:USC00415243	LIPAN TX US	301.1	32.56833	-98.08194	20070804	9999	9999	0	0	0
GHCND:USC00415243	LIPAN TX US	301.1	32.56833	-98.08194	20070805	9999	9999	0	0	0
GHCND:USC00415243	LIPAN TX US	301.1	32.56833	-98.08194	20070806	9999	9999	0	0	0
GHCND:USC00415243	LIPAN TX US	301.1	32.56833	-98.08194	20070807	9999	9999	0	0	0
GHCND:USC00415243	LIPAN TX US	301.1	32.56833	-98.08194	20070808	9999	9999	0	0	0
GHCND:USC00415243	LIPAN TX US	301.1	32.56833	-98.08194	20070809	9999	9999	0	0	0
GHCND:USC00415243	LIPAN TX US	301.1	32.56833	-98.08194	20070810	9999	9999	0	0	0
GHCND:USC00415243	LIPAN TX US	301.1	32.56833	-98.08194	20070811	9999	9999	0	0	0
GHCND:USC00415243	LIPAN TX US	301.1	32.56833	-98.08194	20070812	9999	9999	0	0	0
GHCND:USC00415243	LIPAN TX US	301.1	32.56833	-98.08194	20070813	9999	9999	0	0	0
GHCND:USC00415243	LIPAN TX US	301.1	32.56833	-98.08194	20070814	9999	9999	0	0	0
GHCND:USC00415243	LIPAN TX US	301.1	32.56833	-98.08194	20070815	9999	9999	0	0	0
GHCND:USC00415243	LIPAN TX US	301.1	32.56833	-98.08194	20070816	9999	9999	0	0	0
GHCND:USC00415243	LIPAN TX US	301.1	32.56833	-98.08194	20070817	9999	9999	0	0	0
GHCND:USC00415243	LIPAN TX US	301.1	32.56833	-98.08194	20070818	9999	9999	236	0	0
GHCND:USC00415243	LIPAN TX US	301.1	32.56833	-98.08194	20070819	9999	9999	0	0	0
GHCND:USC00415243	LIPAN TX US	301.1	32.56833	-98.08194	20070820	9999	9999	0	0	0
GHCND:USC00415243	LIPAN TX US	301.1	32.56833	-98.08194	20070821	9999	9999	0	0	0
GHCND:USC00415243	LIPAN TX US	301.1	32.56833	-98.08194	20070822	9999	9999	0	0	0
GHCND:USC00415243	LIPAN TX US	301.1	32.56833	-98.08194	20070823	9999	9999	0	0	0
GHCND:USC00415243	LIPAN TX US	301.1	32.56833	-98.08194	20070824	9999	9999	0	0	0
GHCND:USC00415243	LIPAN TX US	301.1	32.56833	-98.08194	20070825	9999	9999	0	0	0
GHCND:USC00415243	LIPAN TX US	301.1	32.56833	-98.08194	20070826	9999	9999	0	0	0
GHCND:USC00415243	LIPAN TX US	301.1	32.56833	-98.08194	20070827	9999	9999	0	0	0
GHCND:USC00415243	LIPAN TX US	301.1	32.56833	-98.08194	20070828	9999	9999	33	0	0

STATION	STATION_NAME	ELEVATION	LATITUDE	LONGITUDE	DATE	DAPR	MDPR	PRCP	SNOW	SNWD
GHCND:USC00415243	LIPAN TX US	301.1	32.56833	-98.08194	20070829	9999	9999	0	0	0
GHCND:USC00415243	LIPAN TX US	301.1	32.56833	-98.08194	20070830	9999	9999	8	0	0
GHCND:USC00415243	LIPAN TX US	301.1	32.56833	-98.08194	20070831	9999	9999	0	0	0
GHCND:USC00415243	LIPAN TX US	301.1	32.56833	-98.08194	20070901	9999	9999	0	0	0
GHCND:USC00415243	LIPAN TX US	301.1	32.56833	-98.08194	20070902	9999	9999	0	0	0
GHCND:USC00415243	LIPAN TX US	301.1	32.56833	-98.08194	20070903	9999	9999	58	0	0
GHCND:USC00415243	LIPAN TX US	301.1	32.56833	-98.08194	20070904	9999	9999	8	0	0
GHCND:USC00415243	LIPAN TX US	301.1	32.56833	-98.08194	20070905	9999	9999	257	0	0
GHCND:USC00415243	LIPAN TX US	301.1	32.56833	-98.08194	20070906	9999	9999	0	0	0
GHCND:USC00415243	LIPAN TX US	301.1	32.56833	-98.08194	20070907	9999	9999	0	0	0
GHCND:USC00415243	LIPAN TX US	301.1	32.56833	-98.08194	20070908	9999	9999	0	0	0
GHCND:USC00415243	LIPAN TX US	301.1	32.56833	-98.08194	20070909	9999	9999	0	0	0
GHCND:USC00415243	LIPAN TX US	301.1	32.56833	-98.08194	20070910	9999	9999	5	0	0
GHCND:USC00415243	LIPAN TX US	301.1	32.56833	-98.08194	20070911	9999	9999	259	0	0
GHCND:USC00415243	LIPAN TX US	301.1	32.56833	-98.08194	20070912	9999	9999	0	0	0
GHCND:USC00415243	LIPAN TX US	301.1	32.56833	-98.08194	20070913	9999	9999	0	0	0
GHCND:USC00415243	LIPAN TX US	301.1	32.56833	-98.08194	20070914	9999	9999	0	0	0
GHCND:USC00415243	LIPAN TX US	301.1	32.56833	-98.08194	20070915	9999	9999	0	0	0
GHCND:USC00415243	LIPAN TX US	301.1	32.56833	-98.08194	20070916	9999	9999	0	0	0
GHCND:USC00415243	LIPAN TX US	301.1	32.56833	-98.08194	20070917	9999	9999	0	0	0
GHCND:USC00415243	LIPAN TX US	301.1	32.56833	-98.08194	20070918	9999	9999	0	0	0
GHCND:USC00415243	LIPAN TX US	301.1	32.56833	-98.08194	20070919	9999	9999	61	0	0
GHCND:USC00415243	LIPAN TX US	301.1	32.56833	-98.08194	20070920	9999	9999	0	0	0
GHCND:USC00415243	LIPAN TX US	301.1	32.56833	-98.08194	20070921	9999	9999	0	0	0
GHCND:USC00415243	LIPAN TX US	301.1	32.56833	-98.08194	20070922	9999	9999	0	0	0
GHCND:USC00415243	LIPAN TX US	301.1	32.56833	-98.08194	20070923	9999	9999	0	0	0
GHCND:USC00415243	LIPAN TX US	301.1	32.56833	-98.08194	20070924	9999	9999	0	0	0
GHCND:USC00415243	LIPAN TX US	301.1	32.56833	-98.08194	20070925	9999	9999	0	0	0
GHCND:USC00415243	LIPAN TX US	301.1	32.56833	-98.08194	20070926	9999	9999	0	0	0
GHCND:USC00415243	LIPAN TX US	301.1	32.56833	-98.08194	20070927	9999	9999	0	0	0
GHCND:USC00415243	LIPAN TX US	301.1	32.56833	-98.08194	20070928	9999	9999	0	0	0
GHCND:USC00415243	LIPAN TX US	301.1	32.56833	-98.08194	20070929	9999	9999	0	0	0
GHCND:USC00415243	LIPAN TX US	301.1	32.56833	-98.08194	20070930	9999	9999	0	0	0
GHCND:USC00415243	LIPAN TX US	301.1	32.56833	-98.08194	20071001	9999	9999	0	0	0
GHCND:USC00415243	LIPAN TX US	301.1	32.56833	-98.08194	20071002	9999	9999	0	0	0
GHCND:USC00415243	LIPAN TX US	301.1	32.56833	-98.08194	20071003	9999	9999	0	0	0
GHCND:USC00415243	LIPAN TX US	301.1	32.56833	-98.08194	20071004	9999	9999	0	0	0
GHCND:USC00415243	LIPAN TX US	301.1	32.56833	-98.08194	20071005	9999	9999	0	0	0
GHCND:USC00415243	LIPAN TX US	301.1	32.56833	-98.08194	20071006	9999	9999	0	0	0
GHCND:USC00415243	LIPAN TX US	301.1	32.56833	-98.08194	20071007	9999	9999	0	0	0
GHCND:USC00415243	LIPAN TX US	301.1	32.56833	-98.08194	20071008	9999	9999	0	0	0



STATION	STATION_NAME	ELEVATION	LATITUDE	LONGITUDE	DATE	DAPR	MDPR	PRCP	SNOW	SNWD
GHCND:USC00415243	LIPAN TX US	301.1	32.56833	-98.08194	20071009	9999	9999	0	0	0
GHCND:USC00415243	LIPAN TX US	301.1	32.56833	-98.08194	20071010	9999	9999	0	0	0
GHCND:USC00415243	LIPAN TX US	301.1	32.56833	-98.08194	20071011	9999	9999	0	0	0
GHCND:USC00415243	LIPAN TX US	301.1	32.56833	-98.08194	20071012	9999	9999	0	0	0
GHCND:USC00415243	LIPAN TX US	301.1	32.56833	-98.08194	20071013	9999	9999	0	0	0
GHCND:USC00415243	LIPAN TX US	301.1	32.56833	-98.08194	20071014	9999	9999	0	0	0
GHCND:USC00415243	LIPAN TX US	301.1	32.56833	-98.08194	20071015	9999	9999	33	0	0
GHCND:USC00415243	LIPAN TX US	301.1	32.56833	-98.08194	20071016	9999	9999	56	0	0
GHCND:USC00415243	LIPAN TX US	301.1	32.56833	-98.08194	20071017	9999	9999	0	0	0
GHCND:USC00415243	LIPAN TX US	301.1	32.56833	-98.08194	20071018	9999	9999	0	0	0
GHCND:USC00415243	LIPAN TX US	301.1	32.56833	-98.08194	20071019	9999	9999	0	0	0
GHCND:USC00415243	LIPAN TX US	301.1	32.56833	-98.08194	20071020	9999	9999	0	0	0
GHCND:USC00415243	LIPAN TX US	301.1	32.56833	-98.08194	20071021	9999	9999	0	0	0
GHCND:USC00415243	LIPAN TX US	301.1	32.56833	-98.08194	20071022	9999	9999	155	0	0
GHCND:USC00415243	LIPAN TX US	301.1	32.56833	-98.08194	20071023	9999	9999	8	0	0
GHCND:USC00415243	LIPAN TX US	301.1	32.56833	-98.08194	20071024	9999	9999	0	0	0
GHCND:USC00415243	LIPAN TX US	301.1	32.56833	-98.08194	20071025	9999	9999	0	0	0
GHCND:USC00415243	LIPAN TX US	301.1	32.56833	-98.08194	20071026	9999	9999	0	0	0
GHCND:USC00415243	LIPAN TX US	301.1	32.56833	-98.08194	20071027	9999	9999	0	0	0
GHCND:USC00415243	LIPAN TX US	301.1	32.56833	-98.08194	20071028	9999	9999	0	0	0
GHCND:USC00415243	LIPAN TX US	301.1	32.56833	-98.08194	20071029	9999	9999	0	0	0
GHCND:USC00415243	LIPAN TX US	301.1	32.56833	-98.08194	20071030	9999	9999	0	0	0
GHCND:USC00415243	LIPAN TX US	301.1	32.56833	-98.08194	20071031	9999	9999	0	0	0
GHCND:USC00415243	LIPAN TX US	301.1	32.56833	-98.08194	20071101	9999	9999	0	0	0
GHCND:USC00415243	LIPAN TX US	301.1	32.56833	-98.08194	20071102	9999	9999	0	0	0
GHCND:USC00415243	LIPAN TX US	301.1	32.56833	-98.08194	20071103	9999	9999	0	0	0
GHCND:USC00415243	LIPAN TX US	301.1	32.56833	-98.08194	20071104	9999	9999	0	0	0
GHCND:USC00415243	LIPAN TX US	301.1	32.56833	-98.08194	20071105	9999	9999	0	0	0
GHCND:USC00415243	LIPAN TX US	301.1	32.56833	-98.08194	20071106	9999	9999	0	0	0
GHCND:USC00415243	LIPAN TX US	301.1	32.56833	-98.08194	20071107	9999	9999	0	0	0
GHCND:USC00415243	LIPAN TX US	301.1	32.56833	-98.08194	20071108	9999	9999	0	0	0
GHCND:USC00415243	LIPAN TX US	301.1	32.56833	-98.08194	20071109	9999	9999	0	0	0
GHCND:USC00415243	LIPAN TX US	301.1	32.56833	-98.08194	20071110	9999	9999	0	0	0
GHCND:USC00415243	LIPAN TX US	301.1	32.56833	-98.08194	20071111	9999	9999	0	0	0
GHCND:USC00415243	LIPAN TX US	301.1	32.56833	-98.08194	20071112	9999	9999	0	0	0
GHCND:USC00415243	LIPAN TX US	301.1	32.56833	-98.08194	20071113	9999	9999	0	0	0
GHCND:USC00415243	LIPAN TX US	301.1	32.56833	-98.08194	20071114	9999	9999	0	0	0
GHCND:USC00415243	LIPAN TX US	301.1	32.56833	-98.08194	20071115	9999	9999	0	0	0
GHCND:USC00415243	LIPAN TX US	301.1	32.56833	-98.08194	20071116	9999	9999	0	0	0
GHCND:USC00415243	LIPAN TX US	301.1	32.56833	-98.08194	20071117	9999	9999	0	0	0
GHCND:USC00415243	LIPAN TX US	301.1	32.56833	-98.08194	20071118	9999	9999	0	0	0

STATION	STATION_NAME	ELEVATION	LATITUDE	LONGITUDE	DATE	DAPR	MDPR	PRCP	SNOW	SNWD
GHCND:USC00415243	LIPAN TX US	301.1	32.56833	-98.08194	20071119	9999	9999	0	0	0
GHCND:USC00415243	LIPAN TX US	301.1	32.56833	-98.08194	20071120	9999	9999	0	0	0
GHCND:USC00415243	LIPAN TX US	301.1	32.56833	-98.08194	20071121	9999	9999	0	0	0
GHCND:USC00415243	LIPAN TX US	301.1	32.56833	-98.08194	20071122	9999	9999	0	0	0
GHCND:USC00415243	LIPAN TX US	301.1	32.56833	-98.08194	20071123	9999	9999	25	0	0
GHCND:USC00415243	LIPAN TX US	301.1	32.56833	-98.08194	20071124	9999	9999	53	0	0
GHCND:USC00415243	LIPAN TX US	301.1	32.56833	-98.08194	20071125	9999	9999	363	0	0
GHCND:USC00415243	LIPAN TX US	301.1	32.56833	-98.08194	20071126	9999	9999	0	0	0
GHCND:USC00415243	LIPAN TX US	301.1	32.56833	-98.08194	20071127	9999	9999	0	0	0
GHCND:USC00415243	LIPAN TX US	301.1	32.56833	-98.08194	20071128	9999	9999	0	0	0
GHCND:USC00415243	LIPAN TX US	301.1	32.56833	-98.08194	20071129	9999	9999	0	0	0
GHCND:USC00415243	LIPAN TX US	301.1	32.56833	-98.08194	20071130	9999	9999	0	0	0
GHCND:USC00415243	LIPAN TX US	301.1	32.56833	-98.08194	20071201	9999	9999	0	0	0
GHCND:USC00415243	LIPAN TX US	301.1	32.56833	-98.08194	20071202	9999	9999	8	0	0
GHCND:USC00415243	LIPAN TX US	301.1	32.56833	-98.08194	20071203	9999	9999	0	0	0
GHCND:USC00415243	LIPAN TX US	301.1	32.56833	-98.08194	20071204	9999	9999	0	0	0
GHCND:USC00415243	LIPAN TX US	301.1	32.56833	-98.08194	20071205	9999	9999	0	0	0
GHCND:USC00415243	LIPAN TX US	301.1	32.56833	-98.08194	20071206	9999	9999	0	0	0
GHCND:USC00415243	LIPAN TX US	301.1	32.56833	-98.08194	20071207	9999	9999	0	0	0
GHCND:USC00415243	LIPAN TX US	301.1	32.56833	-98.08194	20071208	9999	9999	0	0	0
GHCND:USC00415243	LIPAN TX US	301.1	32.56833	-98.08194	20071209	9999	9999	0	0	0
GHCND:USC00415243	LIPAN TX US	301.1	32.56833	-98.08194	20071210	9999	9999	8	0	0
GHCND:USC00415243	LIPAN TX US	301.1	32.56833	-98.08194	20071211	9999	9999	15	0	0
GHCND:USC00415243	LIPAN TX US	301.1	32.56833	-98.08194	20071212	9999	9999	76	0	0
GHCND:USC00415243	LIPAN TX US	301.1	32.56833	-98.08194	20071213	9999	9999	71	0	0
GHCND:USC00415243	LIPAN TX US	301.1	32.56833	-98.08194	20071214	9999	9999	0	0	0
GHCND:USC00415243	LIPAN TX US	301.1	32.56833	-98.08194	20071215	9999	9999	10	0	0
GHCND:USC00415243	LIPAN TX US	301.1	32.56833	-98.08194	20071216	9999	9999	0	0	0
GHCND:USC00415243	LIPAN TX US	301.1	32.56833	-98.08194	20071217	9999	9999	0	0	0
GHCND:USC00415243	LIPAN TX US	301.1	32.56833	-98.08194	20071218	9999	9999	0	0	0
GHCND:USC00415243	LIPAN TX US	301.1	32.56833	-98.08194	20071219	9999	9999	0	0	0
GHCND:USC00415243	LIPAN TX US	301.1	32.56833	-98.08194	20071220	9999	9999	0	0	0
GHCND:USC00415243	LIPAN TX US	301.1	32.56833	-98.08194	20071221	9999	9999	0	0	0
GHCND:USC00415243	LIPAN TX US	301.1	32.56833	-98.08194	20071222	9999	9999	0	0	0
GHCND:USC00415243	LIPAN TX US	301.1	32.56833	-98.08194	20071223	9999	9999	0	0	0
GHCND:USC00415243	LIPAN TX US	301.1	32.56833	-98.08194	20071224	9999	9999	0	0	0
GHCND:USC00415243	LIPAN TX US	301.1	32.56833	-98.08194	20071225	9999	9999	0	0	0
GHCND:USC00415243	LIPAN TX US	301.1	32.56833	-98.08194	20071226	9999	9999	10	0	0
GHCND:USC00415243	LIPAN TX US	301.1	32.56833	-98.08194	20071227	9999	9999	0	0	0
GHCND:USC00415243	LIPAN TX US	301.1	32.56833	-98.08194	20071228	9999	9999	0	0	0
GHCND:USC00415243	LIPAN TX US	301.1	32.56833	-98.08194	20071229	9999	9999	0	0	0



STATION	STATION_NAME	ELEVATION	LATITUDE	LONGITUDE	DATE	DAPR	MDPR	PRCP	SNOW	SNWD
GHCND:USC00415243	LIPAN TX US	301.1	32.56833	-98.08194	20080209	9999	9999	0	0	0
GHCND:USC00415243	LIPAN TX US	301.1	32.56833	-98.08194	20080210	9999	9999	0	0	0
GHCND:USC00415243	LIPAN TX US	301.1	32.56833	-98.08194	20080211	9999	9999	0	0	0
GHCND:USC00415243	LIPAN TX US	301.1	32.56833	-98.08194	20080212	9999	9999	46	0	0
GHCND:USC00415243	LIPAN TX US	301.1	32.56833	-98.08194	20080213	9999	9999	0	0	0
GHCND:USC00415243	LIPAN TX US	301.1	32.56833	-98.08194	20080214	9999	9999	0	0	0
GHCND:USC00415243	LIPAN TX US	301.1	32.56833	-98.08194	20080215	9999	9999	0	0	0
GHCND:USC00415243	LIPAN TX US	301.1	32.56833	-98.08194	20080216	9999	9999	279	0	0
GHCND:USC00415243	LIPAN TX US	301.1	32.56833	-98.08194	20080217	9999	9999	56	0	0
GHCND:USC00415243	LIPAN TX US	301.1	32.56833	-98.08194	20080218	9999	9999	0	0	0
GHCND:USC00415243	LIPAN TX US	301.1	32.56833	-98.08194	20080219	9999	9999	0	0	0
GHCND:USC00415243	LIPAN TX US	301.1	32.56833	-98.08194	20080220	9999	9999	0	0	0
GHCND:USC00415243	LIPAN TX US	301.1	32.56833	-98.08194	20080221	9999	9999	0	0	0
GHCND:USC00415243	LIPAN TX US	301.1	32.56833	-98.08194	20080222	9999	9999	0	0	0
GHCND:USC00415243	LIPAN TX US	301.1	32.56833	-98.08194	20080223	9999	9999	0	0	0
GHCND:USC00415243	LIPAN TX US	301.1	32.56833	-98.08194	20080224	9999	9999	0	0	0
GHCND:USC00415243	LIPAN TX US	301.1	32.56833	-98.08194	20080225	9999	9999	0	0	0
GHCND:USC00415243	LIPAN TX US	301.1	32.56833	-98.08194	20080226	9999	9999	0	0	0
GHCND:USC00415243	LIPAN TX US	301.1	32.56833	-98.08194	20080227	9999	9999	0	0	0
GHCND:USC00415243	LIPAN TX US	301.1	32.56833	-98.08194	20080228	9999	9999	0	0	0
GHCND:USC00415243	LIPAN TX US	301.1	32.56833	-98.08194	20080229	9999	9999	0	0	0
GHCND:USC00415243	LIPAN TX US	301.1	32.56833	-98.08194	20080301	9999	9999	0	0	0
GHCND:USC00415243	LIPAN TX US	301.1	32.56833	-98.08194	20080302	9999	9999	0	0	0
GHCND:USC00415243	LIPAN TX US	301.1	32.56833	-98.08194	20080303	9999	9999	315	0	0
GHCND:USC00415243	LIPAN TX US	301.1	32.56833	-98.08194	20080304	9999	9999	41	0	0
GHCND:USC00415243	LIPAN TX US	301.1	32.56833	-98.08194	20080305	9999	9999	0	0	0
GHCND:USC00415243	LIPAN TX US	301.1	32.56833	-98.08194	20080306	9999	9999	0	0	0
GHCND:USC00415243	LIPAN TX US	301.1	32.56833	-98.08194	20080307	9999	9999	211	0	0
GHCND:USC00415243	LIPAN TX US	301.1	32.56833	-98.08194	20080308	9999	9999	0	0	0
GHCND:USC00415243	LIPAN TX US	301.1	32.56833	-98.08194	20080309	9999	9999	0	0	0
GHCND:USC00415243	LIPAN TX US	301.1	32.56833	-98.08194	20080310	9999	9999	61	0	0
GHCND:USC00415243	LIPAN TX US	301.1	32.56833	-98.08194	20080311	9999	9999	0	0	0
GHCND:USC00415243	LIPAN TX US	301.1	32.56833	-98.08194	20080312	9999	9999	0	0	0
GHCND:USC00415243	LIPAN TX US	301.1	32.56833	-98.08194	20080313	9999	9999	0	0	0
GHCND:USC00415243	LIPAN TX US	301.1	32.56833	-98.08194	20080314	9999	9999	0	0	0
GHCND:USC00415243	LIPAN TX US	301.1	32.56833	-98.08194	20080315	9999	9999	0	0	0
GHCND:USC00415243	LIPAN TX US	301.1	32.56833	-98.08194	20080316	9999	9999	0	0	0
GHCND:USC00415243	LIPAN TX US	301.1	32.56833	-98.08194	20080317	9999	9999	0	0	0
GHCND:USC00415243	LIPAN TX US	301.1	32.56833	-98.08194	20080318	9999	9999	325	0	0
GHCND:USC00415243	LIPAN TX US	301.1	32.56833	-98.08194	20080319	9999	9999	305	0	0
GHCND:USC00415243	LIPAN TX US	301.1	32.56833	-98.08194	20080320	9999	9999	0	0	0

STATION	STATION_NAME	ELEVATION	LATITUDE	LONGITUDE	DATE	DAPR	MDPR	PRCP	SNOW	SNWD
GHCND:USC00415243	LIPAN TX US	301.1	32.56833	-98.08194	20080321	9999	9999	0	0	0
GHCND:USC00415243	LIPAN TX US	301.1	32.56833	-98.08194	20080322	9999	9999	0	0	0
GHCND:USC00415243	LIPAN TX US	301.1	32.56833	-98.08194	20080323	9999	9999	0	0	0
GHCND:USC00415243	LIPAN TX US	301.1	32.56833	-98.08194	20080324	9999	9999	0	0	0
GHCND:USC00415243	LIPAN TX US	301.1	32.56833	-98.08194	20080325	9999	9999	0	0	0
GHCND:USC00415243	LIPAN TX US	301.1	32.56833	-98.08194	20080326	9999	9999	0	0	0
GHCND:USC00415243	LIPAN TX US	301.1	32.56833	-98.08194	20080327	9999	9999	0	0	0
GHCND:USC00415243	LIPAN TX US	301.1	32.56833	-98.08194	20080328	9999	9999	0	0	0
GHCND:USC00415243	LIPAN TX US	301.1	32.56833	-98.08194	20080329	9999	9999	0	0	0
GHCND:USC00415243	LIPAN TX US	301.1	32.56833	-98.08194	20080330	9999	9999	0	0	0
GHCND:USC00415243	LIPAN TX US	301.1	32.56833	-98.08194	20080331	9999	9999	0	0	0
GHCND:USC00415243	LIPAN TX US	301.1	32.56833	-98.08194	20080401	9999	9999	0	0	0
GHCND:USC00415243	LIPAN TX US	301.1	32.56833	-98.08194	20080402	9999	9999	0	0	0
GHCND:USC00415243	LIPAN TX US	301.1	32.56833	-98.08194	20080403	9999	9999	0	0	0
GHCND:USC00415243	LIPAN TX US	301.1	32.56833	-98.08194	20080404	9999	9999	36	0	0
GHCND:USC00415243	LIPAN TX US	301.1	32.56833	-98.08194	20080405	9999	9999	0	0	0
GHCND:USC00415243	LIPAN TX US	301.1	32.56833	-98.08194	20080406	9999	9999	0	0	0
GHCND:USC00415243	LIPAN TX US	301.1	32.56833	-98.08194	20080407	9999	9999	0	0	0
GHCND:USC00415243	LIPAN TX US	301.1	32.56833	-98.08194	20080408	9999	9999	0	0	0
GHCND:USC00415243	LIPAN TX US	301.1	32.56833	-98.08194	20080409	9999	9999	282	0	0
GHCND:USC00415243	LIPAN TX US	301.1	32.56833	-98.08194	20080410	9999	9999	241	0	0
GHCND:USC00415243	LIPAN TX US	301.1	32.56833	-98.08194	20080411	9999	9999	0	0	0
GHCND:USC00415243	LIPAN TX US	301.1	32.56833	-98.08194	20080412	9999	9999	0	0	0
GHCND:USC00415243	LIPAN TX US	301.1	32.56833	-98.08194	20080413	9999	9999	0	0	0
GHCND:USC00415243	LIPAN TX US	301.1	32.56833	-98.08194	20080414	9999	9999	0	0	0
GHCND:USC00415243	LIPAN TX US	301.1	32.56833	-98.08194	20080415	9999	9999	0	0	0
GHCND:USC00415243	LIPAN TX US	301.1	32.56833	-98.08194	20080416	9999	9999	0	0	0
GHCND:USC00415243	LIPAN TX US	301.1	32.56833	-98.08194	20080417	9999	9999	0	0	0
GHCND:USC00415243	LIPAN TX US	301.1	32.56833	-98.08194	20080418	9999	9999	104	0	0
GHCND:USC00415243	LIPAN TX US	301.1	32.56833	-98.08194	20080419	9999	9999	0	0	0
GHCND:USC00415243	LIPAN TX US	301.1	32.56833	-98.08194	20080420	9999	9999	0	0	0
GHCND:USC00415243	LIPAN TX US	301.1	32.56833	-98.08194	20080421	9999	9999	0	0	0
GHCND:USC00415243	LIPAN TX US	301.1	32.56833	-98.08194	20080422	9999	9999	0	0	0
GHCND:USC00415243	LIPAN TX US	301.1	32.56833	-98.08194	20080423	9999	9999	0	0	0
GHCND:USC00415243	LIPAN TX US	301.1	32.56833	-98.08194	20080424	9999	9999	851	0	0
GHCND:USC00415243	LIPAN TX US	301.1	32.56833	-98.08194	20080425	9999	9999	0	0	0
GHCND:USC00415243	LIPAN TX US	301.1	32.56833	-98.08194	20080426	9999	9999	0	0	0
GHCND:USC00415243	LIPAN TX US	301.1	32.56833	-98.08194	20080427	9999	9999	81	0	0
GHCND:USC00415243	LIPAN TX US	301.1	32.56833	-98.08194	20080428	9999	9999	0	0	0
GHCND:USC00415243	LIPAN TX US	301.1	32.56833	-98.08194	20080429	9999	9999	0	0	0
GHCND:USC00415243	LIPAN TX US	301.1	32.56833	-98.08194	20080430	9999	9999	0	0	0

STATION	STATION_NAME	ELEVATION	LATITUDE	LONGITUDE	DATE	DAPR	MDPR	PRCP	SNOW	SNWD
GHCND:USC00415243	LIPAN TX US	301.1	32.56833	-98.08194	20080501	9999	9999	0	0	0
GHCND:USC00415243	LIPAN TX US	301.1	32.56833	-98.08194	20080502	9999	9999	0	0	0
GHCND:USC00415243	LIPAN TX US	301.1	32.56833	-98.08194	20080503	9999	9999	0	0	0
GHCND:USC00415243	LIPAN TX US	301.1	32.56833	-98.08194	20080504	9999	9999	0	0	0
GHCND:USC00415243	LIPAN TX US	301.1	32.56833	-98.08194	20080505	9999	9999	0	0	0
GHCND:USC00415243	LIPAN TX US	301.1	32.56833	-98.08194	20080506	9999	9999	64	0	0
GHCND:USC00415243	LIPAN TX US	301.1	32.56833	-98.08194	20080507	9999	9999	13	0	0
GHCND:USC00415243	LIPAN TX US	301.1	32.56833	-98.08194	20080508	9999	9999	0	0	0
GHCND:USC00415243	LIPAN TX US	301.1	32.56833	-98.08194	20080509	9999	9999	0	0	0
GHCND:USC00415243	LIPAN TX US	301.1	32.56833	-98.08194	20080510	9999	9999	0	0	0
GHCND:USC00415243	LIPAN TX US	301.1	32.56833	-98.08194	20080511	9999	9999	0	0	0
GHCND:USC00415243	LIPAN TX US	301.1	32.56833	-98.08194	20080512	9999	9999	0	0	0
GHCND:USC00415243	LIPAN TX US	301.1	32.56833	-98.08194	20080513	9999	9999	0	0	0
GHCND:USC00415243	LIPAN TX US	301.1	32.56833	-98.08194	20080514	9999	9999	69	0	0
GHCND:USC00415243	LIPAN TX US	301.1	32.56833	-98.08194	20080515	9999	9999	71	0	0
GHCND:USC00415243	LIPAN TX US	301.1	32.56833	-98.08194	20080516	9999	9999	0	0	0
GHCND:USC00415243	LIPAN TX US	301.1	32.56833	-98.08194	20080517	9999	9999	0	0	0
GHCND:USC00415243	LIPAN TX US	301.1	32.56833	-98.08194	20080518	9999	9999	0	0	0
GHCND:USC00415243	LIPAN TX US	301.1	32.56833	-98.08194	20080519	9999	9999	0	0	0
GHCND:USC00415243	LIPAN TX US	301.1	32.56833	-98.08194	20080520	9999	9999	0	0	0
GHCND:USC00415243	LIPAN TX US	301.1	32.56833	-98.08194	20080521	9999	9999	0	0	0
GHCND:USC00415243	LIPAN TX US	301.1	32.56833	-98.08194	20080522	9999	9999	0	0	0
GHCND:USC00415243	LIPAN TX US	301.1	32.56833	-98.08194	20080523	9999	9999	0	0	0
GHCND:USC00415243	LIPAN TX US	301.1	32.56833	-98.08194	20080524	9999	9999	0	0	0
GHCND:USC00415243	LIPAN TX US	301.1	32.56833	-98.08194	20080525	9999	9999	0	0	0
GHCND:USC00415243	LIPAN TX US	301.1	32.56833	-98.08194	20080526	9999	9999	0	0	0
GHCND:USC00415243	LIPAN TX US	301.1	32.56833	-98.08194	20080527	9999	9999	0	0	0
GHCND:USC00415243	LIPAN TX US	301.1	32.56833	-98.08194	20080528	9999	9999	61	0	0
GHCND:USC00415243	LIPAN TX US	301.1	32.56833	-98.08194	20080529	9999	9999	0	0	0
GHCND:USC00415243	LIPAN TX US	301.1	32.56833	-98.08194	20080530	9999	9999	0	0	0
GHCND:USC00415243	LIPAN TX US	301.1	32.56833	-98.08194	20080531	9999	9999	0	0	0
GHCND:USC00415243	LIPAN TX US	301.1	32.56833	-98.08194	20080601	9999	9999	0	0	0
GHCND:USC00415243	LIPAN TX US	301.1	32.56833	-98.08194	20080602	9999	9999	0	0	0
GHCND:USC00415243	LIPAN TX US	301.1	32.56833	-98.08194	20080603	9999	9999	0	0	0
GHCND:USC00415243	LIPAN TX US	301.1	32.56833	-98.08194	20080604	9999	9999	0	0	0
GHCND:USC00415243	LIPAN TX US	301.1	32.56833	-98.08194	20080605	9999	9999	0	0	0
GHCND:USC00415243	LIPAN TX US	301.1	32.56833	-98.08194	20080606	9999	9999	0	0	0
GHCND:USC00415243	LIPAN TX US	301.1	32.56833	-98.08194	20080607	9999	9999	0	0	0
GHCND:USC00415243	LIPAN TX US	301.1	32.56833	-98.08194	20080608	9999	9999	0	0	0
GHCND:USC00415243	LIPAN TX US	301.1	32.56833	-98.08194	20080609	9999	9999	0	0	0
GHCND:USC00415243	LIPAN TX US	301.1	32.56833	-98.08194	20080610	9999	9999	0	0	0

STATION	STATION_NAME	ELEVATION	LATITUDE	LONGITUDE	DATE	DAPR	MDPR	PRCP	SNOW	SNWD
GHCND:USC00415243	LIPAN TX US	301.1	32.56833	-98.08194	20080611	9999	9999	0	0	0
GHCND:USC00415243	LIPAN TX US	301.1	32.56833	-98.08194	20080612	9999	9999	0	0	0
GHCND:USC00415243	LIPAN TX US	301.1	32.56833	-98.08194	20080613	9999	9999	0	0	0
GHCND:USC00415243	LIPAN TX US	301.1	32.56833	-98.08194	20080614	9999	9999	0	0	0
GHCND:USC00415243	LIPAN TX US	301.1	32.56833	-98.08194	20080615	9999	9999	0	0	0
GHCND:USC00415243	LIPAN TX US	301.1	32.56833	-98.08194	20080616	9999	9999	0	0	0
GHCND:USC00415243	LIPAN TX US	301.1	32.56833	-98.08194	20080617	9999	9999	0	0	0
GHCND:USC00415243	LIPAN TX US	301.1	32.56833	-98.08194	20080618	9999	9999	0	0	0
GHCND:USC00415243	LIPAN TX US	301.1	32.56833	-98.08194	20080619	9999	9999	0	0	0
GHCND:USC00415243	LIPAN TX US	301.1	32.56833	-98.08194	20080620	9999	9999	437	0	0
GHCND:USC00415243	LIPAN TX US	301.1	32.56833	-98.08194	20080621	9999	9999	0	0	0
GHCND:USC00415243	LIPAN TX US	301.1	32.56833	-98.08194	20080622	9999	9999	0	0	0
GHCND:USC00415243	LIPAN TX US	301.1	32.56833	-98.08194	20080623	9999	9999	0	0	0
GHCND:USC00415243	LIPAN TX US	301.1	32.56833	-98.08194	20080624	9999	9999	0	0	0
GHCND:USC00415243	LIPAN TX US	301.1	32.56833	-98.08194	20080625	9999	9999	0	0	0
GHCND:USC00415243	LIPAN TX US	301.1	32.56833	-98.08194	20080626	9999	9999	0	0	0
GHCND:USC00415243	LIPAN TX US	301.1	32.56833	-98.08194	20080627	9999	9999	0	0	0
GHCND:USC00415243	LIPAN TX US	301.1	32.56833	-98.08194	20080628	9999	9999	0	0	0
GHCND:USC00415243	LIPAN TX US	301.1	32.56833	-98.08194	20080629	9999	9999	18	0	0
GHCND:USC00415243	LIPAN TX US	301.1	32.56833	-98.08194	20080630	9999	9999	0	0	0
GHCND:USC00415243	LIPAN TX US	301.1	32.56833	-98.08194	20080701	9999	9999	0	0	0
GHCND:USC00415243	LIPAN TX US	301.1	32.56833	-98.08194	20080702	9999	9999	0	0	0
GHCND:USC00415243	LIPAN TX US	301.1	32.56833	-98.08194	20080703	9999	9999	0	0	0
GHCND:USC00415243	LIPAN TX US	301.1	32.56833	-98.08194	20080704	9999	9999	0	0	0
GHCND:USC00415243	LIPAN TX US	301.1	32.56833	-98.08194	20080705	9999	9999	0	0	0
GHCND:USC00415243	LIPAN TX US	301.1	32.56833	-98.08194	20080706	9999	9999	0	0	0
GHCND:USC00415243	LIPAN TX US	301.1	32.56833	-98.08194	20080707	9999	9999	0	0	0
GHCND:USC00415243	LIPAN TX US	301.1	32.56833	-98.08194	20080708	9999	9999	0	0	0
GHCND:USC00415243	LIPAN TX US	301.1	32.56833	-98.08194	20080709	9999	9999	0	0	0
GHCND:USC00415243	LIPAN TX US	301.1	32.56833	-98.08194	20080710	9999	9999	0	0	0
GHCND:USC00415243	LIPAN TX US	301.1	32.56833	-98.08194	20080711	9999	9999	0	0	0
GHCND:USC00415243	LIPAN TX US	301.1	32.56833	-98.08194	20080712	9999	9999	0	0	0
GHCND:USC00415243	LIPAN TX US	301.1	32.56833	-98.08194	20080713	9999	9999	0	0	0
GHCND:USC00415243	LIPAN TX US	301.1	32.56833	-98.08194	20080714	9999	9999	0	0	0
GHCND:USC00415243	LIPAN TX US	301.1	32.56833	-98.08194	20080715	9999	9999	0	0	0
GHCND:USC00415243	LIPAN TX US	301.1	32.56833	-98.08194	20080716	9999	9999	170	0	0
GHCND:USC00415243	LIPAN TX US	301.1	32.56833	-98.08194	20080717	9999	9999	0	0	0
GHCND:USC00415243	LIPAN TX US	301.1	32.56833	-98.08194	20080718	9999	9999	0	0	0
GHCND:USC00415243	LIPAN TX US	301.1	32.56833	-98.08194	20080719	9999	9999	0	0	0
GHCND:USC00415243	LIPAN TX US	301.1	32.56833	-98.08194	20080720	9999	9999	0	0	0
GHCND:USC00415243	LIPAN TX US	301.1	32.56833	-98.08194	20080721	9999	9999	0	0	0

STATION	STATION_NAME	ELEVATION	LATITUDE	LONGITUDE	DATE	DAPR	MDPR	PRCP	SNOW	SNWD
GHCND:USC00415243	LIPAN TX US	301.1	32.56833	-98.08194	20080722	9999	9999	0	0	0
GHCND:USC00415243	LIPAN TX US	301.1	32.56833	-98.08194	20080723	9999	9999	0	0	0
GHCND:USC00415243	LIPAN TX US	301.1	32.56833	-98.08194	20080724	9999	9999	0	0	0
GHCND:USC00415243	LIPAN TX US	301.1	32.56833	-98.08194	20080725	9999	9999	0	0	0
GHCND:USC00415243	LIPAN TX US	301.1	32.56833	-98.08194	20080726	9999	9999	0	0	0
GHCND:USC00415243	LIPAN TX US	301.1	32.56833	-98.08194	20080727	9999	9999	0	0	0
GHCND:USC00415243	LIPAN TX US	301.1	32.56833	-98.08194	20080728	9999	9999	0	0	0
GHCND:USC00415243	LIPAN TX US	301.1	32.56833	-98.08194	20080729	9999	9999	0	0	0
GHCND:USC00415243	LIPAN TX US	301.1	32.56833	-98.08194	20080730	9999	9999	0	0	0
GHCND:USC00415243	LIPAN TX US	301.1	32.56833	-98.08194	20080731	9999	9999	28	0	0
GHCND:USC00415243	LIPAN TX US	301.1	32.56833	-98.08194	20080801	9999	9999	56	0	0
GHCND:USC00415243	LIPAN TX US	301.1	32.56833	-98.08194	20080802	9999	9999	0	0	0
GHCND:USC00415243	LIPAN TX US	301.1	32.56833	-98.08194	20080803	9999	9999	0	0	0
GHCND:USC00415243	LIPAN TX US	301.1	32.56833	-98.08194	20080804	9999	9999	0	0	0
GHCND:USC00415243	LIPAN TX US	301.1	32.56833	-98.08194	20080805	9999	9999	0	0	0
GHCND:USC00415243	LIPAN TX US	301.1	32.56833	-98.08194	20080806	9999	9999	18	0	0
GHCND:USC00415243	LIPAN TX US	301.1	32.56833	-98.08194	20080807	9999	9999	0	0	0
GHCND:USC00415243	LIPAN TX US	301.1	32.56833	-98.08194	20080808	9999	9999	0	0	0
GHCND:USC00415243	LIPAN TX US	301.1	32.56833	-98.08194	20080809	9999	9999	0	0	0
GHCND:USC00415243	LIPAN TX US	301.1	32.56833	-98.08194	20080810	9999	9999	0	0	0
GHCND:USC00415243	LIPAN TX US	301.1	32.56833	-98.08194	20080811	9999	9999	0	0	0
GHCND:USC00415243	LIPAN TX US	301.1	32.56833	-98.08194	20080812	9999	9999	0	0	0
GHCND:USC00415243	LIPAN TX US	301.1	32.56833	-98.08194	20080813	9999	9999	0	0	0
GHCND:USC00415243	LIPAN TX US	301.1	32.56833	-98.08194	20080814	9999	9999	0	0	0
GHCND:USC00415243	LIPAN TX US	301.1	32.56833	-98.08194	20080815	9999	9999	13	0	0
GHCND:USC00415243	LIPAN TX US	301.1	32.56833	-98.08194	20080816	9999	9999	51	0	0
GHCND:USC00415243	LIPAN TX US	301.1	32.56833	-98.08194	20080817	9999	9999	10	0	0
GHCND:USC00415243	LIPAN TX US	301.1	32.56833	-98.08194	20080818	9999	9999	20	0	0
GHCND:USC00415243	LIPAN TX US	301.1	32.56833	-98.08194	20080819	9999	9999	472	0	0
GHCND:USC00415243	LIPAN TX US	301.1	32.56833	-98.08194	20080820	9999	9999	513	0	0
GHCND:USC00415243	LIPAN TX US	301.1	32.56833	-98.08194	20080821	9999	9999	10	0	0
GHCND:USC00415243	LIPAN TX US	301.1	32.56833	-98.08194	20080822	9999	9999	0	0	0
GHCND:USC00415243	LIPAN TX US	301.1	32.56833	-98.08194	20080823	9999	9999	0	0	0
GHCND:USC00415243	LIPAN TX US	301.1	32.56833	-98.08194	20080824	9999	9999	0	0	0
GHCND:USC00415243	LIPAN TX US	301.1	32.56833	-98.08194	20080825	9999	9999	0	0	0
GHCND:USC00415243	LIPAN TX US	301.1	32.56833	-98.08194	20080826	9999	9999	0	0	0
GHCND:USC00415243	LIPAN TX US	301.1	32.56833	-98.08194	20080827	9999	9999	0	0	0
GHCND:USC00415243	LIPAN TX US	301.1	32.56833	-98.08194	20080828	9999	9999	0	0	0
GHCND:USC00415243	LIPAN TX US	301.1	32.56833	-98.08194	20080829	9999	9999	0	0	0
GHCND:USC00415243	LIPAN TX US	301.1	32.56833	-98.08194	20080830	9999	9999	86	0	0
GHCND:USC00415243	LIPAN TX US	301.1	32.56833	-98.08194	20080831	9999	9999	0	0	0



STATION	STATION_NAME	ELEVATION	LATITUDE	LONGITUDE	DATE	DAPR	MDPR	PRCP	SNOW	SNWD
GHCND:USC00415243	LIPAN TX US	301.1	32.56833	-98.08194	20080901	9999	9999	0	0	0
GHCND:USC00415243	LIPAN TX US	301.1	32.56833	-98.08194	20080902	9999	9999	0	0	0
GHCND:USC00415243	LIPAN TX US	301.1	32.56833	-98.08194	20080903	9999	9999	0	0	0
GHCND:USC00415243	LIPAN TX US	301.1	32.56833	-98.08194	20080904	9999	9999	0	0	0
GHCND:USC00415243	LIPAN TX US	301.1	32.56833	-98.08194	20080905	9999	9999	0	0	0
GHCND:USC00415243	LIPAN TX US	301.1	32.56833	-98.08194	20080906	9999	9999	0	0	0
GHCND:USC00415243	LIPAN TX US	301.1	32.56833	-98.08194	20080907	9999	9999	0	0	0
GHCND:USC00415243	LIPAN TX US	301.1	32.56833	-98.08194	20080908	9999	9999	0	0	0
GHCND:USC00415243	LIPAN TX US	301.1	32.56833	-98.08194	20080909	9999	9999	206	0	0
GHCND:USC00415243	LIPAN TX US	301.1	32.56833	-98.08194	20080910	9999	9999	25	0	0
GHCND:USC00415243	LIPAN TX US	301.1	32.56833	-98.08194	20080911	9999	9999	170	0	0
GHCND:USC00415243	LIPAN TX US	301.1	32.56833	-98.08194	20080912	9999	9999	0	0	0
GHCND:USC00415243	LIPAN TX US	301.1	32.56833	-98.08194	20080913	9999	9999	0	0	0
GHCND:USC00415243	LIPAN TX US	301.1	32.56833	-98.08194	20080914	9999	9999	5	0	0
GHCND:USC00415243	LIPAN TX US	301.1	32.56833	-98.08194	20080915	9999	9999	0	0	0
GHCND:USC00415243	LIPAN TX US	301.1	32.56833	-98.08194	20080916	9999	9999	0	0	0
GHCND:USC00415243	LIPAN TX US	301.1	32.56833	-98.08194	20080917	9999	9999	0	0	0
GHCND:USC00415243	LIPAN TX US	301.1	32.56833	-98.08194	20080918	9999	9999	0	0	0
GHCND:USC00415243	LIPAN TX US	301.1	32.56833	-98.08194	20080919	9999	9999	0	0	0
GHCND:USC00415243	LIPAN TX US	301.1	32.56833	-98.08194	20080920	9999	9999	0	0	0
GHCND:USC00415243	LIPAN TX US	301.1	32.56833	-98.08194	20080921	9999	9999	0	0	0
GHCND:USC00415243	LIPAN TX US	301.1	32.56833	-98.08194	20080922	9999	9999	0	0	0
GHCND:USC00415243	LIPAN TX US	301.1	32.56833	-98.08194	20080923	9999	9999	0	0	0
GHCND:USC00415243	LIPAN TX US	301.1	32.56833	-98.08194	20080924	9999	9999	0	0	0
GHCND:USC00415243	LIPAN TX US	301.1	32.56833	-98.08194	20080925	9999	9999	0	0	0
GHCND:USC00415243	LIPAN TX US	301.1	32.56833	-98.08194	20080926	9999	9999	0	0	0
GHCND:USC00415243	LIPAN TX US	301.1	32.56833	-98.08194	20080927	9999	9999	0	0	0
GHCND:USC00415243	LIPAN TX US	301.1	32.56833	-98.08194	20080928	9999	9999	0	0	0
GHCND:USC00415243	LIPAN TX US	301.1	32.56833	-98.08194	20080929	9999	9999	0	0	0
GHCND:USC00415243	LIPAN TX US	301.1	32.56833	-98.08194	20080930	9999	9999	0	0	0
GHCND:USC00415243	LIPAN TX US	301.1	32.56833	-98.08194	20081001	9999	9999	0	0	0
GHCND:USC00415243	LIPAN TX US	301.1	32.56833	-98.08194	20081002	9999	9999	0	0	0
GHCND:USC00415243	LIPAN TX US	301.1	32.56833	-98.08194	20081003	9999	9999	0	0	0
GHCND:USC00415243	LIPAN TX US	301.1	32.56833	-98.08194	20081004	9999	9999	0	0	0
GHCND:USC00415243	LIPAN TX US	301.1	32.56833	-98.08194	20081005	9999	9999	0	0	0
GHCND:USC00415243	LIPAN TX US	301.1	32.56833	-98.08194	20081006	9999	9999	356	0	0
GHCND:USC00415243	LIPAN TX US	301.1	32.56833	-98.08194	20081007	9999	9999	28	0	0
GHCND:USC00415243	LIPAN TX US	301.1	32.56833	-98.08194	20081008	9999	9999	0	0	0
GHCND:USC00415243	LIPAN TX US	301.1	32.56833	-98.08194	20081009	9999	9999	0	0	0
GHCND:USC00415243	LIPAN TX US	301.1	32.56833	-98.08194	20081010	9999	9999	0	0	0
GHCND:USC00415243	LIPAN TX US	301.1	32.56833	-98.08194	20081011	9999	9999	0	0	0







STATION	STATION_NAME	ELEVATION	LATITUDE	LONGITUDE	DATE	DAPR	MDPR	PRCP	SNOW	SNWD
GHCND:USC00415243	LIPAN TX US	301.1	32.56833	-98.08194	20090216	9999	9999	0	0	0
GHCND:USC00415243	LIPAN TX US	301.1	32.56833	-98.08194	20090217	9999	9999	0	0	0
GHCND:USC00415243	LIPAN TX US	301.1	32.56833	-98.08194	20090218	9999	9999	0	0	0
GHCND:USC00415243	LIPAN TX US	301.1	32.56833	-98.08194	20090219	9999	9999	0	0	0
GHCND:USC00415243	LIPAN TX US	301.1	32.56833	-98.08194	20090220	9999	9999	0	0	0
GHCND:USC00415243	LIPAN TX US	301.1	32.56833	-98.08194	20090221	9999	9999	0	0	0
GHCND:USC00415243	LIPAN TX US	301.1	32.56833	-98.08194	20090222	9999	9999	0	0	0
GHCND:USC00415243	LIPAN TX US	301.1	32.56833	-98.08194	20090223	9999	9999	0	0	0
GHCND:USC00415243	LIPAN TX US	301.1	32.56833	-98.08194	20090224	9999	9999	0	0	0
GHCND:USC00415243	LIPAN TX US	301.1	32.56833	-98.08194	20090225	9999	9999	0	0	0
GHCND:USC00415243	LIPAN TX US	301.1	32.56833	-98.08194	20090226	9999	9999	0	0	0
GHCND:USC00415243	LIPAN TX US	301.1	32.56833	-98.08194	20090227	9999	9999	0	0	0
GHCND:USC00415243	LIPAN TX US	301.1	32.56833	-98.08194	20090228	9999	9999	0	0	0
GHCND:USC00415243	LIPAN TX US	301.1	32.56833	-98.08194	20090301	9999	9999	0	0	9999
GHCND:USC00415243	LIPAN TX US	301.1	32.56833	-98.08194	20090302	9999	9999	0	0	0
GHCND:USC00415243	LIPAN TX US	301.1	32.56833	-98.08194	20090303	9999	9999	0	0	0
GHCND:USC00415243	LIPAN TX US	301.1	32.56833	-98.08194	20090304	9999	9999	0	0	0
GHCND:USC00415243	LIPAN TX US	301.1	32.56833	-98.08194	20090305	9999	9999	0	0	0
GHCND:USC00415243	LIPAN TX US	301.1	32.56833	-98.08194	20090306	9999	9999	0	0	0
GHCND:USC00415243	LIPAN TX US	301.1	32.56833	-98.08194	20090307	9999	9999	0	0	0
GHCND:USC00415243	LIPAN TX US	301.1	32.56833	-98.08194	20090308	9999	9999	0	0	0
GHCND:USC00415243	LIPAN TX US	301.1	32.56833	-98.08194	20090309	9999	9999	0	0	0
GHCND:USC00415243	LIPAN TX US	301.1	32.56833	-98.08194	20090310	9999	9999	0	0	0
GHCND:USC00415243	LIPAN TX US	301.1	32.56833	-98.08194	20090311	9999	9999	112	0	0
GHCND:USC00415243	LIPAN TX US	301.1	32.56833	-98.08194	20090312	9999	9999	389	0	0
GHCND:USC00415243	LIPAN TX US	301.1	32.56833	-98.08194	20090313	9999	9999	152	0	0
GHCND:USC00415243	LIPAN TX US	301.1	32.56833	-98.08194	20090314	9999	9999	0	0	0
GHCND:USC00415243	LIPAN TX US	301.1	32.56833	-98.08194	20090315	9999	9999	0	0	0
GHCND:USC00415243	LIPAN TX US	301.1	32.56833	-98.08194	20090316	9999	9999	0	0	0
GHCND:USC00415243	LIPAN TX US	301.1	32.56833	-98.08194	20090317	9999	9999	0	0	0
GHCND:USC00415243	LIPAN TX US	301.1	32.56833	-98.08194	20090318	9999	9999	0	0	0
GHCND:USC00415243	LIPAN TX US	301.1	32.56833	-98.08194	20090319	9999	9999	0	0	0
GHCND:USC00415243	LIPAN TX US	301.1	32.56833	-98.08194	20090320	9999	9999	0	0	0
GHCND:USC00415243	LIPAN TX US	301.1	32.56833	-98.08194	20090321	9999	9999	0	0	0
GHCND:USC00415243	LIPAN TX US	301.1	32.56833	-98.08194	20090322	9999	9999	0	0	0
GHCND:USC00415243	LIPAN TX US	301.1	32.56833	-98.08194	20090323	9999	9999	0	0	0
GHCND:USC00415243	LIPAN TX US	301.1	32.56833	-98.08194	20090324	9999	9999	0	0	0
GHCND:USC00415243	LIPAN TX US	301.1	32.56833	-98.08194	20090325	9999	9999	0	0	0
GHCND:USC00415243	LIPAN TX US	301.1	32.56833	-98.08194	20090326	9999	9999	196	0	0
GHCND:USC00415243	LIPAN TX US	301.1	32.56833	-98.08194	20090327	9999	9999	0	0	0
GHCND:USC00415243	LIPAN TX US	301.1	32.56833	-98.08194	20090328	9999	9999	0	0	0

STATION	STATION_NAME	ELEVATION	LATITUDE	LONGITUDE	DATE	DAPR	MDPR	PRCP	SNOW	SNWD
GHCND:USC00415243	LIPAN TX US	301.1	32.56833	-98.08194	20090329	9999	9999	0	0	0
GHCND:USC00415243	LIPAN TX US	301.1	32.56833	-98.08194	20090330	9999	9999	0	0	0
GHCND:USC00415243	LIPAN TX US	301.1	32.56833	-98.08194	20090331	9999	9999	0	0	0
GHCND:USC00415243	LIPAN TX US	301.1	32.56833	-98.08194	20090401	9999	9999	0	0	0
GHCND:USC00415243	LIPAN TX US	301.1	32.56833	-98.08194	20090402	9999	9999	0	0	0
GHCND:USC00415243	LIPAN TX US	301.1	32.56833	-98.08194	20090403	9999	9999	0	0	0
GHCND:USC00415243	LIPAN TX US	301.1	32.56833	-98.08194	20090404	9999	9999	0	0	0
GHCND:USC00415243	LIPAN TX US	301.1	32.56833	-98.08194	20090405	9999	9999	0	0	0
GHCND:USC00415243	LIPAN TX US	301.1	32.56833	-98.08194	20090406	9999	9999	0	0	0
GHCND:USC00415243	LIPAN TX US	301.1	32.56833	-98.08194	20090407	9999	9999	0	0	0
GHCND:USC00415243	LIPAN TX US	301.1	32.56833	-98.08194	20090408	9999	9999	0	0	0
GHCND:USC00415243	LIPAN TX US	301.1	32.56833	-98.08194	20090409	9999	9999	0	0	0
GHCND:USC00415243	LIPAN TX US	301.1	32.56833	-98.08194	20090410	9999	9999	0	0	0
GHCND:USC00415243	LIPAN TX US	301.1	32.56833	-98.08194	20090411	9999	9999	0	0	0
GHCND:USC00415243	LIPAN TX US	301.1	32.56833	-98.08194	20090412	9999	9999	231	0	0
GHCND:USC00415243	LIPAN TX US	301.1	32.56833	-98.08194	20090413	9999	9999	8	0	0
GHCND:USC00415243	LIPAN TX US	301.1	32.56833	-98.08194	20090414	9999	9999	0	0	0
GHCND:USC00415243	LIPAN TX US	301.1	32.56833	-98.08194	20090415	9999	9999	0	0	0
GHCND:USC00415243	LIPAN TX US	301.1	32.56833	-98.08194	20090416	9999	9999	0	0	0
GHCND:USC00415243	LIPAN TX US	301.1	32.56833	-98.08194	20090417	9999	9999	13	0	0
GHCND:USC00415243	LIPAN TX US	301.1	32.56833	-98.08194	20090418	9999	9999	196	0	0
GHCND:USC00415243	LIPAN TX US	301.1	32.56833	-98.08194	20090419	9999	9999	0	0	0
GHCND:USC00415243	LIPAN TX US	301.1	32.56833	-98.08194	20090420	9999	9999	0	0	0
GHCND:USC00415243	LIPAN TX US	301.1	32.56833	-98.08194	20090421	9999	9999	0	0	0
GHCND:USC00415243	LIPAN TX US	301.1	32.56833	-98.08194	20090422	9999	9999	0	0	0
GHCND:USC00415243	LIPAN TX US	301.1	32.56833	-98.08194	20090423	9999	9999	0	0	0
GHCND:USC00415243	LIPAN TX US	301.1	32.56833	-98.08194	20090424	9999	9999	0	0	0
GHCND:USC00415243	LIPAN TX US	301.1	32.56833	-98.08194	20090425	9999	9999	0	0	0
GHCND:USC00415243	LIPAN TX US	301.1	32.56833	-98.08194	20090426	9999	9999	0	0	0
GHCND:USC00415243	LIPAN TX US	301.1	32.56833	-98.08194	20090427	9999	9999	46	0	0
GHCND:USC00415243	LIPAN TX US	301.1	32.56833	-98.08194	20090428	9999	9999	74	0	0
GHCND:USC00415243	LIPAN TX US	301.1	32.56833	-98.08194	20090429	9999	9999	0	0	0
GHCND:USC00415243	LIPAN TX US	301.1	32.56833	-98.08194	20090430	9999	9999	5	0	0
GHCND:USC00415243	LIPAN TX US	301.1	32.56833	-98.08194	20090501	9999	9999	0	0	0
GHCND:USC00415243	LIPAN TX US	301.1	32.56833	-98.08194	20090502	9999	9999	0	0	0
GHCND:USC00415243	LIPAN TX US	301.1	32.56833	-98.08194	20090503	9999	9999	188	0	0
GHCND:USC00415243	LIPAN TX US	301.1	32.56833	-98.08194	20090504	9999	9999	0	0	0
GHCND:USC00415243	LIPAN TX US	301.1	32.56833	-98.08194	20090505	9999	9999	0	0	0
GHCND:USC00415243	LIPAN TX US	301.1	32.56833	-98.08194	20090506	9999	9999	5	0	0
GHCND:USC00415243	LIPAN TX US	301.1	32.56833	-98.08194	20090507	9999	9999	0	0	0
GHCND:USC00415243	LIPAN TX US	301.1	32.56833	-98.08194	20090508	9999	9999	0	0	0

STATION	STATION_NAME	ELEVATION	LATITUDE	LONGITUDE	DATE	DAPR	MDPR	PRCP	SNOW	SNWD
GHCND:USC00415243	LIPAN TX US	301.1	32.56833	-98.08194	20090509	9999	9999	0	0	0
GHCND:USC00415243	LIPAN TX US	301.1	32.56833	-98.08194	20090510	9999	9999	0	0	0
GHCND:USC00415243	LIPAN TX US	301.1	32.56833	-98.08194	20090511	9999	9999	13	0	0
GHCND:USC00415243	LIPAN TX US	301.1	32.56833	-98.08194	20090512	9999	9999	3	0	0
GHCND:USC00415243	LIPAN TX US	301.1	32.56833	-98.08194	20090513	9999	9999	0	0	0
GHCND:USC00415243	LIPAN TX US	301.1	32.56833	-98.08194	20090514	9999	9999	0	0	0
GHCND:USC00415243	LIPAN TX US	301.1	32.56833	-98.08194	20090515	9999	9999	0	0	0
GHCND:USC00415243	LIPAN TX US	301.1	32.56833	-98.08194	20090516	9999	9999	185	0	0
GHCND:USC00415243	LIPAN TX US	301.1	32.56833	-98.08194	20090517	9999	9999	97	0	0
GHCND:USC00415243	LIPAN TX US	301.1	32.56833	-98.08194	20090518	9999	9999	0	0	0
GHCND:USC00415243	LIPAN TX US	301.1	32.56833	-98.08194	20090519	9999	9999	0	0	0
GHCND:USC00415243	LIPAN TX US	301.1	32.56833	-98.08194	20090520	9999	9999	0	0	0
GHCND:USC00415243	LIPAN TX US	301.1	32.56833	-98.08194	20090521	9999	9999	0	0	0
GHCND:USC00415243	LIPAN TX US	301.1	32.56833	-98.08194	20090522	9999	9999	0	0	0
GHCND:USC00415243	LIPAN TX US	301.1	32.56833	-98.08194	20090523	9999	9999	0	0	0
GHCND:USC00415243	LIPAN TX US	301.1	32.56833	-98.08194	20090524	9999	9999	107	0	0
GHCND:USC00415243	LIPAN TX US	301.1	32.56833	-98.08194	20090525	9999	9999	86	0	0
GHCND:USC00415243	LIPAN TX US	301.1	32.56833	-98.08194	20090526	9999	9999	0	0	0
GHCND:USC00415243	LIPAN TX US	301.1	32.56833	-98.08194	20090527	9999	9999	157	0	0
GHCND:USC00415243	LIPAN TX US	301.1	32.56833	-98.08194	20090528	9999	9999	0	0	0
GHCND:USC00415243	LIPAN TX US	301.1	32.56833	-98.08194	20090529	9999	9999	0	0	0
GHCND:USC00415243	LIPAN TX US	301.1	32.56833	-98.08194	20090530	9999	9999	0	0	0
GHCND:USC00415243	LIPAN TX US	301.1	32.56833	-98.08194	20090531	9999	9999	0	0	0
GHCND:USC00415243	LIPAN TX US	301.1	32.56833	-98.08194	20090601	9999	9999	0	0	9999
GHCND:USC00415243	LIPAN TX US	301.1	32.56833	-98.08194	20090602	9999	9999	305	0	0
GHCND:USC00415243	LIPAN TX US	301.1	32.56833	-98.08194	20090603	9999	9999	107	0	0
GHCND:USC00415243	LIPAN TX US	301.1	32.56833	-98.08194	20090604	9999	9999	0	0	0
GHCND:USC00415243	LIPAN TX US	301.1	32.56833	-98.08194	20090605	9999	9999	0	0	0
GHCND:USC00415243	LIPAN TX US	301.1	32.56833	-98.08194	20090606	9999	9999	0	0	0
GHCND:USC00415243	LIPAN TX US	301.1	32.56833	-98.08194	20090607	9999	9999	0	0	0
GHCND:USC00415243	LIPAN TX US	301.1	32.56833	-98.08194	20090608	9999	9999	0	0	0
GHCND:USC00415243	LIPAN TX US	301.1	32.56833	-98.08194	20090609	9999	9999	0	0	0
GHCND:USC00415243	LIPAN TX US	301.1	32.56833	-98.08194	20090610	9999	9999	0	0	0
GHCND:USC00415243	LIPAN TX US	301.1	32.56833	-98.08194	20090611	9999	9999	287	0	0
GHCND:USC00415243	LIPAN TX US	301.1	32.56833	-98.08194	20090612	9999	9999	5	0	0
GHCND:USC00415243	LIPAN TX US	301.1	32.56833	-98.08194	20090613	9999	9999	8	0	0
GHCND:USC00415243	LIPAN TX US	301.1	32.56833	-98.08194	20090614	9999	9999	0	0	0
GHCND:USC00415243	LIPAN TX US	301.1	32.56833	-98.08194	20090615	9999	9999	0	0	0
GHCND:USC00415243	LIPAN TX US	301.1	32.56833	-98.08194	20090616	9999	9999	0	0	0
GHCND:USC00415243	LIPAN TX US	301.1	32.56833	-98.08194	20090617	9999	9999	0	0	0
GHCND:USC00415243	LIPAN TX US	301.1	32.56833	-98.08194	20090618	9999	9999	0	0	0

STATION	STATION_NAME	ELEVATION	LATITUDE	LONGITUDE	DATE	DAPR	MDPR	PRCP	SNOW	SNWD
GHCND:USC00415243	LIPAN TX US	301.1	32.56833	-98.08194	20090619	9999	9999	0	0	0
GHCND:USC00415243	LIPAN TX US	301.1	32.56833	-98.08194	20090620	9999	9999	0	0	0
GHCND:USC00415243	LIPAN TX US	301.1	32.56833	-98.08194	20090621	9999	9999	0	0	0
GHCND:USC00415243	LIPAN TX US	301.1	32.56833	-98.08194	20090622	9999	9999	0	0	0
GHCND:USC00415243	LIPAN TX US	301.1	32.56833	-98.08194	20090623	9999	9999	0	0	0
GHCND:USC00415243	LIPAN TX US	301.1	32.56833	-98.08194	20090624	9999	9999	0	0	0
GHCND:USC00415243	LIPAN TX US	301.1	32.56833	-98.08194	20090625	9999	9999	0	0	0
GHCND:USC00415243	LIPAN TX US	301.1	32.56833	-98.08194	20090626	9999	9999	0	0	0
GHCND:USC00415243	LIPAN TX US	301.1	32.56833	-98.08194	20090627	9999	9999	0	0	0
GHCND:USC00415243	LIPAN TX US	301.1	32.56833	-98.08194	20090628	9999	9999	0	0	0
GHCND:USC00415243	LIPAN TX US	301.1	32.56833	-98.08194	20090629	9999	9999	0	0	0
GHCND:USC00415243	LIPAN TX US	301.1	32.56833	-98.08194	20090630	9999	9999	0	0	0
GHCND:USC00415243	LIPAN TX US	301.1	32.56833	-98.08194	20090701	9999	9999	18	0	0
GHCND:USC00415243	LIPAN TX US	301.1	32.56833	-98.08194	20090702	9999	9999	0	0	0
GHCND:USC00415243	LIPAN TX US	301.1	32.56833	-98.08194	20090703	9999	9999	0	0	0
GHCND:USC00415243	LIPAN TX US	301.1	32.56833	-98.08194	20090704	9999	9999	0	0	0
GHCND:USC00415243	LIPAN TX US	301.1	32.56833	-98.08194	20090705	9999	9999	13	0	0
GHCND:USC00415243	LIPAN TX US	301.1	32.56833	-98.08194	20090706	9999	9999	86	0	0
GHCND:USC00415243	LIPAN TX US	301.1	32.56833	-98.08194	20090707	9999	9999	0	0	0
GHCND:USC00415243	LIPAN TX US	301.1	32.56833	-98.08194	20090708	9999	9999	0	0	0
GHCND:USC00415243	LIPAN TX US	301.1	32.56833	-98.08194	20090709	9999	9999	0	0	0
GHCND:USC00415243	LIPAN TX US	301.1	32.56833	-98.08194	20090710	9999	9999	0	0	0
GHCND:USC00415243	LIPAN TX US	301.1	32.56833	-98.08194	20090711	9999	9999	0	0	0
GHCND:USC00415243	LIPAN TX US	301.1	32.56833	-98.08194	20090712	9999	9999	0	0	0
GHCND:USC00415243	LIPAN TX US	301.1	32.56833	-98.08194	20090713	9999	9999	0	0	0
GHCND:USC00415243	LIPAN TX US	301.1	32.56833	-98.08194	20090714	9999	9999	0	0	0
GHCND:USC00415243	LIPAN TX US	301.1	32.56833	-98.08194	20090715	9999	9999	0	0	0
GHCND:USC00415243	LIPAN TX US	301.1	32.56833	-98.08194	20090716	9999	9999	0	0	0
GHCND:USC00415243	LIPAN TX US	301.1	32.56833	-98.08194	20090717	9999	9999	46	0	0
GHCND:USC00415243	LIPAN TX US	301.1	32.56833	-98.08194	20090718	9999	9999	0	0	0
GHCND:USC00415243	LIPAN TX US	301.1	32.56833	-98.08194	20090719	9999	9999	0	0	0
GHCND:USC00415243	LIPAN TX US	301.1	32.56833	-98.08194	20090720	9999	9999	0	0	0
GHCND:USC00415243	LIPAN TX US	301.1	32.56833	-98.08194	20090721	9999	9999	43	0	0
GHCND:USC00415243	LIPAN TX US	301.1	32.56833	-98.08194	20090722	9999	9999	33	0	0
GHCND:USC00415243	LIPAN TX US	301.1	32.56833	-98.08194	20090723	9999	9999	0	0	0
GHCND:USC00415243	LIPAN TX US	301.1	32.56833	-98.08194	20090724	9999	9999	3	0	0
GHCND:USC00415243	LIPAN TX US	301.1	32.56833	-98.08194	20090725	9999	9999	0	0	0
GHCND:USC00415243	LIPAN TX US	301.1	32.56833	-98.08194	20090726	9999	9999	0	0	0
GHCND:USC00415243	LIPAN TX US	301.1	32.56833	-98.08194	20090727	9999	9999	20	0	0
GHCND:USC00415243	LIPAN TX US	301.1	32.56833	-98.08194	20090728	9999	9999	25	0	0
GHCND:USC00415243	LIPAN TX US	301.1	32.56833	-98.08194	20090729	9999	9999	498	0	0



STATION	STATION_NAME	ELEVATION	LATITUDE	LONGITUDE	DATE	DAPR	MDPR	PRCP	SNOW	SNWD
GHCND:USC00415243	LIPAN TX US	301.1	32.56833	-98.08194	20090730	9999	9999	224	0	0
GHCND:USC00415243	LIPAN TX US	301.1	32.56833	-98.08194	20090731	9999	9999	0	0	0
GHCND:USC00415243	LIPAN TX US	301.1	32.56833	-98.08194	20090801	9999	9999	10	0	0
GHCND:USC00415243	LIPAN TX US	301.1	32.56833	-98.08194	20090802	9999	9999	224	0	0
GHCND:USC00415243	LIPAN TX US	301.1	32.56833	-98.08194	20090803	9999	9999	0	0	0
GHCND:USC00415243	LIPAN TX US	301.1	32.56833	-98.08194	20090804	9999	9999	0	0	0
GHCND:USC00415243	LIPAN TX US	301.1	32.56833	-98.08194	20090805	9999	9999	0	0	0
GHCND:USC00415243	LIPAN TX US	301.1	32.56833	-98.08194	20090806	9999	9999	0	0	0
GHCND:USC00415243	LIPAN TX US	301.1	32.56833	-98.08194	20090807	9999	9999	0	0	0
GHCND:USC00415243	LIPAN TX US	301.1	32.56833	-98.08194	20090808	9999	9999	0	0	0
GHCND:USC00415243	LIPAN TX US	301.1	32.56833	-98.08194	20090809	9999	9999	0	0	0
GHCND:USC00415243	LIPAN TX US	301.1	32.56833	-98.08194	20090810	9999	9999	0	0	0
GHCND:USC00415243	LIPAN TX US	301.1	32.56833	-98.08194	20090811	9999	9999	0	0	0
GHCND:USC00415243	LIPAN TX US	301.1	32.56833	-98.08194	20090812	9999	9999	0	0	0
GHCND:USC00415243	LIPAN TX US	301.1	32.56833	-98.08194	20090813	9999	9999	0	0	0
GHCND:USC00415243	LIPAN TX US	301.1	32.56833	-98.08194	20090814	9999	9999	0	0	0
GHCND:USC00415243	LIPAN TX US	301.1	32.56833	-98.08194	20090815	9999	9999	0	0	0
GHCND:USC00415243	LIPAN TX US	301.1	32.56833	-98.08194	20090816	9999	9999	0	0	0
GHCND:USC00415243	LIPAN TX US	301.1	32.56833	-98.08194	20090817	9999	9999	0	0	0
GHCND:USC00415243	LIPAN TX US	301.1	32.56833	-98.08194	20090818	9999	9999	0	0	0
GHCND:USC00415243	LIPAN TX US	301.1	32.56833	-98.08194	20090819	9999	9999	0	0	0
GHCND:USC00415243	LIPAN TX US	301.1	32.56833	-98.08194	20090820	9999	9999	0	0	0
GHCND:USC00415243	LIPAN TX US	301.1	32.56833	-98.08194	20090821	9999	9999	0	0	0
GHCND:USC00415243	LIPAN TX US	301.1	32.56833	-98.08194	20090822	9999	9999	213	0	0
GHCND:USC00415243	LIPAN TX US	301.1	32.56833	-98.08194	20090823	9999	9999	0	0	0
GHCND:USC00415243	LIPAN TX US	301.1	32.56833	-98.08194	20090824	9999	9999	0	0	0
GHCND:USC00415243	LIPAN TX US	301.1	32.56833	-98.08194	20090825	9999	9999	0	0	0
GHCND:USC00415243	LIPAN TX US	301.1	32.56833	-98.08194	20090826	9999	9999	0	0	0
GHCND:USC00415243	LIPAN TX US	301.1	32.56833	-98.08194	20090827	9999	9999	0	0	0
GHCND:USC00415243	LIPAN TX US	301.1	32.56833	-98.08194	20090828	9999	9999	18	0	0
GHCND:USC00415243	LIPAN TX US	301.1	32.56833	-98.08194	20090829	9999	9999	0	0	0
GHCND:USC00415243	LIPAN TX US	301.1	32.56833	-98.08194	20090830	9999	9999	0	0	0
GHCND:USC00415243	LIPAN TX US	301.1	32.56833	-98.08194	20090831	9999	9999	0	0	0
GHCND:USC00415243	LIPAN TX US	301.1	32.56833	-98.08194	20090901	9999	9999	0	0	0
GHCND:USC00415243	LIPAN TX US	301.1	32.56833	-98.08194	20090902	9999	9999	0	0	0
GHCND:USC00415243	LIPAN TX US	301.1	32.56833	-98.08194	20090903	9999	9999	0	0	0
GHCND:USC00415243	LIPAN TX US	301.1	32.56833	-98.08194	20090904	9999	9999	94	0	0
GHCND:USC00415243	LIPAN TX US	301.1	32.56833	-98.08194	20090905	9999	9999	0	0	0
GHCND:USC00415243	LIPAN TX US	301.1	32.56833	-98.08194	20090906	9999	9999	0	0	0
GHCND:USC00415243	LIPAN TX US	301.1	32.56833	-98.08194	20090907	9999	9999	0	0	0
GHCND:USC00415243	LIPAN TX US	301.1	32.56833	-98.08194	20090908	9999	9999	0	0	0

STATION	STATION_NAME	ELEVATION	LATITUDE	LONGITUDE	DATE	DAPR	MDPR	PRCP	SNOW	SNWD
GHCND:USC00415243	LIPAN TX US	301.1	32.56833	-98.08194	20090909	9999	9999	0	0	0
GHCND:USC00415243	LIPAN TX US	301.1	32.56833	-98.08194	20090910	9999	9999	0	0	0
GHCND:USC00415243	LIPAN TX US	301.1	32.56833	-98.08194	20090911	9999	9999	38	0	0
GHCND:USC00415243	LIPAN TX US	301.1	32.56833	-98.08194	20090912	9999	9999	427	0	0
GHCND:USC00415243	LIPAN TX US	301.1	32.56833	-98.08194	20090913	9999	9999	673	0	0
GHCND:USC00415243	LIPAN TX US	301.1	32.56833	-98.08194	20090914	9999	9999	140	0	0
GHCND:USC00415243	LIPAN TX US	301.1	32.56833	-98.08194	20090915	9999	9999	0	0	0
GHCND:USC00415243	LIPAN TX US	301.1	32.56833	-98.08194	20090916	9999	9999	0	0	0
GHCND:USC00415243	LIPAN TX US	301.1	32.56833	-98.08194	20090917	9999	9999	56	0	0
GHCND:USC00415243	LIPAN TX US	301.1	32.56833	-98.08194	20090918	9999	9999	38	0	0
GHCND:USC00415243	LIPAN TX US	301.1	32.56833	-98.08194	20090919	9999	9999	0	0	0
GHCND:USC00415243	LIPAN TX US	301.1	32.56833	-98.08194	20090920	9999	9999	0	0	0
GHCND:USC00415243	LIPAN TX US	301.1	32.56833	-98.08194	20090921	9999	9999	0	0	0
GHCND:USC00415243	LIPAN TX US	301.1	32.56833	-98.08194	20090922	9999	9999	320	0	0
GHCND:USC00415243	LIPAN TX US	301.1	32.56833	-98.08194	20090923	9999	9999	0	0	0
GHCND:USC00415243	LIPAN TX US	301.1	32.56833	-98.08194	20090924	9999	9999	0	0	0
GHCND:USC00415243	LIPAN TX US	301.1	32.56833	-98.08194	20090925	9999	9999	0	0	0
GHCND:USC00415243	LIPAN TX US	301.1	32.56833	-98.08194	20090926	9999	9999	0	0	0
GHCND:USC00415243	LIPAN TX US	301.1	32.56833	-98.08194	20090927	9999	9999	0	0	0
GHCND:USC00415243	LIPAN TX US	301.1	32.56833	-98.08194	20090928	9999	9999	0	0	0
GHCND:USC00415243	LIPAN TX US	301.1	32.56833	-98.08194	20090929	9999	9999	0	0	0
GHCND:USC00415243	LIPAN TX US	301.1	32.56833	-98.08194	20090930	9999	9999	0	0	0
GHCND:USC00415243	LIPAN TX US	301.1	32.56833	-98.08194	20091001	9999	9999	0	0	0
GHCND:USC00415243	LIPAN TX US	301.1	32.56833	-98.08194	20091002	9999	9999	0	0	0
GHCND:USC00415243	LIPAN TX US	301.1	32.56833	-98.08194	20091003	9999	9999	0	0	0
GHCND:USC00415243	LIPAN TX US	301.1	32.56833	-98.08194	20091004	9999	9999	450	0	0
GHCND:USC00415243	LIPAN TX US	301.1	32.56833	-98.08194	20091005	9999	9999	38	0	0
GHCND:USC00415243	LIPAN TX US	301.1	32.56833	-98.08194	20091006	9999	9999	3	0	0
GHCND:USC00415243	LIPAN TX US	301.1	32.56833	-98.08194	20091007	9999	9999	8	0	0
GHCND:USC00415243	LIPAN TX US	301.1	32.56833	-98.08194	20091008	9999	9999	5	0	0
GHCND:USC00415243	LIPAN TX US	301.1	32.56833	-98.08194	20091009	9999	9999	488	0	0
GHCND:USC00415243	LIPAN TX US	301.1	32.56833	-98.08194	20091010	9999	9999	9999	0	0
GHCND:USC00415243	LIPAN TX US	301.1	32.56833	-98.08194	20091011	9999	23	9999	0	0
GHCND:USC00415243	LIPAN TX US	301.1	32.56833	-98.08194	20091012	9999	9999	18	0	0
GHCND:USC00415243	LIPAN TX US	301.1	32.56833	-98.08194	20091013	9999	9999	137	0	0
GHCND:USC00415243	LIPAN TX US	301.1	32.56833	-98.08194	20091014	9999	9999	56	0	0
GHCND:USC00415243	LIPAN TX US	301.1	32.56833	-98.08194	20091015	9999	9999	5	0	0
GHCND:USC00415243	LIPAN TX US	301.1	32.56833	-98.08194	20091016	9999	9999	0	0	0
GHCND:USC00415243	LIPAN TX US	301.1	32.56833	-98.08194	20091017	9999	9999	0	0	0
GHCND:USC00415243	LIPAN TX US	301.1	32.56833	-98.08194	20091018	9999	9999	0	0	0
GHCND:USC00415243	LIPAN TX US	301.1	32.56833	-98.08194	20091019	9999	9999	0	0	0

STATION	STATION_NAME	ELEVATION	LATITUDE	LONGITUDE	DATE	DAPR	MDPR	PRCP	SNOW	SNWD
GHCND:USC00415243	LIPAN TX US	301.1	32.56833	-98.08194	20091020	9999	9999	0	0	0
GHCND:USC00415243	LIPAN TX US	301.1	32.56833	-98.08194	20091021	9999	9999	259	0	0
GHCND:USC00415243	LIPAN TX US	301.1	32.56833	-98.08194	20091022	9999	9999	485	0	0
GHCND:USC00415243	LIPAN TX US	301.1	32.56833	-98.08194	20091023	9999	9999	0	0	0
GHCND:USC00415243	LIPAN TX US	301.1	32.56833	-98.08194	20091024	9999	9999	0	0	0
GHCND:USC00415243	LIPAN TX US	301.1	32.56833	-98.08194	20091025	9999	9999	0	0	0
GHCND:USC00415243	LIPAN TX US	301.1	32.56833	-98.08194	20091026	9999	9999	76	0	0
GHCND:USC00415243	LIPAN TX US	301.1	32.56833	-98.08194	20091027	9999	9999	5	0	0
GHCND:USC00415243	LIPAN TX US	301.1	32.56833	-98.08194	20091028	9999	9999	0	0	0
GHCND:USC00415243	LIPAN TX US	301.1	32.56833	-98.08194	20091029	9999	9999	5	0	0
GHCND:USC00415243	LIPAN TX US	301.1	32.56833	-98.08194	20091030	9999	9999	79	0	0
GHCND:USC00415243	LIPAN TX US	301.1	32.56833	-98.08194	20091031	9999	9999	0	0	0
GHCND:USC00415243	LIPAN TX US	301.1	32.56833	-98.08194	20091101	9999	9999	0	0	0
GHCND:USC00415243	LIPAN TX US	301.1	32.56833	-98.08194	20091102	9999	9999	0	0	0
GHCND:USC00415243	LIPAN TX US	301.1	32.56833	-98.08194	20091103	9999	9999	0	0	0
GHCND:USC00415243	LIPAN TX US	301.1	32.56833	-98.08194	20091104	9999	9999	0	0	0
GHCND:USC00415243	LIPAN TX US	301.1	32.56833	-98.08194	20091105	9999	9999	0	0	0
GHCND:USC00415243	LIPAN TX US	301.1	32.56833	-98.08194	20091106	9999	9999	0	0	0
GHCND:USC00415243	LIPAN TX US	301.1	32.56833	-98.08194	20091107	9999	9999	0	0	0
GHCND:USC00415243	LIPAN TX US	301.1	32.56833	-98.08194	20091108	9999	9999	0	0	0
GHCND:USC00415243	LIPAN TX US	301.1	32.56833	-98.08194	20091109	9999	9999	0	0	0
GHCND:USC00415243	LIPAN TX US	301.1	32.56833	-98.08194	20091110	9999	9999	0	0	0
GHCND:USC00415243	LIPAN TX US	301.1	32.56833	-98.08194	20091111	9999	9999	0	0	0
GHCND:USC00415243	LIPAN TX US	301.1	32.56833	-98.08194	20091112	9999	9999	0	0	0
GHCND:USC00415243	LIPAN TX US	301.1	32.56833	-98.08194	20091113	9999	9999	0	0	0
GHCND:USC00415243	LIPAN TX US	301.1	32.56833	-98.08194	20091114	9999	9999	0	0	0
GHCND:USC00415243	LIPAN TX US	301.1	32.56833	-98.08194	20091115	9999	9999	0	0	0
GHCND:USC00415243	LIPAN TX US	301.1	32.56833	-98.08194	20091116	9999	9999	56	0	0
GHCND:USC00415243	LIPAN TX US	301.1	32.56833	-98.08194	20091117	9999	9999	0	0	0
GHCND:USC00415243	LIPAN TX US	301.1	32.56833	-98.08194	20091118	9999	9999	0	0	0
GHCND:USC00415243	LIPAN TX US	301.1	32.56833	-98.08194	20091119	9999	9999	0	0	0
GHCND:USC00415243	LIPAN TX US	301.1	32.56833	-98.08194	20091120	9999	9999	213	0	0
GHCND:USC00415243	LIPAN TX US	301.1	32.56833	-98.08194	20091121	9999	9999	8	0	0
GHCND:USC00415243	LIPAN TX US	301.1	32.56833	-98.08194	20091122	9999	9999	10	0	0
GHCND:USC00415243	LIPAN TX US	301.1	32.56833	-98.08194	20091123	9999	9999	0	0	0
GHCND:USC00415243	LIPAN TX US	301.1	32.56833	-98.08194	20091124	9999	9999	0	0	0
GHCND:USC00415243	LIPAN TX US	301.1	32.56833	-98.08194	20091125	9999	9999	0	0	0
GHCND:USC00415243	LIPAN TX US	301.1	32.56833	-98.08194	20091126	9999	9999	0	0	0
GHCND:USC00415243	LIPAN TX US	301.1	32.56833	-98.08194	20091127	9999	9999	0	0	0
GHCND:USC00415243	LIPAN TX US	301.1	32.56833	-98.08194	20091128	9999	9999	0	0	0
GHCND:USC00415243	LIPAN TX US	301.1	32.56833	-98.08194	20091129	9999	9999	0	0	0

STATION	STATION_NAME	ELEVATION	LATITUDE	LONGITUDE	DATE	DAPR	MDPR	PRCP	SNOW	SNWD
GHCND:USC00415243	LIPAN TX US	301.1	32.56833	-98.08194	20091130	9999	9999	0	0	0
GHCND:USC00415243	LIPAN TX US	301.1	32.56833	-98.08194	20091201	9999	9999	0	0	0
GHCND:USC00415243	LIPAN TX US	301.1	32.56833	-98.08194	20091202	9999	9999	109	0	0
GHCND:USC00415243	LIPAN TX US	301.1	32.56833	-98.08194	20091203	9999	9999	28	0	0
GHCND:USC00415243	LIPAN TX US	301.1	32.56833	-98.08194	20091204	9999	9999	0	0	0
GHCND:USC00415243	LIPAN TX US	301.1	32.56833	-98.08194	20091205	9999	9999	0	0	0
GHCND:USC00415243	LIPAN TX US	301.1	32.56833	-98.08194	20091206	9999	9999	0	0	0
GHCND:USC00415243	LIPAN TX US	301.1	32.56833	-98.08194	20091207	9999	9999	0	0	0
GHCND:USC00415243	LIPAN TX US	301.1	32.56833	-98.08194	20091208	9999	9999	18	0	0
GHCND:USC00415243	LIPAN TX US	301.1	32.56833	-98.08194	20091209	9999	9999	0	0	0
GHCND:USC00415243	LIPAN TX US	301.1	32.56833	-98.08194	20091210	9999	9999	0	0	0
GHCND:USC00415243	LIPAN TX US	301.1	32.56833	-98.08194	20091211	9999	9999	0	0	0
GHCND:USC00415243	LIPAN TX US	301.1	32.56833	-98.08194	20091212	9999	9999	0	0	0
GHCND:USC00415243	LIPAN TX US	301.1	32.56833	-98.08194	20091213	9999	9999	0	0	0
GHCND:USC00415243	LIPAN TX US	301.1	32.56833	-98.08194	20091214	9999	9999	0	0	0
GHCND:USC00415243	LIPAN TX US	301.1	32.56833	-98.08194	20091215	9999	9999	0	0	0
GHCND:USC00415243	LIPAN TX US	301.1	32.56833	-98.08194	20091216	9999	9999	0	0	0
GHCND:USC00415243	LIPAN TX US	301.1	32.56833	-98.08194	20091217	9999	9999	0	0	0
GHCND:USC00415243	LIPAN TX US	301.1	32.56833	-98.08194	20091218	9999	9999	0	0	0
GHCND:USC00415243	LIPAN TX US	301.1	32.56833	-98.08194	20091219	9999	9999	0	0	0
GHCND:USC00415243	LIPAN TX US	301.1	32.56833	-98.08194	20091220	9999	9999	0	0	0
GHCND:USC00415243	LIPAN TX US	301.1	32.56833	-98.08194	20091221	9999	9999	0	0	0
GHCND:USC00415243	LIPAN TX US	301.1	32.56833	-98.08194	20091222	9999	9999	0	0	0
GHCND:USC00415243	LIPAN TX US	301.1	32.56833	-98.08194	20091223	9999	9999	0	0	0
GHCND:USC00415243	LIPAN TX US	301.1	32.56833	-98.08194	20091224	9999	9999	102	0	0
GHCND:USC00415243	LIPAN TX US	301.1	32.56833	-98.08194	20091225	9999	9999	58	0	0
GHCND:USC00415243	LIPAN TX US	301.1	32.56833	-98.08194	20091226	9999	9999	0	0	0
GHCND:USC00415243	LIPAN TX US	301.1	32.56833	-98.08194	20091227	9999	9999	0	0	0
GHCND:USC00415243	LIPAN TX US	301.1	32.56833	-98.08194	20091228	9999	9999	0	0	0
GHCND:USC00415243	LIPAN TX US	301.1	32.56833	-98.08194	20091229	9999	9999	0	0	0
GHCND:USC00415243	LIPAN TX US	301.1	32.56833	-98.08194	20091230	9999	9999	71	0	0
GHCND:USC00415243	LIPAN TX US	301.1	32.56833	-98.08194	20091231	9999	9999	0	0	0
GHCND:USC00415243	LIPAN TX US	301.1	32.56833	-98.08194	20100101	9999	9999	0	0	0
GHCND:USC00415243	LIPAN TX US	301.1	32.56833	-98.08194	20100102	9999	9999	0	0	0
GHCND:USC00415243	LIPAN TX US	301.1	32.56833	-98.08194	20100103	9999	9999	0	0	0
GHCND:USC00415243	LIPAN TX US	301.1	32.56833	-98.08194	20100104	9999	9999	0	0	0
GHCND:USC00415243	LIPAN TX US	301.1	32.56833	-98.08194	20100105	9999	9999	0	0	0
GHCND:USC00415243	LIPAN TX US	301.1	32.56833	-98.08194	20100106	9999	9999	0	0	0
GHCND:USC00415243	LIPAN TX US	301.1	32.56833	-98.08194	20100107	9999	9999	8	0	0
GHCND:USC00415243	LIPAN TX US	301.1	32.56833	-98.08194	20100108	9999	9999	0	0	0
GHCND:USC00415243	LIPAN TX US	301.1	32.56833	-98.08194	20100109	9999	9999	0	0	0

STATION	STATION_NAME	ELEVATION	LATITUDE	LONGITUDE	DATE	DAPR	MDPR	PRCP	SNOW	SNWD
GHCND:USC00415243	LIPAN TX US	301.1	32.56833	-98.08194	20100110	9999	9999	0	0	0
GHCND:USC00415243	LIPAN TX US	301.1	32.56833	-98.08194	20100111	9999	9999	0	0	0
GHCND:USC00415243	LIPAN TX US	301.1	32.56833	-98.08194	20100112	9999	9999	0	0	0
GHCND:USC00415243	LIPAN TX US	301.1	32.56833	-98.08194	20100113	9999	9999	0	0	0
GHCND:USC00415243	LIPAN TX US	301.1	32.56833	-98.08194	20100114	9999	9999	0	0	0
GHCND:USC00415243	LIPAN TX US	301.1	32.56833	-98.08194	20100115	9999	9999	18	0	0
GHCND:USC00415243	LIPAN TX US	301.1	32.56833	-98.08194	20100116	9999	9999	10	0	0
GHCND:USC00415243	LIPAN TX US	301.1	32.56833	-98.08194	20100117	9999	9999	0	0	0
GHCND:USC00415243	LIPAN TX US	301.1	32.56833	-98.08194	20100118	9999	9999	0	0	0
GHCND:USC00415243	LIPAN TX US	301.1	32.56833	-98.08194	20100119	9999	9999	0	0	0
GHCND:USC00415243	LIPAN TX US	301.1	32.56833	-98.08194	20100120	9999	9999	0	0	0
GHCND:USC00415243	LIPAN TX US	301.1	32.56833	-98.08194	20100121	9999	9999	0	0	0
GHCND:USC00415243	LIPAN TX US	301.1	32.56833	-98.08194	20100122	9999	9999	0	0	0
GHCND:USC00415243	LIPAN TX US	301.1	32.56833	-98.08194	20100123	9999	9999	5	0	0
GHCND:USC00415243	LIPAN TX US	301.1	32.56833	-98.08194	20100124	9999	9999	38	0	0
GHCND:USC00415243	LIPAN TX US	301.1	32.56833	-98.08194	20100125	9999	9999	0	0	0
GHCND:USC00415243	LIPAN TX US	301.1	32.56833	-98.08194	20100126	9999	9999	0	0	0
GHCND:USC00415243	LIPAN TX US	301.1	32.56833	-98.08194	20100127	9999	9999	0	0	0
GHCND:USC00415243	LIPAN TX US	301.1	32.56833	-98.08194	20100128	9999	9999	0	0	0
GHCND:USC00415243	LIPAN TX US	301.1	32.56833	-98.08194	20100129	9999	9999	597	0	0
GHCND:USC00415243	LIPAN TX US	301.1	32.56833	-98.08194	20100130	9999	9999	0	0	0
GHCND:USC00415243	LIPAN TX US	301.1	32.56833	-98.08194	20100131	9999	9999	0	0	0
GHCND:USC00415243	LIPAN TX US	301.1	32.56833	-98.08194	20100201	9999	9999	0	0	0
GHCND:USC00415243	LIPAN TX US	301.1	32.56833	-98.08194	20100202	9999	9999	3	0	0
GHCND:USC00415243	LIPAN TX US	301.1	32.56833	-98.08194	20100203	9999	9999	0	0	0
GHCND:USC00415243	LIPAN TX US	301.1	32.56833	-98.08194	20100204	9999	9999	127	0	0
GHCND:USC00415243	LIPAN TX US	301.1	32.56833	-98.08194	20100205	9999	9999	5	0	0
GHCND:USC00415243	LIPAN TX US	301.1	32.56833	-98.08194	20100206	9999	9999	0	0	0
GHCND:USC00415243	LIPAN TX US	301.1	32.56833	-98.08194	20100207	9999	9999	0	0	0
GHCND:USC00415243	LIPAN TX US	301.1	32.56833	-98.08194	20100208	9999	9999	25	0	0
GHCND:USC00415243	LIPAN TX US	301.1	32.56833	-98.08194	20100209	9999	9999	119	0	0
GHCND:USC00415243	LIPAN TX US	301.1	32.56833	-98.08194	20100210	9999	9999	0	0	0
GHCND:USC00415243	LIPAN TX US	301.1	32.56833	-98.08194	20100211	9999	9999	9999	0	0
GHCND:USC00415243	LIPAN TX US	301.1	32.56833	-98.08194	20100212	9999	234	9999	0	0
GHCND:USC00415243	LIPAN TX US	301.1	32.56833	-98.08194	20100213	9999	9999	0	0	0
GHCND:USC00415243	LIPAN TX US	301.1	32.56833	-98.08194	20100214	9999	9999	0	0	0
GHCND:USC00415243	LIPAN TX US	301.1	32.56833	-98.08194	20100215	9999	9999	0	0	0
GHCND:USC00415243	LIPAN TX US	301.1	32.56833	-98.08194	20100216	9999	9999	0	0	0
GHCND:USC00415243	LIPAN TX US	301.1	32.56833	-98.08194	20100217	9999	9999	0	0	0
GHCND:USC00415243	LIPAN TX US	301.1	32.56833	-98.08194	20100218	9999	9999	0	0	0
GHCND:USC00415243	LIPAN TX US	301.1	32.56833	-98.08194	20100219	9999	9999	0	0	0

STATION	STATION_NAME	ELEVATION	LATITUDE	LONGITUDE	DATE	DAPR	MDPR	PRCP	SNOW	SNWD
GHCND:USC00415243	LIPAN TX US	301.1	32.56833	-98.08194	20100220	9999	9999	0	0	0
GHCND:USC00415243	LIPAN TX US	301.1	32.56833	-98.08194	20100221	9999	9999	0	0	0
GHCND:USC00415243	LIPAN TX US	301.1	32.56833	-98.08194	20100222	9999	9999	0	0	0
GHCND:USC00415243	LIPAN TX US	301.1	32.56833	-98.08194	20100223	9999	9999	0	0	0
GHCND:USC00415243	LIPAN TX US	301.1	32.56833	-98.08194	20100224	9999	9999	25	0	0
GHCND:USC00415243	LIPAN TX US	301.1	32.56833	-98.08194	20100225	9999	9999	0	0	0
GHCND:USC00415243	LIPAN TX US	301.1	32.56833	-98.08194	20100226	9999	9999	0	0	0
GHCND:USC00415243	LIPAN TX US	301.1	32.56833	-98.08194	20100227	9999	9999	0	0	0
GHCND:USC00415243	LIPAN TX US	301.1	32.56833	-98.08194	20100228	9999	9999	0	0	0
GHCND:USC00415243	LIPAN TX US	301.1	32.56833	-98.08194	20100301	9999	9999	0	0	0
GHCND:USC00415243	LIPAN TX US	301.1	32.56833	-98.08194	20100302	9999	9999	188	0	0
GHCND:USC00415243	LIPAN TX US	301.1	32.56833	-98.08194	20100303	9999	9999	0	0	0
GHCND:USC00415243	LIPAN TX US	301.1	32.56833	-98.08194	20100304	9999	9999	0	0	0
GHCND:USC00415243	LIPAN TX US	301.1	32.56833	-98.08194	20100305	9999	9999	0	0	0
GHCND:USC00415243	LIPAN TX US	301.1	32.56833	-98.08194	20100306	9999	9999	0	0	0
GHCND:USC00415243	LIPAN TX US	301.1	32.56833	-98.08194	20100307	9999	9999	58	0	0
GHCND:USC00415243	LIPAN TX US	301.1	32.56833	-98.08194	20100308	9999	9999	25	0	0
GHCND:USC00415243	LIPAN TX US	301.1	32.56833	-98.08194	20100309	9999	9999	119	0	0
GHCND:USC00415243	LIPAN TX US	301.1	32.56833	-98.08194	20100310	9999	9999	0	0	0
GHCND:USC00415243	LIPAN TX US	301.1	32.56833	-98.08194	20100311	9999	9999	10	0	0
GHCND:USC00415243	LIPAN TX US	301.1	32.56833	-98.08194	20100312	9999	9999	0	0	0
GHCND:USC00415243	LIPAN TX US	301.1	32.56833	-98.08194	20100313	9999	9999	0	0	0
GHCND:USC00415243	LIPAN TX US	301.1	32.56833	-98.08194	20100314	9999	9999	0	0	0
GHCND:USC00415243	LIPAN TX US	301.1	32.56833	-98.08194	20100315	9999	9999	0	0	0
GHCND:USC00415243	LIPAN TX US	301.1	32.56833	-98.08194	20100316	9999	9999	102	0	0
GHCND:USC00415243	LIPAN TX US	301.1	32.56833	-98.08194	20100317	9999	9999	30	0	0
GHCND:USC00415243	LIPAN TX US	301.1	32.56833	-98.08194	20100318	9999	9999	0	0	0
GHCND:USC00415243	LIPAN TX US	301.1	32.56833	-98.08194	20100319	9999	9999	0	0	0
GHCND:USC00415243	LIPAN TX US	301.1	32.56833	-98.08194	20100320	9999	9999	221	0	0
GHCND:USC00415243	LIPAN TX US	301.1	32.56833	-98.08194	20100321	9999	9999	3	0	0
GHCND:USC00415243	LIPAN TX US	301.1	32.56833	-98.08194	20100322	9999	9999	0	0	0
GHCND:USC00415243	LIPAN TX US	301.1	32.56833	-98.08194	20100323	9999	9999	0	0	0
GHCND:USC00415243	LIPAN TX US	301.1	32.56833	-98.08194	20100324	9999	9999	0	0	0
GHCND:USC00415243	LIPAN TX US	301.1	32.56833	-98.08194	20100325	9999	9999	64	0	0
GHCND:USC00415243	LIPAN TX US	301.1	32.56833	-98.08194	20100326	9999	9999	0	0	0
GHCND:USC00415243	LIPAN TX US	301.1	32.56833	-98.08194	20100327	9999	9999	0	0	0
GHCND:USC00415243	LIPAN TX US	301.1	32.56833	-98.08194	20100328	9999	9999	0	0	0
GHCND:USC00415243	LIPAN TX US	301.1	32.56833	-98.08194	20100329	9999	9999	0	0	0
GHCND:USC00415243	LIPAN TX US	301.1	32.56833	-98.08194	20100330	9999	9999	0	0	0
GHCND:USC00415243	LIPAN TX US	301.1	32.56833	-98.08194	20100331	9999	9999	0	0	0
GHCND:USC00415243	LIPAN TX US	301.1	32.56833	-98.08194	20100401	9999	9999	0	0	0

STATION	STATION_NAME	ELEVATION	LATITUDE	LONGITUDE	DATE	DAPR	MDPR	PRCP	SNOW	SNWD
GHCND:USC00415243	LIPAN TX US	301.1	32.56833	-98.08194	20100402	9999	9999	0	0	0
GHCND:USC00415243	LIPAN TX US	301.1	32.56833	-98.08194	20100403	9999	9999	0	0	0
GHCND:USC00415243	LIPAN TX US	301.1	32.56833	-98.08194	20100404	9999	9999	0	0	0
GHCND:USC00415243	LIPAN TX US	301.1	32.56833	-98.08194	20100405	9999	9999	0	0	0
GHCND:USC00415243	LIPAN TX US	301.1	32.56833	-98.08194	20100406	9999	9999	0	0	0
GHCND:USC00415243	LIPAN TX US	301.1	32.56833	-98.08194	20100407	9999	9999	0	0	0
GHCND:USC00415243	LIPAN TX US	301.1	32.56833	-98.08194	20100408	9999	9999	0	0	0
GHCND:USC00415243	LIPAN TX US	301.1	32.56833	-98.08194	20100409	9999	9999	0	0	0
GHCND:USC00415243	LIPAN TX US	301.1	32.56833	-98.08194	20100410	9999	9999	0	0	0
GHCND:USC00415243	LIPAN TX US	301.1	32.56833	-98.08194	20100411	9999	9999	0	0	0
GHCND:USC00415243	LIPAN TX US	301.1	32.56833	-98.08194	20100412	9999	9999	0	0	0
GHCND:USC00415243	LIPAN TX US	301.1	32.56833	-98.08194	20100413	9999	9999	0	0	0
GHCND:USC00415243	LIPAN TX US	301.1	32.56833	-98.08194	20100414	9999	9999	0	0	0
GHCND:USC00415243	LIPAN TX US	301.1	32.56833	-98.08194	20100415	9999	9999	0	0	0
GHCND:USC00415243	LIPAN TX US	301.1	32.56833	-98.08194	20100416	9999	9999	8	0	0
GHCND:USC00415243	LIPAN TX US	301.1	32.56833	-98.08194	20100417	9999	9999	221	0	0
GHCND:USC00415243	LIPAN TX US	301.1	32.56833	-98.08194	20100418	9999	9999	721	0	0
GHCND:USC00415243	LIPAN TX US	301.1	32.56833	-98.08194	20100419	9999	9999	48	0	0
GHCND:USC00415243	LIPAN TX US	301.1	32.56833	-98.08194	20100420	9999	9999	0	0	0
GHCND:USC00415243	LIPAN TX US	301.1	32.56833	-98.08194	20100421	9999	9999	0	0	0
GHCND:USC00415243	LIPAN TX US	301.1	32.56833	-98.08194	20100422	9999	9999	0	0	0
GHCND:USC00415243	LIPAN TX US	301.1	32.56833	-98.08194	20100423	9999	9999	84	0	0
GHCND:USC00415243	LIPAN TX US	301.1	32.56833	-98.08194	20100424	9999	9999	15	0	0
GHCND:USC00415243	LIPAN TX US	301.1	32.56833	-98.08194	20100425	9999	9999	0	0	0
GHCND:USC00415243	LIPAN TX US	301.1	32.56833	-98.08194	20100426	9999	9999	0	0	0
GHCND:USC00415243	LIPAN TX US	301.1	32.56833	-98.08194	20100427	9999	9999	0	0	0
GHCND:USC00415243	LIPAN TX US	301.1	32.56833	-98.08194	20100428	9999	9999	0	0	0
GHCND:USC00415243	LIPAN TX US	301.1	32.56833	-98.08194	20100429	9999	9999	0	0	0
GHCND:USC00415243	LIPAN TX US	301.1	32.56833	-98.08194	20100430	9999	9999	0	0	0
GHCND:USC00415243	LIPAN TX US	301.1	32.56833	-98.08194	20100501	9999	9999	0	0	0
GHCND:USC00415243	LIPAN TX US	301.1	32.56833	-98.08194	20100502	9999	9999	0	0	0
GHCND:USC00415243	LIPAN TX US	301.1	32.56833	-98.08194	20100503	9999	9999	0	0	0
GHCND:USC00415243	LIPAN TX US	301.1	32.56833	-98.08194	20100504	9999	9999	41	0	0
GHCND:USC00415243	LIPAN TX US	301.1	32.56833	-98.08194	20100505	9999	9999	0	0	0
GHCND:USC00415243	LIPAN TX US	301.1	32.56833	-98.08194	20100506	9999	9999	0	0	0
GHCND:USC00415243	LIPAN TX US	301.1	32.56833	-98.08194	20100507	9999	9999	0	0	0
GHCND:USC00415243	LIPAN TX US	301.1	32.56833	-98.08194	20100508	9999	9999	0	0	0
GHCND:USC00415243	LIPAN TX US	301.1	32.56833	-98.08194	20100509	9999	9999	5	0	0
GHCND:USC00415243	LIPAN TX US	301.1	32.56833	-98.08194	20100510	9999	9999	0	0	0
GHCND:USC00415243	LIPAN TX US	301.1	32.56833	-98.08194	20100511	9999	9999	0	0	0
GHCND:USC00415243	LIPAN TX US	301.1	32.56833	-98.08194	20100512	9999	9999	0	0	0

STATION	STATION_NAME	ELEVATION	LATITUDE	LONGITUDE	DATE	DAPR	MDPR	PRCP	SNOW	SNWD
GHCND:USC00415243	LIPAN TX US	301.1	32.56833	-98.08194	20100513	9999	9999	13	0	0
GHCND:USC00415243	LIPAN TX US	301.1	32.56833	-98.08194	20100514	9999	9999	178	0	0
GHCND:USC00415243	LIPAN TX US	301.1	32.56833	-98.08194	20100515	9999	9999	411	0	0
GHCND:USC00415243	LIPAN TX US	301.1	32.56833	-98.08194	20100516	9999	9999	8	0	0
GHCND:USC00415243	LIPAN TX US	301.1	32.56833	-98.08194	20100517	9999	9999	0	0	0
GHCND:USC00415243	LIPAN TX US	301.1	32.56833	-98.08194	20100518	9999	9999	640	0	0
GHCND:USC00415243	LIPAN TX US	301.1	32.56833	-98.08194	20100519	9999	9999	0	0	0
GHCND:USC00415243	LIPAN TX US	301.1	32.56833	-98.08194	20100520	9999	9999	0	0	0
GHCND:USC00415243	LIPAN TX US	301.1	32.56833	-98.08194	20100521	9999	9999	0	0	0
GHCND:USC00415243	LIPAN TX US	301.1	32.56833	-98.08194	20100522	9999	9999	0	0	0
GHCND:USC00415243	LIPAN TX US	301.1	32.56833	-98.08194	20100523	9999	9999	0	0	0
GHCND:USC00415243	LIPAN TX US	301.1	32.56833	-98.08194	20100524	9999	9999	0	0	0
GHCND:USC00415243	LIPAN TX US	301.1	32.56833	-98.08194	20100525	9999	9999	0	0	0
GHCND:USC00415243	LIPAN TX US	301.1	32.56833	-98.08194	20100526	9999	9999	0	0	0
GHCND:USC00415243	LIPAN TX US	301.1	32.56833	-98.08194	20100527	9999	9999	0	0	0
GHCND:USC00415243	LIPAN TX US	301.1	32.56833	-98.08194	20100528	9999	9999	0	0	0
GHCND:USC00415243	LIPAN TX US	301.1	32.56833	-98.08194	20100529	9999	9999	0	0	0
GHCND:USC00415243	LIPAN TX US	301.1	32.56833	-98.08194	20100530	9999	9999	0	0	0
GHCND:USC00415243	LIPAN TX US	301.1	32.56833	-98.08194	20100531	9999	9999	0	0	0
GHCND:USC00415243	LIPAN TX US	301.1	32.56833	-98.08194	20100601	9999	9999	0	0	0
GHCND:USC00415243	LIPAN TX US	301.1	32.56833	-98.08194	20100602	9999	9999	0	0	0
GHCND:USC00415243	LIPAN TX US	301.1	32.56833	-98.08194	20100603	9999	9999	0	0	0
GHCND:USC00415243	LIPAN TX US	301.1	32.56833	-98.08194	20100604	9999	9999	13	0	0
GHCND:USC00415243	LIPAN TX US	301.1	32.56833	-98.08194	20100605	9999	9999	0	0	0
GHCND:USC00415243	LIPAN TX US	301.1	32.56833	-98.08194	20100606	9999	9999	0	0	0
GHCND:USC00415243	LIPAN TX US	301.1	32.56833	-98.08194	20100607	9999	9999	0	0	0
GHCND:USC00415243	LIPAN TX US	301.1	32.56833	-98.08194	20100608	9999	9999	0	0	0
GHCND:USC00415243	LIPAN TX US	301.1	32.56833	-98.08194	20100609	9999	9999	0	0	0
GHCND:USC00415243	LIPAN TX US	301.1	32.56833	-98.08194	20100610	9999	9999	0	0	0
GHCND:USC00415243	LIPAN TX US	301.1	32.56833	-98.08194	20100611	9999	9999	0	0	0
GHCND:USC00415243	LIPAN TX US	301.1	32.56833	-98.08194	20100612	9999	9999	0	0	0
GHCND:USC00415243	LIPAN TX US	301.1	32.56833	-98.08194	20100613	9999	9999	0	0	0
GHCND:USC00415243	LIPAN TX US	301.1	32.56833	-98.08194	20100614	9999	9999	0	0	0
GHCND:USC00415243	LIPAN TX US	301.1	32.56833	-98.08194	20100615	9999	9999	150	0	0
GHCND:USC00415243	LIPAN TX US	301.1	32.56833	-98.08194	20100616	9999	9999	36	0	0
GHCND:USC00415243	LIPAN TX US	301.1	32.56833	-98.08194	20100617	9999	9999	0	0	0
GHCND:USC00415243	LIPAN TX US	301.1	32.56833	-98.08194	20100618	9999	9999	0	0	0
GHCND:USC00415243	LIPAN TX US	301.1	32.56833	-98.08194	20100619	9999	9999	0	0	0
GHCND:USC00415243	LIPAN TX US	301.1	32.56833	-98.08194	20100620	9999	9999	0	0	0
GHCND:USC00415243	LIPAN TX US	301.1	32.56833	-98.08194	20100621	9999	9999	0	0	0
GHCND:USC00415243	LIPAN TX US	301.1	32.56833	-98.08194	20100622	9999	9999	0	0	0



STATION	STATION_NAME	ELEVATION	LATITUDE	LONGITUDE	DATE	DAPR	MDPR	PRCP	SNOW	SNWD
GHCND:USC00415243	LIPAN TX US	301.1	32.56833	-98.08194	20100623	9999	9999	0	0	0
GHCND:USC00415243	LIPAN TX US	301.1	32.56833	-98.08194	20100624	9999	9999	0	0	0
GHCND:USC00415243	LIPAN TX US	301.1	32.56833	-98.08194	20100625	9999	9999	69	0	0
GHCND:USC00415243	LIPAN TX US	301.1	32.56833	-98.08194	20100626	9999	9999	0	0	0
GHCND:USC00415243	LIPAN TX US	301.1	32.56833	-98.08194	20100627	9999	9999	0	0	0
GHCND:USC00415243	LIPAN TX US	301.1	32.56833	-98.08194	20100628	9999	9999	0	0	0
GHCND:USC00415243	LIPAN TX US	301.1	32.56833	-98.08194	20100629	9999	9999	43	0	0
GHCND:USC00415243	LIPAN TX US	301.1	32.56833	-98.08194	20100630	9999	9999	5	0	0
GHCND:USC00415243	LIPAN TX US	301.1	32.56833	-98.08194	20100701	9999	9999	15	0	0
GHCND:USC00415243	LIPAN TX US	301.1	32.56833	-98.08194	20100702	9999	9999	20	0	0
GHCND:USC00415243	LIPAN TX US	301.1	32.56833	-98.08194	20100703	9999	9999	216	0	0
GHCND:USC00415243	LIPAN TX US	301.1	32.56833	-98.08194	20100704	9999	9999	0	0	0
GHCND:USC00415243	LIPAN TX US	301.1	32.56833	-98.08194	20100705	9999	9999	0	0	0
GHCND:USC00415243	LIPAN TX US	301.1	32.56833	-98.08194	20100706	9999	9999	0	0	0
GHCND:USC00415243	LIPAN TX US	301.1	32.56833	-98.08194	20100707	9999	9999	51	0	0
GHCND:USC00415243	LIPAN TX US	301.1	32.56833	-98.08194	20100708	9999	9999	5	0	0
GHCND:USC00415243	LIPAN TX US	301.1	32.56833	-98.08194	20100709	9999	9999	69	0	0
GHCND:USC00415243	LIPAN TX US	301.1	32.56833	-98.08194	20100710	9999	9999	246	0	0
GHCND:USC00415243	LIPAN TX US	301.1	32.56833	-98.08194	20100711	9999	9999	10	0	0
GHCND:USC00415243	LIPAN TX US	301.1	32.56833	-98.08194	20100712	9999	9999	0	0	0
GHCND:USC00415243	LIPAN TX US	301.1	32.56833	-98.08194	20100713	9999	9999	0	0	0
GHCND:USC00415243	LIPAN TX US	301.1	32.56833	-98.08194	20100714	9999	9999	0	0	0
GHCND:USC00415243	LIPAN TX US	301.1	32.56833	-98.08194	20100715	9999	9999	0	0	0
GHCND:USC00415243	LIPAN TX US	301.1	32.56833	-98.08194	20100716	9999	9999	0	0	0
GHCND:USC00415243	LIPAN TX US	301.1	32.56833	-98.08194	20100717	9999	9999	0	0	0
GHCND:USC00415243	LIPAN TX US	301.1	32.56833	-98.08194	20100718	9999	9999	0	0	0
GHCND:USC00415243	LIPAN TX US	301.1	32.56833	-98.08194	20100719	9999	9999	0	0	0
GHCND:USC00415243	LIPAN TX US	301.1	32.56833	-98.08194	20100720	9999	9999	0	0	0
GHCND:USC00415243	LIPAN TX US	301.1	32.56833	-98.08194	20100721	9999	9999	0	0	0
GHCND:USC00415243	LIPAN TX US	301.1	32.56833	-98.08194	20100722	9999	9999	0	0	0
GHCND:USC00415243	LIPAN TX US	301.1	32.56833	-98.08194	20100723	9999	9999	0	0	0
GHCND:USC00415243	LIPAN TX US	301.1	32.56833	-98.08194	20100724	9999	9999	0	0	0
GHCND:USC00415243	LIPAN TX US	301.1	32.56833	-98.08194	20100725	9999	9999	0	0	0
GHCND:USC00415243	LIPAN TX US	301.1	32.56833	-98.08194	20100726	9999	9999	0	0	0
GHCND:USC00415243	LIPAN TX US	301.1	32.56833	-98.08194	20100727	9999	9999	23	0	0
GHCND:USC00415243	LIPAN TX US	301.1	32.56833	-98.08194	20100728	9999	9999	127	0	0
GHCND:USC00415243	LIPAN TX US	301.1	32.56833	-98.08194	20100729	9999	9999	0	0	0
GHCND:USC00415243	LIPAN TX US	301.1	32.56833	-98.08194	20100730	9999	9999	0	0	0
GHCND:USC00415243	LIPAN TX US	301.1	32.56833	-98.08194	20100731	9999	9999	0	0	0
GHCND:USC00415243	LIPAN TX US	301.1	32.56833	-98.08194	20100801	9999	9999	0	0	0
GHCND:USC00415243	LIPAN TX US	301.1	32.56833	-98.08194	20100802	9999	9999	0	0	0

STATION	STATION_NAME	ELEVATION	LATITUDE	LONGITUDE	DATE	DAPR	MDPR	PRCP	SNOW	SNWD
GHCND:USC00415243	LIPAN TX US	301.1	32.56833	-98.08194	20100803	9999	9999	0	0	0
GHCND:USC00415243	LIPAN TX US	301.1	32.56833	-98.08194	20100804	9999	9999	0	0	0
GHCND:USC00415243	LIPAN TX US	301.1	32.56833	-98.08194	20100805	9999	9999	0	0	0
GHCND:USC00415243	LIPAN TX US	301.1	32.56833	-98.08194	20100806	9999	9999	0	0	0
GHCND:USC00415243	LIPAN TX US	301.1	32.56833	-98.08194	20100807	9999	9999	71	0	0
GHCND:USC00415243	LIPAN TX US	301.1	32.56833	-98.08194	20100808	9999	9999	0	0	0
GHCND:USC00415243	LIPAN TX US	301.1	32.56833	-98.08194	20100809	9999	9999	0	0	0
GHCND:USC00415243	LIPAN TX US	301.1	32.56833	-98.08194	20100810	9999	9999	0	0	0
GHCND:USC00415243	LIPAN TX US	301.1	32.56833	-98.08194	20100811	9999	9999	0	0	0
GHCND:USC00415243	LIPAN TX US	301.1	32.56833	-98.08194	20100812	9999	9999	0	0	0
GHCND:USC00415243	LIPAN TX US	301.1	32.56833	-98.08194	20100813	9999	9999	0	0	0
GHCND:USC00415243	LIPAN TX US	301.1	32.56833	-98.08194	20100814	9999	9999	0	0	0
GHCND:USC00415243	LIPAN TX US	301.1	32.56833	-98.08194	20100815	9999	9999	0	0	0
GHCND:USC00415243	LIPAN TX US	301.1	32.56833	-98.08194	20100816	9999	9999	0	0	0
GHCND:USC00415243	LIPAN TX US	301.1	32.56833	-98.08194	20100817	9999	9999	61	0	0
GHCND:USC00415243	LIPAN TX US	301.1	32.56833	-98.08194	20100818	9999	9999	0	0	0
GHCND:USC00415243	LIPAN TX US	301.1	32.56833	-98.08194	20100819	9999	9999	0	0	0
GHCND:USC00415243	LIPAN TX US	301.1	32.56833	-98.08194	20100820	9999	9999	0	0	0
GHCND:USC00415243	LIPAN TX US	301.1	32.56833	-98.08194	20100821	9999	9999	0	0	0
GHCND:USC00415243	LIPAN TX US	301.1	32.56833	-98.08194	20100822	9999	9999	0	0	0
GHCND:USC00415243	LIPAN TX US	301.1	32.56833	-98.08194	20100823	9999	9999	0	0	0
GHCND:USC00415243	LIPAN TX US	301.1	32.56833	-98.08194	20100824	9999	9999	0	0	0
GHCND:USC00415243	LIPAN TX US	301.1	32.56833	-98.08194	20100825	9999	9999	3	0	0
GHCND:USC00415243	LIPAN TX US	301.1	32.56833	-98.08194	20100826	9999	9999	0	0	0
GHCND:USC00415243	LIPAN TX US	301.1	32.56833	-98.08194	20100827	9999	9999	0	0	0
GHCND:USC00415243	LIPAN TX US	301.1	32.56833	-98.08194	20100828	9999	9999	0	0	0
GHCND:USC00415243	LIPAN TX US	301.1	32.56833	-98.08194	20100829	9999	9999	0	0	0
GHCND:USC00415243	LIPAN TX US	301.1	32.56833	-98.08194	20100830	9999	9999	0	0	0
GHCND:USC00415243	LIPAN TX US	301.1	32.56833	-98.08194	20100831	9999	9999	0	0	0
GHCND:USC00415243	LIPAN TX US	301.1	32.56833	-98.08194	20100901	9999	9999	0	0	0
GHCND:USC00415243	LIPAN TX US	301.1	32.56833	-98.08194	20100902	9999	9999	472	0	0
GHCND:USC00415243	LIPAN TX US	301.1	32.56833	-98.08194	20100903	9999	9999	251	0	0
GHCND:USC00415243	LIPAN TX US	301.1	32.56833	-98.08194	20100904	9999	9999	0	0	0
GHCND:USC00415243	LIPAN TX US	301.1	32.56833	-98.08194	20100905	9999	9999	0	0	0
GHCND:USC00415243	LIPAN TX US	301.1	32.56833	-98.08194	20100906	9999	9999	0	0	0
GHCND:USC00415243	LIPAN TX US	301.1	32.56833	-98.08194	20100907	9999	9999	0	0	0
GHCND:USC00415243	LIPAN TX US	301.1	32.56833	-98.08194	20100908	9999	9999	838	0	0
GHCND:USC00415243	LIPAN TX US	301.1	32.56833	-98.08194	20100909	9999	9999	0	0	0
GHCND:USC00415243	LIPAN TX US	301.1	32.56833	-98.08194	20100910	9999	9999	0	0	0
GHCND:USC00415243	LIPAN TX US	301.1	32.56833	-98.08194	20100911	9999	9999	8	0	0
GHCND:USC00415243	LIPAN TX US	301.1	32.56833	-98.08194	20100912	9999	9999	0	0	0

STATION	STATION_NAME	ELEVATION	LATITUDE	LONGITUDE	DATE	DAPR	MDPR	PRCP	SNOW	SNWD
GHCND:USC00415243	LIPAN TX US	301.1	32.56833	-98.08194	20100913	9999	9999	0	0	0
GHCND:USC00415243	LIPAN TX US	301.1	32.56833	-98.08194	20100914	9999	9999	0	0	0
GHCND:USC00415243	LIPAN TX US	301.1	32.56833	-98.08194	20100915	9999	9999	0	0	0
GHCND:USC00415243	LIPAN TX US	301.1	32.56833	-98.08194	20100916	9999	9999	0	0	0
GHCND:USC00415243	LIPAN TX US	301.1	32.56833	-98.08194	20100917	9999	9999	0	0	0
GHCND:USC00415243	LIPAN TX US	301.1	32.56833	-98.08194	20100918	9999	9999	0	0	0
GHCND:USC00415243	LIPAN TX US	301.1	32.56833	-98.08194	20100919	9999	9999	0	0	0
GHCND:USC00415243	LIPAN TX US	301.1	32.56833	-98.08194	20100920	9999	9999	0	0	0
GHCND:USC00415243	LIPAN TX US	301.1	32.56833	-98.08194	20100921	9999	9999	0	0	0
GHCND:USC00415243	LIPAN TX US	301.1	32.56833	-98.08194	20100922	9999	9999	0	0	0
GHCND:USC00415243	LIPAN TX US	301.1	32.56833	-98.08194	20100923	9999	9999	15	0	0
GHCND:USC00415243	LIPAN TX US	301.1	32.56833	-98.08194	20100924	9999	9999	0	0	0
GHCND:USC00415243	LIPAN TX US	301.1	32.56833	-98.08194	20100925	9999	9999	13	0	0
GHCND:USC00415243	LIPAN TX US	301.1	32.56833	-98.08194	20100926	9999	9999	356	0	0
GHCND:USC00415243	LIPAN TX US	301.1	32.56833	-98.08194	20100927	9999	9999	0	0	0
GHCND:USC00415243	LIPAN TX US	301.1	32.56833	-98.08194	20100928	9999	9999	0	0	0
GHCND:USC00415243	LIPAN TX US	301.1	32.56833	-98.08194	20100929	9999	9999	0	0	0
GHCND:USC00415243	LIPAN TX US	301.1	32.56833	-98.08194	20100930	9999	9999	0	0	0
GHCND:USC00415243	LIPAN TX US	301.1	32.56833	-98.08194	20101001	9999	9999	0	0	0
GHCND:USC00415243	LIPAN TX US	301.1	32.56833	-98.08194	20101002	9999	9999	0	0	0
GHCND:USC00415243	LIPAN TX US	301.1	32.56833	-98.08194	20101003	9999	9999	0	0	0
GHCND:USC00415243	LIPAN TX US	301.1	32.56833	-98.08194	20101004	9999	9999	0	0	0
GHCND:USC00415243	LIPAN TX US	301.1	32.56833	-98.08194	20101005	9999	9999	0	0	0
GHCND:USC00415243	LIPAN TX US	301.1	32.56833	-98.08194	20101006	9999	9999	0	0	0
GHCND:USC00415243	LIPAN TX US	301.1	32.56833	-98.08194	20101007	9999	9999	0	0	0
GHCND:USC00415243	LIPAN TX US	301.1	32.56833	-98.08194	20101008	9999	9999	0	0	0
GHCND:USC00415243	LIPAN TX US	301.1	32.56833	-98.08194	20101009	9999	9999	0	0	0
GHCND:USC00415243	LIPAN TX US	301.1	32.56833	-98.08194	20101010	9999	9999	0	0	0
GHCND:USC00415243	LIPAN TX US	301.1	32.56833	-98.08194	20101011	9999	9999	0	0	0
GHCND:USC00415243	LIPAN TX US	301.1	32.56833	-98.08194	20101012	9999	9999	0	0	0
GHCND:USC00415243	LIPAN TX US	301.1	32.56833	-98.08194	20101013	9999	9999	0	0	0
GHCND:USC00415243	LIPAN TX US	301.1	32.56833	-98.08194	20101014	9999	9999	0	0	0
GHCND:USC00415243	LIPAN TX US	301.1	32.56833	-98.08194	20101015	9999	9999	0	0	0
GHCND:USC00415243	LIPAN TX US	301.1	32.56833	-98.08194	20101016	9999	9999	0	0	0
GHCND:USC00415243	LIPAN TX US	301.1	32.56833	-98.08194	20101017	9999	9999	0	0	0
GHCND:USC00415243	LIPAN TX US	301.1	32.56833	-98.08194	20101018	9999	9999	0	0	0
GHCND:USC00415243	LIPAN TX US	301.1	32.56833	-98.08194	20101019	9999	9999	0	0	0
GHCND:USC00415243	LIPAN TX US	301.1	32.56833	-98.08194	20101020	9999	9999	130	0	0
GHCND:USC00415243	LIPAN TX US	301.1	32.56833	-98.08194	20101021	9999	9999	0	0	0
GHCND:USC00415243	LIPAN TX US	301.1	32.56833	-98.08194	20101022	9999	9999	0	0	0
GHCND:USC00415243	LIPAN TX US	301.1	32.56833	-98.08194	20101023	9999	9999	0	0	0























STATION	STATION_NAME	ELEVATION	LATITUDE	LONGITUDE	DATE	DAPR	MDPR	PRCP	SNOW	SNWD
GHCND:USC00415243	LIPAN TX US	301.1	32.56833	-98.08194	20111216		2	279	9999	9999
GHCND:USC00415243	LIPAN TX US	301.1	32.56833	-98.08194	20111217	9999	9999	0	9999	9999
GHCND:USC00415243	LIPAN TX US	301.1	32.56833	-98.08194	20111218	9999	9999	0	9999	9999
GHCND:USC00415243	LIPAN TX US	301.1	32.56833	-98.08194	20111219	9999	9999	0	9999	9999
GHCND:USC00415243	LIPAN TX US	301.1	32.56833	-98.08194	20111220	9999	9999	69	9999	9999
GHCND:USC00415243	LIPAN TX US	301.1	32.56833	-98.08194	20111221	9999	9999	0	9999	9999
GHCND:USC00415243	LIPAN TX US	301.1	32.56833	-98.08194	20111222	9999	9999	0	9999	9999
GHCND:USC00415243	LIPAN TX US	301.1	32.56833	-98.08194	20111223	9999	9999	0	9999	9999
GHCND:USC00415243	LIPAN TX US	301.1	32.56833	-98.08194	20111224	9999	9999	0	9999	9999
GHCND:USC00415243	LIPAN TX US	301.1	32.56833	-98.08194	20111227		3	48	9999	9999
GHCND:USC00415243	LIPAN TX US	301.1	32.56833	-98.08194	20111228	9999	9999	0	9999	9999
GHCND:USC00415243	LIPAN TX US	301.1	32.56833	-98.08194	20111229	9999	9999	0	9999	9999
GHCND:USC00415243	LIPAN TX US	301.1	32.56833	-98.08194	20111230	9999	9999	0	9999	9999
GHCND:USC00415243	LIPAN TX US	301.1	32.56833	-98.08194	20111231	9999	9999	0	9999	9999
GHCND:USC00415243	LIPAN TX US	301.1	32.56833	-98.08194	20120101	9999	9999	0	9999	9999
GHCND:USC00415243	LIPAN TX US	301.1	32.56833	-98.08194	20120102	9999	9999	0	9999	9999
GHCND:USC00415243	LIPAN TX US	301.1	32.56833	-98.08194	20120103	9999	9999	0	9999	9999
GHCND:USC00415243	LIPAN TX US	301.1	32.56833	-98.08194	20120104	9999	9999	0	9999	9999
GHCND:USC00415243	LIPAN TX US	301.1	32.56833	-98.08194	20120105	9999	9999	0	9999	9999
GHCND:USC00415243	LIPAN TX US	301.1	32.56833	-98.08194	20120106	9999	9999	0	9999	9999
GHCND:USC00415243	LIPAN TX US	301.1	32.56833	-98.08194	20120107	9999	9999	0	9999	9999
GHCND:USC00415243	LIPAN TX US	301.1	32.56833	-98.08194	20120108	9999	9999	0	9999	9999
GHCND:USC00415243	LIPAN TX US	301.1	32.56833	-98.08194	20120109	9999	9999	150	9999	9999
GHCND:USC00415243	LIPAN TX US	301.1	32.56833	-98.08194	20120110	9999	9999	320	9999	9999
GHCND:USC00415243	LIPAN TX US	301.1	32.56833	-98.08194	20120111	9999	9999	0	9999	9999
GHCND:USC00415243	LIPAN TX US	301.1	32.56833	-98.08194	20120112	9999	9999	0	9999	9999
GHCND:USC00415243	LIPAN TX US	301.1	32.56833	-98.08194	20120113	9999	9999	0	9999	9999
GHCND:USC00415243	LIPAN TX US	301.1	32.56833	-98.08194	20120114	9999	9999	0	9999	9999
GHCND:USC00415243	LIPAN TX US	301.1	32.56833	-98.08194	20120115	9999	9999	0	9999	9999
GHCND:USC00415243	LIPAN TX US	301.1	32.56833	-98.08194	20120116	9999	9999	0	9999	9999
GHCND:USC00415243	LIPAN TX US	301.1	32.56833	-98.08194	20120117	9999	9999	0	9999	9999
GHCND:USC00415243	LIPAN TX US	301.1	32.56833	-98.08194	20120118	9999	9999	0	9999	9999
GHCND:USC00415243	LIPAN TX US	301.1	32.56833	-98.08194	20120119	9999	9999	0	9999	9999
GHCND:USC00415243	LIPAN TX US	301.1	32.56833	-98.08194	20120120	9999	9999	0	9999	9999
GHCND:USC00415243	LIPAN TX US	301.1	32.56833	-98.08194	20120121	9999	9999	0	9999	9999
GHCND:USC00415243	LIPAN TX US	301.1	32.56833	-98.08194	20120122	9999	9999	0	9999	9999
GHCND:USC00415243	LIPAN TX US	301.1	32.56833	-98.08194	20120123	9999	9999	0	9999	9999
GHCND:USC00415243	LIPAN TX US	301.1	32.56833	-98.08194	20120124	9999	9999	0	9999	9999
GHCND:USC00415243	LIPAN TX US	301.1	32.56833	-98.08194	20120125	9999	9999	1133	9999	9999
GHCND:USC00415243	LIPAN TX US	301.1	32.56833	-98.08194	20120126	9999	9999	190	9999	9999
GHCND:USC00415243	LIPAN TX US	301.1	32.56833	-98.08194	20120127	9999	9999	0	9999	9999













STATION	STATION_NAME	ELEVATION	LATITUDE	LONGITUDE	DATE	DAPR	MDPR	PRCP	SNOW	SNWD
GHCND:USC00415243	LIPAN TX US	301.1	32.56833	-98.08194	20120820	9999	9999	0	9999	9999
GHCND:USC00415243	LIPAN TX US	301.1	32.56833	-98.08194	20120821	9999	9999	102	9999	9999
GHCND:USC00415243	LIPAN TX US	301.1	32.56833	-98.08194	20120822	9999	9999	102	9999	9999
GHCND:USC00415243	LIPAN TX US	301.1	32.56833	-98.08194	20120823	9999	9999	0	9999	9999
GHCND:USC00415243	LIPAN TX US	301.1	32.56833	-98.08194	20120824	9999	9999	0	9999	9999
GHCND:USC00415243	LIPAN TX US	301.1	32.56833	-98.08194	20120825	9999	9999	0	9999	9999
GHCND:USC00415243	LIPAN TX US	301.1	32.56833	-98.08194	20120827	2	28	9999	9999	9999
GHCND:USC00415243	LIPAN TX US	301.1	32.56833	-98.08194	20120828	9999	9999	0	9999	9999
GHCND:USC00415243	LIPAN TX US	301.1	32.56833	-98.08194	20120829	9999	9999	0	9999	9999
GHCND:USC00415243	LIPAN TX US	301.1	32.56833	-98.08194	20120830	9999	9999	0	9999	9999
GHCND:USC00415243	LIPAN TX US	301.1	32.56833	-98.08194	20120831	9999	9999	0	9999	9999
GHCND:USC00415243	LIPAN TX US	301.1	32.56833	-98.08194	20120901	9999	9999	0	9999	9999
GHCND:USC00415243	LIPAN TX US	301.1	32.56833	-98.08194	20120902	9999	9999	0	9999	9999
GHCND:USC00415243	LIPAN TX US	301.1	32.56833	-98.08194	20120903	9999	9999	0	9999	9999
GHCND:USC00415243	LIPAN TX US	301.1	32.56833	-98.08194	20120904	9999	9999	0	9999	9999
GHCND:USC00415243	LIPAN TX US	301.1	32.56833	-98.08194	20120905	9999	9999	0	9999	9999
GHCND:USC00415243	LIPAN TX US	301.1	32.56833	-98.08194	20120906	9999	9999	0	9999	9999
GHCND:USC00415243	LIPAN TX US	301.1	32.56833	-98.08194	20120907	9999	9999	0	9999	9999
GHCND:USC00415243	LIPAN TX US	301.1	32.56833	-98.08194	20120908	9999	9999	0	9999	9999
GHCND:USC00415243	LIPAN TX US	301.1	32.56833	-98.08194	20120909	9999	9999	0	9999	9999
GHCND:USC00415243	LIPAN TX US	301.1	32.56833	-98.08194	20120910	9999	9999	0	9999	9999
GHCND:USC00415243	LIPAN TX US	301.1	32.56833	-98.08194	20120911	9999	9999	0	9999	9999
GHCND:USC00415243	LIPAN TX US	301.1	32.56833	-98.08194	20120912	9999	9999	0	9999	9999
GHCND:USC00415243	LIPAN TX US	301.1	32.56833	-98.08194	20120913	9999	9999	0	9999	9999
GHCND:USC00415243	LIPAN TX US	301.1	32.56833	-98.08194	20120914	9999	9999	472	9999	9999
GHCND:USC00415243	LIPAN TX US	301.1	32.56833	-98.08194	20120916	2	36	9999	9999	9999
GHCND:USC00415243	LIPAN TX US	301.1	32.56833	-98.08194	20120917	9999	9999	3	9999	9999
GHCND:USC00415243	LIPAN TX US	301.1	32.56833	-98.08194	20120918	9999	9999	0	9999	9999
GHCND:USC00415243	LIPAN TX US	301.1	32.56833	-98.08194	20120919	9999	9999	0	9999	9999
GHCND:USC00415243	LIPAN TX US	301.1	32.56833	-98.08194	20120920	9999	9999	0	9999	9999
GHCND:USC00415243	LIPAN TX US	301.1	32.56833	-98.08194	20120921	9999	9999	0	9999	9999
GHCND:USC00415243	LIPAN TX US	301.1	32.56833	-98.08194	20120922	9999	9999	0	9999	9999
GHCND:USC00415243	LIPAN TX US	301.1	32.56833	-98.08194	20120923	9999	9999	0	9999	9999
GHCND:USC00415243	LIPAN TX US	301.1	32.56833	-98.08194	20120924	9999	9999	0	9999	9999
GHCND:USC00415243	LIPAN TX US	301.1	32.56833	-98.08194	20120925	9999	9999	0	9999	9999
GHCND:USC00415243	LIPAN TX US	301.1	32.56833	-98.08194	20120926	9999	9999	0	9999	9999
GHCND:USC00415243	LIPAN TX US	301.1	32.56833	-98.08194	20120927	9999	9999	0	9999	9999
GHCND:USC00415243	LIPAN TX US	301.1	32.56833	-98.08194	20120928	9999	9999	0	9999	9999
GHCND:USC00415243	LIPAN TX US	301.1	32.56833	-98.08194	20120929	9999	9999	102	9999	9999
GHCND:USC00415243	LIPAN TX US	301.1	32.56833	-98.08194	20120930	9999	9999	335	9999	9999
GHCND:USC00415243	LIPAN TX US	301.1	32.56833	-98.08194	20121001	9999	9999	33	9999	9999




## Randall Lantz

**From:** NCDC CDO [noreply@noaa.gov]  
**Sent:** Tuesday, November 20, 2012 8:33 AM  
**To:** Randall Lantz  
**Subject:** Climate Data Online request 107186 complete

You are receiving this email because a request was made using this email address at the NCDC Climate Data Online website. This email is automatically created and distributed; please do not reply to this email.  
To ensure you receive emails from NCDC, please add [noreply@noaa.gov](mailto:noreply@noaa.gov) to your address book.

Having issues reading this email?  
[Click here to view in your browser.](#)



## Your data request is complete and ready to download <http://www1.ncdc.noaa.gov/pub/orders/107186.csv>

### Order Summary

**Order Number:** 107186

**Order Status:** Complete

**Requested Format:** Custom GHCN-Daily CSV

**Email Address:** [rlantz@enercon.com](mailto:rlantz@enercon.com)

**Date Submitted:** 2012-11-20 9:18 EST

**Date Completed:** 2012-11-20 9:32 EST

### Period of Request

**Start Date:** 9/1/1971

**End Date:** 10/15/2012

### Documentation

**Link:** [View Documentation for ordered data](#)

### Requested Data

**Custom Options:** Station name, Geographic location

**Stations:** **GHCND:USC00416060 - MORGAN MILL, TX US**

**Data Types:** **DAPR** - Number of days included in the multiday precipitation total (MDPR)  
**SNWD** - Snow depth (mm)  
**MDPR** - Multiday precipitation total (tenths of mm; use with DAPR and DWPR, if available)  
**SNOW** - Snowfall (mm)  
**PRCP** - Precipitation (tenths of mm)

### CERTIFICATION

Certain data sets can be certified for court cases or insurance claims. Certification fees vary based on the amount of data requested. [Learn more about certification.](#)

### HELPFUL LINKS

[Track your request online](#)

[View the documentation for the data you ordered](#)

[Climate Data Online website](#)

[Report a problem](#)

### DID YOU KNOW?

The easiest way to download the files from this email is via right-click (Windows/Linux) or Command-Click (Mac)

Orders only reside on the server for up to 40 days

Data downloads are offered in multiple formats including Adobe PDF, fixed-width ASCII Text (.dat), and comma-separated value (.csv) files.

[NCDC](#) | [Climate Data Online](#) | [Check request status](#) | [CDO Help](#) | [FAQs](#) | [Data samples & documentation](#) | [Contact Us](#)

**Mailing Address:** National Climatic Data Center, Federal Building, 151 Patton Avenue, Asheville NC 28801-5001  
**Phone:** 828-271-4800 **Fax:** 828-271-4876



STATION	STATION_NAME	ELEVATION	LATITUDE	LONGITUDE	DATE	DAPR	MDPR	PRCP	SNOW	SNWD
GHCND:USC00416060	MORGAN MILL TX US	320	32.38333	-98.16667	19711014	9999	9999	0	0	0
GHCND:USC00416060	MORGAN MILL TX US	320	32.38333	-98.16667	19711015	9999	9999	0	0	0
GHCND:USC00416060	MORGAN MILL TX US	320	32.38333	-98.16667	19711016	9999	9999	0	0	0
GHCND:USC00416060	MORGAN MILL TX US	320	32.38333	-98.16667	19711017	9999	9999	0	0	0
GHCND:USC00416060	MORGAN MILL TX US	320	32.38333	-98.16667	19711018	9999	9999	127	0	0
GHCND:USC00416060	MORGAN MILL TX US	320	32.38333	-98.16667	19711019	9999	9999	236	0	0
GHCND:USC00416060	MORGAN MILL TX US	320	32.38333	-98.16667	19711020	9999	9999	495	0	0
GHCND:USC00416060	MORGAN MILL TX US	320	32.38333	-98.16667	19711021	9999	9999	0	0	0
GHCND:USC00416060	MORGAN MILL TX US	320	32.38333	-98.16667	19711022	9999	9999	0	0	0
GHCND:USC00416060	MORGAN MILL TX US	320	32.38333	-98.16667	19711023	9999	9999	0	0	0
GHCND:USC00416060	MORGAN MILL TX US	320	32.38333	-98.16667	19711024	9999	9999	0	0	0
GHCND:USC00416060	MORGAN MILL TX US	320	32.38333	-98.16667	19711025	9999	9999	0	0	0
GHCND:USC00416060	MORGAN MILL TX US	320	32.38333	-98.16667	19711026	9999	9999	0	0	0
GHCND:USC00416060	MORGAN MILL TX US	320	32.38333	-98.16667	19711027	9999	9999	132	0	0
GHCND:USC00416060	MORGAN MILL TX US	320	32.38333	-98.16667	19711028	9999	9999	0	0	0
GHCND:USC00416060	MORGAN MILL TX US	320	32.38333	-98.16667	19711029	9999	9999	0	0	0
GHCND:USC00416060	MORGAN MILL TX US	320	32.38333	-98.16667	19711030	9999	9999	0	0	0
GHCND:USC00416060	MORGAN MILL TX US	320	32.38333	-98.16667	19711031	9999	9999	0	0	0
GHCND:USC00416060	MORGAN MILL TX US	320	32.38333	-98.16667	19711101	9999	9999	0	0	0
GHCND:USC00416060	MORGAN MILL TX US	320	32.38333	-98.16667	19711102	9999	9999	0	0	0
GHCND:USC00416060	MORGAN MILL TX US	320	32.38333	-98.16667	19711103	9999	9999	0	0	0
GHCND:USC00416060	MORGAN MILL TX US	320	32.38333	-98.16667	19711104	9999	9999	0	0	0
GHCND:USC00416060	MORGAN MILL TX US	320	32.38333	-98.16667	19711105	9999	9999	0	0	0
GHCND:USC00416060	MORGAN MILL TX US	320	32.38333	-98.16667	19711106	9999	9999	0	0	0
GHCND:USC00416060	MORGAN MILL TX US	320	32.38333	-98.16667	19711107	9999	9999	0	0	0
GHCND:USC00416060	MORGAN MILL TX US	320	32.38333	-98.16667	19711108	9999	9999	0	0	0
GHCND:USC00416060	MORGAN MILL TX US	320	32.38333	-98.16667	19711109	9999	9999	0	0	0
GHCND:USC00416060	MORGAN MILL TX US	320	32.38333	-98.16667	19711110	9999	9999	0	0	0
GHCND:USC00416060	MORGAN MILL TX US	320	32.38333	-98.16667	19711111	9999	9999	0	0	0
GHCND:USC00416060	MORGAN MILL TX US	320	32.38333	-98.16667	19711112	9999	9999	0	0	0
GHCND:USC00416060	MORGAN MILL TX US	320	32.38333	-98.16667	19711113	9999	9999	0	0	0
GHCND:USC00416060	MORGAN MILL TX US	320	32.38333	-98.16667	19711114	9999	9999	0	0	0
GHCND:USC00416060	MORGAN MILL TX US	320	32.38333	-98.16667	19711115	9999	9999	0	0	0
GHCND:USC00416060	MORGAN MILL TX US	320	32.38333	-98.16667	19711116	9999	9999	0	0	0
GHCND:USC00416060	MORGAN MILL TX US	320	32.38333	-98.16667	19711117	9999	9999	0	0	0
GHCND:USC00416060	MORGAN MILL TX US	320	32.38333	-98.16667	19711118	9999	9999	157	0	0
GHCND:USC00416060	MORGAN MILL TX US	320	32.38333	-98.16667	19711119	9999	9999	0	0	0
GHCND:USC00416060	MORGAN MILL TX US	320	32.38333	-98.16667	19711120	9999	9999	0	0	0
GHCND:USC00416060	MORGAN MILL TX US	320	32.38333	-98.16667	19711121	9999	9999	0	0	0
GHCND:USC00416060	MORGAN MILL TX US	320	32.38333	-98.16667	19711122	9999	9999	0	0	0
GHCND:USC00416060	MORGAN MILL TX US	320	32.38333	-98.16667	19711123	9999	9999	0	0	0



STATION	STATION_NAME	ELEVATION	LATITUDE	LONGITUDE	DATE	DAPR	MDPR	PRCP	SNOW	SNWD
GHCND:USC00416060	MORGAN MILL TX US	320	32.38333	-98.16667	19711124	9999	9999	0	0	0
GHCND:USC00416060	MORGAN MILL TX US	320	32.38333	-98.16667	19711125	9999	9999	0	0	0
GHCND:USC00416060	MORGAN MILL TX US	320	32.38333	-98.16667	19711126	9999	9999	0	0	0
GHCND:USC00416060	MORGAN MILL TX US	320	32.38333	-98.16667	19711127	9999	9999	0	0	0
GHCND:USC00416060	MORGAN MILL TX US	320	32.38333	-98.16667	19711128	9999	9999	0	0	0
GHCND:USC00416060	MORGAN MILL TX US	320	32.38333	-98.16667	19711129	9999	9999	0	0	0
GHCND:USC00416060	MORGAN MILL TX US	320	32.38333	-98.16667	19711130	9999	9999	0	0	0
GHCND:USC00416060	MORGAN MILL TX US	320	32.38333	-98.16667	19711201	9999	9999	0	0	0
GHCND:USC00416060	MORGAN MILL TX US	320	32.38333	-98.16667	19711202	9999	9999	130	0	0
GHCND:USC00416060	MORGAN MILL TX US	320	32.38333	-98.16667	19711203	9999	9999	180	0	0
GHCND:USC00416060	MORGAN MILL TX US	320	32.38333	-98.16667	19711204	9999	9999	0	0	0
GHCND:USC00416060	MORGAN MILL TX US	320	32.38333	-98.16667	19711205	9999	9999	140	0	0
GHCND:USC00416060	MORGAN MILL TX US	320	32.38333	-98.16667	19711206	9999	9999	0	0	0
GHCND:USC00416060	MORGAN MILL TX US	320	32.38333	-98.16667	19711207	9999	9999	0	0	0
GHCND:USC00416060	MORGAN MILL TX US	320	32.38333	-98.16667	19711208	9999	9999	0	0	0
GHCND:USC00416060	MORGAN MILL TX US	320	32.38333	-98.16667	19711209	9999	9999	191	0	0
GHCND:USC00416060	MORGAN MILL TX US	320	32.38333	-98.16667	19711210	9999	9999	356	0	0
GHCND:USC00416060	MORGAN MILL TX US	320	32.38333	-98.16667	19711211	9999	9999	0	0	0
GHCND:USC00416060	MORGAN MILL TX US	320	32.38333	-98.16667	19711212	9999	9999	0	0	0
GHCND:USC00416060	MORGAN MILL TX US	320	32.38333	-98.16667	19711213	9999	9999	0	0	0
GHCND:USC00416060	MORGAN MILL TX US	320	32.38333	-98.16667	19711214	9999	9999	0	0	0
GHCND:USC00416060	MORGAN MILL TX US	320	32.38333	-98.16667	19711215	9999	9999	0	0	0
GHCND:USC00416060	MORGAN MILL TX US	320	32.38333	-98.16667	19711216	9999	9999	0	0	0
GHCND:USC00416060	MORGAN MILL TX US	320	32.38333	-98.16667	19711217	9999	9999	0	0	0
GHCND:USC00416060	MORGAN MILL TX US	320	32.38333	-98.16667	19711218	9999	9999	0	0	0
GHCND:USC00416060	MORGAN MILL TX US	320	32.38333	-98.16667	19711219	9999	9999	0	0	0
GHCND:USC00416060	MORGAN MILL TX US	320	32.38333	-98.16667	19711220	9999	9999	0	0	0
GHCND:USC00416060	MORGAN MILL TX US	320	32.38333	-98.16667	19711221	9999	9999	0	0	0
GHCND:USC00416060	MORGAN MILL TX US	320	32.38333	-98.16667	19711222	9999	9999	0	0	0
GHCND:USC00416060	MORGAN MILL TX US	320	32.38333	-98.16667	19711223	9999	9999	0	0	0
GHCND:USC00416060	MORGAN MILL TX US	320	32.38333	-98.16667	19711224	9999	9999	0	0	0
GHCND:USC00416060	MORGAN MILL TX US	320	32.38333	-98.16667	19711225	9999	9999	0	0	0
GHCND:USC00416060	MORGAN MILL TX US	320	32.38333	-98.16667	19711226	9999	9999	0	0	0
GHCND:USC00416060	MORGAN MILL TX US	320	32.38333	-98.16667	19711227	9999	9999	0	0	0
GHCND:USC00416060	MORGAN MILL TX US	320	32.38333	-98.16667	19711228	9999	9999	0	0	0
GHCND:USC00416060	MORGAN MILL TX US	320	32.38333	-98.16667	19711229	9999	9999	0	0	0
GHCND:USC00416060	MORGAN MILL TX US	320	32.38333	-98.16667	19711230	9999	9999	0	0	0
GHCND:USC00416060	MORGAN MILL TX US	320	32.38333	-98.16667	19711231	9999	9999	0	0	0
GHCND:USC00416060	MORGAN MILL TX US	320	32.38333	-98.16667	19720101	9999	9999	145	0	0
GHCND:USC00416060	MORGAN MILL TX US	320	32.38333	-98.16667	19720102	9999	9999	0	0	0
GHCND:USC00416060	MORGAN MILL TX US	320	32.38333	-98.16667	19720103	9999	9999	0	0	0





STATION	STATION_NAME	ELEVATION	LATITUDE	LONGITUDE	DATE	DAPR	MDPR	PRCP	SNOW	SNWD
GHCND:USC00416060	MORGAN MILL TX US	320	32.38333	-98.16667	19720326	9999	9999	0	0	0
GHCND:USC00416060	MORGAN MILL TX US	320	32.38333	-98.16667	19720327	9999	9999	0	0	0
GHCND:USC00416060	MORGAN MILL TX US	320	32.38333	-98.16667	19720328	9999	9999	0	0	0
GHCND:USC00416060	MORGAN MILL TX US	320	32.38333	-98.16667	19720329	9999	9999	0	0	0
GHCND:USC00416060	MORGAN MILL TX US	320	32.38333	-98.16667	19720330	9999	9999	0	0	0
GHCND:USC00416060	MORGAN MILL TX US	320	32.38333	-98.16667	19720331	9999	9999	0	0	0
GHCND:USC00416060	MORGAN MILL TX US	320	32.38333	-98.16667	19720401	9999	9999	0	0	0
GHCND:USC00416060	MORGAN MILL TX US	320	32.38333	-98.16667	19720402	9999	9999	0	0	0
GHCND:USC00416060	MORGAN MILL TX US	320	32.38333	-98.16667	19720403	9999	9999	0	0	0
GHCND:USC00416060	MORGAN MILL TX US	320	32.38333	-98.16667	19720404	9999	9999	0	0	0
GHCND:USC00416060	MORGAN MILL TX US	320	32.38333	-98.16667	19720405	9999	9999	0	0	0
GHCND:USC00416060	MORGAN MILL TX US	320	32.38333	-98.16667	19720406	9999	9999	0	0	0
GHCND:USC00416060	MORGAN MILL TX US	320	32.38333	-98.16667	19720407	9999	9999	0	0	0
GHCND:USC00416060	MORGAN MILL TX US	320	32.38333	-98.16667	19720408	9999	9999	0	0	0
GHCND:USC00416060	MORGAN MILL TX US	320	32.38333	-98.16667	19720409	9999	9999	0	0	0
GHCND:USC00416060	MORGAN MILL TX US	320	32.38333	-98.16667	19720410	9999	9999	0	0	0
GHCND:USC00416060	MORGAN MILL TX US	320	32.38333	-98.16667	19720411	9999	9999	0	0	0
GHCND:USC00416060	MORGAN MILL TX US	320	32.38333	-98.16667	19720412	9999	9999	0	0	0
GHCND:USC00416060	MORGAN MILL TX US	320	32.38333	-98.16667	19720413	9999	9999	0	0	0
GHCND:USC00416060	MORGAN MILL TX US	320	32.38333	-98.16667	19720414	9999	9999	0	0	0
GHCND:USC00416060	MORGAN MILL TX US	320	32.38333	-98.16667	19720415	9999	9999	71	0	0
GHCND:USC00416060	MORGAN MILL TX US	320	32.38333	-98.16667	19720416	9999	9999	0	0	0
GHCND:USC00416060	MORGAN MILL TX US	320	32.38333	-98.16667	19720417	9999	9999	0	0	0
GHCND:USC00416060	MORGAN MILL TX US	320	32.38333	-98.16667	19720418	9999	9999	0	0	0
GHCND:USC00416060	MORGAN MILL TX US	320	32.38333	-98.16667	19720419	9999	9999	0	0	0
GHCND:USC00416060	MORGAN MILL TX US	320	32.38333	-98.16667	19720420	9999	9999	0	0	0
GHCND:USC00416060	MORGAN MILL TX US	320	32.38333	-98.16667	19720421	9999	9999	0	0	0
GHCND:USC00416060	MORGAN MILL TX US	320	32.38333	-98.16667	19720422	9999	9999	0	0	0
GHCND:USC00416060	MORGAN MILL TX US	320	32.38333	-98.16667	19720423	9999	9999	0	0	0
GHCND:USC00416060	MORGAN MILL TX US	320	32.38333	-98.16667	19720424	9999	9999	0	0	0
GHCND:USC00416060	MORGAN MILL TX US	320	32.38333	-98.16667	19720425	9999	9999	0	0	0
GHCND:USC00416060	MORGAN MILL TX US	320	32.38333	-98.16667	19720426	9999	9999	0	0	0
GHCND:USC00416060	MORGAN MILL TX US	320	32.38333	-98.16667	19720427	9999	9999	328	0	0
GHCND:USC00416060	MORGAN MILL TX US	320	32.38333	-98.16667	19720428	9999	9999	107	0	0
GHCND:USC00416060	MORGAN MILL TX US	320	32.38333	-98.16667	19720429	9999	9999	254	0	0
GHCND:USC00416060	MORGAN MILL TX US	320	32.38333	-98.16667	19720430	9999	9999	0	0	0
GHCND:USC00416060	MORGAN MILL TX US	320	32.38333	-98.16667	19720501	9999	9999	0	0	0
GHCND:USC00416060	MORGAN MILL TX US	320	32.38333	-98.16667	19720502	9999	9999	20	0	0
GHCND:USC00416060	MORGAN MILL TX US	320	32.38333	-98.16667	19720503	9999	9999	0	0	0
GHCND:USC00416060	MORGAN MILL TX US	320	32.38333	-98.16667	19720504	9999	9999	0	0	0
GHCND:USC00416060	MORGAN MILL TX US	320	32.38333	-98.16667	19720505	9999	9999	0	0	0

STATION	STATION_NAME	ELEVATION	LATITUDE	LONGITUDE	DATE	DAPR	MDPR	PRCP	SNOW	SNWD
GHCND:USC00416060	MORGAN MILL TX US	320	32.38333	-98.16667	19720506	9999	9999	188	0	0
GHCND:USC00416060	MORGAN MILL TX US	320	32.38333	-98.16667	19720507	9999	9999	0	0	0
GHCND:USC00416060	MORGAN MILL TX US	320	32.38333	-98.16667	19720508	9999	9999	0	0	0
GHCND:USC00416060	MORGAN MILL TX US	320	32.38333	-98.16667	19720509	9999	9999	0	0	0
GHCND:USC00416060	MORGAN MILL TX US	320	32.38333	-98.16667	19720510	9999	9999	81	0	0
GHCND:USC00416060	MORGAN MILL TX US	320	32.38333	-98.16667	19720511	9999	9999	0	0	0
GHCND:USC00416060	MORGAN MILL TX US	320	32.38333	-98.16667	19720512	9999	9999	211	0	0
GHCND:USC00416060	MORGAN MILL TX US	320	32.38333	-98.16667	19720513	9999	9999	0	0	0
GHCND:USC00416060	MORGAN MILL TX US	320	32.38333	-98.16667	19720514	9999	9999	0	0	0
GHCND:USC00416060	MORGAN MILL TX US	320	32.38333	-98.16667	19720515	9999	9999	0	0	0
GHCND:USC00416060	MORGAN MILL TX US	320	32.38333	-98.16667	19720516	9999	9999	0	0	0
GHCND:USC00416060	MORGAN MILL TX US	320	32.38333	-98.16667	19720517	9999	9999	0	0	0
GHCND:USC00416060	MORGAN MILL TX US	320	32.38333	-98.16667	19720518	9999	9999	0	0	0
GHCND:USC00416060	MORGAN MILL TX US	320	32.38333	-98.16667	19720519	9999	9999	0	0	0
GHCND:USC00416060	MORGAN MILL TX US	320	32.38333	-98.16667	19720520	9999	9999	0	0	0
GHCND:USC00416060	MORGAN MILL TX US	320	32.38333	-98.16667	19720521	9999	9999	0	0	0
GHCND:USC00416060	MORGAN MILL TX US	320	32.38333	-98.16667	19720522	9999	9999	0	0	0
GHCND:USC00416060	MORGAN MILL TX US	320	32.38333	-98.16667	19720523	9999	9999	0	0	0
GHCND:USC00416060	MORGAN MILL TX US	320	32.38333	-98.16667	19720524	9999	9999	0	0	0
GHCND:USC00416060	MORGAN MILL TX US	320	32.38333	-98.16667	19720525	9999	9999	0	0	0
GHCND:USC00416060	MORGAN MILL TX US	320	32.38333	-98.16667	19720526	9999	9999	0	0	0
GHCND:USC00416060	MORGAN MILL TX US	320	32.38333	-98.16667	19720527	9999	9999	0	0	0
GHCND:USC00416060	MORGAN MILL TX US	320	32.38333	-98.16667	19720528	9999	9999	0	0	0
GHCND:USC00416060	MORGAN MILL TX US	320	32.38333	-98.16667	19720529	9999	9999	0	0	0
GHCND:USC00416060	MORGAN MILL TX US	320	32.38333	-98.16667	19720530	9999	9999	0	0	0
GHCND:USC00416060	MORGAN MILL TX US	320	32.38333	-98.16667	19720531	9999	9999	0	0	0
GHCND:USC00416060	MORGAN MILL TX US	320	32.38333	-98.16667	19720601	9999	9999	0	0	0
GHCND:USC00416060	MORGAN MILL TX US	320	32.38333	-98.16667	19720602	9999	9999	0	0	0
GHCND:USC00416060	MORGAN MILL TX US	320	32.38333	-98.16667	19720603	9999	9999	0	0	0
GHCND:USC00416060	MORGAN MILL TX US	320	32.38333	-98.16667	19720604	9999	9999	0	0	0
GHCND:USC00416060	MORGAN MILL TX US	320	32.38333	-98.16667	19720605	9999	9999	0	0	0
GHCND:USC00416060	MORGAN MILL TX US	320	32.38333	-98.16667	19720606	9999	9999	0	0	0
GHCND:USC00416060	MORGAN MILL TX US	320	32.38333	-98.16667	19720607	9999	9999	0	0	0
GHCND:USC00416060	MORGAN MILL TX US	320	32.38333	-98.16667	19720608	9999	9999	0	0	0
GHCND:USC00416060	MORGAN MILL TX US	320	32.38333	-98.16667	19720609	9999	9999	0	0	0
GHCND:USC00416060	MORGAN MILL TX US	320	32.38333	-98.16667	19720610	9999	9999	0	0	0
GHCND:USC00416060	MORGAN MILL TX US	320	32.38333	-98.16667	19720611	9999	9999	0	0	0
GHCND:USC00416060	MORGAN MILL TX US	320	32.38333	-98.16667	19720612	9999	9999	0	0	0
GHCND:USC00416060	MORGAN MILL TX US	320	32.38333	-98.16667	19720613	9999	9999	0	0	0
GHCND:USC00416060	MORGAN MILL TX US	320	32.38333	-98.16667	19720614	9999	9999	274	0	0
GHCND:USC00416060	MORGAN MILL TX US	320	32.38333	-98.16667	19720615	9999	9999	168	0	0



STATION	STATION_NAME	ELEVATION	LATITUDE	LONGITUDE	DATE	DAPR	MDPR	PRCP	SNOW	SNWD
GHCND:USC00416060	MORGAN MILL TX US	320	32.38333	-98.16667	19720727	9999	9999	0	0	0
GHCND:USC00416060	MORGAN MILL TX US	320	32.38333	-98.16667	19720728	9999	9999	0	0	0
GHCND:USC00416060	MORGAN MILL TX US	320	32.38333	-98.16667	19720729	9999	9999	0	0	0
GHCND:USC00416060	MORGAN MILL TX US	320	32.38333	-98.16667	19720730	9999	9999	0	0	0
GHCND:USC00416060	MORGAN MILL TX US	320	32.38333	-98.16667	19720731	9999	9999	0	0	0
GHCND:USC00416060	MORGAN MILL TX US	320	32.38333	-98.16667	19720801	9999	9999	0	0	0
GHCND:USC00416060	MORGAN MILL TX US	320	32.38333	-98.16667	19720802	9999	9999	0	0	0
GHCND:USC00416060	MORGAN MILL TX US	320	32.38333	-98.16667	19720803	9999	9999	0	0	0
GHCND:USC00416060	MORGAN MILL TX US	320	32.38333	-98.16667	19720804	9999	9999	0	0	0
GHCND:USC00416060	MORGAN MILL TX US	320	32.38333	-98.16667	19720805	9999	9999	0	0	0
GHCND:USC00416060	MORGAN MILL TX US	320	32.38333	-98.16667	19720806	9999	9999	0	0	0
GHCND:USC00416060	MORGAN MILL TX US	320	32.38333	-98.16667	19720807	9999	9999	0	0	0
GHCND:USC00416060	MORGAN MILL TX US	320	32.38333	-98.16667	19720808	9999	9999	0	0	0
GHCND:USC00416060	MORGAN MILL TX US	320	32.38333	-98.16667	19720809	9999	9999	0	0	0
GHCND:USC00416060	MORGAN MILL TX US	320	32.38333	-98.16667	19720810	9999	9999	203	0	0
GHCND:USC00416060	MORGAN MILL TX US	320	32.38333	-98.16667	19720811	9999	9999	46	0	0
GHCND:USC00416060	MORGAN MILL TX US	320	32.38333	-98.16667	19720812	9999	9999	140	0	0
GHCND:USC00416060	MORGAN MILL TX US	320	32.38333	-98.16667	19720813	9999	9999	0	0	0
GHCND:USC00416060	MORGAN MILL TX US	320	32.38333	-98.16667	19720814	9999	9999	0	0	0
GHCND:USC00416060	MORGAN MILL TX US	320	32.38333	-98.16667	19720815	9999	9999	0	0	0
GHCND:USC00416060	MORGAN MILL TX US	320	32.38333	-98.16667	19720816	9999	9999	0	0	0
GHCND:USC00416060	MORGAN MILL TX US	320	32.38333	-98.16667	19720817	9999	9999	0	0	0
GHCND:USC00416060	MORGAN MILL TX US	320	32.38333	-98.16667	19720818	9999	9999	0	0	0
GHCND:USC00416060	MORGAN MILL TX US	320	32.38333	-98.16667	19720819	9999	9999	0	0	0
GHCND:USC00416060	MORGAN MILL TX US	320	32.38333	-98.16667	19720820	9999	9999	0	0	0
GHCND:USC00416060	MORGAN MILL TX US	320	32.38333	-98.16667	19720821	9999	9999	0	0	0
GHCND:USC00416060	MORGAN MILL TX US	320	32.38333	-98.16667	19720822	9999	9999	0	0	0
GHCND:USC00416060	MORGAN MILL TX US	320	32.38333	-98.16667	19720823	9999	9999	0	0	0
GHCND:USC00416060	MORGAN MILL TX US	320	32.38333	-98.16667	19720824	9999	9999	150	0	0
GHCND:USC00416060	MORGAN MILL TX US	320	32.38333	-98.16667	19720825	9999	9999	0	0	0
GHCND:USC00416060	MORGAN MILL TX US	320	32.38333	-98.16667	19720826	9999	9999	0	0	0
GHCND:USC00416060	MORGAN MILL TX US	320	32.38333	-98.16667	19720827	9999	9999	0	0	0
GHCND:USC00416060	MORGAN MILL TX US	320	32.38333	-98.16667	19720828	9999	9999	30	0	0
GHCND:USC00416060	MORGAN MILL TX US	320	32.38333	-98.16667	19720829	9999	9999	0	0	0
GHCND:USC00416060	MORGAN MILL TX US	320	32.38333	-98.16667	19720830	9999	9999	0	0	0
GHCND:USC00416060	MORGAN MILL TX US	320	32.38333	-98.16667	19720831	9999	9999	0	0	0
GHCND:USC00416060	MORGAN MILL TX US	320	32.38333	-98.16667	19720901	9999	9999	91	0	0
GHCND:USC00416060	MORGAN MILL TX US	320	32.38333	-98.16667	19720902	9999	9999	0	0	0
GHCND:USC00416060	MORGAN MILL TX US	320	32.38333	-98.16667	19720903	9999	9999	0	0	0
GHCND:USC00416060	MORGAN MILL TX US	320	32.38333	-98.16667	19720904	9999	9999	0	0	0
GHCND:USC00416060	MORGAN MILL TX US	320	32.38333	-98.16667	19720905	9999	9999	0	0	0

STATION	STATION_NAME	ELEVATION	LATITUDE	LONGITUDE	DATE	DAPR	MDPR	PRCP	SNOW	SNWD
GHCND:USC00416060	MORGAN MILL TX US	320	32.38333	-98.16667	19720906	9999	9999	0	0	0
GHCND:USC00416060	MORGAN MILL TX US	320	32.38333	-98.16667	19720907	9999	9999	0	0	0
GHCND:USC00416060	MORGAN MILL TX US	320	32.38333	-98.16667	19720908	9999	9999	0	0	0
GHCND:USC00416060	MORGAN MILL TX US	320	32.38333	-98.16667	19720909	9999	9999	0	0	0
GHCND:USC00416060	MORGAN MILL TX US	320	32.38333	-98.16667	19720910	9999	9999	0	0	0
GHCND:USC00416060	MORGAN MILL TX US	320	32.38333	-98.16667	19720911	9999	9999	178	0	0
GHCND:USC00416060	MORGAN MILL TX US	320	32.38333	-98.16667	19720912	9999	9999	0	0	0
GHCND:USC00416060	MORGAN MILL TX US	320	32.38333	-98.16667	19720913	9999	9999	0	0	0
GHCND:USC00416060	MORGAN MILL TX US	320	32.38333	-98.16667	19720914	9999	9999	0	0	0
GHCND:USC00416060	MORGAN MILL TX US	320	32.38333	-98.16667	19720915	9999	9999	0	0	0
GHCND:USC00416060	MORGAN MILL TX US	320	32.38333	-98.16667	19720916	9999	9999	0	0	0
GHCND:USC00416060	MORGAN MILL TX US	320	32.38333	-98.16667	19720917	9999	9999	142	0	0
GHCND:USC00416060	MORGAN MILL TX US	320	32.38333	-98.16667	19720918	9999	9999	0	0	0
GHCND:USC00416060	MORGAN MILL TX US	320	32.38333	-98.16667	19720919	9999	9999	0	0	0
GHCND:USC00416060	MORGAN MILL TX US	320	32.38333	-98.16667	19720920	9999	9999	0	0	0
GHCND:USC00416060	MORGAN MILL TX US	320	32.38333	-98.16667	19720921	9999	9999	168	0	0
GHCND:USC00416060	MORGAN MILL TX US	320	32.38333	-98.16667	19720922	9999	9999	61	0	0
GHCND:USC00416060	MORGAN MILL TX US	320	32.38333	-98.16667	19720923	9999	9999	147	0	0
GHCND:USC00416060	MORGAN MILL TX US	320	32.38333	-98.16667	19720924	9999	9999	41	0	0
GHCND:USC00416060	MORGAN MILL TX US	320	32.38333	-98.16667	19720925	9999	9999	0	0	0
GHCND:USC00416060	MORGAN MILL TX US	320	32.38333	-98.16667	19720926	9999	9999	0	0	0
GHCND:USC00416060	MORGAN MILL TX US	320	32.38333	-98.16667	19720927	9999	9999	0	0	0
GHCND:USC00416060	MORGAN MILL TX US	320	32.38333	-98.16667	19720928	9999	9999	0	0	0
GHCND:USC00416060	MORGAN MILL TX US	320	32.38333	-98.16667	19720929	9999	9999	0	0	0
GHCND:USC00416060	MORGAN MILL TX US	320	32.38333	-98.16667	19720930	9999	9999	0	0	0
GHCND:USC00416060	MORGAN MILL TX US	320	32.38333	-98.16667	19721001	9999	9999	0	0	0
GHCND:USC00416060	MORGAN MILL TX US	320	32.38333	-98.16667	19721002	9999	9999	0	0	0
GHCND:USC00416060	MORGAN MILL TX US	320	32.38333	-98.16667	19721003	9999	9999	0	0	0
GHCND:USC00416060	MORGAN MILL TX US	320	32.38333	-98.16667	19721004	9999	9999	0	0	0
GHCND:USC00416060	MORGAN MILL TX US	320	32.38333	-98.16667	19721005	9999	9999	0	0	0
GHCND:USC00416060	MORGAN MILL TX US	320	32.38333	-98.16667	19721006	9999	9999	0	0	0
GHCND:USC00416060	MORGAN MILL TX US	320	32.38333	-98.16667	19721007	9999	9999	0	0	0
GHCND:USC00416060	MORGAN MILL TX US	320	32.38333	-98.16667	19721008	9999	9999	0	0	0
GHCND:USC00416060	MORGAN MILL TX US	320	32.38333	-98.16667	19721009	9999	9999	0	0	0
GHCND:USC00416060	MORGAN MILL TX US	320	32.38333	-98.16667	19721010	9999	9999	0	0	0
GHCND:USC00416060	MORGAN MILL TX US	320	32.38333	-98.16667	19721011	9999	9999	0	0	0
GHCND:USC00416060	MORGAN MILL TX US	320	32.38333	-98.16667	19721012	9999	9999	0	0	0
GHCND:USC00416060	MORGAN MILL TX US	320	32.38333	-98.16667	19721013	9999	9999	0	0	0
GHCND:USC00416060	MORGAN MILL TX US	320	32.38333	-98.16667	19721014	9999	9999	0	0	0
GHCND:USC00416060	MORGAN MILL TX US	320	32.38333	-98.16667	19721015	9999	9999	0	0	0
GHCND:USC00416060	MORGAN MILL TX US	320	32.38333	-98.16667	19721016	9999	9999	0	0	0



STATION	STATION_NAME	ELEVATION	LATITUDE	LONGITUDE	DATE	DAPR	MDPR	PRCP	SNOW	SNWD
GHCND:USC00416060	MORGAN MILL TX US	320	32.38333	-98.16667	19721017	9999	9999	0	0	0
GHCND:USC00416060	MORGAN MILL TX US	320	32.38333	-98.16667	19721018	9999	9999	0	0	0
GHCND:USC00416060	MORGAN MILL TX US	320	32.38333	-98.16667	19721019	9999	9999	25	0	0
GHCND:USC00416060	MORGAN MILL TX US	320	32.38333	-98.16667	19721020	9999	9999	5	0	0
GHCND:USC00416060	MORGAN MILL TX US	320	32.38333	-98.16667	19721021	9999	9999	5	0	0
GHCND:USC00416060	MORGAN MILL TX US	320	32.38333	-98.16667	19721022	9999	9999	114	0	0
GHCND:USC00416060	MORGAN MILL TX US	320	32.38333	-98.16667	19721023	9999	9999	0	0	0
GHCND:USC00416060	MORGAN MILL TX US	320	32.38333	-98.16667	19721024	9999	9999	0	0	0
GHCND:USC00416060	MORGAN MILL TX US	320	32.38333	-98.16667	19721025	9999	9999	0	0	0
GHCND:USC00416060	MORGAN MILL TX US	320	32.38333	-98.16667	19721026	9999	9999	64	0	0
GHCND:USC00416060	MORGAN MILL TX US	320	32.38333	-98.16667	19721027	9999	9999	343	0	0
GHCND:USC00416060	MORGAN MILL TX US	320	32.38333	-98.16667	19721028	9999	9999	0	0	0
GHCND:USC00416060	MORGAN MILL TX US	320	32.38333	-98.16667	19721029	9999	9999	0	0	0
GHCND:USC00416060	MORGAN MILL TX US	320	32.38333	-98.16667	19721030	9999	9999	3	0	0
GHCND:USC00416060	MORGAN MILL TX US	320	32.38333	-98.16667	19721031	9999	9999	0	0	0
GHCND:USC00416060	MORGAN MILL TX US	320	32.38333	-98.16667	19721101	9999	9999	18	0	0
GHCND:USC00416060	MORGAN MILL TX US	320	32.38333	-98.16667	19721102	9999	9999	0	0	0
GHCND:USC00416060	MORGAN MILL TX US	320	32.38333	-98.16667	19721103	9999	9999	0	0	0
GHCND:USC00416060	MORGAN MILL TX US	320	32.38333	-98.16667	19721104	9999	9999	0	0	0
GHCND:USC00416060	MORGAN MILL TX US	320	32.38333	-98.16667	19721105	9999	9999	0	0	0
GHCND:USC00416060	MORGAN MILL TX US	320	32.38333	-98.16667	19721106	9999	9999	0	0	0
GHCND:USC00416060	MORGAN MILL TX US	320	32.38333	-98.16667	19721107	9999	9999	0	0	0
GHCND:USC00416060	MORGAN MILL TX US	320	32.38333	-98.16667	19721108	9999	9999	0	0	0
GHCND:USC00416060	MORGAN MILL TX US	320	32.38333	-98.16667	19721109	9999	9999	0	0	0
GHCND:USC00416060	MORGAN MILL TX US	320	32.38333	-98.16667	19721110	9999	9999	0	0	0
GHCND:USC00416060	MORGAN MILL TX US	320	32.38333	-98.16667	19721111	9999	9999	0	0	0
GHCND:USC00416060	MORGAN MILL TX US	320	32.38333	-98.16667	19721112	9999	9999	0	0	0
GHCND:USC00416060	MORGAN MILL TX US	320	32.38333	-98.16667	19721113	9999	9999	10	0	0
GHCND:USC00416060	MORGAN MILL TX US	320	32.38333	-98.16667	19721114	9999	9999	0	0	0
GHCND:USC00416060	MORGAN MILL TX US	320	32.38333	-98.16667	19721115	9999	9999	0	0	0
GHCND:USC00416060	MORGAN MILL TX US	320	32.38333	-98.16667	19721116	9999	9999	0	0	0
GHCND:USC00416060	MORGAN MILL TX US	320	32.38333	-98.16667	19721117	9999	9999	0	0	0
GHCND:USC00416060	MORGAN MILL TX US	320	32.38333	-98.16667	19721118	9999	9999	71	0	0
GHCND:USC00416060	MORGAN MILL TX US	320	32.38333	-98.16667	19721119	9999	9999	0	0	0
GHCND:USC00416060	MORGAN MILL TX US	320	32.38333	-98.16667	19721120	9999	9999	0	0	0
GHCND:USC00416060	MORGAN MILL TX US	320	32.38333	-98.16667	19721121	9999	9999	0	0	0
GHCND:USC00416060	MORGAN MILL TX US	320	32.38333	-98.16667	19721122	9999	9999	0	0	0
GHCND:USC00416060	MORGAN MILL TX US	320	32.38333	-98.16667	19721123	9999	9999	0	0	0
GHCND:USC00416060	MORGAN MILL TX US	320	32.38333	-98.16667	19721124	9999	9999	5	0	0
GHCND:USC00416060	MORGAN MILL TX US	320	32.38333	-98.16667	19721125	9999	9999	8	0	0
GHCND:USC00416060	MORGAN MILL TX US	320	32.38333	-98.16667	19721126	9999	9999	0	0	0



STATION	STATION_NAME	ELEVATION	LATITUDE	LONGITUDE	DATE	DAPR	MDPR	PRCP	SNOW	SNWD
GHCND:USC00416060	MORGAN MILL TX US	320	32.38333	-98.16667	19730107	9999	9999	0	0	0
GHCND:USC00416060	MORGAN MILL TX US	320	32.38333	-98.16667	19730108	9999	9999	0	0	0
GHCND:USC00416060	MORGAN MILL TX US	320	32.38333	-98.16667	19730109	9999	9999	0	0	0
GHCND:USC00416060	MORGAN MILL TX US	320	32.38333	-98.16667	19730110	9999	9999	0	0	0
GHCND:USC00416060	MORGAN MILL TX US	320	32.38333	-98.16667	19730111	9999	9999	127	140	9999
GHCND:USC00416060	MORGAN MILL TX US	320	32.38333	-98.16667	19730112	9999	9999	0	0	9999
GHCND:USC00416060	MORGAN MILL TX US	320	32.38333	-98.16667	19730113	9999	9999	0	0	9999
GHCND:USC00416060	MORGAN MILL TX US	320	32.38333	-98.16667	19730114	9999	9999	0	0	0
GHCND:USC00416060	MORGAN MILL TX US	320	32.38333	-98.16667	19730115	9999	9999	0	0	0
GHCND:USC00416060	MORGAN MILL TX US	320	32.38333	-98.16667	19730116	9999	9999	0	0	0
GHCND:USC00416060	MORGAN MILL TX US	320	32.38333	-98.16667	19730117	9999	9999	0	0	0
GHCND:USC00416060	MORGAN MILL TX US	320	32.38333	-98.16667	19730118	9999	9999	0	0	0
GHCND:USC00416060	MORGAN MILL TX US	320	32.38333	-98.16667	19730119	9999	9999	0	0	0
GHCND:USC00416060	MORGAN MILL TX US	320	32.38333	-98.16667	19730120	9999	9999	0	0	0
GHCND:USC00416060	MORGAN MILL TX US	320	32.38333	-98.16667	19730121	9999	9999	61	0	0
GHCND:USC00416060	MORGAN MILL TX US	320	32.38333	-98.16667	19730122	9999	9999	0	0	0
GHCND:USC00416060	MORGAN MILL TX US	320	32.38333	-98.16667	19730123	9999	9999	0	0	0
GHCND:USC00416060	MORGAN MILL TX US	320	32.38333	-98.16667	19730124	9999	9999	0	0	0
GHCND:USC00416060	MORGAN MILL TX US	320	32.38333	-98.16667	19730125	9999	9999	114	0	0
GHCND:USC00416060	MORGAN MILL TX US	320	32.38333	-98.16667	19730126	9999	9999	188	0	0
GHCND:USC00416060	MORGAN MILL TX US	320	32.38333	-98.16667	19730127	9999	9999	0	0	0
GHCND:USC00416060	MORGAN MILL TX US	320	32.38333	-98.16667	19730128	9999	9999	0	0	0
GHCND:USC00416060	MORGAN MILL TX US	320	32.38333	-98.16667	19730129	9999	9999	0	0	0
GHCND:USC00416060	MORGAN MILL TX US	320	32.38333	-98.16667	19730130	9999	9999	0	0	0
GHCND:USC00416060	MORGAN MILL TX US	320	32.38333	-98.16667	19730131	9999	9999	0	0	0
GHCND:USC00416060	MORGAN MILL TX US	320	32.38333	-98.16667	19730201	9999	9999	13	9999	9999
GHCND:USC00416060	MORGAN MILL TX US	320	32.38333	-98.16667	19730202	9999	9999	0	9999	9999
GHCND:USC00416060	MORGAN MILL TX US	320	32.38333	-98.16667	19730203	9999	9999	0	9999	9999
GHCND:USC00416060	MORGAN MILL TX US	320	32.38333	-98.16667	19730204	9999	9999	0	9999	9999
GHCND:USC00416060	MORGAN MILL TX US	320	32.38333	-98.16667	19730205	9999	9999	0	9999	9999
GHCND:USC00416060	MORGAN MILL TX US	320	32.38333	-98.16667	19730206	9999	9999	0	9999	9999
GHCND:USC00416060	MORGAN MILL TX US	320	32.38333	-98.16667	19730207	9999	9999	0	9999	9999
GHCND:USC00416060	MORGAN MILL TX US	320	32.38333	-98.16667	19730208	9999	9999	366	9999	9999
GHCND:USC00416060	MORGAN MILL TX US	320	32.38333	-98.16667	19730209	9999	9999	0	9999	9999
GHCND:USC00416060	MORGAN MILL TX US	320	32.38333	-98.16667	19730210	9999	9999	0	9999	9999
GHCND:USC00416060	MORGAN MILL TX US	320	32.38333	-98.16667	19730211	9999	9999	0	9999	9999
GHCND:USC00416060	MORGAN MILL TX US	320	32.38333	-98.16667	19730212	9999	9999	0	9999	9999
GHCND:USC00416060	MORGAN MILL TX US	320	32.38333	-98.16667	19730213	9999	9999	0	9999	9999
GHCND:USC00416060	MORGAN MILL TX US	320	32.38333	-98.16667	19730214	9999	9999	0	9999	9999
GHCND:USC00416060	MORGAN MILL TX US	320	32.38333	-98.16667	19730215	9999	9999	0	9999	9999
GHCND:USC00416060	MORGAN MILL TX US	320	32.38333	-98.16667	19730216	9999	9999	15	9999	9999

STATION	STATION_NAME	ELEVATION	LATITUDE	LONGITUDE	DATE	DAPR	MDPR	PRCP	SNOW	SNWD
GHCND:USC00416060	MORGAN MILL TX US	320	32.38333	-98.16667	19730217	9999	9999	8	9999	9999
GHCND:USC00416060	MORGAN MILL TX US	320	32.38333	-98.16667	19730218	9999	9999	79	9999	9999
GHCND:USC00416060	MORGAN MILL TX US	320	32.38333	-98.16667	19730219	9999	9999	0	9999	9999
GHCND:USC00416060	MORGAN MILL TX US	320	32.38333	-98.16667	19730220	9999	9999	0	9999	9999
GHCND:USC00416060	MORGAN MILL TX US	320	32.38333	-98.16667	19730221	9999	9999	41	9999	9999
GHCND:USC00416060	MORGAN MILL TX US	320	32.38333	-98.16667	19730222	9999	9999	51	9999	9999
GHCND:USC00416060	MORGAN MILL TX US	320	32.38333	-98.16667	19730223	9999	9999	114	9999	9999
GHCND:USC00416060	MORGAN MILL TX US	320	32.38333	-98.16667	19730224	9999	9999	0	9999	9999
GHCND:USC00416060	MORGAN MILL TX US	320	32.38333	-98.16667	19730225	9999	9999	0	9999	9999
GHCND:USC00416060	MORGAN MILL TX US	320	32.38333	-98.16667	19730226	9999	9999	0	9999	9999
GHCND:USC00416060	MORGAN MILL TX US	320	32.38333	-98.16667	19730227	9999	9999	0	9999	9999
GHCND:USC00416060	MORGAN MILL TX US	320	32.38333	-98.16667	19730228	9999	9999	0	9999	9999
GHCND:USC00416060	MORGAN MILL TX US	320	32.38333	-98.16667	19730301	9999	9999	0	0	0
GHCND:USC00416060	MORGAN MILL TX US	320	32.38333	-98.16667	19730302	9999	9999	0	0	0
GHCND:USC00416060	MORGAN MILL TX US	320	32.38333	-98.16667	19730303	9999	9999	0	0	0
GHCND:USC00416060	MORGAN MILL TX US	320	32.38333	-98.16667	19730304	9999	9999	30	0	0
GHCND:USC00416060	MORGAN MILL TX US	320	32.38333	-98.16667	19730305	9999	9999	0	0	0
GHCND:USC00416060	MORGAN MILL TX US	320	32.38333	-98.16667	19730306	9999	9999	135	0	0
GHCND:USC00416060	MORGAN MILL TX US	320	32.38333	-98.16667	19730307	9999	9999	10	0	0
GHCND:USC00416060	MORGAN MILL TX US	320	32.38333	-98.16667	19730308	9999	9999	0	0	0
GHCND:USC00416060	MORGAN MILL TX US	320	32.38333	-98.16667	19730309	9999	9999	0	0	0
GHCND:USC00416060	MORGAN MILL TX US	320	32.38333	-98.16667	19730310	9999	9999	165	0	0
GHCND:USC00416060	MORGAN MILL TX US	320	32.38333	-98.16667	19730311	9999	9999	0	0	0
GHCND:USC00416060	MORGAN MILL TX US	320	32.38333	-98.16667	19730312	9999	9999	0	0	0
GHCND:USC00416060	MORGAN MILL TX US	320	32.38333	-98.16667	19730313	9999	9999	0	0	0
GHCND:USC00416060	MORGAN MILL TX US	320	32.38333	-98.16667	19730314	9999	9999	0	0	0
GHCND:USC00416060	MORGAN MILL TX US	320	32.38333	-98.16667	19730315	9999	9999	0	0	0
GHCND:USC00416060	MORGAN MILL TX US	320	32.38333	-98.16667	19730316	9999	9999	0	0	0
GHCND:USC00416060	MORGAN MILL TX US	320	32.38333	-98.16667	19730317	9999	9999	0	0	0
GHCND:USC00416060	MORGAN MILL TX US	320	32.38333	-98.16667	19730318	9999	9999	13	0	0
GHCND:USC00416060	MORGAN MILL TX US	320	32.38333	-98.16667	19730319	9999	9999	0	0	0
GHCND:USC00416060	MORGAN MILL TX US	320	32.38333	-98.16667	19730320	9999	9999	0	0	0
GHCND:USC00416060	MORGAN MILL TX US	320	32.38333	-98.16667	19730321	9999	9999	0	0	0
GHCND:USC00416060	MORGAN MILL TX US	320	32.38333	-98.16667	19730322	9999	9999	0	0	0
GHCND:USC00416060	MORGAN MILL TX US	320	32.38333	-98.16667	19730323	9999	9999	0	0	0
GHCND:USC00416060	MORGAN MILL TX US	320	32.38333	-98.16667	19730324	9999	9999	191	0	0
GHCND:USC00416060	MORGAN MILL TX US	320	32.38333	-98.16667	19730325	9999	9999	0	0	0
GHCND:USC00416060	MORGAN MILL TX US	320	32.38333	-98.16667	19730326	9999	9999	0	0	0
GHCND:USC00416060	MORGAN MILL TX US	320	32.38333	-98.16667	19730327	9999	9999	0	0	0
GHCND:USC00416060	MORGAN MILL TX US	320	32.38333	-98.16667	19730328	9999	9999	13	0	0
GHCND:USC00416060	MORGAN MILL TX US	320	32.38333	-98.16667	19730329	9999	9999	0	0	0

STATION	STATION_NAME	ELEVATION	LATITUDE	LONGITUDE	DATE	DAPR	MDPR	PRCP	SNOW	SNWD
GHCND:USC00416060	MORGAN MILL TX US	320	32.38333	-98.16667	19730330	9999	9999	0	0	0
GHCND:USC00416060	MORGAN MILL TX US	320	32.38333	-98.16667	19730331	9999	9999	0	0	0
GHCND:USC00416060	MORGAN MILL TX US	320	32.38333	-98.16667	19730401	9999	9999	0	0	0
GHCND:USC00416060	MORGAN MILL TX US	320	32.38333	-98.16667	19730402	9999	9999	0	0	0
GHCND:USC00416060	MORGAN MILL TX US	320	32.38333	-98.16667	19730403	9999	9999	279	0	0
GHCND:USC00416060	MORGAN MILL TX US	320	32.38333	-98.16667	19730404	9999	9999	0	0	0
GHCND:USC00416060	MORGAN MILL TX US	320	32.38333	-98.16667	19730405	9999	9999	0	0	0
GHCND:USC00416060	MORGAN MILL TX US	320	32.38333	-98.16667	19730406	9999	9999	0	0	0
GHCND:USC00416060	MORGAN MILL TX US	320	32.38333	-98.16667	19730407	9999	9999	15	0	0
GHCND:USC00416060	MORGAN MILL TX US	320	32.38333	-98.16667	19730408	9999	9999	0	0	0
GHCND:USC00416060	MORGAN MILL TX US	320	32.38333	-98.16667	19730409	9999	9999	3	0	0
GHCND:USC00416060	MORGAN MILL TX US	320	32.38333	-98.16667	19730410	9999	9999	0	0	0
GHCND:USC00416060	MORGAN MILL TX US	320	32.38333	-98.16667	19730411	9999	9999	0	0	0
GHCND:USC00416060	MORGAN MILL TX US	320	32.38333	-98.16667	19730412	9999	9999	0	0	0
GHCND:USC00416060	MORGAN MILL TX US	320	32.38333	-98.16667	19730413	9999	9999	102	0	0
GHCND:USC00416060	MORGAN MILL TX US	320	32.38333	-98.16667	19730414	9999	9999	0	0	0
GHCND:USC00416060	MORGAN MILL TX US	320	32.38333	-98.16667	19730415	9999	9999	15	0	0
GHCND:USC00416060	MORGAN MILL TX US	320	32.38333	-98.16667	19730416	9999	9999	218	0	0
GHCND:USC00416060	MORGAN MILL TX US	320	32.38333	-98.16667	19730417	9999	9999	259	0	0
GHCND:USC00416060	MORGAN MILL TX US	320	32.38333	-98.16667	19730418	9999	9999	249	0	0
GHCND:USC00416060	MORGAN MILL TX US	320	32.38333	-98.16667	19730419	9999	9999	33	0	0
GHCND:USC00416060	MORGAN MILL TX US	320	32.38333	-98.16667	19730420	9999	9999	0	0	0
GHCND:USC00416060	MORGAN MILL TX US	320	32.38333	-98.16667	19730421	9999	9999	0	0	0
GHCND:USC00416060	MORGAN MILL TX US	320	32.38333	-98.16667	19730422	9999	9999	0	0	0
GHCND:USC00416060	MORGAN MILL TX US	320	32.38333	-98.16667	19730423	9999	9999	0	0	0
GHCND:USC00416060	MORGAN MILL TX US	320	32.38333	-98.16667	19730424	9999	9999	734	0	0
GHCND:USC00416060	MORGAN MILL TX US	320	32.38333	-98.16667	19730425	9999	9999	0	0	0
GHCND:USC00416060	MORGAN MILL TX US	320	32.38333	-98.16667	19730426	9999	9999	0	0	0
GHCND:USC00416060	MORGAN MILL TX US	320	32.38333	-98.16667	19730427	9999	9999	0	0	0
GHCND:USC00416060	MORGAN MILL TX US	320	32.38333	-98.16667	19730428	9999	9999	0	0	0
GHCND:USC00416060	MORGAN MILL TX US	320	32.38333	-98.16667	19730429	9999	9999	0	0	0
GHCND:USC00416060	MORGAN MILL TX US	320	32.38333	-98.16667	19730430	9999	9999	0	0	0
GHCND:USC00416060	MORGAN MILL TX US	320	32.38333	-98.16667	19730501	9999	9999	8	0	0
GHCND:USC00416060	MORGAN MILL TX US	320	32.38333	-98.16667	19730502	9999	9999	0	0	0
GHCND:USC00416060	MORGAN MILL TX US	320	32.38333	-98.16667	19730503	9999	9999	0	0	0
GHCND:USC00416060	MORGAN MILL TX US	320	32.38333	-98.16667	19730504	9999	9999	0	0	0
GHCND:USC00416060	MORGAN MILL TX US	320	32.38333	-98.16667	19730505	9999	9999	0	0	0
GHCND:USC00416060	MORGAN MILL TX US	320	32.38333	-98.16667	19730506	9999	9999	61	0	0
GHCND:USC00416060	MORGAN MILL TX US	320	32.38333	-98.16667	19730507	9999	9999	117	0	0
GHCND:USC00416060	MORGAN MILL TX US	320	32.38333	-98.16667	19730508	9999	9999	0	0	0
GHCND:USC00416060	MORGAN MILL TX US	320	32.38333	-98.16667	19730509	9999	9999	0	0	0

STATION	STATION_NAME	ELEVATION	LATITUDE	LONGITUDE	DATE	DAPR	MDPR	PRCP	SNOW	SNWD
GHCND:USC00416060	MORGAN MILL TX US	320	32.38333	-98.16667	19730510	9999	9999	0	0	0
GHCND:USC00416060	MORGAN MILL TX US	320	32.38333	-98.16667	19730511	9999	9999	0	0	0
GHCND:USC00416060	MORGAN MILL TX US	320	32.38333	-98.16667	19730512	9999	9999	81	0	0
GHCND:USC00416060	MORGAN MILL TX US	320	32.38333	-98.16667	19730513	9999	9999	0	0	0
GHCND:USC00416060	MORGAN MILL TX US	320	32.38333	-98.16667	19730514	9999	9999	0	0	0
GHCND:USC00416060	MORGAN MILL TX US	320	32.38333	-98.16667	19730515	9999	9999	0	0	0
GHCND:USC00416060	MORGAN MILL TX US	320	32.38333	-98.16667	19730516	9999	9999	0	0	0
GHCND:USC00416060	MORGAN MILL TX US	320	32.38333	-98.16667	19730517	9999	9999	0	0	0
GHCND:USC00416060	MORGAN MILL TX US	320	32.38333	-98.16667	19730518	9999	9999	0	0	0
GHCND:USC00416060	MORGAN MILL TX US	320	32.38333	-98.16667	19730519	9999	9999	0	0	0
GHCND:USC00416060	MORGAN MILL TX US	320	32.38333	-98.16667	19730520	9999	9999	0	0	0
GHCND:USC00416060	MORGAN MILL TX US	320	32.38333	-98.16667	19730521	9999	9999	0	0	0
GHCND:USC00416060	MORGAN MILL TX US	320	32.38333	-98.16667	19730522	9999	9999	0	0	0
GHCND:USC00416060	MORGAN MILL TX US	320	32.38333	-98.16667	19730523	9999	9999	0	0	0
GHCND:USC00416060	MORGAN MILL TX US	320	32.38333	-98.16667	19730524	9999	9999	0	0	0
GHCND:USC00416060	MORGAN MILL TX US	320	32.38333	-98.16667	19730525	9999	9999	56	0	0
GHCND:USC00416060	MORGAN MILL TX US	320	32.38333	-98.16667	19730526	9999	9999	394	0	0
GHCND:USC00416060	MORGAN MILL TX US	320	32.38333	-98.16667	19730527	9999	9999	0	0	0
GHCND:USC00416060	MORGAN MILL TX US	320	32.38333	-98.16667	19730528	9999	9999	0	0	0
GHCND:USC00416060	MORGAN MILL TX US	320	32.38333	-98.16667	19730529	9999	9999	0	0	0
GHCND:USC00416060	MORGAN MILL TX US	320	32.38333	-98.16667	19730530	9999	9999	0	0	0
GHCND:USC00416060	MORGAN MILL TX US	320	32.38333	-98.16667	19730531	9999	9999	0	0	0
GHCND:USC00416060	MORGAN MILL TX US	320	32.38333	-98.16667	19730601	9999	9999	0	0	0
GHCND:USC00416060	MORGAN MILL TX US	320	32.38333	-98.16667	19730602	9999	9999	0	0	0
GHCND:USC00416060	MORGAN MILL TX US	320	32.38333	-98.16667	19730603	9999	9999	513	0	0
GHCND:USC00416060	MORGAN MILL TX US	320	32.38333	-98.16667	19730604	9999	9999	58	0	0
GHCND:USC00416060	MORGAN MILL TX US	320	32.38333	-98.16667	19730605	9999	9999	28	0	0
GHCND:USC00416060	MORGAN MILL TX US	320	32.38333	-98.16667	19730606	9999	9999	107	0	0
GHCND:USC00416060	MORGAN MILL TX US	320	32.38333	-98.16667	19730607	9999	9999	0	0	0
GHCND:USC00416060	MORGAN MILL TX US	320	32.38333	-98.16667	19730608	9999	9999	0	0	0
GHCND:USC00416060	MORGAN MILL TX US	320	32.38333	-98.16667	19730609	9999	9999	0	0	0
GHCND:USC00416060	MORGAN MILL TX US	320	32.38333	-98.16667	19730610	9999	9999	0	0	0
GHCND:USC00416060	MORGAN MILL TX US	320	32.38333	-98.16667	19730611	9999	9999	0	0	0
GHCND:USC00416060	MORGAN MILL TX US	320	32.38333	-98.16667	19730612	9999	9999	0	0	0
GHCND:USC00416060	MORGAN MILL TX US	320	32.38333	-98.16667	19730613	9999	9999	175	0	0
GHCND:USC00416060	MORGAN MILL TX US	320	32.38333	-98.16667	19730614	9999	9999	3	0	0
GHCND:USC00416060	MORGAN MILL TX US	320	32.38333	-98.16667	19730615	9999	9999	0	0	0
GHCND:USC00416060	MORGAN MILL TX US	320	32.38333	-98.16667	19730616	9999	9999	0	0	0
GHCND:USC00416060	MORGAN MILL TX US	320	32.38333	-98.16667	19730617	9999	9999	0	0	0
GHCND:USC00416060	MORGAN MILL TX US	320	32.38333	-98.16667	19730618	9999	9999	0	0	0
GHCND:USC00416060	MORGAN MILL TX US	320	32.38333	-98.16667	19730619	9999	9999	64	0	0

STATION	STATION_NAME	ELEVATION	LATITUDE	LONGITUDE	DATE	DAPR	MDPR	PRCP	SNOW	SNWD
GHCND:USC00416060	MORGAN MILL TX US	320	32.38333	-98.16667	19730620	9999	9999	241	0	0
GHCND:USC00416060	MORGAN MILL TX US	320	32.38333	-98.16667	19730621	9999	9999	0	0	0
GHCND:USC00416060	MORGAN MILL TX US	320	32.38333	-98.16667	19730622	9999	9999	0	0	0
GHCND:USC00416060	MORGAN MILL TX US	320	32.38333	-98.16667	19730623	9999	9999	0	0	0
GHCND:USC00416060	MORGAN MILL TX US	320	32.38333	-98.16667	19730624	9999	9999	0	0	0
GHCND:USC00416060	MORGAN MILL TX US	320	32.38333	-98.16667	19730625	9999	9999	0	0	0
GHCND:USC00416060	MORGAN MILL TX US	320	32.38333	-98.16667	19730626	9999	9999	97	0	0
GHCND:USC00416060	MORGAN MILL TX US	320	32.38333	-98.16667	19730627	9999	9999	0	0	0
GHCND:USC00416060	MORGAN MILL TX US	320	32.38333	-98.16667	19730628	9999	9999	0	0	0
GHCND:USC00416060	MORGAN MILL TX US	320	32.38333	-98.16667	19730629	9999	9999	0	0	0
GHCND:USC00416060	MORGAN MILL TX US	320	32.38333	-98.16667	19730630	9999	9999	0	0	0
GHCND:USC00416060	MORGAN MILL TX US	320	32.38333	-98.16667	19730701	9999	9999	0	0	0
GHCND:USC00416060	MORGAN MILL TX US	320	32.38333	-98.16667	19730702	9999	9999	0	0	0
GHCND:USC00416060	MORGAN MILL TX US	320	32.38333	-98.16667	19730703	9999	9999	0	0	0
GHCND:USC00416060	MORGAN MILL TX US	320	32.38333	-98.16667	19730704	9999	9999	0	0	0
GHCND:USC00416060	MORGAN MILL TX US	320	32.38333	-98.16667	19730705	9999	9999	0	0	0
GHCND:USC00416060	MORGAN MILL TX US	320	32.38333	-98.16667	19730706	9999	9999	0	0	0
GHCND:USC00416060	MORGAN MILL TX US	320	32.38333	-98.16667	19730707	9999	9999	0	0	0
GHCND:USC00416060	MORGAN MILL TX US	320	32.38333	-98.16667	19730708	9999	9999	170	0	0
GHCND:USC00416060	MORGAN MILL TX US	320	32.38333	-98.16667	19730709	9999	9999	373	0	0
GHCND:USC00416060	MORGAN MILL TX US	320	32.38333	-98.16667	19730710	9999	9999	0	0	0
GHCND:USC00416060	MORGAN MILL TX US	320	32.38333	-98.16667	19730711	9999	9999	127	0	0
GHCND:USC00416060	MORGAN MILL TX US	320	32.38333	-98.16667	19730712	9999	9999	0	0	0
GHCND:USC00416060	MORGAN MILL TX US	320	32.38333	-98.16667	19730713	9999	9999	0	0	0
GHCND:USC00416060	MORGAN MILL TX US	320	32.38333	-98.16667	19730714	9999	9999	0	0	0
GHCND:USC00416060	MORGAN MILL TX US	320	32.38333	-98.16667	19730715	9999	9999	0	0	0
GHCND:USC00416060	MORGAN MILL TX US	320	32.38333	-98.16667	19730716	9999	9999	0	0	0
GHCND:USC00416060	MORGAN MILL TX US	320	32.38333	-98.16667	19730717	9999	9999	0	0	0
GHCND:USC00416060	MORGAN MILL TX US	320	32.38333	-98.16667	19730718	9999	9999	0	0	0
GHCND:USC00416060	MORGAN MILL TX US	320	32.38333	-98.16667	19730719	9999	9999	0	0	0
GHCND:USC00416060	MORGAN MILL TX US	320	32.38333	-98.16667	19730720	9999	9999	0	0	0
GHCND:USC00416060	MORGAN MILL TX US	320	32.38333	-98.16667	19730721	9999	9999	0	0	0
GHCND:USC00416060	MORGAN MILL TX US	320	32.38333	-98.16667	19730722	9999	9999	0	0	0
GHCND:USC00416060	MORGAN MILL TX US	320	32.38333	-98.16667	19730723	9999	9999	0	0	0
GHCND:USC00416060	MORGAN MILL TX US	320	32.38333	-98.16667	19730724	9999	9999	0	0	0
GHCND:USC00416060	MORGAN MILL TX US	320	32.38333	-98.16667	19730725	9999	9999	0	0	0
GHCND:USC00416060	MORGAN MILL TX US	320	32.38333	-98.16667	19730726	9999	9999	0	0	0
GHCND:USC00416060	MORGAN MILL TX US	320	32.38333	-98.16667	19730727	9999	9999	0	0	0
GHCND:USC00416060	MORGAN MILL TX US	320	32.38333	-98.16667	19730728	9999	9999	0	0	0
GHCND:USC00416060	MORGAN MILL TX US	320	32.38333	-98.16667	19730729	9999	9999	546	0	0
GHCND:USC00416060	MORGAN MILL TX US	320	32.38333	-98.16667	19730730	9999	9999	0	0	0





STATION	STATION_NAME	ELEVATION	LATITUDE	LONGITUDE	DATE	DAPR	MDPR	PRCP	SNOW	SNWD
GHCND:USC00416060	MORGAN MILL TX US	320	32.38333	-98.16667	19730910	9999	9999	0	0	0
GHCND:USC00416060	MORGAN MILL TX US	320	32.38333	-98.16667	19730911	9999	9999	0	0	0
GHCND:USC00416060	MORGAN MILL TX US	320	32.38333	-98.16667	19730912	9999	9999	0	0	0
GHCND:USC00416060	MORGAN MILL TX US	320	32.38333	-98.16667	19730913	9999	9999	0	0	0
GHCND:USC00416060	MORGAN MILL TX US	320	32.38333	-98.16667	19730914	9999	9999	0	0	0
GHCND:USC00416060	MORGAN MILL TX US	320	32.38333	-98.16667	19730915	9999	9999	0	0	0
GHCND:USC00416060	MORGAN MILL TX US	320	32.38333	-98.16667	19730916	9999	9999	0	0	0
GHCND:USC00416060	MORGAN MILL TX US	320	32.38333	-98.16667	19730917	9999	9999	0	0	0
GHCND:USC00416060	MORGAN MILL TX US	320	32.38333	-98.16667	19730918	9999	9999	0	0	0
GHCND:USC00416060	MORGAN MILL TX US	320	32.38333	-98.16667	19730919	9999	9999	0	0	0
GHCND:USC00416060	MORGAN MILL TX US	320	32.38333	-98.16667	19730920	9999	9999	0	0	0
GHCND:USC00416060	MORGAN MILL TX US	320	32.38333	-98.16667	19730921	9999	9999	0	0	0
GHCND:USC00416060	MORGAN MILL TX US	320	32.38333	-98.16667	19730922	9999	9999	0	0	0
GHCND:USC00416060	MORGAN MILL TX US	320	32.38333	-98.16667	19730923	9999	9999	0	0	0
GHCND:USC00416060	MORGAN MILL TX US	320	32.38333	-98.16667	19730924	9999	9999	686	0	0
GHCND:USC00416060	MORGAN MILL TX US	320	32.38333	-98.16667	19730925	9999	9999	0	0	0
GHCND:USC00416060	MORGAN MILL TX US	320	32.38333	-98.16667	19730926	9999	9999	0	0	0
GHCND:USC00416060	MORGAN MILL TX US	320	32.38333	-98.16667	19730927	9999	9999	84	0	0
GHCND:USC00416060	MORGAN MILL TX US	320	32.38333	-98.16667	19730928	9999	9999	8	0	0
GHCND:USC00416060	MORGAN MILL TX US	320	32.38333	-98.16667	19730929	9999	9999	0	0	0
GHCND:USC00416060	MORGAN MILL TX US	320	32.38333	-98.16667	19730930	9999	9999	0	0	0
GHCND:USC00416060	MORGAN MILL TX US	320	32.38333	-98.16667	19731001	9999	9999	36	0	0
GHCND:USC00416060	MORGAN MILL TX US	320	32.38333	-98.16667	19731002	9999	9999	0	0	0
GHCND:USC00416060	MORGAN MILL TX US	320	32.38333	-98.16667	19731003	9999	9999	0	0	0
GHCND:USC00416060	MORGAN MILL TX US	320	32.38333	-98.16667	19731004	9999	9999	0	0	0
GHCND:USC00416060	MORGAN MILL TX US	320	32.38333	-98.16667	19731005	9999	9999	0	0	0
GHCND:USC00416060	MORGAN MILL TX US	320	32.38333	-98.16667	19731006	9999	9999	221	0	0
GHCND:USC00416060	MORGAN MILL TX US	320	32.38333	-98.16667	19731007	9999	9999	0	0	0
GHCND:USC00416060	MORGAN MILL TX US	320	32.38333	-98.16667	19731008	9999	9999	0	0	0
GHCND:USC00416060	MORGAN MILL TX US	320	32.38333	-98.16667	19731009	9999	9999	0	0	0
GHCND:USC00416060	MORGAN MILL TX US	320	32.38333	-98.16667	19731010	9999	9999	0	0	0
GHCND:USC00416060	MORGAN MILL TX US	320	32.38333	-98.16667	19731011	9999	9999	338	0	0
GHCND:USC00416060	MORGAN MILL TX US	320	32.38333	-98.16667	19731012	9999	9999	0	0	0
GHCND:USC00416060	MORGAN MILL TX US	320	32.38333	-98.16667	19731013	9999	9999	511	0	0
GHCND:USC00416060	MORGAN MILL TX US	320	32.38333	-98.16667	19731014	9999	9999	0	0	0
GHCND:USC00416060	MORGAN MILL TX US	320	32.38333	-98.16667	19731015	9999	9999	0	0	0
GHCND:USC00416060	MORGAN MILL TX US	320	32.38333	-98.16667	19731016	9999	9999	0	0	0
GHCND:USC00416060	MORGAN MILL TX US	320	32.38333	-98.16667	19731017	9999	9999	0	0	0
GHCND:USC00416060	MORGAN MILL TX US	320	32.38333	-98.16667	19731018	9999	9999	0	0	0
GHCND:USC00416060	MORGAN MILL TX US	320	32.38333	-98.16667	19731019	9999	9999	0	0	0
GHCND:USC00416060	MORGAN MILL TX US	320	32.38333	-98.16667	19731020	9999	9999	0	0	0

















STATION	STATION_NAME	ELEVATION	LATITUDE	LONGITUDE	DATE	DAPR	MDPR	PRCP	SNOW	SNWD
GHCND:USC00416060	MORGAN MILL TX US	320	32.38333	-98.16667	19740804	9999	9999	0	0	0
GHCND:USC00416060	MORGAN MILL TX US	320	32.38333	-98.16667	19740805	9999	9999	0	0	0
GHCND:USC00416060	MORGAN MILL TX US	320	32.38333	-98.16667	19740806	9999	9999	76	0	0
GHCND:USC00416060	MORGAN MILL TX US	320	32.38333	-98.16667	19740807	9999	9999	48	0	0
GHCND:USC00416060	MORGAN MILL TX US	320	32.38333	-98.16667	19740808	9999	9999	0	0	0
GHCND:USC00416060	MORGAN MILL TX US	320	32.38333	-98.16667	19740809	9999	9999	8	0	0
GHCND:USC00416060	MORGAN MILL TX US	320	32.38333	-98.16667	19740810	9999	9999	0	0	0
GHCND:USC00416060	MORGAN MILL TX US	320	32.38333	-98.16667	19740811	9999	9999	328	0	0
GHCND:USC00416060	MORGAN MILL TX US	320	32.38333	-98.16667	19740812	9999	9999	0	0	0
GHCND:USC00416060	MORGAN MILL TX US	320	32.38333	-98.16667	19740813	9999	9999	0	0	0
GHCND:USC00416060	MORGAN MILL TX US	320	32.38333	-98.16667	19740814	9999	9999	0	0	0
GHCND:USC00416060	MORGAN MILL TX US	320	32.38333	-98.16667	19740815	9999	9999	0	0	0
GHCND:USC00416060	MORGAN MILL TX US	320	32.38333	-98.16667	19740816	9999	9999	0	0	0
GHCND:USC00416060	MORGAN MILL TX US	320	32.38333	-98.16667	19740817	9999	9999	0	0	0
GHCND:USC00416060	MORGAN MILL TX US	320	32.38333	-98.16667	19740818	9999	9999	0	0	0
GHCND:USC00416060	MORGAN MILL TX US	320	32.38333	-98.16667	19740819	9999	9999	0	0	0
GHCND:USC00416060	MORGAN MILL TX US	320	32.38333	-98.16667	19740820	9999	9999	0	0	0
GHCND:USC00416060	MORGAN MILL TX US	320	32.38333	-98.16667	19740821	9999	9999	0	0	0
GHCND:USC00416060	MORGAN MILL TX US	320	32.38333	-98.16667	19740822	9999	9999	0	0	0
GHCND:USC00416060	MORGAN MILL TX US	320	32.38333	-98.16667	19740823	9999	9999	0	0	0
GHCND:USC00416060	MORGAN MILL TX US	320	32.38333	-98.16667	19740824	9999	9999	203	0	0
GHCND:USC00416060	MORGAN MILL TX US	320	32.38333	-98.16667	19740825	9999	9999	0	0	0
GHCND:USC00416060	MORGAN MILL TX US	320	32.38333	-98.16667	19740826	9999	9999	0	0	0
GHCND:USC00416060	MORGAN MILL TX US	320	32.38333	-98.16667	19740827	9999	9999	170	0	0
GHCND:USC00416060	MORGAN MILL TX US	320	32.38333	-98.16667	19740828	9999	9999	94	0	0
GHCND:USC00416060	MORGAN MILL TX US	320	32.38333	-98.16667	19740829	9999	9999	135	0	0
GHCND:USC00416060	MORGAN MILL TX US	320	32.38333	-98.16667	19740830	9999	9999	124	0	0
GHCND:USC00416060	MORGAN MILL TX US	320	32.38333	-98.16667	19740831	9999	9999	117	0	0
GHCND:USC00416060	MORGAN MILL TX US	320	32.38333	-98.16667	19740901	9999	9999	0	0	0
GHCND:USC00416060	MORGAN MILL TX US	320	32.38333	-98.16667	19740902	9999	9999	0	0	0
GHCND:USC00416060	MORGAN MILL TX US	320	32.38333	-98.16667	19740903	9999	9999	0	0	0
GHCND:USC00416060	MORGAN MILL TX US	320	32.38333	-98.16667	19740904	9999	9999	0	0	0
GHCND:USC00416060	MORGAN MILL TX US	320	32.38333	-98.16667	19740905	9999	9999	0	0	0
GHCND:USC00416060	MORGAN MILL TX US	320	32.38333	-98.16667	19740906	9999	9999	0	0	0
GHCND:USC00416060	MORGAN MILL TX US	320	32.38333	-98.16667	19740907	9999	9999	0	0	0
GHCND:USC00416060	MORGAN MILL TX US	320	32.38333	-98.16667	19740908	9999	9999	0	0	0
GHCND:USC00416060	MORGAN MILL TX US	320	32.38333	-98.16667	19740909	9999	9999	0	0	0
GHCND:USC00416060	MORGAN MILL TX US	320	32.38333	-98.16667	19740910	9999	9999	25	0	0
GHCND:USC00416060	MORGAN MILL TX US	320	32.38333	-98.16667	19740911	9999	9999	0	0	0
GHCND:USC00416060	MORGAN MILL TX US	320	32.38333	-98.16667	19740912	9999	9999	0	0	0
GHCND:USC00416060	MORGAN MILL TX US	320	32.38333	-98.16667	19740913	9999	9999	244	0	0

STATION	STATION_NAME	ELEVATION	LATITUDE	LONGITUDE	DATE	DAPR	MDPR	PRCP	SNOW	SNWD
GHCND:USC00416060	MORGAN MILL TX US	320	32.38333	-98.16667	19740914	9999	9999	10	0	0
GHCND:USC00416060	MORGAN MILL TX US	320	32.38333	-98.16667	19740915	9999	9999	25	0	0
GHCND:USC00416060	MORGAN MILL TX US	320	32.38333	-98.16667	19740916	9999	9999	0	0	0
GHCND:USC00416060	MORGAN MILL TX US	320	32.38333	-98.16667	19740917	9999	9999	284	0	0
GHCND:USC00416060	MORGAN MILL TX US	320	32.38333	-98.16667	19740918	9999	9999	0	0	0
GHCND:USC00416060	MORGAN MILL TX US	320	32.38333	-98.16667	19740919	9999	9999	0	0	0
GHCND:USC00416060	MORGAN MILL TX US	320	32.38333	-98.16667	19740920	9999	9999	0	0	0
GHCND:USC00416060	MORGAN MILL TX US	320	32.38333	-98.16667	19740921	9999	9999	36	0	0
GHCND:USC00416060	MORGAN MILL TX US	320	32.38333	-98.16667	19740922	9999	9999	0	0	0
GHCND:USC00416060	MORGAN MILL TX US	320	32.38333	-98.16667	19740923	9999	9999	25	0	0
GHCND:USC00416060	MORGAN MILL TX US	320	32.38333	-98.16667	19740924	9999	9999	25	0	0
GHCND:USC00416060	MORGAN MILL TX US	320	32.38333	-98.16667	19740925	9999	9999	262	0	0
GHCND:USC00416060	MORGAN MILL TX US	320	32.38333	-98.16667	19740926	9999	9999	0	0	0
GHCND:USC00416060	MORGAN MILL TX US	320	32.38333	-98.16667	19740927	9999	9999	0	0	0
GHCND:USC00416060	MORGAN MILL TX US	320	32.38333	-98.16667	19740928	9999	9999	0	0	0
GHCND:USC00416060	MORGAN MILL TX US	320	32.38333	-98.16667	19740929	9999	9999	0	0	0
GHCND:USC00416060	MORGAN MILL TX US	320	32.38333	-98.16667	19740930	9999	9999	0	0	0
GHCND:USC00416060	MORGAN MILL TX US	320	32.38333	-98.16667	19741001	9999	9999	0	0	0
GHCND:USC00416060	MORGAN MILL TX US	320	32.38333	-98.16667	19741002	9999	9999	0	0	0
GHCND:USC00416060	MORGAN MILL TX US	320	32.38333	-98.16667	19741003	9999	9999	0	0	0
GHCND:USC00416060	MORGAN MILL TX US	320	32.38333	-98.16667	19741004	9999	9999	0	0	0
GHCND:USC00416060	MORGAN MILL TX US	320	32.38333	-98.16667	19741005	9999	9999	0	0	0
GHCND:USC00416060	MORGAN MILL TX US	320	32.38333	-98.16667	19741006	9999	9999	0	0	0
GHCND:USC00416060	MORGAN MILL TX US	320	32.38333	-98.16667	19741007	9999	9999	20	0	0
GHCND:USC00416060	MORGAN MILL TX US	320	32.38333	-98.16667	19741008	9999	9999	0	0	0
GHCND:USC00416060	MORGAN MILL TX US	320	32.38333	-98.16667	19741009	9999	9999	0	0	0
GHCND:USC00416060	MORGAN MILL TX US	320	32.38333	-98.16667	19741010	9999	9999	0	0	0
GHCND:USC00416060	MORGAN MILL TX US	320	32.38333	-98.16667	19741011	9999	9999	0	0	0
GHCND:USC00416060	MORGAN MILL TX US	320	32.38333	-98.16667	19741012	9999	9999	0	0	0
GHCND:USC00416060	MORGAN MILL TX US	320	32.38333	-98.16667	19741013	9999	9999	0	0	0
GHCND:USC00416060	MORGAN MILL TX US	320	32.38333	-98.16667	19741014	9999	9999	472	0	0
GHCND:USC00416060	MORGAN MILL TX US	320	32.38333	-98.16667	19741015	9999	9999	239	0	0
GHCND:USC00416060	MORGAN MILL TX US	320	32.38333	-98.16667	19741016	9999	9999	0	0	0
GHCND:USC00416060	MORGAN MILL TX US	320	32.38333	-98.16667	19741017	9999	9999	0	0	0
GHCND:USC00416060	MORGAN MILL TX US	320	32.38333	-98.16667	19741018	9999	9999	0	0	0
GHCND:USC00416060	MORGAN MILL TX US	320	32.38333	-98.16667	19741019	9999	9999	0	0	0
GHCND:USC00416060	MORGAN MILL TX US	320	32.38333	-98.16667	19741020	9999	9999	0	0	0
GHCND:USC00416060	MORGAN MILL TX US	320	32.38333	-98.16667	19741021	9999	9999	0	0	0
GHCND:USC00416060	MORGAN MILL TX US	320	32.38333	-98.16667	19741022	9999	9999	0	0	0
GHCND:USC00416060	MORGAN MILL TX US	320	32.38333	-98.16667	19741023	9999	9999	0	0	0
GHCND:USC00416060	MORGAN MILL TX US	320	32.38333	-98.16667	19741024	9999	9999	0	0	0

STATION	STATION_NAME	ELEVATION	LATITUDE	LONGITUDE	DATE	DAPR	MDPR	PRCP	SNOW	SNWD
GHCND:USC00416060	MORGAN MILL TX US	320	32.38333	-98.16667	19741025	9999	9999	206	0	0
GHCND:USC00416060	MORGAN MILL TX US	320	32.38333	-98.16667	19741026	9999	9999	0	0	0
GHCND:USC00416060	MORGAN MILL TX US	320	32.38333	-98.16667	19741027	9999	9999	417	0	0
GHCND:USC00416060	MORGAN MILL TX US	320	32.38333	-98.16667	19741028	9999	9999	155	0	0
GHCND:USC00416060	MORGAN MILL TX US	320	32.38333	-98.16667	19741029	9999	9999	20	0	0
GHCND:USC00416060	MORGAN MILL TX US	320	32.38333	-98.16667	19741030	9999	9999	0	0	0
GHCND:USC00416060	MORGAN MILL TX US	320	32.38333	-98.16667	19741031	9999	9999	843	0	0
GHCND:USC00416060	MORGAN MILL TX US	320	32.38333	-98.16667	19741101	9999	9999	0	0	0
GHCND:USC00416060	MORGAN MILL TX US	320	32.38333	-98.16667	19741102	9999	9999	0	0	0
GHCND:USC00416060	MORGAN MILL TX US	320	32.38333	-98.16667	19741103	9999	9999	0	0	0
GHCND:USC00416060	MORGAN MILL TX US	320	32.38333	-98.16667	19741104	9999	9999	112	0	0
GHCND:USC00416060	MORGAN MILL TX US	320	32.38333	-98.16667	19741105	9999	9999	0	0	0
GHCND:USC00416060	MORGAN MILL TX US	320	32.38333	-98.16667	19741106	9999	9999	0	0	0
GHCND:USC00416060	MORGAN MILL TX US	320	32.38333	-98.16667	19741107	9999	9999	36	0	0
GHCND:USC00416060	MORGAN MILL TX US	320	32.38333	-98.16667	19741108	9999	9999	20	0	0
GHCND:USC00416060	MORGAN MILL TX US	320	32.38333	-98.16667	19741109	9999	9999	0	0	0
GHCND:USC00416060	MORGAN MILL TX US	320	32.38333	-98.16667	19741110	9999	9999	0	0	0
GHCND:USC00416060	MORGAN MILL TX US	320	32.38333	-98.16667	19741111	9999	9999	0	0	0
GHCND:USC00416060	MORGAN MILL TX US	320	32.38333	-98.16667	19741112	9999	9999	0	0	0
GHCND:USC00416060	MORGAN MILL TX US	320	32.38333	-98.16667	19741113	9999	9999	0	0	0
GHCND:USC00416060	MORGAN MILL TX US	320	32.38333	-98.16667	19741114	9999	9999	0	0	0
GHCND:USC00416060	MORGAN MILL TX US	320	32.38333	-98.16667	19741115	9999	9999	0	0	0
GHCND:USC00416060	MORGAN MILL TX US	320	32.38333	-98.16667	19741116	9999	9999	0	0	0
GHCND:USC00416060	MORGAN MILL TX US	320	32.38333	-98.16667	19741117	9999	9999	0	0	0
GHCND:USC00416060	MORGAN MILL TX US	320	32.38333	-98.16667	19741118	9999	9999	0	0	0
GHCND:USC00416060	MORGAN MILL TX US	320	32.38333	-98.16667	19741119	9999	9999	0	0	0
GHCND:USC00416060	MORGAN MILL TX US	320	32.38333	-98.16667	19741120	9999	9999	0	0	0
GHCND:USC00416060	MORGAN MILL TX US	320	32.38333	-98.16667	19741121	9999	9999	0	0	0
GHCND:USC00416060	MORGAN MILL TX US	320	32.38333	-98.16667	19741122	9999	9999	0	0	0
GHCND:USC00416060	MORGAN MILL TX US	320	32.38333	-98.16667	19741123	9999	9999	3	0	0
GHCND:USC00416060	MORGAN MILL TX US	320	32.38333	-98.16667	19741124	9999	9999	0	0	0
GHCND:USC00416060	MORGAN MILL TX US	320	32.38333	-98.16667	19741125	9999	9999	0	0	0
GHCND:USC00416060	MORGAN MILL TX US	320	32.38333	-98.16667	19741126	9999	9999	0	0	0
GHCND:USC00416060	MORGAN MILL TX US	320	32.38333	-98.16667	19741127	9999	9999	0	0	0
GHCND:USC00416060	MORGAN MILL TX US	320	32.38333	-98.16667	19741128	9999	9999	0	0	0
GHCND:USC00416060	MORGAN MILL TX US	320	32.38333	-98.16667	19741129	9999	9999	0	0	0
GHCND:USC00416060	MORGAN MILL TX US	320	32.38333	-98.16667	19741130	9999	9999	0	0	0
GHCND:USC00416060	MORGAN MILL TX US	320	32.38333	-98.16667	19741201	9999	9999	0	0	0
GHCND:USC00416060	MORGAN MILL TX US	320	32.38333	-98.16667	19741202	9999	9999	0	0	0
GHCND:USC00416060	MORGAN MILL TX US	320	32.38333	-98.16667	19741203	9999	9999	0	0	0
GHCND:USC00416060	MORGAN MILL TX US	320	32.38333	-98.16667	19741204	9999	9999	0	0	0

STATION	STATION_NAME	ELEVATION	LATITUDE	LONGITUDE	DATE	DAPR	MDPR	PRCP	SNOW	SNWD
GHCND:USC00416060	MORGAN MILL TX US	320	32.38333	-98.16667	19741205	9999	9999	0	0	0
GHCND:USC00416060	MORGAN MILL TX US	320	32.38333	-98.16667	19741206	9999	9999	71	0	0
GHCND:USC00416060	MORGAN MILL TX US	320	32.38333	-98.16667	19741207	9999	9999	0	0	0
GHCND:USC00416060	MORGAN MILL TX US	320	32.38333	-98.16667	19741208	9999	9999	0	0	0
GHCND:USC00416060	MORGAN MILL TX US	320	32.38333	-98.16667	19741209	9999	9999	0	0	0
GHCND:USC00416060	MORGAN MILL TX US	320	32.38333	-98.16667	19741210	9999	9999	0	0	0
GHCND:USC00416060	MORGAN MILL TX US	320	32.38333	-98.16667	19741211	9999	9999	173	0	0
GHCND:USC00416060	MORGAN MILL TX US	320	32.38333	-98.16667	19741212	9999	9999	0	0	0
GHCND:USC00416060	MORGAN MILL TX US	320	32.38333	-98.16667	19741213	9999	9999	0	0	0
GHCND:USC00416060	MORGAN MILL TX US	320	32.38333	-98.16667	19741214	9999	9999	0	0	0
GHCND:USC00416060	MORGAN MILL TX US	320	32.38333	-98.16667	19741215	9999	9999	0	0	0
GHCND:USC00416060	MORGAN MILL TX US	320	32.38333	-98.16667	19741216	9999	9999	0	0	0
GHCND:USC00416060	MORGAN MILL TX US	320	32.38333	-98.16667	19741217	9999	9999	0	0	0
GHCND:USC00416060	MORGAN MILL TX US	320	32.38333	-98.16667	19741218	9999	9999	0	0	0
GHCND:USC00416060	MORGAN MILL TX US	320	32.38333	-98.16667	19741219	9999	9999	0	0	0
GHCND:USC00416060	MORGAN MILL TX US	320	32.38333	-98.16667	19741220	9999	9999	0	0	0
GHCND:USC00416060	MORGAN MILL TX US	320	32.38333	-98.16667	19741221	9999	9999	0	0	0
GHCND:USC00416060	MORGAN MILL TX US	320	32.38333	-98.16667	19741222	9999	9999	0	0	0
GHCND:USC00416060	MORGAN MILL TX US	320	32.38333	-98.16667	19741223	9999	9999	0	0	0
GHCND:USC00416060	MORGAN MILL TX US	320	32.38333	-98.16667	19741224	9999	9999	0	0	0
GHCND:USC00416060	MORGAN MILL TX US	320	32.38333	-98.16667	19741225	9999	9999	0	0	0
GHCND:USC00416060	MORGAN MILL TX US	320	32.38333	-98.16667	19741226	9999	9999	0	0	0
GHCND:USC00416060	MORGAN MILL TX US	320	32.38333	-98.16667	19741227	9999	9999	0	0	0
GHCND:USC00416060	MORGAN MILL TX US	320	32.38333	-98.16667	19741228	9999	9999	76	0	0
GHCND:USC00416060	MORGAN MILL TX US	320	32.38333	-98.16667	19741229	9999	9999	99	0	0
GHCND:USC00416060	MORGAN MILL TX US	320	32.38333	-98.16667	19741230	9999	9999	13	0	0
GHCND:USC00416060	MORGAN MILL TX US	320	32.38333	-98.16667	19741231	9999	9999	51	0	0
GHCND:USC00416060	MORGAN MILL TX US	320	32.38333	-98.16667	19750601	9999	9999	0	0	0
GHCND:USC00416060	MORGAN MILL TX US	320	32.38333	-98.16667	19750602	9999	9999	0	0	0
GHCND:USC00416060	MORGAN MILL TX US	320	32.38333	-98.16667	19750603	9999	9999	0	0	0
GHCND:USC00416060	MORGAN MILL TX US	320	32.38333	-98.16667	19750604	9999	9999	0	0	0
GHCND:USC00416060	MORGAN MILL TX US	320	32.38333	-98.16667	19750605	9999	9999	0	0	0
GHCND:USC00416060	MORGAN MILL TX US	320	32.38333	-98.16667	19750606	9999	9999	0	0	0
GHCND:USC00416060	MORGAN MILL TX US	320	32.38333	-98.16667	19750607	9999	9999	0	0	0
GHCND:USC00416060	MORGAN MILL TX US	320	32.38333	-98.16667	19750608	9999	9999	9999	0	0
GHCND:USC00416060	MORGAN MILL TX US	320	32.38333	-98.16667	19750609	9999	9999	9999	0	0
GHCND:USC00416060	MORGAN MILL TX US	320	32.38333	-98.16667	19750610	9999	9999	9999	0	0
GHCND:USC00416060	MORGAN MILL TX US	320	32.38333	-98.16667	19750611	9999	9999	9999	0	0
GHCND:USC00416060	MORGAN MILL TX US	320	32.38333	-98.16667	19750612	9999	9999	0	0	0
GHCND:USC00416060	MORGAN MILL TX US	320	32.38333	-98.16667	19750613	9999	9999	0	0	0
GHCND:USC00416060	MORGAN MILL TX US	320	32.38333	-98.16667	19750614	9999	9999	0	0	0



STATION	STATION_NAME	ELEVATION	LATITUDE	LONGITUDE	DATE	DAPR	MDPR	PRCP	SNOW	SNWD
GHCND:USC00416060	MORGAN MILL TX US	320	32.38333	-98.16667	19750726	9999	9999	64	0	0
GHCND:USC00416060	MORGAN MILL TX US	320	32.38333	-98.16667	19750727	9999	9999	0	0	0
GHCND:USC00416060	MORGAN MILL TX US	320	32.38333	-98.16667	19750728	9999	9999	0	0	0
GHCND:USC00416060	MORGAN MILL TX US	320	32.38333	-98.16667	19750729	9999	9999	0	0	0
GHCND:USC00416060	MORGAN MILL TX US	320	32.38333	-98.16667	19750730	9999	9999	0	0	0
GHCND:USC00416060	MORGAN MILL TX US	320	32.38333	-98.16667	19750731	9999	9999	0	0	0
GHCND:USC00416060	MORGAN MILL TX US	320	32.38333	-98.16667	19750801	9999	9999	0	0	0
GHCND:USC00416060	MORGAN MILL TX US	320	32.38333	-98.16667	19750802	9999	9999	102	0	0
GHCND:USC00416060	MORGAN MILL TX US	320	32.38333	-98.16667	19750803	9999	9999	0	0	0
GHCND:USC00416060	MORGAN MILL TX US	320	32.38333	-98.16667	19750804	9999	9999	0	0	0
GHCND:USC00416060	MORGAN MILL TX US	320	32.38333	-98.16667	19750805	9999	9999	0	0	0
GHCND:USC00416060	MORGAN MILL TX US	320	32.38333	-98.16667	19750806	9999	9999	0	0	0
GHCND:USC00416060	MORGAN MILL TX US	320	32.38333	-98.16667	19750807	9999	9999	0	0	0
GHCND:USC00416060	MORGAN MILL TX US	320	32.38333	-98.16667	19750808	9999	9999	0	0	0
GHCND:USC00416060	MORGAN MILL TX US	320	32.38333	-98.16667	19750809	9999	9999	0	0	0
GHCND:USC00416060	MORGAN MILL TX US	320	32.38333	-98.16667	19750810	9999	9999	0	0	0
GHCND:USC00416060	MORGAN MILL TX US	320	32.38333	-98.16667	19750811	9999	9999	0	0	0
GHCND:USC00416060	MORGAN MILL TX US	320	32.38333	-98.16667	19750812	9999	9999	0	0	0
GHCND:USC00416060	MORGAN MILL TX US	320	32.38333	-98.16667	19750813	9999	9999	0	0	0
GHCND:USC00416060	MORGAN MILL TX US	320	32.38333	-98.16667	19750814	9999	9999	0	0	0
GHCND:USC00416060	MORGAN MILL TX US	320	32.38333	-98.16667	19750815	9999	9999	0	0	0
GHCND:USC00416060	MORGAN MILL TX US	320	32.38333	-98.16667	19750816	9999	9999	203	0	0
GHCND:USC00416060	MORGAN MILL TX US	320	32.38333	-98.16667	19750817	9999	9999	0	0	0
GHCND:USC00416060	MORGAN MILL TX US	320	32.38333	-98.16667	19750818	9999	9999	0	0	0
GHCND:USC00416060	MORGAN MILL TX US	320	32.38333	-98.16667	19750819	9999	9999	0	0	0
GHCND:USC00416060	MORGAN MILL TX US	320	32.38333	-98.16667	19750820	9999	9999	0	0	0
GHCND:USC00416060	MORGAN MILL TX US	320	32.38333	-98.16667	19750821	9999	9999	0	0	0
GHCND:USC00416060	MORGAN MILL TX US	320	32.38333	-98.16667	19750822	9999	9999	0	0	0
GHCND:USC00416060	MORGAN MILL TX US	320	32.38333	-98.16667	19750823	9999	9999	0	0	0
GHCND:USC00416060	MORGAN MILL TX US	320	32.38333	-98.16667	19750824	9999	9999	0	0	0
GHCND:USC00416060	MORGAN MILL TX US	320	32.38333	-98.16667	19750825	9999	9999	0	0	0
GHCND:USC00416060	MORGAN MILL TX US	320	32.38333	-98.16667	19750826	9999	9999	89	0	0
GHCND:USC00416060	MORGAN MILL TX US	320	32.38333	-98.16667	19750827	9999	9999	0	0	0
GHCND:USC00416060	MORGAN MILL TX US	320	32.38333	-98.16667	19750828	9999	9999	13	0	0
GHCND:USC00416060	MORGAN MILL TX US	320	32.38333	-98.16667	19750829	9999	9999	0	0	0
GHCND:USC00416060	MORGAN MILL TX US	320	32.38333	-98.16667	19750830	9999	9999	0	0	0
GHCND:USC00416060	MORGAN MILL TX US	320	32.38333	-98.16667	19750831	9999	9999	0	0	0
GHCND:USC00416060	MORGAN MILL TX US	320	32.38333	-98.16667	19760301	9999	9999	0	0	0
GHCND:USC00416060	MORGAN MILL TX US	320	32.38333	-98.16667	19760302	9999	9999	0	0	0
GHCND:USC00416060	MORGAN MILL TX US	320	32.38333	-98.16667	19760303	9999	9999	0	0	0
GHCND:USC00416060	MORGAN MILL TX US	320	32.38333	-98.16667	19760304	9999	9999	0	0	0

STATION	STATION_NAME	ELEVATION	LATITUDE	LONGITUDE	DATE	DAPR	MDPR	PRCP	SNOW	SNWD
GHCND:USC00416060	MORGAN MILL TX US	320	32.38333	-98.16667	19760305	9999	9999	0	0	0
GHCND:USC00416060	MORGAN MILL TX US	320	32.38333	-98.16667	19760306	9999	9999	0	0	0
GHCND:USC00416060	MORGAN MILL TX US	320	32.38333	-98.16667	19760307	9999	9999	124	0	0
GHCND:USC00416060	MORGAN MILL TX US	320	32.38333	-98.16667	19760308	9999	9999	51	0	0
GHCND:USC00416060	MORGAN MILL TX US	320	32.38333	-98.16667	19760309	9999	9999	0	0	0
GHCND:USC00416060	MORGAN MILL TX US	320	32.38333	-98.16667	19760310	9999	9999	0	0	0
GHCND:USC00416060	MORGAN MILL TX US	320	32.38333	-98.16667	19760311	9999	9999	0	0	0
GHCND:USC00416060	MORGAN MILL TX US	320	32.38333	-98.16667	19760312	9999	9999	0	0	0
GHCND:USC00416060	MORGAN MILL TX US	320	32.38333	-98.16667	19760313	9999	9999	25	0	0
GHCND:USC00416060	MORGAN MILL TX US	320	32.38333	-98.16667	19760314	9999	9999	0	0	0
GHCND:USC00416060	MORGAN MILL TX US	320	32.38333	-98.16667	19760315	9999	9999	0	0	0
GHCND:USC00416060	MORGAN MILL TX US	320	32.38333	-98.16667	19760316	9999	9999	0	0	0
GHCND:USC00416060	MORGAN MILL TX US	320	32.38333	-98.16667	19760317	9999	9999	0	0	0
GHCND:USC00416060	MORGAN MILL TX US	320	32.38333	-98.16667	19760318	9999	9999	0	0	0
GHCND:USC00416060	MORGAN MILL TX US	320	32.38333	-98.16667	19760319	9999	9999	0	0	0
GHCND:USC00416060	MORGAN MILL TX US	320	32.38333	-98.16667	19760320	9999	9999	0	0	0
GHCND:USC00416060	MORGAN MILL TX US	320	32.38333	-98.16667	19760321	9999	9999	0	0	0
GHCND:USC00416060	MORGAN MILL TX US	320	32.38333	-98.16667	19760322	9999	9999	0	0	0
GHCND:USC00416060	MORGAN MILL TX US	320	32.38333	-98.16667	19760323	9999	9999	0	0	0
GHCND:USC00416060	MORGAN MILL TX US	320	32.38333	-98.16667	19760324	9999	9999	102	0	0
GHCND:USC00416060	MORGAN MILL TX US	320	32.38333	-98.16667	19760325	9999	9999	0	0	0
GHCND:USC00416060	MORGAN MILL TX US	320	32.38333	-98.16667	19760326	9999	9999	0	0	0
GHCND:USC00416060	MORGAN MILL TX US	320	32.38333	-98.16667	19760327	9999	9999	0	0	0
GHCND:USC00416060	MORGAN MILL TX US	320	32.38333	-98.16667	19760328	9999	9999	0	0	0
GHCND:USC00416060	MORGAN MILL TX US	320	32.38333	-98.16667	19760329	9999	9999	0	0	0
GHCND:USC00416060	MORGAN MILL TX US	320	32.38333	-98.16667	19760330	9999	9999	0	0	0
GHCND:USC00416060	MORGAN MILL TX US	320	32.38333	-98.16667	19760331	9999	9999	0	0	0
GHCND:USC00416060	MORGAN MILL TX US	320	32.38333	-98.16667	19760401	9999	9999	0	0	0
GHCND:USC00416060	MORGAN MILL TX US	320	32.38333	-98.16667	19760402	9999	9999	0	0	0
GHCND:USC00416060	MORGAN MILL TX US	320	32.38333	-98.16667	19760403	9999	9999	0	0	0
GHCND:USC00416060	MORGAN MILL TX US	320	32.38333	-98.16667	19760404	9999	9999	3	0	0
GHCND:USC00416060	MORGAN MILL TX US	320	32.38333	-98.16667	19760405	9999	9999	140	0	0
GHCND:USC00416060	MORGAN MILL TX US	320	32.38333	-98.16667	19760406	9999	9999	0	0	0
GHCND:USC00416060	MORGAN MILL TX US	320	32.38333	-98.16667	19760407	9999	9999	198	0	0
GHCND:USC00416060	MORGAN MILL TX US	320	32.38333	-98.16667	19760408	9999	9999	330	0	0
GHCND:USC00416060	MORGAN MILL TX US	320	32.38333	-98.16667	19760409	9999	9999	3	0	0
GHCND:USC00416060	MORGAN MILL TX US	320	32.38333	-98.16667	19760410	9999	9999	0	0	0
GHCND:USC00416060	MORGAN MILL TX US	320	32.38333	-98.16667	19760411	9999	9999	0	0	0
GHCND:USC00416060	MORGAN MILL TX US	320	32.38333	-98.16667	19760412	9999	9999	0	0	0
GHCND:USC00416060	MORGAN MILL TX US	320	32.38333	-98.16667	19760413	9999	9999	0	0	0
GHCND:USC00416060	MORGAN MILL TX US	320	32.38333	-98.16667	19760414	9999	9999	0	0	0

STATION	STATION_NAME	ELEVATION	LATITUDE	LONGITUDE	DATE	DAPR	MDPR	PRCP	SNOW	SNWD
GHCND:USC00416060	MORGAN MILL TX US	320	32.38333	-98.16667	19760415	9999	9999	0	0	0
GHCND:USC00416060	MORGAN MILL TX US	320	32.38333	-98.16667	19760416	9999	9999	254	0	0
GHCND:USC00416060	MORGAN MILL TX US	320	32.38333	-98.16667	19760417	9999	9999	25	0	0
GHCND:USC00416060	MORGAN MILL TX US	320	32.38333	-98.16667	19760418	9999	9999	48	0	0
GHCND:USC00416060	MORGAN MILL TX US	320	32.38333	-98.16667	19760419	9999	9999	18	0	0
GHCND:USC00416060	MORGAN MILL TX US	320	32.38333	-98.16667	19760420	9999	9999	584	0	0
GHCND:USC00416060	MORGAN MILL TX US	320	32.38333	-98.16667	19760421	9999	9999	0	0	0
GHCND:USC00416060	MORGAN MILL TX US	320	32.38333	-98.16667	19760422	9999	9999	0	0	0
GHCND:USC00416060	MORGAN MILL TX US	320	32.38333	-98.16667	19760423	9999	9999	13	0	0
GHCND:USC00416060	MORGAN MILL TX US	320	32.38333	-98.16667	19760424	9999	9999	0	0	0
GHCND:USC00416060	MORGAN MILL TX US	320	32.38333	-98.16667	19760425	9999	9999	0	0	0
GHCND:USC00416060	MORGAN MILL TX US	320	32.38333	-98.16667	19760426	9999	9999	0	0	0
GHCND:USC00416060	MORGAN MILL TX US	320	32.38333	-98.16667	19760427	9999	9999	0	0	0
GHCND:USC00416060	MORGAN MILL TX US	320	32.38333	-98.16667	19760428	9999	9999	0	0	0
GHCND:USC00416060	MORGAN MILL TX US	320	32.38333	-98.16667	19760429	9999	9999	173	0	0
GHCND:USC00416060	MORGAN MILL TX US	320	32.38333	-98.16667	19760430	9999	9999	0	0	0
GHCND:USC00416060	MORGAN MILL TX US	320	32.38333	-98.16667	19760501	9999	9999	0	0	0
GHCND:USC00416060	MORGAN MILL TX US	320	32.38333	-98.16667	19760502	9999	9999	0	0	0
GHCND:USC00416060	MORGAN MILL TX US	320	32.38333	-98.16667	19760503	9999	9999	0	0	0
GHCND:USC00416060	MORGAN MILL TX US	320	32.38333	-98.16667	19760504	9999	9999	0	0	0
GHCND:USC00416060	MORGAN MILL TX US	320	32.38333	-98.16667	19760505	9999	9999	0	0	0
GHCND:USC00416060	MORGAN MILL TX US	320	32.38333	-98.16667	19760506	9999	9999	0	0	0
GHCND:USC00416060	MORGAN MILL TX US	320	32.38333	-98.16667	19760507	9999	9999	0	0	0
GHCND:USC00416060	MORGAN MILL TX US	320	32.38333	-98.16667	19760508	9999	9999	0	0	0
GHCND:USC00416060	MORGAN MILL TX US	320	32.38333	-98.16667	19760509	9999	9999	0	0	0
GHCND:USC00416060	MORGAN MILL TX US	320	32.38333	-98.16667	19760510	9999	9999	0	0	0
GHCND:USC00416060	MORGAN MILL TX US	320	32.38333	-98.16667	19760511	9999	9999	0	0	0
GHCND:USC00416060	MORGAN MILL TX US	320	32.38333	-98.16667	19760512	9999	9999	0	0	0
GHCND:USC00416060	MORGAN MILL TX US	320	32.38333	-98.16667	19760513	9999	9999	0	0	0
GHCND:USC00416060	MORGAN MILL TX US	320	32.38333	-98.16667	19760514	9999	9999	0	0	0
GHCND:USC00416060	MORGAN MILL TX US	320	32.38333	-98.16667	19760515	9999	9999	0	0	0
GHCND:USC00416060	MORGAN MILL TX US	320	32.38333	-98.16667	19760516	9999	9999	0	0	0
GHCND:USC00416060	MORGAN MILL TX US	320	32.38333	-98.16667	19760517	9999	9999	0	0	0
GHCND:USC00416060	MORGAN MILL TX US	320	32.38333	-98.16667	19760518	9999	9999	0	0	0
GHCND:USC00416060	MORGAN MILL TX US	320	32.38333	-98.16667	19760519	9999	9999	0	0	0
GHCND:USC00416060	MORGAN MILL TX US	320	32.38333	-98.16667	19760520	9999	9999	0	0	0
GHCND:USC00416060	MORGAN MILL TX US	320	32.38333	-98.16667	19760521	9999	9999	0	0	0
GHCND:USC00416060	MORGAN MILL TX US	320	32.38333	-98.16667	19760522	9999	9999	0	0	0
GHCND:USC00416060	MORGAN MILL TX US	320	32.38333	-98.16667	19760523	9999	9999	0	0	0
GHCND:USC00416060	MORGAN MILL TX US	320	32.38333	-98.16667	19760524	9999	9999	51	0	0
GHCND:USC00416060	MORGAN MILL TX US	320	32.38333	-98.16667	19760525	9999	9999	0	0	0



STATION	STATION_NAME	ELEVATION	LATITUDE	LONGITUDE	DATE	DAPR	MDPR	PRCP	SNOW	SNWD
GHCND:USC00416060	MORGAN MILL TX US	320	32.38333	-98.16667	19760526	9999	9999	965	0	0
GHCND:USC00416060	MORGAN MILL TX US	320	32.38333	-98.16667	19760527	9999	9999	0	0	0
GHCND:USC00416060	MORGAN MILL TX US	320	32.38333	-98.16667	19760528	9999	9999	0	0	0
GHCND:USC00416060	MORGAN MILL TX US	320	32.38333	-98.16667	19760529	9999	9999	0	0	0
GHCND:USC00416060	MORGAN MILL TX US	320	32.38333	-98.16667	19760530	9999	9999	0	0	0
GHCND:USC00416060	MORGAN MILL TX US	320	32.38333	-98.16667	19760531	9999	9999	127	0	0
GHCND:USC00416060	MORGAN MILL TX US	320	32.38333	-98.16667	19760601	9999	9999	0	0	0
GHCND:USC00416060	MORGAN MILL TX US	320	32.38333	-98.16667	19760602	9999	9999	0	0	0
GHCND:USC00416060	MORGAN MILL TX US	320	32.38333	-98.16667	19760603	9999	9999	0	0	0
GHCND:USC00416060	MORGAN MILL TX US	320	32.38333	-98.16667	19760604	9999	9999	0	0	0
GHCND:USC00416060	MORGAN MILL TX US	320	32.38333	-98.16667	19760605	9999	9999	0	0	0
GHCND:USC00416060	MORGAN MILL TX US	320	32.38333	-98.16667	19760606	9999	9999	0	0	0
GHCND:USC00416060	MORGAN MILL TX US	320	32.38333	-98.16667	19760607	9999	9999	0	0	0
GHCND:USC00416060	MORGAN MILL TX US	320	32.38333	-98.16667	19760608	9999	9999	0	0	0
GHCND:USC00416060	MORGAN MILL TX US	320	32.38333	-98.16667	19760609	9999	9999	0	0	0
GHCND:USC00416060	MORGAN MILL TX US	320	32.38333	-98.16667	19760610	9999	9999	0	0	0
GHCND:USC00416060	MORGAN MILL TX US	320	32.38333	-98.16667	19760611	9999	9999	0	0	0
GHCND:USC00416060	MORGAN MILL TX US	320	32.38333	-98.16667	19760612	9999	9999	0	0	0
GHCND:USC00416060	MORGAN MILL TX US	320	32.38333	-98.16667	19760613	9999	9999	0	0	0
GHCND:USC00416060	MORGAN MILL TX US	320	32.38333	-98.16667	19760614	9999	9999	0	0	0
GHCND:USC00416060	MORGAN MILL TX US	320	32.38333	-98.16667	19760615	9999	9999	0	0	0
GHCND:USC00416060	MORGAN MILL TX US	320	32.38333	-98.16667	19760616	9999	9999	0	0	0
GHCND:USC00416060	MORGAN MILL TX US	320	32.38333	-98.16667	19760617	9999	9999	0	0	0
GHCND:USC00416060	MORGAN MILL TX US	320	32.38333	-98.16667	19760618	9999	9999	127	0	0
GHCND:USC00416060	MORGAN MILL TX US	320	32.38333	-98.16667	19760619	9999	9999	0	0	0
GHCND:USC00416060	MORGAN MILL TX US	320	32.38333	-98.16667	19760620	9999	9999	0	0	0
GHCND:USC00416060	MORGAN MILL TX US	320	32.38333	-98.16667	19760621	9999	9999	0	0	0
GHCND:USC00416060	MORGAN MILL TX US	320	32.38333	-98.16667	19760622	9999	9999	178	0	0
GHCND:USC00416060	MORGAN MILL TX US	320	32.38333	-98.16667	19760623	9999	9999	0	0	0
GHCND:USC00416060	MORGAN MILL TX US	320	32.38333	-98.16667	19760624	9999	9999	0	0	0
GHCND:USC00416060	MORGAN MILL TX US	320	32.38333	-98.16667	19760625	9999	9999	51	0	0
GHCND:USC00416060	MORGAN MILL TX US	320	32.38333	-98.16667	19760626	9999	9999	0	0	0
GHCND:USC00416060	MORGAN MILL TX US	320	32.38333	-98.16667	19760627	9999	9999	0	0	0
GHCND:USC00416060	MORGAN MILL TX US	320	32.38333	-98.16667	19760628	9999	9999	0	0	0
GHCND:USC00416060	MORGAN MILL TX US	320	32.38333	-98.16667	19760629	9999	9999	0	0	0
GHCND:USC00416060	MORGAN MILL TX US	320	32.38333	-98.16667	19760630	9999	9999	0	0	0
GHCND:USC00416060	MORGAN MILL TX US	320	32.38333	-98.16667	19760701	9999	9999	0	0	0
GHCND:USC00416060	MORGAN MILL TX US	320	32.38333	-98.16667	19760702	9999	9999	0	0	0
GHCND:USC00416060	MORGAN MILL TX US	320	32.38333	-98.16667	19760703	9999	9999	0	0	0
GHCND:USC00416060	MORGAN MILL TX US	320	32.38333	-98.16667	19760704	9999	9999	323	0	0
GHCND:USC00416060	MORGAN MILL TX US	320	32.38333	-98.16667	19760705	9999	9999	0	0	0

STATION	STATION_NAME	ELEVATION	LATITUDE	LONGITUDE	DATE	DAPR	MDPR	PRCP	SNOW	SNWD
GHCND:USC00416060	MORGAN MILL TX US	320	32.38333	-98.16667	19760706	9999	9999	0	0	0
GHCND:USC00416060	MORGAN MILL TX US	320	32.38333	-98.16667	19760707	9999	9999	0	0	0
GHCND:USC00416060	MORGAN MILL TX US	320	32.38333	-98.16667	19760708	9999	9999	0	0	0
GHCND:USC00416060	MORGAN MILL TX US	320	32.38333	-98.16667	19760709	9999	9999	0	0	0
GHCND:USC00416060	MORGAN MILL TX US	320	32.38333	-98.16667	19760710	9999	9999	991	0	0
GHCND:USC00416060	MORGAN MILL TX US	320	32.38333	-98.16667	19760711	9999	9999	25	0	0
GHCND:USC00416060	MORGAN MILL TX US	320	32.38333	-98.16667	19760712	9999	9999	0	0	0
GHCND:USC00416060	MORGAN MILL TX US	320	32.38333	-98.16667	19760713	9999	9999	25	0	0
GHCND:USC00416060	MORGAN MILL TX US	320	32.38333	-98.16667	19760714	9999	9999	51	0	0
GHCND:USC00416060	MORGAN MILL TX US	320	32.38333	-98.16667	19760715	9999	9999	102	0	0
GHCND:USC00416060	MORGAN MILL TX US	320	32.38333	-98.16667	19760716	9999	9999	0	0	0
GHCND:USC00416060	MORGAN MILL TX US	320	32.38333	-98.16667	19760717	9999	9999	0	0	0
GHCND:USC00416060	MORGAN MILL TX US	320	32.38333	-98.16667	19760718	9999	9999	152	0	0
GHCND:USC00416060	MORGAN MILL TX US	320	32.38333	-98.16667	19760719	9999	9999	25	0	0
GHCND:USC00416060	MORGAN MILL TX US	320	32.38333	-98.16667	19760720	9999	9999	0	0	0
GHCND:USC00416060	MORGAN MILL TX US	320	32.38333	-98.16667	19760721	9999	9999	0	0	0
GHCND:USC00416060	MORGAN MILL TX US	320	32.38333	-98.16667	19760722	9999	9999	0	0	0
GHCND:USC00416060	MORGAN MILL TX US	320	32.38333	-98.16667	19760723	9999	9999	0	0	0
GHCND:USC00416060	MORGAN MILL TX US	320	32.38333	-98.16667	19760724	9999	9999	0	0	0
GHCND:USC00416060	MORGAN MILL TX US	320	32.38333	-98.16667	19760725	9999	9999	0	0	0
GHCND:USC00416060	MORGAN MILL TX US	320	32.38333	-98.16667	19760726	9999	9999	0	0	0
GHCND:USC00416060	MORGAN MILL TX US	320	32.38333	-98.16667	19760727	9999	9999	0	0	0
GHCND:USC00416060	MORGAN MILL TX US	320	32.38333	-98.16667	19760728	9999	9999	0	0	0
GHCND:USC00416060	MORGAN MILL TX US	320	32.38333	-98.16667	19760729	9999	9999	0	0	0
GHCND:USC00416060	MORGAN MILL TX US	320	32.38333	-98.16667	19760730	9999	9999	0	0	0
GHCND:USC00416060	MORGAN MILL TX US	320	32.38333	-98.16667	19760731	9999	9999	0	0	0
GHCND:USC00416060	MORGAN MILL TX US	320	32.38333	-98.16667	19760801	9999	9999	0	0	0
GHCND:USC00416060	MORGAN MILL TX US	320	32.38333	-98.16667	19760802	9999	9999	0	0	0
GHCND:USC00416060	MORGAN MILL TX US	320	32.38333	-98.16667	19760803	9999	9999	0	0	0
GHCND:USC00416060	MORGAN MILL TX US	320	32.38333	-98.16667	19760804	9999	9999	0	0	0
GHCND:USC00416060	MORGAN MILL TX US	320	32.38333	-98.16667	19760805	9999	9999	0	0	0
GHCND:USC00416060	MORGAN MILL TX US	320	32.38333	-98.16667	19760806	9999	9999	0	0	0
GHCND:USC00416060	MORGAN MILL TX US	320	32.38333	-98.16667	19760807	9999	9999	0	0	0
GHCND:USC00416060	MORGAN MILL TX US	320	32.38333	-98.16667	19760808	9999	9999	0	0	0
GHCND:USC00416060	MORGAN MILL TX US	320	32.38333	-98.16667	19760809	9999	9999	0	0	0
GHCND:USC00416060	MORGAN MILL TX US	320	32.38333	-98.16667	19760810	9999	9999	0	0	0
GHCND:USC00416060	MORGAN MILL TX US	320	32.38333	-98.16667	19760811	9999	9999	0	0	0
GHCND:USC00416060	MORGAN MILL TX US	320	32.38333	-98.16667	19760812	9999	9999	0	0	0
GHCND:USC00416060	MORGAN MILL TX US	320	32.38333	-98.16667	19760813	9999	9999	0	0	0
GHCND:USC00416060	MORGAN MILL TX US	320	32.38333	-98.16667	19760814	9999	9999	0	0	0
GHCND:USC00416060	MORGAN MILL TX US	320	32.38333	-98.16667	19760815	9999	9999	0	0	0

STATION	STATION_NAME	ELEVATION	LATITUDE	LONGITUDE	DATE	DAPR	MDPR	PRCP	SNOW	SNWD
GHCND:USC00416060	MORGAN MILL TX US	320	32.38333	-98.16667	19760816	9999	9999	0	0	0
GHCND:USC00416060	MORGAN MILL TX US	320	32.38333	-98.16667	19760817	9999	9999	0	0	0
GHCND:USC00416060	MORGAN MILL TX US	320	32.38333	-98.16667	19760818	9999	9999	0	0	0
GHCND:USC00416060	MORGAN MILL TX US	320	32.38333	-98.16667	19760819	9999	9999	0	0	0
GHCND:USC00416060	MORGAN MILL TX US	320	32.38333	-98.16667	19760820	9999	9999	0	0	0
GHCND:USC00416060	MORGAN MILL TX US	320	32.38333	-98.16667	19760821	9999	9999	0	0	0
GHCND:USC00416060	MORGAN MILL TX US	320	32.38333	-98.16667	19760822	9999	9999	0	0	0
GHCND:USC00416060	MORGAN MILL TX US	320	32.38333	-98.16667	19760823	9999	9999	0	0	0
GHCND:USC00416060	MORGAN MILL TX US	320	32.38333	-98.16667	19760824	9999	9999	0	0	0
GHCND:USC00416060	MORGAN MILL TX US	320	32.38333	-98.16667	19760825	9999	9999	0	0	0
GHCND:USC00416060	MORGAN MILL TX US	320	32.38333	-98.16667	19760826	9999	9999	0	0	0
GHCND:USC00416060	MORGAN MILL TX US	320	32.38333	-98.16667	19760827	9999	9999	51	0	0
GHCND:USC00416060	MORGAN MILL TX US	320	32.38333	-98.16667	19760828	9999	9999	13	0	0
GHCND:USC00416060	MORGAN MILL TX US	320	32.38333	-98.16667	19760829	9999	9999	0	0	0
GHCND:USC00416060	MORGAN MILL TX US	320	32.38333	-98.16667	19760830	9999	9999	406	0	0
GHCND:USC00416060	MORGAN MILL TX US	320	32.38333	-98.16667	19760831	9999	9999	737	0	0
GHCND:USC00416060	MORGAN MILL TX US	320	32.38333	-98.16667	19761001	9999	9999	0	0	0
GHCND:USC00416060	MORGAN MILL TX US	320	32.38333	-98.16667	19761002	9999	9999	0	0	0
GHCND:USC00416060	MORGAN MILL TX US	320	32.38333	-98.16667	19761003	9999	9999	0	0	0
GHCND:USC00416060	MORGAN MILL TX US	320	32.38333	-98.16667	19761004	9999	9999	0	0	0
GHCND:USC00416060	MORGAN MILL TX US	320	32.38333	-98.16667	19761005	9999	9999	305	0	0
GHCND:USC00416060	MORGAN MILL TX US	320	32.38333	-98.16667	19761006	9999	9999	0	0	0
GHCND:USC00416060	MORGAN MILL TX US	320	32.38333	-98.16667	19761007	9999	9999	0	0	0
GHCND:USC00416060	MORGAN MILL TX US	320	32.38333	-98.16667	19761008	9999	9999	0	0	0
GHCND:USC00416060	MORGAN MILL TX US	320	32.38333	-98.16667	19761009	9999	9999	0	0	0
GHCND:USC00416060	MORGAN MILL TX US	320	32.38333	-98.16667	19761010	9999	9999	0	0	0
GHCND:USC00416060	MORGAN MILL TX US	320	32.38333	-98.16667	19761011	9999	9999	0	0	0
GHCND:USC00416060	MORGAN MILL TX US	320	32.38333	-98.16667	19761012	9999	9999	0	0	0
GHCND:USC00416060	MORGAN MILL TX US	320	32.38333	-98.16667	19761013	9999	9999	0	0	0
GHCND:USC00416060	MORGAN MILL TX US	320	32.38333	-98.16667	19761014	9999	9999	0	0	0
GHCND:USC00416060	MORGAN MILL TX US	320	32.38333	-98.16667	19761015	9999	9999	0	0	0
GHCND:USC00416060	MORGAN MILL TX US	320	32.38333	-98.16667	19761016	9999	9999	0	0	0
GHCND:USC00416060	MORGAN MILL TX US	320	32.38333	-98.16667	19761017	9999	9999	0	0	0
GHCND:USC00416060	MORGAN MILL TX US	320	32.38333	-98.16667	19761018	9999	9999	0	0	0
GHCND:USC00416060	MORGAN MILL TX US	320	32.38333	-98.16667	19761019	9999	9999	0	0	0
GHCND:USC00416060	MORGAN MILL TX US	320	32.38333	-98.16667	19761020	9999	9999	0	0	0
GHCND:USC00416060	MORGAN MILL TX US	320	32.38333	-98.16667	19761021	9999	9999	0	0	0
GHCND:USC00416060	MORGAN MILL TX US	320	32.38333	-98.16667	19761022	9999	9999	0	0	0
GHCND:USC00416060	MORGAN MILL TX US	320	32.38333	-98.16667	19761023	9999	9999	0	0	0
GHCND:USC00416060	MORGAN MILL TX US	320	32.38333	-98.16667	19761024	9999	9999	89	0	0
GHCND:USC00416060	MORGAN MILL TX US	320	32.38333	-98.16667	19761025	9999	9999	127	0	0





STATION	STATION_NAME	ELEVATION	LATITUDE	LONGITUDE	DATE	DAPR	MDPR	PRCP	SNOW	SNWD
GHCND:USC00416060	MORGAN MILL TX US	320	32.38333	-98.16667	19770320	9999	9999	0	0	0
GHCND:USC00416060	MORGAN MILL TX US	320	32.38333	-98.16667	19770321	9999	9999	0	0	0
GHCND:USC00416060	MORGAN MILL TX US	320	32.38333	-98.16667	19770322	9999	9999	0	0	0
GHCND:USC00416060	MORGAN MILL TX US	320	32.38333	-98.16667	19770323	9999	9999	0	0	0
GHCND:USC00416060	MORGAN MILL TX US	320	32.38333	-98.16667	19770324	9999	9999	0	0	0
GHCND:USC00416060	MORGAN MILL TX US	320	32.38333	-98.16667	19770325	9999	9999	0	0	0
GHCND:USC00416060	MORGAN MILL TX US	320	32.38333	-98.16667	19770326	9999	9999	25	0	0
GHCND:USC00416060	MORGAN MILL TX US	320	32.38333	-98.16667	19770327	9999	9999	978	0	0
GHCND:USC00416060	MORGAN MILL TX US	320	32.38333	-98.16667	19770328	9999	9999	0	0	0
GHCND:USC00416060	MORGAN MILL TX US	320	32.38333	-98.16667	19770329	9999	9999	0	0	0
GHCND:USC00416060	MORGAN MILL TX US	320	32.38333	-98.16667	19770330	9999	9999	0	0	0
GHCND:USC00416060	MORGAN MILL TX US	320	32.38333	-98.16667	19770331	9999	9999	0	0	0
GHCND:USC00416060	MORGAN MILL TX US	320	32.38333	-98.16667	19770501	9999	9999	0	0	0
GHCND:USC00416060	MORGAN MILL TX US	320	32.38333	-98.16667	19770502	9999	9999	0	0	0
GHCND:USC00416060	MORGAN MILL TX US	320	32.38333	-98.16667	19770503	9999	9999	9999	0	0
GHCND:USC00416060	MORGAN MILL TX US	320	32.38333	-98.16667	19770504	9999	9999	0	0	0
GHCND:USC00416060	MORGAN MILL TX US	320	32.38333	-98.16667	19770505	9999	9999	0	0	0
GHCND:USC00416060	MORGAN MILL TX US	320	32.38333	-98.16667	19770506	9999	9999	9999	0	0
GHCND:USC00416060	MORGAN MILL TX US	320	32.38333	-98.16667	19770507	9999	9999	0	0	0
GHCND:USC00416060	MORGAN MILL TX US	320	32.38333	-98.16667	19770508	9999	9999	0	0	0
GHCND:USC00416060	MORGAN MILL TX US	320	32.38333	-98.16667	19770509	9999	9999	0	0	0
GHCND:USC00416060	MORGAN MILL TX US	320	32.38333	-98.16667	19770510	9999	9999	9999	0	0
GHCND:USC00416060	MORGAN MILL TX US	320	32.38333	-98.16667	19770511	9999	9999	13	0	0
GHCND:USC00416060	MORGAN MILL TX US	320	32.38333	-98.16667	19770512	9999	9999	130	0	0
GHCND:USC00416060	MORGAN MILL TX US	320	32.38333	-98.16667	19770513	9999	9999	0	0	0
GHCND:USC00416060	MORGAN MILL TX US	320	32.38333	-98.16667	19770514	9999	9999	0	0	0
GHCND:USC00416060	MORGAN MILL TX US	320	32.38333	-98.16667	19770515	9999	9999	0	0	0
GHCND:USC00416060	MORGAN MILL TX US	320	32.38333	-98.16667	19770516	9999	9999	13	0	0
GHCND:USC00416060	MORGAN MILL TX US	320	32.38333	-98.16667	19770517	9999	9999	0	0	0
GHCND:USC00416060	MORGAN MILL TX US	320	32.38333	-98.16667	19770518	9999	9999	0	0	0
GHCND:USC00416060	MORGAN MILL TX US	320	32.38333	-98.16667	19770519	9999	9999	0	0	0
GHCND:USC00416060	MORGAN MILL TX US	320	32.38333	-98.16667	19770520	9999	9999	0	0	0
GHCND:USC00416060	MORGAN MILL TX US	320	32.38333	-98.16667	19770521	9999	9999	180	0	0
GHCND:USC00416060	MORGAN MILL TX US	320	32.38333	-98.16667	19770522	9999	9999	0	0	0
GHCND:USC00416060	MORGAN MILL TX US	320	32.38333	-98.16667	19770523	9999	9999	0	0	0
GHCND:USC00416060	MORGAN MILL TX US	320	32.38333	-98.16667	19770524	9999	9999	0	0	0
GHCND:USC00416060	MORGAN MILL TX US	320	32.38333	-98.16667	19770525	9999	9999	0	0	0
GHCND:USC00416060	MORGAN MILL TX US	320	32.38333	-98.16667	19770526	9999	9999	0	0	0
GHCND:USC00416060	MORGAN MILL TX US	320	32.38333	-98.16667	19770527	9999	9999	0	0	0
GHCND:USC00416060	MORGAN MILL TX US	320	32.38333	-98.16667	19770528	9999	9999	0	0	0
GHCND:USC00416060	MORGAN MILL TX US	320	32.38333	-98.16667	19770529	9999	9999	0	0	0







STATION	STATION_NAME	ELEVATION	LATITUDE	LONGITUDE	DATE	DAPR	MDPR	PRCP	SNOW	SNWD
GHCND:USC00416060	MORGAN MILL TX US	320	32.38333	-98.16667	19770820	9999	9999	89	0	0
GHCND:USC00416060	MORGAN MILL TX US	320	32.38333	-98.16667	19770821	9999	9999	74	0	0
GHCND:USC00416060	MORGAN MILL TX US	320	32.38333	-98.16667	19770822	9999	9999	0	0	0
GHCND:USC00416060	MORGAN MILL TX US	320	32.38333	-98.16667	19770823	9999	9999	318	0	0
GHCND:USC00416060	MORGAN MILL TX US	320	32.38333	-98.16667	19770824	9999	9999	0	0	0
GHCND:USC00416060	MORGAN MILL TX US	320	32.38333	-98.16667	19770825	9999	9999	0	0	0
GHCND:USC00416060	MORGAN MILL TX US	320	32.38333	-98.16667	19770826	9999	9999	0	0	0
GHCND:USC00416060	MORGAN MILL TX US	320	32.38333	-98.16667	19770827	9999	9999	0	0	0
GHCND:USC00416060	MORGAN MILL TX US	320	32.38333	-98.16667	19770828	9999	9999	0	0	0
GHCND:USC00416060	MORGAN MILL TX US	320	32.38333	-98.16667	19770829	9999	9999	0	0	0
GHCND:USC00416060	MORGAN MILL TX US	320	32.38333	-98.16667	19770830	9999	9999	0	0	0
GHCND:USC00416060	MORGAN MILL TX US	320	32.38333	-98.16667	19770831	9999	9999	0	0	0
GHCND:USC00416060	MORGAN MILL TX US	320	32.38333	-98.16667	19770901	9999	9999	0	0	0
GHCND:USC00416060	MORGAN MILL TX US	320	32.38333	-98.16667	19770902	9999	9999	0	0	0
GHCND:USC00416060	MORGAN MILL TX US	320	32.38333	-98.16667	19770903	9999	9999	0	0	0
GHCND:USC00416060	MORGAN MILL TX US	320	32.38333	-98.16667	19770904	9999	9999	0	0	0
GHCND:USC00416060	MORGAN MILL TX US	320	32.38333	-98.16667	19770905	9999	9999	0	0	0
GHCND:USC00416060	MORGAN MILL TX US	320	32.38333	-98.16667	19770906	9999	9999	0	0	0
GHCND:USC00416060	MORGAN MILL TX US	320	32.38333	-98.16667	19770907	9999	9999	0	0	0
GHCND:USC00416060	MORGAN MILL TX US	320	32.38333	-98.16667	19770908	9999	9999	48	0	0
GHCND:USC00416060	MORGAN MILL TX US	320	32.38333	-98.16667	19770909	9999	9999	0	0	0
GHCND:USC00416060	MORGAN MILL TX US	320	32.38333	-98.16667	19770910	9999	9999	0	0	0
GHCND:USC00416060	MORGAN MILL TX US	320	32.38333	-98.16667	19770911	9999	9999	0	0	0
GHCND:USC00416060	MORGAN MILL TX US	320	32.38333	-98.16667	19770912	9999	9999	0	0	0
GHCND:USC00416060	MORGAN MILL TX US	320	32.38333	-98.16667	19770913	9999	9999	5	0	0
GHCND:USC00416060	MORGAN MILL TX US	320	32.38333	-98.16667	19770914	9999	9999	0	0	0
GHCND:USC00416060	MORGAN MILL TX US	320	32.38333	-98.16667	19770915	9999	9999	0	0	0
GHCND:USC00416060	MORGAN MILL TX US	320	32.38333	-98.16667	19770916	9999	9999	0	0	0
GHCND:USC00416060	MORGAN MILL TX US	320	32.38333	-98.16667	19770917	9999	9999	0	0	0
GHCND:USC00416060	MORGAN MILL TX US	320	32.38333	-98.16667	19770918	9999	9999	0	0	0
GHCND:USC00416060	MORGAN MILL TX US	320	32.38333	-98.16667	19770919	9999	9999	0	0	0
GHCND:USC00416060	MORGAN MILL TX US	320	32.38333	-98.16667	19770920	9999	9999	0	0	0
GHCND:USC00416060	MORGAN MILL TX US	320	32.38333	-98.16667	19770921	9999	9999	0	0	0
GHCND:USC00416060	MORGAN MILL TX US	320	32.38333	-98.16667	19770922	9999	9999	0	0	0
GHCND:USC00416060	MORGAN MILL TX US	320	32.38333	-98.16667	19770923	9999	9999	0	0	0
GHCND:USC00416060	MORGAN MILL TX US	320	32.38333	-98.16667	19770924	9999	9999	0	0	0
GHCND:USC00416060	MORGAN MILL TX US	320	32.38333	-98.16667	19770925	9999	9999	0	0	0
GHCND:USC00416060	MORGAN MILL TX US	320	32.38333	-98.16667	19770926	9999	9999	0	0	0
GHCND:USC00416060	MORGAN MILL TX US	320	32.38333	-98.16667	19770927	9999	9999	0	0	0
GHCND:USC00416060	MORGAN MILL TX US	320	32.38333	-98.16667	19770928	9999	9999	0	0	0
GHCND:USC00416060	MORGAN MILL TX US	320	32.38333	-98.16667	19770929	9999	9999	0	0	0

STATION	STATION_NAME	ELEVATION	LATITUDE	LONGITUDE	DATE	DAPR	MDPR	PRCP	SNOW	SNWD
GHCND:USC00416060	MORGAN MILL TX US	320	32.38333	-98.16667	19770930	9999	9999	0	0	0
GHCND:USC00416060	MORGAN MILL TX US	320	32.38333	-98.16667	19771001	9999	9999	0	0	0
GHCND:USC00416060	MORGAN MILL TX US	320	32.38333	-98.16667	19771002	9999	9999	0	0	0
GHCND:USC00416060	MORGAN MILL TX US	320	32.38333	-98.16667	19771003	9999	9999	0	0	0
GHCND:USC00416060	MORGAN MILL TX US	320	32.38333	-98.16667	19771004	9999	9999	0	0	0
GHCND:USC00416060	MORGAN MILL TX US	320	32.38333	-98.16667	19771005	9999	9999	51	0	0
GHCND:USC00416060	MORGAN MILL TX US	320	32.38333	-98.16667	19771006	9999	9999	23	0	0
GHCND:USC00416060	MORGAN MILL TX US	320	32.38333	-98.16667	19771007	9999	9999	0	0	0
GHCND:USC00416060	MORGAN MILL TX US	320	32.38333	-98.16667	19771008	9999	9999	0	0	0
GHCND:USC00416060	MORGAN MILL TX US	320	32.38333	-98.16667	19771009	9999	9999	0	0	0
GHCND:USC00416060	MORGAN MILL TX US	320	32.38333	-98.16667	19771010	9999	9999	3	0	0
GHCND:USC00416060	MORGAN MILL TX US	320	32.38333	-98.16667	19771011	9999	9999	23	0	0
GHCND:USC00416060	MORGAN MILL TX US	320	32.38333	-98.16667	19771012	9999	9999	0	0	0
GHCND:USC00416060	MORGAN MILL TX US	320	32.38333	-98.16667	19771013	9999	9999	0	0	0
GHCND:USC00416060	MORGAN MILL TX US	320	32.38333	-98.16667	19771014	9999	9999	0	0	0
GHCND:USC00416060	MORGAN MILL TX US	320	32.38333	-98.16667	19771015	9999	9999	0	0	0
GHCND:USC00416060	MORGAN MILL TX US	320	32.38333	-98.16667	19771016	9999	9999	0	0	0
GHCND:USC00416060	MORGAN MILL TX US	320	32.38333	-98.16667	19771017	9999	9999	0	0	0
GHCND:USC00416060	MORGAN MILL TX US	320	32.38333	-98.16667	19771018	9999	9999	0	0	0
GHCND:USC00416060	MORGAN MILL TX US	320	32.38333	-98.16667	19771019	9999	9999	0	0	0
GHCND:USC00416060	MORGAN MILL TX US	320	32.38333	-98.16667	19771020	9999	9999	0	0	0
GHCND:USC00416060	MORGAN MILL TX US	320	32.38333	-98.16667	19771021	9999	9999	0	0	0
GHCND:USC00416060	MORGAN MILL TX US	320	32.38333	-98.16667	19771022	9999	9999	0	0	0
GHCND:USC00416060	MORGAN MILL TX US	320	32.38333	-98.16667	19771023	9999	9999	38	0	0
GHCND:USC00416060	MORGAN MILL TX US	320	32.38333	-98.16667	19771024	9999	9999	0	0	0
GHCND:USC00416060	MORGAN MILL TX US	320	32.38333	-98.16667	19771025	9999	9999	0	0	0
GHCND:USC00416060	MORGAN MILL TX US	320	32.38333	-98.16667	19771026	9999	9999	0	0	0
GHCND:USC00416060	MORGAN MILL TX US	320	32.38333	-98.16667	19771027	9999	9999	0	0	0
GHCND:USC00416060	MORGAN MILL TX US	320	32.38333	-98.16667	19771028	9999	9999	3	0	0
GHCND:USC00416060	MORGAN MILL TX US	320	32.38333	-98.16667	19771029	9999	9999	0	0	0
GHCND:USC00416060	MORGAN MILL TX US	320	32.38333	-98.16667	19771030	9999	9999	0	0	0
GHCND:USC00416060	MORGAN MILL TX US	320	32.38333	-98.16667	19771031	9999	9999	3	0	0
GHCND:USC00416060	MORGAN MILL TX US	320	32.38333	-98.16667	19771101	9999	9999	0	0	0
GHCND:USC00416060	MORGAN MILL TX US	320	32.38333	-98.16667	19771102	9999	9999	20	0	0
GHCND:USC00416060	MORGAN MILL TX US	320	32.38333	-98.16667	19771103	9999	9999	0	0	0
GHCND:USC00416060	MORGAN MILL TX US	320	32.38333	-98.16667	19771104	9999	9999	0	0	0
GHCND:USC00416060	MORGAN MILL TX US	320	32.38333	-98.16667	19771105	9999	9999	0	0	0
GHCND:USC00416060	MORGAN MILL TX US	320	32.38333	-98.16667	19771106	9999	9999	0	0	0
GHCND:USC00416060	MORGAN MILL TX US	320	32.38333	-98.16667	19771107	9999	9999	0	0	0
GHCND:USC00416060	MORGAN MILL TX US	320	32.38333	-98.16667	19771108	9999	9999	30	0	0
GHCND:USC00416060	MORGAN MILL TX US	320	32.38333	-98.16667	19771109	9999	9999	5	0	0





STATION	STATION_NAME	ELEVATION	LATITUDE	LONGITUDE	DATE	DAPR	MDPR	PRCP	SNOW	SNWD
GHCND:USC00416060	MORGAN MILL TX US	320	32.38333	-98.16667	19780131	9999	9999	36	9999	9999
GHCND:USC00416060	MORGAN MILL TX US	320	32.38333	-98.16667	19780201	9999	9999	112	9999	9999
GHCND:USC00416060	MORGAN MILL TX US	320	32.38333	-98.16667	19780202	9999	9999	15	9999	9999
GHCND:USC00416060	MORGAN MILL TX US	320	32.38333	-98.16667	19780203	9999	9999	0	9999	9999
GHCND:USC00416060	MORGAN MILL TX US	320	32.38333	-98.16667	19780204	9999	9999	0	9999	9999
GHCND:USC00416060	MORGAN MILL TX US	320	32.38333	-98.16667	19780205	9999	9999	0	9999	9999
GHCND:USC00416060	MORGAN MILL TX US	320	32.38333	-98.16667	19780206	9999	9999	0	9999	9999
GHCND:USC00416060	MORGAN MILL TX US	320	32.38333	-98.16667	19780207	9999	9999	51	9999	9999
GHCND:USC00416060	MORGAN MILL TX US	320	32.38333	-98.16667	19780208	9999	9999	8	9999	9999
GHCND:USC00416060	MORGAN MILL TX US	320	32.38333	-98.16667	19780209	9999	9999	10	9999	9999
GHCND:USC00416060	MORGAN MILL TX US	320	32.38333	-98.16667	19780210	9999	9999	28	9999	9999
GHCND:USC00416060	MORGAN MILL TX US	320	32.38333	-98.16667	19780211	9999	9999	3	9999	9999
GHCND:USC00416060	MORGAN MILL TX US	320	32.38333	-98.16667	19780212	9999	9999	160	9999	9999
GHCND:USC00416060	MORGAN MILL TX US	320	32.38333	-98.16667	19780213	9999	9999	71	9999	9999
GHCND:USC00416060	MORGAN MILL TX US	320	32.38333	-98.16667	19780214	9999	9999	0	9999	9999
GHCND:USC00416060	MORGAN MILL TX US	320	32.38333	-98.16667	19780215	9999	9999	23	9999	9999
GHCND:USC00416060	MORGAN MILL TX US	320	32.38333	-98.16667	19780216	9999	9999	3	9999	9999
GHCND:USC00416060	MORGAN MILL TX US	320	32.38333	-98.16667	19780217	9999	9999	74	9999	9999
GHCND:USC00416060	MORGAN MILL TX US	320	32.38333	-98.16667	19780218	9999	9999	18	9999	9999
GHCND:USC00416060	MORGAN MILL TX US	320	32.38333	-98.16667	19780219	9999	9999	0	9999	9999
GHCND:USC00416060	MORGAN MILL TX US	320	32.38333	-98.16667	19780220	9999	9999	0	9999	9999
GHCND:USC00416060	MORGAN MILL TX US	320	32.38333	-98.16667	19780221	9999	9999	0	9999	9999
GHCND:USC00416060	MORGAN MILL TX US	320	32.38333	-98.16667	19780222	9999	9999	0	9999	9999
GHCND:USC00416060	MORGAN MILL TX US	320	32.38333	-98.16667	19780223	9999	9999	0	9999	9999
GHCND:USC00416060	MORGAN MILL TX US	320	32.38333	-98.16667	19780224	9999	9999	0	9999	9999
GHCND:USC00416060	MORGAN MILL TX US	320	32.38333	-98.16667	19780225	9999	9999	0	9999	9999
GHCND:USC00416060	MORGAN MILL TX US	320	32.38333	-98.16667	19780226	9999	9999	0	9999	9999
GHCND:USC00416060	MORGAN MILL TX US	320	32.38333	-98.16667	19780227	9999	9999	0	9999	9999
GHCND:USC00416060	MORGAN MILL TX US	320	32.38333	-98.16667	19780228	9999	9999	0	9999	9999
GHCND:USC00416060	MORGAN MILL TX US	320	32.38333	-98.16667	19780301	9999	9999	0	0	0
GHCND:USC00416060	MORGAN MILL TX US	320	32.38333	-98.16667	19780302	9999	9999	8	0	0
GHCND:USC00416060	MORGAN MILL TX US	320	32.38333	-98.16667	19780303	9999	9999	0	0	0
GHCND:USC00416060	MORGAN MILL TX US	320	32.38333	-98.16667	19780304	9999	9999	23	0	0
GHCND:USC00416060	MORGAN MILL TX US	320	32.38333	-98.16667	19780305	9999	9999	0	0	0
GHCND:USC00416060	MORGAN MILL TX US	320	32.38333	-98.16667	19780306	9999	9999	0	0	0
GHCND:USC00416060	MORGAN MILL TX US	320	32.38333	-98.16667	19780307	9999	9999	51	0	0
GHCND:USC00416060	MORGAN MILL TX US	320	32.38333	-98.16667	19780308	9999	9999	0	0	0
GHCND:USC00416060	MORGAN MILL TX US	320	32.38333	-98.16667	19780309	9999	9999	0	0	0
GHCND:USC00416060	MORGAN MILL TX US	320	32.38333	-98.16667	19780310	9999	9999	0	0	0
GHCND:USC00416060	MORGAN MILL TX US	320	32.38333	-98.16667	19780311	9999	9999	0	0	0
GHCND:USC00416060	MORGAN MILL TX US	320	32.38333	-98.16667	19780312	9999	9999	0	0	0











STATION	STATION_NAME	ELEVATION	LATITUDE	LONGITUDE	DATE	DAPR	MDPR	PRCP	SNOW	SNWD
GHCND:USC00416060	MORGAN MILL TX US	320	32.38333	-98.16667	19780824	9999	9999	0	0	0
GHCND:USC00416060	MORGAN MILL TX US	320	32.38333	-98.16667	19780825	9999	9999	0	0	0
GHCND:USC00416060	MORGAN MILL TX US	320	32.38333	-98.16667	19780826	9999	9999	0	0	0
GHCND:USC00416060	MORGAN MILL TX US	320	32.38333	-98.16667	19780827	9999	9999	0	0	0
GHCND:USC00416060	MORGAN MILL TX US	320	32.38333	-98.16667	19780828	9999	9999	0	0	0
GHCND:USC00416060	MORGAN MILL TX US	320	32.38333	-98.16667	19780829	9999	9999	36	0	0
GHCND:USC00416060	MORGAN MILL TX US	320	32.38333	-98.16667	19780830	9999	9999	48	0	0
GHCND:USC00416060	MORGAN MILL TX US	320	32.38333	-98.16667	19780831	9999	9999	0	0	0
GHCND:USC00416060	MORGAN MILL TX US	320	32.38333	-98.16667	19780901	9999	9999	0	0	0
GHCND:USC00416060	MORGAN MILL TX US	320	32.38333	-98.16667	19780902	9999	9999	208	0	0
GHCND:USC00416060	MORGAN MILL TX US	320	32.38333	-98.16667	19780903	9999	9999	0	0	0
GHCND:USC00416060	MORGAN MILL TX US	320	32.38333	-98.16667	19780904	9999	9999	0	0	0
GHCND:USC00416060	MORGAN MILL TX US	320	32.38333	-98.16667	19780905	9999	9999	152	0	0
GHCND:USC00416060	MORGAN MILL TX US	320	32.38333	-98.16667	19780906	9999	9999	0	0	0
GHCND:USC00416060	MORGAN MILL TX US	320	32.38333	-98.16667	19780907	9999	9999	0	0	0
GHCND:USC00416060	MORGAN MILL TX US	320	32.38333	-98.16667	19780908	9999	9999	23	0	0
GHCND:USC00416060	MORGAN MILL TX US	320	32.38333	-98.16667	19780909	9999	9999	104	0	0
GHCND:USC00416060	MORGAN MILL TX US	320	32.38333	-98.16667	19780910	9999	9999	15	0	0
GHCND:USC00416060	MORGAN MILL TX US	320	32.38333	-98.16667	19780911	9999	9999	0	0	0
GHCND:USC00416060	MORGAN MILL TX US	320	32.38333	-98.16667	19780912	9999	9999	0	0	0
GHCND:USC00416060	MORGAN MILL TX US	320	32.38333	-98.16667	19780913	9999	9999	0	0	0
GHCND:USC00416060	MORGAN MILL TX US	320	32.38333	-98.16667	19780914	9999	9999	0	0	0
GHCND:USC00416060	MORGAN MILL TX US	320	32.38333	-98.16667	19780915	9999	9999	0	0	0
GHCND:USC00416060	MORGAN MILL TX US	320	32.38333	-98.16667	19780916	9999	9999	0	0	0
GHCND:USC00416060	MORGAN MILL TX US	320	32.38333	-98.16667	19780917	9999	9999	0	0	0
GHCND:USC00416060	MORGAN MILL TX US	320	32.38333	-98.16667	19780918	9999	9999	0	0	0
GHCND:USC00416060	MORGAN MILL TX US	320	32.38333	-98.16667	19780919	9999	9999	0	0	0
GHCND:USC00416060	MORGAN MILL TX US	320	32.38333	-98.16667	19780920	9999	9999	0	0	0
GHCND:USC00416060	MORGAN MILL TX US	320	32.38333	-98.16667	19780921	9999	9999	0	0	0
GHCND:USC00416060	MORGAN MILL TX US	320	32.38333	-98.16667	19780922	9999	9999	0	0	0
GHCND:USC00416060	MORGAN MILL TX US	320	32.38333	-98.16667	19780923	9999	9999	0	0	0
GHCND:USC00416060	MORGAN MILL TX US	320	32.38333	-98.16667	19780924	9999	9999	0	0	0
GHCND:USC00416060	MORGAN MILL TX US	320	32.38333	-98.16667	19780925	9999	9999	0	0	0
GHCND:USC00416060	MORGAN MILL TX US	320	32.38333	-98.16667	19780926	9999	9999	0	0	0
GHCND:USC00416060	MORGAN MILL TX US	320	32.38333	-98.16667	19780927	9999	9999	48	0	0
GHCND:USC00416060	MORGAN MILL TX US	320	32.38333	-98.16667	19780928	9999	9999	18	0	0
GHCND:USC00416060	MORGAN MILL TX US	320	32.38333	-98.16667	19780929	9999	9999	0	0	0
GHCND:USC00416060	MORGAN MILL TX US	320	32.38333	-98.16667	19780930	9999	9999	0	0	0
GHCND:USC00416060	MORGAN MILL TX US	320	32.38333	-98.16667	19781001	9999	9999	0	0	0
GHCND:USC00416060	MORGAN MILL TX US	320	32.38333	-98.16667	19781002	9999	9999	0	0	0
GHCND:USC00416060	MORGAN MILL TX US	320	32.38333	-98.16667	19781003	9999	9999	0	0	0

STATION	STATION_NAME	ELEVATION	LATITUDE	LONGITUDE	DATE	DAPR	MDPR	PRCP	SNOW	SNWD
GHCND:USC00416060	MORGAN MILL TX US	320	32.38333	-98.16667	19781004	9999	9999	0	0	0
GHCND:USC00416060	MORGAN MILL TX US	320	32.38333	-98.16667	19781005	9999	9999	117	0	0
GHCND:USC00416060	MORGAN MILL TX US	320	32.38333	-98.16667	19781006	9999	9999	28	0	0
GHCND:USC00416060	MORGAN MILL TX US	320	32.38333	-98.16667	19781007	9999	9999	0	0	0
GHCND:USC00416060	MORGAN MILL TX US	320	32.38333	-98.16667	19781008	9999	9999	0	0	0
GHCND:USC00416060	MORGAN MILL TX US	320	32.38333	-98.16667	19781009	9999	9999	0	0	0
GHCND:USC00416060	MORGAN MILL TX US	320	32.38333	-98.16667	19781010	9999	9999	0	0	0
GHCND:USC00416060	MORGAN MILL TX US	320	32.38333	-98.16667	19781011	9999	9999	0	0	0
GHCND:USC00416060	MORGAN MILL TX US	320	32.38333	-98.16667	19781012	9999	9999	0	0	0
GHCND:USC00416060	MORGAN MILL TX US	320	32.38333	-98.16667	19781013	9999	9999	0	0	0
GHCND:USC00416060	MORGAN MILL TX US	320	32.38333	-98.16667	19781014	9999	9999	0	0	0
GHCND:USC00416060	MORGAN MILL TX US	320	32.38333	-98.16667	19781015	9999	9999	0	0	0
GHCND:USC00416060	MORGAN MILL TX US	320	32.38333	-98.16667	19781016	9999	9999	0	0	0
GHCND:USC00416060	MORGAN MILL TX US	320	32.38333	-98.16667	19781017	9999	9999	0	0	0
GHCND:USC00416060	MORGAN MILL TX US	320	32.38333	-98.16667	19781018	9999	9999	0	0	0
GHCND:USC00416060	MORGAN MILL TX US	320	32.38333	-98.16667	19781019	9999	9999	0	0	0
GHCND:USC00416060	MORGAN MILL TX US	320	32.38333	-98.16667	19781020	9999	9999	0	0	0
GHCND:USC00416060	MORGAN MILL TX US	320	32.38333	-98.16667	19781021	9999	9999	0	0	0
GHCND:USC00416060	MORGAN MILL TX US	320	32.38333	-98.16667	19781022	9999	9999	0	0	0
GHCND:USC00416060	MORGAN MILL TX US	320	32.38333	-98.16667	19781023	9999	9999	20	0	0
GHCND:USC00416060	MORGAN MILL TX US	320	32.38333	-98.16667	19781024	9999	9999	0	0	0
GHCND:USC00416060	MORGAN MILL TX US	320	32.38333	-98.16667	19781025	9999	9999	18	0	0
GHCND:USC00416060	MORGAN MILL TX US	320	32.38333	-98.16667	19781026	9999	9999	0	0	0
GHCND:USC00416060	MORGAN MILL TX US	320	32.38333	-98.16667	19781027	9999	9999	0	0	0
GHCND:USC00416060	MORGAN MILL TX US	320	32.38333	-98.16667	19781028	9999	9999	0	0	0
GHCND:USC00416060	MORGAN MILL TX US	320	32.38333	-98.16667	19781029	9999	9999	0	0	0
GHCND:USC00416060	MORGAN MILL TX US	320	32.38333	-98.16667	19781030	9999	9999	0	0	0
GHCND:USC00416060	MORGAN MILL TX US	320	32.38333	-98.16667	19781031	9999	9999	0	0	0
GHCND:USC00416060	MORGAN MILL TX US	320	32.38333	-98.16667	19781101	9999	9999	0	0	0
GHCND:USC00416060	MORGAN MILL TX US	320	32.38333	-98.16667	19781102	9999	9999	0	0	0
GHCND:USC00416060	MORGAN MILL TX US	320	32.38333	-98.16667	19781103	9999	9999	0	0	0
GHCND:USC00416060	MORGAN MILL TX US	320	32.38333	-98.16667	19781104	9999	9999	0	0	0
GHCND:USC00416060	MORGAN MILL TX US	320	32.38333	-98.16667	19781105	9999	9999	0	0	0
GHCND:USC00416060	MORGAN MILL TX US	320	32.38333	-98.16667	19781106	9999	9999	262	0	0
GHCND:USC00416060	MORGAN MILL TX US	320	32.38333	-98.16667	19781107	9999	9999	38	0	0
GHCND:USC00416060	MORGAN MILL TX US	320	32.38333	-98.16667	19781108	9999	9999	0	0	0
GHCND:USC00416060	MORGAN MILL TX US	320	32.38333	-98.16667	19781109	9999	9999	0	0	0
GHCND:USC00416060	MORGAN MILL TX US	320	32.38333	-98.16667	19781110	9999	9999	0	0	0
GHCND:USC00416060	MORGAN MILL TX US	320	32.38333	-98.16667	19781111	9999	9999	0	0	0
GHCND:USC00416060	MORGAN MILL TX US	320	32.38333	-98.16667	19781112	9999	9999	10	0	0
GHCND:USC00416060	MORGAN MILL TX US	320	32.38333	-98.16667	19781113	9999	9999	0	0	0

STATION	STATION_NAME	ELEVATION	LATITUDE	LONGITUDE	DATE	DAPR	MDPR	PRCP	SNOW	SNWD
GHCND:USC00416060	MORGAN MILL TX US	320	32.38333	-98.16667	19781114	9999	9999	0	0	0
GHCND:USC00416060	MORGAN MILL TX US	320	32.38333	-98.16667	19781115	9999	9999	28	0	0
GHCND:USC00416060	MORGAN MILL TX US	320	32.38333	-98.16667	19781116	9999	9999	61	0	0
GHCND:USC00416060	MORGAN MILL TX US	320	32.38333	-98.16667	19781117	9999	9999	86	0	0
GHCND:USC00416060	MORGAN MILL TX US	320	32.38333	-98.16667	19781118	9999	9999	0	0	0
GHCND:USC00416060	MORGAN MILL TX US	320	32.38333	-98.16667	19781119	9999	9999	0	0	0
GHCND:USC00416060	MORGAN MILL TX US	320	32.38333	-98.16667	19781120	9999	9999	36	0	0
GHCND:USC00416060	MORGAN MILL TX US	320	32.38333	-98.16667	19781121	9999	9999	20	0	0
GHCND:USC00416060	MORGAN MILL TX US	320	32.38333	-98.16667	19781122	9999	9999	0	0	0
GHCND:USC00416060	MORGAN MILL TX US	320	32.38333	-98.16667	19781123	9999	9999	0	0	0
GHCND:USC00416060	MORGAN MILL TX US	320	32.38333	-98.16667	19781124	9999	9999	0	0	0
GHCND:USC00416060	MORGAN MILL TX US	320	32.38333	-98.16667	19781125	9999	9999	8	0	0
GHCND:USC00416060	MORGAN MILL TX US	320	32.38333	-98.16667	19781126	9999	9999	10	0	0
GHCND:USC00416060	MORGAN MILL TX US	320	32.38333	-98.16667	19781127	9999	9999	0	0	0
GHCND:USC00416060	MORGAN MILL TX US	320	32.38333	-98.16667	19781128	9999	9999	0	0	0
GHCND:USC00416060	MORGAN MILL TX US	320	32.38333	-98.16667	19781129	9999	9999	0	0	0
GHCND:USC00416060	MORGAN MILL TX US	320	32.38333	-98.16667	19781130	9999	9999	0	0	0
GHCND:USC00416060	MORGAN MILL TX US	320	32.38333	-98.16667	19781201	9999	9999	0	0	0
GHCND:USC00416060	MORGAN MILL TX US	320	32.38333	-98.16667	19781202	9999	9999	0	0	0
GHCND:USC00416060	MORGAN MILL TX US	320	32.38333	-98.16667	19781203	9999	9999	0	0	0
GHCND:USC00416060	MORGAN MILL TX US	320	32.38333	-98.16667	19781204	9999	9999	0	0	0
GHCND:USC00416060	MORGAN MILL TX US	320	32.38333	-98.16667	19781205	9999	9999	0	0	0
GHCND:USC00416060	MORGAN MILL TX US	320	32.38333	-98.16667	19781206	9999	9999	0	0	0
GHCND:USC00416060	MORGAN MILL TX US	320	32.38333	-98.16667	19781207	9999	9999	0	0	0
GHCND:USC00416060	MORGAN MILL TX US	320	32.38333	-98.16667	19781208	9999	9999	0	0	0
GHCND:USC00416060	MORGAN MILL TX US	320	32.38333	-98.16667	19781209	9999	9999	0	0	0
GHCND:USC00416060	MORGAN MILL TX US	320	32.38333	-98.16667	19781210	9999	9999	0	0	0
GHCND:USC00416060	MORGAN MILL TX US	320	32.38333	-98.16667	19781211	9999	9999	0	0	0
GHCND:USC00416060	MORGAN MILL TX US	320	32.38333	-98.16667	19781212	9999	9999	0	0	0
GHCND:USC00416060	MORGAN MILL TX US	320	32.38333	-98.16667	19781213	9999	9999	0	0	0
GHCND:USC00416060	MORGAN MILL TX US	320	32.38333	-98.16667	19781214	9999	9999	0	0	0
GHCND:USC00416060	MORGAN MILL TX US	320	32.38333	-98.16667	19781215	9999	9999	0	0	0
GHCND:USC00416060	MORGAN MILL TX US	320	32.38333	-98.16667	19781216	9999	9999	0	0	0
GHCND:USC00416060	MORGAN MILL TX US	320	32.38333	-98.16667	19781217	9999	9999	0	0	0
GHCND:USC00416060	MORGAN MILL TX US	320	32.38333	-98.16667	19781218	9999	9999	0	0	0
GHCND:USC00416060	MORGAN MILL TX US	320	32.38333	-98.16667	19781219	9999	9999	0	0	0
GHCND:USC00416060	MORGAN MILL TX US	320	32.38333	-98.16667	19781220	9999	9999	0	0	0
GHCND:USC00416060	MORGAN MILL TX US	320	32.38333	-98.16667	19781221	9999	9999	0	0	0
GHCND:USC00416060	MORGAN MILL TX US	320	32.38333	-98.16667	19781222	9999	9999	0	0	0
GHCND:USC00416060	MORGAN MILL TX US	320	32.38333	-98.16667	19781223	9999	9999	0	0	0
GHCND:USC00416060	MORGAN MILL TX US	320	32.38333	-98.16667	19781224	9999	9999	0	0	0



STATION	STATION_NAME	ELEVATION	LATITUDE	LONGITUDE	DATE	DAPR	MDPR	PRCP	SNOW	SNWD
GHCND:USC00416060	MORGAN MILL TX US	320	32.38333	-98.16667	19790204	9999	9999	0	9999	9999
GHCND:USC00416060	MORGAN MILL TX US	320	32.38333	-98.16667	19790205	9999	9999	84	9999	9999
GHCND:USC00416060	MORGAN MILL TX US	320	32.38333	-98.16667	19790206	9999	9999	168	9999	9999
GHCND:USC00416060	MORGAN MILL TX US	320	32.38333	-98.16667	19790207	9999	9999	0	9999	9999
GHCND:USC00416060	MORGAN MILL TX US	320	32.38333	-98.16667	19790208	9999	9999	0	9999	9999
GHCND:USC00416060	MORGAN MILL TX US	320	32.38333	-98.16667	19790209	9999	9999	0	9999	9999
GHCND:USC00416060	MORGAN MILL TX US	320	32.38333	-98.16667	19790210	9999	9999	0	9999	9999
GHCND:USC00416060	MORGAN MILL TX US	320	32.38333	-98.16667	19790211	9999	9999	0	9999	9999
GHCND:USC00416060	MORGAN MILL TX US	320	32.38333	-98.16667	19790212	9999	9999	0	9999	9999
GHCND:USC00416060	MORGAN MILL TX US	320	32.38333	-98.16667	19790213	9999	9999	0	9999	9999
GHCND:USC00416060	MORGAN MILL TX US	320	32.38333	-98.16667	19790214	9999	9999	0	9999	9999
GHCND:USC00416060	MORGAN MILL TX US	320	32.38333	-98.16667	19790215	9999	9999	0	9999	9999
GHCND:USC00416060	MORGAN MILL TX US	320	32.38333	-98.16667	19790216	9999	9999	5	9999	9999
GHCND:USC00416060	MORGAN MILL TX US	320	32.38333	-98.16667	19790217	9999	9999	102	9999	9999
GHCND:USC00416060	MORGAN MILL TX US	320	32.38333	-98.16667	19790218	9999	9999	3	9999	9999
GHCND:USC00416060	MORGAN MILL TX US	320	32.38333	-98.16667	19790219	9999	9999	0	9999	9999
GHCND:USC00416060	MORGAN MILL TX US	320	32.38333	-98.16667	19790220	9999	9999	0	9999	9999
GHCND:USC00416060	MORGAN MILL TX US	320	32.38333	-98.16667	19790221	9999	9999	0	9999	9999
GHCND:USC00416060	MORGAN MILL TX US	320	32.38333	-98.16667	19790222	9999	9999	0	9999	9999
GHCND:USC00416060	MORGAN MILL TX US	320	32.38333	-98.16667	19790223	9999	9999	0	9999	9999
GHCND:USC00416060	MORGAN MILL TX US	320	32.38333	-98.16667	19790224	9999	9999	150	9999	9999
GHCND:USC00416060	MORGAN MILL TX US	320	32.38333	-98.16667	19790225	9999	9999	28	9999	9999
GHCND:USC00416060	MORGAN MILL TX US	320	32.38333	-98.16667	19790226	9999	9999	0	9999	9999
GHCND:USC00416060	MORGAN MILL TX US	320	32.38333	-98.16667	19790227	9999	9999	0	9999	9999
GHCND:USC00416060	MORGAN MILL TX US	320	32.38333	-98.16667	19790228	9999	9999	0	9999	9999
GHCND:USC00416060	MORGAN MILL TX US	320	32.38333	-98.16667	19790301	9999	9999	0	0	0
GHCND:USC00416060	MORGAN MILL TX US	320	32.38333	-98.16667	19790302	9999	9999	0	0	0
GHCND:USC00416060	MORGAN MILL TX US	320	32.38333	-98.16667	19790303	9999	9999	102	0	0
GHCND:USC00416060	MORGAN MILL TX US	320	32.38333	-98.16667	19790304	9999	9999	0	0	0
GHCND:USC00416060	MORGAN MILL TX US	320	32.38333	-98.16667	19790305	9999	9999	0	0	0
GHCND:USC00416060	MORGAN MILL TX US	320	32.38333	-98.16667	19790306	9999	9999	0	0	0
GHCND:USC00416060	MORGAN MILL TX US	320	32.38333	-98.16667	19790307	9999	9999	0	0	0
GHCND:USC00416060	MORGAN MILL TX US	320	32.38333	-98.16667	19790308	9999	9999	0	0	0
GHCND:USC00416060	MORGAN MILL TX US	320	32.38333	-98.16667	19790309	9999	9999	0	0	0
GHCND:USC00416060	MORGAN MILL TX US	320	32.38333	-98.16667	19790310	9999	9999	0	0	0
GHCND:USC00416060	MORGAN MILL TX US	320	32.38333	-98.16667	19790311	9999	9999	0	0	0
GHCND:USC00416060	MORGAN MILL TX US	320	32.38333	-98.16667	19790312	9999	9999	0	0	0
GHCND:USC00416060	MORGAN MILL TX US	320	32.38333	-98.16667	19790313	9999	9999	0	0	0
GHCND:USC00416060	MORGAN MILL TX US	320	32.38333	-98.16667	19790314	9999	9999	0	0	0
GHCND:USC00416060	MORGAN MILL TX US	320	32.38333	-98.16667	19790315	9999	9999	152	0	0
GHCND:USC00416060	MORGAN MILL TX US	320	32.38333	-98.16667	19790316	9999	9999	246	0	0

STATION	STATION_NAME	ELEVATION	LATITUDE	LONGITUDE	DATE	DAPR	MDPR	PRCP	SNOW	SNWD
GHCND:USC00416060	MORGAN MILL TX US	320	32.38333	-98.16667	19790317	9999	9999	10	0	0
GHCND:USC00416060	MORGAN MILL TX US	320	32.38333	-98.16667	19790318	9999	9999	3	0	0
GHCND:USC00416060	MORGAN MILL TX US	320	32.38333	-98.16667	19790319	9999	9999	74	0	0
GHCND:USC00416060	MORGAN MILL TX US	320	32.38333	-98.16667	19790320	9999	9999	150	0	0
GHCND:USC00416060	MORGAN MILL TX US	320	32.38333	-98.16667	19790321	9999	9999	8	0	0
GHCND:USC00416060	MORGAN MILL TX US	320	32.38333	-98.16667	19790322	9999	9999	124	0	0
GHCND:USC00416060	MORGAN MILL TX US	320	32.38333	-98.16667	19790323	9999	9999	0	0	0
GHCND:USC00416060	MORGAN MILL TX US	320	32.38333	-98.16667	19790324	9999	9999	0	0	0
GHCND:USC00416060	MORGAN MILL TX US	320	32.38333	-98.16667	19790325	9999	9999	0	0	0
GHCND:USC00416060	MORGAN MILL TX US	320	32.38333	-98.16667	19790326	9999	9999	0	0	0
GHCND:USC00416060	MORGAN MILL TX US	320	32.38333	-98.16667	19790327	9999	9999	0	0	0
GHCND:USC00416060	MORGAN MILL TX US	320	32.38333	-98.16667	19790328	9999	9999	0	0	0
GHCND:USC00416060	MORGAN MILL TX US	320	32.38333	-98.16667	19790329	9999	9999	0	0	0
GHCND:USC00416060	MORGAN MILL TX US	320	32.38333	-98.16667	19790330	9999	9999	264	0	0
GHCND:USC00416060	MORGAN MILL TX US	320	32.38333	-98.16667	19790331	9999	9999	0	0	0
GHCND:USC00416060	MORGAN MILL TX US	320	32.38333	-98.16667	19790401	9999	9999	51	0	0
GHCND:USC00416060	MORGAN MILL TX US	320	32.38333	-98.16667	19790402	9999	9999	0	0	0
GHCND:USC00416060	MORGAN MILL TX US	320	32.38333	-98.16667	19790403	9999	9999	0	0	0
GHCND:USC00416060	MORGAN MILL TX US	320	32.38333	-98.16667	19790404	9999	9999	28	0	0
GHCND:USC00416060	MORGAN MILL TX US	320	32.38333	-98.16667	19790405	9999	9999	0	0	0
GHCND:USC00416060	MORGAN MILL TX US	320	32.38333	-98.16667	19790406	9999	9999	0	0	0
GHCND:USC00416060	MORGAN MILL TX US	320	32.38333	-98.16667	19790407	9999	9999	0	0	0
GHCND:USC00416060	MORGAN MILL TX US	320	32.38333	-98.16667	19790408	9999	9999	0	0	0
GHCND:USC00416060	MORGAN MILL TX US	320	32.38333	-98.16667	19790409	9999	9999	0	0	0
GHCND:USC00416060	MORGAN MILL TX US	320	32.38333	-98.16667	19790410	9999	9999	56	0	0
GHCND:USC00416060	MORGAN MILL TX US	320	32.38333	-98.16667	19790411	9999	9999	183	0	0
GHCND:USC00416060	MORGAN MILL TX US	320	32.38333	-98.16667	19790412	9999	9999	0	0	0
GHCND:USC00416060	MORGAN MILL TX US	320	32.38333	-98.16667	19790413	9999	9999	0	0	0
GHCND:USC00416060	MORGAN MILL TX US	320	32.38333	-98.16667	19790414	9999	9999	0	0	0
GHCND:USC00416060	MORGAN MILL TX US	320	32.38333	-98.16667	19790415	9999	9999	0	0	0
GHCND:USC00416060	MORGAN MILL TX US	320	32.38333	-98.16667	19790416	9999	9999	0	0	0
GHCND:USC00416060	MORGAN MILL TX US	320	32.38333	-98.16667	19790417	9999	9999	0	0	0
GHCND:USC00416060	MORGAN MILL TX US	320	32.38333	-98.16667	19790418	9999	9999	366	0	0
GHCND:USC00416060	MORGAN MILL TX US	320	32.38333	-98.16667	19790419	9999	9999	0	0	0
GHCND:USC00416060	MORGAN MILL TX US	320	32.38333	-98.16667	19790420	9999	9999	0	0	0
GHCND:USC00416060	MORGAN MILL TX US	320	32.38333	-98.16667	19790421	9999	9999	0	0	0
GHCND:USC00416060	MORGAN MILL TX US	320	32.38333	-98.16667	19790422	9999	9999	0	0	0
GHCND:USC00416060	MORGAN MILL TX US	320	32.38333	-98.16667	19790423	9999	9999	0	0	0
GHCND:USC00416060	MORGAN MILL TX US	320	32.38333	-98.16667	19790424	9999	9999	0	0	0
GHCND:USC00416060	MORGAN MILL TX US	320	32.38333	-98.16667	19790425	9999	9999	0	0	0
GHCND:USC00416060	MORGAN MILL TX US	320	32.38333	-98.16667	19790426	9999	9999	0	0	0

STATION	STATION_NAME	ELEVATION	LATITUDE	LONGITUDE	DATE	DAPR	MDPR	PRCP	SNOW	SNWD
GHCND:USC00416060	MORGAN MILL TX US	320	32.38333	-98.16667	19790427	9999	9999	15	0	0
GHCND:USC00416060	MORGAN MILL TX US	320	32.38333	-98.16667	19790428	9999	9999	0	0	0
GHCND:USC00416060	MORGAN MILL TX US	320	32.38333	-98.16667	19790429	9999	9999	168	0	0
GHCND:USC00416060	MORGAN MILL TX US	320	32.38333	-98.16667	19790430	9999	9999	0	0	0
GHCND:USC00416060	MORGAN MILL TX US	320	32.38333	-98.16667	19790501	9999	9999	417	0	0
GHCND:USC00416060	MORGAN MILL TX US	320	32.38333	-98.16667	19790502	9999	9999	13	0	0
GHCND:USC00416060	MORGAN MILL TX US	320	32.38333	-98.16667	19790503	9999	9999	0	0	0
GHCND:USC00416060	MORGAN MILL TX US	320	32.38333	-98.16667	19790504	9999	9999	1143	0	0
GHCND:USC00416060	MORGAN MILL TX US	320	32.38333	-98.16667	19790505	9999	9999	0	0	0
GHCND:USC00416060	MORGAN MILL TX US	320	32.38333	-98.16667	19790506	9999	9999	0	0	0
GHCND:USC00416060	MORGAN MILL TX US	320	32.38333	-98.16667	19790507	9999	9999	0	0	0
GHCND:USC00416060	MORGAN MILL TX US	320	32.38333	-98.16667	19790508	9999	9999	0	0	0
GHCND:USC00416060	MORGAN MILL TX US	320	32.38333	-98.16667	19790509	9999	9999	0	0	0
GHCND:USC00416060	MORGAN MILL TX US	320	32.38333	-98.16667	19790510	9999	9999	0	0	0
GHCND:USC00416060	MORGAN MILL TX US	320	32.38333	-98.16667	19790511	9999	9999	84	0	0
GHCND:USC00416060	MORGAN MILL TX US	320	32.38333	-98.16667	19790512	9999	9999	3	0	0
GHCND:USC00416060	MORGAN MILL TX US	320	32.38333	-98.16667	19790513	9999	9999	0	0	0
GHCND:USC00416060	MORGAN MILL TX US	320	32.38333	-98.16667	19790514	9999	9999	0	0	0
GHCND:USC00416060	MORGAN MILL TX US	320	32.38333	-98.16667	19790515	9999	9999	0	0	0
GHCND:USC00416060	MORGAN MILL TX US	320	32.38333	-98.16667	19790516	9999	9999	0	0	0
GHCND:USC00416060	MORGAN MILL TX US	320	32.38333	-98.16667	19790517	9999	9999	0	0	0
GHCND:USC00416060	MORGAN MILL TX US	320	32.38333	-98.16667	19790518	9999	9999	0	0	0
GHCND:USC00416060	MORGAN MILL TX US	320	32.38333	-98.16667	19790519	9999	9999	0	0	0
GHCND:USC00416060	MORGAN MILL TX US	320	32.38333	-98.16667	19790520	9999	9999	0	0	0
GHCND:USC00416060	MORGAN MILL TX US	320	32.38333	-98.16667	19790521	9999	9999	0	0	0
GHCND:USC00416060	MORGAN MILL TX US	320	32.38333	-98.16667	19790522	9999	9999	191	0	0
GHCND:USC00416060	MORGAN MILL TX US	320	32.38333	-98.16667	19790523	9999	9999	104	0	0
GHCND:USC00416060	MORGAN MILL TX US	320	32.38333	-98.16667	19790524	9999	9999	0	0	0
GHCND:USC00416060	MORGAN MILL TX US	320	32.38333	-98.16667	19790525	9999	9999	0	0	0
GHCND:USC00416060	MORGAN MILL TX US	320	32.38333	-98.16667	19790526	9999	9999	0	0	0
GHCND:USC00416060	MORGAN MILL TX US	320	32.38333	-98.16667	19790527	9999	9999	0	0	0
GHCND:USC00416060	MORGAN MILL TX US	320	32.38333	-98.16667	19790528	9999	9999	84	0	0
GHCND:USC00416060	MORGAN MILL TX US	320	32.38333	-98.16667	19790529	9999	9999	0	0	0
GHCND:USC00416060	MORGAN MILL TX US	320	32.38333	-98.16667	19790530	9999	9999	8	0	0
GHCND:USC00416060	MORGAN MILL TX US	320	32.38333	-98.16667	19790531	9999	9999	0	0	0
GHCND:USC00416060	MORGAN MILL TX US	320	32.38333	-98.16667	19790601	9999	9999	5	0	0
GHCND:USC00416060	MORGAN MILL TX US	320	32.38333	-98.16667	19790602	9999	9999	142	0	0
GHCND:USC00416060	MORGAN MILL TX US	320	32.38333	-98.16667	19790603	9999	9999	5	0	0
GHCND:USC00416060	MORGAN MILL TX US	320	32.38333	-98.16667	19790604	9999	9999	0	0	0
GHCND:USC00416060	MORGAN MILL TX US	320	32.38333	-98.16667	19790605	9999	9999	23	0	0
GHCND:USC00416060	MORGAN MILL TX US	320	32.38333	-98.16667	19790606	9999	9999	0	0	0





STATION	STATION_NAME	ELEVATION	LATITUDE	LONGITUDE	DATE	DAPR	MDPR	PRCP	SNOW	SNWD
GHCND:USC00416060	MORGAN MILL TX US	320	32.38333	-98.16667	19790718	9999	9999	178	0	0
GHCND:USC00416060	MORGAN MILL TX US	320	32.38333	-98.16667	19790719	9999	9999	0	0	0
GHCND:USC00416060	MORGAN MILL TX US	320	32.38333	-98.16667	19790720	9999	9999	0	0	0
GHCND:USC00416060	MORGAN MILL TX US	320	32.38333	-98.16667	19790721	9999	9999	0	0	0
GHCND:USC00416060	MORGAN MILL TX US	320	32.38333	-98.16667	19790722	9999	9999	0	0	0
GHCND:USC00416060	MORGAN MILL TX US	320	32.38333	-98.16667	19790723	9999	9999	0	0	0
GHCND:USC00416060	MORGAN MILL TX US	320	32.38333	-98.16667	19790724	9999	9999	0	0	0
GHCND:USC00416060	MORGAN MILL TX US	320	32.38333	-98.16667	19790725	9999	9999	0	0	0
GHCND:USC00416060	MORGAN MILL TX US	320	32.38333	-98.16667	19790726	9999	9999	0	0	0
GHCND:USC00416060	MORGAN MILL TX US	320	32.38333	-98.16667	19790727	9999	9999	0	0	0
GHCND:USC00416060	MORGAN MILL TX US	320	32.38333	-98.16667	19790728	9999	9999	0	0	0
GHCND:USC00416060	MORGAN MILL TX US	320	32.38333	-98.16667	19790729	9999	9999	0	0	0
GHCND:USC00416060	MORGAN MILL TX US	320	32.38333	-98.16667	19790730	9999	9999	0	0	0
GHCND:USC00416060	MORGAN MILL TX US	320	32.38333	-98.16667	19790731	9999	9999	0	0	0
GHCND:USC00416060	MORGAN MILL TX US	320	32.38333	-98.16667	19790801	9999	9999	0	0	0
GHCND:USC00416060	MORGAN MILL TX US	320	32.38333	-98.16667	19790802	9999	9999	0	0	0
GHCND:USC00416060	MORGAN MILL TX US	320	32.38333	-98.16667	19790803	9999	9999	0	0	0
GHCND:USC00416060	MORGAN MILL TX US	320	32.38333	-98.16667	19790804	9999	9999	0	0	0
GHCND:USC00416060	MORGAN MILL TX US	320	32.38333	-98.16667	19790805	9999	9999	0	0	0
GHCND:USC00416060	MORGAN MILL TX US	320	32.38333	-98.16667	19790806	9999	9999	0	0	0
GHCND:USC00416060	MORGAN MILL TX US	320	32.38333	-98.16667	19790807	9999	9999	0	0	0
GHCND:USC00416060	MORGAN MILL TX US	320	32.38333	-98.16667	19790808	9999	9999	0	0	0
GHCND:USC00416060	MORGAN MILL TX US	320	32.38333	-98.16667	19790809	9999	9999	0	0	0
GHCND:USC00416060	MORGAN MILL TX US	320	32.38333	-98.16667	19790810	9999	9999	0	0	0
GHCND:USC00416060	MORGAN MILL TX US	320	32.38333	-98.16667	19790811	9999	9999	328	0	0
GHCND:USC00416060	MORGAN MILL TX US	320	32.38333	-98.16667	19790812	9999	9999	0	0	0
GHCND:USC00416060	MORGAN MILL TX US	320	32.38333	-98.16667	19790813	9999	9999	0	0	0
GHCND:USC00416060	MORGAN MILL TX US	320	32.38333	-98.16667	19790814	9999	9999	0	0	0
GHCND:USC00416060	MORGAN MILL TX US	320	32.38333	-98.16667	19790815	9999	9999	0	0	0
GHCND:USC00416060	MORGAN MILL TX US	320	32.38333	-98.16667	19790816	9999	9999	0	0	0
GHCND:USC00416060	MORGAN MILL TX US	320	32.38333	-98.16667	19790817	9999	9999	0	0	0
GHCND:USC00416060	MORGAN MILL TX US	320	32.38333	-98.16667	19790818	9999	9999	0	0	0
GHCND:USC00416060	MORGAN MILL TX US	320	32.38333	-98.16667	19790819	9999	9999	0	0	0
GHCND:USC00416060	MORGAN MILL TX US	320	32.38333	-98.16667	19790820	9999	9999	8	0	0
GHCND:USC00416060	MORGAN MILL TX US	320	32.38333	-98.16667	19790821	9999	9999	97	0	0
GHCND:USC00416060	MORGAN MILL TX US	320	32.38333	-98.16667	19790822	9999	9999	5	0	0
GHCND:USC00416060	MORGAN MILL TX US	320	32.38333	-98.16667	19790823	9999	9999	259	0	0
GHCND:USC00416060	MORGAN MILL TX US	320	32.38333	-98.16667	19790824	9999	9999	5	0	0
GHCND:USC00416060	MORGAN MILL TX US	320	32.38333	-98.16667	19790825	9999	9999	0	0	0
GHCND:USC00416060	MORGAN MILL TX US	320	32.38333	-98.16667	19790826	9999	9999	0	0	0
GHCND:USC00416060	MORGAN MILL TX US	320	32.38333	-98.16667	19790827	9999	9999	0	0	0





STATION	STATION_NAME	ELEVATION	LATITUDE	LONGITUDE	DATE	DAPR	MDPR	PRCP	SNOW	SNWD
GHCND:USC00416060	MORGAN MILL TX US	320	32.38333	-98.16667	19791118	9999	9999	0	0	0
GHCND:USC00416060	MORGAN MILL TX US	320	32.38333	-98.16667	19791119	9999	9999	0	0	0
GHCND:USC00416060	MORGAN MILL TX US	320	32.38333	-98.16667	19791120	9999	9999	0	0	0
GHCND:USC00416060	MORGAN MILL TX US	320	32.38333	-98.16667	19791121	9999	9999	10	0	0
GHCND:USC00416060	MORGAN MILL TX US	320	32.38333	-98.16667	19791122	9999	9999	0	0	0
GHCND:USC00416060	MORGAN MILL TX US	320	32.38333	-98.16667	19791123	9999	9999	0	0	0
GHCND:USC00416060	MORGAN MILL TX US	320	32.38333	-98.16667	19791124	9999	9999	0	0	0
GHCND:USC00416060	MORGAN MILL TX US	320	32.38333	-98.16667	19791125	9999	9999	0	0	0
GHCND:USC00416060	MORGAN MILL TX US	320	32.38333	-98.16667	19791126	9999	9999	0	0	0
GHCND:USC00416060	MORGAN MILL TX US	320	32.38333	-98.16667	19791127	9999	9999	0	0	0
GHCND:USC00416060	MORGAN MILL TX US	320	32.38333	-98.16667	19791128	9999	9999	0	0	0
GHCND:USC00416060	MORGAN MILL TX US	320	32.38333	-98.16667	19791129	9999	9999	0	0	0
GHCND:USC00416060	MORGAN MILL TX US	320	32.38333	-98.16667	19791130	9999	9999	0	0	0
GHCND:USC00416060	MORGAN MILL TX US	320	32.38333	-98.16667	19791201	9999	9999	0	0	0
GHCND:USC00416060	MORGAN MILL TX US	320	32.38333	-98.16667	19791202	9999	9999	0	0	0
GHCND:USC00416060	MORGAN MILL TX US	320	32.38333	-98.16667	19791203	9999	9999	0	0	0
GHCND:USC00416060	MORGAN MILL TX US	320	32.38333	-98.16667	19791204	9999	9999	0	0	0
GHCND:USC00416060	MORGAN MILL TX US	320	32.38333	-98.16667	19791205	9999	9999	0	0	0
GHCND:USC00416060	MORGAN MILL TX US	320	32.38333	-98.16667	19791206	9999	9999	0	0	0
GHCND:USC00416060	MORGAN MILL TX US	320	32.38333	-98.16667	19791207	9999	9999	0	0	0
GHCND:USC00416060	MORGAN MILL TX US	320	32.38333	-98.16667	19791208	9999	9999	0	0	0
GHCND:USC00416060	MORGAN MILL TX US	320	32.38333	-98.16667	19791209	9999	9999	0	0	0
GHCND:USC00416060	MORGAN MILL TX US	320	32.38333	-98.16667	19791210	9999	9999	0	0	0
GHCND:USC00416060	MORGAN MILL TX US	320	32.38333	-98.16667	19791211	9999	9999	0	0	0
GHCND:USC00416060	MORGAN MILL TX US	320	32.38333	-98.16667	19791212	9999	9999	137	0	0
GHCND:USC00416060	MORGAN MILL TX US	320	32.38333	-98.16667	19791213	9999	9999	216	0	0
GHCND:USC00416060	MORGAN MILL TX US	320	32.38333	-98.16667	19791214	9999	9999	61	0	0
GHCND:USC00416060	MORGAN MILL TX US	320	32.38333	-98.16667	19791215	9999	9999	0	0	0
GHCND:USC00416060	MORGAN MILL TX US	320	32.38333	-98.16667	19791216	9999	9999	0	0	0
GHCND:USC00416060	MORGAN MILL TX US	320	32.38333	-98.16667	19791217	9999	9999	0	0	0
GHCND:USC00416060	MORGAN MILL TX US	320	32.38333	-98.16667	19791218	9999	9999	0	0	0
GHCND:USC00416060	MORGAN MILL TX US	320	32.38333	-98.16667	19791219	9999	9999	0	0	0
GHCND:USC00416060	MORGAN MILL TX US	320	32.38333	-98.16667	19791220	9999	9999	0	0	0
GHCND:USC00416060	MORGAN MILL TX US	320	32.38333	-98.16667	19791221	9999	9999	0	0	0
GHCND:USC00416060	MORGAN MILL TX US	320	32.38333	-98.16667	19791222	9999	9999	51	0	0
GHCND:USC00416060	MORGAN MILL TX US	320	32.38333	-98.16667	19791223	9999	9999	249	0	0
GHCND:USC00416060	MORGAN MILL TX US	320	32.38333	-98.16667	19791224	9999	9999	28	0	0
GHCND:USC00416060	MORGAN MILL TX US	320	32.38333	-98.16667	19791225	9999	9999	0	0	0
GHCND:USC00416060	MORGAN MILL TX US	320	32.38333	-98.16667	19791226	9999	9999	0	0	0
GHCND:USC00416060	MORGAN MILL TX US	320	32.38333	-98.16667	19791227	9999	9999	0	0	0
GHCND:USC00416060	MORGAN MILL TX US	320	32.38333	-98.16667	19791228	9999	9999	0	0	0









STATION	STATION_NAME	ELEVATION	LATITUDE	LONGITUDE	DATE	DAPR	MDPR	PRCP	SNOW	SNWD
GHCND:USC00416060	MORGAN MILL TX US	320	32.38333	-98.16667	19800430	9999	9999	0	0	0
GHCND:USC00416060	MORGAN MILL TX US	320	32.38333	-98.16667	19800501	9999	9999	8	0	0
GHCND:USC00416060	MORGAN MILL TX US	320	32.38333	-98.16667	19800502	9999	9999	432	0	0
GHCND:USC00416060	MORGAN MILL TX US	320	32.38333	-98.16667	19800503	9999	9999	0	0	0
GHCND:USC00416060	MORGAN MILL TX US	320	32.38333	-98.16667	19800504	9999	9999	0	0	0
GHCND:USC00416060	MORGAN MILL TX US	320	32.38333	-98.16667	19800505	9999	9999	0	0	0
GHCND:USC00416060	MORGAN MILL TX US	320	32.38333	-98.16667	19800506	9999	9999	163	0	0
GHCND:USC00416060	MORGAN MILL TX US	320	32.38333	-98.16667	19800507	9999	9999	0	0	0
GHCND:USC00416060	MORGAN MILL TX US	320	32.38333	-98.16667	19800508	9999	9999	445	0	0
GHCND:USC00416060	MORGAN MILL TX US	320	32.38333	-98.16667	19800509	9999	9999	0	0	0
GHCND:USC00416060	MORGAN MILL TX US	320	32.38333	-98.16667	19800510	9999	9999	0	0	0
GHCND:USC00416060	MORGAN MILL TX US	320	32.38333	-98.16667	19800511	9999	9999	0	0	0
GHCND:USC00416060	MORGAN MILL TX US	320	32.38333	-98.16667	19800512	9999	9999	109	0	0
GHCND:USC00416060	MORGAN MILL TX US	320	32.38333	-98.16667	19800513	9999	9999	43	0	0
GHCND:USC00416060	MORGAN MILL TX US	320	32.38333	-98.16667	19800514	9999	9999	0	0	0
GHCND:USC00416060	MORGAN MILL TX US	320	32.38333	-98.16667	19800515	9999	9999	368	0	0
GHCND:USC00416060	MORGAN MILL TX US	320	32.38333	-98.16667	19800516	9999	9999	163	0	0
GHCND:USC00416060	MORGAN MILL TX US	320	32.38333	-98.16667	19800517	9999	9999	0	0	0
GHCND:USC00416060	MORGAN MILL TX US	320	32.38333	-98.16667	19800518	9999	9999	0	0	0
GHCND:USC00416060	MORGAN MILL TX US	320	32.38333	-98.16667	19800519	9999	9999	150	0	0
GHCND:USC00416060	MORGAN MILL TX US	320	32.38333	-98.16667	19800520	9999	9999	0	0	0
GHCND:USC00416060	MORGAN MILL TX US	320	32.38333	-98.16667	19800521	9999	9999	0	0	0
GHCND:USC00416060	MORGAN MILL TX US	320	32.38333	-98.16667	19800522	9999	9999	0	0	0
GHCND:USC00416060	MORGAN MILL TX US	320	32.38333	-98.16667	19800523	9999	9999	0	0	0
GHCND:USC00416060	MORGAN MILL TX US	320	32.38333	-98.16667	19800524	9999	9999	0	0	0
GHCND:USC00416060	MORGAN MILL TX US	320	32.38333	-98.16667	19800525	9999	9999	0	0	0
GHCND:USC00416060	MORGAN MILL TX US	320	32.38333	-98.16667	19800526	9999	9999	0	0	0
GHCND:USC00416060	MORGAN MILL TX US	320	32.38333	-98.16667	19800527	9999	9999	0	0	0
GHCND:USC00416060	MORGAN MILL TX US	320	32.38333	-98.16667	19800528	9999	9999	86	0	0
GHCND:USC00416060	MORGAN MILL TX US	320	32.38333	-98.16667	19800529	9999	9999	0	0	0
GHCND:USC00416060	MORGAN MILL TX US	320	32.38333	-98.16667	19800530	9999	9999	0	0	0
GHCND:USC00416060	MORGAN MILL TX US	320	32.38333	-98.16667	19800531	9999	9999	0	0	0
GHCND:USC00416060	MORGAN MILL TX US	320	32.38333	-98.16667	19800601	9999	9999	0	0	0
GHCND:USC00416060	MORGAN MILL TX US	320	32.38333	-98.16667	19800602	9999	9999	0	0	0
GHCND:USC00416060	MORGAN MILL TX US	320	32.38333	-98.16667	19800603	9999	9999	0	0	0
GHCND:USC00416060	MORGAN MILL TX US	320	32.38333	-98.16667	19800604	9999	9999	0	0	0
GHCND:USC00416060	MORGAN MILL TX US	320	32.38333	-98.16667	19800605	9999	9999	0	0	0
GHCND:USC00416060	MORGAN MILL TX US	320	32.38333	-98.16667	19800606	9999	9999	0	0	0
GHCND:USC00416060	MORGAN MILL TX US	320	32.38333	-98.16667	19800607	9999	9999	0	0	0
GHCND:USC00416060	MORGAN MILL TX US	320	32.38333	-98.16667	19800608	9999	9999	0	0	0
GHCND:USC00416060	MORGAN MILL TX US	320	32.38333	-98.16667	19800609	9999	9999	0	0	0





STATION	STATION_NAME	ELEVATION	LATITUDE	LONGITUDE	DATE	DAPR	MDPR	PRCP	SNOW	SNWD
GHCND:USC00416060	MORGAN MILL TX US	320	32.38333	-98.16667	19800831	9999	9999	0	0	0
GHCND:USC00416060	MORGAN MILL TX US	320	32.38333	-98.16667	19800901	9999	9999	0	0	0
GHCND:USC00416060	MORGAN MILL TX US	320	32.38333	-98.16667	19800902	9999	9999	0	0	0
GHCND:USC00416060	MORGAN MILL TX US	320	32.38333	-98.16667	19800903	9999	9999	0	0	0
GHCND:USC00416060	MORGAN MILL TX US	320	32.38333	-98.16667	19800904	9999	9999	0	0	0
GHCND:USC00416060	MORGAN MILL TX US	320	32.38333	-98.16667	19800905	9999	9999	0	0	0
GHCND:USC00416060	MORGAN MILL TX US	320	32.38333	-98.16667	19800906	9999	9999	0	0	0
GHCND:USC00416060	MORGAN MILL TX US	320	32.38333	-98.16667	19800907	9999	9999	107	0	0
GHCND:USC00416060	MORGAN MILL TX US	320	32.38333	-98.16667	19800908	9999	9999	386	0	0
GHCND:USC00416060	MORGAN MILL TX US	320	32.38333	-98.16667	19800909	9999	9999	69	0	0
GHCND:USC00416060	MORGAN MILL TX US	320	32.38333	-98.16667	19800910	9999	9999	0	0	0
GHCND:USC00416060	MORGAN MILL TX US	320	32.38333	-98.16667	19800911	9999	9999	0	0	0
GHCND:USC00416060	MORGAN MILL TX US	320	32.38333	-98.16667	19800912	9999	9999	0	0	0
GHCND:USC00416060	MORGAN MILL TX US	320	32.38333	-98.16667	19800913	9999	9999	0	0	0
GHCND:USC00416060	MORGAN MILL TX US	320	32.38333	-98.16667	19800914	9999	9999	0	0	0
GHCND:USC00416060	MORGAN MILL TX US	320	32.38333	-98.16667	19800915	9999	9999	0	0	0
GHCND:USC00416060	MORGAN MILL TX US	320	32.38333	-98.16667	19800916	9999	9999	0	0	0
GHCND:USC00416060	MORGAN MILL TX US	320	32.38333	-98.16667	19800917	9999	9999	0	0	0
GHCND:USC00416060	MORGAN MILL TX US	320	32.38333	-98.16667	19800918	9999	9999	0	0	0
GHCND:USC00416060	MORGAN MILL TX US	320	32.38333	-98.16667	19800919	9999	9999	0	0	0
GHCND:USC00416060	MORGAN MILL TX US	320	32.38333	-98.16667	19800920	9999	9999	0	0	0
GHCND:USC00416060	MORGAN MILL TX US	320	32.38333	-98.16667	19800921	9999	9999	0	0	0
GHCND:USC00416060	MORGAN MILL TX US	320	32.38333	-98.16667	19800922	9999	9999	0	0	0
GHCND:USC00416060	MORGAN MILL TX US	320	32.38333	-98.16667	19800923	9999	9999	0	0	0
GHCND:USC00416060	MORGAN MILL TX US	320	32.38333	-98.16667	19800924	9999	9999	0	0	0
GHCND:USC00416060	MORGAN MILL TX US	320	32.38333	-98.16667	19800925	9999	9999	84	0	0
GHCND:USC00416060	MORGAN MILL TX US	320	32.38333	-98.16667	19800926	9999	9999	140	0	0
GHCND:USC00416060	MORGAN MILL TX US	320	32.38333	-98.16667	19800927	9999	9999	302	0	0
GHCND:USC00416060	MORGAN MILL TX US	320	32.38333	-98.16667	19800928	9999	9999	140	0	0
GHCND:USC00416060	MORGAN MILL TX US	320	32.38333	-98.16667	19800929	9999	9999	490	0	0
GHCND:USC00416060	MORGAN MILL TX US	320	32.38333	-98.16667	19800930	9999	9999	236	0	0
GHCND:USC00416060	MORGAN MILL TX US	320	32.38333	-98.16667	19801001	9999	9999	0	0	0
GHCND:USC00416060	MORGAN MILL TX US	320	32.38333	-98.16667	19801002	9999	9999	0	0	0
GHCND:USC00416060	MORGAN MILL TX US	320	32.38333	-98.16667	19801003	9999	9999	0	0	0
GHCND:USC00416060	MORGAN MILL TX US	320	32.38333	-98.16667	19801004	9999	9999	0	0	0
GHCND:USC00416060	MORGAN MILL TX US	320	32.38333	-98.16667	19801005	9999	9999	0	0	0
GHCND:USC00416060	MORGAN MILL TX US	320	32.38333	-98.16667	19801006	9999	9999	0	0	0
GHCND:USC00416060	MORGAN MILL TX US	320	32.38333	-98.16667	19801007	9999	9999	0	0	0
GHCND:USC00416060	MORGAN MILL TX US	320	32.38333	-98.16667	19801008	9999	9999	0	0	0
GHCND:USC00416060	MORGAN MILL TX US	320	32.38333	-98.16667	19801009	9999	9999	0	0	0
GHCND:USC00416060	MORGAN MILL TX US	320	32.38333	-98.16667	19801010	9999	9999	0	0	0































STATION	STATION_NAME	ELEVATION	LATITUDE	LONGITUDE	DATE	DAPR	MDPR	PRCP	SNOW	SNWD
GHCND:USC00416060	MORGAN MILL TX US	313.9	32.36667	-98.16667	19820328	9999	9999	58	0	0
GHCND:USC00416060	MORGAN MILL TX US	313.9	32.36667	-98.16667	19820329	9999	9999	56	0	0
GHCND:USC00416060	MORGAN MILL TX US	313.9	32.36667	-98.16667	19820330	9999	9999	0	0	0
GHCND:USC00416060	MORGAN MILL TX US	313.9	32.36667	-98.16667	19820331	9999	9999	0	0	0
GHCND:USC00416060	MORGAN MILL TX US	313.9	32.36667	-98.16667	19820401	9999	9999	0	0	0
GHCND:USC00416060	MORGAN MILL TX US	313.9	32.36667	-98.16667	19820402	9999	9999	0	0	0
GHCND:USC00416060	MORGAN MILL TX US	313.9	32.36667	-98.16667	19820403	9999	9999	0	0	0
GHCND:USC00416060	MORGAN MILL TX US	313.9	32.36667	-98.16667	19820404	9999	9999	0	0	0
GHCND:USC00416060	MORGAN MILL TX US	313.9	32.36667	-98.16667	19820405	9999	9999	0	0	0
GHCND:USC00416060	MORGAN MILL TX US	313.9	32.36667	-98.16667	19820406	9999	9999	0	0	0
GHCND:USC00416060	MORGAN MILL TX US	313.9	32.36667	-98.16667	19820407	9999	9999	0	0	0
GHCND:USC00416060	MORGAN MILL TX US	313.9	32.36667	-98.16667	19820408	9999	9999	0	0	0
GHCND:USC00416060	MORGAN MILL TX US	313.9	32.36667	-98.16667	19820409	9999	9999	0	0	0
GHCND:USC00416060	MORGAN MILL TX US	313.9	32.36667	-98.16667	19820410	9999	9999	53	0	0
GHCND:USC00416060	MORGAN MILL TX US	313.9	32.36667	-98.16667	19820411	9999	9999	5	0	0
GHCND:USC00416060	MORGAN MILL TX US	313.9	32.36667	-98.16667	19820412	9999	9999	0	0	0
GHCND:USC00416060	MORGAN MILL TX US	313.9	32.36667	-98.16667	19820413	9999	9999	0	0	0
GHCND:USC00416060	MORGAN MILL TX US	313.9	32.36667	-98.16667	19820414	9999	9999	0	0	0
GHCND:USC00416060	MORGAN MILL TX US	313.9	32.36667	-98.16667	19820415	9999	9999	0	0	0
GHCND:USC00416060	MORGAN MILL TX US	313.9	32.36667	-98.16667	19820416	9999	9999	0	0	0
GHCND:USC00416060	MORGAN MILL TX US	313.9	32.36667	-98.16667	19820417	9999	9999	0	0	0
GHCND:USC00416060	MORGAN MILL TX US	313.9	32.36667	-98.16667	19820418	9999	9999	0	0	0
GHCND:USC00416060	MORGAN MILL TX US	313.9	32.36667	-98.16667	19820419	9999	9999	0	0	0
GHCND:USC00416060	MORGAN MILL TX US	313.9	32.36667	-98.16667	19820420	9999	9999	0	0	0
GHCND:USC00416060	MORGAN MILL TX US	313.9	32.36667	-98.16667	19820421	9999	9999	0	0	0
GHCND:USC00416060	MORGAN MILL TX US	313.9	32.36667	-98.16667	19820422	9999	9999	147	0	0
GHCND:USC00416060	MORGAN MILL TX US	313.9	32.36667	-98.16667	19820423	9999	9999	0	0	0
GHCND:USC00416060	MORGAN MILL TX US	313.9	32.36667	-98.16667	19820424	9999	9999	28	0	0
GHCND:USC00416060	MORGAN MILL TX US	313.9	32.36667	-98.16667	19820425	9999	9999	84	0	0
GHCND:USC00416060	MORGAN MILL TX US	313.9	32.36667	-98.16667	19820426	9999	9999	0	0	0
GHCND:USC00416060	MORGAN MILL TX US	313.9	32.36667	-98.16667	19820427	9999	9999	0	0	0
GHCND:USC00416060	MORGAN MILL TX US	313.9	32.36667	-98.16667	19820428	9999	9999	0	0	0
GHCND:USC00416060	MORGAN MILL TX US	313.9	32.36667	-98.16667	19820429	9999	9999	251	0	0
GHCND:USC00416060	MORGAN MILL TX US	313.9	32.36667	-98.16667	19820430	9999	9999	371	0	0
GHCND:USC00416060	MORGAN MILL TX US	313.9	32.36667	-98.16667	19820501	9999	9999	0	0	0
GHCND:USC00416060	MORGAN MILL TX US	313.9	32.36667	-98.16667	19820502	9999	9999	0	0	0
GHCND:USC00416060	MORGAN MILL TX US	313.9	32.36667	-98.16667	19820503	9999	9999	0	0	0
GHCND:USC00416060	MORGAN MILL TX US	313.9	32.36667	-98.16667	19820504	9999	9999	0	0	0
GHCND:USC00416060	MORGAN MILL TX US	313.9	32.36667	-98.16667	19820505	9999	9999	0	0	0
GHCND:USC00416060	MORGAN MILL TX US	313.9	32.36667	-98.16667	19820506	9999	9999	495	0	0
GHCND:USC00416060	MORGAN MILL TX US	313.9	32.36667	-98.16667	19820507	9999	9999	0	0	0

STATION	STATION_NAME	ELEVATION	LATITUDE	LONGITUDE	DATE	DAPR	MDPR	PRCP	SNOW	SNWD
GHCND:USC00416060	MORGAN MILL TX US	313.9	32.36667	-98.16667	19820508	9999	9999	0	0	0
GHCND:USC00416060	MORGAN MILL TX US	313.9	32.36667	-98.16667	19820509	9999	9999	0	0	0
GHCND:USC00416060	MORGAN MILL TX US	313.9	32.36667	-98.16667	19820510	9999	9999	0	0	0
GHCND:USC00416060	MORGAN MILL TX US	313.9	32.36667	-98.16667	19820511	9999	9999	0	0	0
GHCND:USC00416060	MORGAN MILL TX US	313.9	32.36667	-98.16667	19820512	9999	9999	0	0	0
GHCND:USC00416060	MORGAN MILL TX US	313.9	32.36667	-98.16667	19820513	9999	9999	427	0	0
GHCND:USC00416060	MORGAN MILL TX US	313.9	32.36667	-98.16667	19820514	9999	9999	0	0	0
GHCND:USC00416060	MORGAN MILL TX US	313.9	32.36667	-98.16667	19820515	9999	9999	0	0	0
GHCND:USC00416060	MORGAN MILL TX US	313.9	32.36667	-98.16667	19820516	9999	9999	0	0	0
GHCND:USC00416060	MORGAN MILL TX US	313.9	32.36667	-98.16667	19820517	9999	9999	152	0	0
GHCND:USC00416060	MORGAN MILL TX US	313.9	32.36667	-98.16667	19820518	9999	9999	0	0	0
GHCND:USC00416060	MORGAN MILL TX US	313.9	32.36667	-98.16667	19820519	9999	9999	0	0	0
GHCND:USC00416060	MORGAN MILL TX US	313.9	32.36667	-98.16667	19820520	9999	9999	0	0	0
GHCND:USC00416060	MORGAN MILL TX US	313.9	32.36667	-98.16667	19820521	9999	9999	86	0	0
GHCND:USC00416060	MORGAN MILL TX US	313.9	32.36667	-98.16667	19820522	9999	9999	269	0	0
GHCND:USC00416060	MORGAN MILL TX US	313.9	32.36667	-98.16667	19820523	9999	9999	89	0	0
GHCND:USC00416060	MORGAN MILL TX US	313.9	32.36667	-98.16667	19820524	9999	9999	0	0	0
GHCND:USC00416060	MORGAN MILL TX US	313.9	32.36667	-98.16667	19820525	9999	9999	33	0	0
GHCND:USC00416060	MORGAN MILL TX US	313.9	32.36667	-98.16667	19820526	9999	9999	112	0	0
GHCND:USC00416060	MORGAN MILL TX US	313.9	32.36667	-98.16667	19820527	9999	9999	0	0	0
GHCND:USC00416060	MORGAN MILL TX US	313.9	32.36667	-98.16667	19820528	9999	9999	191	0	0
GHCND:USC00416060	MORGAN MILL TX US	313.9	32.36667	-98.16667	19820529	9999	9999	0	0	0
GHCND:USC00416060	MORGAN MILL TX US	313.9	32.36667	-98.16667	19820530	9999	9999	0	0	0
GHCND:USC00416060	MORGAN MILL TX US	313.9	32.36667	-98.16667	19820531	9999	9999	0	0	0
GHCND:USC00416060	MORGAN MILL TX US	313.9	32.36667	-98.16667	19820601	9999	9999	0	0	0
GHCND:USC00416060	MORGAN MILL TX US	313.9	32.36667	-98.16667	19820602	9999	9999	0	0	0
GHCND:USC00416060	MORGAN MILL TX US	313.9	32.36667	-98.16667	19820603	9999	9999	0	0	0
GHCND:USC00416060	MORGAN MILL TX US	313.9	32.36667	-98.16667	19820604	9999	9999	0	0	0
GHCND:USC00416060	MORGAN MILL TX US	313.9	32.36667	-98.16667	19820605	9999	9999	0	0	0
GHCND:USC00416060	MORGAN MILL TX US	313.9	32.36667	-98.16667	19820606	9999	9999	0	0	0
GHCND:USC00416060	MORGAN MILL TX US	313.9	32.36667	-98.16667	19820607	9999	9999	0	0	0
GHCND:USC00416060	MORGAN MILL TX US	313.9	32.36667	-98.16667	19820608	9999	9999	0	0	0
GHCND:USC00416060	MORGAN MILL TX US	313.9	32.36667	-98.16667	19820609	9999	9999	0	0	0
GHCND:USC00416060	MORGAN MILL TX US	313.9	32.36667	-98.16667	19820610	9999	9999	0	0	0
GHCND:USC00416060	MORGAN MILL TX US	313.9	32.36667	-98.16667	19820611	9999	9999	267	0	0
GHCND:USC00416060	MORGAN MILL TX US	313.9	32.36667	-98.16667	19820612	9999	9999	0	0	0
GHCND:USC00416060	MORGAN MILL TX US	313.9	32.36667	-98.16667	19820613	9999	9999	0	0	0
GHCND:USC00416060	MORGAN MILL TX US	313.9	32.36667	-98.16667	19820614	9999	9999	0	0	0
GHCND:USC00416060	MORGAN MILL TX US	313.9	32.36667	-98.16667	19820615	9999	9999	0	0	0
GHCND:USC00416060	MORGAN MILL TX US	313.9	32.36667	-98.16667	19820616	9999	9999	38	0	0
GHCND:USC00416060	MORGAN MILL TX US	313.9	32.36667	-98.16667	19820617	9999	9999	0	0	0

STATION	STATION_NAME	ELEVATION	LATITUDE	LONGITUDE	DATE	DAPR	MDPR	PRCP	SNOW	SNWD
GHCND:USC00416060	MORGAN MILL TX US	313.9	32.36667	-98.16667	19820618	9999	9999	269	0	0
GHCND:USC00416060	MORGAN MILL TX US	313.9	32.36667	-98.16667	19820619	9999	9999	0	0	0
GHCND:USC00416060	MORGAN MILL TX US	313.9	32.36667	-98.16667	19820620	9999	9999	76	0	0
GHCND:USC00416060	MORGAN MILL TX US	313.9	32.36667	-98.16667	19820621	9999	9999	51	0	0
GHCND:USC00416060	MORGAN MILL TX US	313.9	32.36667	-98.16667	19820622	9999	9999	0	0	0
GHCND:USC00416060	MORGAN MILL TX US	313.9	32.36667	-98.16667	19820623	9999	9999	127	0	0
GHCND:USC00416060	MORGAN MILL TX US	313.9	32.36667	-98.16667	19820624	9999	9999	343	0	0
GHCND:USC00416060	MORGAN MILL TX US	313.9	32.36667	-98.16667	19820625	9999	9999	0	0	0
GHCND:USC00416060	MORGAN MILL TX US	313.9	32.36667	-98.16667	19820626	9999	9999	64	0	0
GHCND:USC00416060	MORGAN MILL TX US	313.9	32.36667	-98.16667	19820627	9999	9999	0	0	0
GHCND:USC00416060	MORGAN MILL TX US	313.9	32.36667	-98.16667	19820628	9999	9999	0	0	0
GHCND:USC00416060	MORGAN MILL TX US	313.9	32.36667	-98.16667	19820629	9999	9999	0	0	0
GHCND:USC00416060	MORGAN MILL TX US	313.9	32.36667	-98.16667	19820630	9999	9999	0	0	0
GHCND:USC00416060	MORGAN MILL TX US	313.9	32.36667	-98.16667	19820701	9999	9999	0	0	0
GHCND:USC00416060	MORGAN MILL TX US	313.9	32.36667	-98.16667	19820702	9999	9999	0	0	0
GHCND:USC00416060	MORGAN MILL TX US	313.9	32.36667	-98.16667	19820703	9999	9999	0	0	0
GHCND:USC00416060	MORGAN MILL TX US	313.9	32.36667	-98.16667	19820704	9999	9999	0	0	0
GHCND:USC00416060	MORGAN MILL TX US	313.9	32.36667	-98.16667	19820705	9999	9999	0	0	0
GHCND:USC00416060	MORGAN MILL TX US	313.9	32.36667	-98.16667	19820706	9999	9999	0	0	0
GHCND:USC00416060	MORGAN MILL TX US	313.9	32.36667	-98.16667	19820707	9999	9999	0	0	0
GHCND:USC00416060	MORGAN MILL TX US	313.9	32.36667	-98.16667	19820708	9999	9999	353	0	0
GHCND:USC00416060	MORGAN MILL TX US	313.9	32.36667	-98.16667	19820709	9999	9999	0	0	0
GHCND:USC00416060	MORGAN MILL TX US	313.9	32.36667	-98.16667	19820710	9999	9999	0	0	0
GHCND:USC00416060	MORGAN MILL TX US	313.9	32.36667	-98.16667	19820711	9999	9999	0	0	0
GHCND:USC00416060	MORGAN MILL TX US	313.9	32.36667	-98.16667	19820712	9999	9999	0	0	0
GHCND:USC00416060	MORGAN MILL TX US	313.9	32.36667	-98.16667	19820713	9999	9999	163	0	0
GHCND:USC00416060	MORGAN MILL TX US	313.9	32.36667	-98.16667	19820714	9999	9999	216	0	0
GHCND:USC00416060	MORGAN MILL TX US	313.9	32.36667	-98.16667	19820715	9999	9999	0	0	0
GHCND:USC00416060	MORGAN MILL TX US	313.9	32.36667	-98.16667	19820716	9999	9999	0	0	0
GHCND:USC00416060	MORGAN MILL TX US	313.9	32.36667	-98.16667	19820717	9999	9999	0	0	0
GHCND:USC00416060	MORGAN MILL TX US	313.9	32.36667	-98.16667	19820718	9999	9999	0	0	0
GHCND:USC00416060	MORGAN MILL TX US	313.9	32.36667	-98.16667	19820719	9999	9999	0	0	0
GHCND:USC00416060	MORGAN MILL TX US	313.9	32.36667	-98.16667	19820720	9999	9999	0	0	0
GHCND:USC00416060	MORGAN MILL TX US	313.9	32.36667	-98.16667	19820721	9999	9999	0	0	0
GHCND:USC00416060	MORGAN MILL TX US	313.9	32.36667	-98.16667	19820722	9999	9999	0	0	0
GHCND:USC00416060	MORGAN MILL TX US	313.9	32.36667	-98.16667	19820723	9999	9999	0	0	0
GHCND:USC00416060	MORGAN MILL TX US	313.9	32.36667	-98.16667	19820724	9999	9999	0	0	0
GHCND:USC00416060	MORGAN MILL TX US	313.9	32.36667	-98.16667	19820725	9999	9999	0	0	0
GHCND:USC00416060	MORGAN MILL TX US	313.9	32.36667	-98.16667	19820726	9999	9999	0	0	0
GHCND:USC00416060	MORGAN MILL TX US	313.9	32.36667	-98.16667	19820727	9999	9999	0	0	0
GHCND:USC00416060	MORGAN MILL TX US	313.9	32.36667	-98.16667	19820728	9999	9999	81	0	0







STATION	STATION_NAME	ELEVATION	LATITUDE	LONGITUDE	DATE	DAPR	MDPR	PRCP	SNOW	SNWD
GHCND:USC00416060	MORGAN MILL TX US	313.9	32.36667	-98.16667	19821129	9999	9999	0	0	0
GHCND:USC00416060	MORGAN MILL TX US	313.9	32.36667	-98.16667	19821130	9999	9999	0	0	0
GHCND:USC00416060	MORGAN MILL TX US	313.9	32.36667	-98.16667	19821201	9999	9999	0	0	0
GHCND:USC00416060	MORGAN MILL TX US	313.9	32.36667	-98.16667	19821202	9999	9999	0	0	0
GHCND:USC00416060	MORGAN MILL TX US	313.9	32.36667	-98.16667	19821203	9999	9999	36	0	0
GHCND:USC00416060	MORGAN MILL TX US	313.9	32.36667	-98.16667	19821204	9999	9999	0	0	0
GHCND:USC00416060	MORGAN MILL TX US	313.9	32.36667	-98.16667	19821205	9999	9999	0	0	0
GHCND:USC00416060	MORGAN MILL TX US	313.9	32.36667	-98.16667	19821206	9999	9999	0	0	0
GHCND:USC00416060	MORGAN MILL TX US	313.9	32.36667	-98.16667	19821207	9999	9999	0	0	0
GHCND:USC00416060	MORGAN MILL TX US	313.9	32.36667	-98.16667	19821208	9999	9999	0	0	0
GHCND:USC00416060	MORGAN MILL TX US	313.9	32.36667	-98.16667	19821209	9999	9999	0	0	0
GHCND:USC00416060	MORGAN MILL TX US	313.9	32.36667	-98.16667	19821210	9999	9999	127	0	0
GHCND:USC00416060	MORGAN MILL TX US	313.9	32.36667	-98.16667	19821211	9999	9999	127	0	0
GHCND:USC00416060	MORGAN MILL TX US	313.9	32.36667	-98.16667	19821212	9999	9999	0	0	0
GHCND:USC00416060	MORGAN MILL TX US	313.9	32.36667	-98.16667	19821213	9999	9999	0	0	0
GHCND:USC00416060	MORGAN MILL TX US	313.9	32.36667	-98.16667	19821214	9999	9999	0	0	0
GHCND:USC00416060	MORGAN MILL TX US	313.9	32.36667	-98.16667	19821215	9999	9999	0	0	0
GHCND:USC00416060	MORGAN MILL TX US	313.9	32.36667	-98.16667	19821216	9999	9999	0	0	0
GHCND:USC00416060	MORGAN MILL TX US	313.9	32.36667	-98.16667	19821217	9999	9999	0	0	0
GHCND:USC00416060	MORGAN MILL TX US	313.9	32.36667	-98.16667	19821218	9999	9999	0	0	0
GHCND:USC00416060	MORGAN MILL TX US	313.9	32.36667	-98.16667	19821219	9999	9999	0	0	0
GHCND:USC00416060	MORGAN MILL TX US	313.9	32.36667	-98.16667	19821220	9999	9999	0	0	0
GHCND:USC00416060	MORGAN MILL TX US	313.9	32.36667	-98.16667	19821221	9999	9999	0	0	0
GHCND:USC00416060	MORGAN MILL TX US	313.9	32.36667	-98.16667	19821222	9999	9999	0	0	0
GHCND:USC00416060	MORGAN MILL TX US	313.9	32.36667	-98.16667	19821223	9999	9999	0	0	0
GHCND:USC00416060	MORGAN MILL TX US	313.9	32.36667	-98.16667	19821224	9999	9999	0	0	0
GHCND:USC00416060	MORGAN MILL TX US	313.9	32.36667	-98.16667	19821225	9999	9999	0	0	0
GHCND:USC00416060	MORGAN MILL TX US	313.9	32.36667	-98.16667	19821226	9999	9999	64	0	0
GHCND:USC00416060	MORGAN MILL TX US	313.9	32.36667	-98.16667	19821227	9999	9999	272	0	0
GHCND:USC00416060	MORGAN MILL TX US	313.9	32.36667	-98.16667	19821228	9999	9999	0	0	0
GHCND:USC00416060	MORGAN MILL TX US	313.9	32.36667	-98.16667	19821229	9999	9999	0	0	0
GHCND:USC00416060	MORGAN MILL TX US	313.9	32.36667	-98.16667	19821230	9999	9999	0	0	0
GHCND:USC00416060	MORGAN MILL TX US	313.9	32.36667	-98.16667	19821231	9999	9999	0	0	0
GHCND:USC00416060	MORGAN MILL TX US	313.9	32.36667	-98.16667	19830101	9999	9999	79	0	0
GHCND:USC00416060	MORGAN MILL TX US	313.9	32.36667	-98.16667	19830102	9999	9999	64	0	0
GHCND:USC00416060	MORGAN MILL TX US	313.9	32.36667	-98.16667	19830103	9999	9999	0	0	0
GHCND:USC00416060	MORGAN MILL TX US	313.9	32.36667	-98.16667	19830104	9999	9999	0	0	0
GHCND:USC00416060	MORGAN MILL TX US	313.9	32.36667	-98.16667	19830105	9999	9999	0	0	0
GHCND:USC00416060	MORGAN MILL TX US	313.9	32.36667	-98.16667	19830106	9999	9999	0	0	0
GHCND:USC00416060	MORGAN MILL TX US	313.9	32.36667	-98.16667	19830107	9999	9999	0	0	0
GHCND:USC00416060	MORGAN MILL TX US	313.9	32.36667	-98.16667	19830108	9999	9999	0	0	0





STATION	STATION_NAME	ELEVATION	LATITUDE	LONGITUDE	DATE	DAPR	MDPR	PRCP	SNOW	SNWD
GHCND:USC00416060	MORGAN MILL TX US	313.9	32.36667	-98.16667	19830219	9999	9999	0	0	0
GHCND:USC00416060	MORGAN MILL TX US	313.9	32.36667	-98.16667	19830220	9999	9999	84	0	0
GHCND:USC00416060	MORGAN MILL TX US	313.9	32.36667	-98.16667	19830221	9999	9999	0	0	0
GHCND:USC00416060	MORGAN MILL TX US	313.9	32.36667	-98.16667	19830222	9999	9999	0	0	0
GHCND:USC00416060	MORGAN MILL TX US	313.9	32.36667	-98.16667	19830223	9999	9999	0	0	0
GHCND:USC00416060	MORGAN MILL TX US	313.9	32.36667	-98.16667	19830224	9999	9999	0	0	0
GHCND:USC00416060	MORGAN MILL TX US	313.9	32.36667	-98.16667	19830225	9999	9999	0	0	0
GHCND:USC00416060	MORGAN MILL TX US	313.9	32.36667	-98.16667	19830226	9999	9999	0	0	0
GHCND:USC00416060	MORGAN MILL TX US	313.9	32.36667	-98.16667	19830227	9999	9999	0	0	0
GHCND:USC00416060	MORGAN MILL TX US	313.9	32.36667	-98.16667	19830228	9999	9999	0	0	0
GHCND:USC00416060	MORGAN MILL TX US	313.9	32.36667	-98.16667	19830301	9999	9999	0	0	0
GHCND:USC00416060	MORGAN MILL TX US	313.9	32.36667	-98.16667	19830302	9999	9999	0	0	0
GHCND:USC00416060	MORGAN MILL TX US	313.9	32.36667	-98.16667	19830303	9999	9999	0	0	0
GHCND:USC00416060	MORGAN MILL TX US	313.9	32.36667	-98.16667	19830304	9999	9999	58	0	0
GHCND:USC00416060	MORGAN MILL TX US	313.9	32.36667	-98.16667	19830305	9999	9999	127	0	0
GHCND:USC00416060	MORGAN MILL TX US	313.9	32.36667	-98.16667	19830306	9999	9999	0	0	0
GHCND:USC00416060	MORGAN MILL TX US	313.9	32.36667	-98.16667	19830307	9999	9999	0	0	0
GHCND:USC00416060	MORGAN MILL TX US	313.9	32.36667	-98.16667	19830308	9999	9999	0	0	0
GHCND:USC00416060	MORGAN MILL TX US	313.9	32.36667	-98.16667	19830309	9999	9999	0	0	0
GHCND:USC00416060	MORGAN MILL TX US	313.9	32.36667	-98.16667	19830310	9999	9999	0	0	0
GHCND:USC00416060	MORGAN MILL TX US	313.9	32.36667	-98.16667	19830311	9999	9999	0	0	0
GHCND:USC00416060	MORGAN MILL TX US	313.9	32.36667	-98.16667	19830312	9999	9999	0	0	0
GHCND:USC00416060	MORGAN MILL TX US	313.9	32.36667	-98.16667	19830313	9999	9999	0	0	0
GHCND:USC00416060	MORGAN MILL TX US	313.9	32.36667	-98.16667	19830314	9999	9999	0	0	0
GHCND:USC00416060	MORGAN MILL TX US	313.9	32.36667	-98.16667	19830315	9999	9999	0	0	0
GHCND:USC00416060	MORGAN MILL TX US	313.9	32.36667	-98.16667	19830316	9999	9999	196	0	0
GHCND:USC00416060	MORGAN MILL TX US	313.9	32.36667	-98.16667	19830317	9999	9999	0	0	0
GHCND:USC00416060	MORGAN MILL TX US	313.9	32.36667	-98.16667	19830318	9999	9999	0	0	0
GHCND:USC00416060	MORGAN MILL TX US	313.9	32.36667	-98.16667	19830319	9999	9999	0	0	0
GHCND:USC00416060	MORGAN MILL TX US	313.9	32.36667	-98.16667	19830320	9999	9999	69	0	0
GHCND:USC00416060	MORGAN MILL TX US	313.9	32.36667	-98.16667	19830321	9999	9999	0	0	0
GHCND:USC00416060	MORGAN MILL TX US	313.9	32.36667	-98.16667	19830322	9999	9999	0	0	0
GHCND:USC00416060	MORGAN MILL TX US	313.9	32.36667	-98.16667	19830323	9999	9999	0	0	0
GHCND:USC00416060	MORGAN MILL TX US	313.9	32.36667	-98.16667	19830324	9999	9999	0	0	0
GHCND:USC00416060	MORGAN MILL TX US	313.9	32.36667	-98.16667	19830325	9999	9999	0	0	0
GHCND:USC00416060	MORGAN MILL TX US	313.9	32.36667	-98.16667	19830326	9999	9999	241	0	0
GHCND:USC00416060	MORGAN MILL TX US	313.9	32.36667	-98.16667	19830327	9999	9999	0	0	0
GHCND:USC00416060	MORGAN MILL TX US	313.9	32.36667	-98.16667	19830328	9999	9999	0	0	0
GHCND:USC00416060	MORGAN MILL TX US	313.9	32.36667	-98.16667	19830329	9999	9999	0	0	0
GHCND:USC00416060	MORGAN MILL TX US	313.9	32.36667	-98.16667	19830330	9999	9999	0	0	0
GHCND:USC00416060	MORGAN MILL TX US	313.9	32.36667	-98.16667	19830331	9999	9999	0	0	0



STATION	STATION_NAME	ELEVATION	LATITUDE	LONGITUDE	DATE	DAPR	MDPR	PRCP	SNOW	SNWD
GHCND:USC00416060	MORGAN MILL TX US	313.9	32.36667	-98.16667	19830513	9999	9999	0	0	0
GHCND:USC00416060	MORGAN MILL TX US	313.9	32.36667	-98.16667	19830514	9999	9999	5	0	0
GHCND:USC00416060	MORGAN MILL TX US	313.9	32.36667	-98.16667	19830515	9999	9999	0	0	0
GHCND:USC00416060	MORGAN MILL TX US	313.9	32.36667	-98.16667	19830516	9999	9999	0	0	0
GHCND:USC00416060	MORGAN MILL TX US	313.9	32.36667	-98.16667	19830517	9999	9999	0	0	0
GHCND:USC00416060	MORGAN MILL TX US	313.9	32.36667	-98.16667	19830518	9999	9999	0	0	0
GHCND:USC00416060	MORGAN MILL TX US	313.9	32.36667	-98.16667	19830519	9999	9999	0	0	0
GHCND:USC00416060	MORGAN MILL TX US	313.9	32.36667	-98.16667	19830520	9999	9999	0	0	0
GHCND:USC00416060	MORGAN MILL TX US	313.9	32.36667	-98.16667	19830521	9999	9999	107	0	0
GHCND:USC00416060	MORGAN MILL TX US	313.9	32.36667	-98.16667	19830522	9999	9999	0	0	0
GHCND:USC00416060	MORGAN MILL TX US	313.9	32.36667	-98.16667	19830523	9999	9999	318	0	0
GHCND:USC00416060	MORGAN MILL TX US	313.9	32.36667	-98.16667	19830524	9999	9999	0	0	0
GHCND:USC00416060	MORGAN MILL TX US	313.9	32.36667	-98.16667	19830525	9999	9999	0	0	0
GHCND:USC00416060	MORGAN MILL TX US	313.9	32.36667	-98.16667	19830526	9999	9999	0	0	0
GHCND:USC00416060	MORGAN MILL TX US	313.9	32.36667	-98.16667	19830527	9999	9999	0	0	0
GHCND:USC00416060	MORGAN MILL TX US	313.9	32.36667	-98.16667	19830528	9999	9999	0	0	0
GHCND:USC00416060	MORGAN MILL TX US	313.9	32.36667	-98.16667	19830529	9999	9999	0	0	0
GHCND:USC00416060	MORGAN MILL TX US	313.9	32.36667	-98.16667	19830530	9999	9999	0	0	0
GHCND:USC00416060	MORGAN MILL TX US	313.9	32.36667	-98.16667	19830531	9999	9999	254	0	0
GHCND:USC00416060	MORGAN MILL TX US	313.9	32.36667	-98.16667	19830601	9999	9999	0	0	0
GHCND:USC00416060	MORGAN MILL TX US	313.9	32.36667	-98.16667	19830602	9999	9999	3	0	0
GHCND:USC00416060	MORGAN MILL TX US	313.9	32.36667	-98.16667	19830603	9999	9999	0	0	0
GHCND:USC00416060	MORGAN MILL TX US	313.9	32.36667	-98.16667	19830604	9999	9999	0	0	0
GHCND:USC00416060	MORGAN MILL TX US	313.9	32.36667	-98.16667	19830605	9999	9999	0	0	0
GHCND:USC00416060	MORGAN MILL TX US	313.9	32.36667	-98.16667	19830606	9999	9999	127	0	0
GHCND:USC00416060	MORGAN MILL TX US	313.9	32.36667	-98.16667	19830607	9999	9999	18	0	0
GHCND:USC00416060	MORGAN MILL TX US	313.9	32.36667	-98.16667	19830608	9999	9999	0	0	0
GHCND:USC00416060	MORGAN MILL TX US	313.9	32.36667	-98.16667	19830609	9999	9999	0	0	0
GHCND:USC00416060	MORGAN MILL TX US	313.9	32.36667	-98.16667	19830610	9999	9999	0	0	0
GHCND:USC00416060	MORGAN MILL TX US	313.9	32.36667	-98.16667	19830611	9999	9999	0	0	0
GHCND:USC00416060	MORGAN MILL TX US	313.9	32.36667	-98.16667	19830612	9999	9999	0	0	0
GHCND:USC00416060	MORGAN MILL TX US	313.9	32.36667	-98.16667	19830613	9999	9999	0	0	0
GHCND:USC00416060	MORGAN MILL TX US	313.9	32.36667	-98.16667	19830614	9999	9999	30	0	0
GHCND:USC00416060	MORGAN MILL TX US	313.9	32.36667	-98.16667	19830615	9999	9999	38	0	0
GHCND:USC00416060	MORGAN MILL TX US	313.9	32.36667	-98.16667	19830616	9999	9999	0	0	0
GHCND:USC00416060	MORGAN MILL TX US	313.9	32.36667	-98.16667	19830617	9999	9999	0	0	0
GHCND:USC00416060	MORGAN MILL TX US	313.9	32.36667	-98.16667	19830618	9999	9999	0	0	0
GHCND:USC00416060	MORGAN MILL TX US	313.9	32.36667	-98.16667	19830619	9999	9999	0	0	0
GHCND:USC00416060	MORGAN MILL TX US	313.9	32.36667	-98.16667	19830620	9999	9999	0	0	0
GHCND:USC00416060	MORGAN MILL TX US	313.9	32.36667	-98.16667	19830621	9999	9999	0	0	0
GHCND:USC00416060	MORGAN MILL TX US	313.9	32.36667	-98.16667	19830622	9999	9999	0	0	0

STATION	STATION_NAME	ELEVATION	LATITUDE	LONGITUDE	DATE	DAPR	MDPR	PRCP	SNOW	SNWD
GHCND:USC00416060	MORGAN MILL TX US	313.9	32.36667	-98.16667	19830623	9999	9999	5	0	0
GHCND:USC00416060	MORGAN MILL TX US	313.9	32.36667	-98.16667	19830624	9999	9999	0	0	0
GHCND:USC00416060	MORGAN MILL TX US	313.9	32.36667	-98.16667	19830625	9999	9999	38	0	0
GHCND:USC00416060	MORGAN MILL TX US	313.9	32.36667	-98.16667	19830626	9999	9999	0	0	0
GHCND:USC00416060	MORGAN MILL TX US	313.9	32.36667	-98.16667	19830627	9999	9999	0	0	0
GHCND:USC00416060	MORGAN MILL TX US	313.9	32.36667	-98.16667	19830628	9999	9999	203	0	0
GHCND:USC00416060	MORGAN MILL TX US	313.9	32.36667	-98.16667	19830629	9999	9999	0	0	0
GHCND:USC00416060	MORGAN MILL TX US	313.9	32.36667	-98.16667	19830630	9999	9999	0	0	0
GHCND:USC00416060	MORGAN MILL TX US	313.9	32.36667	-98.16667	19830701	9999	9999	0	0	0
GHCND:USC00416060	MORGAN MILL TX US	313.9	32.36667	-98.16667	19830702	9999	9999	0	0	0
GHCND:USC00416060	MORGAN MILL TX US	313.9	32.36667	-98.16667	19830703	9999	9999	0	0	0
GHCND:USC00416060	MORGAN MILL TX US	313.9	32.36667	-98.16667	19830704	9999	9999	0	0	0
GHCND:USC00416060	MORGAN MILL TX US	313.9	32.36667	-98.16667	19830705	9999	9999	0	0	0
GHCND:USC00416060	MORGAN MILL TX US	313.9	32.36667	-98.16667	19830706	9999	9999	0	0	0
GHCND:USC00416060	MORGAN MILL TX US	313.9	32.36667	-98.16667	19830707	9999	9999	0	0	0
GHCND:USC00416060	MORGAN MILL TX US	313.9	32.36667	-98.16667	19830708	9999	9999	0	0	0
GHCND:USC00416060	MORGAN MILL TX US	313.9	32.36667	-98.16667	19830709	9999	9999	0	0	0
GHCND:USC00416060	MORGAN MILL TX US	313.9	32.36667	-98.16667	19830710	9999	9999	0	0	0
GHCND:USC00416060	MORGAN MILL TX US	313.9	32.36667	-98.16667	19830711	9999	9999	0	0	0
GHCND:USC00416060	MORGAN MILL TX US	313.9	32.36667	-98.16667	19830712	9999	9999	28	0	0
GHCND:USC00416060	MORGAN MILL TX US	313.9	32.36667	-98.16667	19830713	9999	9999	0	0	0
GHCND:USC00416060	MORGAN MILL TX US	313.9	32.36667	-98.16667	19830714	9999	9999	0	0	0
GHCND:USC00416060	MORGAN MILL TX US	313.9	32.36667	-98.16667	19830715	9999	9999	107	0	0
GHCND:USC00416060	MORGAN MILL TX US	313.9	32.36667	-98.16667	19830716	9999	9999	0	0	0
GHCND:USC00416060	MORGAN MILL TX US	313.9	32.36667	-98.16667	19830717	9999	9999	0	0	0
GHCND:USC00416060	MORGAN MILL TX US	313.9	32.36667	-98.16667	19830718	9999	9999	0	0	0
GHCND:USC00416060	MORGAN MILL TX US	313.9	32.36667	-98.16667	19830719	9999	9999	0	0	0
GHCND:USC00416060	MORGAN MILL TX US	313.9	32.36667	-98.16667	19830720	9999	9999	0	0	0
GHCND:USC00416060	MORGAN MILL TX US	313.9	32.36667	-98.16667	19830721	9999	9999	0	0	0
GHCND:USC00416060	MORGAN MILL TX US	313.9	32.36667	-98.16667	19830722	9999	9999	0	0	0
GHCND:USC00416060	MORGAN MILL TX US	313.9	32.36667	-98.16667	19830723	9999	9999	0	0	0
GHCND:USC00416060	MORGAN MILL TX US	313.9	32.36667	-98.16667	19830724	9999	9999	0	0	0
GHCND:USC00416060	MORGAN MILL TX US	313.9	32.36667	-98.16667	19830725	9999	9999	0	0	0
GHCND:USC00416060	MORGAN MILL TX US	313.9	32.36667	-98.16667	19830726	9999	9999	0	0	0
GHCND:USC00416060	MORGAN MILL TX US	313.9	32.36667	-98.16667	19830727	9999	9999	0	0	0
GHCND:USC00416060	MORGAN MILL TX US	313.9	32.36667	-98.16667	19830728	9999	9999	0	0	0
GHCND:USC00416060	MORGAN MILL TX US	313.9	32.36667	-98.16667	19830729	9999	9999	0	0	0
GHCND:USC00416060	MORGAN MILL TX US	313.9	32.36667	-98.16667	19830730	9999	9999	0	0	0
GHCND:USC00416060	MORGAN MILL TX US	313.9	32.36667	-98.16667	19830731	9999	9999	0	0	0
GHCND:USC00416060	MORGAN MILL TX US	313.9	32.36667	-98.16667	19830801	9999	9999	18	0	0
GHCND:USC00416060	MORGAN MILL TX US	313.9	32.36667	-98.16667	19830802	9999	9999	0	0	0













STATION	STATION_NAME	ELEVATION	LATITUDE	LONGITUDE	DATE	DAPR	MDPR	PRCP	SNOW	SNWD
GHCND:USC00416060	MORGAN MILL TX US	313.9	32.36667	-98.16667	19840224	9999	9999	0	0	9999
GHCND:USC00416060	MORGAN MILL TX US	313.9	32.36667	-98.16667	19840225	9999	9999	0	0	9999
GHCND:USC00416060	MORGAN MILL TX US	313.9	32.36667	-98.16667	19840226	9999	9999	221	0	9999
GHCND:USC00416060	MORGAN MILL TX US	313.9	32.36667	-98.16667	19840227	9999	9999	25	0	9999
GHCND:USC00416060	MORGAN MILL TX US	313.9	32.36667	-98.16667	19840228	9999	9999	0	0	9999
GHCND:USC00416060	MORGAN MILL TX US	313.9	32.36667	-98.16667	19840229	9999	9999	0	0	9999
GHCND:USC00416060	MORGAN MILL TX US	313.9	32.36667	-98.16667	19840301	9999	9999	0	0	9999
GHCND:USC00416060	MORGAN MILL TX US	313.9	32.36667	-98.16667	19840302	9999	9999	0	0	9999
GHCND:USC00416060	MORGAN MILL TX US	313.9	32.36667	-98.16667	19840303	9999	9999	0	0	9999
GHCND:USC00416060	MORGAN MILL TX US	313.9	32.36667	-98.16667	19840304	9999	9999	0	0	9999
GHCND:USC00416060	MORGAN MILL TX US	313.9	32.36667	-98.16667	19840305	9999	9999	0	0	9999
GHCND:USC00416060	MORGAN MILL TX US	313.9	32.36667	-98.16667	19840306	9999	9999	0	0	9999
GHCND:USC00416060	MORGAN MILL TX US	313.9	32.36667	-98.16667	19840307	9999	9999	0	0	9999
GHCND:USC00416060	MORGAN MILL TX US	313.9	32.36667	-98.16667	19840308	9999	9999	0	0	9999
GHCND:USC00416060	MORGAN MILL TX US	313.9	32.36667	-98.16667	19840309	9999	9999	0	0	9999
GHCND:USC00416060	MORGAN MILL TX US	313.9	32.36667	-98.16667	19840310	9999	9999	36	0	9999
GHCND:USC00416060	MORGAN MILL TX US	313.9	32.36667	-98.16667	19840311	9999	9999	56	0	9999
GHCND:USC00416060	MORGAN MILL TX US	313.9	32.36667	-98.16667	19840312	9999	9999	351	0	9999
GHCND:USC00416060	MORGAN MILL TX US	313.9	32.36667	-98.16667	19840313	9999	9999	0	0	9999
GHCND:USC00416060	MORGAN MILL TX US	313.9	32.36667	-98.16667	19840314	9999	9999	0	0	9999
GHCND:USC00416060	MORGAN MILL TX US	313.9	32.36667	-98.16667	19840315	9999	9999	0	0	9999
GHCND:USC00416060	MORGAN MILL TX US	313.9	32.36667	-98.16667	19840316	9999	9999	0	0	9999
GHCND:USC00416060	MORGAN MILL TX US	313.9	32.36667	-98.16667	19840317	9999	9999	0	0	9999
GHCND:USC00416060	MORGAN MILL TX US	313.9	32.36667	-98.16667	19840318	9999	9999	0	0	9999
GHCND:USC00416060	MORGAN MILL TX US	313.9	32.36667	-98.16667	19840319	9999	9999	89	0	9999
GHCND:USC00416060	MORGAN MILL TX US	313.9	32.36667	-98.16667	19840320	9999	9999	0	0	9999
GHCND:USC00416060	MORGAN MILL TX US	313.9	32.36667	-98.16667	19840321	9999	9999	0	0	9999
GHCND:USC00416060	MORGAN MILL TX US	313.9	32.36667	-98.16667	19840322	9999	9999	0	0	9999
GHCND:USC00416060	MORGAN MILL TX US	313.9	32.36667	-98.16667	19840323	9999	9999	508	0	9999
GHCND:USC00416060	MORGAN MILL TX US	313.9	32.36667	-98.16667	19840324	9999	9999	0	0	9999
GHCND:USC00416060	MORGAN MILL TX US	313.9	32.36667	-98.16667	19840325	9999	9999	0	0	9999
GHCND:USC00416060	MORGAN MILL TX US	313.9	32.36667	-98.16667	19840326	9999	9999	0	0	9999
GHCND:USC00416060	MORGAN MILL TX US	313.9	32.36667	-98.16667	19840327	9999	9999	0	0	9999
GHCND:USC00416060	MORGAN MILL TX US	313.9	32.36667	-98.16667	19840328	9999	9999	0	0	9999
GHCND:USC00416060	MORGAN MILL TX US	313.9	32.36667	-98.16667	19840329	9999	9999	0	0	9999
GHCND:USC00416060	MORGAN MILL TX US	313.9	32.36667	-98.16667	19840330	9999	9999	0	0	9999
GHCND:USC00416060	MORGAN MILL TX US	313.9	32.36667	-98.16667	19840331	9999	9999	0	0	9999
GHCND:USC00416060	MORGAN MILL TX US	313.9	32.36667	-98.16667	19840401	9999	9999	0	0	0
GHCND:USC00416060	MORGAN MILL TX US	313.9	32.36667	-98.16667	19840402	9999	9999	43	0	0
GHCND:USC00416060	MORGAN MILL TX US	313.9	32.36667	-98.16667	19840403	9999	9999	0	0	0
GHCND:USC00416060	MORGAN MILL TX US	313.9	32.36667	-98.16667	19840404	9999	9999	0	0	0









STATION	STATION_NAME	ELEVATION	LATITUDE	LONGITUDE	DATE	DAPR	MDPR	PRCP	SNOW	SNWD
GHCND:USC00416060	MORGAN MILL TX US	313.9	32.36667	-98.16667	19840916	9999	9999	0	0	0
GHCND:USC00416060	MORGAN MILL TX US	313.9	32.36667	-98.16667	19840917	9999	9999	0	0	0
GHCND:USC00416060	MORGAN MILL TX US	313.9	32.36667	-98.16667	19840918	9999	9999	0	0	0
GHCND:USC00416060	MORGAN MILL TX US	313.9	32.36667	-98.16667	19840919	9999	9999	0	0	0
GHCND:USC00416060	MORGAN MILL TX US	313.9	32.36667	-98.16667	19840920	9999	9999	0	0	0
GHCND:USC00416060	MORGAN MILL TX US	313.9	32.36667	-98.16667	19840921	9999	9999	20	0	0
GHCND:USC00416060	MORGAN MILL TX US	313.9	32.36667	-98.16667	19840922	9999	9999	0	0	0
GHCND:USC00416060	MORGAN MILL TX US	313.9	32.36667	-98.16667	19840923	9999	9999	0	0	0
GHCND:USC00416060	MORGAN MILL TX US	313.9	32.36667	-98.16667	19840924	9999	9999	0	0	0
GHCND:USC00416060	MORGAN MILL TX US	313.9	32.36667	-98.16667	19840925	9999	9999	0	0	0
GHCND:USC00416060	MORGAN MILL TX US	313.9	32.36667	-98.16667	19840926	9999	9999	0	0	0
GHCND:USC00416060	MORGAN MILL TX US	313.9	32.36667	-98.16667	19840927	9999	9999	0	0	0
GHCND:USC00416060	MORGAN MILL TX US	313.9	32.36667	-98.16667	19840928	9999	9999	152	0	0
GHCND:USC00416060	MORGAN MILL TX US	313.9	32.36667	-98.16667	19840929	9999	9999	13	0	0
GHCND:USC00416060	MORGAN MILL TX US	313.9	32.36667	-98.16667	19840930	9999	9999	0	0	0
GHCND:USC00416060	MORGAN MILL TX US	313.9	32.36667	-98.16667	19841001	9999	9999	0	0	0
GHCND:USC00416060	MORGAN MILL TX US	313.9	32.36667	-98.16667	19841002	9999	9999	0	0	0
GHCND:USC00416060	MORGAN MILL TX US	313.9	32.36667	-98.16667	19841003	9999	9999	0	0	0
GHCND:USC00416060	MORGAN MILL TX US	313.9	32.36667	-98.16667	19841004	9999	9999	0	0	0
GHCND:USC00416060	MORGAN MILL TX US	313.9	32.36667	-98.16667	19841005	9999	9999	84	0	0
GHCND:USC00416060	MORGAN MILL TX US	313.9	32.36667	-98.16667	19841006	9999	9999	0	0	0
GHCND:USC00416060	MORGAN MILL TX US	313.9	32.36667	-98.16667	19841007	9999	9999	15	0	0
GHCND:USC00416060	MORGAN MILL TX US	313.9	32.36667	-98.16667	19841008	9999	9999	0	0	0
GHCND:USC00416060	MORGAN MILL TX US	313.9	32.36667	-98.16667	19841009	9999	9999	0	0	0
GHCND:USC00416060	MORGAN MILL TX US	313.9	32.36667	-98.16667	19841010	9999	9999	0	0	0
GHCND:USC00416060	MORGAN MILL TX US	313.9	32.36667	-98.16667	19841011	9999	9999	0	0	0
GHCND:USC00416060	MORGAN MILL TX US	313.9	32.36667	-98.16667	19841012	9999	9999	23	0	0
GHCND:USC00416060	MORGAN MILL TX US	313.9	32.36667	-98.16667	19841013	9999	9999	284	0	0
GHCND:USC00416060	MORGAN MILL TX US	313.9	32.36667	-98.16667	19841014	9999	9999	10	0	0
GHCND:USC00416060	MORGAN MILL TX US	313.9	32.36667	-98.16667	19841015	9999	9999	0	0	0
GHCND:USC00416060	MORGAN MILL TX US	313.9	32.36667	-98.16667	19841016	9999	9999	0	0	0
GHCND:USC00416060	MORGAN MILL TX US	313.9	32.36667	-98.16667	19841017	9999	9999	112	0	0
GHCND:USC00416060	MORGAN MILL TX US	313.9	32.36667	-98.16667	19841018	9999	9999	0	0	0
GHCND:USC00416060	MORGAN MILL TX US	313.9	32.36667	-98.16667	19841019	9999	9999	0	0	0
GHCND:USC00416060	MORGAN MILL TX US	313.9	32.36667	-98.16667	19841020	9999	9999	0	0	0
GHCND:USC00416060	MORGAN MILL TX US	313.9	32.36667	-98.16667	19841021	9999	9999	640	0	0
GHCND:USC00416060	MORGAN MILL TX US	313.9	32.36667	-98.16667	19841022	9999	9999	0	0	0
GHCND:USC00416060	MORGAN MILL TX US	313.9	32.36667	-98.16667	19841023	9999	9999	114	0	0
GHCND:USC00416060	MORGAN MILL TX US	313.9	32.36667	-98.16667	19841024	9999	9999	0	0	0
GHCND:USC00416060	MORGAN MILL TX US	313.9	32.36667	-98.16667	19841025	9999	9999	246	0	0
GHCND:USC00416060	MORGAN MILL TX US	313.9	32.36667	-98.16667	19841026	9999	9999	213	0	0



STATION	STATION_NAME	ELEVATION	LATITUDE	LONGITUDE	DATE	DAPR	MDPR	PRCP	SNOW	SNWD
GHCND:USC00416060	MORGAN MILL TX US	313.9	32.36667	-98.16667	19841027	9999	9999	203	0	0
GHCND:USC00416060	MORGAN MILL TX US	313.9	32.36667	-98.16667	19841028	9999	9999	18	0	0
GHCND:USC00416060	MORGAN MILL TX US	313.9	32.36667	-98.16667	19841029	9999	9999	84	0	0
GHCND:USC00416060	MORGAN MILL TX US	313.9	32.36667	-98.16667	19841030	9999	9999	13	0	0
GHCND:USC00416060	MORGAN MILL TX US	313.9	32.36667	-98.16667	19841031	9999	9999	0	0	0
GHCND:USC00416060	MORGAN MILL TX US	313.9	32.36667	-98.16667	19841101	9999	9999	0	0	0
GHCND:USC00416060	MORGAN MILL TX US	313.9	32.36667	-98.16667	19841102	9999	9999	157	0	0
GHCND:USC00416060	MORGAN MILL TX US	313.9	32.36667	-98.16667	19841103	9999	9999	0	0	0
GHCND:USC00416060	MORGAN MILL TX US	313.9	32.36667	-98.16667	19841104	9999	9999	0	0	0
GHCND:USC00416060	MORGAN MILL TX US	313.9	32.36667	-98.16667	19841105	9999	9999	0	0	0
GHCND:USC00416060	MORGAN MILL TX US	313.9	32.36667	-98.16667	19841106	9999	9999	0	0	0
GHCND:USC00416060	MORGAN MILL TX US	313.9	32.36667	-98.16667	19841107	9999	9999	0	0	0
GHCND:USC00416060	MORGAN MILL TX US	313.9	32.36667	-98.16667	19841108	9999	9999	0	0	0
GHCND:USC00416060	MORGAN MILL TX US	313.9	32.36667	-98.16667	19841109	9999	9999	0	0	0
GHCND:USC00416060	MORGAN MILL TX US	313.9	32.36667	-98.16667	19841110	9999	9999	0	0	0
GHCND:USC00416060	MORGAN MILL TX US	313.9	32.36667	-98.16667	19841111	9999	9999	0	0	0
GHCND:USC00416060	MORGAN MILL TX US	313.9	32.36667	-98.16667	19841112	9999	9999	0	0	0
GHCND:USC00416060	MORGAN MILL TX US	313.9	32.36667	-98.16667	19841113	9999	9999	0	0	0
GHCND:USC00416060	MORGAN MILL TX US	313.9	32.36667	-98.16667	19841114	9999	9999	0	0	0
GHCND:USC00416060	MORGAN MILL TX US	313.9	32.36667	-98.16667	19841115	9999	9999	0	0	0
GHCND:USC00416060	MORGAN MILL TX US	313.9	32.36667	-98.16667	19841116	9999	9999	0	0	0
GHCND:USC00416060	MORGAN MILL TX US	313.9	32.36667	-98.16667	19841117	9999	9999	0	0	0
GHCND:USC00416060	MORGAN MILL TX US	313.9	32.36667	-98.16667	19841118	9999	9999	239	0	0
GHCND:USC00416060	MORGAN MILL TX US	313.9	32.36667	-98.16667	19841119	9999	9999	0	0	0
GHCND:USC00416060	MORGAN MILL TX US	313.9	32.36667	-98.16667	19841120	9999	9999	0	0	0
GHCND:USC00416060	MORGAN MILL TX US	313.9	32.36667	-98.16667	19841121	9999	9999	0	0	0
GHCND:USC00416060	MORGAN MILL TX US	313.9	32.36667	-98.16667	19841122	9999	9999	0	0	0
GHCND:USC00416060	MORGAN MILL TX US	313.9	32.36667	-98.16667	19841123	9999	9999	0	0	0
GHCND:USC00416060	MORGAN MILL TX US	313.9	32.36667	-98.16667	19841124	9999	9999	0	0	0
GHCND:USC00416060	MORGAN MILL TX US	313.9	32.36667	-98.16667	19841125	9999	9999	132	0	0
GHCND:USC00416060	MORGAN MILL TX US	313.9	32.36667	-98.16667	19841126	9999	9999	0	0	0
GHCND:USC00416060	MORGAN MILL TX US	313.9	32.36667	-98.16667	19841127	9999	9999	0	0	0
GHCND:USC00416060	MORGAN MILL TX US	313.9	32.36667	-98.16667	19841128	9999	9999	0	0	0
GHCND:USC00416060	MORGAN MILL TX US	313.9	32.36667	-98.16667	19841129	9999	9999	0	0	0
GHCND:USC00416060	MORGAN MILL TX US	313.9	32.36667	-98.16667	19841130	9999	9999	0	0	0
GHCND:USC00416060	MORGAN MILL TX US	313.9	32.36667	-98.16667	19841201	9999	9999	0	0	0
GHCND:USC00416060	MORGAN MILL TX US	313.9	32.36667	-98.16667	19841202	9999	9999	0	0	0
GHCND:USC00416060	MORGAN MILL TX US	313.9	32.36667	-98.16667	19841203	9999	9999	0	0	0
GHCND:USC00416060	MORGAN MILL TX US	313.9	32.36667	-98.16667	19841204	9999	9999	64	0	0
GHCND:USC00416060	MORGAN MILL TX US	313.9	32.36667	-98.16667	19841205	9999	9999	198	0	0
GHCND:USC00416060	MORGAN MILL TX US	313.9	32.36667	-98.16667	19841206	9999	9999	0	0	0









STATION	STATION_NAME	ELEVATION	LATITUDE	LONGITUDE	DATE	DAPR	MDPR	PRCP	SNOW	SNWD
GHCND:USC00416060	MORGAN MILL TX US	313.9	32.36667	-98.16667	19850520	9999	9999	0	0	0
GHCND:USC00416060	MORGAN MILL TX US	313.9	32.36667	-98.16667	19850521	9999	9999	165	0	0
GHCND:USC00416060	MORGAN MILL TX US	313.9	32.36667	-98.16667	19850522	9999	9999	142	0	0
GHCND:USC00416060	MORGAN MILL TX US	313.9	32.36667	-98.16667	19850523	9999	9999	0	0	0
GHCND:USC00416060	MORGAN MILL TX US	313.9	32.36667	-98.16667	19850524	9999	9999	0	0	0
GHCND:USC00416060	MORGAN MILL TX US	313.9	32.36667	-98.16667	19850525	9999	9999	0	0	0
GHCND:USC00416060	MORGAN MILL TX US	313.9	32.36667	-98.16667	19850526	9999	9999	0	0	0
GHCND:USC00416060	MORGAN MILL TX US	313.9	32.36667	-98.16667	19850527	9999	9999	0	0	0
GHCND:USC00416060	MORGAN MILL TX US	313.9	32.36667	-98.16667	19850528	9999	9999	0	0	0
GHCND:USC00416060	MORGAN MILL TX US	313.9	32.36667	-98.16667	19850529	9999	9999	0	0	0
GHCND:USC00416060	MORGAN MILL TX US	313.9	32.36667	-98.16667	19850530	9999	9999	0	0	0
GHCND:USC00416060	MORGAN MILL TX US	313.9	32.36667	-98.16667	19850531	9999	9999	0	0	0
GHCND:USC00416060	MORGAN MILL TX US	313.9	32.36667	-98.16667	19850601	9999	9999	0	0	0
GHCND:USC00416060	MORGAN MILL TX US	313.9	32.36667	-98.16667	19850602	9999	9999	0	0	0
GHCND:USC00416060	MORGAN MILL TX US	313.9	32.36667	-98.16667	19850603	9999	9999	0	0	0
GHCND:USC00416060	MORGAN MILL TX US	313.9	32.36667	-98.16667	19850604	9999	9999	0	0	0
GHCND:USC00416060	MORGAN MILL TX US	313.9	32.36667	-98.16667	19850605	9999	9999	0	0	0
GHCND:USC00416060	MORGAN MILL TX US	313.9	32.36667	-98.16667	19850606	9999	9999	676	0	0
GHCND:USC00416060	MORGAN MILL TX US	313.9	32.36667	-98.16667	19850607	9999	9999	0	0	0
GHCND:USC00416060	MORGAN MILL TX US	313.9	32.36667	-98.16667	19850608	9999	9999	0	0	0
GHCND:USC00416060	MORGAN MILL TX US	313.9	32.36667	-98.16667	19850609	9999	9999	0	0	0
GHCND:USC00416060	MORGAN MILL TX US	313.9	32.36667	-98.16667	19850610	9999	9999	0	0	0
GHCND:USC00416060	MORGAN MILL TX US	313.9	32.36667	-98.16667	19850611	9999	9999	157	0	0
GHCND:USC00416060	MORGAN MILL TX US	313.9	32.36667	-98.16667	19850612	9999	9999	25	0	0
GHCND:USC00416060	MORGAN MILL TX US	313.9	32.36667	-98.16667	19850613	9999	9999	0	0	0
GHCND:USC00416060	MORGAN MILL TX US	313.9	32.36667	-98.16667	19850614	9999	9999	0	0	0
GHCND:USC00416060	MORGAN MILL TX US	313.9	32.36667	-98.16667	19850615	9999	9999	0	0	0
GHCND:USC00416060	MORGAN MILL TX US	313.9	32.36667	-98.16667	19850616	9999	9999	0	0	0
GHCND:USC00416060	MORGAN MILL TX US	313.9	32.36667	-98.16667	19850617	9999	9999	0	0	0
GHCND:USC00416060	MORGAN MILL TX US	313.9	32.36667	-98.16667	19850618	9999	9999	0	0	0
GHCND:USC00416060	MORGAN MILL TX US	313.9	32.36667	-98.16667	19850619	9999	9999	0	0	0
GHCND:USC00416060	MORGAN MILL TX US	313.9	32.36667	-98.16667	19850620	9999	9999	0	0	0
GHCND:USC00416060	MORGAN MILL TX US	313.9	32.36667	-98.16667	19850621	9999	9999	0	0	0
GHCND:USC00416060	MORGAN MILL TX US	313.9	32.36667	-98.16667	19850622	9999	9999	0	0	0
GHCND:USC00416060	MORGAN MILL TX US	313.9	32.36667	-98.16667	19850623	9999	9999	0	0	0
GHCND:USC00416060	MORGAN MILL TX US	313.9	32.36667	-98.16667	19850624	9999	9999	0	0	0
GHCND:USC00416060	MORGAN MILL TX US	313.9	32.36667	-98.16667	19850625	9999	9999	0	0	0
GHCND:USC00416060	MORGAN MILL TX US	313.9	32.36667	-98.16667	19850626	9999	9999	0	0	0
GHCND:USC00416060	MORGAN MILL TX US	313.9	32.36667	-98.16667	19850627	9999	9999	284	0	0
GHCND:USC00416060	MORGAN MILL TX US	313.9	32.36667	-98.16667	19850628	9999	9999	0	0	0
GHCND:USC00416060	MORGAN MILL TX US	313.9	32.36667	-98.16667	19850629	9999	9999	0	0	0















STATION	STATION_NAME	ELEVATION	LATITUDE	LONGITUDE	DATE	DAPR	MDPR	PRCP	SNOW	SNWD
GHCND:USC00416060	MORGAN MILL TX US	313.9	32.36667	-98.16667	19860403	9999	9999	3	0	0
GHCND:USC00416060	MORGAN MILL TX US	313.9	32.36667	-98.16667	19860404	9999	9999	0	0	0
GHCND:USC00416060	MORGAN MILL TX US	313.9	32.36667	-98.16667	19860405	9999	9999	0	0	0
GHCND:USC00416060	MORGAN MILL TX US	313.9	32.36667	-98.16667	19860406	9999	9999	0	0	0
GHCND:USC00416060	MORGAN MILL TX US	313.9	32.36667	-98.16667	19860407	9999	9999	0	0	0
GHCND:USC00416060	MORGAN MILL TX US	313.9	32.36667	-98.16667	19860408	9999	9999	0	0	0
GHCND:USC00416060	MORGAN MILL TX US	313.9	32.36667	-98.16667	19860409	9999	9999	0	0	0
GHCND:USC00416060	MORGAN MILL TX US	313.9	32.36667	-98.16667	19860410	9999	9999	114	0	0
GHCND:USC00416060	MORGAN MILL TX US	313.9	32.36667	-98.16667	19860411	9999	9999	0	0	0
GHCND:USC00416060	MORGAN MILL TX US	313.9	32.36667	-98.16667	19860412	9999	9999	0	0	0
GHCND:USC00416060	MORGAN MILL TX US	313.9	32.36667	-98.16667	19860413	9999	9999	0	0	0
GHCND:USC00416060	MORGAN MILL TX US	313.9	32.36667	-98.16667	19860414	9999	9999	0	0	0
GHCND:USC00416060	MORGAN MILL TX US	313.9	32.36667	-98.16667	19860415	9999	9999	0	0	0
GHCND:USC00416060	MORGAN MILL TX US	313.9	32.36667	-98.16667	19860416	9999	9999	0	0	0
GHCND:USC00416060	MORGAN MILL TX US	313.9	32.36667	-98.16667	19860417	9999	9999	13	0	0
GHCND:USC00416060	MORGAN MILL TX US	313.9	32.36667	-98.16667	19860418	9999	9999	0	0	0
GHCND:USC00416060	MORGAN MILL TX US	313.9	32.36667	-98.16667	19860419	9999	9999	71	0	0
GHCND:USC00416060	MORGAN MILL TX US	313.9	32.36667	-98.16667	19860420	9999	9999	30	0	0
GHCND:USC00416060	MORGAN MILL TX US	313.9	32.36667	-98.16667	19860421	9999	9999	0	0	0
GHCND:USC00416060	MORGAN MILL TX US	313.9	32.36667	-98.16667	19860422	9999	9999	0	0	0
GHCND:USC00416060	MORGAN MILL TX US	313.9	32.36667	-98.16667	19860423	9999	9999	0	0	0
GHCND:USC00416060	MORGAN MILL TX US	313.9	32.36667	-98.16667	19860424	9999	9999	0	0	0
GHCND:USC00416060	MORGAN MILL TX US	313.9	32.36667	-98.16667	19860425	9999	9999	0	0	0
GHCND:USC00416060	MORGAN MILL TX US	313.9	32.36667	-98.16667	19860426	9999	9999	0	0	0
GHCND:USC00416060	MORGAN MILL TX US	313.9	32.36667	-98.16667	19860427	9999	9999	0	0	0
GHCND:USC00416060	MORGAN MILL TX US	313.9	32.36667	-98.16667	19860428	9999	9999	0	0	0
GHCND:USC00416060	MORGAN MILL TX US	313.9	32.36667	-98.16667	19860429	9999	9999	0	0	0
GHCND:USC00416060	MORGAN MILL TX US	313.9	32.36667	-98.16667	19860430	9999	9999	351	0	0
GHCND:USC00416060	MORGAN MILL TX US	313.9	32.36667	-98.16667	19860501	9999	9999	0	0	0
GHCND:USC00416060	MORGAN MILL TX US	313.9	32.36667	-98.16667	19860502	9999	9999	0	0	0
GHCND:USC00416060	MORGAN MILL TX US	313.9	32.36667	-98.16667	19860503	9999	9999	0	0	0
GHCND:USC00416060	MORGAN MILL TX US	313.9	32.36667	-98.16667	19860504	9999	9999	0	0	0
GHCND:USC00416060	MORGAN MILL TX US	313.9	32.36667	-98.16667	19860505	9999	9999	0	0	0
GHCND:USC00416060	MORGAN MILL TX US	313.9	32.36667	-98.16667	19860506	9999	9999	0	0	0
GHCND:USC00416060	MORGAN MILL TX US	313.9	32.36667	-98.16667	19860507	9999	9999	0	0	0
GHCND:USC00416060	MORGAN MILL TX US	313.9	32.36667	-98.16667	19860508	9999	9999	231	0	0
GHCND:USC00416060	MORGAN MILL TX US	313.9	32.36667	-98.16667	19860509	9999	9999	315	0	0
GHCND:USC00416060	MORGAN MILL TX US	313.9	32.36667	-98.16667	19860510	9999	9999	0	0	0
GHCND:USC00416060	MORGAN MILL TX US	313.9	32.36667	-98.16667	19860511	9999	9999	0	0	0
GHCND:USC00416060	MORGAN MILL TX US	313.9	32.36667	-98.16667	19860512	9999	9999	0	0	0
GHCND:USC00416060	MORGAN MILL TX US	313.9	32.36667	-98.16667	19860513	9999	9999	0	0	0

STATION	STATION_NAME	ELEVATION	LATITUDE	LONGITUDE	DATE	DAPR	MDPR	PRCP	SNOW	SNWD
GHCND:USC00416060	MORGAN MILL TX US	313.9	32.36667	-98.16667	19860514	9999	9999	0	0	0
GHCND:USC00416060	MORGAN MILL TX US	313.9	32.36667	-98.16667	19860515	9999	9999	0	0	0
GHCND:USC00416060	MORGAN MILL TX US	313.9	32.36667	-98.16667	19860516	9999	9999	0	0	0
GHCND:USC00416060	MORGAN MILL TX US	313.9	32.36667	-98.16667	19860517	9999	9999	89	0	0
GHCND:USC00416060	MORGAN MILL TX US	313.9	32.36667	-98.16667	19860518	9999	9999	274	0	0
GHCND:USC00416060	MORGAN MILL TX US	313.9	32.36667	-98.16667	19860519	9999	9999	0	0	0
GHCND:USC00416060	MORGAN MILL TX US	313.9	32.36667	-98.16667	19860520	9999	9999	0	0	0
GHCND:USC00416060	MORGAN MILL TX US	313.9	32.36667	-98.16667	19860521	9999	9999	0	0	0
GHCND:USC00416060	MORGAN MILL TX US	313.9	32.36667	-98.16667	19860522	9999	9999	0	0	0
GHCND:USC00416060	MORGAN MILL TX US	313.9	32.36667	-98.16667	19860523	9999	9999	0	0	0
GHCND:USC00416060	MORGAN MILL TX US	313.9	32.36667	-98.16667	19860524	9999	9999	0	0	0
GHCND:USC00416060	MORGAN MILL TX US	313.9	32.36667	-98.16667	19860525	9999	9999	251	0	0
GHCND:USC00416060	MORGAN MILL TX US	313.9	32.36667	-98.16667	19860526	9999	9999	0	0	0
GHCND:USC00416060	MORGAN MILL TX US	313.9	32.36667	-98.16667	19860527	9999	9999	114	0	0
GHCND:USC00416060	MORGAN MILL TX US	313.9	32.36667	-98.16667	19860528	9999	9999	0	0	0
GHCND:USC00416060	MORGAN MILL TX US	313.9	32.36667	-98.16667	19860529	9999	9999	0	0	0
GHCND:USC00416060	MORGAN MILL TX US	313.9	32.36667	-98.16667	19860530	9999	9999	0	0	0
GHCND:USC00416060	MORGAN MILL TX US	313.9	32.36667	-98.16667	19860531	9999	9999	0	0	0
GHCND:USC00416060	MORGAN MILL TX US	313.9	32.36667	-98.16667	19860601	9999	9999	89	0	0
GHCND:USC00416060	MORGAN MILL TX US	313.9	32.36667	-98.16667	19860602	9999	9999	127	0	0
GHCND:USC00416060	MORGAN MILL TX US	313.9	32.36667	-98.16667	19860603	9999	9999	137	0	0
GHCND:USC00416060	MORGAN MILL TX US	313.9	32.36667	-98.16667	19860604	9999	9999	0	0	0
GHCND:USC00416060	MORGAN MILL TX US	313.9	32.36667	-98.16667	19860605	9999	9999	673	0	0
GHCND:USC00416060	MORGAN MILL TX US	313.9	32.36667	-98.16667	19860606	9999	9999	114	0	0
GHCND:USC00416060	MORGAN MILL TX US	313.9	32.36667	-98.16667	19860607	9999	9999	0	0	0
GHCND:USC00416060	MORGAN MILL TX US	313.9	32.36667	-98.16667	19860608	9999	9999	0	0	0
GHCND:USC00416060	MORGAN MILL TX US	313.9	32.36667	-98.16667	19860609	9999	9999	74	0	0
GHCND:USC00416060	MORGAN MILL TX US	313.9	32.36667	-98.16667	19860610	9999	9999	0	0	0
GHCND:USC00416060	MORGAN MILL TX US	313.9	32.36667	-98.16667	19860611	9999	9999	58	0	0
GHCND:USC00416060	MORGAN MILL TX US	313.9	32.36667	-98.16667	19860612	9999	9999	0	0	0
GHCND:USC00416060	MORGAN MILL TX US	313.9	32.36667	-98.16667	19860613	9999	9999	0	0	0
GHCND:USC00416060	MORGAN MILL TX US	313.9	32.36667	-98.16667	19860614	9999	9999	0	0	0
GHCND:USC00416060	MORGAN MILL TX US	313.9	32.36667	-98.16667	19860615	9999	9999	84	0	0
GHCND:USC00416060	MORGAN MILL TX US	313.9	32.36667	-98.16667	19860616	9999	9999	0	0	0
GHCND:USC00416060	MORGAN MILL TX US	313.9	32.36667	-98.16667	19860617	9999	9999	41	0	0
GHCND:USC00416060	MORGAN MILL TX US	313.9	32.36667	-98.16667	19860618	9999	9999	0	0	0
GHCND:USC00416060	MORGAN MILL TX US	313.9	32.36667	-98.16667	19860619	9999	9999	0	0	0
GHCND:USC00416060	MORGAN MILL TX US	313.9	32.36667	-98.16667	19860620	9999	9999	0	0	0
GHCND:USC00416060	MORGAN MILL TX US	313.9	32.36667	-98.16667	19860621	9999	9999	0	0	0
GHCND:USC00416060	MORGAN MILL TX US	313.9	32.36667	-98.16667	19860622	9999	9999	0	0	0
GHCND:USC00416060	MORGAN MILL TX US	313.9	32.36667	-98.16667	19860623	9999	9999	0	0	0



STATION	STATION_NAME	ELEVATION	LATITUDE	LONGITUDE	DATE	DAPR	MDPR	PRCP	SNOW	SNWD
GHCND:USC00416060	MORGAN MILL TX US	313.9	32.36667	-98.16667	19860804	9999	9999	33	0	0
GHCND:USC00416060	MORGAN MILL TX US	313.9	32.36667	-98.16667	19860805	9999	9999	0	0	0
GHCND:USC00416060	MORGAN MILL TX US	313.9	32.36667	-98.16667	19860806	9999	9999	0	0	0
GHCND:USC00416060	MORGAN MILL TX US	313.9	32.36667	-98.16667	19860807	9999	9999	0	0	0
GHCND:USC00416060	MORGAN MILL TX US	313.9	32.36667	-98.16667	19860808	9999	9999	0	0	0
GHCND:USC00416060	MORGAN MILL TX US	313.9	32.36667	-98.16667	19860809	9999	9999	0	0	0
GHCND:USC00416060	MORGAN MILL TX US	313.9	32.36667	-98.16667	19860810	9999	9999	0	0	0
GHCND:USC00416060	MORGAN MILL TX US	313.9	32.36667	-98.16667	19860811	9999	9999	0	0	0
GHCND:USC00416060	MORGAN MILL TX US	313.9	32.36667	-98.16667	19860812	9999	9999	51	0	0
GHCND:USC00416060	MORGAN MILL TX US	313.9	32.36667	-98.16667	19860813	9999	9999	0	0	0
GHCND:USC00416060	MORGAN MILL TX US	313.9	32.36667	-98.16667	19860814	9999	9999	0	0	0
GHCND:USC00416060	MORGAN MILL TX US	313.9	32.36667	-98.16667	19860815	9999	9999	0	0	0
GHCND:USC00416060	MORGAN MILL TX US	313.9	32.36667	-98.16667	19860816	9999	9999	0	0	0
GHCND:USC00416060	MORGAN MILL TX US	313.9	32.36667	-98.16667	19860817	9999	9999	0	0	0
GHCND:USC00416060	MORGAN MILL TX US	313.9	32.36667	-98.16667	19860818	9999	9999	0	0	0
GHCND:USC00416060	MORGAN MILL TX US	313.9	32.36667	-98.16667	19860819	9999	9999	0	0	0
GHCND:USC00416060	MORGAN MILL TX US	313.9	32.36667	-98.16667	19860820	9999	9999	0	0	0
GHCND:USC00416060	MORGAN MILL TX US	313.9	32.36667	-98.16667	19860821	9999	9999	0	0	0
GHCND:USC00416060	MORGAN MILL TX US	313.9	32.36667	-98.16667	19860822	9999	9999	0	0	0
GHCND:USC00416060	MORGAN MILL TX US	313.9	32.36667	-98.16667	19860823	9999	9999	0	0	0
GHCND:USC00416060	MORGAN MILL TX US	313.9	32.36667	-98.16667	19860824	9999	9999	0	0	0
GHCND:USC00416060	MORGAN MILL TX US	313.9	32.36667	-98.16667	19860825	9999	9999	33	0	0
GHCND:USC00416060	MORGAN MILL TX US	313.9	32.36667	-98.16667	19860826	9999	9999	0	0	0
GHCND:USC00416060	MORGAN MILL TX US	313.9	32.36667	-98.16667	19860827	9999	9999	0	0	0
GHCND:USC00416060	MORGAN MILL TX US	313.9	32.36667	-98.16667	19860828	9999	9999	0	0	0
GHCND:USC00416060	MORGAN MILL TX US	313.9	32.36667	-98.16667	19860829	9999	9999	0	0	0
GHCND:USC00416060	MORGAN MILL TX US	313.9	32.36667	-98.16667	19860830	9999	9999	0	0	0
GHCND:USC00416060	MORGAN MILL TX US	313.9	32.36667	-98.16667	19860831	9999	9999	0	0	0
GHCND:USC00416060	MORGAN MILL TX US	313.9	32.36667	-98.16667	19860901	9999	9999	152	0	0
GHCND:USC00416060	MORGAN MILL TX US	313.9	32.36667	-98.16667	19860902	9999	9999	389	0	0
GHCND:USC00416060	MORGAN MILL TX US	313.9	32.36667	-98.16667	19860903	9999	9999	84	0	0
GHCND:USC00416060	MORGAN MILL TX US	313.9	32.36667	-98.16667	19860904	9999	9999	25	0	0
GHCND:USC00416060	MORGAN MILL TX US	313.9	32.36667	-98.16667	19860905	9999	9999	0	0	0
GHCND:USC00416060	MORGAN MILL TX US	313.9	32.36667	-98.16667	19860906	9999	9999	38	0	0
GHCND:USC00416060	MORGAN MILL TX US	313.9	32.36667	-98.16667	19860907	9999	9999	0	0	0
GHCND:USC00416060	MORGAN MILL TX US	313.9	32.36667	-98.16667	19860908	9999	9999	185	0	0
GHCND:USC00416060	MORGAN MILL TX US	313.9	32.36667	-98.16667	19860909	9999	9999	0	0	0
GHCND:USC00416060	MORGAN MILL TX US	313.9	32.36667	-98.16667	19860910	9999	9999	0	0	0
GHCND:USC00416060	MORGAN MILL TX US	313.9	32.36667	-98.16667	19860911	9999	9999	0	0	0
GHCND:USC00416060	MORGAN MILL TX US	313.9	32.36667	-98.16667	19860912	9999	9999	0	0	0
GHCND:USC00416060	MORGAN MILL TX US	313.9	32.36667	-98.16667	19860913	9999	9999	0	0	0



STATION	STATION_NAME	ELEVATION	LATITUDE	LONGITUDE	DATE	DAPR	MDPR	PRCP	SNOW	SNWD
GHCND:USC00416060	MORGAN MILL TX US	313.9	32.36667	-98.16667	19860914	9999	9999	201	0	0
GHCND:USC00416060	MORGAN MILL TX US	313.9	32.36667	-98.16667	19860915	9999	9999	0	0	0
GHCND:USC00416060	MORGAN MILL TX US	313.9	32.36667	-98.16667	19860916	9999	9999	0	0	0
GHCND:USC00416060	MORGAN MILL TX US	313.9	32.36667	-98.16667	19860917	9999	9999	0	0	0
GHCND:USC00416060	MORGAN MILL TX US	313.9	32.36667	-98.16667	19860918	9999	9999	0	0	0
GHCND:USC00416060	MORGAN MILL TX US	313.9	32.36667	-98.16667	19860919	9999	9999	0	0	0
GHCND:USC00416060	MORGAN MILL TX US	313.9	32.36667	-98.16667	19860920	9999	9999	0	0	0
GHCND:USC00416060	MORGAN MILL TX US	313.9	32.36667	-98.16667	19860921	9999	9999	0	0	0
GHCND:USC00416060	MORGAN MILL TX US	313.9	32.36667	-98.16667	19860922	9999	9999	0	0	0
GHCND:USC00416060	MORGAN MILL TX US	313.9	32.36667	-98.16667	19860923	9999	9999	0	0	0
GHCND:USC00416060	MORGAN MILL TX US	313.9	32.36667	-98.16667	19860924	9999	9999	0	0	0
GHCND:USC00416060	MORGAN MILL TX US	313.9	32.36667	-98.16667	19860925	9999	9999	0	0	0
GHCND:USC00416060	MORGAN MILL TX US	313.9	32.36667	-98.16667	19860926	9999	9999	0	0	0
GHCND:USC00416060	MORGAN MILL TX US	313.9	32.36667	-98.16667	19860927	9999	9999	0	0	0
GHCND:USC00416060	MORGAN MILL TX US	313.9	32.36667	-98.16667	19860928	9999	9999	0	0	0
GHCND:USC00416060	MORGAN MILL TX US	313.9	32.36667	-98.16667	19860929	9999	9999	43	0	0
GHCND:USC00416060	MORGAN MILL TX US	313.9	32.36667	-98.16667	19860930	9999	9999	0	0	0
GHCND:USC00416060	MORGAN MILL TX US	313.9	32.36667	-98.16667	19861001	9999	9999	0	0	0
GHCND:USC00416060	MORGAN MILL TX US	313.9	32.36667	-98.16667	19861002	9999	9999	0	0	0
GHCND:USC00416060	MORGAN MILL TX US	313.9	32.36667	-98.16667	19861003	9999	9999	0	0	0
GHCND:USC00416060	MORGAN MILL TX US	313.9	32.36667	-98.16667	19861004	9999	9999	0	0	0
GHCND:USC00416060	MORGAN MILL TX US	313.9	32.36667	-98.16667	19861005	9999	9999	178	0	0
GHCND:USC00416060	MORGAN MILL TX US	313.9	32.36667	-98.16667	19861006	9999	9999	483	0	0
GHCND:USC00416060	MORGAN MILL TX US	313.9	32.36667	-98.16667	19861007	9999	9999	86	0	0
GHCND:USC00416060	MORGAN MILL TX US	313.9	32.36667	-98.16667	19861008	9999	9999	0	0	0
GHCND:USC00416060	MORGAN MILL TX US	313.9	32.36667	-98.16667	19861009	9999	9999	0	0	0
GHCND:USC00416060	MORGAN MILL TX US	313.9	32.36667	-98.16667	19861010	9999	9999	0	0	0
GHCND:USC00416060	MORGAN MILL TX US	313.9	32.36667	-98.16667	19861011	9999	9999	41	0	0
GHCND:USC00416060	MORGAN MILL TX US	313.9	32.36667	-98.16667	19861012	9999	9999	0	0	0
GHCND:USC00416060	MORGAN MILL TX US	313.9	32.36667	-98.16667	19861013	9999	9999	0	0	0
GHCND:USC00416060	MORGAN MILL TX US	313.9	32.36667	-98.16667	19861014	9999	9999	0	0	0
GHCND:USC00416060	MORGAN MILL TX US	313.9	32.36667	-98.16667	19861015	9999	9999	0	0	0
GHCND:USC00416060	MORGAN MILL TX US	313.9	32.36667	-98.16667	19861016	9999	9999	0	0	0
GHCND:USC00416060	MORGAN MILL TX US	313.9	32.36667	-98.16667	19861017	9999	9999	0	0	0
GHCND:USC00416060	MORGAN MILL TX US	313.9	32.36667	-98.16667	19861018	9999	9999	0	0	0
GHCND:USC00416060	MORGAN MILL TX US	313.9	32.36667	-98.16667	19861019	9999	9999	0	0	0
GHCND:USC00416060	MORGAN MILL TX US	313.9	32.36667	-98.16667	19861020	9999	9999	0	0	0
GHCND:USC00416060	MORGAN MILL TX US	313.9	32.36667	-98.16667	19861021	9999	9999	0	0	0
GHCND:USC00416060	MORGAN MILL TX US	313.9	32.36667	-98.16667	19861022	9999	9999	25	0	0
GHCND:USC00416060	MORGAN MILL TX US	313.9	32.36667	-98.16667	19861023	9999	9999	0	0	0
GHCND:USC00416060	MORGAN MILL TX US	313.9	32.36667	-98.16667	19861024	9999	9999	25	0	0



STATION	STATION_NAME	ELEVATION	LATITUDE	LONGITUDE	DATE	DAPR	MDPR	PRCP	SNOW	SNWD
GHCND:USC00416060	MORGAN MILL TX US	313.9	32.36667	-98.16667	19861205	9999	9999	0	0	0
GHCND:USC00416060	MORGAN MILL TX US	313.9	32.36667	-98.16667	19861206	9999	9999	0	0	0
GHCND:USC00416060	MORGAN MILL TX US	313.9	32.36667	-98.16667	19861207	9999	9999	140	0	0
GHCND:USC00416060	MORGAN MILL TX US	313.9	32.36667	-98.16667	19861208	9999	9999	25	0	0
GHCND:USC00416060	MORGAN MILL TX US	313.9	32.36667	-98.16667	19861209	9999	9999	0	0	0
GHCND:USC00416060	MORGAN MILL TX US	313.9	32.36667	-98.16667	19861210	9999	9999	0	0	0
GHCND:USC00416060	MORGAN MILL TX US	313.9	32.36667	-98.16667	19861211	9999	9999	0	0	0
GHCND:USC00416060	MORGAN MILL TX US	313.9	32.36667	-98.16667	19861212	9999	9999	152	0	0
GHCND:USC00416060	MORGAN MILL TX US	313.9	32.36667	-98.16667	19861213	9999	9999	0	0	0
GHCND:USC00416060	MORGAN MILL TX US	313.9	32.36667	-98.16667	19861214	9999	9999	25	0	0
GHCND:USC00416060	MORGAN MILL TX US	313.9	32.36667	-98.16667	19861215	9999	9999	51	0	0
GHCND:USC00416060	MORGAN MILL TX US	313.9	32.36667	-98.16667	19861216	9999	9999	38	0	0
GHCND:USC00416060	MORGAN MILL TX US	313.9	32.36667	-98.16667	19861217	9999	9999	0	0	0
GHCND:USC00416060	MORGAN MILL TX US	313.9	32.36667	-98.16667	19861218	9999	9999	272	0	0
GHCND:USC00416060	MORGAN MILL TX US	313.9	32.36667	-98.16667	19861219	9999	9999	0	0	0
GHCND:USC00416060	MORGAN MILL TX US	313.9	32.36667	-98.16667	19861220	9999	9999	0	0	0
GHCND:USC00416060	MORGAN MILL TX US	313.9	32.36667	-98.16667	19861221	9999	9999	0	0	0
GHCND:USC00416060	MORGAN MILL TX US	313.9	32.36667	-98.16667	19861222	9999	9999	76	0	0
GHCND:USC00416060	MORGAN MILL TX US	313.9	32.36667	-98.16667	19861223	9999	9999	8	0	0
GHCND:USC00416060	MORGAN MILL TX US	313.9	32.36667	-98.16667	19861224	9999	9999	0	0	0
GHCND:USC00416060	MORGAN MILL TX US	313.9	32.36667	-98.16667	19861225	9999	9999	0	0	0
GHCND:USC00416060	MORGAN MILL TX US	313.9	32.36667	-98.16667	19861226	9999	9999	0	0	0
GHCND:USC00416060	MORGAN MILL TX US	313.9	32.36667	-98.16667	19861227	9999	9999	0	0	0
GHCND:USC00416060	MORGAN MILL TX US	313.9	32.36667	-98.16667	19861228	9999	9999	0	0	0
GHCND:USC00416060	MORGAN MILL TX US	313.9	32.36667	-98.16667	19861229	9999	9999	0	0	0
GHCND:USC00416060	MORGAN MILL TX US	313.9	32.36667	-98.16667	19861230	9999	9999	0	0	0
GHCND:USC00416060	MORGAN MILL TX US	313.9	32.36667	-98.16667	19861231	9999	9999	0	0	0
GHCND:USC00416060	MORGAN MILL TX US	313.9	32.36667	-98.16667	19870101	9999	9999	0	0	0
GHCND:USC00416060	MORGAN MILL TX US	313.9	32.36667	-98.16667	19870102	9999	9999	0	0	0
GHCND:USC00416060	MORGAN MILL TX US	313.9	32.36667	-98.16667	19870103	9999	9999	0	0	0
GHCND:USC00416060	MORGAN MILL TX US	313.9	32.36667	-98.16667	19870104	9999	9999	0	0	0
GHCND:USC00416060	MORGAN MILL TX US	313.9	32.36667	-98.16667	19870105	9999	9999	0	0	0
GHCND:USC00416060	MORGAN MILL TX US	313.9	32.36667	-98.16667	19870106	9999	9999	0	0	0
GHCND:USC00416060	MORGAN MILL TX US	313.9	32.36667	-98.16667	19870107	9999	9999	0	0	0
GHCND:USC00416060	MORGAN MILL TX US	313.9	32.36667	-98.16667	19870108	9999	9999	0	0	0
GHCND:USC00416060	MORGAN MILL TX US	313.9	32.36667	-98.16667	19870109	9999	9999	254	0	0
GHCND:USC00416060	MORGAN MILL TX US	313.9	32.36667	-98.16667	19870110	9999	9999	0	0	0
GHCND:USC00416060	MORGAN MILL TX US	313.9	32.36667	-98.16667	19870111	9999	9999	0	0	0
GHCND:USC00416060	MORGAN MILL TX US	313.9	32.36667	-98.16667	19870112	9999	9999	0	0	0
GHCND:USC00416060	MORGAN MILL TX US	313.9	32.36667	-98.16667	19870113	9999	9999	0	0	0
GHCND:USC00416060	MORGAN MILL TX US	313.9	32.36667	-98.16667	19870114	9999	9999	0	0	0







STATION	STATION_NAME	ELEVATION	LATITUDE	LONGITUDE	DATE	DAPR	MDPR	PRCP	SNOW	SNWD
GHCND:USC00416060	MORGAN MILL TX US	313.9	32.36667	-98.16667	19870518	9999	9999	0	0	0
GHCND:USC00416060	MORGAN MILL TX US	313.9	32.36667	-98.16667	19870519	9999	9999	0	0	0
GHCND:USC00416060	MORGAN MILL TX US	313.9	32.36667	-98.16667	19870520	9999	9999	104	0	0
GHCND:USC00416060	MORGAN MILL TX US	313.9	32.36667	-98.16667	19870521	9999	9999	15	0	0
GHCND:USC00416060	MORGAN MILL TX US	313.9	32.36667	-98.16667	19870522	9999	9999	0	0	0
GHCND:USC00416060	MORGAN MILL TX US	313.9	32.36667	-98.16667	19870523	9999	9999	0	0	0
GHCND:USC00416060	MORGAN MILL TX US	313.9	32.36667	-98.16667	19870524	9999	9999	881	0	0
GHCND:USC00416060	MORGAN MILL TX US	313.9	32.36667	-98.16667	19870525	9999	9999	0	0	0
GHCND:USC00416060	MORGAN MILL TX US	313.9	32.36667	-98.16667	19870526	9999	9999	0	0	0
GHCND:USC00416060	MORGAN MILL TX US	313.9	32.36667	-98.16667	19870527	9999	9999	0	0	0
GHCND:USC00416060	MORGAN MILL TX US	313.9	32.36667	-98.16667	19870528	9999	9999	36	0	0
GHCND:USC00416060	MORGAN MILL TX US	313.9	32.36667	-98.16667	19870529	9999	9999	610	0	0
GHCND:USC00416060	MORGAN MILL TX US	313.9	32.36667	-98.16667	19870530	9999	9999	0	0	0
GHCND:USC00416060	MORGAN MILL TX US	313.9	32.36667	-98.16667	19870531	9999	9999	3	0	0
GHCND:USC00416060	MORGAN MILL TX US	313.9	32.36667	-98.16667	19870601	9999	9999	0	0	0
GHCND:USC00416060	MORGAN MILL TX US	313.9	32.36667	-98.16667	19870602	9999	9999	0	0	0
GHCND:USC00416060	MORGAN MILL TX US	313.9	32.36667	-98.16667	19870603	9999	9999	38	0	0
GHCND:USC00416060	MORGAN MILL TX US	313.9	32.36667	-98.16667	19870604	9999	9999	53	0	0
GHCND:USC00416060	MORGAN MILL TX US	313.9	32.36667	-98.16667	19870605	9999	9999	0	0	0
GHCND:USC00416060	MORGAN MILL TX US	313.9	32.36667	-98.16667	19870606	9999	9999	0	0	0
GHCND:USC00416060	MORGAN MILL TX US	313.9	32.36667	-98.16667	19870607	9999	9999	0	0	0
GHCND:USC00416060	MORGAN MILL TX US	313.9	32.36667	-98.16667	19870608	9999	9999	0	0	0
GHCND:USC00416060	MORGAN MILL TX US	313.9	32.36667	-98.16667	19870609	9999	9999	56	0	0
GHCND:USC00416060	MORGAN MILL TX US	313.9	32.36667	-98.16667	19870610	9999	9999	279	0	0
GHCND:USC00416060	MORGAN MILL TX US	313.9	32.36667	-98.16667	19870611	9999	9999	74	0	0
GHCND:USC00416060	MORGAN MILL TX US	313.9	32.36667	-98.16667	19870612	9999	9999	30	0	0
GHCND:USC00416060	MORGAN MILL TX US	313.9	32.36667	-98.16667	19870613	9999	9999	183	0	0
GHCND:USC00416060	MORGAN MILL TX US	313.9	32.36667	-98.16667	19870614	9999	9999	0	0	0
GHCND:USC00416060	MORGAN MILL TX US	313.9	32.36667	-98.16667	19870615	9999	9999	0	0	0
GHCND:USC00416060	MORGAN MILL TX US	313.9	32.36667	-98.16667	19870616	9999	9999	0	0	0
GHCND:USC00416060	MORGAN MILL TX US	313.9	32.36667	-98.16667	19870617	9999	9999	0	0	0
GHCND:USC00416060	MORGAN MILL TX US	313.9	32.36667	-98.16667	19870618	9999	9999	140	0	0
GHCND:USC00416060	MORGAN MILL TX US	313.9	32.36667	-98.16667	19870619	9999	9999	0	0	0
GHCND:USC00416060	MORGAN MILL TX US	313.9	32.36667	-98.16667	19870620	9999	9999	107	0	0
GHCND:USC00416060	MORGAN MILL TX US	313.9	32.36667	-98.16667	19870621	9999	9999	0	0	0
GHCND:USC00416060	MORGAN MILL TX US	313.9	32.36667	-98.16667	19870622	9999	9999	0	0	0
GHCND:USC00416060	MORGAN MILL TX US	313.9	32.36667	-98.16667	19870623	9999	9999	0	0	0
GHCND:USC00416060	MORGAN MILL TX US	313.9	32.36667	-98.16667	19870624	9999	9999	0	0	0
GHCND:USC00416060	MORGAN MILL TX US	313.9	32.36667	-98.16667	19870625	9999	9999	0	0	0
GHCND:USC00416060	MORGAN MILL TX US	313.9	32.36667	-98.16667	19870626	9999	9999	0	0	0
GHCND:USC00416060	MORGAN MILL TX US	313.9	32.36667	-98.16667	19870627	9999	9999	0	0	0











STATION	STATION_NAME	ELEVATION	LATITUDE	LONGITUDE	DATE	DAPR	MDPR	PRCP	SNOW	SNWD
GHCND:USC00416060	MORGAN MILL TX US	313.9	32.36667	-98.16667	19871209	9999	9999	0	0	0
GHCND:USC00416060	MORGAN MILL TX US	313.9	32.36667	-98.16667	19871210	9999	9999	0	0	0
GHCND:USC00416060	MORGAN MILL TX US	313.9	32.36667	-98.16667	19871211	9999	9999	0	0	0
GHCND:USC00416060	MORGAN MILL TX US	313.9	32.36667	-98.16667	19871212	9999	9999	0	0	0
GHCND:USC00416060	MORGAN MILL TX US	313.9	32.36667	-98.16667	19871213	9999	9999	10	0	0
GHCND:USC00416060	MORGAN MILL TX US	313.9	32.36667	-98.16667	19871214	9999	9999	28	0	0
GHCND:USC00416060	MORGAN MILL TX US	313.9	32.36667	-98.16667	19871215	9999	9999	10	0	0
GHCND:USC00416060	MORGAN MILL TX US	313.9	32.36667	-98.16667	19871216	9999	9999	0	0	0
GHCND:USC00416060	MORGAN MILL TX US	313.9	32.36667	-98.16667	19871217	9999	9999	0	0	0
GHCND:USC00416060	MORGAN MILL TX US	313.9	32.36667	-98.16667	19871218	9999	9999	0	0	0
GHCND:USC00416060	MORGAN MILL TX US	313.9	32.36667	-98.16667	19871219	9999	9999	188	0	0
GHCND:USC00416060	MORGAN MILL TX US	313.9	32.36667	-98.16667	19871220	9999	9999	76	0	0
GHCND:USC00416060	MORGAN MILL TX US	313.9	32.36667	-98.16667	19871221	9999	9999	0	0	0
GHCND:USC00416060	MORGAN MILL TX US	313.9	32.36667	-98.16667	19871222	9999	9999	0	0	0
GHCND:USC00416060	MORGAN MILL TX US	313.9	32.36667	-98.16667	19871223	9999	9999	0	0	0
GHCND:USC00416060	MORGAN MILL TX US	313.9	32.36667	-98.16667	19871224	9999	9999	0	0	0
GHCND:USC00416060	MORGAN MILL TX US	313.9	32.36667	-98.16667	19871225	9999	9999	51	0	0
GHCND:USC00416060	MORGAN MILL TX US	313.9	32.36667	-98.16667	19871226	9999	9999	140	0	0
GHCND:USC00416060	MORGAN MILL TX US	313.9	32.36667	-98.16667	19871227	9999	9999	0	0	0
GHCND:USC00416060	MORGAN MILL TX US	313.9	32.36667	-98.16667	19871228	9999	9999	0	0	0
GHCND:USC00416060	MORGAN MILL TX US	313.9	32.36667	-98.16667	19871229	9999	9999	0	0	0
GHCND:USC00416060	MORGAN MILL TX US	313.9	32.36667	-98.16667	19871230	9999	9999	0	0	0
GHCND:USC00416060	MORGAN MILL TX US	313.9	32.36667	-98.16667	19871231	9999	9999	0	0	0
GHCND:USC00416060	MORGAN MILL TX US	313.9	32.36667	-98.16667	19880101	9999	9999	0	0	0
GHCND:USC00416060	MORGAN MILL TX US	313.9	32.36667	-98.16667	19880102	9999	9999	0	0	0
GHCND:USC00416060	MORGAN MILL TX US	313.9	32.36667	-98.16667	19880103	9999	9999	0	0	0
GHCND:USC00416060	MORGAN MILL TX US	313.9	32.36667	-98.16667	19880104	9999	9999	0	0	0
GHCND:USC00416060	MORGAN MILL TX US	313.9	32.36667	-98.16667	19880105	9999	9999	0	0	0
GHCND:USC00416060	MORGAN MILL TX US	313.9	32.36667	-98.16667	19880106	9999	9999	0	0	0
GHCND:USC00416060	MORGAN MILL TX US	313.9	32.36667	-98.16667	19880107	9999	9999	635	9999	9999
GHCND:USC00416060	MORGAN MILL TX US	313.9	32.36667	-98.16667	19880108	9999	9999	0	0	9999
GHCND:USC00416060	MORGAN MILL TX US	313.9	32.36667	-98.16667	19880109	9999	9999	0	0	9999
GHCND:USC00416060	MORGAN MILL TX US	313.9	32.36667	-98.16667	19880110	9999	9999	0	0	9999
GHCND:USC00416060	MORGAN MILL TX US	313.9	32.36667	-98.16667	19880111	9999	9999	0	0	0
GHCND:USC00416060	MORGAN MILL TX US	313.9	32.36667	-98.16667	19880112	9999	9999	0	0	0
GHCND:USC00416060	MORGAN MILL TX US	313.9	32.36667	-98.16667	19880113	9999	9999	0	0	0
GHCND:USC00416060	MORGAN MILL TX US	313.9	32.36667	-98.16667	19880114	9999	9999	0	0	0
GHCND:USC00416060	MORGAN MILL TX US	313.9	32.36667	-98.16667	19880115	9999	9999	0	0	0
GHCND:USC00416060	MORGAN MILL TX US	313.9	32.36667	-98.16667	19880116	9999	9999	0	0	0
GHCND:USC00416060	MORGAN MILL TX US	313.9	32.36667	-98.16667	19880117	9999	9999	0	0	0
GHCND:USC00416060	MORGAN MILL TX US	313.9	32.36667	-98.16667	19880118	9999	9999	0	0	0





STATION	STATION_NAME	ELEVATION	LATITUDE	LONGITUDE	DATE	DAPR	MDPR	PRCP	SNOW	SNWD
GHCND:USC00416060	MORGAN MILL TX US	313.9	32.36667	-98.16667	19880410	9999	9999	25	0	0
GHCND:USC00416060	MORGAN MILL TX US	313.9	32.36667	-98.16667	19880411	9999	9999	0	0	0
GHCND:USC00416060	MORGAN MILL TX US	313.9	32.36667	-98.16667	19880412	9999	9999	0	0	0
GHCND:USC00416060	MORGAN MILL TX US	313.9	32.36667	-98.16667	19880413	9999	9999	0	0	0
GHCND:USC00416060	MORGAN MILL TX US	313.9	32.36667	-98.16667	19880414	9999	9999	0	0	0
GHCND:USC00416060	MORGAN MILL TX US	313.9	32.36667	-98.16667	19880415	9999	9999	0	0	0
GHCND:USC00416060	MORGAN MILL TX US	313.9	32.36667	-98.16667	19880416	9999	9999	0	0	0
GHCND:USC00416060	MORGAN MILL TX US	313.9	32.36667	-98.16667	19880417	9999	9999	0	0	0
GHCND:USC00416060	MORGAN MILL TX US	313.9	32.36667	-98.16667	19880418	9999	9999	135	0	0
GHCND:USC00416060	MORGAN MILL TX US	313.9	32.36667	-98.16667	19880419	9999	9999	0	0	0
GHCND:USC00416060	MORGAN MILL TX US	313.9	32.36667	-98.16667	19880420	9999	9999	0	0	0
GHCND:USC00416060	MORGAN MILL TX US	313.9	32.36667	-98.16667	19880421	9999	9999	0	0	0
GHCND:USC00416060	MORGAN MILL TX US	313.9	32.36667	-98.16667	19880422	9999	9999	0	0	0
GHCND:USC00416060	MORGAN MILL TX US	313.9	32.36667	-98.16667	19880423	9999	9999	18	0	0
GHCND:USC00416060	MORGAN MILL TX US	313.9	32.36667	-98.16667	19880424	9999	9999	0	0	0
GHCND:USC00416060	MORGAN MILL TX US	313.9	32.36667	-98.16667	19880425	9999	9999	20	0	0
GHCND:USC00416060	MORGAN MILL TX US	313.9	32.36667	-98.16667	19880426	9999	9999	0	0	0
GHCND:USC00416060	MORGAN MILL TX US	313.9	32.36667	-98.16667	19880427	9999	9999	0	0	0
GHCND:USC00416060	MORGAN MILL TX US	313.9	32.36667	-98.16667	19880428	9999	9999	0	0	0
GHCND:USC00416060	MORGAN MILL TX US	313.9	32.36667	-98.16667	19880429	9999	9999	0	0	0
GHCND:USC00416060	MORGAN MILL TX US	313.9	32.36667	-98.16667	19880430	9999	9999	241	0	0
GHCND:USC00416060	MORGAN MILL TX US	313.9	32.36667	-98.16667	19880501	9999	9999	8	0	0
GHCND:USC00416060	MORGAN MILL TX US	313.9	32.36667	-98.16667	19880502	9999	9999	0	0	0
GHCND:USC00416060	MORGAN MILL TX US	313.9	32.36667	-98.16667	19880503	9999	9999	0	0	0
GHCND:USC00416060	MORGAN MILL TX US	313.9	32.36667	-98.16667	19880504	9999	9999	0	0	0
GHCND:USC00416060	MORGAN MILL TX US	313.9	32.36667	-98.16667	19880505	9999	9999	0	0	0
GHCND:USC00416060	MORGAN MILL TX US	313.9	32.36667	-98.16667	19880506	9999	9999	0	0	0
GHCND:USC00416060	MORGAN MILL TX US	313.9	32.36667	-98.16667	19880507	9999	9999	0	0	0
GHCND:USC00416060	MORGAN MILL TX US	313.9	32.36667	-98.16667	19880508	9999	9999	0	0	0
GHCND:USC00416060	MORGAN MILL TX US	313.9	32.36667	-98.16667	19880509	9999	9999	0	0	0
GHCND:USC00416060	MORGAN MILL TX US	313.9	32.36667	-98.16667	19880510	9999	9999	0	0	0
GHCND:USC00416060	MORGAN MILL TX US	313.9	32.36667	-98.16667	19880511	9999	9999	0	0	0
GHCND:USC00416060	MORGAN MILL TX US	313.9	32.36667	-98.16667	19880512	9999	9999	0	0	0
GHCND:USC00416060	MORGAN MILL TX US	313.9	32.36667	-98.16667	19880513	9999	9999	0	0	0
GHCND:USC00416060	MORGAN MILL TX US	313.9	32.36667	-98.16667	19880514	9999	9999	0	0	0
GHCND:USC00416060	MORGAN MILL TX US	313.9	32.36667	-98.16667	19880515	9999	9999	0	0	0
GHCND:USC00416060	MORGAN MILL TX US	313.9	32.36667	-98.16667	19880516	9999	9999	43	0	0
GHCND:USC00416060	MORGAN MILL TX US	313.9	32.36667	-98.16667	19880517	9999	9999	0	0	0
GHCND:USC00416060	MORGAN MILL TX US	313.9	32.36667	-98.16667	19880518	9999	9999	0	0	0
GHCND:USC00416060	MORGAN MILL TX US	313.9	32.36667	-98.16667	19880519	9999	9999	0	0	0
GHCND:USC00416060	MORGAN MILL TX US	313.9	32.36667	-98.16667	19880520	9999	9999	86	0	0









STATION	STATION_NAME	ELEVATION	LATITUDE	LONGITUDE	DATE	DAPR	MDPR	PRCP	SNOW	SNWD
GHCND:USC00416060	MORGAN MILL TX US	313.9	32.36667	-98.16667	19880921	9999	9999	0	0	0
GHCND:USC00416060	MORGAN MILL TX US	313.9	32.36667	-98.16667	19880922	9999	9999	0	0	0
GHCND:USC00416060	MORGAN MILL TX US	313.9	32.36667	-98.16667	19880923	9999	9999	0	0	0
GHCND:USC00416060	MORGAN MILL TX US	313.9	32.36667	-98.16667	19880924	9999	9999	0	0	0
GHCND:USC00416060	MORGAN MILL TX US	313.9	32.36667	-98.16667	19880925	9999	9999	0	0	0
GHCND:USC00416060	MORGAN MILL TX US	313.9	32.36667	-98.16667	19880926	9999	9999	0	0	0
GHCND:USC00416060	MORGAN MILL TX US	313.9	32.36667	-98.16667	19880927	9999	9999	0	0	0
GHCND:USC00416060	MORGAN MILL TX US	313.9	32.36667	-98.16667	19880928	9999	9999	0	0	0
GHCND:USC00416060	MORGAN MILL TX US	313.9	32.36667	-98.16667	19880929	9999	9999	584	0	0
GHCND:USC00416060	MORGAN MILL TX US	313.9	32.36667	-98.16667	19880930	9999	9999	0	0	0
GHCND:USC00416060	MORGAN MILL TX US	313.9	32.36667	-98.16667	19881001	9999	9999	25	0	0
GHCND:USC00416060	MORGAN MILL TX US	313.9	32.36667	-98.16667	19881002	9999	9999	0	0	0
GHCND:USC00416060	MORGAN MILL TX US	313.9	32.36667	-98.16667	19881003	9999	9999	0	0	0
GHCND:USC00416060	MORGAN MILL TX US	313.9	32.36667	-98.16667	19881004	9999	9999	0	0	0
GHCND:USC00416060	MORGAN MILL TX US	313.9	32.36667	-98.16667	19881005	9999	9999	0	0	0
GHCND:USC00416060	MORGAN MILL TX US	313.9	32.36667	-98.16667	19881006	9999	9999	0	0	0
GHCND:USC00416060	MORGAN MILL TX US	313.9	32.36667	-98.16667	19881007	9999	9999	0	0	0
GHCND:USC00416060	MORGAN MILL TX US	313.9	32.36667	-98.16667	19881008	9999	9999	0	0	0
GHCND:USC00416060	MORGAN MILL TX US	313.9	32.36667	-98.16667	19881009	9999	9999	0	0	0
GHCND:USC00416060	MORGAN MILL TX US	313.9	32.36667	-98.16667	19881010	9999	9999	0	0	0
GHCND:USC00416060	MORGAN MILL TX US	313.9	32.36667	-98.16667	19881011	9999	9999	0	0	0
GHCND:USC00416060	MORGAN MILL TX US	313.9	32.36667	-98.16667	19881012	9999	9999	0	0	0
GHCND:USC00416060	MORGAN MILL TX US	313.9	32.36667	-98.16667	19881013	9999	9999	0	0	0
GHCND:USC00416060	MORGAN MILL TX US	313.9	32.36667	-98.16667	19881014	9999	9999	0	0	0
GHCND:USC00416060	MORGAN MILL TX US	313.9	32.36667	-98.16667	19881015	9999	9999	0	0	0
GHCND:USC00416060	MORGAN MILL TX US	313.9	32.36667	-98.16667	19881016	9999	9999	0	0	0
GHCND:USC00416060	MORGAN MILL TX US	313.9	32.36667	-98.16667	19881017	9999	9999	0	0	0
GHCND:USC00416060	MORGAN MILL TX US	313.9	32.36667	-98.16667	19881018	9999	9999	0	0	0
GHCND:USC00416060	MORGAN MILL TX US	313.9	32.36667	-98.16667	19881019	9999	9999	0	0	0
GHCND:USC00416060	MORGAN MILL TX US	313.9	32.36667	-98.16667	19881020	9999	9999	0	0	0
GHCND:USC00416060	MORGAN MILL TX US	313.9	32.36667	-98.16667	19881021	9999	9999	0	0	0
GHCND:USC00416060	MORGAN MILL TX US	313.9	32.36667	-98.16667	19881022	9999	9999	0	0	0
GHCND:USC00416060	MORGAN MILL TX US	313.9	32.36667	-98.16667	19881023	9999	9999	0	0	0
GHCND:USC00416060	MORGAN MILL TX US	313.9	32.36667	-98.16667	19881024	9999	9999	0	0	0
GHCND:USC00416060	MORGAN MILL TX US	313.9	32.36667	-98.16667	19881025	9999	9999	0	0	0
GHCND:USC00416060	MORGAN MILL TX US	313.9	32.36667	-98.16667	19881026	9999	9999	89	0	0
GHCND:USC00416060	MORGAN MILL TX US	313.9	32.36667	-98.16667	19881027	9999	9999	0	0	0
GHCND:USC00416060	MORGAN MILL TX US	313.9	32.36667	-98.16667	19881028	9999	9999	0	0	0
GHCND:USC00416060	MORGAN MILL TX US	313.9	32.36667	-98.16667	19881029	9999	9999	0	0	0
GHCND:USC00416060	MORGAN MILL TX US	313.9	32.36667	-98.16667	19881030	9999	9999	18	0	0
GHCND:USC00416060	MORGAN MILL TX US	313.9	32.36667	-98.16667	19881031	9999	9999	0	0	0



STATION	STATION_NAME	ELEVATION	LATITUDE	LONGITUDE	DATE	DAPR	MDPR	PRCP	SNOW	SNWD
GHCND:USC00416060	MORGAN MILL TX US	313.9	32.36667	-98.16667	19881212	9999	9999	0	0	0
GHCND:USC00416060	MORGAN MILL TX US	313.9	32.36667	-98.16667	19881213	9999	9999	0	0	0
GHCND:USC00416060	MORGAN MILL TX US	313.9	32.36667	-98.16667	19881214	9999	9999	0	0	0
GHCND:USC00416060	MORGAN MILL TX US	313.9	32.36667	-98.16667	19881215	9999	9999	0	0	0
GHCND:USC00416060	MORGAN MILL TX US	313.9	32.36667	-98.16667	19881216	9999	9999	0	0	0
GHCND:USC00416060	MORGAN MILL TX US	313.9	32.36667	-98.16667	19881217	9999	9999	0	0	0
GHCND:USC00416060	MORGAN MILL TX US	313.9	32.36667	-98.16667	19881218	9999	9999	0	0	0
GHCND:USC00416060	MORGAN MILL TX US	313.9	32.36667	-98.16667	19881219	9999	9999	0	0	0
GHCND:USC00416060	MORGAN MILL TX US	313.9	32.36667	-98.16667	19881220	9999	9999	0	0	0
GHCND:USC00416060	MORGAN MILL TX US	313.9	32.36667	-98.16667	19881221	9999	9999	0	0	0
GHCND:USC00416060	MORGAN MILL TX US	313.9	32.36667	-98.16667	19881222	9999	9999	0	0	0
GHCND:USC00416060	MORGAN MILL TX US	313.9	32.36667	-98.16667	19881223	9999	9999	64	0	0
GHCND:USC00416060	MORGAN MILL TX US	313.9	32.36667	-98.16667	19881224	9999	9999	0	0	0
GHCND:USC00416060	MORGAN MILL TX US	313.9	32.36667	-98.16667	19881225	9999	9999	0	0	0
GHCND:USC00416060	MORGAN MILL TX US	313.9	32.36667	-98.16667	19881226	9999	9999	0	0	0
GHCND:USC00416060	MORGAN MILL TX US	313.9	32.36667	-98.16667	19881227	9999	9999	0	0	0
GHCND:USC00416060	MORGAN MILL TX US	313.9	32.36667	-98.16667	19881228	9999	9999	25	0	0
GHCND:USC00416060	MORGAN MILL TX US	313.9	32.36667	-98.16667	19881229	9999	9999	0	0	0
GHCND:USC00416060	MORGAN MILL TX US	313.9	32.36667	-98.16667	19881230	9999	9999	23	0	0
GHCND:USC00416060	MORGAN MILL TX US	313.9	32.36667	-98.16667	19881231	9999	9999	25	0	0
GHCND:USC00416060	MORGAN MILL TX US	313.9	32.36667	-98.16667	19890101	9999	9999	0	0	0
GHCND:USC00416060	MORGAN MILL TX US	313.9	32.36667	-98.16667	19890102	9999	9999	0	0	0
GHCND:USC00416060	MORGAN MILL TX US	313.9	32.36667	-98.16667	19890103	9999	9999	0	0	0
GHCND:USC00416060	MORGAN MILL TX US	313.9	32.36667	-98.16667	19890104	9999	9999	0	0	0
GHCND:USC00416060	MORGAN MILL TX US	313.9	32.36667	-98.16667	19890105	9999	9999	13	0	0
GHCND:USC00416060	MORGAN MILL TX US	313.9	32.36667	-98.16667	19890106	9999	9999	0	0	0
GHCND:USC00416060	MORGAN MILL TX US	313.9	32.36667	-98.16667	19890107	9999	9999	0	0	0
GHCND:USC00416060	MORGAN MILL TX US	313.9	32.36667	-98.16667	19890108	9999	9999	0	0	0
GHCND:USC00416060	MORGAN MILL TX US	313.9	32.36667	-98.16667	19890109	9999	9999	0	0	0
GHCND:USC00416060	MORGAN MILL TX US	313.9	32.36667	-98.16667	19890110	9999	9999	0	0	0
GHCND:USC00416060	MORGAN MILL TX US	313.9	32.36667	-98.16667	19890111	9999	9999	0	0	0
GHCND:USC00416060	MORGAN MILL TX US	313.9	32.36667	-98.16667	19890112	9999	9999	0	0	0
GHCND:USC00416060	MORGAN MILL TX US	313.9	32.36667	-98.16667	19890113	9999	9999	183	0	0
GHCND:USC00416060	MORGAN MILL TX US	313.9	32.36667	-98.16667	19890114	9999	9999	89	0	0
GHCND:USC00416060	MORGAN MILL TX US	313.9	32.36667	-98.16667	19890115	9999	9999	0	0	0
GHCND:USC00416060	MORGAN MILL TX US	313.9	32.36667	-98.16667	19890116	9999	9999	0	0	0
GHCND:USC00416060	MORGAN MILL TX US	313.9	32.36667	-98.16667	19890117	9999	9999	0	0	0
GHCND:USC00416060	MORGAN MILL TX US	313.9	32.36667	-98.16667	19890118	9999	9999	0	0	0
GHCND:USC00416060	MORGAN MILL TX US	313.9	32.36667	-98.16667	19890119	9999	9999	0	0	0
GHCND:USC00416060	MORGAN MILL TX US	313.9	32.36667	-98.16667	19890120	9999	9999	0	0	0
GHCND:USC00416060	MORGAN MILL TX US	313.9	32.36667	-98.16667	19890121	9999	9999	0	0	0

STATION	STATION_NAME	ELEVATION	LATITUDE	LONGITUDE	DATE	DAPR	MDPR	PRCP	SNOW	SNWD
GHCND:USC00416060	MORGAN MILL TX US	313.9	32.36667	-98.16667	19890122	9999	9999	0	0	0
GHCND:USC00416060	MORGAN MILL TX US	313.9	32.36667	-98.16667	19890123	9999	9999	0	0	0
GHCND:USC00416060	MORGAN MILL TX US	313.9	32.36667	-98.16667	19890124	9999	9999	0	0	0
GHCND:USC00416060	MORGAN MILL TX US	313.9	32.36667	-98.16667	19890125	9999	9999	0	0	0
GHCND:USC00416060	MORGAN MILL TX US	313.9	32.36667	-98.16667	19890126	9999	9999	71	0	0
GHCND:USC00416060	MORGAN MILL TX US	313.9	32.36667	-98.16667	19890127	9999	9999	0	0	0
GHCND:USC00416060	MORGAN MILL TX US	313.9	32.36667	-98.16667	19890128	9999	9999	287	0	0
GHCND:USC00416060	MORGAN MILL TX US	313.9	32.36667	-98.16667	19890129	9999	9999	25	0	0
GHCND:USC00416060	MORGAN MILL TX US	313.9	32.36667	-98.16667	19890130	9999	9999	0	0	0
GHCND:USC00416060	MORGAN MILL TX US	313.9	32.36667	-98.16667	19890131	9999	9999	0	0	0
GHCND:USC00416060	MORGAN MILL TX US	313.9	32.36667	-98.16667	19890201	9999	9999	0	0	0
GHCND:USC00416060	MORGAN MILL TX US	313.9	32.36667	-98.16667	19890202	9999	9999	0	0	0
GHCND:USC00416060	MORGAN MILL TX US	313.9	32.36667	-98.16667	19890203	9999	9999	76	9999	9999
GHCND:USC00416060	MORGAN MILL TX US	313.9	32.36667	-98.16667	19890204	9999	9999	0	0	9999
GHCND:USC00416060	MORGAN MILL TX US	313.9	32.36667	-98.16667	19890205	9999	9999	0	0	9999
GHCND:USC00416060	MORGAN MILL TX US	313.9	32.36667	-98.16667	19890206	9999	9999	0	0	0
GHCND:USC00416060	MORGAN MILL TX US	313.9	32.36667	-98.16667	19890207	9999	9999	0	0	0
GHCND:USC00416060	MORGAN MILL TX US	313.9	32.36667	-98.16667	19890208	9999	9999	0	0	0
GHCND:USC00416060	MORGAN MILL TX US	313.9	32.36667	-98.16667	19890209	9999	9999	0	0	0
GHCND:USC00416060	MORGAN MILL TX US	313.9	32.36667	-98.16667	19890210	9999	9999	0	0	0
GHCND:USC00416060	MORGAN MILL TX US	313.9	32.36667	-98.16667	19890211	9999	9999	0	0	0
GHCND:USC00416060	MORGAN MILL TX US	313.9	32.36667	-98.16667	19890212	9999	9999	0	0	0
GHCND:USC00416060	MORGAN MILL TX US	313.9	32.36667	-98.16667	19890213	9999	9999	25	0	0
GHCND:USC00416060	MORGAN MILL TX US	313.9	32.36667	-98.16667	19890214	9999	9999	0	0	0
GHCND:USC00416060	MORGAN MILL TX US	313.9	32.36667	-98.16667	19890215	9999	9999	401	0	0
GHCND:USC00416060	MORGAN MILL TX US	313.9	32.36667	-98.16667	19890216	9999	9999	66	0	0
GHCND:USC00416060	MORGAN MILL TX US	313.9	32.36667	-98.16667	19890217	9999	9999	533	0	0
GHCND:USC00416060	MORGAN MILL TX US	313.9	32.36667	-98.16667	19890218	9999	9999	152	0	0
GHCND:USC00416060	MORGAN MILL TX US	313.9	32.36667	-98.16667	19890219	9999	9999	0	0	0
GHCND:USC00416060	MORGAN MILL TX US	313.9	32.36667	-98.16667	19890220	9999	9999	0	0	0
GHCND:USC00416060	MORGAN MILL TX US	313.9	32.36667	-98.16667	19890221	9999	9999	0	0	0
GHCND:USC00416060	MORGAN MILL TX US	313.9	32.36667	-98.16667	19890222	9999	9999	0	0	0
GHCND:USC00416060	MORGAN MILL TX US	313.9	32.36667	-98.16667	19890223	9999	9999	0	0	0
GHCND:USC00416060	MORGAN MILL TX US	313.9	32.36667	-98.16667	19890224	9999	9999	0	0	0
GHCND:USC00416060	MORGAN MILL TX US	313.9	32.36667	-98.16667	19890225	9999	9999	0	0	0
GHCND:USC00416060	MORGAN MILL TX US	313.9	32.36667	-98.16667	19890226	9999	9999	0	0	0
GHCND:USC00416060	MORGAN MILL TX US	313.9	32.36667	-98.16667	19890227	9999	9999	0	0	0
GHCND:USC00416060	MORGAN MILL TX US	313.9	32.36667	-98.16667	19890228	9999	9999	0	0	0
GHCND:USC00416060	MORGAN MILL TX US	313.9	32.36667	-98.16667	19890301	9999	9999	0	0	0
GHCND:USC00416060	MORGAN MILL TX US	313.9	32.36667	-98.16667	19890302	9999	9999	0	0	0
GHCND:USC00416060	MORGAN MILL TX US	313.9	32.36667	-98.16667	19890303	9999	9999	0	0	0



STATION	STATION_NAME	ELEVATION	LATITUDE	LONGITUDE	DATE	DAPR	MDPR	PRCP	SNOW	SNWD
GHCND:USC00416060	MORGAN MILL TX US	313.9	32.36667	-98.16667	19890414	9999	9999	330	0	0
GHCND:USC00416060	MORGAN MILL TX US	313.9	32.36667	-98.16667	19890415	9999	9999	0	0	0
GHCND:USC00416060	MORGAN MILL TX US	313.9	32.36667	-98.16667	19890416	9999	9999	0	0	0
GHCND:USC00416060	MORGAN MILL TX US	313.9	32.36667	-98.16667	19890417	9999	9999	0	0	0
GHCND:USC00416060	MORGAN MILL TX US	313.9	32.36667	-98.16667	19890418	9999	9999	0	0	0
GHCND:USC00416060	MORGAN MILL TX US	313.9	32.36667	-98.16667	19890419	9999	9999	0	0	0
GHCND:USC00416060	MORGAN MILL TX US	313.9	32.36667	-98.16667	19890420	9999	9999	0	0	0
GHCND:USC00416060	MORGAN MILL TX US	313.9	32.36667	-98.16667	19890421	9999	9999	0	0	0
GHCND:USC00416060	MORGAN MILL TX US	313.9	32.36667	-98.16667	19890422	9999	9999	0	0	0
GHCND:USC00416060	MORGAN MILL TX US	313.9	32.36667	-98.16667	19890423	9999	9999	0	0	0
GHCND:USC00416060	MORGAN MILL TX US	313.9	32.36667	-98.16667	19890424	9999	9999	0	0	0
GHCND:USC00416060	MORGAN MILL TX US	313.9	32.36667	-98.16667	19890425	9999	9999	0	0	0
GHCND:USC00416060	MORGAN MILL TX US	313.9	32.36667	-98.16667	19890426	9999	9999	0	0	0
GHCND:USC00416060	MORGAN MILL TX US	313.9	32.36667	-98.16667	19890427	9999	9999	0	0	0
GHCND:USC00416060	MORGAN MILL TX US	313.9	32.36667	-98.16667	19890428	9999	9999	0	0	0
GHCND:USC00416060	MORGAN MILL TX US	313.9	32.36667	-98.16667	19890429	9999	9999	0	0	0
GHCND:USC00416060	MORGAN MILL TX US	313.9	32.36667	-98.16667	19890430	9999	9999	64	0	0
GHCND:USC00416060	MORGAN MILL TX US	313.9	32.36667	-98.16667	19890501	9999	9999	51	0	0
GHCND:USC00416060	MORGAN MILL TX US	313.9	32.36667	-98.16667	19890502	9999	9999	102	0	0
GHCND:USC00416060	MORGAN MILL TX US	313.9	32.36667	-98.16667	19890503	9999	9999	0	0	0
GHCND:USC00416060	MORGAN MILL TX US	313.9	32.36667	-98.16667	19890504	9999	9999	508	0	0
GHCND:USC00416060	MORGAN MILL TX US	313.9	32.36667	-98.16667	19890505	9999	9999	43	0	0
GHCND:USC00416060	MORGAN MILL TX US	313.9	32.36667	-98.16667	19890506	9999	9999	0	0	0
GHCND:USC00416060	MORGAN MILL TX US	313.9	32.36667	-98.16667	19890507	9999	9999	0	0	0
GHCND:USC00416060	MORGAN MILL TX US	313.9	32.36667	-98.16667	19890508	9999	9999	0	0	0
GHCND:USC00416060	MORGAN MILL TX US	313.9	32.36667	-98.16667	19890509	9999	9999	0	0	0
GHCND:USC00416060	MORGAN MILL TX US	313.9	32.36667	-98.16667	19890510	9999	9999	0	0	0
GHCND:USC00416060	MORGAN MILL TX US	313.9	32.36667	-98.16667	19890511	9999	9999	0	0	0
GHCND:USC00416060	MORGAN MILL TX US	313.9	32.36667	-98.16667	19890512	9999	9999	178	0	0
GHCND:USC00416060	MORGAN MILL TX US	313.9	32.36667	-98.16667	19890513	9999	9999	0	0	0
GHCND:USC00416060	MORGAN MILL TX US	313.9	32.36667	-98.16667	19890514	9999	9999	0	0	0
GHCND:USC00416060	MORGAN MILL TX US	313.9	32.36667	-98.16667	19890515	9999	9999	0	0	0
GHCND:USC00416060	MORGAN MILL TX US	313.9	32.36667	-98.16667	19890516	9999	9999	13	0	0
GHCND:USC00416060	MORGAN MILL TX US	313.9	32.36667	-98.16667	19890517	9999	9999	973	0	0
GHCND:USC00416060	MORGAN MILL TX US	313.9	32.36667	-98.16667	19890518	9999	9999	241	0	0
GHCND:USC00416060	MORGAN MILL TX US	313.9	32.36667	-98.16667	19890519	9999	9999	0	0	0
GHCND:USC00416060	MORGAN MILL TX US	313.9	32.36667	-98.16667	19890520	9999	9999	0	0	0
GHCND:USC00416060	MORGAN MILL TX US	313.9	32.36667	-98.16667	19890521	9999	9999	0	0	0
GHCND:USC00416060	MORGAN MILL TX US	313.9	32.36667	-98.16667	19890522	9999	9999	0	0	0
GHCND:USC00416060	MORGAN MILL TX US	313.9	32.36667	-98.16667	19890523	9999	9999	0	0	0
GHCND:USC00416060	MORGAN MILL TX US	313.9	32.36667	-98.16667	19890524	9999	9999	0	0	0



STATION	STATION_NAME	ELEVATION	LATITUDE	LONGITUDE	DATE	DAPR	MDPR	PRCP	SNOW	SNWD
GHCND:USC00416060	MORGAN MILL TX US	313.9	32.36667	-98.16667	19890525	9999	9999	0	0	0
GHCND:USC00416060	MORGAN MILL TX US	313.9	32.36667	-98.16667	19890526	9999	9999	0	0	0
GHCND:USC00416060	MORGAN MILL TX US	313.9	32.36667	-98.16667	19890527	9999	9999	0	0	0
GHCND:USC00416060	MORGAN MILL TX US	313.9	32.36667	-98.16667	19890528	9999	9999	0	0	0
GHCND:USC00416060	MORGAN MILL TX US	313.9	32.36667	-98.16667	19890529	9999	9999	0	0	0
GHCND:USC00416060	MORGAN MILL TX US	313.9	32.36667	-98.16667	19890530	9999	9999	0	0	0
GHCND:USC00416060	MORGAN MILL TX US	313.9	32.36667	-98.16667	19890531	9999	9999	0	0	0
GHCND:USC00416060	MORGAN MILL TX US	313.9	32.36667	-98.16667	19890601	9999	9999	0	0	0
GHCND:USC00416060	MORGAN MILL TX US	313.9	32.36667	-98.16667	19890602	9999	9999	0	0	0
GHCND:USC00416060	MORGAN MILL TX US	313.9	32.36667	-98.16667	19890603	9999	9999	0	0	0
GHCND:USC00416060	MORGAN MILL TX US	313.9	32.36667	-98.16667	19890604	9999	9999	254	0	0
GHCND:USC00416060	MORGAN MILL TX US	313.9	32.36667	-98.16667	19890605	9999	9999	178	0	0
GHCND:USC00416060	MORGAN MILL TX US	313.9	32.36667	-98.16667	19890606	9999	9999	0	0	0
GHCND:USC00416060	MORGAN MILL TX US	313.9	32.36667	-98.16667	19890607	9999	9999	94	0	0
GHCND:USC00416060	MORGAN MILL TX US	313.9	32.36667	-98.16667	19890608	9999	9999	191	0	0
GHCND:USC00416060	MORGAN MILL TX US	313.9	32.36667	-98.16667	19890609	9999	9999	0	0	0
GHCND:USC00416060	MORGAN MILL TX US	313.9	32.36667	-98.16667	19890610	9999	9999	38	0	0
GHCND:USC00416060	MORGAN MILL TX US	313.9	32.36667	-98.16667	19890611	9999	9999	229	0	0
GHCND:USC00416060	MORGAN MILL TX US	313.9	32.36667	-98.16667	19890612	9999	9999	38	0	0
GHCND:USC00416060	MORGAN MILL TX US	313.9	32.36667	-98.16667	19890613	9999	9999	394	0	0
GHCND:USC00416060	MORGAN MILL TX US	313.9	32.36667	-98.16667	19890614	9999	9999	305	0	0
GHCND:USC00416060	MORGAN MILL TX US	313.9	32.36667	-98.16667	19890615	9999	9999	38	0	0
GHCND:USC00416060	MORGAN MILL TX US	313.9	32.36667	-98.16667	19890616	9999	9999	0	0	0
GHCND:USC00416060	MORGAN MILL TX US	313.9	32.36667	-98.16667	19890617	9999	9999	0	0	0
GHCND:USC00416060	MORGAN MILL TX US	313.9	32.36667	-98.16667	19890618	9999	9999	0	0	0
GHCND:USC00416060	MORGAN MILL TX US	313.9	32.36667	-98.16667	19890619	9999	9999	0	0	0
GHCND:USC00416060	MORGAN MILL TX US	313.9	32.36667	-98.16667	19890620	9999	9999	0	0	0
GHCND:USC00416060	MORGAN MILL TX US	313.9	32.36667	-98.16667	19890621	9999	9999	0	0	0
GHCND:USC00416060	MORGAN MILL TX US	313.9	32.36667	-98.16667	19890622	9999	9999	0	0	0
GHCND:USC00416060	MORGAN MILL TX US	313.9	32.36667	-98.16667	19890623	9999	9999	0	0	0
GHCND:USC00416060	MORGAN MILL TX US	313.9	32.36667	-98.16667	19890624	9999	9999	0	0	0
GHCND:USC00416060	MORGAN MILL TX US	313.9	32.36667	-98.16667	19890625	9999	9999	0	0	0
GHCND:USC00416060	MORGAN MILL TX US	313.9	32.36667	-98.16667	19890626	9999	9999	0	0	0
GHCND:USC00416060	MORGAN MILL TX US	313.9	32.36667	-98.16667	19890627	9999	9999	0	0	0
GHCND:USC00416060	MORGAN MILL TX US	313.9	32.36667	-98.16667	19890628	9999	9999	0	0	0
GHCND:USC00416060	MORGAN MILL TX US	313.9	32.36667	-98.16667	19890629	9999	9999	0	0	0
GHCND:USC00416060	MORGAN MILL TX US	313.9	32.36667	-98.16667	19890630	9999	9999	0	0	0
GHCND:USC00416060	MORGAN MILL TX US	313.9	32.36667	-98.16667	19890901	9999	9999	0	0	0
GHCND:USC00416060	MORGAN MILL TX US	313.9	32.36667	-98.16667	19890902	9999	9999	0	0	0
GHCND:USC00416060	MORGAN MILL TX US	313.9	32.36667	-98.16667	19890903	9999	9999	0	0	0
GHCND:USC00416060	MORGAN MILL TX US	313.9	32.36667	-98.16667	19890904	9999	9999	0	0	0









STATION	STATION_NAME	ELEVATION	LATITUDE	LONGITUDE	DATE	DAPR	MDPR	PRCP	SNOW	SNWD
GHCND:USC00416060	MORGAN MILL TX US	313.9	32.36667	-98.16667	19900216	9999	9999	10	0	0
GHCND:USC00416060	MORGAN MILL TX US	313.9	32.36667	-98.16667	19900217	9999	9999	0	0	0
GHCND:USC00416060	MORGAN MILL TX US	313.9	32.36667	-98.16667	19900218	9999	9999	0	0	0
GHCND:USC00416060	MORGAN MILL TX US	313.9	32.36667	-98.16667	19900219	9999	9999	0	0	0
GHCND:USC00416060	MORGAN MILL TX US	313.9	32.36667	-98.16667	19900220	9999	9999	0	0	0
GHCND:USC00416060	MORGAN MILL TX US	313.9	32.36667	-98.16667	19900221	9999	9999	191	0	0
GHCND:USC00416060	MORGAN MILL TX US	313.9	32.36667	-98.16667	19900222	9999	9999	114	0	0
GHCND:USC00416060	MORGAN MILL TX US	313.9	32.36667	-98.16667	19900223	9999	9999	0	0	0
GHCND:USC00416060	MORGAN MILL TX US	313.9	32.36667	-98.16667	19900224	9999	9999	0	0	0
GHCND:USC00416060	MORGAN MILL TX US	313.9	32.36667	-98.16667	19900225	9999	9999	0	0	0
GHCND:USC00416060	MORGAN MILL TX US	313.9	32.36667	-98.16667	19900226	9999	9999	0	0	0
GHCND:USC00416060	MORGAN MILL TX US	313.9	32.36667	-98.16667	19900227	9999	9999	0	0	0
GHCND:USC00416060	MORGAN MILL TX US	313.9	32.36667	-98.16667	19900228	9999	9999	216	0	0
GHCND:USC00416060	MORGAN MILL TX US	313.9	32.36667	-98.16667	19900301	9999	9999	0	0	0
GHCND:USC00416060	MORGAN MILL TX US	313.9	32.36667	-98.16667	19900302	9999	9999	0	0	0
GHCND:USC00416060	MORGAN MILL TX US	313.9	32.36667	-98.16667	19900303	9999	9999	0	0	0
GHCND:USC00416060	MORGAN MILL TX US	313.9	32.36667	-98.16667	19900304	9999	9999	0	0	0
GHCND:USC00416060	MORGAN MILL TX US	313.9	32.36667	-98.16667	19900305	9999	9999	0	0	0
GHCND:USC00416060	MORGAN MILL TX US	313.9	32.36667	-98.16667	19900306	9999	9999	13	0	0
GHCND:USC00416060	MORGAN MILL TX US	313.9	32.36667	-98.16667	19900307	9999	9999	178	0	0
GHCND:USC00416060	MORGAN MILL TX US	313.9	32.36667	-98.16667	19900308	9999	9999	0	0	0
GHCND:USC00416060	MORGAN MILL TX US	313.9	32.36667	-98.16667	19900309	9999	9999	0	0	0
GHCND:USC00416060	MORGAN MILL TX US	313.9	32.36667	-98.16667	19900310	9999	9999	0	0	0
GHCND:USC00416060	MORGAN MILL TX US	313.9	32.36667	-98.16667	19900311	9999	9999	356	0	0
GHCND:USC00416060	MORGAN MILL TX US	313.9	32.36667	-98.16667	19900312	9999	9999	0	0	0
GHCND:USC00416060	MORGAN MILL TX US	313.9	32.36667	-98.16667	19900313	9999	9999	0	0	0
GHCND:USC00416060	MORGAN MILL TX US	313.9	32.36667	-98.16667	19900314	9999	9999	140	0	0
GHCND:USC00416060	MORGAN MILL TX US	313.9	32.36667	-98.16667	19900315	9999	9999	0	0	0
GHCND:USC00416060	MORGAN MILL TX US	313.9	32.36667	-98.16667	19900316	9999	9999	0	0	0
GHCND:USC00416060	MORGAN MILL TX US	313.9	32.36667	-98.16667	19900317	9999	9999	0	0	0
GHCND:USC00416060	MORGAN MILL TX US	313.9	32.36667	-98.16667	19900318	9999	9999	0	0	0
GHCND:USC00416060	MORGAN MILL TX US	313.9	32.36667	-98.16667	19900319	9999	9999	0	0	0
GHCND:USC00416060	MORGAN MILL TX US	313.9	32.36667	-98.16667	19900320	9999	9999	0	0	0
GHCND:USC00416060	MORGAN MILL TX US	313.9	32.36667	-98.16667	19900321	9999	9999	0	0	0
GHCND:USC00416060	MORGAN MILL TX US	313.9	32.36667	-98.16667	19900322	9999	9999	0	0	0
GHCND:USC00416060	MORGAN MILL TX US	313.9	32.36667	-98.16667	19900323	9999	9999	0	0	0
GHCND:USC00416060	MORGAN MILL TX US	313.9	32.36667	-98.16667	19900324	9999	9999	0	0	0
GHCND:USC00416060	MORGAN MILL TX US	313.9	32.36667	-98.16667	19900325	9999	9999	64	0	0
GHCND:USC00416060	MORGAN MILL TX US	313.9	32.36667	-98.16667	19900326	9999	9999	51	0	0
GHCND:USC00416060	MORGAN MILL TX US	313.9	32.36667	-98.16667	19900327	9999	9999	51	0	0
GHCND:USC00416060	MORGAN MILL TX US	313.9	32.36667	-98.16667	19900328	9999	9999	76	0	0

STATION	STATION_NAME	ELEVATION	LATITUDE	LONGITUDE	DATE	DAPR	MDPR	PRCP	SNOW	SNWD
GHCND:USC00416060	MORGAN MILL TX US	313.9	32.36667	-98.16667	19900329	9999	9999	0	0	0
GHCND:USC00416060	MORGAN MILL TX US	313.9	32.36667	-98.16667	19900330	9999	9999	127	0	0
GHCND:USC00416060	MORGAN MILL TX US	313.9	32.36667	-98.16667	19900331	9999	9999	0	0	0
GHCND:USC00416060	MORGAN MILL TX US	313.9	32.36667	-98.16667	19900401	9999	9999	0	0	0
GHCND:USC00416060	MORGAN MILL TX US	313.9	32.36667	-98.16667	19900402	9999	9999	102	0	0
GHCND:USC00416060	MORGAN MILL TX US	313.9	32.36667	-98.16667	19900403	9999	9999	0	0	0
GHCND:USC00416060	MORGAN MILL TX US	313.9	32.36667	-98.16667	19900404	9999	9999	0	0	0
GHCND:USC00416060	MORGAN MILL TX US	313.9	32.36667	-98.16667	19900405	9999	9999	0	0	0
GHCND:USC00416060	MORGAN MILL TX US	313.9	32.36667	-98.16667	19900406	9999	9999	140	0	0
GHCND:USC00416060	MORGAN MILL TX US	313.9	32.36667	-98.16667	19900407	9999	9999	0	0	0
GHCND:USC00416060	MORGAN MILL TX US	313.9	32.36667	-98.16667	19900408	9999	9999	0	0	0
GHCND:USC00416060	MORGAN MILL TX US	313.9	32.36667	-98.16667	19900409	9999	9999	0	0	0
GHCND:USC00416060	MORGAN MILL TX US	313.9	32.36667	-98.16667	19900410	9999	9999	0	0	0
GHCND:USC00416060	MORGAN MILL TX US	313.9	32.36667	-98.16667	19900411	9999	9999	0	0	0
GHCND:USC00416060	MORGAN MILL TX US	313.9	32.36667	-98.16667	19900412	9999	9999	0	0	0
GHCND:USC00416060	MORGAN MILL TX US	313.9	32.36667	-98.16667	19900413	9999	9999	0	0	0
GHCND:USC00416060	MORGAN MILL TX US	313.9	32.36667	-98.16667	19900414	9999	9999	203	0	0
GHCND:USC00416060	MORGAN MILL TX US	313.9	32.36667	-98.16667	19900415	9999	9999	0	0	0
GHCND:USC00416060	MORGAN MILL TX US	313.9	32.36667	-98.16667	19900416	9999	9999	0	0	0
GHCND:USC00416060	MORGAN MILL TX US	313.9	32.36667	-98.16667	19900417	9999	9999	0	0	0
GHCND:USC00416060	MORGAN MILL TX US	313.9	32.36667	-98.16667	19900418	9999	9999	0	0	0
GHCND:USC00416060	MORGAN MILL TX US	313.9	32.36667	-98.16667	19900419	9999	9999	102	0	0
GHCND:USC00416060	MORGAN MILL TX US	313.9	32.36667	-98.16667	19900420	9999	9999	15	0	0
GHCND:USC00416060	MORGAN MILL TX US	313.9	32.36667	-98.16667	19900421	9999	9999	221	0	0
GHCND:USC00416060	MORGAN MILL TX US	313.9	32.36667	-98.16667	19900422	9999	9999	0	0	0
GHCND:USC00416060	MORGAN MILL TX US	313.9	32.36667	-98.16667	19900423	9999	9999	0	0	0
GHCND:USC00416060	MORGAN MILL TX US	313.9	32.36667	-98.16667	19900424	9999	9999	0	0	0
GHCND:USC00416060	MORGAN MILL TX US	313.9	32.36667	-98.16667	19900425	9999	9999	0	0	0
GHCND:USC00416060	MORGAN MILL TX US	313.9	32.36667	-98.16667	19900426	9999	9999	1778	0	0
GHCND:USC00416060	MORGAN MILL TX US	313.9	32.36667	-98.16667	19900427	9999	9999	152	0	0
GHCND:USC00416060	MORGAN MILL TX US	313.9	32.36667	-98.16667	19900428	9999	9999	0	0	0
GHCND:USC00416060	MORGAN MILL TX US	313.9	32.36667	-98.16667	19900429	9999	9999	0	0	0
GHCND:USC00416060	MORGAN MILL TX US	313.9	32.36667	-98.16667	19900430	9999	9999	0	0	0
GHCND:USC00416060	MORGAN MILL TX US	313.9	32.36667	-98.16667	19900501	9999	9999	0	0	0
GHCND:USC00416060	MORGAN MILL TX US	313.9	32.36667	-98.16667	19900502	9999	9999	762	0	0
GHCND:USC00416060	MORGAN MILL TX US	313.9	32.36667	-98.16667	19900503	9999	9999	178	0	0
GHCND:USC00416060	MORGAN MILL TX US	313.9	32.36667	-98.16667	19900504	9999	9999	0	0	0
GHCND:USC00416060	MORGAN MILL TX US	313.9	32.36667	-98.16667	19900505	9999	9999	0	0	0
GHCND:USC00416060	MORGAN MILL TX US	313.9	32.36667	-98.16667	19900506	9999	9999	0	0	0
GHCND:USC00416060	MORGAN MILL TX US	313.9	32.36667	-98.16667	19900507	9999	9999	0	0	0
GHCND:USC00416060	MORGAN MILL TX US	313.9	32.36667	-98.16667	19900508	9999	9999	0	0	0







STATION	STATION_NAME	ELEVATION	LATITUDE	LONGITUDE	DATE	DAPR	MDPR	PRCP	SNOW	SNWD
GHCND:USC00416060	MORGAN MILL TX US	313.9	32.36667	-98.16667	19900730	9999	9999	0	0	0
GHCND:USC00416060	MORGAN MILL TX US	313.9	32.36667	-98.16667	19900731	9999	9999	0	0	0
GHCND:USC00416060	MORGAN MILL TX US	313.9	32.36667	-98.16667	19900801	9999	9999	0	0	0
GHCND:USC00416060	MORGAN MILL TX US	313.9	32.36667	-98.16667	19900802	9999	9999	0	0	0
GHCND:USC00416060	MORGAN MILL TX US	313.9	32.36667	-98.16667	19900803	9999	9999	38	0	0
GHCND:USC00416060	MORGAN MILL TX US	313.9	32.36667	-98.16667	19900804	9999	9999	76	0	0
GHCND:USC00416060	MORGAN MILL TX US	313.9	32.36667	-98.16667	19900805	9999	9999	381	0	0
GHCND:USC00416060	MORGAN MILL TX US	313.9	32.36667	-98.16667	19900806	9999	9999	305	0	0
GHCND:USC00416060	MORGAN MILL TX US	313.9	32.36667	-98.16667	19900807	9999	9999	0	0	0
GHCND:USC00416060	MORGAN MILL TX US	313.9	32.36667	-98.16667	19900808	9999	9999	0	0	0
GHCND:USC00416060	MORGAN MILL TX US	313.9	32.36667	-98.16667	19900809	9999	9999	0	0	0
GHCND:USC00416060	MORGAN MILL TX US	313.9	32.36667	-98.16667	19900810	9999	9999	0	0	0
GHCND:USC00416060	MORGAN MILL TX US	313.9	32.36667	-98.16667	19900811	9999	9999	0	0	0
GHCND:USC00416060	MORGAN MILL TX US	313.9	32.36667	-98.16667	19900812	9999	9999	0	0	0
GHCND:USC00416060	MORGAN MILL TX US	313.9	32.36667	-98.16667	19900813	9999	9999	0	0	0
GHCND:USC00416060	MORGAN MILL TX US	313.9	32.36667	-98.16667	19900814	9999	9999	0	0	0
GHCND:USC00416060	MORGAN MILL TX US	313.9	32.36667	-98.16667	19900815	9999	9999	0	0	0
GHCND:USC00416060	MORGAN MILL TX US	313.9	32.36667	-98.16667	19900816	9999	9999	0	0	0
GHCND:USC00416060	MORGAN MILL TX US	313.9	32.36667	-98.16667	19900817	9999	9999	0	0	0
GHCND:USC00416060	MORGAN MILL TX US	313.9	32.36667	-98.16667	19900818	9999	9999	13	0	0
GHCND:USC00416060	MORGAN MILL TX US	313.9	32.36667	-98.16667	19900819	9999	9999	0	0	0
GHCND:USC00416060	MORGAN MILL TX US	313.9	32.36667	-98.16667	19900820	9999	9999	0	0	0
GHCND:USC00416060	MORGAN MILL TX US	313.9	32.36667	-98.16667	19900821	9999	9999	0	0	0
GHCND:USC00416060	MORGAN MILL TX US	313.9	32.36667	-98.16667	19900822	9999	9999	0	0	0
GHCND:USC00416060	MORGAN MILL TX US	313.9	32.36667	-98.16667	19900823	9999	9999	0	0	0
GHCND:USC00416060	MORGAN MILL TX US	313.9	32.36667	-98.16667	19900824	9999	9999	38	0	0
GHCND:USC00416060	MORGAN MILL TX US	313.9	32.36667	-98.16667	19900825	9999	9999	0	0	0
GHCND:USC00416060	MORGAN MILL TX US	313.9	32.36667	-98.16667	19900826	9999	9999	0	0	0
GHCND:USC00416060	MORGAN MILL TX US	313.9	32.36667	-98.16667	19900827	9999	9999	0	0	0
GHCND:USC00416060	MORGAN MILL TX US	313.9	32.36667	-98.16667	19900828	9999	9999	0	0	0
GHCND:USC00416060	MORGAN MILL TX US	313.9	32.36667	-98.16667	19900829	9999	9999	0	0	0
GHCND:USC00416060	MORGAN MILL TX US	313.9	32.36667	-98.16667	19900830	9999	9999	0	0	0
GHCND:USC00416060	MORGAN MILL TX US	313.9	32.36667	-98.16667	19900831	9999	9999	0	0	0
GHCND:USC00416060	MORGAN MILL TX US	313.9	32.36667	-98.16667	19900901	9999	9999	0	0	0
GHCND:USC00416060	MORGAN MILL TX US	313.9	32.36667	-98.16667	19900902	9999	9999	76	0	0
GHCND:USC00416060	MORGAN MILL TX US	313.9	32.36667	-98.16667	19900903	9999	9999	0	0	0
GHCND:USC00416060	MORGAN MILL TX US	313.9	32.36667	-98.16667	19900904	9999	9999	0	0	0
GHCND:USC00416060	MORGAN MILL TX US	313.9	32.36667	-98.16667	19900905	9999	9999	0	0	0
GHCND:USC00416060	MORGAN MILL TX US	313.9	32.36667	-98.16667	19900906	9999	9999	0	0	0
GHCND:USC00416060	MORGAN MILL TX US	313.9	32.36667	-98.16667	19900907	9999	9999	0	0	0
GHCND:USC00416060	MORGAN MILL TX US	313.9	32.36667	-98.16667	19900908	9999	9999	0	0	0

STATION	STATION_NAME	ELEVATION	LATITUDE	LONGITUDE	DATE	DAPR	MDPR	PRCP	SNOW	SNWD
GHCND:USC00416060	MORGAN MILL TX US	313.9	32.36667	-98.16667	19900909	9999	9999	38	0	0
GHCND:USC00416060	MORGAN MILL TX US	313.9	32.36667	-98.16667	19900910	9999	9999	0	0	0
GHCND:USC00416060	MORGAN MILL TX US	313.9	32.36667	-98.16667	19900911	9999	9999	0	0	0
GHCND:USC00416060	MORGAN MILL TX US	313.9	32.36667	-98.16667	19900912	9999	9999	0	0	0
GHCND:USC00416060	MORGAN MILL TX US	313.9	32.36667	-98.16667	19900913	9999	9999	0	0	0
GHCND:USC00416060	MORGAN MILL TX US	313.9	32.36667	-98.16667	19900914	9999	9999	0	0	0
GHCND:USC00416060	MORGAN MILL TX US	313.9	32.36667	-98.16667	19900915	9999	9999	0	0	0
GHCND:USC00416060	MORGAN MILL TX US	313.9	32.36667	-98.16667	19900916	9999	9999	0	0	0
GHCND:USC00416060	MORGAN MILL TX US	313.9	32.36667	-98.16667	19900917	9999	9999	76	0	0
GHCND:USC00416060	MORGAN MILL TX US	313.9	32.36667	-98.16667	19900918	9999	9999	152	0	0
GHCND:USC00416060	MORGAN MILL TX US	313.9	32.36667	-98.16667	19900919	9999	9999	0	0	0
GHCND:USC00416060	MORGAN MILL TX US	313.9	32.36667	-98.16667	19900920	9999	9999	0	0	0
GHCND:USC00416060	MORGAN MILL TX US	313.9	32.36667	-98.16667	19900921	9999	9999	0	0	0
GHCND:USC00416060	MORGAN MILL TX US	313.9	32.36667	-98.16667	19900922	9999	9999	109	0	0
GHCND:USC00416060	MORGAN MILL TX US	313.9	32.36667	-98.16667	19900923	9999	9999	0	0	0
GHCND:USC00416060	MORGAN MILL TX US	313.9	32.36667	-98.16667	19900924	9999	9999	0	0	0
GHCND:USC00416060	MORGAN MILL TX US	313.9	32.36667	-98.16667	19900925	9999	9999	0	0	0
GHCND:USC00416060	MORGAN MILL TX US	313.9	32.36667	-98.16667	19900926	9999	9999	0	0	0
GHCND:USC00416060	MORGAN MILL TX US	313.9	32.36667	-98.16667	19900927	9999	9999	0	0	0
GHCND:USC00416060	MORGAN MILL TX US	313.9	32.36667	-98.16667	19900928	9999	9999	0	0	0
GHCND:USC00416060	MORGAN MILL TX US	313.9	32.36667	-98.16667	19900929	9999	9999	0	0	0
GHCND:USC00416060	MORGAN MILL TX US	313.9	32.36667	-98.16667	19900930	9999	9999	0	0	0
GHCND:USC00416060	MORGAN MILL TX US	313.9	32.36667	-98.16667	19901001	9999	9999	0	0	0
GHCND:USC00416060	MORGAN MILL TX US	313.9	32.36667	-98.16667	19901002	9999	9999	0	0	0
GHCND:USC00416060	MORGAN MILL TX US	313.9	32.36667	-98.16667	19901003	9999	9999	191	0	0
GHCND:USC00416060	MORGAN MILL TX US	313.9	32.36667	-98.16667	19901004	9999	9999	38	0	0
GHCND:USC00416060	MORGAN MILL TX US	313.9	32.36667	-98.16667	19901005	9999	9999	0	0	0
GHCND:USC00416060	MORGAN MILL TX US	313.9	32.36667	-98.16667	19901006	9999	9999	0	0	0
GHCND:USC00416060	MORGAN MILL TX US	313.9	32.36667	-98.16667	19901007	9999	9999	0	0	0
GHCND:USC00416060	MORGAN MILL TX US	313.9	32.36667	-98.16667	19901008	9999	9999	0	0	0
GHCND:USC00416060	MORGAN MILL TX US	313.9	32.36667	-98.16667	19901009	9999	9999	356	0	0
GHCND:USC00416060	MORGAN MILL TX US	313.9	32.36667	-98.16667	19901010	9999	9999	0	0	0
GHCND:USC00416060	MORGAN MILL TX US	313.9	32.36667	-98.16667	19901011	9999	9999	0	0	0
GHCND:USC00416060	MORGAN MILL TX US	313.9	32.36667	-98.16667	19901012	9999	9999	0	0	0
GHCND:USC00416060	MORGAN MILL TX US	313.9	32.36667	-98.16667	19901013	9999	9999	0	0	0
GHCND:USC00416060	MORGAN MILL TX US	313.9	32.36667	-98.16667	19901014	9999	9999	0	0	0
GHCND:USC00416060	MORGAN MILL TX US	313.9	32.36667	-98.16667	19901015	9999	9999	0	0	0
GHCND:USC00416060	MORGAN MILL TX US	313.9	32.36667	-98.16667	19901016	9999	9999	0	0	0
GHCND:USC00416060	MORGAN MILL TX US	313.9	32.36667	-98.16667	19901017	9999	9999	0	0	0
GHCND:USC00416060	MORGAN MILL TX US	313.9	32.36667	-98.16667	19901018	9999	9999	0	0	0
GHCND:USC00416060	MORGAN MILL TX US	313.9	32.36667	-98.16667	19901019	9999	9999	0	0	0



STATION	STATION_NAME	ELEVATION	LATITUDE	LONGITUDE	DATE	DAPR	MDPR	PRCP	SNOW	SNWD
GHCND:USC00416060	MORGAN MILL TX US	313.9	32.36667	-98.16667	19901130	9999	9999	0	0	0
GHCND:USC00416060	MORGAN MILL TX US	313.9	32.36667	-98.16667	19901201	9999	9999	0	0	0
GHCND:USC00416060	MORGAN MILL TX US	313.9	32.36667	-98.16667	19901202	9999	9999	0	0	0
GHCND:USC00416060	MORGAN MILL TX US	313.9	32.36667	-98.16667	19901203	9999	9999	46	0	0
GHCND:USC00416060	MORGAN MILL TX US	313.9	32.36667	-98.16667	19901204	9999	9999	0	0	0
GHCND:USC00416060	MORGAN MILL TX US	313.9	32.36667	-98.16667	19901205	9999	9999	0	0	0
GHCND:USC00416060	MORGAN MILL TX US	313.9	32.36667	-98.16667	19901206	9999	9999	0	0	0
GHCND:USC00416060	MORGAN MILL TX US	313.9	32.36667	-98.16667	19901207	9999	9999	0	0	0
GHCND:USC00416060	MORGAN MILL TX US	313.9	32.36667	-98.16667	19901208	9999	9999	0	0	0
GHCND:USC00416060	MORGAN MILL TX US	313.9	32.36667	-98.16667	19901209	9999	9999	0	0	0
GHCND:USC00416060	MORGAN MILL TX US	313.9	32.36667	-98.16667	19901210	9999	9999	0	0	0
GHCND:USC00416060	MORGAN MILL TX US	313.9	32.36667	-98.16667	19901211	9999	9999	0	0	0
GHCND:USC00416060	MORGAN MILL TX US	313.9	32.36667	-98.16667	19901212	9999	9999	0	0	0
GHCND:USC00416060	MORGAN MILL TX US	313.9	32.36667	-98.16667	19901213	9999	9999	0	0	0
GHCND:USC00416060	MORGAN MILL TX US	313.9	32.36667	-98.16667	19901214	9999	9999	0	0	0
GHCND:USC00416060	MORGAN MILL TX US	313.9	32.36667	-98.16667	19901215	9999	9999	0	0	0
GHCND:USC00416060	MORGAN MILL TX US	313.9	32.36667	-98.16667	19901216	9999	9999	25	0	0
GHCND:USC00416060	MORGAN MILL TX US	313.9	32.36667	-98.16667	19901217	9999	9999	0	0	0
GHCND:USC00416060	MORGAN MILL TX US	313.9	32.36667	-98.16667	19901218	9999	9999	61	0	0
GHCND:USC00416060	MORGAN MILL TX US	313.9	32.36667	-98.16667	19901219	9999	9999	0	0	0
GHCND:USC00416060	MORGAN MILL TX US	313.9	32.36667	-98.16667	19901220	9999	9999	0	0	0
GHCND:USC00416060	MORGAN MILL TX US	313.9	32.36667	-98.16667	19901221	9999	9999	0	0	0
GHCND:USC00416060	MORGAN MILL TX US	313.9	32.36667	-98.16667	19901222	9999	9999	0	0	0
GHCND:USC00416060	MORGAN MILL TX US	313.9	32.36667	-98.16667	19901223	9999	9999	0	0	0
GHCND:USC00416060	MORGAN MILL TX US	313.9	32.36667	-98.16667	19901224	9999	9999	0	0	0
GHCND:USC00416060	MORGAN MILL TX US	313.9	32.36667	-98.16667	19901225	9999	9999	0	0	0
GHCND:USC00416060	MORGAN MILL TX US	313.9	32.36667	-98.16667	19901226	9999	9999	0	0	0
GHCND:USC00416060	MORGAN MILL TX US	313.9	32.36667	-98.16667	19901227	9999	9999	0	0	0
GHCND:USC00416060	MORGAN MILL TX US	313.9	32.36667	-98.16667	19901228	9999	9999	25	0	0
GHCND:USC00416060	MORGAN MILL TX US	313.9	32.36667	-98.16667	19901229	9999	9999	0	0	0
GHCND:USC00416060	MORGAN MILL TX US	313.9	32.36667	-98.16667	19901230	9999	9999	0	0	0
GHCND:USC00416060	MORGAN MILL TX US	313.9	32.36667	-98.16667	19901231	9999	9999	0	0	0
GHCND:USC00416060	MORGAN MILL TX US	313.9	32.36667	-98.16667	19910101	9999	9999	0	0	0
GHCND:USC00416060	MORGAN MILL TX US	313.9	32.36667	-98.16667	19910102	9999	9999	0	0	0
GHCND:USC00416060	MORGAN MILL TX US	313.9	32.36667	-98.16667	19910103	9999	9999	0	0	0
GHCND:USC00416060	MORGAN MILL TX US	313.9	32.36667	-98.16667	19910104	9999	9999	0	0	0
GHCND:USC00416060	MORGAN MILL TX US	313.9	32.36667	-98.16667	19910105	9999	9999	36	0	0
GHCND:USC00416060	MORGAN MILL TX US	313.9	32.36667	-98.16667	19910106	9999	9999	71	0	0
GHCND:USC00416060	MORGAN MILL TX US	313.9	32.36667	-98.16667	19910107	9999	9999	33	0	0
GHCND:USC00416060	MORGAN MILL TX US	313.9	32.36667	-98.16667	19910108	9999	9999	0	0	0
GHCND:USC00416060	MORGAN MILL TX US	313.9	32.36667	-98.16667	19910109	9999	9999	0	0	0

STATION	STATION_NAME	ELEVATION	LATITUDE	LONGITUDE	DATE	DAPR	MDPR	PRCP	SNOW	SNWD
GHCND:USC00416060	MORGAN MILL TX US	313.9	32.36667	-98.16667	19910110	9999	9999	292	0	0
GHCND:USC00416060	MORGAN MILL TX US	313.9	32.36667	-98.16667	19910111	9999	9999	0	0	0
GHCND:USC00416060	MORGAN MILL TX US	313.9	32.36667	-98.16667	19910112	9999	9999	0	0	0
GHCND:USC00416060	MORGAN MILL TX US	313.9	32.36667	-98.16667	19910113	9999	9999	0	0	0
GHCND:USC00416060	MORGAN MILL TX US	313.9	32.36667	-98.16667	19910114	9999	9999	0	0	0
GHCND:USC00416060	MORGAN MILL TX US	313.9	32.36667	-98.16667	19910115	9999	9999	0	0	0
GHCND:USC00416060	MORGAN MILL TX US	313.9	32.36667	-98.16667	19910116	9999	9999	0	0	0
GHCND:USC00416060	MORGAN MILL TX US	313.9	32.36667	-98.16667	19910117	9999	9999	0	0	0
GHCND:USC00416060	MORGAN MILL TX US	313.9	32.36667	-98.16667	19910118	9999	9999	229	0	0
GHCND:USC00416060	MORGAN MILL TX US	313.9	32.36667	-98.16667	19910119	9999	9999	102	0	0
GHCND:USC00416060	MORGAN MILL TX US	313.9	32.36667	-98.16667	19910120	9999	9999	0	0	0
GHCND:USC00416060	MORGAN MILL TX US	313.9	32.36667	-98.16667	19910121	9999	9999	0	0	0
GHCND:USC00416060	MORGAN MILL TX US	313.9	32.36667	-98.16667	19910122	9999	9999	0	0	0
GHCND:USC00416060	MORGAN MILL TX US	313.9	32.36667	-98.16667	19910123	9999	9999	0	0	0
GHCND:USC00416060	MORGAN MILL TX US	313.9	32.36667	-98.16667	19910124	9999	9999	0	0	0
GHCND:USC00416060	MORGAN MILL TX US	313.9	32.36667	-98.16667	19910125	9999	9999	0	0	0
GHCND:USC00416060	MORGAN MILL TX US	313.9	32.36667	-98.16667	19910126	9999	9999	0	0	0
GHCND:USC00416060	MORGAN MILL TX US	313.9	32.36667	-98.16667	19910127	9999	9999	0	0	0
GHCND:USC00416060	MORGAN MILL TX US	313.9	32.36667	-98.16667	19910128	9999	9999	0	0	0
GHCND:USC00416060	MORGAN MILL TX US	313.9	32.36667	-98.16667	19910129	9999	9999	0	0	0
GHCND:USC00416060	MORGAN MILL TX US	313.9	32.36667	-98.16667	19910130	9999	9999	114	38	9999
GHCND:USC00416060	MORGAN MILL TX US	313.9	32.36667	-98.16667	19910131	9999	9999	0	0	0
GHCND:USC00416060	MORGAN MILL TX US	313.9	32.36667	-98.16667	19910201	9999	9999	0	0	0
GHCND:USC00416060	MORGAN MILL TX US	313.9	32.36667	-98.16667	19910202	9999	9999	0	0	0
GHCND:USC00416060	MORGAN MILL TX US	313.9	32.36667	-98.16667	19910203	9999	9999	0	0	0
GHCND:USC00416060	MORGAN MILL TX US	313.9	32.36667	-98.16667	19910204	9999	9999	0	0	0
GHCND:USC00416060	MORGAN MILL TX US	313.9	32.36667	-98.16667	19910205	9999	9999	64	0	0
GHCND:USC00416060	MORGAN MILL TX US	313.9	32.36667	-98.16667	19910206	9999	9999	0	0	0
GHCND:USC00416060	MORGAN MILL TX US	313.9	32.36667	-98.16667	19910207	9999	9999	0	0	0
GHCND:USC00416060	MORGAN MILL TX US	313.9	32.36667	-98.16667	19910208	9999	9999	0	0	0
GHCND:USC00416060	MORGAN MILL TX US	313.9	32.36667	-98.16667	19910209	9999	9999	0	0	0
GHCND:USC00416060	MORGAN MILL TX US	313.9	32.36667	-98.16667	19910210	9999	9999	0	0	0
GHCND:USC00416060	MORGAN MILL TX US	313.9	32.36667	-98.16667	19910211	9999	9999	0	0	0
GHCND:USC00416060	MORGAN MILL TX US	313.9	32.36667	-98.16667	19910212	9999	9999	13	0	0
GHCND:USC00416060	MORGAN MILL TX US	313.9	32.36667	-98.16667	19910213	9999	9999	0	0	0
GHCND:USC00416060	MORGAN MILL TX US	313.9	32.36667	-98.16667	19910214	9999	9999	0	0	0
GHCND:USC00416060	MORGAN MILL TX US	313.9	32.36667	-98.16667	19910215	9999	9999	0	0	0
GHCND:USC00416060	MORGAN MILL TX US	313.9	32.36667	-98.16667	19910216	9999	9999	0	0	0
GHCND:USC00416060	MORGAN MILL TX US	313.9	32.36667	-98.16667	19910217	9999	9999	0	0	0
GHCND:USC00416060	MORGAN MILL TX US	313.9	32.36667	-98.16667	19910218	9999	9999	0	0	0
GHCND:USC00416060	MORGAN MILL TX US	313.9	32.36667	-98.16667	19910219	9999	9999	0	0	0







STATION	STATION_NAME	ELEVATION	LATITUDE	LONGITUDE	DATE	DAPR	MDPR	PRCP	SNOW	SNWD
GHCND:USC00416060	MORGAN MILL TX US	313.9	32.36667	-98.16667	19910513	9999	9999	0	0	0
GHCND:USC00416060	MORGAN MILL TX US	313.9	32.36667	-98.16667	19910514	9999	9999	0	0	0
GHCND:USC00416060	MORGAN MILL TX US	313.9	32.36667	-98.16667	19910515	9999	9999	0	0	0
GHCND:USC00416060	MORGAN MILL TX US	313.9	32.36667	-98.16667	19910516	9999	9999	0	0	0
GHCND:USC00416060	MORGAN MILL TX US	313.9	32.36667	-98.16667	19910517	9999	9999	0	0	0
GHCND:USC00416060	MORGAN MILL TX US	313.9	32.36667	-98.16667	19910518	9999	9999	0	0	0
GHCND:USC00416060	MORGAN MILL TX US	313.9	32.36667	-98.16667	19910519	9999	9999	0	0	0
GHCND:USC00416060	MORGAN MILL TX US	313.9	32.36667	-98.16667	19910520	9999	9999	0	0	0
GHCND:USC00416060	MORGAN MILL TX US	313.9	32.36667	-98.16667	19910521	9999	9999	145	0	0
GHCND:USC00416060	MORGAN MILL TX US	313.9	32.36667	-98.16667	19910522	9999	9999	0	0	0
GHCND:USC00416060	MORGAN MILL TX US	313.9	32.36667	-98.16667	19910523	9999	9999	0	0	0
GHCND:USC00416060	MORGAN MILL TX US	313.9	32.36667	-98.16667	19910524	9999	9999	0	0	0
GHCND:USC00416060	MORGAN MILL TX US	313.9	32.36667	-98.16667	19910525	9999	9999	109	0	0
GHCND:USC00416060	MORGAN MILL TX US	313.9	32.36667	-98.16667	19910526	9999	9999	0	0	0
GHCND:USC00416060	MORGAN MILL TX US	313.9	32.36667	-98.16667	19910527	9999	9999	0	0	0
GHCND:USC00416060	MORGAN MILL TX US	313.9	32.36667	-98.16667	19910528	9999	9999	0	0	0
GHCND:USC00416060	MORGAN MILL TX US	313.9	32.36667	-98.16667	19910529	9999	9999	0	0	0
GHCND:USC00416060	MORGAN MILL TX US	313.9	32.36667	-98.16667	19910530	9999	9999	0	0	0
GHCND:USC00416060	MORGAN MILL TX US	313.9	32.36667	-98.16667	19910531	9999	9999	0	0	0
GHCND:USC00416060	MORGAN MILL TX US	313.9	32.36667	-98.16667	19910601	9999	9999	0	0	0
GHCND:USC00416060	MORGAN MILL TX US	313.9	32.36667	-98.16667	19910602	9999	9999	0	0	0
GHCND:USC00416060	MORGAN MILL TX US	313.9	32.36667	-98.16667	19910603	9999	9999	191	0	0
GHCND:USC00416060	MORGAN MILL TX US	313.9	32.36667	-98.16667	19910604	9999	9999	127	0	0
GHCND:USC00416060	MORGAN MILL TX US	313.9	32.36667	-98.16667	19910605	9999	9999	0	0	0
GHCND:USC00416060	MORGAN MILL TX US	313.9	32.36667	-98.16667	19910606	9999	9999	38	0	0
GHCND:USC00416060	MORGAN MILL TX US	313.9	32.36667	-98.16667	19910607	9999	9999	89	0	0
GHCND:USC00416060	MORGAN MILL TX US	313.9	32.36667	-98.16667	19910608	9999	9999	46	0	0
GHCND:USC00416060	MORGAN MILL TX US	313.9	32.36667	-98.16667	19910609	9999	9999	323	0	0
GHCND:USC00416060	MORGAN MILL TX US	313.9	32.36667	-98.16667	19910610	9999	9999	0	0	0
GHCND:USC00416060	MORGAN MILL TX US	313.9	32.36667	-98.16667	19910611	9999	9999	0	0	0
GHCND:USC00416060	MORGAN MILL TX US	313.9	32.36667	-98.16667	19910612	9999	9999	0	0	0
GHCND:USC00416060	MORGAN MILL TX US	313.9	32.36667	-98.16667	19910613	9999	9999	0	0	0
GHCND:USC00416060	MORGAN MILL TX US	313.9	32.36667	-98.16667	19910614	9999	9999	0	0	0
GHCND:USC00416060	MORGAN MILL TX US	313.9	32.36667	-98.16667	19910615	9999	9999	102	0	0
GHCND:USC00416060	MORGAN MILL TX US	313.9	32.36667	-98.16667	19910616	9999	9999	0	0	0
GHCND:USC00416060	MORGAN MILL TX US	313.9	32.36667	-98.16667	19910617	9999	9999	191	0	0
GHCND:USC00416060	MORGAN MILL TX US	313.9	32.36667	-98.16667	19910618	9999	9999	0	0	0
GHCND:USC00416060	MORGAN MILL TX US	313.9	32.36667	-98.16667	19910619	9999	9999	15	0	0
GHCND:USC00416060	MORGAN MILL TX US	313.9	32.36667	-98.16667	19910620	9999	9999	0	0	0
GHCND:USC00416060	MORGAN MILL TX US	313.9	32.36667	-98.16667	19910621	9999	9999	0	0	0
GHCND:USC00416060	MORGAN MILL TX US	313.9	32.36667	-98.16667	19910622	9999	9999	0	0	0







STATION	STATION_NAME	ELEVATION	LATITUDE	LONGITUDE	DATE	DAPR	MDPR	PRCP	SNOW	SNWD
GHCND:USC00416060	MORGAN MILL TX US	313.9	32.36667	-98.16667	19911024	9999	9999	0	0	0
GHCND:USC00416060	MORGAN MILL TX US	313.9	32.36667	-98.16667	19911025	9999	9999	0	0	0
GHCND:USC00416060	MORGAN MILL TX US	313.9	32.36667	-98.16667	19911026	9999	9999	0	0	0
GHCND:USC00416060	MORGAN MILL TX US	313.9	32.36667	-98.16667	19911027	9999	9999	1168	0	0
GHCND:USC00416060	MORGAN MILL TX US	313.9	32.36667	-98.16667	19911028	9999	9999	229	0	0
GHCND:USC00416060	MORGAN MILL TX US	313.9	32.36667	-98.16667	19911029	9999	9999	305	0	0
GHCND:USC00416060	MORGAN MILL TX US	313.9	32.36667	-98.16667	19911030	9999	9999	165	0	0
GHCND:USC00416060	MORGAN MILL TX US	313.9	32.36667	-98.16667	19911031	9999	9999	79	0	0
GHCND:USC00416060	MORGAN MILL TX US	313.9	32.36667	-98.16667	19911101	9999	9999	51	0	0
GHCND:USC00416060	MORGAN MILL TX US	313.9	32.36667	-98.16667	19911102	9999	9999	0	0	0
GHCND:USC00416060	MORGAN MILL TX US	313.9	32.36667	-98.16667	19911103	9999	9999	0	0	0
GHCND:USC00416060	MORGAN MILL TX US	313.9	32.36667	-98.16667	19911104	9999	9999	0	0	0
GHCND:USC00416060	MORGAN MILL TX US	313.9	32.36667	-98.16667	19911105	9999	9999	0	0	0
GHCND:USC00416060	MORGAN MILL TX US	313.9	32.36667	-98.16667	19911106	9999	9999	0	0	0
GHCND:USC00416060	MORGAN MILL TX US	313.9	32.36667	-98.16667	19911107	9999	9999	0	0	0
GHCND:USC00416060	MORGAN MILL TX US	313.9	32.36667	-98.16667	19911108	9999	9999	0	0	0
GHCND:USC00416060	MORGAN MILL TX US	313.9	32.36667	-98.16667	19911109	9999	9999	0	0	0
GHCND:USC00416060	MORGAN MILL TX US	313.9	32.36667	-98.16667	19911110	9999	9999	0	0	0
GHCND:USC00416060	MORGAN MILL TX US	313.9	32.36667	-98.16667	19911111	9999	9999	0	0	0
GHCND:USC00416060	MORGAN MILL TX US	313.9	32.36667	-98.16667	19911112	9999	9999	0	0	0
GHCND:USC00416060	MORGAN MILL TX US	313.9	32.36667	-98.16667	19911113	9999	9999	0	0	0
GHCND:USC00416060	MORGAN MILL TX US	313.9	32.36667	-98.16667	19911114	9999	9999	0	0	0
GHCND:USC00416060	MORGAN MILL TX US	313.9	32.36667	-98.16667	19911115	9999	9999	0	0	0
GHCND:USC00416060	MORGAN MILL TX US	313.9	32.36667	-98.16667	19911116	9999	9999	0	0	0
GHCND:USC00416060	MORGAN MILL TX US	313.9	32.36667	-98.16667	19911117	9999	9999	51	0	0
GHCND:USC00416060	MORGAN MILL TX US	313.9	32.36667	-98.16667	19911118	9999	9999	0	0	0
GHCND:USC00416060	MORGAN MILL TX US	313.9	32.36667	-98.16667	19911119	9999	9999	0	0	0
GHCND:USC00416060	MORGAN MILL TX US	313.9	32.36667	-98.16667	19911120	9999	9999	0	0	0
GHCND:USC00416060	MORGAN MILL TX US	313.9	32.36667	-98.16667	19911121	9999	9999	0	0	0
GHCND:USC00416060	MORGAN MILL TX US	313.9	32.36667	-98.16667	19911122	9999	9999	0	0	0
GHCND:USC00416060	MORGAN MILL TX US	313.9	32.36667	-98.16667	19911123	9999	9999	0	0	0
GHCND:USC00416060	MORGAN MILL TX US	313.9	32.36667	-98.16667	19911124	9999	9999	0	0	0
GHCND:USC00416060	MORGAN MILL TX US	313.9	32.36667	-98.16667	19911125	9999	9999	0	0	0
GHCND:USC00416060	MORGAN MILL TX US	313.9	32.36667	-98.16667	19911126	9999	9999	0	0	0
GHCND:USC00416060	MORGAN MILL TX US	313.9	32.36667	-98.16667	19911127	9999	9999	0	0	0
GHCND:USC00416060	MORGAN MILL TX US	313.9	32.36667	-98.16667	19911128	9999	9999	0	0	0
GHCND:USC00416060	MORGAN MILL TX US	313.9	32.36667	-98.16667	19911129	9999	9999	0	0	0
GHCND:USC00416060	MORGAN MILL TX US	313.9	32.36667	-98.16667	19911130	9999	9999	0	0	0
GHCND:USC00416060	MORGAN MILL TX US	313.9	32.36667	-98.16667	19911201	9999	9999	20	0	0
GHCND:USC00416060	MORGAN MILL TX US	313.9	32.36667	-98.16667	19911202	9999	9999	102	0	0
GHCND:USC00416060	MORGAN MILL TX US	313.9	32.36667	-98.16667	19911203	9999	9999	0	0	0

STATION	STATION_NAME	ELEVATION	LATITUDE	LONGITUDE	DATE	DAPR	MDPR	PRCP	SNOW	SNWD
GHCND:USC00416060	MORGAN MILL TX US	313.9	32.36667	-98.16667	19911204	9999	9999	0	0	0
GHCND:USC00416060	MORGAN MILL TX US	313.9	32.36667	-98.16667	19911205	9999	9999	0	0	0
GHCND:USC00416060	MORGAN MILL TX US	313.9	32.36667	-98.16667	19911206	9999	9999	0	0	0
GHCND:USC00416060	MORGAN MILL TX US	313.9	32.36667	-98.16667	19911207	9999	9999	0	0	0
GHCND:USC00416060	MORGAN MILL TX US	313.9	32.36667	-98.16667	19911208	9999	9999	0	0	0
GHCND:USC00416060	MORGAN MILL TX US	313.9	32.36667	-98.16667	19911209	9999	9999	71	0	0
GHCND:USC00416060	MORGAN MILL TX US	313.9	32.36667	-98.16667	19911210	9999	9999	0	0	0
GHCND:USC00416060	MORGAN MILL TX US	313.9	32.36667	-98.16667	19911211	9999	9999	69	0	0
GHCND:USC00416060	MORGAN MILL TX US	313.9	32.36667	-98.16667	19911212	9999	9999	216	0	0
GHCND:USC00416060	MORGAN MILL TX US	313.9	32.36667	-98.16667	19911213	9999	9999	0	0	0
GHCND:USC00416060	MORGAN MILL TX US	313.9	32.36667	-98.16667	19911214	9999	9999	0	0	0
GHCND:USC00416060	MORGAN MILL TX US	313.9	32.36667	-98.16667	19911215	9999	9999	0	0	0
GHCND:USC00416060	MORGAN MILL TX US	313.9	32.36667	-98.16667	19911216	9999	9999	0	0	0
GHCND:USC00416060	MORGAN MILL TX US	313.9	32.36667	-98.16667	19911217	9999	9999	0	0	0
GHCND:USC00416060	MORGAN MILL TX US	313.9	32.36667	-98.16667	19911218	9999	9999	13	0	0
GHCND:USC00416060	MORGAN MILL TX US	313.9	32.36667	-98.16667	19911219	9999	9999	305	0	0
GHCND:USC00416060	MORGAN MILL TX US	313.9	32.36667	-98.16667	19911220	9999	9999	660	0	0
GHCND:USC00416060	MORGAN MILL TX US	313.9	32.36667	-98.16667	19911221	9999	9999	470	0	0
GHCND:USC00416060	MORGAN MILL TX US	313.9	32.36667	-98.16667	19911222	9999	9999	102	0	0
GHCND:USC00416060	MORGAN MILL TX US	313.9	32.36667	-98.16667	19911223	9999	9999	0	0	0
GHCND:USC00416060	MORGAN MILL TX US	313.9	32.36667	-98.16667	19911224	9999	9999	0	0	0
GHCND:USC00416060	MORGAN MILL TX US	313.9	32.36667	-98.16667	19911225	9999	9999	0	0	0
GHCND:USC00416060	MORGAN MILL TX US	313.9	32.36667	-98.16667	19911226	9999	9999	114	0	0
GHCND:USC00416060	MORGAN MILL TX US	313.9	32.36667	-98.16667	19911227	9999	9999	0	0	0
GHCND:USC00416060	MORGAN MILL TX US	313.9	32.36667	-98.16667	19911228	9999	9999	0	0	0
GHCND:USC00416060	MORGAN MILL TX US	313.9	32.36667	-98.16667	19911229	9999	9999	0	0	0
GHCND:USC00416060	MORGAN MILL TX US	313.9	32.36667	-98.16667	19911230	9999	9999	0	0	0
GHCND:USC00416060	MORGAN MILL TX US	313.9	32.36667	-98.16667	19911231	9999	9999	0	0	0
GHCND:USC00416060	MORGAN MILL TX US	313.9	32.36667	-98.16667	19920101	9999	9999	114	0	0
GHCND:USC00416060	MORGAN MILL TX US	313.9	32.36667	-98.16667	19920102	9999	9999	0	0	0
GHCND:USC00416060	MORGAN MILL TX US	313.9	32.36667	-98.16667	19920103	9999	9999	0	0	0
GHCND:USC00416060	MORGAN MILL TX US	313.9	32.36667	-98.16667	19920104	9999	9999	0	0	0
GHCND:USC00416060	MORGAN MILL TX US	313.9	32.36667	-98.16667	19920105	9999	9999	0	0	0
GHCND:USC00416060	MORGAN MILL TX US	313.9	32.36667	-98.16667	19920106	9999	9999	0	0	0
GHCND:USC00416060	MORGAN MILL TX US	313.9	32.36667	-98.16667	19920107	9999	9999	0	0	0
GHCND:USC00416060	MORGAN MILL TX US	313.9	32.36667	-98.16667	19920108	9999	9999	0	0	0
GHCND:USC00416060	MORGAN MILL TX US	313.9	32.36667	-98.16667	19920109	9999	9999	0	0	0
GHCND:USC00416060	MORGAN MILL TX US	313.9	32.36667	-98.16667	19920110	9999	9999	0	0	0
GHCND:USC00416060	MORGAN MILL TX US	313.9	32.36667	-98.16667	19920111	9999	9999	0	0	0
GHCND:USC00416060	MORGAN MILL TX US	313.9	32.36667	-98.16667	19920112	9999	9999	48	0	0
GHCND:USC00416060	MORGAN MILL TX US	313.9	32.36667	-98.16667	19920113	9999	9999	0	0	0

STATION	STATION_NAME	ELEVATION	LATITUDE	LONGITUDE	DATE	DAPR	MDPR	PRCP	SNOW	SNWD
GHCND:USC00416060	MORGAN MILL TX US	313.9	32.36667	-98.16667	19920114	9999	9999	0	0	0
GHCND:USC00416060	MORGAN MILL TX US	313.9	32.36667	-98.16667	19920115	9999	9999	0	0	0
GHCND:USC00416060	MORGAN MILL TX US	313.9	32.36667	-98.16667	19920116	9999	9999	0	0	0
GHCND:USC00416060	MORGAN MILL TX US	313.9	32.36667	-98.16667	19920117	9999	9999	0	0	0
GHCND:USC00416060	MORGAN MILL TX US	313.9	32.36667	-98.16667	19920118	9999	9999	203	9999	9999
GHCND:USC00416060	MORGAN MILL TX US	313.9	32.36667	-98.16667	19920119	9999	9999	51	9999	9999
GHCND:USC00416060	MORGAN MILL TX US	313.9	32.36667	-98.16667	19920120	9999	9999	0	0	0
GHCND:USC00416060	MORGAN MILL TX US	313.9	32.36667	-98.16667	19920121	9999	9999	0	0	0
GHCND:USC00416060	MORGAN MILL TX US	313.9	32.36667	-98.16667	19920122	9999	9999	51	0	0
GHCND:USC00416060	MORGAN MILL TX US	313.9	32.36667	-98.16667	19920123	9999	9999	0	0	0
GHCND:USC00416060	MORGAN MILL TX US	313.9	32.36667	-98.16667	19920124	9999	9999	0	0	0
GHCND:USC00416060	MORGAN MILL TX US	313.9	32.36667	-98.16667	19920125	9999	9999	0	0	0
GHCND:USC00416060	MORGAN MILL TX US	313.9	32.36667	-98.16667	19920126	9999	9999	10	0	0
GHCND:USC00416060	MORGAN MILL TX US	313.9	32.36667	-98.16667	19920127	9999	9999	284	0	0
GHCND:USC00416060	MORGAN MILL TX US	313.9	32.36667	-98.16667	19920128	9999	9999	3	0	0
GHCND:USC00416060	MORGAN MILL TX US	313.9	32.36667	-98.16667	19920129	9999	9999	28	0	0
GHCND:USC00416060	MORGAN MILL TX US	313.9	32.36667	-98.16667	19920130	9999	9999	0	0	0
GHCND:USC00416060	MORGAN MILL TX US	313.9	32.36667	-98.16667	19920131	9999	9999	0	0	0
GHCND:USC00416060	MORGAN MILL TX US	313.9	32.36667	-98.16667	19920201	9999	9999	0	0	0
GHCND:USC00416060	MORGAN MILL TX US	313.9	32.36667	-98.16667	19920202	9999	9999	3	0	0
GHCND:USC00416060	MORGAN MILL TX US	313.9	32.36667	-98.16667	19920203	9999	9999	122	0	0
GHCND:USC00416060	MORGAN MILL TX US	313.9	32.36667	-98.16667	19920204	9999	9999	457	0	0
GHCND:USC00416060	MORGAN MILL TX US	313.9	32.36667	-98.16667	19920205	9999	9999	0	0	0
GHCND:USC00416060	MORGAN MILL TX US	313.9	32.36667	-98.16667	19920206	9999	9999	0	0	0
GHCND:USC00416060	MORGAN MILL TX US	313.9	32.36667	-98.16667	19920207	9999	9999	0	0	0
GHCND:USC00416060	MORGAN MILL TX US	313.9	32.36667	-98.16667	19920208	9999	9999	0	0	0
GHCND:USC00416060	MORGAN MILL TX US	313.9	32.36667	-98.16667	19920209	9999	9999	0	0	0
GHCND:USC00416060	MORGAN MILL TX US	313.9	32.36667	-98.16667	19920210	9999	9999	0	0	0
GHCND:USC00416060	MORGAN MILL TX US	313.9	32.36667	-98.16667	19920211	9999	9999	0	0	0
GHCND:USC00416060	MORGAN MILL TX US	313.9	32.36667	-98.16667	19920212	9999	9999	0	0	0
GHCND:USC00416060	MORGAN MILL TX US	313.9	32.36667	-98.16667	19920213	9999	9999	0	0	0
GHCND:USC00416060	MORGAN MILL TX US	313.9	32.36667	-98.16667	19920214	9999	9999	0	0	0
GHCND:USC00416060	MORGAN MILL TX US	313.9	32.36667	-98.16667	19920215	9999	9999	0	0	0
GHCND:USC00416060	MORGAN MILL TX US	313.9	32.36667	-98.16667	19920216	9999	9999	0	0	0
GHCND:USC00416060	MORGAN MILL TX US	313.9	32.36667	-98.16667	19920217	9999	9999	0	0	0
GHCND:USC00416060	MORGAN MILL TX US	313.9	32.36667	-98.16667	19920218	9999	9999	0	0	0
GHCND:USC00416060	MORGAN MILL TX US	313.9	32.36667	-98.16667	19920219	9999	9999	0	0	0
GHCND:USC00416060	MORGAN MILL TX US	313.9	32.36667	-98.16667	19920220	9999	9999	0	0	0
GHCND:USC00416060	MORGAN MILL TX US	313.9	32.36667	-98.16667	19920221	9999	9999	0	0	0
GHCND:USC00416060	MORGAN MILL TX US	313.9	32.36667	-98.16667	19920222	9999	9999	0	0	0
GHCND:USC00416060	MORGAN MILL TX US	313.9	32.36667	-98.16667	19920223	9999	9999	0	0	0

STATION	STATION_NAME	ELEVATION	LATITUDE	LONGITUDE	DATE	DAPR	MDPR	PRCP	SNOW	SNWD
GHCND:USC00416060	MORGAN MILL TX US	313.9	32.36667	-98.16667	19920224	9999	9999	0	0	0
GHCND:USC00416060	MORGAN MILL TX US	313.9	32.36667	-98.16667	19920225	9999	9999	533	0	0
GHCND:USC00416060	MORGAN MILL TX US	313.9	32.36667	-98.16667	19920226	9999	9999	0	0	0
GHCND:USC00416060	MORGAN MILL TX US	313.9	32.36667	-98.16667	19920227	9999	9999	0	0	0
GHCND:USC00416060	MORGAN MILL TX US	313.9	32.36667	-98.16667	19920228	9999	9999	0	0	0
GHCND:USC00416060	MORGAN MILL TX US	313.9	32.36667	-98.16667	19920229	9999	9999	0	0	0
GHCND:USC00416060	MORGAN MILL TX US	313.9	32.36667	-98.16667	19920301	9999	9999	0	0	0
GHCND:USC00416060	MORGAN MILL TX US	313.9	32.36667	-98.16667	19920302	9999	9999	0	0	0
GHCND:USC00416060	MORGAN MILL TX US	313.9	32.36667	-98.16667	19920303	9999	9999	0	0	0
GHCND:USC00416060	MORGAN MILL TX US	313.9	32.36667	-98.16667	19920304	9999	9999	89	0	0
GHCND:USC00416060	MORGAN MILL TX US	313.9	32.36667	-98.16667	19920305	9999	9999	0	0	0
GHCND:USC00416060	MORGAN MILL TX US	313.9	32.36667	-98.16667	19920306	9999	9999	0	0	0
GHCND:USC00416060	MORGAN MILL TX US	313.9	32.36667	-98.16667	19920307	9999	9999	0	0	0
GHCND:USC00416060	MORGAN MILL TX US	313.9	32.36667	-98.16667	19920308	9999	9999	0	0	0
GHCND:USC00416060	MORGAN MILL TX US	313.9	32.36667	-98.16667	19920309	9999	9999	51	0	0
GHCND:USC00416060	MORGAN MILL TX US	313.9	32.36667	-98.16667	19920310	9999	9999	0	0	0
GHCND:USC00416060	MORGAN MILL TX US	313.9	32.36667	-98.16667	19920311	9999	9999	0	0	0
GHCND:USC00416060	MORGAN MILL TX US	313.9	32.36667	-98.16667	19920312	9999	9999	0	0	0
GHCND:USC00416060	MORGAN MILL TX US	313.9	32.36667	-98.16667	19920313	9999	9999	0	0	0
GHCND:USC00416060	MORGAN MILL TX US	313.9	32.36667	-98.16667	19920314	9999	9999	0	0	0
GHCND:USC00416060	MORGAN MILL TX US	313.9	32.36667	-98.16667	19920315	9999	9999	0	0	0
GHCND:USC00416060	MORGAN MILL TX US	313.9	32.36667	-98.16667	19920316	9999	9999	0	0	0
GHCND:USC00416060	MORGAN MILL TX US	313.9	32.36667	-98.16667	19920317	9999	9999	0	0	0
GHCND:USC00416060	MORGAN MILL TX US	313.9	32.36667	-98.16667	19920318	9999	9999	69	0	0
GHCND:USC00416060	MORGAN MILL TX US	313.9	32.36667	-98.16667	19920319	9999	9999	0	0	0
GHCND:USC00416060	MORGAN MILL TX US	313.9	32.36667	-98.16667	19920320	9999	9999	0	0	0
GHCND:USC00416060	MORGAN MILL TX US	313.9	32.36667	-98.16667	19920321	9999	9999	0	0	0
GHCND:USC00416060	MORGAN MILL TX US	313.9	32.36667	-98.16667	19920322	9999	9999	0	0	0
GHCND:USC00416060	MORGAN MILL TX US	313.9	32.36667	-98.16667	19920323	9999	9999	0	0	0
GHCND:USC00416060	MORGAN MILL TX US	313.9	32.36667	-98.16667	19920324	9999	9999	0	0	0
GHCND:USC00416060	MORGAN MILL TX US	313.9	32.36667	-98.16667	19920325	9999	9999	0	0	0
GHCND:USC00416060	MORGAN MILL TX US	313.9	32.36667	-98.16667	19920326	9999	9999	0	0	0
GHCND:USC00416060	MORGAN MILL TX US	313.9	32.36667	-98.16667	19920327	9999	9999	0	0	0
GHCND:USC00416060	MORGAN MILL TX US	313.9	32.36667	-98.16667	19920328	9999	9999	25	0	0
GHCND:USC00416060	MORGAN MILL TX US	313.9	32.36667	-98.16667	19920329	9999	9999	0	0	0
GHCND:USC00416060	MORGAN MILL TX US	313.9	32.36667	-98.16667	19920330	9999	9999	0	0	0
GHCND:USC00416060	MORGAN MILL TX US	313.9	32.36667	-98.16667	19920331	9999	9999	0	0	0
GHCND:USC00416060	MORGAN MILL TX US	313.9	32.36667	-98.16667	19920401	9999	9999	51	0	0
GHCND:USC00416060	MORGAN MILL TX US	313.9	32.36667	-98.16667	19920402	9999	9999	0	0	0
GHCND:USC00416060	MORGAN MILL TX US	313.9	32.36667	-98.16667	19920403	9999	9999	0	0	0
GHCND:USC00416060	MORGAN MILL TX US	313.9	32.36667	-98.16667	19920404	9999	9999	0	0	0





STATION	STATION_NAME	ELEVATION	LATITUDE	LONGITUDE	DATE	DAPR	MDPR	PRCP	SNOW	SNWD
GHCND:USC00416060	MORGAN MILL TX US	313.9	32.36667	-98.16667	19920516	9999	9999	13	0	0
GHCND:USC00416060	MORGAN MILL TX US	313.9	32.36667	-98.16667	19920517	9999	9999	330	0	0
GHCND:USC00416060	MORGAN MILL TX US	313.9	32.36667	-98.16667	19920518	9999	9999	25	0	0
GHCND:USC00416060	MORGAN MILL TX US	313.9	32.36667	-98.16667	19920519	9999	9999	0	0	0
GHCND:USC00416060	MORGAN MILL TX US	313.9	32.36667	-98.16667	19920520	9999	9999	38	0	0
GHCND:USC00416060	MORGAN MILL TX US	313.9	32.36667	-98.16667	19920521	9999	9999	178	0	0
GHCND:USC00416060	MORGAN MILL TX US	313.9	32.36667	-98.16667	19920522	9999	9999	0	0	0
GHCND:USC00416060	MORGAN MILL TX US	313.9	32.36667	-98.16667	19920523	9999	9999	102	0	0
GHCND:USC00416060	MORGAN MILL TX US	313.9	32.36667	-98.16667	19920524	9999	9999	0	0	0
GHCND:USC00416060	MORGAN MILL TX US	313.9	32.36667	-98.16667	19920525	9999	9999	140	0	0
GHCND:USC00416060	MORGAN MILL TX US	313.9	32.36667	-98.16667	19920526	9999	9999	178	0	0
GHCND:USC00416060	MORGAN MILL TX US	313.9	32.36667	-98.16667	19920527	9999	9999	0	0	0
GHCND:USC00416060	MORGAN MILL TX US	313.9	32.36667	-98.16667	19920528	9999	9999	203	0	0
GHCND:USC00416060	MORGAN MILL TX US	313.9	32.36667	-98.16667	19920529	9999	9999	25	0	0
GHCND:USC00416060	MORGAN MILL TX US	313.9	32.36667	-98.16667	19920530	9999	9999	0	0	0
GHCND:USC00416060	MORGAN MILL TX US	313.9	32.36667	-98.16667	19920531	9999	9999	25	0	0
GHCND:USC00416060	MORGAN MILL TX US	313.9	32.36667	-98.16667	19920601	9999	9999	0	0	0
GHCND:USC00416060	MORGAN MILL TX US	313.9	32.36667	-98.16667	19920602	9999	9999	165	0	0
GHCND:USC00416060	MORGAN MILL TX US	313.9	32.36667	-98.16667	19920603	9999	9999	0	0	0
GHCND:USC00416060	MORGAN MILL TX US	313.9	32.36667	-98.16667	19920604	9999	9999	0	0	0
GHCND:USC00416060	MORGAN MILL TX US	313.9	32.36667	-98.16667	19920605	9999	9999	0	0	0
GHCND:USC00416060	MORGAN MILL TX US	313.9	32.36667	-98.16667	19920606	9999	9999	51	0	0
GHCND:USC00416060	MORGAN MILL TX US	313.9	32.36667	-98.16667	19920607	9999	9999	0	0	0
GHCND:USC00416060	MORGAN MILL TX US	313.9	32.36667	-98.16667	19920608	9999	9999	0	0	0
GHCND:USC00416060	MORGAN MILL TX US	313.9	32.36667	-98.16667	19920609	9999	9999	13	0	0
GHCND:USC00416060	MORGAN MILL TX US	313.9	32.36667	-98.16667	19920610	9999	9999	0	0	0
GHCND:USC00416060	MORGAN MILL TX US	313.9	32.36667	-98.16667	19920611	9999	9999	330	0	0
GHCND:USC00416060	MORGAN MILL TX US	313.9	32.36667	-98.16667	19920612	9999	9999	0	0	0
GHCND:USC00416060	MORGAN MILL TX US	313.9	32.36667	-98.16667	19920613	9999	9999	13	0	0
GHCND:USC00416060	MORGAN MILL TX US	313.9	32.36667	-98.16667	19920614	9999	9999	0	0	0
GHCND:USC00416060	MORGAN MILL TX US	313.9	32.36667	-98.16667	19920615	9999	9999	0	0	0
GHCND:USC00416060	MORGAN MILL TX US	313.9	32.36667	-98.16667	19920616	9999	9999	0	0	0
GHCND:USC00416060	MORGAN MILL TX US	313.9	32.36667	-98.16667	19920617	9999	9999	0	0	0
GHCND:USC00416060	MORGAN MILL TX US	313.9	32.36667	-98.16667	19920618	9999	9999	0	0	0
GHCND:USC00416060	MORGAN MILL TX US	313.9	32.36667	-98.16667	19920619	9999	9999	0	0	0
GHCND:USC00416060	MORGAN MILL TX US	313.9	32.36667	-98.16667	19920620	9999	9999	0	0	0
GHCND:USC00416060	MORGAN MILL TX US	313.9	32.36667	-98.16667	19920621	9999	9999	0	0	0
GHCND:USC00416060	MORGAN MILL TX US	313.9	32.36667	-98.16667	19920622	9999	9999	89	0	0
GHCND:USC00416060	MORGAN MILL TX US	313.9	32.36667	-98.16667	19920623	9999	9999	51	0	0
GHCND:USC00416060	MORGAN MILL TX US	313.9	32.36667	-98.16667	19920624	9999	9999	0	0	0
GHCND:USC00416060	MORGAN MILL TX US	313.9	32.36667	-98.16667	19920625	9999	9999	0	0	0

STATION	STATION_NAME	ELEVATION	LATITUDE	LONGITUDE	DATE	DAPR	MDPR	PRCP	SNOW	SNWD
GHCND:USC00416060	MORGAN MILL TX US	313.9	32.36667	-98.16667	19920626	9999	9999	152	0	0
GHCND:USC00416060	MORGAN MILL TX US	313.9	32.36667	-98.16667	19920627	9999	9999	51	0	0
GHCND:USC00416060	MORGAN MILL TX US	313.9	32.36667	-98.16667	19920628	9999	9999	0	0	0
GHCND:USC00416060	MORGAN MILL TX US	313.9	32.36667	-98.16667	19920629	9999	9999	114	0	0
GHCND:USC00416060	MORGAN MILL TX US	313.9	32.36667	-98.16667	19920630	9999	9999	0	0	0
GHCND:USC00416060	MORGAN MILL TX US	313.9	32.36667	-98.16667	19920701	9999	9999	0	0	0
GHCND:USC00416060	MORGAN MILL TX US	313.9	32.36667	-98.16667	19920702	9999	9999	0	0	0
GHCND:USC00416060	MORGAN MILL TX US	313.9	32.36667	-98.16667	19920703	9999	9999	0	0	0
GHCND:USC00416060	MORGAN MILL TX US	313.9	32.36667	-98.16667	19920704	9999	9999	0	0	0
GHCND:USC00416060	MORGAN MILL TX US	313.9	32.36667	-98.16667	19920705	9999	9999	0	0	0
GHCND:USC00416060	MORGAN MILL TX US	313.9	32.36667	-98.16667	19920706	9999	9999	0	0	0
GHCND:USC00416060	MORGAN MILL TX US	313.9	32.36667	-98.16667	19920707	9999	9999	0	0	0
GHCND:USC00416060	MORGAN MILL TX US	313.9	32.36667	-98.16667	19920708	9999	9999	0	0	0
GHCND:USC00416060	MORGAN MILL TX US	313.9	32.36667	-98.16667	19920709	9999	9999	0	0	0
GHCND:USC00416060	MORGAN MILL TX US	313.9	32.36667	-98.16667	19920710	9999	9999	0	0	0
GHCND:USC00416060	MORGAN MILL TX US	313.9	32.36667	-98.16667	19920711	9999	9999	0	0	0
GHCND:USC00416060	MORGAN MILL TX US	313.9	32.36667	-98.16667	19920712	9999	9999	0	0	0
GHCND:USC00416060	MORGAN MILL TX US	313.9	32.36667	-98.16667	19920713	9999	9999	0	0	0
GHCND:USC00416060	MORGAN MILL TX US	313.9	32.36667	-98.16667	19920714	9999	9999	0	0	0
GHCND:USC00416060	MORGAN MILL TX US	313.9	32.36667	-98.16667	19920715	9999	9999	0	0	0
GHCND:USC00416060	MORGAN MILL TX US	313.9	32.36667	-98.16667	19920716	9999	9999	0	0	0
GHCND:USC00416060	MORGAN MILL TX US	313.9	32.36667	-98.16667	19920717	9999	9999	0	0	0
GHCND:USC00416060	MORGAN MILL TX US	313.9	32.36667	-98.16667	19920718	9999	9999	25	0	0
GHCND:USC00416060	MORGAN MILL TX US	313.9	32.36667	-98.16667	19920719	9999	9999	0	0	0
GHCND:USC00416060	MORGAN MILL TX US	313.9	32.36667	-98.16667	19920720	9999	9999	64	0	0
GHCND:USC00416060	MORGAN MILL TX US	313.9	32.36667	-98.16667	19920721	9999	9999	89	0	0
GHCND:USC00416060	MORGAN MILL TX US	313.9	32.36667	-98.16667	19920722	9999	9999	38	0	0
GHCND:USC00416060	MORGAN MILL TX US	313.9	32.36667	-98.16667	19920723	9999	9999	0	0	0
GHCND:USC00416060	MORGAN MILL TX US	313.9	32.36667	-98.16667	19920724	9999	9999	0	0	0
GHCND:USC00416060	MORGAN MILL TX US	313.9	32.36667	-98.16667	19920725	9999	9999	0	0	0
GHCND:USC00416060	MORGAN MILL TX US	313.9	32.36667	-98.16667	19920726	9999	9999	0	0	0
GHCND:USC00416060	MORGAN MILL TX US	313.9	32.36667	-98.16667	19920727	9999	9999	0	0	0
GHCND:USC00416060	MORGAN MILL TX US	313.9	32.36667	-98.16667	19920728	9999	9999	38	0	0
GHCND:USC00416060	MORGAN MILL TX US	313.9	32.36667	-98.16667	19920729	9999	9999	229	0	0
GHCND:USC00416060	MORGAN MILL TX US	313.9	32.36667	-98.16667	19920730	9999	9999	0	0	0
GHCND:USC00416060	MORGAN MILL TX US	313.9	32.36667	-98.16667	19920731	9999	9999	51	0	0
GHCND:USC00416060	MORGAN MILL TX US	313.9	32.36667	-98.16667	19920801	9999	9999	0	0	0
GHCND:USC00416060	MORGAN MILL TX US	313.9	32.36667	-98.16667	19920802	9999	9999	0	0	0
GHCND:USC00416060	MORGAN MILL TX US	313.9	32.36667	-98.16667	19920803	9999	9999	127	0	0
GHCND:USC00416060	MORGAN MILL TX US	313.9	32.36667	-98.16667	19920804	9999	9999	0	0	0
GHCND:USC00416060	MORGAN MILL TX US	313.9	32.36667	-98.16667	19920805	9999	9999	0	0	0







STATION	STATION_NAME	ELEVATION	LATITUDE	LONGITUDE	DATE	DAPR	MDPR	PRCP	SNOW	SNWD
GHCND:USC00416060	MORGAN MILL TX US	313.9	32.36667	-98.16667	19921207	9999	9999	0	0	0
GHCND:USC00416060	MORGAN MILL TX US	313.9	32.36667	-98.16667	19921208	9999	9999	0	0	0
GHCND:USC00416060	MORGAN MILL TX US	313.9	32.36667	-98.16667	19921209	9999	9999	84	0	0
GHCND:USC00416060	MORGAN MILL TX US	313.9	32.36667	-98.16667	19921210	9999	9999	0	0	0
GHCND:USC00416060	MORGAN MILL TX US	313.9	32.36667	-98.16667	19921211	9999	9999	0	0	0
GHCND:USC00416060	MORGAN MILL TX US	313.9	32.36667	-98.16667	19921212	9999	9999	0	0	0
GHCND:USC00416060	MORGAN MILL TX US	313.9	32.36667	-98.16667	19921213	9999	9999	8	0	0
GHCND:USC00416060	MORGAN MILL TX US	313.9	32.36667	-98.16667	19921214	9999	9999	597	0	0
GHCND:USC00416060	MORGAN MILL TX US	313.9	32.36667	-98.16667	19921215	9999	9999	89	0	0
GHCND:USC00416060	MORGAN MILL TX US	313.9	32.36667	-98.16667	19921216	9999	9999	38	0	0
GHCND:USC00416060	MORGAN MILL TX US	313.9	32.36667	-98.16667	19921217	9999	9999	0	0	0
GHCND:USC00416060	MORGAN MILL TX US	313.9	32.36667	-98.16667	19921218	9999	9999	0	0	0
GHCND:USC00416060	MORGAN MILL TX US	313.9	32.36667	-98.16667	19921219	9999	9999	0	0	0
GHCND:USC00416060	MORGAN MILL TX US	313.9	32.36667	-98.16667	19921220	9999	9999	0	0	0
GHCND:USC00416060	MORGAN MILL TX US	313.9	32.36667	-98.16667	19921221	9999	9999	0	0	0
GHCND:USC00416060	MORGAN MILL TX US	313.9	32.36667	-98.16667	19921222	9999	9999	0	0	0
GHCND:USC00416060	MORGAN MILL TX US	313.9	32.36667	-98.16667	19921223	9999	9999	0	0	0
GHCND:USC00416060	MORGAN MILL TX US	313.9	32.36667	-98.16667	19921224	9999	9999	0	0	0
GHCND:USC00416060	MORGAN MILL TX US	313.9	32.36667	-98.16667	19921225	9999	9999	0	0	0
GHCND:USC00416060	MORGAN MILL TX US	313.9	32.36667	-98.16667	19921226	9999	9999	0	0	0
GHCND:USC00416060	MORGAN MILL TX US	313.9	32.36667	-98.16667	19921227	9999	9999	0	0	0
GHCND:USC00416060	MORGAN MILL TX US	313.9	32.36667	-98.16667	19921228	9999	9999	0	0	0
GHCND:USC00416060	MORGAN MILL TX US	313.9	32.36667	-98.16667	19921229	9999	9999	0	0	0
GHCND:USC00416060	MORGAN MILL TX US	313.9	32.36667	-98.16667	19921230	9999	9999	0	0	0
GHCND:USC00416060	MORGAN MILL TX US	313.9	32.36667	-98.16667	19921231	9999	9999	0	0	0
GHCND:USC00416060	MORGAN MILL TX US	313.9	32.36667	-98.16667	19930101	9999	9999	76	0	0
GHCND:USC00416060	MORGAN MILL TX US	313.9	32.36667	-98.16667	19930102	9999	9999	0	0	0
GHCND:USC00416060	MORGAN MILL TX US	313.9	32.36667	-98.16667	19930103	9999	9999	0	0	0
GHCND:USC00416060	MORGAN MILL TX US	313.9	32.36667	-98.16667	19930104	9999	9999	36	0	0
GHCND:USC00416060	MORGAN MILL TX US	313.9	32.36667	-98.16667	19930105	9999	9999	0	0	0
GHCND:USC00416060	MORGAN MILL TX US	313.9	32.36667	-98.16667	19930106	9999	9999	10	0	0
GHCND:USC00416060	MORGAN MILL TX US	313.9	32.36667	-98.16667	19930107	9999	9999	38	0	0
GHCND:USC00416060	MORGAN MILL TX US	313.9	32.36667	-98.16667	19930108	9999	9999	25	0	0
GHCND:USC00416060	MORGAN MILL TX US	313.9	32.36667	-98.16667	19930109	9999	9999	64	0	0
GHCND:USC00416060	MORGAN MILL TX US	313.9	32.36667	-98.16667	19930110	9999	9999	0	0	0
GHCND:USC00416060	MORGAN MILL TX US	313.9	32.36667	-98.16667	19930111	9999	9999	51	0	0
GHCND:USC00416060	MORGAN MILL TX US	313.9	32.36667	-98.16667	19930112	9999	9999	0	0	0
GHCND:USC00416060	MORGAN MILL TX US	313.9	32.36667	-98.16667	19930113	9999	9999	0	0	0
GHCND:USC00416060	MORGAN MILL TX US	313.9	32.36667	-98.16667	19930114	9999	9999	0	0	0
GHCND:USC00416060	MORGAN MILL TX US	313.9	32.36667	-98.16667	19930115	9999	9999	0	0	0
GHCND:USC00416060	MORGAN MILL TX US	313.9	32.36667	-98.16667	19930116	9999	9999	0	0	0

STATION	STATION_NAME	ELEVATION	LATITUDE	LONGITUDE	DATE	DAPR	MDPR	PRCP	SNOW	SNWD
GHCND:USC00416060	MORGAN MILL TX US	313.9	32.36667	-98.16667	19930117	9999	9999	0	0	0
GHCND:USC00416060	MORGAN MILL TX US	313.9	32.36667	-98.16667	19930118	9999	9999	0	0	0
GHCND:USC00416060	MORGAN MILL TX US	313.9	32.36667	-98.16667	19930119	9999	9999	25	0	0
GHCND:USC00416060	MORGAN MILL TX US	313.9	32.36667	-98.16667	19930120	9999	9999	152	0	0
GHCND:USC00416060	MORGAN MILL TX US	313.9	32.36667	-98.16667	19930121	9999	9999	0	0	0
GHCND:USC00416060	MORGAN MILL TX US	313.9	32.36667	-98.16667	19930122	9999	9999	0	0	0
GHCND:USC00416060	MORGAN MILL TX US	313.9	32.36667	-98.16667	19930123	9999	9999	0	0	0
GHCND:USC00416060	MORGAN MILL TX US	313.9	32.36667	-98.16667	19930124	9999	9999	0	0	0
GHCND:USC00416060	MORGAN MILL TX US	313.9	32.36667	-98.16667	19930125	9999	9999	0	0	0
GHCND:USC00416060	MORGAN MILL TX US	313.9	32.36667	-98.16667	19930126	9999	9999	0	0	0
GHCND:USC00416060	MORGAN MILL TX US	313.9	32.36667	-98.16667	19930127	9999	9999	0	0	0
GHCND:USC00416060	MORGAN MILL TX US	313.9	32.36667	-98.16667	19930128	9999	9999	0	0	0
GHCND:USC00416060	MORGAN MILL TX US	313.9	32.36667	-98.16667	19930129	9999	9999	89	0	0
GHCND:USC00416060	MORGAN MILL TX US	313.9	32.36667	-98.16667	19930130	9999	9999	51	0	0
GHCND:USC00416060	MORGAN MILL TX US	313.9	32.36667	-98.16667	19930131	9999	9999	0	0	0
GHCND:USC00416060	MORGAN MILL TX US	313.9	32.36667	-98.16667	19930201	9999	9999	0	0	0
GHCND:USC00416060	MORGAN MILL TX US	313.9	32.36667	-98.16667	19930202	9999	9999	0	0	0
GHCND:USC00416060	MORGAN MILL TX US	313.9	32.36667	-98.16667	19930203	9999	9999	0	0	0
GHCND:USC00416060	MORGAN MILL TX US	313.9	32.36667	-98.16667	19930204	9999	9999	0	0	0
GHCND:USC00416060	MORGAN MILL TX US	313.9	32.36667	-98.16667	19930205	9999	9999	0	0	0
GHCND:USC00416060	MORGAN MILL TX US	313.9	32.36667	-98.16667	19930206	9999	9999	0	0	0
GHCND:USC00416060	MORGAN MILL TX US	313.9	32.36667	-98.16667	19930207	9999	9999	0	0	0
GHCND:USC00416060	MORGAN MILL TX US	313.9	32.36667	-98.16667	19930208	9999	9999	0	0	0
GHCND:USC00416060	MORGAN MILL TX US	313.9	32.36667	-98.16667	19930209	9999	9999	0	0	0
GHCND:USC00416060	MORGAN MILL TX US	313.9	32.36667	-98.16667	19930210	9999	9999	64	0	0
GHCND:USC00416060	MORGAN MILL TX US	313.9	32.36667	-98.16667	19930211	9999	9999	0	0	0
GHCND:USC00416060	MORGAN MILL TX US	313.9	32.36667	-98.16667	19930212	9999	9999	0	0	0
GHCND:USC00416060	MORGAN MILL TX US	313.9	32.36667	-98.16667	19930213	9999	9999	0	0	0
GHCND:USC00416060	MORGAN MILL TX US	313.9	32.36667	-98.16667	19930214	9999	9999	0	0	0
GHCND:USC00416060	MORGAN MILL TX US	313.9	32.36667	-98.16667	19930215	9999	9999	127	0	0
GHCND:USC00416060	MORGAN MILL TX US	313.9	32.36667	-98.16667	19930216	9999	9999	0	0	0
GHCND:USC00416060	MORGAN MILL TX US	313.9	32.36667	-98.16667	19930217	9999	9999	0	0	0
GHCND:USC00416060	MORGAN MILL TX US	313.9	32.36667	-98.16667	19930218	9999	9999	0	0	0
GHCND:USC00416060	MORGAN MILL TX US	313.9	32.36667	-98.16667	19930219	9999	9999	0	0	0
GHCND:USC00416060	MORGAN MILL TX US	313.9	32.36667	-98.16667	19930220	9999	9999	0	0	0
GHCND:USC00416060	MORGAN MILL TX US	313.9	32.36667	-98.16667	19930221	9999	9999	0	0	0
GHCND:USC00416060	MORGAN MILL TX US	313.9	32.36667	-98.16667	19930222	9999	9999	0	0	0
GHCND:USC00416060	MORGAN MILL TX US	313.9	32.36667	-98.16667	19930223	9999	9999	0	0	0
GHCND:USC00416060	MORGAN MILL TX US	313.9	32.36667	-98.16667	19930224	9999	9999	0	0	0
GHCND:USC00416060	MORGAN MILL TX US	313.9	32.36667	-98.16667	19930225	9999	9999	432	0	0
GHCND:USC00416060	MORGAN MILL TX US	313.9	32.36667	-98.16667	19930226	9999	9999	0	0	0



STATION	STATION_NAME	ELEVATION	LATITUDE	LONGITUDE	DATE	DAPR	MDPR	PRCP	SNOW	SNWD
GHCND:USC00416060	MORGAN MILL TX US	313.9	32.36667	-98.16667	19930227	9999	9999	0	0	0
GHCND:USC00416060	MORGAN MILL TX US	313.9	32.36667	-98.16667	19930228	9999	9999	0	0	0
GHCND:USC00416060	MORGAN MILL TX US	313.9	32.36667	-98.16667	19930301	9999	9999	102	0	0
GHCND:USC00416060	MORGAN MILL TX US	313.9	32.36667	-98.16667	19930302	9999	9999	51	0	0
GHCND:USC00416060	MORGAN MILL TX US	313.9	32.36667	-98.16667	19930303	9999	9999	0	0	0
GHCND:USC00416060	MORGAN MILL TX US	313.9	32.36667	-98.16667	19930304	9999	9999	0	0	0
GHCND:USC00416060	MORGAN MILL TX US	313.9	32.36667	-98.16667	19930305	9999	9999	0	0	0
GHCND:USC00416060	MORGAN MILL TX US	313.9	32.36667	-98.16667	19930306	9999	9999	0	0	0
GHCND:USC00416060	MORGAN MILL TX US	313.9	32.36667	-98.16667	19930307	9999	9999	0	0	0
GHCND:USC00416060	MORGAN MILL TX US	313.9	32.36667	-98.16667	19930308	9999	9999	0	0	0
GHCND:USC00416060	MORGAN MILL TX US	313.9	32.36667	-98.16667	19930309	9999	9999	0	0	0
GHCND:USC00416060	MORGAN MILL TX US	313.9	32.36667	-98.16667	19930310	9999	9999	0	0	0
GHCND:USC00416060	MORGAN MILL TX US	313.9	32.36667	-98.16667	19930311	9999	9999	0	0	0
GHCND:USC00416060	MORGAN MILL TX US	313.9	32.36667	-98.16667	19930312	9999	9999	165	0	0
GHCND:USC00416060	MORGAN MILL TX US	313.9	32.36667	-98.16667	19930313	9999	9999	0	0	0
GHCND:USC00416060	MORGAN MILL TX US	313.9	32.36667	-98.16667	19930314	9999	9999	0	0	0
GHCND:USC00416060	MORGAN MILL TX US	313.9	32.36667	-98.16667	19930315	9999	9999	0	0	0
GHCND:USC00416060	MORGAN MILL TX US	313.9	32.36667	-98.16667	19930316	9999	9999	0	0	0
GHCND:USC00416060	MORGAN MILL TX US	313.9	32.36667	-98.16667	19930317	9999	9999	0	0	0
GHCND:USC00416060	MORGAN MILL TX US	313.9	32.36667	-98.16667	19930318	9999	9999	0	0	0
GHCND:USC00416060	MORGAN MILL TX US	313.9	32.36667	-98.16667	19930319	9999	9999	0	0	0
GHCND:USC00416060	MORGAN MILL TX US	313.9	32.36667	-98.16667	19930320	9999	9999	114	0	0
GHCND:USC00416060	MORGAN MILL TX US	313.9	32.36667	-98.16667	19930321	9999	9999	0	0	0
GHCND:USC00416060	MORGAN MILL TX US	313.9	32.36667	-98.16667	19930322	9999	9999	0	0	0
GHCND:USC00416060	MORGAN MILL TX US	313.9	32.36667	-98.16667	19930323	9999	9999	0	0	0
GHCND:USC00416060	MORGAN MILL TX US	313.9	32.36667	-98.16667	19930324	9999	9999	0	0	0
GHCND:USC00416060	MORGAN MILL TX US	313.9	32.36667	-98.16667	19930325	9999	9999	0	0	0
GHCND:USC00416060	MORGAN MILL TX US	313.9	32.36667	-98.16667	19930326	9999	9999	0	0	0
GHCND:USC00416060	MORGAN MILL TX US	313.9	32.36667	-98.16667	19930327	9999	9999	0	0	0
GHCND:USC00416060	MORGAN MILL TX US	313.9	32.36667	-98.16667	19930328	9999	9999	127	0	0
GHCND:USC00416060	MORGAN MILL TX US	313.9	32.36667	-98.16667	19930329	9999	9999	64	0	0
GHCND:USC00416060	MORGAN MILL TX US	313.9	32.36667	-98.16667	19930330	9999	9999	0	0	0
GHCND:USC00416060	MORGAN MILL TX US	313.9	32.36667	-98.16667	19930331	9999	9999	0	0	0
GHCND:USC00416060	MORGAN MILL TX US	313.9	32.36667	-98.16667	19930401	9999	9999	0	0	0
GHCND:USC00416060	MORGAN MILL TX US	313.9	32.36667	-98.16667	19930402	9999	9999	0	0	0
GHCND:USC00416060	MORGAN MILL TX US	313.9	32.36667	-98.16667	19930403	9999	9999	0	0	0
GHCND:USC00416060	MORGAN MILL TX US	313.9	32.36667	-98.16667	19930404	9999	9999	178	0	0
GHCND:USC00416060	MORGAN MILL TX US	313.9	32.36667	-98.16667	19930405	9999	9999	0	0	0
GHCND:USC00416060	MORGAN MILL TX US	313.9	32.36667	-98.16667	19930406	9999	9999	0	0	0
GHCND:USC00416060	MORGAN MILL TX US	313.9	32.36667	-98.16667	19930407	9999	9999	51	0	0
GHCND:USC00416060	MORGAN MILL TX US	313.9	32.36667	-98.16667	19930408	9999	9999	0	0	0









STATION	STATION_NAME	ELEVATION	LATITUDE	LONGITUDE	DATE	DAPR	MDPR	PRCP	SNOW	SNWD
GHCND:USC00416060	MORGAN MILL TX US	313.9	32.36667	-98.16667	19930920	9999	9999	0	0	0
GHCND:USC00416060	MORGAN MILL TX US	313.9	32.36667	-98.16667	19930921	9999	9999	0	0	0
GHCND:USC00416060	MORGAN MILL TX US	313.9	32.36667	-98.16667	19930922	9999	9999	0	0	0
GHCND:USC00416060	MORGAN MILL TX US	313.9	32.36667	-98.16667	19930923	9999	9999	0	0	0
GHCND:USC00416060	MORGAN MILL TX US	313.9	32.36667	-98.16667	19930924	9999	9999	0	0	0
GHCND:USC00416060	MORGAN MILL TX US	313.9	32.36667	-98.16667	19930925	9999	9999	0	0	0
GHCND:USC00416060	MORGAN MILL TX US	313.9	32.36667	-98.16667	19930926	9999	9999	38	0	0
GHCND:USC00416060	MORGAN MILL TX US	313.9	32.36667	-98.16667	19930927	9999	9999	0	0	0
GHCND:USC00416060	MORGAN MILL TX US	313.9	32.36667	-98.16667	19930928	9999	9999	0	0	0
GHCND:USC00416060	MORGAN MILL TX US	313.9	32.36667	-98.16667	19930929	9999	9999	0	0	0
GHCND:USC00416060	MORGAN MILL TX US	313.9	32.36667	-98.16667	19930930	9999	9999	0	0	0
GHCND:USC00416060	MORGAN MILL TX US	313.9	32.36667	-98.16667	19931001	9999	9999	0	0	0
GHCND:USC00416060	MORGAN MILL TX US	313.9	32.36667	-98.16667	19931002	9999	9999	0	0	0
GHCND:USC00416060	MORGAN MILL TX US	313.9	32.36667	-98.16667	19931003	9999	9999	330	0	0
GHCND:USC00416060	MORGAN MILL TX US	313.9	32.36667	-98.16667	19931004	9999	9999	38	0	0
GHCND:USC00416060	MORGAN MILL TX US	313.9	32.36667	-98.16667	19931005	9999	9999	0	0	0
GHCND:USC00416060	MORGAN MILL TX US	313.9	32.36667	-98.16667	19931006	9999	9999	0	0	0
GHCND:USC00416060	MORGAN MILL TX US	313.9	32.36667	-98.16667	19931007	9999	9999	0	0	0
GHCND:USC00416060	MORGAN MILL TX US	313.9	32.36667	-98.16667	19931008	9999	9999	0	0	0
GHCND:USC00416060	MORGAN MILL TX US	313.9	32.36667	-98.16667	19931009	9999	9999	18	0	0
GHCND:USC00416060	MORGAN MILL TX US	313.9	32.36667	-98.16667	19931010	9999	9999	0	0	0
GHCND:USC00416060	MORGAN MILL TX US	313.9	32.36667	-98.16667	19931011	9999	9999	0	0	0
GHCND:USC00416060	MORGAN MILL TX US	313.9	32.36667	-98.16667	19931012	9999	9999	0	0	0
GHCND:USC00416060	MORGAN MILL TX US	313.9	32.36667	-98.16667	19931013	9999	9999	584	0	0
GHCND:USC00416060	MORGAN MILL TX US	313.9	32.36667	-98.16667	19931014	9999	9999	0	0	0
GHCND:USC00416060	MORGAN MILL TX US	313.9	32.36667	-98.16667	19931015	9999	9999	0	0	0
GHCND:USC00416060	MORGAN MILL TX US	313.9	32.36667	-98.16667	19931016	9999	9999	0	0	0
GHCND:USC00416060	MORGAN MILL TX US	313.9	32.36667	-98.16667	19931017	9999	9999	0	0	0
GHCND:USC00416060	MORGAN MILL TX US	313.9	32.36667	-98.16667	19931018	9999	9999	89	0	0
GHCND:USC00416060	MORGAN MILL TX US	313.9	32.36667	-98.16667	19931019	9999	9999	254	0	0
GHCND:USC00416060	MORGAN MILL TX US	313.9	32.36667	-98.16667	19931020	9999	9999	330	0	0
GHCND:USC00416060	MORGAN MILL TX US	313.9	32.36667	-98.16667	19931021	9999	9999	0	0	0
GHCND:USC00416060	MORGAN MILL TX US	313.9	32.36667	-98.16667	19931022	9999	9999	0	0	0
GHCND:USC00416060	MORGAN MILL TX US	313.9	32.36667	-98.16667	19931023	9999	9999	0	0	0
GHCND:USC00416060	MORGAN MILL TX US	313.9	32.36667	-98.16667	19931024	9999	9999	0	0	0
GHCND:USC00416060	MORGAN MILL TX US	313.9	32.36667	-98.16667	19931025	9999	9999	0	0	0
GHCND:USC00416060	MORGAN MILL TX US	313.9	32.36667	-98.16667	19931026	9999	9999	0	0	0
GHCND:USC00416060	MORGAN MILL TX US	313.9	32.36667	-98.16667	19931027	9999	9999	0	0	0
GHCND:USC00416060	MORGAN MILL TX US	313.9	32.36667	-98.16667	19931028	9999	9999	0	0	0
GHCND:USC00416060	MORGAN MILL TX US	313.9	32.36667	-98.16667	19931029	9999	9999	0	0	0
GHCND:USC00416060	MORGAN MILL TX US	313.9	32.36667	-98.16667	19931030	9999	9999	0	0	0











STATION	STATION_NAME	ELEVATION	LATITUDE	LONGITUDE	DATE	DAPR	MDPR	PRCP	SNOW	SNWD
GHCND:USC00416060	MORGAN MILL TX US	313.9	32.36667	-98.16667	19940413	9999	9999	0	0	0
GHCND:USC00416060	MORGAN MILL TX US	313.9	32.36667	-98.16667	19940414	9999	9999	0	0	0
GHCND:USC00416060	MORGAN MILL TX US	313.9	32.36667	-98.16667	19940415	9999	9999	0	0	0
GHCND:USC00416060	MORGAN MILL TX US	313.9	32.36667	-98.16667	19940416	9999	9999	0	0	0
GHCND:USC00416060	MORGAN MILL TX US	313.9	32.36667	-98.16667	19940417	9999	9999	0	0	0
GHCND:USC00416060	MORGAN MILL TX US	313.9	32.36667	-98.16667	19940418	9999	9999	0	0	0
GHCND:USC00416060	MORGAN MILL TX US	313.9	32.36667	-98.16667	19940419	9999	9999	0	0	0
GHCND:USC00416060	MORGAN MILL TX US	313.9	32.36667	-98.16667	19940420	9999	9999	0	0	0
GHCND:USC00416060	MORGAN MILL TX US	313.9	32.36667	-98.16667	19940421	9999	9999	25	0	0
GHCND:USC00416060	MORGAN MILL TX US	313.9	32.36667	-98.16667	19940422	9999	9999	0	0	0
GHCND:USC00416060	MORGAN MILL TX US	313.9	32.36667	-98.16667	19940423	9999	9999	0	0	0
GHCND:USC00416060	MORGAN MILL TX US	313.9	32.36667	-98.16667	19940424	9999	9999	0	0	0
GHCND:USC00416060	MORGAN MILL TX US	313.9	32.36667	-98.16667	19940425	9999	9999	0	0	0
GHCND:USC00416060	MORGAN MILL TX US	313.9	32.36667	-98.16667	19940426	9999	9999	0	0	0
GHCND:USC00416060	MORGAN MILL TX US	313.9	32.36667	-98.16667	19940427	9999	9999	305	0	0
GHCND:USC00416060	MORGAN MILL TX US	313.9	32.36667	-98.16667	19940428	9999	9999	38	0	0
GHCND:USC00416060	MORGAN MILL TX US	313.9	32.36667	-98.16667	19940429	9999	9999	25	0	0
GHCND:USC00416060	MORGAN MILL TX US	313.9	32.36667	-98.16667	19940430	9999	9999	203	0	0
GHCND:USC00416060	MORGAN MILL TX US	313.9	32.36667	-98.16667	19940501	9999	9999	0	0	0
GHCND:USC00416060	MORGAN MILL TX US	313.9	32.36667	-98.16667	19940502	9999	9999	0	0	0
GHCND:USC00416060	MORGAN MILL TX US	313.9	32.36667	-98.16667	19940503	9999	9999	51	0	0
GHCND:USC00416060	MORGAN MILL TX US	313.9	32.36667	-98.16667	19940504	9999	9999	0	0	0
GHCND:USC00416060	MORGAN MILL TX US	313.9	32.36667	-98.16667	19940505	9999	9999	0	0	0
GHCND:USC00416060	MORGAN MILL TX US	313.9	32.36667	-98.16667	19940506	9999	9999	0	0	0
GHCND:USC00416060	MORGAN MILL TX US	313.9	32.36667	-98.16667	19940507	9999	9999	0	0	0
GHCND:USC00416060	MORGAN MILL TX US	313.9	32.36667	-98.16667	19940508	9999	9999	0	0	0
GHCND:USC00416060	MORGAN MILL TX US	313.9	32.36667	-98.16667	19940509	9999	9999	38	0	0
GHCND:USC00416060	MORGAN MILL TX US	313.9	32.36667	-98.16667	19940510	9999	9999	203	0	0
GHCND:USC00416060	MORGAN MILL TX US	313.9	32.36667	-98.16667	19940511	9999	9999	305	0	0
GHCND:USC00416060	MORGAN MILL TX US	313.9	32.36667	-98.16667	19940512	9999	9999	381	0	0
GHCND:USC00416060	MORGAN MILL TX US	313.9	32.36667	-98.16667	19940513	9999	9999	229	0	0
GHCND:USC00416060	MORGAN MILL TX US	313.9	32.36667	-98.16667	19940514	9999	9999	0	0	0
GHCND:USC00416060	MORGAN MILL TX US	313.9	32.36667	-98.16667	19940515	9999	9999	0	0	0
GHCND:USC00416060	MORGAN MILL TX US	313.9	32.36667	-98.16667	19940516	9999	9999	0	0	0
GHCND:USC00416060	MORGAN MILL TX US	313.9	32.36667	-98.16667	19940517	9999	9999	0	0	0
GHCND:USC00416060	MORGAN MILL TX US	313.9	32.36667	-98.16667	19940518	9999	9999	0	0	0
GHCND:USC00416060	MORGAN MILL TX US	313.9	32.36667	-98.16667	19940519	9999	9999	0	0	0
GHCND:USC00416060	MORGAN MILL TX US	313.9	32.36667	-98.16667	19940520	9999	9999	0	0	0
GHCND:USC00416060	MORGAN MILL TX US	313.9	32.36667	-98.16667	19940521	9999	9999	0	0	0
GHCND:USC00416060	MORGAN MILL TX US	313.9	32.36667	-98.16667	19940522	9999	9999	0	0	0
GHCND:USC00416060	MORGAN MILL TX US	313.9	32.36667	-98.16667	19940523	9999	9999	0	0	0





STATION	STATION_NAME	ELEVATION	LATITUDE	LONGITUDE	DATE	DAPR	MDPR	PRCP	SNOW	SNWD
GHCND:USC00416060	MORGAN MILL TX US	313.9	32.36667	-98.16667	19940814	9999	9999	0	0	0
GHCND:USC00416060	MORGAN MILL TX US	313.9	32.36667	-98.16667	19940815	9999	9999	0	0	0
GHCND:USC00416060	MORGAN MILL TX US	313.9	32.36667	-98.16667	19940816	9999	9999	0	0	0
GHCND:USC00416060	MORGAN MILL TX US	313.9	32.36667	-98.16667	19940817	9999	9999	76	0	0
GHCND:USC00416060	MORGAN MILL TX US	313.9	32.36667	-98.16667	19940818	9999	9999	0	0	0
GHCND:USC00416060	MORGAN MILL TX US	313.9	32.36667	-98.16667	19940819	9999	9999	0	0	0
GHCND:USC00416060	MORGAN MILL TX US	313.9	32.36667	-98.16667	19940820	9999	9999	0	0	0
GHCND:USC00416060	MORGAN MILL TX US	313.9	32.36667	-98.16667	19940821	9999	9999	0	0	0
GHCND:USC00416060	MORGAN MILL TX US	313.9	32.36667	-98.16667	19940822	9999	9999	0	0	0
GHCND:USC00416060	MORGAN MILL TX US	313.9	32.36667	-98.16667	19940823	9999	9999	0	0	0
GHCND:USC00416060	MORGAN MILL TX US	313.9	32.36667	-98.16667	19940824	9999	9999	0	0	0
GHCND:USC00416060	MORGAN MILL TX US	313.9	32.36667	-98.16667	19940825	9999	9999	0	0	0
GHCND:USC00416060	MORGAN MILL TX US	313.9	32.36667	-98.16667	19940826	9999	9999	0	0	0
GHCND:USC00416060	MORGAN MILL TX US	313.9	32.36667	-98.16667	19940827	9999	9999	0	0	0
GHCND:USC00416060	MORGAN MILL TX US	313.9	32.36667	-98.16667	19940828	9999	9999	0	0	0
GHCND:USC00416060	MORGAN MILL TX US	313.9	32.36667	-98.16667	19940829	9999	9999	0	0	0
GHCND:USC00416060	MORGAN MILL TX US	313.9	32.36667	-98.16667	19940830	9999	9999	0	0	0
GHCND:USC00416060	MORGAN MILL TX US	313.9	32.36667	-98.16667	19940831	9999	9999	0	0	0
GHCND:USC00416060	MORGAN MILL TX US	313.9	32.36667	-98.16667	19940901	9999	9999	508	0	0
GHCND:USC00416060	MORGAN MILL TX US	313.9	32.36667	-98.16667	19940902	9999	9999	356	0	0
GHCND:USC00416060	MORGAN MILL TX US	313.9	32.36667	-98.16667	19940903	9999	9999	140	0	0
GHCND:USC00416060	MORGAN MILL TX US	313.9	32.36667	-98.16667	19940904	9999	9999	0	0	0
GHCND:USC00416060	MORGAN MILL TX US	313.9	32.36667	-98.16667	19940905	9999	9999	0	0	0
GHCND:USC00416060	MORGAN MILL TX US	313.9	32.36667	-98.16667	19940906	9999	9999	0	0	0
GHCND:USC00416060	MORGAN MILL TX US	313.9	32.36667	-98.16667	19940907	9999	9999	0	0	0
GHCND:USC00416060	MORGAN MILL TX US	313.9	32.36667	-98.16667	19940908	9999	9999	64	0	0
GHCND:USC00416060	MORGAN MILL TX US	313.9	32.36667	-98.16667	19940909	9999	9999	203	0	0
GHCND:USC00416060	MORGAN MILL TX US	313.9	32.36667	-98.16667	19940910	9999	9999	0	0	0
GHCND:USC00416060	MORGAN MILL TX US	313.9	32.36667	-98.16667	19940911	9999	9999	0	0	0
GHCND:USC00416060	MORGAN MILL TX US	313.9	32.36667	-98.16667	19940912	9999	9999	0	0	0
GHCND:USC00416060	MORGAN MILL TX US	313.9	32.36667	-98.16667	19940913	9999	9999	0	0	0
GHCND:USC00416060	MORGAN MILL TX US	313.9	32.36667	-98.16667	19940914	9999	9999	0	0	0
GHCND:USC00416060	MORGAN MILL TX US	313.9	32.36667	-98.16667	19940915	9999	9999	0	0	0
GHCND:USC00416060	MORGAN MILL TX US	313.9	32.36667	-98.16667	19940916	9999	9999	51	0	0
GHCND:USC00416060	MORGAN MILL TX US	313.9	32.36667	-98.16667	19940917	9999	9999	368	0	0
GHCND:USC00416060	MORGAN MILL TX US	313.9	32.36667	-98.16667	19940918	9999	9999	0	0	0
GHCND:USC00416060	MORGAN MILL TX US	313.9	32.36667	-98.16667	19940919	9999	9999	0	0	0
GHCND:USC00416060	MORGAN MILL TX US	313.9	32.36667	-98.16667	19940920	9999	9999	0	0	0
GHCND:USC00416060	MORGAN MILL TX US	313.9	32.36667	-98.16667	19940921	9999	9999	0	0	0
GHCND:USC00416060	MORGAN MILL TX US	313.9	32.36667	-98.16667	19940922	9999	9999	0	0	0
GHCND:USC00416060	MORGAN MILL TX US	313.9	32.36667	-98.16667	19940923	9999	9999	25	0	0

STATION	STATION_NAME	ELEVATION	LATITUDE	LONGITUDE	DATE	DAPR	MDPR	PRCP	SNOW	SNWD
GHCND:USC00416060	MORGAN MILL TX US	313.9	32.36667	-98.16667	19940924	9999	9999	0	0	0
GHCND:USC00416060	MORGAN MILL TX US	313.9	32.36667	-98.16667	19940925	9999	9999	0	0	0
GHCND:USC00416060	MORGAN MILL TX US	313.9	32.36667	-98.16667	19940926	9999	9999	0	0	0
GHCND:USC00416060	MORGAN MILL TX US	313.9	32.36667	-98.16667	19940927	9999	9999	0	0	0
GHCND:USC00416060	MORGAN MILL TX US	313.9	32.36667	-98.16667	19940928	9999	9999	0	0	0
GHCND:USC00416060	MORGAN MILL TX US	313.9	32.36667	-98.16667	19940929	9999	9999	0	0	0
GHCND:USC00416060	MORGAN MILL TX US	313.9	32.36667	-98.16667	19940930	9999	9999	0	0	0
GHCND:USC00416060	MORGAN MILL TX US	313.9	32.36667	-98.16667	19941001	9999	9999	0	0	0
GHCND:USC00416060	MORGAN MILL TX US	313.9	32.36667	-98.16667	19941002	9999	9999	0	0	0
GHCND:USC00416060	MORGAN MILL TX US	313.9	32.36667	-98.16667	19941003	9999	9999	0	0	0
GHCND:USC00416060	MORGAN MILL TX US	313.9	32.36667	-98.16667	19941004	9999	9999	254	0	0
GHCND:USC00416060	MORGAN MILL TX US	313.9	32.36667	-98.16667	19941005	9999	9999	0	0	0
GHCND:USC00416060	MORGAN MILL TX US	313.9	32.36667	-98.16667	19941006	9999	9999	0	0	0
GHCND:USC00416060	MORGAN MILL TX US	313.9	32.36667	-98.16667	19941007	9999	9999	0	0	0
GHCND:USC00416060	MORGAN MILL TX US	313.9	32.36667	-98.16667	19941008	9999	9999	76	0	0
GHCND:USC00416060	MORGAN MILL TX US	313.9	32.36667	-98.16667	19941009	9999	9999	0	0	0
GHCND:USC00416060	MORGAN MILL TX US	313.9	32.36667	-98.16667	19941010	9999	9999	0	0	0
GHCND:USC00416060	MORGAN MILL TX US	313.9	32.36667	-98.16667	19941011	9999	9999	0	0	0
GHCND:USC00416060	MORGAN MILL TX US	313.9	32.36667	-98.16667	19941012	9999	9999	0	0	0
GHCND:USC00416060	MORGAN MILL TX US	313.9	32.36667	-98.16667	19941013	9999	9999	0	0	0
GHCND:USC00416060	MORGAN MILL TX US	313.9	32.36667	-98.16667	19941014	9999	9999	0	0	0
GHCND:USC00416060	MORGAN MILL TX US	313.9	32.36667	-98.16667	19941015	9999	9999	127	0	0
GHCND:USC00416060	MORGAN MILL TX US	313.9	32.36667	-98.16667	19941016	9999	9999	381	0	0
GHCND:USC00416060	MORGAN MILL TX US	313.9	32.36667	-98.16667	19941017	9999	9999	51	0	0
GHCND:USC00416060	MORGAN MILL TX US	313.9	32.36667	-98.16667	19941018	9999	9999	305	0	0
GHCND:USC00416060	MORGAN MILL TX US	313.9	32.36667	-98.16667	19941019	9999	9999	381	0	0
GHCND:USC00416060	MORGAN MILL TX US	313.9	32.36667	-98.16667	19941020	9999	9999	0	0	0
GHCND:USC00416060	MORGAN MILL TX US	313.9	32.36667	-98.16667	19941021	9999	9999	356	0	0
GHCND:USC00416060	MORGAN MILL TX US	313.9	32.36667	-98.16667	19941022	9999	9999	0	0	0
GHCND:USC00416060	MORGAN MILL TX US	313.9	32.36667	-98.16667	19941023	9999	9999	0	0	0
GHCND:USC00416060	MORGAN MILL TX US	313.9	32.36667	-98.16667	19941024	9999	9999	0	0	0
GHCND:USC00416060	MORGAN MILL TX US	313.9	32.36667	-98.16667	19941025	9999	9999	18	0	0
GHCND:USC00416060	MORGAN MILL TX US	313.9	32.36667	-98.16667	19941026	9999	9999	51	0	0
GHCND:USC00416060	MORGAN MILL TX US	313.9	32.36667	-98.16667	19941027	9999	9999	0	0	0
GHCND:USC00416060	MORGAN MILL TX US	313.9	32.36667	-98.16667	19941028	9999	9999	0	0	0
GHCND:USC00416060	MORGAN MILL TX US	313.9	32.36667	-98.16667	19941029	9999	9999	0	0	0
GHCND:USC00416060	MORGAN MILL TX US	313.9	32.36667	-98.16667	19941030	9999	9999	0	0	0
GHCND:USC00416060	MORGAN MILL TX US	313.9	32.36667	-98.16667	19941031	9999	9999	0	0	0
GHCND:USC00416060	MORGAN MILL TX US	313.9	32.36667	-98.16667	19941101	9999	9999	0	0	0
GHCND:USC00416060	MORGAN MILL TX US	313.9	32.36667	-98.16667	19941102	9999	9999	0	0	0
GHCND:USC00416060	MORGAN MILL TX US	313.9	32.36667	-98.16667	19941103	9999	9999	0	0	0

STATION	STATION_NAME	ELEVATION	LATITUDE	LONGITUDE	DATE	DAPR	MDPR	PRCP	SNOW	SNWD
GHCND:USC00416060	MORGAN MILL TX US	313.9	32.36667	-98.16667	19941104	9999	9999	0	0	0
GHCND:USC00416060	MORGAN MILL TX US	313.9	32.36667	-98.16667	19941105	9999	9999	241	0	0
GHCND:USC00416060	MORGAN MILL TX US	313.9	32.36667	-98.16667	19941106	9999	9999	0	0	0
GHCND:USC00416060	MORGAN MILL TX US	313.9	32.36667	-98.16667	19941107	9999	9999	0	0	0
GHCND:USC00416060	MORGAN MILL TX US	313.9	32.36667	-98.16667	19941108	9999	9999	0	0	0
GHCND:USC00416060	MORGAN MILL TX US	313.9	32.36667	-98.16667	19941109	9999	9999	76	0	0
GHCND:USC00416060	MORGAN MILL TX US	313.9	32.36667	-98.16667	19941110	9999	9999	0	0	0
GHCND:USC00416060	MORGAN MILL TX US	313.9	32.36667	-98.16667	19941111	9999	9999	0	0	0
GHCND:USC00416060	MORGAN MILL TX US	313.9	32.36667	-98.16667	19941112	9999	9999	0	0	0
GHCND:USC00416060	MORGAN MILL TX US	313.9	32.36667	-98.16667	19941113	9999	9999	0	0	0
GHCND:USC00416060	MORGAN MILL TX US	313.9	32.36667	-98.16667	19941114	9999	9999	89	0	0
GHCND:USC00416060	MORGAN MILL TX US	313.9	32.36667	-98.16667	19941115	9999	9999	330	0	0
GHCND:USC00416060	MORGAN MILL TX US	313.9	32.36667	-98.16667	19941116	9999	9999	0	0	0
GHCND:USC00416060	MORGAN MILL TX US	313.9	32.36667	-98.16667	19941117	9999	9999	0	0	0
GHCND:USC00416060	MORGAN MILL TX US	313.9	32.36667	-98.16667	19941118	9999	9999	0	0	0
GHCND:USC00416060	MORGAN MILL TX US	313.9	32.36667	-98.16667	19941119	9999	9999	41	0	0
GHCND:USC00416060	MORGAN MILL TX US	313.9	32.36667	-98.16667	19941120	9999	9999	381	0	0
GHCND:USC00416060	MORGAN MILL TX US	313.9	32.36667	-98.16667	19941121	9999	9999	0	0	0
GHCND:USC00416060	MORGAN MILL TX US	313.9	32.36667	-98.16667	19941122	9999	9999	0	0	0
GHCND:USC00416060	MORGAN MILL TX US	313.9	32.36667	-98.16667	19941123	9999	9999	0	0	0
GHCND:USC00416060	MORGAN MILL TX US	313.9	32.36667	-98.16667	19941124	9999	9999	51	0	0
GHCND:USC00416060	MORGAN MILL TX US	313.9	32.36667	-98.16667	19941125	9999	9999	0	0	0
GHCND:USC00416060	MORGAN MILL TX US	313.9	32.36667	-98.16667	19941126	9999	9999	0	0	0
GHCND:USC00416060	MORGAN MILL TX US	313.9	32.36667	-98.16667	19941127	9999	9999	0	0	0
GHCND:USC00416060	MORGAN MILL TX US	313.9	32.36667	-98.16667	19941128	9999	9999	0	0	0
GHCND:USC00416060	MORGAN MILL TX US	313.9	32.36667	-98.16667	19941129	9999	9999	0	0	0
GHCND:USC00416060	MORGAN MILL TX US	313.9	32.36667	-98.16667	19941130	9999	9999	0	0	0
GHCND:USC00416060	MORGAN MILL TX US	313.9	32.36667	-98.16667	19941201	9999	9999	0	0	0
GHCND:USC00416060	MORGAN MILL TX US	313.9	32.36667	-98.16667	19941202	9999	9999	0	0	0
GHCND:USC00416060	MORGAN MILL TX US	313.9	32.36667	-98.16667	19941203	9999	9999	0	0	0
GHCND:USC00416060	MORGAN MILL TX US	313.9	32.36667	-98.16667	19941204	9999	9999	0	0	0
GHCND:USC00416060	MORGAN MILL TX US	313.9	32.36667	-98.16667	19941205	9999	9999	0	0	0
GHCND:USC00416060	MORGAN MILL TX US	313.9	32.36667	-98.16667	19941206	9999	9999	0	0	0
GHCND:USC00416060	MORGAN MILL TX US	313.9	32.36667	-98.16667	19941207	9999	9999	0	0	0
GHCND:USC00416060	MORGAN MILL TX US	313.9	32.36667	-98.16667	19941208	9999	9999	64	0	0
GHCND:USC00416060	MORGAN MILL TX US	313.9	32.36667	-98.16667	19941209	9999	9999	64	0	0
GHCND:USC00416060	MORGAN MILL TX US	313.9	32.36667	-98.16667	19941210	9999	9999	178	0	0
GHCND:USC00416060	MORGAN MILL TX US	313.9	32.36667	-98.16667	19941211	9999	9999	0	0	0
GHCND:USC00416060	MORGAN MILL TX US	313.9	32.36667	-98.16667	19941212	9999	9999	0	0	0
GHCND:USC00416060	MORGAN MILL TX US	313.9	32.36667	-98.16667	19941213	9999	9999	0	0	0
GHCND:USC00416060	MORGAN MILL TX US	313.9	32.36667	-98.16667	19941214	9999	9999	0	0	0







STATION	STATION_NAME	ELEVATION	LATITUDE	LONGITUDE	DATE	DAPR	MDPR	PRCP	SNOW	SNWD
GHCND:USC00416060	MORGAN MILL TX US	313.9	32.36667	-98.16667	19950307	9999	9999	76	0	0
GHCND:USC00416060	MORGAN MILL TX US	313.9	32.36667	-98.16667	19950308	9999	9999	0	0	0
GHCND:USC00416060	MORGAN MILL TX US	313.9	32.36667	-98.16667	19950309	9999	9999	0	0	0
GHCND:USC00416060	MORGAN MILL TX US	313.9	32.36667	-98.16667	19950310	9999	9999	0	0	0
GHCND:USC00416060	MORGAN MILL TX US	313.9	32.36667	-98.16667	19950311	9999	9999	0	0	0
GHCND:USC00416060	MORGAN MILL TX US	313.9	32.36667	-98.16667	19950312	9999	9999	0	0	0
GHCND:USC00416060	MORGAN MILL TX US	313.9	32.36667	-98.16667	19950313	9999	9999	229	0	0
GHCND:USC00416060	MORGAN MILL TX US	313.9	32.36667	-98.16667	19950314	9999	9999	127	0	0
GHCND:USC00416060	MORGAN MILL TX US	313.9	32.36667	-98.16667	19950315	9999	9999	76	0	0
GHCND:USC00416060	MORGAN MILL TX US	313.9	32.36667	-98.16667	19950316	9999	9999	13	0	0
GHCND:USC00416060	MORGAN MILL TX US	313.9	32.36667	-98.16667	19950317	9999	9999	0	0	0
GHCND:USC00416060	MORGAN MILL TX US	313.9	32.36667	-98.16667	19950318	9999	9999	0	0	0
GHCND:USC00416060	MORGAN MILL TX US	313.9	32.36667	-98.16667	19950319	9999	9999	0	0	0
GHCND:USC00416060	MORGAN MILL TX US	313.9	32.36667	-98.16667	19950320	9999	9999	0	0	0
GHCND:USC00416060	MORGAN MILL TX US	313.9	32.36667	-98.16667	19950321	9999	9999	0	0	0
GHCND:USC00416060	MORGAN MILL TX US	313.9	32.36667	-98.16667	19950322	9999	9999	0	0	0
GHCND:USC00416060	MORGAN MILL TX US	313.9	32.36667	-98.16667	19950323	9999	9999	0	0	0
GHCND:USC00416060	MORGAN MILL TX US	313.9	32.36667	-98.16667	19950324	9999	9999	0	0	0
GHCND:USC00416060	MORGAN MILL TX US	313.9	32.36667	-98.16667	19950325	9999	9999	178	0	0
GHCND:USC00416060	MORGAN MILL TX US	313.9	32.36667	-98.16667	19950326	9999	9999	0	0	0
GHCND:USC00416060	MORGAN MILL TX US	313.9	32.36667	-98.16667	19950327	9999	9999	0	0	0
GHCND:USC00416060	MORGAN MILL TX US	313.9	32.36667	-98.16667	19950328	9999	9999	0	0	0
GHCND:USC00416060	MORGAN MILL TX US	313.9	32.36667	-98.16667	19950329	9999	9999	25	0	0
GHCND:USC00416060	MORGAN MILL TX US	313.9	32.36667	-98.16667	19950330	9999	9999	0	0	0
GHCND:USC00416060	MORGAN MILL TX US	313.9	32.36667	-98.16667	19950331	9999	9999	0	0	0
GHCND:USC00416060	MORGAN MILL TX US	313.9	32.36667	-98.16667	19950401	9999	9999	0	0	0
GHCND:USC00416060	MORGAN MILL TX US	313.9	32.36667	-98.16667	19950402	9999	9999	0	0	0
GHCND:USC00416060	MORGAN MILL TX US	313.9	32.36667	-98.16667	19950403	9999	9999	0	0	0
GHCND:USC00416060	MORGAN MILL TX US	313.9	32.36667	-98.16667	19950404	9999	9999	25	0	0
GHCND:USC00416060	MORGAN MILL TX US	313.9	32.36667	-98.16667	19950405	9999	9999	203	0	0
GHCND:USC00416060	MORGAN MILL TX US	313.9	32.36667	-98.16667	19950406	9999	9999	51	0	0
GHCND:USC00416060	MORGAN MILL TX US	313.9	32.36667	-98.16667	19950407	9999	9999	0	0	0
GHCND:USC00416060	MORGAN MILL TX US	313.9	32.36667	-98.16667	19950408	9999	9999	0	0	0
GHCND:USC00416060	MORGAN MILL TX US	313.9	32.36667	-98.16667	19950409	9999	9999	0	0	0
GHCND:USC00416060	MORGAN MILL TX US	313.9	32.36667	-98.16667	19950410	9999	9999	0	0	0
GHCND:USC00416060	MORGAN MILL TX US	313.9	32.36667	-98.16667	19950411	9999	9999	38	0	0
GHCND:USC00416060	MORGAN MILL TX US	313.9	32.36667	-98.16667	19950412	9999	9999	0	0	0
GHCND:USC00416060	MORGAN MILL TX US	313.9	32.36667	-98.16667	19950413	9999	9999	0	0	0
GHCND:USC00416060	MORGAN MILL TX US	313.9	32.36667	-98.16667	19950414	9999	9999	0	0	0
GHCND:USC00416060	MORGAN MILL TX US	313.9	32.36667	-98.16667	19950415	9999	9999	0	0	0
GHCND:USC00416060	MORGAN MILL TX US	313.9	32.36667	-98.16667	19950416	9999	9999	0	0	0

STATION	STATION_NAME	ELEVATION	LATITUDE	LONGITUDE	DATE	DAPR	MDPR	PRCP	SNOW	SNWD
GHCND:USC00416060	MORGAN MILL TX US	313.9	32.36667	-98.16667	19950417	9999	9999	0	0	0
GHCND:USC00416060	MORGAN MILL TX US	313.9	32.36667	-98.16667	19950418	9999	9999	89	0	0
GHCND:USC00416060	MORGAN MILL TX US	313.9	32.36667	-98.16667	19950419	9999	9999	0	0	0
GHCND:USC00416060	MORGAN MILL TX US	313.9	32.36667	-98.16667	19950420	9999	9999	114	0	0
GHCND:USC00416060	MORGAN MILL TX US	313.9	32.36667	-98.16667	19950421	9999	9999	0	0	0
GHCND:USC00416060	MORGAN MILL TX US	313.9	32.36667	-98.16667	19950422	9999	9999	0	0	0
GHCND:USC00416060	MORGAN MILL TX US	313.9	32.36667	-98.16667	19950423	9999	9999	0	0	0
GHCND:USC00416060	MORGAN MILL TX US	313.9	32.36667	-98.16667	19950424	9999	9999	0	0	0
GHCND:USC00416060	MORGAN MILL TX US	313.9	32.36667	-98.16667	19950425	9999	9999	0	0	0
GHCND:USC00416060	MORGAN MILL TX US	313.9	32.36667	-98.16667	19950426	9999	9999	0	0	0
GHCND:USC00416060	MORGAN MILL TX US	313.9	32.36667	-98.16667	19950427	9999	9999	0	0	0
GHCND:USC00416060	MORGAN MILL TX US	313.9	32.36667	-98.16667	19950428	9999	9999	0	0	0
GHCND:USC00416060	MORGAN MILL TX US	313.9	32.36667	-98.16667	19950429	9999	9999	0	0	0
GHCND:USC00416060	MORGAN MILL TX US	313.9	32.36667	-98.16667	19950430	9999	9999	0	0	0
GHCND:USC00416060	MORGAN MILL TX US	313.9	32.36667	-98.16667	19950501	9999	9999	0	0	0
GHCND:USC00416060	MORGAN MILL TX US	313.9	32.36667	-98.16667	19950502	9999	9999	0	0	0
GHCND:USC00416060	MORGAN MILL TX US	313.9	32.36667	-98.16667	19950503	9999	9999	89	0	0
GHCND:USC00416060	MORGAN MILL TX US	313.9	32.36667	-98.16667	19950504	9999	9999	0	0	0
GHCND:USC00416060	MORGAN MILL TX US	313.9	32.36667	-98.16667	19950505	9999	9999	0	0	0
GHCND:USC00416060	MORGAN MILL TX US	313.9	32.36667	-98.16667	19950506	9999	9999	432	0	0
GHCND:USC00416060	MORGAN MILL TX US	313.9	32.36667	-98.16667	19950507	9999	9999	0	0	0
GHCND:USC00416060	MORGAN MILL TX US	313.9	32.36667	-98.16667	19950508	9999	9999	432	0	0
GHCND:USC00416060	MORGAN MILL TX US	313.9	32.36667	-98.16667	19950509	9999	9999	0	0	0
GHCND:USC00416060	MORGAN MILL TX US	313.9	32.36667	-98.16667	19950510	9999	9999	0	0	0
GHCND:USC00416060	MORGAN MILL TX US	313.9	32.36667	-98.16667	19950511	9999	9999	0	0	0
GHCND:USC00416060	MORGAN MILL TX US	313.9	32.36667	-98.16667	19950512	9999	9999	0	0	0
GHCND:USC00416060	MORGAN MILL TX US	313.9	32.36667	-98.16667	19950513	9999	9999	0	0	0
GHCND:USC00416060	MORGAN MILL TX US	313.9	32.36667	-98.16667	19950514	9999	9999	0	0	0
GHCND:USC00416060	MORGAN MILL TX US	313.9	32.36667	-98.16667	19950515	9999	9999	0	0	0
GHCND:USC00416060	MORGAN MILL TX US	313.9	32.36667	-98.16667	19950516	9999	9999	0	0	0
GHCND:USC00416060	MORGAN MILL TX US	313.9	32.36667	-98.16667	19950517	9999	9999	0	0	0
GHCND:USC00416060	MORGAN MILL TX US	313.9	32.36667	-98.16667	19950518	9999	9999	0	0	0
GHCND:USC00416060	MORGAN MILL TX US	313.9	32.36667	-98.16667	19950519	9999	9999	0	0	0
GHCND:USC00416060	MORGAN MILL TX US	313.9	32.36667	-98.16667	19950520	9999	9999	0	0	0
GHCND:USC00416060	MORGAN MILL TX US	313.9	32.36667	-98.16667	19950521	9999	9999	0	0	0
GHCND:USC00416060	MORGAN MILL TX US	313.9	32.36667	-98.16667	19950522	9999	9999	0	0	0
GHCND:USC00416060	MORGAN MILL TX US	313.9	32.36667	-98.16667	19950523	9999	9999	0	0	0
GHCND:USC00416060	MORGAN MILL TX US	313.9	32.36667	-98.16667	19950524	9999	9999	51	0	0
GHCND:USC00416060	MORGAN MILL TX US	313.9	32.36667	-98.16667	19950525	9999	9999	0	0	0
GHCND:USC00416060	MORGAN MILL TX US	313.9	32.36667	-98.16667	19950526	9999	9999	0	0	0
GHCND:USC00416060	MORGAN MILL TX US	313.9	32.36667	-98.16667	19950527	9999	9999	97	0	0

STATION	STATION_NAME	ELEVATION	LATITUDE	LONGITUDE	DATE	DAPR	MDPR	PRCP	SNOW	SNWD
GHCND:USC00416060	MORGAN MILL TX US	313.9	32.36667	-98.16667	19950528	9999	9999	0	0	0
GHCND:USC00416060	MORGAN MILL TX US	313.9	32.36667	-98.16667	19950529	9999	9999	13	0	0
GHCND:USC00416060	MORGAN MILL TX US	313.9	32.36667	-98.16667	19950530	9999	9999	635	0	0
GHCND:USC00416060	MORGAN MILL TX US	313.9	32.36667	-98.16667	19950531	9999	9999	0	0	0
GHCND:USC00416060	MORGAN MILL TX US	313.9	32.36667	-98.16667	19950601	9999	9999	178	0	0
GHCND:USC00416060	MORGAN MILL TX US	313.9	32.36667	-98.16667	19950602	9999	9999	0	0	0
GHCND:USC00416060	MORGAN MILL TX US	313.9	32.36667	-98.16667	19950603	9999	9999	0	0	0
GHCND:USC00416060	MORGAN MILL TX US	313.9	32.36667	-98.16667	19950604	9999	9999	0	0	0
GHCND:USC00416060	MORGAN MILL TX US	313.9	32.36667	-98.16667	19950605	9999	9999	13	0	0
GHCND:USC00416060	MORGAN MILL TX US	313.9	32.36667	-98.16667	19950606	9999	9999	114	0	0
GHCND:USC00416060	MORGAN MILL TX US	313.9	32.36667	-98.16667	19950607	9999	9999	0	0	0
GHCND:USC00416060	MORGAN MILL TX US	313.9	32.36667	-98.16667	19950608	9999	9999	0	0	0
GHCND:USC00416060	MORGAN MILL TX US	313.9	32.36667	-98.16667	19950609	9999	9999	0	0	0
GHCND:USC00416060	MORGAN MILL TX US	313.9	32.36667	-98.16667	19950610	9999	9999	0	0	0
GHCND:USC00416060	MORGAN MILL TX US	313.9	32.36667	-98.16667	19950611	9999	9999	826	0	0
GHCND:USC00416060	MORGAN MILL TX US	313.9	32.36667	-98.16667	19950612	9999	9999	0	0	0
GHCND:USC00416060	MORGAN MILL TX US	313.9	32.36667	-98.16667	19950613	9999	9999	0	0	0
GHCND:USC00416060	MORGAN MILL TX US	313.9	32.36667	-98.16667	19950614	9999	9999	0	0	0
GHCND:USC00416060	MORGAN MILL TX US	313.9	32.36667	-98.16667	19950615	9999	9999	0	0	0
GHCND:USC00416060	MORGAN MILL TX US	313.9	32.36667	-98.16667	19950616	9999	9999	0	0	0
GHCND:USC00416060	MORGAN MILL TX US	313.9	32.36667	-98.16667	19950617	9999	9999	0	0	0
GHCND:USC00416060	MORGAN MILL TX US	313.9	32.36667	-98.16667	19950618	9999	9999	0	0	0
GHCND:USC00416060	MORGAN MILL TX US	313.9	32.36667	-98.16667	19950619	9999	9999	0	0	0
GHCND:USC00416060	MORGAN MILL TX US	313.9	32.36667	-98.16667	19950620	9999	9999	0	0	0
GHCND:USC00416060	MORGAN MILL TX US	313.9	32.36667	-98.16667	19950621	9999	9999	0	0	0
GHCND:USC00416060	MORGAN MILL TX US	313.9	32.36667	-98.16667	19950622	9999	9999	0	0	0
GHCND:USC00416060	MORGAN MILL TX US	313.9	32.36667	-98.16667	19950623	9999	9999	0	0	0
GHCND:USC00416060	MORGAN MILL TX US	313.9	32.36667	-98.16667	19950624	9999	9999	0	0	0
GHCND:USC00416060	MORGAN MILL TX US	313.9	32.36667	-98.16667	19950625	9999	9999	0	0	0
GHCND:USC00416060	MORGAN MILL TX US	313.9	32.36667	-98.16667	19950626	9999	9999	0	0	0
GHCND:USC00416060	MORGAN MILL TX US	313.9	32.36667	-98.16667	19950627	9999	9999	0	0	0
GHCND:USC00416060	MORGAN MILL TX US	313.9	32.36667	-98.16667	19950628	9999	9999	76	0	0
GHCND:USC00416060	MORGAN MILL TX US	313.9	32.36667	-98.16667	19950629	9999	9999	0	0	0
GHCND:USC00416060	MORGAN MILL TX US	313.9	32.36667	-98.16667	19950630	9999	9999	13	0	0
GHCND:USC00416060	MORGAN MILL TX US	313.9	32.36667	-98.16667	19950701	9999	9999	0	0	0
GHCND:USC00416060	MORGAN MILL TX US	313.9	32.36667	-98.16667	19950702	9999	9999	0	0	0
GHCND:USC00416060	MORGAN MILL TX US	313.9	32.36667	-98.16667	19950703	9999	9999	64	0	0
GHCND:USC00416060	MORGAN MILL TX US	313.9	32.36667	-98.16667	19950704	9999	9999	0	0	0
GHCND:USC00416060	MORGAN MILL TX US	313.9	32.36667	-98.16667	19950705	9999	9999	0	0	0
GHCND:USC00416060	MORGAN MILL TX US	313.9	32.36667	-98.16667	19950706	9999	9999	191	0	0
GHCND:USC00416060	MORGAN MILL TX US	313.9	32.36667	-98.16667	19950707	9999	9999	0	0	0



















STATION	STATION_NAME	ELEVATION	LATITUDE	LONGITUDE	DATE	DAPR	MDPR	PRCP	SNOW	SNWD
GHCND:USC00416060	MORGAN MILL TX US	313.9	32.36667	-98.16667	19960531	9999	9999	635	0	0
GHCND:USC00416060	MORGAN MILL TX US	313.9	32.36667	-98.16667	19960601	9999	9999	0	0	0
GHCND:USC00416060	MORGAN MILL TX US	313.9	32.36667	-98.16667	19960602	9999	9999	279	0	0
GHCND:USC00416060	MORGAN MILL TX US	313.9	32.36667	-98.16667	19960603	9999	9999	0	0	0
GHCND:USC00416060	MORGAN MILL TX US	313.9	32.36667	-98.16667	19960604	9999	9999	127	0	0
GHCND:USC00416060	MORGAN MILL TX US	313.9	32.36667	-98.16667	19960605	9999	9999	18	0	0
GHCND:USC00416060	MORGAN MILL TX US	313.9	32.36667	-98.16667	19960606	9999	9999	0	0	0
GHCND:USC00416060	MORGAN MILL TX US	313.9	32.36667	-98.16667	19960607	9999	9999	445	0	0
GHCND:USC00416060	MORGAN MILL TX US	313.9	32.36667	-98.16667	19960608	9999	9999	0	0	0
GHCND:USC00416060	MORGAN MILL TX US	313.9	32.36667	-98.16667	19960609	9999	9999	0	0	0
GHCND:USC00416060	MORGAN MILL TX US	313.9	32.36667	-98.16667	19960610	9999	9999	0	0	0
GHCND:USC00416060	MORGAN MILL TX US	313.9	32.36667	-98.16667	19960611	9999	9999	38	0	0
GHCND:USC00416060	MORGAN MILL TX US	313.9	32.36667	-98.16667	19960612	9999	9999	0	0	0
GHCND:USC00416060	MORGAN MILL TX US	313.9	32.36667	-98.16667	19960613	9999	9999	0	0	0
GHCND:USC00416060	MORGAN MILL TX US	313.9	32.36667	-98.16667	19960614	9999	9999	0	0	0
GHCND:USC00416060	MORGAN MILL TX US	313.9	32.36667	-98.16667	19960615	9999	9999	0	0	0
GHCND:USC00416060	MORGAN MILL TX US	313.9	32.36667	-98.16667	19960616	9999	9999	0	0	0
GHCND:USC00416060	MORGAN MILL TX US	313.9	32.36667	-98.16667	19960617	9999	9999	0	0	0
GHCND:USC00416060	MORGAN MILL TX US	313.9	32.36667	-98.16667	19960618	9999	9999	0	0	0
GHCND:USC00416060	MORGAN MILL TX US	313.9	32.36667	-98.16667	19960619	9999	9999	0	0	0
GHCND:USC00416060	MORGAN MILL TX US	313.9	32.36667	-98.16667	19960620	9999	9999	0	0	0
GHCND:USC00416060	MORGAN MILL TX US	313.9	32.36667	-98.16667	19960621	9999	9999	0	0	0
GHCND:USC00416060	MORGAN MILL TX US	313.9	32.36667	-98.16667	19960622	9999	9999	0	0	0
GHCND:USC00416060	MORGAN MILL TX US	313.9	32.36667	-98.16667	19960623	9999	9999	0	0	0
GHCND:USC00416060	MORGAN MILL TX US	313.9	32.36667	-98.16667	19960624	9999	9999	0	0	0
GHCND:USC00416060	MORGAN MILL TX US	313.9	32.36667	-98.16667	19960625	9999	9999	0	0	0
GHCND:USC00416060	MORGAN MILL TX US	313.9	32.36667	-98.16667	19960626	9999	9999	0	0	0
GHCND:USC00416060	MORGAN MILL TX US	313.9	32.36667	-98.16667	19960627	9999	9999	89	0	0
GHCND:USC00416060	MORGAN MILL TX US	313.9	32.36667	-98.16667	19960628	9999	9999	0	0	0
GHCND:USC00416060	MORGAN MILL TX US	313.9	32.36667	-98.16667	19960629	9999	9999	0	0	0
GHCND:USC00416060	MORGAN MILL TX US	313.9	32.36667	-98.16667	19960630	9999	9999	25	0	0
GHCND:USC00416060	MORGAN MILL TX US	313.9	32.36667	-98.16667	19960701	9999	9999	0	0	0
GHCND:USC00416060	MORGAN MILL TX US	313.9	32.36667	-98.16667	19960702	9999	9999	0	0	0
GHCND:USC00416060	MORGAN MILL TX US	313.9	32.36667	-98.16667	19960703	9999	9999	0	0	0
GHCND:USC00416060	MORGAN MILL TX US	313.9	32.36667	-98.16667	19960704	9999	9999	51	0	0
GHCND:USC00416060	MORGAN MILL TX US	313.9	32.36667	-98.16667	19960705	9999	9999	0	0	0
GHCND:USC00416060	MORGAN MILL TX US	313.9	32.36667	-98.16667	19960706	9999	9999	0	0	0
GHCND:USC00416060	MORGAN MILL TX US	313.9	32.36667	-98.16667	19960707	9999	9999	0	0	0
GHCND:USC00416060	MORGAN MILL TX US	313.9	32.36667	-98.16667	19960708	9999	9999	0	0	0
GHCND:USC00416060	MORGAN MILL TX US	313.9	32.36667	-98.16667	19960709	9999	9999	0	0	0
GHCND:USC00416060	MORGAN MILL TX US	313.9	32.36667	-98.16667	19960710	9999	9999	20	0	0

STATION	STATION_NAME	ELEVATION	LATITUDE	LONGITUDE	DATE	DAPR	MDPR	PRCP	SNOW	SNWD
GHCND:USC00416060	MORGAN MILL TX US	313.9	32.36667	-98.16667	19960711	9999	9999	89	0	0
GHCND:USC00416060	MORGAN MILL TX US	313.9	32.36667	-98.16667	19960712	9999	9999	89	0	0
GHCND:USC00416060	MORGAN MILL TX US	313.9	32.36667	-98.16667	19960713	9999	9999	114	0	0
GHCND:USC00416060	MORGAN MILL TX US	313.9	32.36667	-98.16667	19960714	9999	9999	61	0	0
GHCND:USC00416060	MORGAN MILL TX US	313.9	32.36667	-98.16667	19960715	9999	9999	13	0	0
GHCND:USC00416060	MORGAN MILL TX US	313.9	32.36667	-98.16667	19960716	9999	9999	0	0	0
GHCND:USC00416060	MORGAN MILL TX US	313.9	32.36667	-98.16667	19960717	9999	9999	0	0	0
GHCND:USC00416060	MORGAN MILL TX US	313.9	32.36667	-98.16667	19960718	9999	9999	0	0	0
GHCND:USC00416060	MORGAN MILL TX US	313.9	32.36667	-98.16667	19960719	9999	9999	0	0	0
GHCND:USC00416060	MORGAN MILL TX US	313.9	32.36667	-98.16667	19960720	9999	9999	0	0	0
GHCND:USC00416060	MORGAN MILL TX US	313.9	32.36667	-98.16667	19960721	9999	9999	0	0	0
GHCND:USC00416060	MORGAN MILL TX US	313.9	32.36667	-98.16667	19960722	9999	9999	0	0	0
GHCND:USC00416060	MORGAN MILL TX US	313.9	32.36667	-98.16667	19960723	9999	9999	0	0	0
GHCND:USC00416060	MORGAN MILL TX US	313.9	32.36667	-98.16667	19960724	9999	9999	0	0	0
GHCND:USC00416060	MORGAN MILL TX US	313.9	32.36667	-98.16667	19960725	9999	9999	0	0	0
GHCND:USC00416060	MORGAN MILL TX US	313.9	32.36667	-98.16667	19960726	9999	9999	0	0	0
GHCND:USC00416060	MORGAN MILL TX US	313.9	32.36667	-98.16667	19960727	9999	9999	127	0	0
GHCND:USC00416060	MORGAN MILL TX US	313.9	32.36667	-98.16667	19960728	9999	9999	229	0	0
GHCND:USC00416060	MORGAN MILL TX US	313.9	32.36667	-98.16667	19960729	9999	9999	0	0	0
GHCND:USC00416060	MORGAN MILL TX US	313.9	32.36667	-98.16667	19960730	9999	9999	0	0	0
GHCND:USC00416060	MORGAN MILL TX US	313.9	32.36667	-98.16667	19960731	9999	9999	0	0	0
GHCND:USC00416060	MORGAN MILL TX US	313.9	32.36667	-98.16667	19960801	9999	9999	0	0	0
GHCND:USC00416060	MORGAN MILL TX US	313.9	32.36667	-98.16667	19960802	9999	9999	0	0	0
GHCND:USC00416060	MORGAN MILL TX US	313.9	32.36667	-98.16667	19960803	9999	9999	0	0	0
GHCND:USC00416060	MORGAN MILL TX US	313.9	32.36667	-98.16667	19960804	9999	9999	0	0	0
GHCND:USC00416060	MORGAN MILL TX US	313.9	32.36667	-98.16667	19960805	9999	9999	0	0	0
GHCND:USC00416060	MORGAN MILL TX US	313.9	32.36667	-98.16667	19960806	9999	9999	0	0	0
GHCND:USC00416060	MORGAN MILL TX US	313.9	32.36667	-98.16667	19960807	9999	9999	0	0	0
GHCND:USC00416060	MORGAN MILL TX US	313.9	32.36667	-98.16667	19960808	9999	9999	0	0	0
GHCND:USC00416060	MORGAN MILL TX US	313.9	32.36667	-98.16667	19960809	9999	9999	89	0	0
GHCND:USC00416060	MORGAN MILL TX US	313.9	32.36667	-98.16667	19960810	9999	9999	0	0	0
GHCND:USC00416060	MORGAN MILL TX US	313.9	32.36667	-98.16667	19960811	9999	9999	305	0	0
GHCND:USC00416060	MORGAN MILL TX US	313.9	32.36667	-98.16667	19960812	9999	9999	0	0	0
GHCND:USC00416060	MORGAN MILL TX US	313.9	32.36667	-98.16667	19960813	9999	9999	0	0	0
GHCND:USC00416060	MORGAN MILL TX US	313.9	32.36667	-98.16667	19960814	9999	9999	0	0	0
GHCND:USC00416060	MORGAN MILL TX US	313.9	32.36667	-98.16667	19960815	9999	9999	0	0	0
GHCND:USC00416060	MORGAN MILL TX US	313.9	32.36667	-98.16667	19960816	9999	9999	0	0	0
GHCND:USC00416060	MORGAN MILL TX US	313.9	32.36667	-98.16667	19960817	9999	9999	445	0	0
GHCND:USC00416060	MORGAN MILL TX US	313.9	32.36667	-98.16667	19960818	9999	9999	1143	0	0
GHCND:USC00416060	MORGAN MILL TX US	313.9	32.36667	-98.16667	19960819	9999	9999	0	0	0
GHCND:USC00416060	MORGAN MILL TX US	313.9	32.36667	-98.16667	19960820	9999	9999	0	0	0

STATION	STATION_NAME	ELEVATION	LATITUDE	LONGITUDE	DATE	DAPR	MDPR	PRCP	SNOW	SNWD
GHCND:USC00416060	MORGAN MILL TX US	313.9	32.36667	-98.16667	19960821	9999	9999	0	0	0
GHCND:USC00416060	MORGAN MILL TX US	313.9	32.36667	-98.16667	19960822	9999	9999	0	0	0
GHCND:USC00416060	MORGAN MILL TX US	313.9	32.36667	-98.16667	19960823	9999	9999	0	0	0
GHCND:USC00416060	MORGAN MILL TX US	313.9	32.36667	-98.16667	19960824	9999	9999	25	0	0
GHCND:USC00416060	MORGAN MILL TX US	313.9	32.36667	-98.16667	19960825	9999	9999	0	0	0
GHCND:USC00416060	MORGAN MILL TX US	313.9	32.36667	-98.16667	19960826	9999	9999	127	0	0
GHCND:USC00416060	MORGAN MILL TX US	313.9	32.36667	-98.16667	19960827	9999	9999	0	0	0
GHCND:USC00416060	MORGAN MILL TX US	313.9	32.36667	-98.16667	19960828	9999	9999	356	0	0
GHCND:USC00416060	MORGAN MILL TX US	313.9	32.36667	-98.16667	19960829	9999	9999	711	0	0
GHCND:USC00416060	MORGAN MILL TX US	313.9	32.36667	-98.16667	19960830	9999	9999	127	0	0
GHCND:USC00416060	MORGAN MILL TX US	313.9	32.36667	-98.16667	19960831	9999	9999	38	0	0
GHCND:USC00416060	MORGAN MILL TX US	313.9	32.36667	-98.16667	19960901	9999	9999	191	0	0
GHCND:USC00416060	MORGAN MILL TX US	313.9	32.36667	-98.16667	19960902	9999	9999	0	0	0
GHCND:USC00416060	MORGAN MILL TX US	313.9	32.36667	-98.16667	19960903	9999	9999	51	0	0
GHCND:USC00416060	MORGAN MILL TX US	313.9	32.36667	-98.16667	19960904	9999	9999	0	0	0
GHCND:USC00416060	MORGAN MILL TX US	313.9	32.36667	-98.16667	19960905	9999	9999	0	0	0
GHCND:USC00416060	MORGAN MILL TX US	313.9	32.36667	-98.16667	19960906	9999	9999	0	0	0
GHCND:USC00416060	MORGAN MILL TX US	313.9	32.36667	-98.16667	19960907	9999	9999	0	0	0
GHCND:USC00416060	MORGAN MILL TX US	313.9	32.36667	-98.16667	19960908	9999	9999	0	0	0
GHCND:USC00416060	MORGAN MILL TX US	313.9	32.36667	-98.16667	19960909	9999	9999	0	0	0
GHCND:USC00416060	MORGAN MILL TX US	313.9	32.36667	-98.16667	19960910	9999	9999	0	0	0
GHCND:USC00416060	MORGAN MILL TX US	313.9	32.36667	-98.16667	19960911	9999	9999	0	0	0
GHCND:USC00416060	MORGAN MILL TX US	313.9	32.36667	-98.16667	19960912	9999	9999	0	0	0
GHCND:USC00416060	MORGAN MILL TX US	313.9	32.36667	-98.16667	19960913	9999	9999	0	0	0
GHCND:USC00416060	MORGAN MILL TX US	313.9	32.36667	-98.16667	19960914	9999	9999	0	0	0
GHCND:USC00416060	MORGAN MILL TX US	313.9	32.36667	-98.16667	19960915	9999	9999	305	0	0
GHCND:USC00416060	MORGAN MILL TX US	313.9	32.36667	-98.16667	19960916	9999	9999	0	0	0
GHCND:USC00416060	MORGAN MILL TX US	313.9	32.36667	-98.16667	19960917	9999	9999	0	0	0
GHCND:USC00416060	MORGAN MILL TX US	313.9	32.36667	-98.16667	19960918	9999	9999	0	0	0
GHCND:USC00416060	MORGAN MILL TX US	313.9	32.36667	-98.16667	19960919	9999	9999	432	0	0
GHCND:USC00416060	MORGAN MILL TX US	313.9	32.36667	-98.16667	19960920	9999	9999	127	0	0
GHCND:USC00416060	MORGAN MILL TX US	313.9	32.36667	-98.16667	19960921	9999	9999	102	0	0
GHCND:USC00416060	MORGAN MILL TX US	313.9	32.36667	-98.16667	19960922	9999	9999	0	0	0
GHCND:USC00416060	MORGAN MILL TX US	313.9	32.36667	-98.16667	19960923	9999	9999	0	0	0
GHCND:USC00416060	MORGAN MILL TX US	313.9	32.36667	-98.16667	19960924	9999	9999	0	0	0
GHCND:USC00416060	MORGAN MILL TX US	313.9	32.36667	-98.16667	19960925	9999	9999	0	0	0
GHCND:USC00416060	MORGAN MILL TX US	313.9	32.36667	-98.16667	19960926	9999	9999	0	0	0
GHCND:USC00416060	MORGAN MILL TX US	313.9	32.36667	-98.16667	19960927	9999	9999	0	0	0
GHCND:USC00416060	MORGAN MILL TX US	313.9	32.36667	-98.16667	19960928	9999	9999	0	0	0
GHCND:USC00416060	MORGAN MILL TX US	313.9	32.36667	-98.16667	19960929	9999	9999	0	0	0
GHCND:USC00416060	MORGAN MILL TX US	313.9	32.36667	-98.16667	19960930	9999	9999	0	0	0









STATION	STATION_NAME	ELEVATION	LATITUDE	LONGITUDE	DATE	DAPR	MDPR	PRCP	SNOW	SNWD
GHCND:USC00416060	MORGAN MILL TX US	313.9	32.36667	-98.16667	19970201	9999	9999	0	0	0
GHCND:USC00416060	MORGAN MILL TX US	313.9	32.36667	-98.16667	19970202	9999	9999	0	0	0
GHCND:USC00416060	MORGAN MILL TX US	313.9	32.36667	-98.16667	19970203	9999	9999	0	0	0
GHCND:USC00416060	MORGAN MILL TX US	313.9	32.36667	-98.16667	19970204	9999	9999	0	0	0
GHCND:USC00416060	MORGAN MILL TX US	313.9	32.36667	-98.16667	19970205	9999	9999	0	0	0
GHCND:USC00416060	MORGAN MILL TX US	313.9	32.36667	-98.16667	19970206	9999	9999	102	0	0
GHCND:USC00416060	MORGAN MILL TX US	313.9	32.36667	-98.16667	19970207	9999	9999	279	0	0
GHCND:USC00416060	MORGAN MILL TX US	313.9	32.36667	-98.16667	19970208	9999	9999	0	0	0
GHCND:USC00416060	MORGAN MILL TX US	313.9	32.36667	-98.16667	19970209	9999	9999	0	0	0
GHCND:USC00416060	MORGAN MILL TX US	313.9	32.36667	-98.16667	19970210	9999	9999	0	0	0
GHCND:USC00416060	MORGAN MILL TX US	313.9	32.36667	-98.16667	19970211	9999	9999	0	0	0
GHCND:USC00416060	MORGAN MILL TX US	313.9	32.36667	-98.16667	19970212	9999	9999	203	0	0
GHCND:USC00416060	MORGAN MILL TX US	313.9	32.36667	-98.16667	19970213	9999	9999	279	0	0
GHCND:USC00416060	MORGAN MILL TX US	313.9	32.36667	-98.16667	19970214	9999	9999	0	0	0
GHCND:USC00416060	MORGAN MILL TX US	313.9	32.36667	-98.16667	19970215	9999	9999	0	0	0
GHCND:USC00416060	MORGAN MILL TX US	313.9	32.36667	-98.16667	19970216	9999	9999	0	0	0
GHCND:USC00416060	MORGAN MILL TX US	313.9	32.36667	-98.16667	19970217	9999	9999	0	0	0
GHCND:USC00416060	MORGAN MILL TX US	313.9	32.36667	-98.16667	19970218	9999	9999	152	0	0
GHCND:USC00416060	MORGAN MILL TX US	313.9	32.36667	-98.16667	19970219	9999	9999	610	0	0
GHCND:USC00416060	MORGAN MILL TX US	313.9	32.36667	-98.16667	19970220	9999	9999	457	0	0
GHCND:USC00416060	MORGAN MILL TX US	313.9	32.36667	-98.16667	19970221	9999	9999	0	0	0
GHCND:USC00416060	MORGAN MILL TX US	313.9	32.36667	-98.16667	19970222	9999	9999	0	0	0
GHCND:USC00416060	MORGAN MILL TX US	313.9	32.36667	-98.16667	19970223	9999	9999	0	0	0
GHCND:USC00416060	MORGAN MILL TX US	313.9	32.36667	-98.16667	19970224	9999	9999	0	0	0
GHCND:USC00416060	MORGAN MILL TX US	313.9	32.36667	-98.16667	19970225	9999	9999	114	0	0
GHCND:USC00416060	MORGAN MILL TX US	313.9	32.36667	-98.16667	19970226	9999	9999	127	0	0
GHCND:USC00416060	MORGAN MILL TX US	313.9	32.36667	-98.16667	19970227	9999	9999	0	0	0
GHCND:USC00416060	MORGAN MILL TX US	313.9	32.36667	-98.16667	19970228	9999	9999	0	0	0
GHCND:USC00416060	MORGAN MILL TX US	313.9	32.36667	-98.16667	19970301	9999	9999	0	0	0
GHCND:USC00416060	MORGAN MILL TX US	313.9	32.36667	-98.16667	19970302	9999	9999	279	0	0
GHCND:USC00416060	MORGAN MILL TX US	313.9	32.36667	-98.16667	19970303	9999	9999	102	0	0
GHCND:USC00416060	MORGAN MILL TX US	313.9	32.36667	-98.16667	19970304	9999	9999	0	0	0
GHCND:USC00416060	MORGAN MILL TX US	313.9	32.36667	-98.16667	19970305	9999	9999	0	0	0
GHCND:USC00416060	MORGAN MILL TX US	313.9	32.36667	-98.16667	19970306	9999	9999	0	0	0
GHCND:USC00416060	MORGAN MILL TX US	313.9	32.36667	-98.16667	19970307	9999	9999	0	0	0
GHCND:USC00416060	MORGAN MILL TX US	313.9	32.36667	-98.16667	19970308	9999	9999	0	0	0
GHCND:USC00416060	MORGAN MILL TX US	313.9	32.36667	-98.16667	19970309	9999	9999	0	0	0
GHCND:USC00416060	MORGAN MILL TX US	313.9	32.36667	-98.16667	19970310	9999	9999	0	0	0
GHCND:USC00416060	MORGAN MILL TX US	313.9	32.36667	-98.16667	19970311	9999	9999	0	0	0
GHCND:USC00416060	MORGAN MILL TX US	313.9	32.36667	-98.16667	19970312	9999	9999	13	0	0
GHCND:USC00416060	MORGAN MILL TX US	313.9	32.36667	-98.16667	19970313	9999	9999	114	0	0



STATION	STATION_NAME	ELEVATION	LATITUDE	LONGITUDE	DATE	DAPR	MDPR	PRCP	SNOW	SNWD
GHCND:USC00416060	MORGAN MILL TX US	313.9	32.36667	-98.16667	19970424	9999	9999	25	0	0
GHCND:USC00416060	MORGAN MILL TX US	313.9	32.36667	-98.16667	19970425	9999	9999	368	0	0
GHCND:USC00416060	MORGAN MILL TX US	313.9	32.36667	-98.16667	19970426	9999	9999	76	0	0
GHCND:USC00416060	MORGAN MILL TX US	313.9	32.36667	-98.16667	19970427	9999	9999	0	0	0
GHCND:USC00416060	MORGAN MILL TX US	313.9	32.36667	-98.16667	19970428	9999	9999	0	0	0
GHCND:USC00416060	MORGAN MILL TX US	313.9	32.36667	-98.16667	19970429	9999	9999	0	0	0
GHCND:USC00416060	MORGAN MILL TX US	313.9	32.36667	-98.16667	19970430	9999	9999	0	0	0
GHCND:USC00416060	MORGAN MILL TX US	313.9	32.36667	-98.16667	19970501	9999	9999	0	0	0
GHCND:USC00416060	MORGAN MILL TX US	313.9	32.36667	-98.16667	19970502	9999	9999	0	0	0
GHCND:USC00416060	MORGAN MILL TX US	313.9	32.36667	-98.16667	19970503	9999	9999	0	0	0
GHCND:USC00416060	MORGAN MILL TX US	313.9	32.36667	-98.16667	19970504	9999	9999	0	0	0
GHCND:USC00416060	MORGAN MILL TX US	313.9	32.36667	-98.16667	19970505	9999	9999	0	0	0
GHCND:USC00416060	MORGAN MILL TX US	313.9	32.36667	-98.16667	19970506	9999	9999	0	0	0
GHCND:USC00416060	MORGAN MILL TX US	313.9	32.36667	-98.16667	19970507	9999	9999	0	0	0
GHCND:USC00416060	MORGAN MILL TX US	313.9	32.36667	-98.16667	19970508	9999	9999	0	0	0
GHCND:USC00416060	MORGAN MILL TX US	313.9	32.36667	-98.16667	19970509	9999	9999	813	0	0
GHCND:USC00416060	MORGAN MILL TX US	313.9	32.36667	-98.16667	19970510	9999	9999	51	0	0
GHCND:USC00416060	MORGAN MILL TX US	313.9	32.36667	-98.16667	19970511	9999	9999	0	0	0
GHCND:USC00416060	MORGAN MILL TX US	313.9	32.36667	-98.16667	19970512	9999	9999	0	0	0
GHCND:USC00416060	MORGAN MILL TX US	313.9	32.36667	-98.16667	19970513	9999	9999	0	0	0
GHCND:USC00416060	MORGAN MILL TX US	313.9	32.36667	-98.16667	19970514	9999	9999	0	0	0
GHCND:USC00416060	MORGAN MILL TX US	313.9	32.36667	-98.16667	19970515	9999	9999	13	0	0
GHCND:USC00416060	MORGAN MILL TX US	313.9	32.36667	-98.16667	19970516	9999	9999	25	0	0
GHCND:USC00416060	MORGAN MILL TX US	313.9	32.36667	-98.16667	19970517	9999	9999	0	0	0
GHCND:USC00416060	MORGAN MILL TX US	313.9	32.36667	-98.16667	19970518	9999	9999	0	0	0
GHCND:USC00416060	MORGAN MILL TX US	313.9	32.36667	-98.16667	19970519	9999	9999	0	0	0
GHCND:USC00416060	MORGAN MILL TX US	313.9	32.36667	-98.16667	19970520	9999	9999	318	0	0
GHCND:USC00416060	MORGAN MILL TX US	313.9	32.36667	-98.16667	19970521	9999	9999	13	0	0
GHCND:USC00416060	MORGAN MILL TX US	313.9	32.36667	-98.16667	19970522	9999	9999	0	0	0
GHCND:USC00416060	MORGAN MILL TX US	313.9	32.36667	-98.16667	19970523	9999	9999	0	0	0
GHCND:USC00416060	MORGAN MILL TX US	313.9	32.36667	-98.16667	19970524	9999	9999	0	0	0
GHCND:USC00416060	MORGAN MILL TX US	313.9	32.36667	-98.16667	19970525	9999	9999	0	0	0
GHCND:USC00416060	MORGAN MILL TX US	313.9	32.36667	-98.16667	19970526	9999	9999	0	0	0
GHCND:USC00416060	MORGAN MILL TX US	313.9	32.36667	-98.16667	19970527	9999	9999	0	0	0
GHCND:USC00416060	MORGAN MILL TX US	313.9	32.36667	-98.16667	19970528	9999	9999	0	0	0
GHCND:USC00416060	MORGAN MILL TX US	313.9	32.36667	-98.16667	19970529	9999	9999	0	0	0
GHCND:USC00416060	MORGAN MILL TX US	313.9	32.36667	-98.16667	19970530	9999	9999	13	0	0
GHCND:USC00416060	MORGAN MILL TX US	313.9	32.36667	-98.16667	19970531	9999	9999	0	0	0
GHCND:USC00416060	MORGAN MILL TX US	313.9	32.36667	-98.16667	19970601	9999	9999	0	0	0
GHCND:USC00416060	MORGAN MILL TX US	313.9	32.36667	-98.16667	19970602	9999	9999	0	0	0
GHCND:USC00416060	MORGAN MILL TX US	313.9	32.36667	-98.16667	19970603	9999	9999	0	0	0

STATION	STATION_NAME	ELEVATION	LATITUDE	LONGITUDE	DATE	DAPR	MDPR	PRCP	SNOW	SNWD
GHCND:USC00416060	MORGAN MILL TX US	313.9	32.36667	-98.16667	19970604	9999	9999	0	0	0
GHCND:USC00416060	MORGAN MILL TX US	313.9	32.36667	-98.16667	19970605	9999	9999	0	0	0
GHCND:USC00416060	MORGAN MILL TX US	313.9	32.36667	-98.16667	19970606	9999	9999	0	0	0
GHCND:USC00416060	MORGAN MILL TX US	313.9	32.36667	-98.16667	19970607	9999	9999	38	0	0
GHCND:USC00416060	MORGAN MILL TX US	313.9	32.36667	-98.16667	19970608	9999	9999	0	0	0
GHCND:USC00416060	MORGAN MILL TX US	313.9	32.36667	-98.16667	19970609	9999	9999	76	0	0
GHCND:USC00416060	MORGAN MILL TX US	313.9	32.36667	-98.16667	19970610	9999	9999	76	0	0
GHCND:USC00416060	MORGAN MILL TX US	313.9	32.36667	-98.16667	19970611	9999	9999	0	0	0
GHCND:USC00416060	MORGAN MILL TX US	313.9	32.36667	-98.16667	19970612	9999	9999	0	0	0
GHCND:USC00416060	MORGAN MILL TX US	313.9	32.36667	-98.16667	19970613	9999	9999	0	0	0
GHCND:USC00416060	MORGAN MILL TX US	313.9	32.36667	-98.16667	19970614	9999	9999	0	0	0
GHCND:USC00416060	MORGAN MILL TX US	313.9	32.36667	-98.16667	19970615	9999	9999	178	0	0
GHCND:USC00416060	MORGAN MILL TX US	313.9	32.36667	-98.16667	19970616	9999	9999	0	0	0
GHCND:USC00416060	MORGAN MILL TX US	313.9	32.36667	-98.16667	19970617	9999	9999	76	0	0
GHCND:USC00416060	MORGAN MILL TX US	313.9	32.36667	-98.16667	19970618	9999	9999	0	0	0
GHCND:USC00416060	MORGAN MILL TX US	313.9	32.36667	-98.16667	19970619	9999	9999	0	0	0
GHCND:USC00416060	MORGAN MILL TX US	313.9	32.36667	-98.16667	19970620	9999	9999	0	0	0
GHCND:USC00416060	MORGAN MILL TX US	313.9	32.36667	-98.16667	19970621	9999	9999	0	0	0
GHCND:USC00416060	MORGAN MILL TX US	313.9	32.36667	-98.16667	19970622	9999	9999	51	0	0
GHCND:USC00416060	MORGAN MILL TX US	313.9	32.36667	-98.16667	19970623	9999	9999	495	0	0
GHCND:USC00416060	MORGAN MILL TX US	313.9	32.36667	-98.16667	19970624	9999	9999	0	0	0
GHCND:USC00416060	MORGAN MILL TX US	313.9	32.36667	-98.16667	19970625	9999	9999	0	0	0
GHCND:USC00416060	MORGAN MILL TX US	313.9	32.36667	-98.16667	19970626	9999	9999	0	0	0
GHCND:USC00416060	MORGAN MILL TX US	313.9	32.36667	-98.16667	19970627	9999	9999	0	0	0
GHCND:USC00416060	MORGAN MILL TX US	313.9	32.36667	-98.16667	19970628	9999	9999	0	0	0
GHCND:USC00416060	MORGAN MILL TX US	313.9	32.36667	-98.16667	19970629	9999	9999	0	0	0
GHCND:USC00416060	MORGAN MILL TX US	313.9	32.36667	-98.16667	19970630	9999	9999	0	0	0
GHCND:USC00416060	MORGAN MILL TX US	313.9	32.36667	-98.16667	19970701	9999	9999	0	0	0
GHCND:USC00416060	MORGAN MILL TX US	313.9	32.36667	-98.16667	19970702	9999	9999	0	0	0
GHCND:USC00416060	MORGAN MILL TX US	313.9	32.36667	-98.16667	19970703	9999	9999	0	0	0
GHCND:USC00416060	MORGAN MILL TX US	313.9	32.36667	-98.16667	19970704	9999	9999	102	0	0
GHCND:USC00416060	MORGAN MILL TX US	313.9	32.36667	-98.16667	19970705	9999	9999	0	0	0
GHCND:USC00416060	MORGAN MILL TX US	313.9	32.36667	-98.16667	19970706	9999	9999	508	0	0
GHCND:USC00416060	MORGAN MILL TX US	313.9	32.36667	-98.16667	19970707	9999	9999	0	0	0
GHCND:USC00416060	MORGAN MILL TX US	313.9	32.36667	-98.16667	19970708	9999	9999	0	0	0
GHCND:USC00416060	MORGAN MILL TX US	313.9	32.36667	-98.16667	19970709	9999	9999	76	0	0
GHCND:USC00416060	MORGAN MILL TX US	313.9	32.36667	-98.16667	19970710	9999	9999	0	0	0
GHCND:USC00416060	MORGAN MILL TX US	313.9	32.36667	-98.16667	19970711	9999	9999	0	0	0
GHCND:USC00416060	MORGAN MILL TX US	313.9	32.36667	-98.16667	19970712	9999	9999	0	0	0
GHCND:USC00416060	MORGAN MILL TX US	313.9	32.36667	-98.16667	19970713	9999	9999	0	0	0
GHCND:USC00416060	MORGAN MILL TX US	313.9	32.36667	-98.16667	19970714	9999	9999	0	0	0







STATION	STATION_NAME	ELEVATION	LATITUDE	LONGITUDE	DATE	DAPR	MDPR	PRCP	SNOW	SNWD
GHCND:USC00416060	MORGAN MILL TX US	313.9	32.36667	-98.16667	19971005	9999	9999	0	0	0
GHCND:USC00416060	MORGAN MILL TX US	313.9	32.36667	-98.16667	19971006	9999	9999	0	0	0
GHCND:USC00416060	MORGAN MILL TX US	313.9	32.36667	-98.16667	19971007	9999	9999	64	0	0
GHCND:USC00416060	MORGAN MILL TX US	313.9	32.36667	-98.16667	19971008	9999	9999	267	0	0
GHCND:USC00416060	MORGAN MILL TX US	313.9	32.36667	-98.16667	19971009	9999	9999	254	0	0
GHCND:USC00416060	MORGAN MILL TX US	313.9	32.36667	-98.16667	19971010	9999	9999	203	0	0
GHCND:USC00416060	MORGAN MILL TX US	313.9	32.36667	-98.16667	19971011	9999	9999	64	0	0
GHCND:USC00416060	MORGAN MILL TX US	313.9	32.36667	-98.16667	19971012	9999	9999	102	0	0
GHCND:USC00416060	MORGAN MILL TX US	313.9	32.36667	-98.16667	19971013	9999	9999	89	0	0
GHCND:USC00416060	MORGAN MILL TX US	313.9	32.36667	-98.16667	19971014	9999	9999	0	0	0
GHCND:USC00416060	MORGAN MILL TX US	313.9	32.36667	-98.16667	19971015	9999	9999	0	0	0
GHCND:USC00416060	MORGAN MILL TX US	313.9	32.36667	-98.16667	19971016	9999	9999	0	0	0
GHCND:USC00416060	MORGAN MILL TX US	313.9	32.36667	-98.16667	19971017	9999	9999	0	0	0
GHCND:USC00416060	MORGAN MILL TX US	313.9	32.36667	-98.16667	19971018	9999	9999	0	0	0
GHCND:USC00416060	MORGAN MILL TX US	313.9	32.36667	-98.16667	19971019	9999	9999	0	0	0
GHCND:USC00416060	MORGAN MILL TX US	313.9	32.36667	-98.16667	19971020	9999	9999	0	0	0
GHCND:USC00416060	MORGAN MILL TX US	313.9	32.36667	-98.16667	19971021	9999	9999	0	0	0
GHCND:USC00416060	MORGAN MILL TX US	313.9	32.36667	-98.16667	19971022	9999	9999	38	0	0
GHCND:USC00416060	MORGAN MILL TX US	313.9	32.36667	-98.16667	19971023	9999	9999	38	0	0
GHCND:USC00416060	MORGAN MILL TX US	313.9	32.36667	-98.16667	19971024	9999	9999	191	0	0
GHCND:USC00416060	MORGAN MILL TX US	313.9	32.36667	-98.16667	19971025	9999	9999	64	0	0
GHCND:USC00416060	MORGAN MILL TX US	313.9	32.36667	-98.16667	19971026	9999	9999	0	0	0
GHCND:USC00416060	MORGAN MILL TX US	313.9	32.36667	-98.16667	19971027	9999	9999	0	0	0
GHCND:USC00416060	MORGAN MILL TX US	313.9	32.36667	-98.16667	19971028	9999	9999	0	0	0
GHCND:USC00416060	MORGAN MILL TX US	313.9	32.36667	-98.16667	19971029	9999	9999	0	0	0
GHCND:USC00416060	MORGAN MILL TX US	313.9	32.36667	-98.16667	19971030	9999	9999	0	0	0
GHCND:USC00416060	MORGAN MILL TX US	313.9	32.36667	-98.16667	19971031	9999	9999	0	0	0
GHCND:USC00416060	MORGAN MILL TX US	313.9	32.36667	-98.16667	19971101	9999	9999	0	0	0
GHCND:USC00416060	MORGAN MILL TX US	313.9	32.36667	-98.16667	19971102	9999	9999	0	0	0
GHCND:USC00416060	MORGAN MILL TX US	313.9	32.36667	-98.16667	19971103	9999	9999	0	0	0
GHCND:USC00416060	MORGAN MILL TX US	313.9	32.36667	-98.16667	19971104	9999	9999	0	0	0
GHCND:USC00416060	MORGAN MILL TX US	313.9	32.36667	-98.16667	19971105	9999	9999	0	0	0
GHCND:USC00416060	MORGAN MILL TX US	313.9	32.36667	-98.16667	19971106	9999	9999	0	0	0
GHCND:USC00416060	MORGAN MILL TX US	313.9	32.36667	-98.16667	19971107	9999	9999	0	0	0
GHCND:USC00416060	MORGAN MILL TX US	313.9	32.36667	-98.16667	19971108	9999	9999	0	0	0
GHCND:USC00416060	MORGAN MILL TX US	313.9	32.36667	-98.16667	19971109	9999	9999	0	0	0
GHCND:USC00416060	MORGAN MILL TX US	313.9	32.36667	-98.16667	19971110	9999	9999	0	0	0
GHCND:USC00416060	MORGAN MILL TX US	313.9	32.36667	-98.16667	19971111	9999	9999	0	0	0
GHCND:USC00416060	MORGAN MILL TX US	313.9	32.36667	-98.16667	19971112	9999	9999	25	0	0
GHCND:USC00416060	MORGAN MILL TX US	313.9	32.36667	-98.16667	19971113	9999	9999	127	0	0
GHCND:USC00416060	MORGAN MILL TX US	313.9	32.36667	-98.16667	19971114	9999	9999	0	0	0



STATION	STATION_NAME	ELEVATION	LATITUDE	LONGITUDE	DATE	DAPR	MDPR	PRCP	SNOW	SNWD
GHCND:USC00416060	MORGAN MILL TX US	313.9	32.36667	-98.16667	19971226	9999	9999	51	38	9999
GHCND:USC00416060	MORGAN MILL TX US	313.9	32.36667	-98.16667	19971227	9999	9999	0	0	9999
GHCND:USC00416060	MORGAN MILL TX US	313.9	32.36667	-98.16667	19971228	9999	9999	0	0	0
GHCND:USC00416060	MORGAN MILL TX US	313.9	32.36667	-98.16667	19971229	9999	9999	0	0	0
GHCND:USC00416060	MORGAN MILL TX US	313.9	32.36667	-98.16667	19971230	9999	9999	0	0	0
GHCND:USC00416060	MORGAN MILL TX US	313.9	32.36667	-98.16667	19971231	9999	9999	0	0	0
GHCND:USC00416060	MORGAN MILL TX US	313.9	32.36667	-98.16667	19980101	9999	9999	0	0	0
GHCND:USC00416060	MORGAN MILL TX US	313.9	32.36667	-98.16667	19980102	9999	9999	38	0	0
GHCND:USC00416060	MORGAN MILL TX US	313.9	32.36667	-98.16667	19980103	9999	9999	0	0	0
GHCND:USC00416060	MORGAN MILL TX US	313.9	32.36667	-98.16667	19980104	9999	9999	51	0	0
GHCND:USC00416060	MORGAN MILL TX US	313.9	32.36667	-98.16667	19980105	9999	9999	234	0	0
GHCND:USC00416060	MORGAN MILL TX US	313.9	32.36667	-98.16667	19980106	9999	9999	132	0	0
GHCND:USC00416060	MORGAN MILL TX US	313.9	32.36667	-98.16667	19980107	9999	9999	127	0	0
GHCND:USC00416060	MORGAN MILL TX US	313.9	32.36667	-98.16667	19980108	9999	9999	51	0	0
GHCND:USC00416060	MORGAN MILL TX US	313.9	32.36667	-98.16667	19980109	9999	9999	0	0	0
GHCND:USC00416060	MORGAN MILL TX US	313.9	32.36667	-98.16667	19980110	9999	9999	0	0	0
GHCND:USC00416060	MORGAN MILL TX US	313.9	32.36667	-98.16667	19980111	9999	9999	0	0	0
GHCND:USC00416060	MORGAN MILL TX US	313.9	32.36667	-98.16667	19980112	9999	9999	0	0	0
GHCND:USC00416060	MORGAN MILL TX US	313.9	32.36667	-98.16667	19980113	9999	9999	0	0	0
GHCND:USC00416060	MORGAN MILL TX US	313.9	32.36667	-98.16667	19980114	9999	9999	0	0	0
GHCND:USC00416060	MORGAN MILL TX US	313.9	32.36667	-98.16667	19980115	9999	9999	0	0	0
GHCND:USC00416060	MORGAN MILL TX US	313.9	32.36667	-98.16667	19980116	9999	9999	0	0	0
GHCND:USC00416060	MORGAN MILL TX US	313.9	32.36667	-98.16667	19980117	9999	9999	0	0	0
GHCND:USC00416060	MORGAN MILL TX US	313.9	32.36667	-98.16667	19980118	9999	9999	0	0	0
GHCND:USC00416060	MORGAN MILL TX US	313.9	32.36667	-98.16667	19980119	9999	9999	0	0	0
GHCND:USC00416060	MORGAN MILL TX US	313.9	32.36667	-98.16667	19980120	9999	9999	0	0	0
GHCND:USC00416060	MORGAN MILL TX US	313.9	32.36667	-98.16667	19980121	9999	9999	0	0	0
GHCND:USC00416060	MORGAN MILL TX US	313.9	32.36667	-98.16667	19980122	9999	9999	15	0	0
GHCND:USC00416060	MORGAN MILL TX US	313.9	32.36667	-98.16667	19980123	9999	9999	0	0	0
GHCND:USC00416060	MORGAN MILL TX US	313.9	32.36667	-98.16667	19980124	9999	9999	0	0	0
GHCND:USC00416060	MORGAN MILL TX US	313.9	32.36667	-98.16667	19980125	9999	9999	0	0	0
GHCND:USC00416060	MORGAN MILL TX US	313.9	32.36667	-98.16667	19980126	9999	9999	0	0	0
GHCND:USC00416060	MORGAN MILL TX US	313.9	32.36667	-98.16667	19980127	9999	9999	0	0	0
GHCND:USC00416060	MORGAN MILL TX US	313.9	32.36667	-98.16667	19980128	9999	9999	0	0	0
GHCND:USC00416060	MORGAN MILL TX US	313.9	32.36667	-98.16667	19980129	9999	9999	0	0	0
GHCND:USC00416060	MORGAN MILL TX US	313.9	32.36667	-98.16667	19980130	9999	9999	0	0	0
GHCND:USC00416060	MORGAN MILL TX US	313.9	32.36667	-98.16667	19980131	9999	9999	0	0	0
GHCND:USC00416060	MORGAN MILL TX US	313.9	32.36667	-98.16667	19980201	9999	9999	127	0	0
GHCND:USC00416060	MORGAN MILL TX US	313.9	32.36667	-98.16667	19980202	9999	9999	0	0	0
GHCND:USC00416060	MORGAN MILL TX US	313.9	32.36667	-98.16667	19980203	9999	9999	0	0	0
GHCND:USC00416060	MORGAN MILL TX US	313.9	32.36667	-98.16667	19980204	9999	9999	0	0	0

STATION	STATION_NAME	ELEVATION	LATITUDE	LONGITUDE	DATE	DAPR	MDPR	PRCP	SNOW	SNWD
GHCND:USC00416060	MORGAN MILL TX US	313.9	32.36667	-98.16667	19980205	9999	9999	0	0	0
GHCND:USC00416060	MORGAN MILL TX US	313.9	32.36667	-98.16667	19980206	9999	9999	0	0	0
GHCND:USC00416060	MORGAN MILL TX US	313.9	32.36667	-98.16667	19980207	9999	9999	0	0	0
GHCND:USC00416060	MORGAN MILL TX US	313.9	32.36667	-98.16667	19980208	9999	9999	0	0	0
GHCND:USC00416060	MORGAN MILL TX US	313.9	32.36667	-98.16667	19980209	9999	9999	0	0	0
GHCND:USC00416060	MORGAN MILL TX US	313.9	32.36667	-98.16667	19980210	9999	9999	0	0	0
GHCND:USC00416060	MORGAN MILL TX US	313.9	32.36667	-98.16667	19980211	9999	9999	0	0	0
GHCND:USC00416060	MORGAN MILL TX US	313.9	32.36667	-98.16667	19980212	9999	9999	0	0	0
GHCND:USC00416060	MORGAN MILL TX US	313.9	32.36667	-98.16667	19980213	9999	9999	89	0	0
GHCND:USC00416060	MORGAN MILL TX US	313.9	32.36667	-98.16667	19980214	9999	9999	0	0	0
GHCND:USC00416060	MORGAN MILL TX US	313.9	32.36667	-98.16667	19980215	9999	9999	25	0	0
GHCND:USC00416060	MORGAN MILL TX US	313.9	32.36667	-98.16667	19980216	9999	9999	51	0	0
GHCND:USC00416060	MORGAN MILL TX US	313.9	32.36667	-98.16667	19980217	9999	9999	0	0	0
GHCND:USC00416060	MORGAN MILL TX US	313.9	32.36667	-98.16667	19980218	9999	9999	0	0	0
GHCND:USC00416060	MORGAN MILL TX US	313.9	32.36667	-98.16667	19980219	9999	9999	64	0	0
GHCND:USC00416060	MORGAN MILL TX US	313.9	32.36667	-98.16667	19980220	9999	9999	0	0	0
GHCND:USC00416060	MORGAN MILL TX US	313.9	32.36667	-98.16667	19980221	9999	9999	0	0	0
GHCND:USC00416060	MORGAN MILL TX US	313.9	32.36667	-98.16667	19980222	9999	9999	305	0	0
GHCND:USC00416060	MORGAN MILL TX US	313.9	32.36667	-98.16667	19980223	9999	9999	0	0	0
GHCND:USC00416060	MORGAN MILL TX US	313.9	32.36667	-98.16667	19980224	9999	9999	0	0	0
GHCND:USC00416060	MORGAN MILL TX US	313.9	32.36667	-98.16667	19980225	9999	9999	0	0	0
GHCND:USC00416060	MORGAN MILL TX US	313.9	32.36667	-98.16667	19980226	9999	9999	102	0	0
GHCND:USC00416060	MORGAN MILL TX US	313.9	32.36667	-98.16667	19980227	9999	9999	0	0	0
GHCND:USC00416060	MORGAN MILL TX US	313.9	32.36667	-98.16667	19980228	9999	9999	0	0	0
GHCND:USC00416060	MORGAN MILL TX US	313.9	32.36667	-98.16667	19980301	9999	9999	0	0	0
GHCND:USC00416060	MORGAN MILL TX US	313.9	32.36667	-98.16667	19980302	9999	9999	0	0	0
GHCND:USC00416060	MORGAN MILL TX US	313.9	32.36667	-98.16667	19980303	9999	9999	0	0	0
GHCND:USC00416060	MORGAN MILL TX US	313.9	32.36667	-98.16667	19980304	9999	9999	0	0	0
GHCND:USC00416060	MORGAN MILL TX US	313.9	32.36667	-98.16667	19980305	9999	9999	0	0	0
GHCND:USC00416060	MORGAN MILL TX US	313.9	32.36667	-98.16667	19980306	9999	9999	0	0	0
GHCND:USC00416060	MORGAN MILL TX US	313.9	32.36667	-98.16667	19980307	9999	9999	102	0	0
GHCND:USC00416060	MORGAN MILL TX US	313.9	32.36667	-98.16667	19980308	9999	9999	102	0	0
GHCND:USC00416060	MORGAN MILL TX US	313.9	32.36667	-98.16667	19980309	9999	9999	0	0	0
GHCND:USC00416060	MORGAN MILL TX US	313.9	32.36667	-98.16667	19980310	9999	9999	0	0	0
GHCND:USC00416060	MORGAN MILL TX US	313.9	32.36667	-98.16667	19980311	9999	9999	0	0	0
GHCND:USC00416060	MORGAN MILL TX US	313.9	32.36667	-98.16667	19980312	9999	9999	0	0	0
GHCND:USC00416060	MORGAN MILL TX US	313.9	32.36667	-98.16667	19980313	9999	9999	0	0	0
GHCND:USC00416060	MORGAN MILL TX US	313.9	32.36667	-98.16667	19980314	9999	9999	0	0	0
GHCND:USC00416060	MORGAN MILL TX US	313.9	32.36667	-98.16667	19980315	9999	9999	127	0	0
GHCND:USC00416060	MORGAN MILL TX US	313.9	32.36667	-98.16667	19980316	9999	9999	686	0	0
GHCND:USC00416060	MORGAN MILL TX US	313.9	32.36667	-98.16667	19980317	9999	9999	0	0	0





















STATION	STATION_NAME	ELEVATION	LATITUDE	LONGITUDE	DATE	DAPR	MDPR	PRCP	SNOW	SNWD
GHCND:USC00416060	MORGAN MILL TX US	313.9	32.36667	-98.16667	19990522	9999	9999	0	0	0
GHCND:USC00416060	MORGAN MILL TX US	313.9	32.36667	-98.16667	19990523	9999	9999	0	0	0
GHCND:USC00416060	MORGAN MILL TX US	313.9	32.36667	-98.16667	19990524	9999	9999	0	0	0
GHCND:USC00416060	MORGAN MILL TX US	313.9	32.36667	-98.16667	19990525	9999	9999	0	0	0
GHCND:USC00416060	MORGAN MILL TX US	313.9	32.36667	-98.16667	19990526	9999	9999	305	0	0
GHCND:USC00416060	MORGAN MILL TX US	313.9	32.36667	-98.16667	19990527	9999	9999	25	0	0
GHCND:USC00416060	MORGAN MILL TX US	313.9	32.36667	-98.16667	19990528	9999	9999	127	0	0
GHCND:USC00416060	MORGAN MILL TX US	313.9	32.36667	-98.16667	19990529	9999	9999	0	0	0
GHCND:USC00416060	MORGAN MILL TX US	313.9	32.36667	-98.16667	19990530	9999	9999	0	0	0
GHCND:USC00416060	MORGAN MILL TX US	313.9	32.36667	-98.16667	19990531	9999	9999	0	0	0
GHCND:USC00416060	MORGAN MILL TX US	313.9	32.36667	-98.16667	19990601	9999	9999	0	0	0
GHCND:USC00416060	MORGAN MILL TX US	313.9	32.36667	-98.16667	19990602	9999	9999	533	0	0
GHCND:USC00416060	MORGAN MILL TX US	313.9	32.36667	-98.16667	19990603	9999	9999	0	0	0
GHCND:USC00416060	MORGAN MILL TX US	313.9	32.36667	-98.16667	19990604	9999	9999	0	0	0
GHCND:USC00416060	MORGAN MILL TX US	313.9	32.36667	-98.16667	19990605	9999	9999	0	0	0
GHCND:USC00416060	MORGAN MILL TX US	313.9	32.36667	-98.16667	19990606	9999	9999	0	0	0
GHCND:USC00416060	MORGAN MILL TX US	313.9	32.36667	-98.16667	19990607	9999	9999	0	0	0
GHCND:USC00416060	MORGAN MILL TX US	313.9	32.36667	-98.16667	19990608	9999	9999	0	0	0
GHCND:USC00416060	MORGAN MILL TX US	313.9	32.36667	-98.16667	19990609	9999	9999	0	0	0
GHCND:USC00416060	MORGAN MILL TX US	313.9	32.36667	-98.16667	19990610	9999	9999	0	0	0
GHCND:USC00416060	MORGAN MILL TX US	313.9	32.36667	-98.16667	19990611	9999	9999	102	0	0
GHCND:USC00416060	MORGAN MILL TX US	313.9	32.36667	-98.16667	19990612	9999	9999	0	0	0
GHCND:USC00416060	MORGAN MILL TX US	313.9	32.36667	-98.16667	19990613	9999	9999	0	0	0
GHCND:USC00416060	MORGAN MILL TX US	313.9	32.36667	-98.16667	19990614	9999	9999	165	0	0
GHCND:USC00416060	MORGAN MILL TX US	313.9	32.36667	-98.16667	19990615	9999	9999	0	0	0
GHCND:USC00416060	MORGAN MILL TX US	313.9	32.36667	-98.16667	19990616	9999	9999	0	0	0
GHCND:USC00416060	MORGAN MILL TX US	313.9	32.36667	-98.16667	19990617	9999	9999	0	0	0
GHCND:USC00416060	MORGAN MILL TX US	313.9	32.36667	-98.16667	19990618	9999	9999	0	0	0
GHCND:USC00416060	MORGAN MILL TX US	313.9	32.36667	-98.16667	19990619	9999	9999	0	0	0
GHCND:USC00416060	MORGAN MILL TX US	313.9	32.36667	-98.16667	19990620	9999	9999	0	0	0
GHCND:USC00416060	MORGAN MILL TX US	313.9	32.36667	-98.16667	19990621	9999	9999	165	0	0
GHCND:USC00416060	MORGAN MILL TX US	313.9	32.36667	-98.16667	19990622	9999	9999	114	0	0
GHCND:USC00416060	MORGAN MILL TX US	313.9	32.36667	-98.16667	19990623	9999	9999	15	0	0
GHCND:USC00416060	MORGAN MILL TX US	313.9	32.36667	-98.16667	19990624	9999	9999	3	0	0
GHCND:USC00416060	MORGAN MILL TX US	313.9	32.36667	-98.16667	19990625	9999	9999	411	0	0
GHCND:USC00416060	MORGAN MILL TX US	313.9	32.36667	-98.16667	19990626	9999	9999	0	0	0
GHCND:USC00416060	MORGAN MILL TX US	313.9	32.36667	-98.16667	19990627	9999	9999	0	0	0
GHCND:USC00416060	MORGAN MILL TX US	313.9	32.36667	-98.16667	19990628	9999	9999	0	0	0
GHCND:USC00416060	MORGAN MILL TX US	313.9	32.36667	-98.16667	19990629	9999	9999	0	0	0
GHCND:USC00416060	MORGAN MILL TX US	313.9	32.36667	-98.16667	19990630	9999	9999	0	0	0
GHCND:USC00416060	MORGAN MILL TX US	313.9	32.36667	-98.16667	19990701	9999	9999	0	0	0















STATION	STATION_NAME	ELEVATION	LATITUDE	LONGITUDE	DATE	DAPR	MDPR	PRCP	SNOW	SNWD
GHCND:USC00416060	MORGAN MILL TX US	313.9	32.36667	-98.16667	20000304	9999	9999	0	0	0
GHCND:USC00416060	MORGAN MILL TX US	313.9	32.36667	-98.16667	20000305	9999	9999	0	0	0
GHCND:USC00416060	MORGAN MILL TX US	313.9	32.36667	-98.16667	20000306	9999	9999	0	0	0
GHCND:USC00416060	MORGAN MILL TX US	313.9	32.36667	-98.16667	20000307	9999	9999	0	0	0
GHCND:USC00416060	MORGAN MILL TX US	313.9	32.36667	-98.16667	20000308	9999	9999	86	0	0
GHCND:USC00416060	MORGAN MILL TX US	313.9	32.36667	-98.16667	20000309	9999	9999	0	0	0
GHCND:USC00416060	MORGAN MILL TX US	313.9	32.36667	-98.16667	20000310	9999	9999	165	0	0
GHCND:USC00416060	MORGAN MILL TX US	313.9	32.36667	-98.16667	20000311	9999	9999	0	0	0
GHCND:USC00416060	MORGAN MILL TX US	313.9	32.36667	-98.16667	20000312	9999	9999	0	0	0
GHCND:USC00416060	MORGAN MILL TX US	313.9	32.36667	-98.16667	20000313	9999	9999	0	0	0
GHCND:USC00416060	MORGAN MILL TX US	313.9	32.36667	-98.16667	20000314	9999	9999	0	0	0
GHCND:USC00416060	MORGAN MILL TX US	313.9	32.36667	-98.16667	20000315	9999	9999	0	0	0
GHCND:USC00416060	MORGAN MILL TX US	313.9	32.36667	-98.16667	20000316	9999	9999	0	0	0
GHCND:USC00416060	MORGAN MILL TX US	313.9	32.36667	-98.16667	20000317	9999	9999	5	0	0
GHCND:USC00416060	MORGAN MILL TX US	313.9	32.36667	-98.16667	20000318	9999	9999	0	0	0
GHCND:USC00416060	MORGAN MILL TX US	313.9	32.36667	-98.16667	20000319	9999	9999	0	0	0
GHCND:USC00416060	MORGAN MILL TX US	313.9	32.36667	-98.16667	20000320	9999	9999	0	0	0
GHCND:USC00416060	MORGAN MILL TX US	313.9	32.36667	-98.16667	20000321	9999	9999	0	0	0
GHCND:USC00416060	MORGAN MILL TX US	313.9	32.36667	-98.16667	20000322	9999	9999	18	0	0
GHCND:USC00416060	MORGAN MILL TX US	313.9	32.36667	-98.16667	20000323	9999	9999	58	0	0
GHCND:USC00416060	MORGAN MILL TX US	313.9	32.36667	-98.16667	20000324	9999	9999	0	0	0
GHCND:USC00416060	MORGAN MILL TX US	313.9	32.36667	-98.16667	20000325	9999	9999	0	0	0
GHCND:USC00416060	MORGAN MILL TX US	313.9	32.36667	-98.16667	20000326	9999	9999	0	0	0
GHCND:USC00416060	MORGAN MILL TX US	313.9	32.36667	-98.16667	20000327	9999	9999	152	0	0
GHCND:USC00416060	MORGAN MILL TX US	313.9	32.36667	-98.16667	20000328	9999	9999	0	0	0
GHCND:USC00416060	MORGAN MILL TX US	313.9	32.36667	-98.16667	20000329	9999	9999	0	0	0
GHCND:USC00416060	MORGAN MILL TX US	313.9	32.36667	-98.16667	20000330	9999	9999	0	0	0
GHCND:USC00416060	MORGAN MILL TX US	313.9	32.36667	-98.16667	20000331	9999	9999	0	0	0
GHCND:USC00416060	MORGAN MILL TX US	313.9	32.36667	-98.16667	20000401	9999	9999	0	0	0
GHCND:USC00416060	MORGAN MILL TX US	313.9	32.36667	-98.16667	20000402	9999	9999	0	0	0
GHCND:USC00416060	MORGAN MILL TX US	313.9	32.36667	-98.16667	20000403	9999	9999	107	0	0
GHCND:USC00416060	MORGAN MILL TX US	313.9	32.36667	-98.16667	20000404	9999	9999	0	0	0
GHCND:USC00416060	MORGAN MILL TX US	313.9	32.36667	-98.16667	20000405	9999	9999	0	0	0
GHCND:USC00416060	MORGAN MILL TX US	313.9	32.36667	-98.16667	20000406	9999	9999	0	0	0
GHCND:USC00416060	MORGAN MILL TX US	313.9	32.36667	-98.16667	20000407	9999	9999	0	0	0
GHCND:USC00416060	MORGAN MILL TX US	313.9	32.36667	-98.16667	20000408	9999	9999	0	0	0
GHCND:USC00416060	MORGAN MILL TX US	313.9	32.36667	-98.16667	20000409	9999	9999	0	0	0
GHCND:USC00416060	MORGAN MILL TX US	313.9	32.36667	-98.16667	20000410	9999	9999	0	0	0
GHCND:USC00416060	MORGAN MILL TX US	313.9	32.36667	-98.16667	20000411	9999	9999	0	0	0
GHCND:USC00416060	MORGAN MILL TX US	313.9	32.36667	-98.16667	20000412	9999	9999	135	0	0
GHCND:USC00416060	MORGAN MILL TX US	313.9	32.36667	-98.16667	20000413	9999	9999	10	0	0



STATION	STATION_NAME	ELEVATION	LATITUDE	LONGITUDE	DATE	DAPR	MDPR	PRCP	SNOW	SNWD
GHCND:USC00416060	MORGAN MILL TX US	313.9	32.36667	-98.16667	20000525	9999	9999	0	0	0
GHCND:USC00416060	MORGAN MILL TX US	313.9	32.36667	-98.16667	20000526	9999	9999	0	0	0
GHCND:USC00416060	MORGAN MILL TX US	313.9	32.36667	-98.16667	20000527	9999	9999	0	0	0
GHCND:USC00416060	MORGAN MILL TX US	313.9	32.36667	-98.16667	20000528	9999	9999	0	0	0
GHCND:USC00416060	MORGAN MILL TX US	313.9	32.36667	-98.16667	20000529	9999	9999	0	0	0
GHCND:USC00416060	MORGAN MILL TX US	313.9	32.36667	-98.16667	20000530	9999	9999	109	0	0
GHCND:USC00416060	MORGAN MILL TX US	313.9	32.36667	-98.16667	20000531	9999	9999	0	0	0
GHCND:USC00416060	MORGAN MILL TX US	313.9	32.36667	-98.16667	20000601	9999	9999	0	0	0
GHCND:USC00416060	MORGAN MILL TX US	313.9	32.36667	-98.16667	20000602	9999	9999	381	0	0
GHCND:USC00416060	MORGAN MILL TX US	313.9	32.36667	-98.16667	20000603	9999	9999	0	0	0
GHCND:USC00416060	MORGAN MILL TX US	313.9	32.36667	-98.16667	20000604	9999	9999	0	0	0
GHCND:USC00416060	MORGAN MILL TX US	313.9	32.36667	-98.16667	20000605	9999	9999	597	0	0
GHCND:USC00416060	MORGAN MILL TX US	313.9	32.36667	-98.16667	20000606	9999	9999	0	0	0
GHCND:USC00416060	MORGAN MILL TX US	313.9	32.36667	-98.16667	20000607	9999	9999	0	0	0
GHCND:USC00416060	MORGAN MILL TX US	313.9	32.36667	-98.16667	20000608	9999	9999	0	0	0
GHCND:USC00416060	MORGAN MILL TX US	313.9	32.36667	-98.16667	20000609	9999	9999	163	0	0
GHCND:USC00416060	MORGAN MILL TX US	313.9	32.36667	-98.16667	20000610	9999	9999	0	0	0
GHCND:USC00416060	MORGAN MILL TX US	313.9	32.36667	-98.16667	20000611	9999	9999	0	0	0
GHCND:USC00416060	MORGAN MILL TX US	313.9	32.36667	-98.16667	20000612	9999	9999	254	0	0
GHCND:USC00416060	MORGAN MILL TX US	313.9	32.36667	-98.16667	20000613	9999	9999	38	0	0
GHCND:USC00416060	MORGAN MILL TX US	313.9	32.36667	-98.16667	20000614	9999	9999	0	0	0
GHCND:USC00416060	MORGAN MILL TX US	313.9	32.36667	-98.16667	20000615	9999	9999	254	0	0
GHCND:USC00416060	MORGAN MILL TX US	313.9	32.36667	-98.16667	20000616	9999	9999	0	0	0
GHCND:USC00416060	MORGAN MILL TX US	313.9	32.36667	-98.16667	20000617	9999	9999	0	0	0
GHCND:USC00416060	MORGAN MILL TX US	313.9	32.36667	-98.16667	20000618	9999	9999	155	0	0
GHCND:USC00416060	MORGAN MILL TX US	313.9	32.36667	-98.16667	20000619	9999	9999	0	0	0
GHCND:USC00416060	MORGAN MILL TX US	313.9	32.36667	-98.16667	20000620	9999	9999	0	0	0
GHCND:USC00416060	MORGAN MILL TX US	313.9	32.36667	-98.16667	20000621	9999	9999	0	0	0
GHCND:USC00416060	MORGAN MILL TX US	313.9	32.36667	-98.16667	20000622	9999	9999	0	0	0
GHCND:USC00416060	MORGAN MILL TX US	313.9	32.36667	-98.16667	20000623	9999	9999	0	0	0
GHCND:USC00416060	MORGAN MILL TX US	313.9	32.36667	-98.16667	20000624	9999	9999	0	0	0
GHCND:USC00416060	MORGAN MILL TX US	313.9	32.36667	-98.16667	20000625	9999	9999	0	0	0
GHCND:USC00416060	MORGAN MILL TX US	313.9	32.36667	-98.16667	20000626	9999	9999	0	0	0
GHCND:USC00416060	MORGAN MILL TX US	313.9	32.36667	-98.16667	20000627	9999	9999	0	0	0
GHCND:USC00416060	MORGAN MILL TX US	313.9	32.36667	-98.16667	20000628	9999	9999	0	0	0
GHCND:USC00416060	MORGAN MILL TX US	313.9	32.36667	-98.16667	20000629	9999	9999	94	0	0
GHCND:USC00416060	MORGAN MILL TX US	313.9	32.36667	-98.16667	20000630	9999	9999	0	0	0
GHCND:USC00416060	MORGAN MILL TX US	313.9	32.36667	-98.16667	20000701	9999	9999	0	0	0
GHCND:USC00416060	MORGAN MILL TX US	313.9	32.36667	-98.16667	20000702	9999	9999	0	0	0
GHCND:USC00416060	MORGAN MILL TX US	313.9	32.36667	-98.16667	20000703	9999	9999	0	0	0
GHCND:USC00416060	MORGAN MILL TX US	313.9	32.36667	-98.16667	20000704	9999	9999	0	0	0











STATION	STATION_NAME	ELEVATION	LATITUDE	LONGITUDE	DATE	DAPR	MDPR	PRCP	SNOW	SNWD
GHCND:USC00416060	MORGAN MILL TX US	313.9	32.36667	-98.16667	20001216	9999	9999	0	0	0
GHCND:USC00416060	MORGAN MILL TX US	313.9	32.36667	-98.16667	20001217	9999	9999	0	0	0
GHCND:USC00416060	MORGAN MILL TX US	313.9	32.36667	-98.16667	20001218	9999	9999	0	0	0
GHCND:USC00416060	MORGAN MILL TX US	313.9	32.36667	-98.16667	20001219	9999	9999	0	0	0
GHCND:USC00416060	MORGAN MILL TX US	313.9	32.36667	-98.16667	20001220	9999	9999	0	0	0
GHCND:USC00416060	MORGAN MILL TX US	313.9	32.36667	-98.16667	20001221	9999	9999	0	0	0
GHCND:USC00416060	MORGAN MILL TX US	313.9	32.36667	-98.16667	20001222	9999	9999	0	0	0
GHCND:USC00416060	MORGAN MILL TX US	313.9	32.36667	-98.16667	20001223	9999	9999	0	0	0
GHCND:USC00416060	MORGAN MILL TX US	313.9	32.36667	-98.16667	20001224	9999	9999	0	0	0
GHCND:USC00416060	MORGAN MILL TX US	313.9	32.36667	-98.16667	20001225	9999	9999	0	0	0
GHCND:USC00416060	MORGAN MILL TX US	313.9	32.36667	-98.16667	20001226	9999	9999	0	0	0
GHCND:USC00416060	MORGAN MILL TX US	313.9	32.36667	-98.16667	20001227	9999	9999	457	0	0
GHCND:USC00416060	MORGAN MILL TX US	313.9	32.36667	-98.16667	20001228	9999	9999	0	0	0
GHCND:USC00416060	MORGAN MILL TX US	313.9	32.36667	-98.16667	20001229	9999	9999	0	0	0
GHCND:USC00416060	MORGAN MILL TX US	313.9	32.36667	-98.16667	20001230	9999	9999	0	0	0
GHCND:USC00416060	MORGAN MILL TX US	313.9	32.36667	-98.16667	20001231	9999	9999	0	0	0
GHCND:USC00416060	MORGAN MILL TX US	313.9	32.36667	-98.16667	20010101	9999	9999	0	0	0
GHCND:USC00416060	MORGAN MILL TX US	313.9	32.36667	-98.16667	20010102	9999	9999	0	0	0
GHCND:USC00416060	MORGAN MILL TX US	313.9	32.36667	-98.16667	20010103	9999	9999	0	0	0
GHCND:USC00416060	MORGAN MILL TX US	313.9	32.36667	-98.16667	20010104	9999	9999	0	0	0
GHCND:USC00416060	MORGAN MILL TX US	313.9	32.36667	-98.16667	20010105	9999	9999	0	0	0
GHCND:USC00416060	MORGAN MILL TX US	313.9	32.36667	-98.16667	20010106	9999	9999	0	0	0
GHCND:USC00416060	MORGAN MILL TX US	313.9	32.36667	-98.16667	20010107	9999	9999	0	0	0
GHCND:USC00416060	MORGAN MILL TX US	313.9	32.36667	-98.16667	20010108	9999	9999	0	0	0
GHCND:USC00416060	MORGAN MILL TX US	313.9	32.36667	-98.16667	20010109	9999	9999	0	0	0
GHCND:USC00416060	MORGAN MILL TX US	313.9	32.36667	-98.16667	20010110	9999	9999	0	0	0
GHCND:USC00416060	MORGAN MILL TX US	313.9	32.36667	-98.16667	20010111	9999	9999	127	0	0
GHCND:USC00416060	MORGAN MILL TX US	313.9	32.36667	-98.16667	20010112	9999	9999	0	0	0
GHCND:USC00416060	MORGAN MILL TX US	313.9	32.36667	-98.16667	20010113	9999	9999	8	0	0
GHCND:USC00416060	MORGAN MILL TX US	313.9	32.36667	-98.16667	20010114	9999	9999	0	0	0
GHCND:USC00416060	MORGAN MILL TX US	313.9	32.36667	-98.16667	20010115	9999	9999	0	0	0
GHCND:USC00416060	MORGAN MILL TX US	313.9	32.36667	-98.16667	20010116	9999	9999	0	0	0
GHCND:USC00416060	MORGAN MILL TX US	313.9	32.36667	-98.16667	20010117	9999	9999	112	0	0
GHCND:USC00416060	MORGAN MILL TX US	313.9	32.36667	-98.16667	20010118	9999	9999	74	0	0
GHCND:USC00416060	MORGAN MILL TX US	313.9	32.36667	-98.16667	20010119	9999	9999	0	0	0
GHCND:USC00416060	MORGAN MILL TX US	313.9	32.36667	-98.16667	20010120	9999	9999	0	0	0
GHCND:USC00416060	MORGAN MILL TX US	313.9	32.36667	-98.16667	20010121	9999	9999	0	0	0
GHCND:USC00416060	MORGAN MILL TX US	313.9	32.36667	-98.16667	20010122	9999	9999	0	0	0
GHCND:USC00416060	MORGAN MILL TX US	313.9	32.36667	-98.16667	20010123	9999	9999	0	0	0
GHCND:USC00416060	MORGAN MILL TX US	313.9	32.36667	-98.16667	20010124	9999	9999	0	0	0
GHCND:USC00416060	MORGAN MILL TX US	313.9	32.36667	-98.16667	20010125	9999	9999	0	0	0

STATION	STATION_NAME	ELEVATION	LATITUDE	LONGITUDE	DATE	DAPR	MDPR	PRCP	SNOW	SNWD
GHCND:USC00416060	MORGAN MILL TX US	313.9	32.36667	-98.16667	20010126	9999	9999	0	0	0
GHCND:USC00416060	MORGAN MILL TX US	313.9	32.36667	-98.16667	20010127	9999	9999	0	0	0
GHCND:USC00416060	MORGAN MILL TX US	313.9	32.36667	-98.16667	20010128	9999	9999	0	0	0
GHCND:USC00416060	MORGAN MILL TX US	313.9	32.36667	-98.16667	20010129	9999	9999	551	0	0
GHCND:USC00416060	MORGAN MILL TX US	313.9	32.36667	-98.16667	20010130	9999	9999	0	0	0
GHCND:USC00416060	MORGAN MILL TX US	313.9	32.36667	-98.16667	20010131	9999	9999	0	0	0
GHCND:USC00416060	MORGAN MILL TX US	313.9	32.36667	-98.16667	20010201	9999	9999	0	0	0
GHCND:USC00416060	MORGAN MILL TX US	313.9	32.36667	-98.16667	20010202	9999	9999	0	0	0
GHCND:USC00416060	MORGAN MILL TX US	313.9	32.36667	-98.16667	20010203	9999	9999	0	0	0
GHCND:USC00416060	MORGAN MILL TX US	313.9	32.36667	-98.16667	20010204	9999	9999	0	0	0
GHCND:USC00416060	MORGAN MILL TX US	313.9	32.36667	-98.16667	20010205	9999	9999	0	0	0
GHCND:USC00416060	MORGAN MILL TX US	313.9	32.36667	-98.16667	20010206	9999	9999	0	0	0
GHCND:USC00416060	MORGAN MILL TX US	313.9	32.36667	-98.16667	20010207	9999	9999	0	0	0
GHCND:USC00416060	MORGAN MILL TX US	313.9	32.36667	-98.16667	20010208	9999	9999	0	0	0
GHCND:USC00416060	MORGAN MILL TX US	313.9	32.36667	-98.16667	20010209	9999	9999	38	0	0
GHCND:USC00416060	MORGAN MILL TX US	313.9	32.36667	-98.16667	20010210	9999	9999	0	0	0
GHCND:USC00416060	MORGAN MILL TX US	313.9	32.36667	-98.16667	20010211	9999	9999	0	0	0
GHCND:USC00416060	MORGAN MILL TX US	313.9	32.36667	-98.16667	20010212	9999	9999	0	0	0
GHCND:USC00416060	MORGAN MILL TX US	313.9	32.36667	-98.16667	20010213	9999	9999	140	0	0
GHCND:USC00416060	MORGAN MILL TX US	313.9	32.36667	-98.16667	20010214	9999	9999	0	0	0
GHCND:USC00416060	MORGAN MILL TX US	313.9	32.36667	-98.16667	20010215	9999	9999	0	0	0
GHCND:USC00416060	MORGAN MILL TX US	313.9	32.36667	-98.16667	20010216	9999	9999	439	0	0
GHCND:USC00416060	MORGAN MILL TX US	313.9	32.36667	-98.16667	20010217	9999	9999	5	0	0
GHCND:USC00416060	MORGAN MILL TX US	313.9	32.36667	-98.16667	20010218	9999	9999	0	0	0
GHCND:USC00416060	MORGAN MILL TX US	313.9	32.36667	-98.16667	20010219	9999	9999	0	0	0
GHCND:USC00416060	MORGAN MILL TX US	313.9	32.36667	-98.16667	20010220	9999	9999	0	0	0
GHCND:USC00416060	MORGAN MILL TX US	313.9	32.36667	-98.16667	20010221	9999	9999	0	0	0
GHCND:USC00416060	MORGAN MILL TX US	313.9	32.36667	-98.16667	20010222	9999	9999	0	0	0
GHCND:USC00416060	MORGAN MILL TX US	313.9	32.36667	-98.16667	20010223	9999	9999	0	0	0
GHCND:USC00416060	MORGAN MILL TX US	313.9	32.36667	-98.16667	20010224	9999	9999	447	0	0
GHCND:USC00416060	MORGAN MILL TX US	313.9	32.36667	-98.16667	20010225	9999	9999	0	0	0
GHCND:USC00416060	MORGAN MILL TX US	313.9	32.36667	-98.16667	20010226	9999	9999	0	0	0
GHCND:USC00416060	MORGAN MILL TX US	313.9	32.36667	-98.16667	20010227	9999	9999	25	0	0
GHCND:USC00416060	MORGAN MILL TX US	313.9	32.36667	-98.16667	20010228	9999	9999	216	0	0
GHCND:USC00416060	MORGAN MILL TX US	313.9	32.36667	-98.16667	20010301	9999	9999	0	0	0
GHCND:USC00416060	MORGAN MILL TX US	313.9	32.36667	-98.16667	20010302	9999	9999	13	0	0
GHCND:USC00416060	MORGAN MILL TX US	313.9	32.36667	-98.16667	20010303	9999	9999	0	0	0
GHCND:USC00416060	MORGAN MILL TX US	313.9	32.36667	-98.16667	20010304	9999	9999	0	0	0
GHCND:USC00416060	MORGAN MILL TX US	313.9	32.36667	-98.16667	20010305	9999	9999	51	0	0
GHCND:USC00416060	MORGAN MILL TX US	313.9	32.36667	-98.16667	20010306	9999	9999	0	0	0
GHCND:USC00416060	MORGAN MILL TX US	313.9	32.36667	-98.16667	20010307	9999	9999	0	0	0

STATION	STATION_NAME	ELEVATION	LATITUDE	LONGITUDE	DATE	DAPR	MDPR	PRCP	SNOW	SNWD
GHCND:USC00416060	MORGAN MILL TX US	313.9	32.36667	-98.16667	20010308	9999	9999	0	0	0
GHCND:USC00416060	MORGAN MILL TX US	313.9	32.36667	-98.16667	20010309	9999	9999	368	0	0
GHCND:USC00416060	MORGAN MILL TX US	313.9	32.36667	-98.16667	20010310	9999	9999	0	0	0
GHCND:USC00416060	MORGAN MILL TX US	313.9	32.36667	-98.16667	20010311	9999	9999	0	0	0
GHCND:USC00416060	MORGAN MILL TX US	313.9	32.36667	-98.16667	20010312	9999	9999	203	0	0
GHCND:USC00416060	MORGAN MILL TX US	313.9	32.36667	-98.16667	20010313	9999	9999	0	0	0
GHCND:USC00416060	MORGAN MILL TX US	313.9	32.36667	-98.16667	20010314	9999	9999	0	0	0
GHCND:USC00416060	MORGAN MILL TX US	313.9	32.36667	-98.16667	20010315	9999	9999	51	0	0
GHCND:USC00416060	MORGAN MILL TX US	313.9	32.36667	-98.16667	20010316	9999	9999	0	0	0
GHCND:USC00416060	MORGAN MILL TX US	313.9	32.36667	-98.16667	20010317	9999	9999	0	0	0
GHCND:USC00416060	MORGAN MILL TX US	313.9	32.36667	-98.16667	20010318	9999	9999	0	0	0
GHCND:USC00416060	MORGAN MILL TX US	313.9	32.36667	-98.16667	20010319	9999	9999	25	0	0
GHCND:USC00416060	MORGAN MILL TX US	313.9	32.36667	-98.16667	20010320	9999	9999	0	0	0
GHCND:USC00416060	MORGAN MILL TX US	313.9	32.36667	-98.16667	20010321	9999	9999	0	0	0
GHCND:USC00416060	MORGAN MILL TX US	313.9	32.36667	-98.16667	20010322	9999	9999	0	0	0
GHCND:USC00416060	MORGAN MILL TX US	313.9	32.36667	-98.16667	20010323	9999	9999	0	0	0
GHCND:USC00416060	MORGAN MILL TX US	313.9	32.36667	-98.16667	20010324	9999	9999	81	0	0
GHCND:USC00416060	MORGAN MILL TX US	313.9	32.36667	-98.16667	20010325	9999	9999	0	0	0
GHCND:USC00416060	MORGAN MILL TX US	313.9	32.36667	-98.16667	20010326	9999	9999	0	0	0
GHCND:USC00416060	MORGAN MILL TX US	313.9	32.36667	-98.16667	20010327	9999	9999	0	0	0
GHCND:USC00416060	MORGAN MILL TX US	313.9	32.36667	-98.16667	20010328	9999	9999	163	0	0
GHCND:USC00416060	MORGAN MILL TX US	313.9	32.36667	-98.16667	20010329	9999	9999	8	0	0
GHCND:USC00416060	MORGAN MILL TX US	313.9	32.36667	-98.16667	20010330	9999	9999	30	0	0
GHCND:USC00416060	MORGAN MILL TX US	313.9	32.36667	-98.16667	20010331	9999	9999	30	0	0
GHCND:USC00416060	MORGAN MILL TX US	313.9	32.36667	-98.16667	20010401	9999	9999	0	0	0
GHCND:USC00416060	MORGAN MILL TX US	313.9	32.36667	-98.16667	20010402	9999	9999	0	0	0
GHCND:USC00416060	MORGAN MILL TX US	313.9	32.36667	-98.16667	20010403	9999	9999	0	0	0
GHCND:USC00416060	MORGAN MILL TX US	313.9	32.36667	-98.16667	20010404	9999	9999	0	0	0
GHCND:USC00416060	MORGAN MILL TX US	313.9	32.36667	-98.16667	20010405	9999	9999	0	0	0
GHCND:USC00416060	MORGAN MILL TX US	313.9	32.36667	-98.16667	20010406	9999	9999	0	0	0
GHCND:USC00416060	MORGAN MILL TX US	313.9	32.36667	-98.16667	20010407	9999	9999	0	0	0
GHCND:USC00416060	MORGAN MILL TX US	313.9	32.36667	-98.16667	20010408	9999	9999	0	0	0
GHCND:USC00416060	MORGAN MILL TX US	313.9	32.36667	-98.16667	20010409	9999	9999	0	0	0
GHCND:USC00416060	MORGAN MILL TX US	313.9	32.36667	-98.16667	20010410	9999	9999	0	0	0
GHCND:USC00416060	MORGAN MILL TX US	313.9	32.36667	-98.16667	20010411	9999	9999	66	0	0
GHCND:USC00416060	MORGAN MILL TX US	313.9	32.36667	-98.16667	20010412	9999	9999	0	0	0
GHCND:USC00416060	MORGAN MILL TX US	313.9	32.36667	-98.16667	20010413	9999	9999	0	0	0
GHCND:USC00416060	MORGAN MILL TX US	313.9	32.36667	-98.16667	20010414	9999	9999	0	0	0
GHCND:USC00416060	MORGAN MILL TX US	313.9	32.36667	-98.16667	20010415	9999	9999	0	0	0
GHCND:USC00416060	MORGAN MILL TX US	313.9	32.36667	-98.16667	20010416	9999	9999	0	0	0
GHCND:USC00416060	MORGAN MILL TX US	313.9	32.36667	-98.16667	20010417	9999	9999	25	0	0









STATION	STATION_NAME	ELEVATION	LATITUDE	LONGITUDE	DATE	DAPR	MDPR	PRCP	SNOW	SNWD
GHCND:USC00416060	MORGAN MILL TX US	313.9	32.36667	-98.16667	20010819	9999	9999	0	0	0
GHCND:USC00416060	MORGAN MILL TX US	313.9	32.36667	-98.16667	20010820	9999	9999	0	0	0
GHCND:USC00416060	MORGAN MILL TX US	313.9	32.36667	-98.16667	20010821	9999	9999	0	0	0
GHCND:USC00416060	MORGAN MILL TX US	313.9	32.36667	-98.16667	20010822	9999	9999	0	0	0
GHCND:USC00416060	MORGAN MILL TX US	313.9	32.36667	-98.16667	20010823	9999	9999	0	0	0
GHCND:USC00416060	MORGAN MILL TX US	313.9	32.36667	-98.16667	20010824	9999	9999	0	0	0
GHCND:USC00416060	MORGAN MILL TX US	313.9	32.36667	-98.16667	20010825	9999	9999	0	0	0
GHCND:USC00416060	MORGAN MILL TX US	313.9	32.36667	-98.16667	20010826	9999	9999	0	0	0
GHCND:USC00416060	MORGAN MILL TX US	313.9	32.36667	-98.16667	20010827	9999	9999	0	0	0
GHCND:USC00416060	MORGAN MILL TX US	313.9	32.36667	-98.16667	20010828	9999	9999	23	0	0
GHCND:USC00416060	MORGAN MILL TX US	313.9	32.36667	-98.16667	20010829	9999	9999	0	0	0
GHCND:USC00416060	MORGAN MILL TX US	313.9	32.36667	-98.16667	20010830	9999	9999	15	0	0
GHCND:USC00416060	MORGAN MILL TX US	313.9	32.36667	-98.16667	20010831	9999	9999	30	0	0
GHCND:USC00416060	MORGAN MILL TX US	313.9	32.36667	-98.16667	20010901	9999	9999	0	0	0
GHCND:USC00416060	MORGAN MILL TX US	313.9	32.36667	-98.16667	20010902	9999	9999	0	0	0
GHCND:USC00416060	MORGAN MILL TX US	313.9	32.36667	-98.16667	20010903	9999	9999	0	0	0
GHCND:USC00416060	MORGAN MILL TX US	313.9	32.36667	-98.16667	20010904	9999	9999	140	0	0
GHCND:USC00416060	MORGAN MILL TX US	313.9	32.36667	-98.16667	20010905	9999	9999	0	0	0
GHCND:USC00416060	MORGAN MILL TX US	313.9	32.36667	-98.16667	20010906	9999	9999	130	0	0
GHCND:USC00416060	MORGAN MILL TX US	313.9	32.36667	-98.16667	20010907	9999	9999	0	0	0
GHCND:USC00416060	MORGAN MILL TX US	313.9	32.36667	-98.16667	20010908	9999	9999	0	0	0
GHCND:USC00416060	MORGAN MILL TX US	313.9	32.36667	-98.16667	20010909	9999	9999	0	0	0
GHCND:USC00416060	MORGAN MILL TX US	313.9	32.36667	-98.16667	20010910	9999	9999	307	0	0
GHCND:USC00416060	MORGAN MILL TX US	313.9	32.36667	-98.16667	20010911	9999	9999	0	0	0
GHCND:USC00416060	MORGAN MILL TX US	313.9	32.36667	-98.16667	20010912	9999	9999	0	0	0
GHCND:USC00416060	MORGAN MILL TX US	313.9	32.36667	-98.16667	20010913	9999	9999	0	0	0
GHCND:USC00416060	MORGAN MILL TX US	313.9	32.36667	-98.16667	20010914	9999	9999	0	0	0
GHCND:USC00416060	MORGAN MILL TX US	313.9	32.36667	-98.16667	20010915	9999	9999	0	0	0
GHCND:USC00416060	MORGAN MILL TX US	313.9	32.36667	-98.16667	20010916	9999	9999	0	0	0
GHCND:USC00416060	MORGAN MILL TX US	313.9	32.36667	-98.16667	20010917	9999	9999	0	0	0
GHCND:USC00416060	MORGAN MILL TX US	313.9	32.36667	-98.16667	20010918	9999	9999	0	0	0
GHCND:USC00416060	MORGAN MILL TX US	313.9	32.36667	-98.16667	20010919	9999	9999	91	0	0
GHCND:USC00416060	MORGAN MILL TX US	313.9	32.36667	-98.16667	20010920	9999	9999	0	0	0
GHCND:USC00416060	MORGAN MILL TX US	313.9	32.36667	-98.16667	20010921	9999	9999	0	0	0
GHCND:USC00416060	MORGAN MILL TX US	313.9	32.36667	-98.16667	20010922	9999	9999	0	0	0
GHCND:USC00416060	MORGAN MILL TX US	313.9	32.36667	-98.16667	20010923	9999	9999	0	0	0
GHCND:USC00416060	MORGAN MILL TX US	313.9	32.36667	-98.16667	20010924	9999	9999	107	0	0
GHCND:USC00416060	MORGAN MILL TX US	313.9	32.36667	-98.16667	20010925	9999	9999	0	0	0
GHCND:USC00416060	MORGAN MILL TX US	313.9	32.36667	-98.16667	20010926	9999	9999	0	0	0
GHCND:USC00416060	MORGAN MILL TX US	313.9	32.36667	-98.16667	20010927	9999	9999	0	0	0
GHCND:USC00416060	MORGAN MILL TX US	313.9	32.36667	-98.16667	20010928	9999	9999	0	0	0



STATION	STATION_NAME	ELEVATION	LATITUDE	LONGITUDE	DATE	DAPR	MDPR	PRCP	SNOW	SNWD
GHCND:USC00416060	MORGAN MILL TX US	313.9	32.36667	-98.16667	20011109	9999	9999	0	0	0
GHCND:USC00416060	MORGAN MILL TX US	313.9	32.36667	-98.16667	20011110	9999	9999	0	0	0
GHCND:USC00416060	MORGAN MILL TX US	313.9	32.36667	-98.16667	20011111	9999	9999	0	0	0
GHCND:USC00416060	MORGAN MILL TX US	313.9	32.36667	-98.16667	20011112	9999	9999	0	0	0
GHCND:USC00416060	MORGAN MILL TX US	313.9	32.36667	-98.16667	20011113	9999	9999	33	0	0
GHCND:USC00416060	MORGAN MILL TX US	313.9	32.36667	-98.16667	20011114	9999	9999	0	0	0
GHCND:USC00416060	MORGAN MILL TX US	313.9	32.36667	-98.16667	20011115	9999	9999	0	0	0
GHCND:USC00416060	MORGAN MILL TX US	313.9	32.36667	-98.16667	20011116	9999	9999	620	0	0
GHCND:USC00416060	MORGAN MILL TX US	313.9	32.36667	-98.16667	20011117	9999	9999	15	0	0
GHCND:USC00416060	MORGAN MILL TX US	313.9	32.36667	-98.16667	20011118	9999	9999	0	0	0
GHCND:USC00416060	MORGAN MILL TX US	313.9	32.36667	-98.16667	20011119	9999	9999	0	0	0
GHCND:USC00416060	MORGAN MILL TX US	313.9	32.36667	-98.16667	20011120	9999	9999	30	0	0
GHCND:USC00416060	MORGAN MILL TX US	313.9	32.36667	-98.16667	20011121	9999	9999	0	0	0
GHCND:USC00416060	MORGAN MILL TX US	313.9	32.36667	-98.16667	20011122	9999	9999	0	0	0
GHCND:USC00416060	MORGAN MILL TX US	313.9	32.36667	-98.16667	20011123	9999	9999	0	0	0
GHCND:USC00416060	MORGAN MILL TX US	313.9	32.36667	-98.16667	20011124	9999	9999	0	0	0
GHCND:USC00416060	MORGAN MILL TX US	313.9	32.36667	-98.16667	20011125	9999	9999	0	0	0
GHCND:USC00416060	MORGAN MILL TX US	313.9	32.36667	-98.16667	20011126	9999	9999	0	0	0
GHCND:USC00416060	MORGAN MILL TX US	313.9	32.36667	-98.16667	20011127	9999	9999	0	0	0
GHCND:USC00416060	MORGAN MILL TX US	313.9	32.36667	-98.16667	20011128	9999	9999	0	0	0
GHCND:USC00416060	MORGAN MILL TX US	313.9	32.36667	-98.16667	20011129	9999	9999	0	0	0
GHCND:USC00416060	MORGAN MILL TX US	313.9	32.36667	-98.16667	20011130	9999	9999	114	0	0
GHCND:USC00416060	MORGAN MILL TX US	313.9	32.36667	-98.16667	20011201	9999	9999	0	0	0
GHCND:USC00416060	MORGAN MILL TX US	313.9	32.36667	-98.16667	20011202	9999	9999	0	0	0
GHCND:USC00416060	MORGAN MILL TX US	313.9	32.36667	-98.16667	20011203	9999	9999	0	0	0
GHCND:USC00416060	MORGAN MILL TX US	313.9	32.36667	-98.16667	20011204	9999	9999	0	0	0
GHCND:USC00416060	MORGAN MILL TX US	313.9	32.36667	-98.16667	20011205	9999	9999	0	0	0
GHCND:USC00416060	MORGAN MILL TX US	313.9	32.36667	-98.16667	20011206	9999	9999	0	0	0
GHCND:USC00416060	MORGAN MILL TX US	313.9	32.36667	-98.16667	20011207	9999	9999	0	0	0
GHCND:USC00416060	MORGAN MILL TX US	313.9	32.36667	-98.16667	20011208	9999	9999	0	0	0
GHCND:USC00416060	MORGAN MILL TX US	313.9	32.36667	-98.16667	20011209	9999	9999	0	0	0
GHCND:USC00416060	MORGAN MILL TX US	313.9	32.36667	-98.16667	20011210	9999	9999	0	0	0
GHCND:USC00416060	MORGAN MILL TX US	313.9	32.36667	-98.16667	20011211	9999	9999	0	0	0
GHCND:USC00416060	MORGAN MILL TX US	313.9	32.36667	-98.16667	20011212	9999	9999	43	0	0
GHCND:USC00416060	MORGAN MILL TX US	313.9	32.36667	-98.16667	20011213	9999	9999	0	0	0
GHCND:USC00416060	MORGAN MILL TX US	313.9	32.36667	-98.16667	20011214	9999	9999	46	0	0
GHCND:USC00416060	MORGAN MILL TX US	313.9	32.36667	-98.16667	20011215	9999	9999	0	0	0
GHCND:USC00416060	MORGAN MILL TX US	313.9	32.36667	-98.16667	20011216	9999	9999	0	0	0
GHCND:USC00416060	MORGAN MILL TX US	313.9	32.36667	-98.16667	20011217	9999	9999	363	0	0
GHCND:USC00416060	MORGAN MILL TX US	313.9	32.36667	-98.16667	20011218	9999	9999	0	0	0
GHCND:USC00416060	MORGAN MILL TX US	313.9	32.36667	-98.16667	20011219	9999	9999	0	0	0









STATION	STATION_NAME	ELEVATION	LATITUDE	LONGITUDE	DATE	DAPR	MDPR	PRCP	SNOW	SNWD
GHCND:USC00416060	MORGAN MILL TX US	313.9	32.36667	-98.16667	20020422	9999	9999	0	0	0
GHCND:USC00416060	MORGAN MILL TX US	313.9	32.36667	-98.16667	20020423	9999	9999	0	0	0
GHCND:USC00416060	MORGAN MILL TX US	313.9	32.36667	-98.16667	20020424	9999	9999	0	0	0
GHCND:USC00416060	MORGAN MILL TX US	313.9	32.36667	-98.16667	20020425	9999	9999	0	0	0
GHCND:USC00416060	MORGAN MILL TX US	313.9	32.36667	-98.16667	20020426	9999	9999	0	0	0
GHCND:USC00416060	MORGAN MILL TX US	313.9	32.36667	-98.16667	20020427	9999	9999	0	0	0
GHCND:USC00416060	MORGAN MILL TX US	313.9	32.36667	-98.16667	20020428	9999	9999	0	0	0
GHCND:USC00416060	MORGAN MILL TX US	313.9	32.36667	-98.16667	20020429	9999	9999	0	0	0
GHCND:USC00416060	MORGAN MILL TX US	313.9	32.36667	-98.16667	20020430	9999	9999	0	0	0
GHCND:USC00416060	MORGAN MILL TX US	313.9	32.36667	-98.16667	20020501	9999	9999	0	0	0
GHCND:USC00416060	MORGAN MILL TX US	313.9	32.36667	-98.16667	20020502	9999	9999	0	0	0
GHCND:USC00416060	MORGAN MILL TX US	313.9	32.36667	-98.16667	20020503	9999	9999	168	0	0
GHCND:USC00416060	MORGAN MILL TX US	313.9	32.36667	-98.16667	20020504	9999	9999	69	0	0
GHCND:USC00416060	MORGAN MILL TX US	313.9	32.36667	-98.16667	20020505	9999	9999	0	0	0
GHCND:USC00416060	MORGAN MILL TX US	313.9	32.36667	-98.16667	20020506	9999	9999	178	0	0
GHCND:USC00416060	MORGAN MILL TX US	313.9	32.36667	-98.16667	20020507	9999	9999	0	0	0
GHCND:USC00416060	MORGAN MILL TX US	313.9	32.36667	-98.16667	20020508	9999	9999	0	0	0
GHCND:USC00416060	MORGAN MILL TX US	313.9	32.36667	-98.16667	20020509	9999	9999	43	0	0
GHCND:USC00416060	MORGAN MILL TX US	313.9	32.36667	-98.16667	20020510	9999	9999	64	0	0
GHCND:USC00416060	MORGAN MILL TX US	313.9	32.36667	-98.16667	20020511	9999	9999	0	0	0
GHCND:USC00416060	MORGAN MILL TX US	313.9	32.36667	-98.16667	20020512	9999	9999	0	0	0
GHCND:USC00416060	MORGAN MILL TX US	313.9	32.36667	-98.16667	20020513	9999	9999	43	0	0
GHCND:USC00416060	MORGAN MILL TX US	313.9	32.36667	-98.16667	20020514	9999	9999	0	0	0
GHCND:USC00416060	MORGAN MILL TX US	313.9	32.36667	-98.16667	20020515	9999	9999	0	0	0
GHCND:USC00416060	MORGAN MILL TX US	313.9	32.36667	-98.16667	20020516	9999	9999	0	0	0
GHCND:USC00416060	MORGAN MILL TX US	313.9	32.36667	-98.16667	20020517	9999	9999	0	0	0
GHCND:USC00416060	MORGAN MILL TX US	313.9	32.36667	-98.16667	20020518	9999	9999	0	0	0
GHCND:USC00416060	MORGAN MILL TX US	313.9	32.36667	-98.16667	20020519	9999	9999	0	0	0
GHCND:USC00416060	MORGAN MILL TX US	313.9	32.36667	-98.16667	20020520	9999	9999	0	0	0
GHCND:USC00416060	MORGAN MILL TX US	313.9	32.36667	-98.16667	20020521	9999	9999	0	0	0
GHCND:USC00416060	MORGAN MILL TX US	313.9	32.36667	-98.16667	20020522	9999	9999	0	0	0
GHCND:USC00416060	MORGAN MILL TX US	313.9	32.36667	-98.16667	20020523	9999	9999	0	0	0
GHCND:USC00416060	MORGAN MILL TX US	313.9	32.36667	-98.16667	20020524	9999	9999	0	0	0
GHCND:USC00416060	MORGAN MILL TX US	313.9	32.36667	-98.16667	20020525	9999	9999	25	0	0
GHCND:USC00416060	MORGAN MILL TX US	313.9	32.36667	-98.16667	20020526	9999	9999	0	0	0
GHCND:USC00416060	MORGAN MILL TX US	313.9	32.36667	-98.16667	20020527	9999	9999	0	0	0
GHCND:USC00416060	MORGAN MILL TX US	313.9	32.36667	-98.16667	20020528	9999	9999	488	0	0
GHCND:USC00416060	MORGAN MILL TX US	313.9	32.36667	-98.16667	20020529	9999	9999	61	0	0
GHCND:USC00416060	MORGAN MILL TX US	313.9	32.36667	-98.16667	20020530	9999	9999	0	0	0
GHCND:USC00416060	MORGAN MILL TX US	313.9	32.36667	-98.16667	20020531	9999	9999	0	0	0
GHCND:USC00416060	MORGAN MILL TX US	313.9	32.36667	-98.16667	20020601	9999	9999	0	0	0







STATION	STATION_NAME	ELEVATION	LATITUDE	LONGITUDE	DATE	DAPR	MDPR	PRCP	SNOW	SNWD
GHCND:USC00416060	MORGAN MILL TX US	313.9	32.36667	-98.16667	20021003	9999	9999	0	0	0
GHCND:USC00416060	MORGAN MILL TX US	313.9	32.36667	-98.16667	20021004	9999	9999	0	0	0
GHCND:USC00416060	MORGAN MILL TX US	313.9	32.36667	-98.16667	20021005	9999	9999	0	0	0
GHCND:USC00416060	MORGAN MILL TX US	313.9	32.36667	-98.16667	20021006	9999	9999	0	0	0
GHCND:USC00416060	MORGAN MILL TX US	313.9	32.36667	-98.16667	20021007	9999	9999	56	0	0
GHCND:USC00416060	MORGAN MILL TX US	313.9	32.36667	-98.16667	20021008	9999	9999	76	0	0
GHCND:USC00416060	MORGAN MILL TX US	313.9	32.36667	-98.16667	20021009	9999	9999	544	0	0
GHCND:USC00416060	MORGAN MILL TX US	313.9	32.36667	-98.16667	20021010	9999	9999	0	0	0
GHCND:USC00416060	MORGAN MILL TX US	313.9	32.36667	-98.16667	20021011	9999	9999	0	0	0
GHCND:USC00416060	MORGAN MILL TX US	313.9	32.36667	-98.16667	20021012	9999	9999	0	0	0
GHCND:USC00416060	MORGAN MILL TX US	313.9	32.36667	-98.16667	20021013	9999	9999	0	0	0
GHCND:USC00416060	MORGAN MILL TX US	313.9	32.36667	-98.16667	20021014	9999	9999	0	0	0
GHCND:USC00416060	MORGAN MILL TX US	313.9	32.36667	-98.16667	20021015	9999	9999	0	0	0
GHCND:USC00416060	MORGAN MILL TX US	313.9	32.36667	-98.16667	20021016	9999	9999	0	0	0
GHCND:USC00416060	MORGAN MILL TX US	313.9	32.36667	-98.16667	20021017	9999	9999	0	0	0
GHCND:USC00416060	MORGAN MILL TX US	313.9	32.36667	-98.16667	20021018	9999	9999	0	0	0
GHCND:USC00416060	MORGAN MILL TX US	313.9	32.36667	-98.16667	20021019	9999	9999	869	0	0
GHCND:USC00416060	MORGAN MILL TX US	313.9	32.36667	-98.16667	20021020	9999	9999	0	0	0
GHCND:USC00416060	MORGAN MILL TX US	313.9	32.36667	-98.16667	20021021	9999	9999	0	0	0
GHCND:USC00416060	MORGAN MILL TX US	313.9	32.36667	-98.16667	20021022	9999	9999	0	0	0
GHCND:USC00416060	MORGAN MILL TX US	313.9	32.36667	-98.16667	20021023	9999	9999	0	0	0
GHCND:USC00416060	MORGAN MILL TX US	313.9	32.36667	-98.16667	20021024	9999	9999	5	0	0
GHCND:USC00416060	MORGAN MILL TX US	313.9	32.36667	-98.16667	20021025	9999	9999	56	0	0
GHCND:USC00416060	MORGAN MILL TX US	313.9	32.36667	-98.16667	20021026	9999	9999	13	0	0
GHCND:USC00416060	MORGAN MILL TX US	313.9	32.36667	-98.16667	20021027	9999	9999	0	0	0
GHCND:USC00416060	MORGAN MILL TX US	313.9	32.36667	-98.16667	20021028	9999	9999	51	0	0
GHCND:USC00416060	MORGAN MILL TX US	313.9	32.36667	-98.16667	20021029	9999	9999	0	0	0
GHCND:USC00416060	MORGAN MILL TX US	313.9	32.36667	-98.16667	20021030	9999	9999	0	0	0
GHCND:USC00416060	MORGAN MILL TX US	313.9	32.36667	-98.16667	20021031	9999	9999	0	0	0
GHCND:USC00416060	MORGAN MILL TX US	313.9	32.36667	-98.16667	20021101	9999	9999	0	0	0
GHCND:USC00416060	MORGAN MILL TX US	313.9	32.36667	-98.16667	20021102	9999	9999	84	0	0
GHCND:USC00416060	MORGAN MILL TX US	313.9	32.36667	-98.16667	20021103	9999	9999	0	0	0
GHCND:USC00416060	MORGAN MILL TX US	313.9	32.36667	-98.16667	20021104	9999	9999	84	0	0
GHCND:USC00416060	MORGAN MILL TX US	313.9	32.36667	-98.16667	20021105	9999	9999	30	0	0
GHCND:USC00416060	MORGAN MILL TX US	313.9	32.36667	-98.16667	20021106	9999	9999	0	0	0
GHCND:USC00416060	MORGAN MILL TX US	313.9	32.36667	-98.16667	20021107	9999	9999	0	0	0
GHCND:USC00416060	MORGAN MILL TX US	313.9	32.36667	-98.16667	20021108	9999	9999	0	0	0
GHCND:USC00416060	MORGAN MILL TX US	313.9	32.36667	-98.16667	20021109	9999	9999	0	0	0
GHCND:USC00416060	MORGAN MILL TX US	313.9	32.36667	-98.16667	20021110	9999	9999	0	0	0
GHCND:USC00416060	MORGAN MILL TX US	313.9	32.36667	-98.16667	20021111	9999	9999	0	0	0
GHCND:USC00416060	MORGAN MILL TX US	313.9	32.36667	-98.16667	20021112	9999	9999	0	0	0





STATION	STATION_NAME	ELEVATION	LATITUDE	LONGITUDE	DATE	DAPR	MDPR	PRCP	SNOW	SNWD
GHCND:USC00416060	MORGAN MILL TX US	313.9	32.36667	-98.16667	20030203	9999	9999	0	0	0
GHCND:USC00416060	MORGAN MILL TX US	313.9	32.36667	-98.16667	20030204	9999	9999	0	0	0
GHCND:USC00416060	MORGAN MILL TX US	313.9	32.36667	-98.16667	20030205	9999	9999	0	0	0
GHCND:USC00416060	MORGAN MILL TX US	313.9	32.36667	-98.16667	20030206	9999	9999	124	0	0
GHCND:USC00416060	MORGAN MILL TX US	313.9	32.36667	-98.16667	20030207	9999	9999	0	0	0
GHCND:USC00416060	MORGAN MILL TX US	313.9	32.36667	-98.16667	20030208	9999	9999	8	0	0
GHCND:USC00416060	MORGAN MILL TX US	313.9	32.36667	-98.16667	20030209	9999	9999	0	0	0
GHCND:USC00416060	MORGAN MILL TX US	313.9	32.36667	-98.16667	20030210	9999	9999	0	0	0
GHCND:USC00416060	MORGAN MILL TX US	313.9	32.36667	-98.16667	20030211	9999	9999	0	0	0
GHCND:USC00416060	MORGAN MILL TX US	313.9	32.36667	-98.16667	20030212	9999	9999	0	0	0
GHCND:USC00416060	MORGAN MILL TX US	313.9	32.36667	-98.16667	20030213	9999	9999	0	0	0
GHCND:USC00416060	MORGAN MILL TX US	313.9	32.36667	-98.16667	20030214	9999	9999	76	0	0
GHCND:USC00416060	MORGAN MILL TX US	313.9	32.36667	-98.16667	20030215	9999	9999	15	0	0
GHCND:USC00416060	MORGAN MILL TX US	313.9	32.36667	-98.16667	20030216	9999	9999	0	0	0
GHCND:USC00416060	MORGAN MILL TX US	313.9	32.36667	-98.16667	20030217	9999	9999	0	0	0
GHCND:USC00416060	MORGAN MILL TX US	313.9	32.36667	-98.16667	20030218	9999	9999	0	0	0
GHCND:USC00416060	MORGAN MILL TX US	313.9	32.36667	-98.16667	20030219	9999	9999	0	0	0
GHCND:USC00416060	MORGAN MILL TX US	313.9	32.36667	-98.16667	20030220	9999	9999	28	0	0
GHCND:USC00416060	MORGAN MILL TX US	313.9	32.36667	-98.16667	20030221	9999	9999	323	0	0
GHCND:USC00416060	MORGAN MILL TX US	313.9	32.36667	-98.16667	20030222	9999	9999	140	0	0
GHCND:USC00416060	MORGAN MILL TX US	313.9	32.36667	-98.16667	20030223	9999	9999	0	0	0
GHCND:USC00416060	MORGAN MILL TX US	313.9	32.36667	-98.16667	20030224	9999	9999	53	0	0
GHCND:USC00416060	MORGAN MILL TX US	313.9	32.36667	-98.16667	20030225	9999	9999	0	0	0
GHCND:USC00416060	MORGAN MILL TX US	313.9	32.36667	-98.16667	20030226	9999	9999	0	0	0
GHCND:USC00416060	MORGAN MILL TX US	313.9	32.36667	-98.16667	20030227	9999	9999	0	0	0
GHCND:USC00416060	MORGAN MILL TX US	313.9	32.36667	-98.16667	20030228	9999	9999	0	0	0
GHCND:USC00416060	MORGAN MILL TX US	313.9	32.36667	-98.16667	20030301	9999	9999	10	0	0
GHCND:USC00416060	MORGAN MILL TX US	313.9	32.36667	-98.16667	20030302	9999	9999	0	0	0
GHCND:USC00416060	MORGAN MILL TX US	313.9	32.36667	-98.16667	20030303	9999	9999	0	0	0
GHCND:USC00416060	MORGAN MILL TX US	313.9	32.36667	-98.16667	20030304	9999	9999	56	0	0
GHCND:USC00416060	MORGAN MILL TX US	313.9	32.36667	-98.16667	20030305	9999	9999	0	0	0
GHCND:USC00416060	MORGAN MILL TX US	313.9	32.36667	-98.16667	20030306	9999	9999	0	0	0
GHCND:USC00416060	MORGAN MILL TX US	313.9	32.36667	-98.16667	20030307	9999	9999	0	0	0
GHCND:USC00416060	MORGAN MILL TX US	313.9	32.36667	-98.16667	20030308	9999	9999	0	0	0
GHCND:USC00416060	MORGAN MILL TX US	313.9	32.36667	-98.16667	20030309	9999	9999	0	0	0
GHCND:USC00416060	MORGAN MILL TX US	313.9	32.36667	-98.16667	20030310	9999	9999	0	0	0
GHCND:USC00416060	MORGAN MILL TX US	313.9	32.36667	-98.16667	20030311	9999	9999	0	0	0
GHCND:USC00416060	MORGAN MILL TX US	313.9	32.36667	-98.16667	20030312	9999	9999	0	0	0
GHCND:USC00416060	MORGAN MILL TX US	313.9	32.36667	-98.16667	20030313	9999	9999	0	0	0
GHCND:USC00416060	MORGAN MILL TX US	313.9	32.36667	-98.16667	20030314	9999	9999	0	0	0
GHCND:USC00416060	MORGAN MILL TX US	313.9	32.36667	-98.16667	20030315	9999	9999	0	0	0



STATION	STATION_NAME	ELEVATION	LATITUDE	LONGITUDE	DATE	DAPR	MDPR	PRCP	SNOW	SNWD
GHCND:USC00416060	MORGAN MILL TX US	313.9	32.36667	-98.16667	20030316	9999	9999	0	0	0
GHCND:USC00416060	MORGAN MILL TX US	313.9	32.36667	-98.16667	20030317	9999	9999	107	0	0
GHCND:USC00416060	MORGAN MILL TX US	313.9	32.36667	-98.16667	20030318	9999	9999	0	0	0
GHCND:USC00416060	MORGAN MILL TX US	313.9	32.36667	-98.16667	20030319	9999	9999	0	0	0
GHCND:USC00416060	MORGAN MILL TX US	313.9	32.36667	-98.16667	20030320	9999	9999	30	0	0
GHCND:USC00416060	MORGAN MILL TX US	313.9	32.36667	-98.16667	20030321	9999	9999	0	0	0
GHCND:USC00416060	MORGAN MILL TX US	313.9	32.36667	-98.16667	20030322	9999	9999	0	0	0
GHCND:USC00416060	MORGAN MILL TX US	313.9	32.36667	-98.16667	20030323	9999	9999	0	0	0
GHCND:USC00416060	MORGAN MILL TX US	313.9	32.36667	-98.16667	20030324	9999	9999	0	0	0
GHCND:USC00416060	MORGAN MILL TX US	313.9	32.36667	-98.16667	20030325	9999	9999	0	0	0
GHCND:USC00416060	MORGAN MILL TX US	313.9	32.36667	-98.16667	20030326	9999	9999	0	0	0
GHCND:USC00416060	MORGAN MILL TX US	313.9	32.36667	-98.16667	20030327	9999	9999	0	0	0
GHCND:USC00416060	MORGAN MILL TX US	313.9	32.36667	-98.16667	20030328	9999	9999	0	0	0
GHCND:USC00416060	MORGAN MILL TX US	313.9	32.36667	-98.16667	20030329	9999	9999	0	0	0
GHCND:USC00416060	MORGAN MILL TX US	313.9	32.36667	-98.16667	20030330	9999	9999	0	0	0
GHCND:USC00416060	MORGAN MILL TX US	313.9	32.36667	-98.16667	20030331	9999	9999	0	0	0
GHCND:USC00416060	MORGAN MILL TX US	313.9	32.36667	-98.16667	20030401	9999	9999	0	0	0
GHCND:USC00416060	MORGAN MILL TX US	313.9	32.36667	-98.16667	20030402	9999	9999	0	0	0
GHCND:USC00416060	MORGAN MILL TX US	313.9	32.36667	-98.16667	20030403	9999	9999	0	0	0
GHCND:USC00416060	MORGAN MILL TX US	313.9	32.36667	-98.16667	20030404	9999	9999	191	0	0
GHCND:USC00416060	MORGAN MILL TX US	313.9	32.36667	-98.16667	20030405	9999	9999	38	0	0
GHCND:USC00416060	MORGAN MILL TX US	313.9	32.36667	-98.16667	20030406	9999	9999	0	0	0
GHCND:USC00416060	MORGAN MILL TX US	313.9	32.36667	-98.16667	20030407	9999	9999	0	0	0
GHCND:USC00416060	MORGAN MILL TX US	313.9	32.36667	-98.16667	20030408	9999	9999	0	0	0
GHCND:USC00416060	MORGAN MILL TX US	313.9	32.36667	-98.16667	20030409	9999	9999	0	0	0
GHCND:USC00416060	MORGAN MILL TX US	313.9	32.36667	-98.16667	20030410	9999	9999	0	0	0
GHCND:USC00416060	MORGAN MILL TX US	313.9	32.36667	-98.16667	20030411	9999	9999	0	0	0
GHCND:USC00416060	MORGAN MILL TX US	313.9	32.36667	-98.16667	20030412	9999	9999	0	0	0
GHCND:USC00416060	MORGAN MILL TX US	313.9	32.36667	-98.16667	20030413	9999	9999	0	0	0
GHCND:USC00416060	MORGAN MILL TX US	313.9	32.36667	-98.16667	20030414	9999	9999	0	0	0
GHCND:USC00416060	MORGAN MILL TX US	313.9	32.36667	-98.16667	20030415	9999	9999	0	0	0
GHCND:USC00416060	MORGAN MILL TX US	313.9	32.36667	-98.16667	20030416	9999	9999	0	0	0
GHCND:USC00416060	MORGAN MILL TX US	313.9	32.36667	-98.16667	20030417	9999	9999	0	0	0
GHCND:USC00416060	MORGAN MILL TX US	313.9	32.36667	-98.16667	20030418	9999	9999	0	0	0
GHCND:USC00416060	MORGAN MILL TX US	313.9	32.36667	-98.16667	20030419	9999	9999	0	0	0
GHCND:USC00416060	MORGAN MILL TX US	313.9	32.36667	-98.16667	20030420	9999	9999	0	0	0
GHCND:USC00416060	MORGAN MILL TX US	313.9	32.36667	-98.16667	20030421	9999	9999	0	0	0
GHCND:USC00416060	MORGAN MILL TX US	313.9	32.36667	-98.16667	20030422	9999	9999	58	0	0
GHCND:USC00416060	MORGAN MILL TX US	313.9	32.36667	-98.16667	20030423	9999	9999	15	0	0
GHCND:USC00416060	MORGAN MILL TX US	313.9	32.36667	-98.16667	20030424	9999	9999	0	0	0
GHCND:USC00416060	MORGAN MILL TX US	313.9	32.36667	-98.16667	20030425	9999	9999	0	0	0

STATION	STATION_NAME	ELEVATION	LATITUDE	LONGITUDE	DATE	DAPR	MDPR	PRCP	SNOW	SNWD
GHCND:USC00416060	MORGAN MILL TX US	313.9	32.36667	-98.16667	20030426	9999	9999	0	0	0
GHCND:USC00416060	MORGAN MILL TX US	313.9	32.36667	-98.16667	20030427	9999	9999	0	0	0
GHCND:USC00416060	MORGAN MILL TX US	313.9	32.36667	-98.16667	20030428	9999	9999	0	0	0
GHCND:USC00416060	MORGAN MILL TX US	313.9	32.36667	-98.16667	20030429	9999	9999	0	0	0
GHCND:USC00416060	MORGAN MILL TX US	313.9	32.36667	-98.16667	20030430	9999	9999	66	0	0
GHCND:USC00416060	MORGAN MILL TX US	313.9	32.36667	-98.16667	20030501	9999	9999	0	0	0
GHCND:USC00416060	MORGAN MILL TX US	313.9	32.36667	-98.16667	20030502	9999	9999	0	0	0
GHCND:USC00416060	MORGAN MILL TX US	313.9	32.36667	-98.16667	20030503	9999	9999	51	0	0
GHCND:USC00416060	MORGAN MILL TX US	313.9	32.36667	-98.16667	20030504	9999	9999	0	0	0
GHCND:USC00416060	MORGAN MILL TX US	313.9	32.36667	-98.16667	20030505	9999	9999	0	0	0
GHCND:USC00416060	MORGAN MILL TX US	313.9	32.36667	-98.16667	20030506	9999	9999	0	0	0
GHCND:USC00416060	MORGAN MILL TX US	313.9	32.36667	-98.16667	20030507	9999	9999	0	0	0
GHCND:USC00416060	MORGAN MILL TX US	313.9	32.36667	-98.16667	20030508	9999	9999	0	0	0
GHCND:USC00416060	MORGAN MILL TX US	313.9	32.36667	-98.16667	20030509	9999	9999	0	0	0
GHCND:USC00416060	MORGAN MILL TX US	313.9	32.36667	-98.16667	20030510	9999	9999	0	0	0
GHCND:USC00416060	MORGAN MILL TX US	313.9	32.36667	-98.16667	20030511	9999	9999	0	0	0
GHCND:USC00416060	MORGAN MILL TX US	313.9	32.36667	-98.16667	20030512	9999	9999	0	0	0
GHCND:USC00416060	MORGAN MILL TX US	313.9	32.36667	-98.16667	20030513	9999	9999	15	0	0
GHCND:USC00416060	MORGAN MILL TX US	313.9	32.36667	-98.16667	20030514	9999	9999	0	0	0
GHCND:USC00416060	MORGAN MILL TX US	313.9	32.36667	-98.16667	20030515	9999	9999	0	0	0
GHCND:USC00416060	MORGAN MILL TX US	313.9	32.36667	-98.16667	20030516	9999	9999	0	0	0
GHCND:USC00416060	MORGAN MILL TX US	313.9	32.36667	-98.16667	20030517	9999	9999	0	0	0
GHCND:USC00416060	MORGAN MILL TX US	313.9	32.36667	-98.16667	20030518	9999	9999	0	0	0
GHCND:USC00416060	MORGAN MILL TX US	313.9	32.36667	-98.16667	20030519	9999	9999	0	0	0
GHCND:USC00416060	MORGAN MILL TX US	313.9	32.36667	-98.16667	20030520	9999	9999	0	0	0
GHCND:USC00416060	MORGAN MILL TX US	313.9	32.36667	-98.16667	20030521	9999	9999	371	0	0
GHCND:USC00416060	MORGAN MILL TX US	313.9	32.36667	-98.16667	20030522	9999	9999	152	0	0
GHCND:USC00416060	MORGAN MILL TX US	313.9	32.36667	-98.16667	20030523	9999	9999	0	0	0
GHCND:USC00416060	MORGAN MILL TX US	313.9	32.36667	-98.16667	20030524	9999	9999	10	0	0
GHCND:USC00416060	MORGAN MILL TX US	313.9	32.36667	-98.16667	20030525	9999	9999	0	0	0
GHCND:USC00416060	MORGAN MILL TX US	313.9	32.36667	-98.16667	20030526	9999	9999	0	0	0
GHCND:USC00416060	MORGAN MILL TX US	313.9	32.36667	-98.16667	20030527	9999	9999	0	0	0
GHCND:USC00416060	MORGAN MILL TX US	313.9	32.36667	-98.16667	20030528	9999	9999	0	0	0
GHCND:USC00416060	MORGAN MILL TX US	313.9	32.36667	-98.16667	20030529	9999	9999	0	0	0
GHCND:USC00416060	MORGAN MILL TX US	313.9	32.36667	-98.16667	20030530	9999	9999	0	0	0
GHCND:USC00416060	MORGAN MILL TX US	313.9	32.36667	-98.16667	20030531	9999	9999	0	0	0
GHCND:USC00416060	MORGAN MILL TX US	313.9	32.36667	-98.16667	20030601	9999	9999	0	0	0
GHCND:USC00416060	MORGAN MILL TX US	313.9	32.36667	-98.16667	20030602	9999	9999	0	0	0
GHCND:USC00416060	MORGAN MILL TX US	313.9	32.36667	-98.16667	20030603	9999	9999	0	0	0
GHCND:USC00416060	MORGAN MILL TX US	313.9	32.36667	-98.16667	20030604	9999	9999	30	0	0
GHCND:USC00416060	MORGAN MILL TX US	313.9	32.36667	-98.16667	20030605	9999	9999	597	0	0

STATION	STATION_NAME	ELEVATION	LATITUDE	LONGITUDE	DATE	DAPR	MDPR	PRCP	SNOW	SNWD
GHCND:USC00416060	MORGAN MILL TX US	313.9	32.36667	-98.16667	20030606	9999	9999	114	0	0
GHCND:USC00416060	MORGAN MILL TX US	313.9	32.36667	-98.16667	20030607	9999	9999	0	0	0
GHCND:USC00416060	MORGAN MILL TX US	313.9	32.36667	-98.16667	20030608	9999	9999	0	0	0
GHCND:USC00416060	MORGAN MILL TX US	313.9	32.36667	-98.16667	20030609	9999	9999	310	0	0
GHCND:USC00416060	MORGAN MILL TX US	313.9	32.36667	-98.16667	20030610	9999	9999	0	0	0
GHCND:USC00416060	MORGAN MILL TX US	313.9	32.36667	-98.16667	20030611	9999	9999	0	0	0
GHCND:USC00416060	MORGAN MILL TX US	313.9	32.36667	-98.16667	20030612	9999	9999	132	0	0
GHCND:USC00416060	MORGAN MILL TX US	313.9	32.36667	-98.16667	20030613	9999	9999	0	0	0
GHCND:USC00416060	MORGAN MILL TX US	313.9	32.36667	-98.16667	20030614	9999	9999	216	0	0
GHCND:USC00416060	MORGAN MILL TX US	313.9	32.36667	-98.16667	20030615	9999	9999	0	0	0
GHCND:USC00416060	MORGAN MILL TX US	313.9	32.36667	-98.16667	20030616	9999	9999	180	0	0
GHCND:USC00416060	MORGAN MILL TX US	313.9	32.36667	-98.16667	20030617	9999	9999	0	0	0
GHCND:USC00416060	MORGAN MILL TX US	313.9	32.36667	-98.16667	20030618	9999	9999	0	0	0
GHCND:USC00416060	MORGAN MILL TX US	313.9	32.36667	-98.16667	20030619	9999	9999	0	0	0
GHCND:USC00416060	MORGAN MILL TX US	313.9	32.36667	-98.16667	20030620	9999	9999	0	0	0
GHCND:USC00416060	MORGAN MILL TX US	313.9	32.36667	-98.16667	20030621	9999	9999	0	0	0
GHCND:USC00416060	MORGAN MILL TX US	313.9	32.36667	-98.16667	20030622	9999	9999	0	0	0
GHCND:USC00416060	MORGAN MILL TX US	313.9	32.36667	-98.16667	20030623	9999	9999	0	0	0
GHCND:USC00416060	MORGAN MILL TX US	313.9	32.36667	-98.16667	20030624	9999	9999	0	0	0
GHCND:USC00416060	MORGAN MILL TX US	313.9	32.36667	-98.16667	20030625	9999	9999	0	0	0
GHCND:USC00416060	MORGAN MILL TX US	313.9	32.36667	-98.16667	20030626	9999	9999	25	0	0
GHCND:USC00416060	MORGAN MILL TX US	313.9	32.36667	-98.16667	20030627	9999	9999	102	0	0
GHCND:USC00416060	MORGAN MILL TX US	313.9	32.36667	-98.16667	20030628	9999	9999	0	0	0
GHCND:USC00416060	MORGAN MILL TX US	313.9	32.36667	-98.16667	20030629	9999	9999	0	0	0
GHCND:USC00416060	MORGAN MILL TX US	313.9	32.36667	-98.16667	20030630	9999	9999	0	0	0
GHCND:USC00416060	MORGAN MILL TX US	313.9	32.36667	-98.16667	20030701	9999	9999	0	0	0
GHCND:USC00416060	MORGAN MILL TX US	313.9	32.36667	-98.16667	20030702	9999	9999	0	0	0
GHCND:USC00416060	MORGAN MILL TX US	313.9	32.36667	-98.16667	20030703	9999	9999	0	0	0
GHCND:USC00416060	MORGAN MILL TX US	313.9	32.36667	-98.16667	20030704	9999	9999	0	0	0
GHCND:USC00416060	MORGAN MILL TX US	313.9	32.36667	-98.16667	20030705	9999	9999	0	0	0
GHCND:USC00416060	MORGAN MILL TX US	313.9	32.36667	-98.16667	20030706	9999	9999	0	0	0
GHCND:USC00416060	MORGAN MILL TX US	313.9	32.36667	-98.16667	20030707	9999	9999	8	0	0
GHCND:USC00416060	MORGAN MILL TX US	313.9	32.36667	-98.16667	20030708	9999	9999	0	0	0
GHCND:USC00416060	MORGAN MILL TX US	313.9	32.36667	-98.16667	20030709	9999	9999	0	0	0
GHCND:USC00416060	MORGAN MILL TX US	313.9	32.36667	-98.16667	20030710	9999	9999	0	0	0
GHCND:USC00416060	MORGAN MILL TX US	313.9	32.36667	-98.16667	20030711	9999	9999	0	0	0
GHCND:USC00416060	MORGAN MILL TX US	313.9	32.36667	-98.16667	20030712	9999	9999	0	0	0
GHCND:USC00416060	MORGAN MILL TX US	313.9	32.36667	-98.16667	20030713	9999	9999	0	0	0
GHCND:USC00416060	MORGAN MILL TX US	313.9	32.36667	-98.16667	20030714	9999	9999	0	0	0
GHCND:USC00416060	MORGAN MILL TX US	313.9	32.36667	-98.16667	20030715	9999	9999	0	0	0
GHCND:USC00416060	MORGAN MILL TX US	313.9	32.36667	-98.16667	20030716	9999	9999	0	0	0



STATION	STATION_NAME	ELEVATION	LATITUDE	LONGITUDE	DATE	DAPR	MDPR	PRCP	SNOW	SNWD
GHCND:USC00416060	MORGAN MILL TX US	313.9	32.36667	-98.16667	20030827	9999	9999	0	0	0
GHCND:USC00416060	MORGAN MILL TX US	313.9	32.36667	-98.16667	20030828	9999	9999	262	0	0
GHCND:USC00416060	MORGAN MILL TX US	313.9	32.36667	-98.16667	20030829	9999	9999	0	0	0
GHCND:USC00416060	MORGAN MILL TX US	313.9	32.36667	-98.16667	20030830	9999	9999	0	0	0
GHCND:USC00416060	MORGAN MILL TX US	313.9	32.36667	-98.16667	20030831	9999	9999	0	0	0
GHCND:USC00416060	MORGAN MILL TX US	313.9	32.36667	-98.16667	20030901	9999	9999	9999	0	0
GHCND:USC00416060	MORGAN MILL TX US	313.9	32.36667	-98.16667	20030902	9999	9999	114	0	0
GHCND:USC00416060	MORGAN MILL TX US	313.9	32.36667	-98.16667	20030903	9999	9999	0	0	0
GHCND:USC00416060	MORGAN MILL TX US	313.9	32.36667	-98.16667	20030904	9999	9999	0	0	0
GHCND:USC00416060	MORGAN MILL TX US	313.9	32.36667	-98.16667	20030905	9999	9999	0	0	0
GHCND:USC00416060	MORGAN MILL TX US	313.9	32.36667	-98.16667	20030906	9999	9999	0	0	0
GHCND:USC00416060	MORGAN MILL TX US	313.9	32.36667	-98.16667	20030907	9999	9999	0	0	0
GHCND:USC00416060	MORGAN MILL TX US	313.9	32.36667	-98.16667	20030908	9999	9999	0	0	0
GHCND:USC00416060	MORGAN MILL TX US	313.9	32.36667	-98.16667	20030909	9999	9999	0	0	0
GHCND:USC00416060	MORGAN MILL TX US	313.9	32.36667	-98.16667	20030910	9999	9999	0	0	0
GHCND:USC00416060	MORGAN MILL TX US	313.9	32.36667	-98.16667	20030911	9999	9999	0	0	0
GHCND:USC00416060	MORGAN MILL TX US	313.9	32.36667	-98.16667	20030912	9999	9999	127	0	0
GHCND:USC00416060	MORGAN MILL TX US	313.9	32.36667	-98.16667	20030913	9999	9999	18	0	0
GHCND:USC00416060	MORGAN MILL TX US	313.9	32.36667	-98.16667	20030914	9999	9999	0	0	0
GHCND:USC00416060	MORGAN MILL TX US	313.9	32.36667	-98.16667	20030915	9999	9999	333	0	0
GHCND:USC00416060	MORGAN MILL TX US	313.9	32.36667	-98.16667	20030916	9999	9999	0	0	0
GHCND:USC00416060	MORGAN MILL TX US	313.9	32.36667	-98.16667	20030917	9999	9999	0	0	0
GHCND:USC00416060	MORGAN MILL TX US	313.9	32.36667	-98.16667	20030918	9999	9999	0	0	0
GHCND:USC00416060	MORGAN MILL TX US	313.9	32.36667	-98.16667	20030919	9999	9999	655	0	0
GHCND:USC00416060	MORGAN MILL TX US	313.9	32.36667	-98.16667	20030920	9999	9999	0	0	0
GHCND:USC00416060	MORGAN MILL TX US	313.9	32.36667	-98.16667	20030921	9999	9999	0	0	0
GHCND:USC00416060	MORGAN MILL TX US	313.9	32.36667	-98.16667	20030922	9999	9999	0	0	0
GHCND:USC00416060	MORGAN MILL TX US	313.9	32.36667	-98.16667	20030923	9999	9999	0	0	0
GHCND:USC00416060	MORGAN MILL TX US	313.9	32.36667	-98.16667	20030924	9999	9999	0	0	0
GHCND:USC00416060	MORGAN MILL TX US	313.9	32.36667	-98.16667	20030925	9999	9999	0	0	0
GHCND:USC00416060	MORGAN MILL TX US	313.9	32.36667	-98.16667	20030926	9999	9999	0	0	0
GHCND:USC00416060	MORGAN MILL TX US	313.9	32.36667	-98.16667	20030927	9999	9999	0	0	0
GHCND:USC00416060	MORGAN MILL TX US	313.9	32.36667	-98.16667	20030928	9999	9999	0	0	0
GHCND:USC00416060	MORGAN MILL TX US	313.9	32.36667	-98.16667	20030929	9999	9999	0	0	0
GHCND:USC00416060	MORGAN MILL TX US	313.9	32.36667	-98.16667	20030930	9999	9999	0	0	0
GHCND:USC00416060	MORGAN MILL TX US	313.9	32.36667	-98.16667	20031001	9999	9999	0	0	0
GHCND:USC00416060	MORGAN MILL TX US	313.9	32.36667	-98.16667	20031002	9999	9999	0	0	0
GHCND:USC00416060	MORGAN MILL TX US	313.9	32.36667	-98.16667	20031003	9999	9999	0	0	0
GHCND:USC00416060	MORGAN MILL TX US	313.9	32.36667	-98.16667	20031004	9999	9999	0	0	0
GHCND:USC00416060	MORGAN MILL TX US	313.9	32.36667	-98.16667	20031005	9999	9999	0	0	0
GHCND:USC00416060	MORGAN MILL TX US	313.9	32.36667	-98.16667	20031006	9999	9999	264	0	0





STATION	STATION_NAME	ELEVATION	LATITUDE	LONGITUDE	DATE	DAPR	MDPR	PRCP	SNOW	SNWD
GHCND:USC00416060	MORGAN MILL TX US	313.9	32.36667	-98.16667	20031228	9999	9999	0	0	0
GHCND:USC00416060	MORGAN MILL TX US	313.9	32.36667	-98.16667	20031229	9999	9999	18	0	0
GHCND:USC00416060	MORGAN MILL TX US	313.9	32.36667	-98.16667	20031230	9999	9999	0	0	0
GHCND:USC00416060	MORGAN MILL TX US	313.9	32.36667	-98.16667	20031231	9999	9999	0	0	0
GHCND:USC00416060	MORGAN MILL TX US	313.9	32.36667	-98.16667	20040101	9999	9999	0	0	0
GHCND:USC00416060	MORGAN MILL TX US	313.9	32.36667	-98.16667	20040102	9999	9999	10	0	0
GHCND:USC00416060	MORGAN MILL TX US	313.9	32.36667	-98.16667	20040103	9999	9999	0	0	0
GHCND:USC00416060	MORGAN MILL TX US	313.9	32.36667	-98.16667	20040104	9999	9999	0	0	0
GHCND:USC00416060	MORGAN MILL TX US	313.9	32.36667	-98.16667	20040105	9999	9999	0	0	0
GHCND:USC00416060	MORGAN MILL TX US	313.9	32.36667	-98.16667	20040106	9999	9999	0	0	0
GHCND:USC00416060	MORGAN MILL TX US	313.9	32.36667	-98.16667	20040107	9999	9999	0	0	0
GHCND:USC00416060	MORGAN MILL TX US	313.9	32.36667	-98.16667	20040108	9999	9999	0	0	0
GHCND:USC00416060	MORGAN MILL TX US	313.9	32.36667	-98.16667	20040109	9999	9999	0	0	0
GHCND:USC00416060	MORGAN MILL TX US	313.9	32.36667	-98.16667	20040110	9999	9999	0	0	0
GHCND:USC00416060	MORGAN MILL TX US	313.9	32.36667	-98.16667	20040111	9999	9999	0	0	0
GHCND:USC00416060	MORGAN MILL TX US	313.9	32.36667	-98.16667	20040112	9999	9999	0	0	0
GHCND:USC00416060	MORGAN MILL TX US	313.9	32.36667	-98.16667	20040113	9999	9999	0	0	0
GHCND:USC00416060	MORGAN MILL TX US	313.9	32.36667	-98.16667	20040114	9999	9999	0	0	0
GHCND:USC00416060	MORGAN MILL TX US	313.9	32.36667	-98.16667	20040115	9999	9999	0	0	0
GHCND:USC00416060	MORGAN MILL TX US	313.9	32.36667	-98.16667	20040116	9999	9999	74	0	0
GHCND:USC00416060	MORGAN MILL TX US	313.9	32.36667	-98.16667	20040117	9999	9999	160	0	0
GHCND:USC00416060	MORGAN MILL TX US	313.9	32.36667	-98.16667	20040118	9999	9999	0	0	0
GHCND:USC00416060	MORGAN MILL TX US	313.9	32.36667	-98.16667	20040119	9999	9999	36	0	0
GHCND:USC00416060	MORGAN MILL TX US	313.9	32.36667	-98.16667	20040120	9999	9999	0	0	0
GHCND:USC00416060	MORGAN MILL TX US	313.9	32.36667	-98.16667	20040121	9999	9999	0	0	0
GHCND:USC00416060	MORGAN MILL TX US	313.9	32.36667	-98.16667	20040122	9999	9999	0	0	0
GHCND:USC00416060	MORGAN MILL TX US	313.9	32.36667	-98.16667	20040123	9999	9999	0	0	0
GHCND:USC00416060	MORGAN MILL TX US	313.9	32.36667	-98.16667	20040124	9999	9999	5	0	0
GHCND:USC00416060	MORGAN MILL TX US	313.9	32.36667	-98.16667	20040125	9999	9999	0	0	0
GHCND:USC00416060	MORGAN MILL TX US	313.9	32.36667	-98.16667	20040126	9999	9999	0	0	0
GHCND:USC00416060	MORGAN MILL TX US	313.9	32.36667	-98.16667	20040127	9999	9999	0	0	0
GHCND:USC00416060	MORGAN MILL TX US	313.9	32.36667	-98.16667	20040128	9999	9999	0	0	0
GHCND:USC00416060	MORGAN MILL TX US	313.9	32.36667	-98.16667	20040129	9999	9999	0	0	0
GHCND:USC00416060	MORGAN MILL TX US	313.9	32.36667	-98.16667	20040130	9999	9999	0	0	0
GHCND:USC00416060	MORGAN MILL TX US	313.9	32.36667	-98.16667	20040131	9999	9999	0	0	0
GHCND:USC00416060	MORGAN MILL TX US	313.9	32.36667	-98.16667	20040201	9999	9999	0	0	0
GHCND:USC00416060	MORGAN MILL TX US	313.9	32.36667	-98.16667	20040202	9999	9999	135	0	0
GHCND:USC00416060	MORGAN MILL TX US	313.9	32.36667	-98.16667	20040203	9999	9999	0	0	0
GHCND:USC00416060	MORGAN MILL TX US	313.9	32.36667	-98.16667	20040204	9999	9999	0	0	0
GHCND:USC00416060	MORGAN MILL TX US	313.9	32.36667	-98.16667	20040205	9999	9999	41	0	0
GHCND:USC00416060	MORGAN MILL TX US	313.9	32.36667	-98.16667	20040206	9999	9999	8	0	0



STATION	STATION_NAME	ELEVATION	LATITUDE	LONGITUDE	DATE	DAPR	MDPR	PRCP	SNOW	SNWD
GHCND:USC00416060	MORGAN MILL TX US	313.9	32.36667	-98.16667	20040207	9999	9999	0	0	0
GHCND:USC00416060	MORGAN MILL TX US	313.9	32.36667	-98.16667	20040208	9999	9999	0	0	0
GHCND:USC00416060	MORGAN MILL TX US	313.9	32.36667	-98.16667	20040209	9999	9999	0	0	0
GHCND:USC00416060	MORGAN MILL TX US	313.9	32.36667	-98.16667	20040210	9999	9999	0	0	0
GHCND:USC00416060	MORGAN MILL TX US	313.9	32.36667	-98.16667	20040211	9999	9999	36	0	0
GHCND:USC00416060	MORGAN MILL TX US	313.9	32.36667	-98.16667	20040212	9999	9999	30	0	0
GHCND:USC00416060	MORGAN MILL TX US	313.9	32.36667	-98.16667	20040213	9999	9999	0	0	0
GHCND:USC00416060	MORGAN MILL TX US	313.9	32.36667	-98.16667	20040214	9999	9999	38	51	9999
GHCND:USC00416060	MORGAN MILL TX US	313.9	32.36667	-98.16667	20040215	9999	9999	0	0	9999
GHCND:USC00416060	MORGAN MILL TX US	313.9	32.36667	-98.16667	20040216	9999	9999	0	0	0
GHCND:USC00416060	MORGAN MILL TX US	313.9	32.36667	-98.16667	20040217	9999	9999	0	0	0
GHCND:USC00416060	MORGAN MILL TX US	313.9	32.36667	-98.16667	20040218	9999	9999	0	0	0
GHCND:USC00416060	MORGAN MILL TX US	313.9	32.36667	-98.16667	20040219	9999	9999	0	0	0
GHCND:USC00416060	MORGAN MILL TX US	313.9	32.36667	-98.16667	20040220	9999	9999	0	0	0
GHCND:USC00416060	MORGAN MILL TX US	313.9	32.36667	-98.16667	20040221	9999	9999	0	0	0
GHCND:USC00416060	MORGAN MILL TX US	313.9	32.36667	-98.16667	20040222	9999	9999	0	0	0
GHCND:USC00416060	MORGAN MILL TX US	313.9	32.36667	-98.16667	20040223	9999	9999	10	0	0
GHCND:USC00416060	MORGAN MILL TX US	313.9	32.36667	-98.16667	20040224	9999	9999	84	0	0
GHCND:USC00416060	MORGAN MILL TX US	313.9	32.36667	-98.16667	20040225	9999	9999	853	0	0
GHCND:USC00416060	MORGAN MILL TX US	313.9	32.36667	-98.16667	20040226	9999	9999	0	0	0
GHCND:USC00416060	MORGAN MILL TX US	313.9	32.36667	-98.16667	20040227	9999	9999	0	0	0
GHCND:USC00416060	MORGAN MILL TX US	313.9	32.36667	-98.16667	20040228	9999	9999	0	0	0
GHCND:USC00416060	MORGAN MILL TX US	313.9	32.36667	-98.16667	20040229	9999	9999	0	0	0
GHCND:USC00416060	MORGAN MILL TX US	313.9	32.36667	-98.16667	20040301	9999	9999	152	0	0
GHCND:USC00416060	MORGAN MILL TX US	313.9	32.36667	-98.16667	20040302	9999	9999	0	0	0
GHCND:USC00416060	MORGAN MILL TX US	313.9	32.36667	-98.16667	20040303	9999	9999	20	0	0
GHCND:USC00416060	MORGAN MILL TX US	313.9	32.36667	-98.16667	20040304	9999	9999	0	0	0
GHCND:USC00416060	MORGAN MILL TX US	313.9	32.36667	-98.16667	20040305	9999	9999	147	0	0
GHCND:USC00416060	MORGAN MILL TX US	313.9	32.36667	-98.16667	20040306	9999	9999	0	0	0
GHCND:USC00416060	MORGAN MILL TX US	313.9	32.36667	-98.16667	20040307	9999	9999	0	0	0
GHCND:USC00416060	MORGAN MILL TX US	313.9	32.36667	-98.16667	20040308	9999	9999	0	0	0
GHCND:USC00416060	MORGAN MILL TX US	313.9	32.36667	-98.16667	20040309	9999	9999	0	0	0
GHCND:USC00416060	MORGAN MILL TX US	313.9	32.36667	-98.16667	20040310	9999	9999	0	0	0
GHCND:USC00416060	MORGAN MILL TX US	313.9	32.36667	-98.16667	20040311	9999	9999	0	0	0
GHCND:USC00416060	MORGAN MILL TX US	313.9	32.36667	-98.16667	20040312	9999	9999	0	0	0
GHCND:USC00416060	MORGAN MILL TX US	313.9	32.36667	-98.16667	20040313	9999	9999	38	0	0
GHCND:USC00416060	MORGAN MILL TX US	313.9	32.36667	-98.16667	20040314	9999	9999	0	0	0
GHCND:USC00416060	MORGAN MILL TX US	313.9	32.36667	-98.16667	20040315	9999	9999	46	0	0
GHCND:USC00416060	MORGAN MILL TX US	313.9	32.36667	-98.16667	20040316	9999	9999	0	0	0
GHCND:USC00416060	MORGAN MILL TX US	313.9	32.36667	-98.16667	20040317	9999	9999	0	0	0
GHCND:USC00416060	MORGAN MILL TX US	313.9	32.36667	-98.16667	20040318	9999	9999	0	0	0

STATION	STATION_NAME	ELEVATION	LATITUDE	LONGITUDE	DATE	DAPR	MDPR	PRCP	SNOW	SNWD
GHCND:USC00416060	MORGAN MILL TX US	313.9	32.36667	-98.16667	20040319	9999	9999	0	0	0
GHCND:USC00416060	MORGAN MILL TX US	313.9	32.36667	-98.16667	20040320	9999	9999	0	0	0
GHCND:USC00416060	MORGAN MILL TX US	313.9	32.36667	-98.16667	20040321	9999	9999	0	0	0
GHCND:USC00416060	MORGAN MILL TX US	313.9	32.36667	-98.16667	20040322	9999	9999	94	0	0
GHCND:USC00416060	MORGAN MILL TX US	313.9	32.36667	-98.16667	20040323	9999	9999	0	0	0
GHCND:USC00416060	MORGAN MILL TX US	313.9	32.36667	-98.16667	20040324	9999	9999	0	0	0
GHCND:USC00416060	MORGAN MILL TX US	313.9	32.36667	-98.16667	20040325	9999	9999	0	0	0
GHCND:USC00416060	MORGAN MILL TX US	313.9	32.36667	-98.16667	20040326	9999	9999	0	0	0
GHCND:USC00416060	MORGAN MILL TX US	313.9	32.36667	-98.16667	20040327	9999	9999	0	0	0
GHCND:USC00416060	MORGAN MILL TX US	313.9	32.36667	-98.16667	20040328	9999	9999	0	0	0
GHCND:USC00416060	MORGAN MILL TX US	313.9	32.36667	-98.16667	20040329	9999	9999	0	0	0
GHCND:USC00416060	MORGAN MILL TX US	313.9	32.36667	-98.16667	20040330	9999	9999	0	0	0
GHCND:USC00416060	MORGAN MILL TX US	313.9	32.36667	-98.16667	20040331	9999	9999	0	0	0
GHCND:USC00416060	MORGAN MILL TX US	313.9	32.36667	-98.16667	20040401	9999	9999	0	0	0
GHCND:USC00416060	MORGAN MILL TX US	313.9	32.36667	-98.16667	20040402	9999	9999	0	0	0
GHCND:USC00416060	MORGAN MILL TX US	313.9	32.36667	-98.16667	20040403	9999	9999	254	0	0
GHCND:USC00416060	MORGAN MILL TX US	313.9	32.36667	-98.16667	20040404	9999	9999	0	0	0
GHCND:USC00416060	MORGAN MILL TX US	313.9	32.36667	-98.16667	20040405	9999	9999	0	0	0
GHCND:USC00416060	MORGAN MILL TX US	313.9	32.36667	-98.16667	20040406	9999	9999	119	0	0
GHCND:USC00416060	MORGAN MILL TX US	313.9	32.36667	-98.16667	20040407	9999	9999	0	0	0
GHCND:USC00416060	MORGAN MILL TX US	313.9	32.36667	-98.16667	20040408	9999	9999	0	0	0
GHCND:USC00416060	MORGAN MILL TX US	313.9	32.36667	-98.16667	20040409	9999	9999	0	0	0
GHCND:USC00416060	MORGAN MILL TX US	313.9	32.36667	-98.16667	20040410	9999	9999	0	0	0
GHCND:USC00416060	MORGAN MILL TX US	313.9	32.36667	-98.16667	20040411	9999	9999	0	0	0
GHCND:USC00416060	MORGAN MILL TX US	313.9	32.36667	-98.16667	20040412	9999	9999	0	0	0
GHCND:USC00416060	MORGAN MILL TX US	313.9	32.36667	-98.16667	20040413	9999	9999	64	0	0
GHCND:USC00416060	MORGAN MILL TX US	313.9	32.36667	-98.16667	20040414	9999	9999	0	0	0
GHCND:USC00416060	MORGAN MILL TX US	313.9	32.36667	-98.16667	20040415	9999	9999	0	0	0
GHCND:USC00416060	MORGAN MILL TX US	313.9	32.36667	-98.16667	20040416	9999	9999	0	0	0
GHCND:USC00416060	MORGAN MILL TX US	313.9	32.36667	-98.16667	20040417	9999	9999	0	0	0
GHCND:USC00416060	MORGAN MILL TX US	313.9	32.36667	-98.16667	20040418	9999	9999	0	0	0
GHCND:USC00416060	MORGAN MILL TX US	313.9	32.36667	-98.16667	20040419	9999	9999	0	0	0
GHCND:USC00416060	MORGAN MILL TX US	313.9	32.36667	-98.16667	20040420	9999	9999	0	0	0
GHCND:USC00416060	MORGAN MILL TX US	313.9	32.36667	-98.16667	20040421	9999	9999	0	0	0
GHCND:USC00416060	MORGAN MILL TX US	313.9	32.36667	-98.16667	20040422	9999	9999	0	0	0
GHCND:USC00416060	MORGAN MILL TX US	313.9	32.36667	-98.16667	20040423	9999	9999	0	0	0
GHCND:USC00416060	MORGAN MILL TX US	313.9	32.36667	-98.16667	20040424	9999	9999	394	0	0
GHCND:USC00416060	MORGAN MILL TX US	313.9	32.36667	-98.16667	20040425	9999	9999	0	0	0
GHCND:USC00416060	MORGAN MILL TX US	313.9	32.36667	-98.16667	20040426	9999	9999	165	0	0
GHCND:USC00416060	MORGAN MILL TX US	313.9	32.36667	-98.16667	20040427	9999	9999	0	0	0
GHCND:USC00416060	MORGAN MILL TX US	313.9	32.36667	-98.16667	20040428	9999	9999	0	0	0



STATION	STATION_NAME	ELEVATION	LATITUDE	LONGITUDE	DATE	DAPR	MDPR	PRCP	SNOW	SNWD
GHCND:USC00416060	MORGAN MILL TX US	313.9	32.36667	-98.16667	20040609	9999	9999	437	0	0
GHCND:USC00416060	MORGAN MILL TX US	313.9	32.36667	-98.16667	20040610	9999	9999	358	0	0
GHCND:USC00416060	MORGAN MILL TX US	313.9	32.36667	-98.16667	20040611	9999	9999	0	0	0
GHCND:USC00416060	MORGAN MILL TX US	313.9	32.36667	-98.16667	20040612	9999	9999	3	0	0
GHCND:USC00416060	MORGAN MILL TX US	313.9	32.36667	-98.16667	20040613	9999	9999	0	0	0
GHCND:USC00416060	MORGAN MILL TX US	313.9	32.36667	-98.16667	20040614	9999	9999	0	0	0
GHCND:USC00416060	MORGAN MILL TX US	313.9	32.36667	-98.16667	20040615	9999	9999	0	0	0
GHCND:USC00416060	MORGAN MILL TX US	313.9	32.36667	-98.16667	20040616	9999	9999	0	0	0
GHCND:USC00416060	MORGAN MILL TX US	313.9	32.36667	-98.16667	20040617	9999	9999	0	0	0
GHCND:USC00416060	MORGAN MILL TX US	313.9	32.36667	-98.16667	20040618	9999	9999	0	0	0
GHCND:USC00416060	MORGAN MILL TX US	313.9	32.36667	-98.16667	20040619	9999	9999	0	0	0
GHCND:USC00416060	MORGAN MILL TX US	313.9	32.36667	-98.16667	20040620	9999	9999	0	0	0
GHCND:USC00416060	MORGAN MILL TX US	313.9	32.36667	-98.16667	20040621	9999	9999	0	0	0
GHCND:USC00416060	MORGAN MILL TX US	313.9	32.36667	-98.16667	20040622	9999	9999	36	0	0
GHCND:USC00416060	MORGAN MILL TX US	313.9	32.36667	-98.16667	20040623	9999	9999	0	0	0
GHCND:USC00416060	MORGAN MILL TX US	313.9	32.36667	-98.16667	20040624	9999	9999	0	0	0
GHCND:USC00416060	MORGAN MILL TX US	313.9	32.36667	-98.16667	20040625	9999	9999	0	0	0
GHCND:USC00416060	MORGAN MILL TX US	313.9	32.36667	-98.16667	20040626	9999	9999	33	0	0
GHCND:USC00416060	MORGAN MILL TX US	313.9	32.36667	-98.16667	20040627	9999	9999	0	0	0
GHCND:USC00416060	MORGAN MILL TX US	313.9	32.36667	-98.16667	20040628	9999	9999	107	0	0
GHCND:USC00416060	MORGAN MILL TX US	313.9	32.36667	-98.16667	20040629	9999	9999	117	0	0
GHCND:USC00416060	MORGAN MILL TX US	313.9	32.36667	-98.16667	20040630	9999	9999	229	0	0
GHCND:USC00416060	MORGAN MILL TX US	313.9	32.36667	-98.16667	20040701	9999	9999	0	0	0
GHCND:USC00416060	MORGAN MILL TX US	313.9	32.36667	-98.16667	20040702	9999	9999	0	0	0
GHCND:USC00416060	MORGAN MILL TX US	313.9	32.36667	-98.16667	20040703	9999	9999	0	0	0
GHCND:USC00416060	MORGAN MILL TX US	313.9	32.36667	-98.16667	20040704	9999	9999	0	0	0
GHCND:USC00416060	MORGAN MILL TX US	313.9	32.36667	-98.16667	20040705	9999	9999	0	0	0
GHCND:USC00416060	MORGAN MILL TX US	313.9	32.36667	-98.16667	20040706	9999	9999	0	0	0
GHCND:USC00416060	MORGAN MILL TX US	313.9	32.36667	-98.16667	20040707	9999	9999	0	0	0
GHCND:USC00416060	MORGAN MILL TX US	313.9	32.36667	-98.16667	20040708	9999	9999	0	0	0
GHCND:USC00416060	MORGAN MILL TX US	313.9	32.36667	-98.16667	20040709	9999	9999	0	0	0
GHCND:USC00416060	MORGAN MILL TX US	313.9	32.36667	-98.16667	20040710	9999	9999	0	0	0
GHCND:USC00416060	MORGAN MILL TX US	313.9	32.36667	-98.16667	20040711	9999	9999	0	0	0
GHCND:USC00416060	MORGAN MILL TX US	313.9	32.36667	-98.16667	20040712	9999	9999	0	0	0
GHCND:USC00416060	MORGAN MILL TX US	313.9	32.36667	-98.16667	20040713	9999	9999	0	0	0
GHCND:USC00416060	MORGAN MILL TX US	313.9	32.36667	-98.16667	20040714	9999	9999	0	0	0
GHCND:USC00416060	MORGAN MILL TX US	313.9	32.36667	-98.16667	20040715	9999	9999	0	0	0
GHCND:USC00416060	MORGAN MILL TX US	313.9	32.36667	-98.16667	20040716	9999	9999	0	0	0
GHCND:USC00416060	MORGAN MILL TX US	313.9	32.36667	-98.16667	20040717	9999	9999	0	0	0
GHCND:USC00416060	MORGAN MILL TX US	313.9	32.36667	-98.16667	20040718	9999	9999	0	0	0
GHCND:USC00416060	MORGAN MILL TX US	313.9	32.36667	-98.16667	20040719	9999	9999	0	0	0

STATION	STATION_NAME	ELEVATION	LATITUDE	LONGITUDE	DATE	DAPR	MDPR	PRCP	SNOW	SNWD
GHCND:USC00416060	MORGAN MILL TX US	313.9	32.36667	-98.16667	20040720	9999	9999	0	0	0
GHCND:USC00416060	MORGAN MILL TX US	313.9	32.36667	-98.16667	20040721	9999	9999	0	0	0
GHCND:USC00416060	MORGAN MILL TX US	313.9	32.36667	-98.16667	20040722	9999	9999	0	0	0
GHCND:USC00416060	MORGAN MILL TX US	313.9	32.36667	-98.16667	20040723	9999	9999	58	0	0
GHCND:USC00416060	MORGAN MILL TX US	313.9	32.36667	-98.16667	20040724	9999	9999	0	0	0
GHCND:USC00416060	MORGAN MILL TX US	313.9	32.36667	-98.16667	20040725	9999	9999	0	0	0
GHCND:USC00416060	MORGAN MILL TX US	313.9	32.36667	-98.16667	20040726	9999	9999	0	0	0
GHCND:USC00416060	MORGAN MILL TX US	313.9	32.36667	-98.16667	20040727	9999	9999	0	0	0
GHCND:USC00416060	MORGAN MILL TX US	313.9	32.36667	-98.16667	20040728	9999	9999	0	0	0
GHCND:USC00416060	MORGAN MILL TX US	313.9	32.36667	-98.16667	20040729	9999	9999	538	0	0
GHCND:USC00416060	MORGAN MILL TX US	313.9	32.36667	-98.16667	20040730	9999	9999	36	0	0
GHCND:USC00416060	MORGAN MILL TX US	313.9	32.36667	-98.16667	20040731	9999	9999	109	0	0
GHCND:USC00416060	MORGAN MILL TX US	313.9	32.36667	-98.16667	20040809	9999	9999	660	9999	9999
GHCND:USC00416060	MORGAN MILL TX US	313.9	32.36667	-98.16667	20040819	9999	9999	132	9999	9999
GHCND:USC00416060	MORGAN MILL TX US	313.9	32.36667	-98.16667	20040820	9999	9999	264	9999	9999
GHCND:USC00416060	MORGAN MILL TX US	313.9	32.36667	-98.16667	20040821	9999	9999	13	9999	9999
GHCND:USC00416060	MORGAN MILL TX US	313.9	32.36667	-98.16667	20041001	9999	9999	0	0	0
GHCND:USC00416060	MORGAN MILL TX US	313.9	32.36667	-98.16667	20041002	9999	9999	0	0	0
GHCND:USC00416060	MORGAN MILL TX US	313.9	32.36667	-98.16667	20041003	9999	9999	0	0	0
GHCND:USC00416060	MORGAN MILL TX US	313.9	32.36667	-98.16667	20041004	9999	9999	9999	0	0
GHCND:USC00416060	MORGAN MILL TX US	313.9	32.36667	-98.16667	20041005	9999	9999	9999	0	0
GHCND:USC00416060	MORGAN MILL TX US	313.9	32.36667	-98.16667	20041006	9999	9999	0	0	0
GHCND:USC00416060	MORGAN MILL TX US	313.9	32.36667	-98.16667	20041007	9999	9999	0	0	0
GHCND:USC00416060	MORGAN MILL TX US	313.9	32.36667	-98.16667	20041008	9999	9999	0	0	0
GHCND:USC00416060	MORGAN MILL TX US	313.9	32.36667	-98.16667	20041009	9999	9999	3	0	0
GHCND:USC00416060	MORGAN MILL TX US	313.9	32.36667	-98.16667	20041010	9999	9999	0	0	0
GHCND:USC00416060	MORGAN MILL TX US	313.9	32.36667	-98.16667	20041011	9999	9999	43	0	0
GHCND:USC00416060	MORGAN MILL TX US	313.9	32.36667	-98.16667	20041012	9999	9999	0	0	0
GHCND:USC00416060	MORGAN MILL TX US	313.9	32.36667	-98.16667	20041013	9999	9999	0	0	0
GHCND:USC00416060	MORGAN MILL TX US	313.9	32.36667	-98.16667	20041014	9999	9999	0	0	0
GHCND:USC00416060	MORGAN MILL TX US	313.9	32.36667	-98.16667	20041015	9999	9999	0	0	0
GHCND:USC00416060	MORGAN MILL TX US	313.9	32.36667	-98.16667	20041016	9999	9999	0	0	0
GHCND:USC00416060	MORGAN MILL TX US	313.9	32.36667	-98.16667	20041017	9999	9999	0	0	0
GHCND:USC00416060	MORGAN MILL TX US	313.9	32.36667	-98.16667	20041018	9999	9999	0	0	0
GHCND:USC00416060	MORGAN MILL TX US	313.9	32.36667	-98.16667	20041019	9999	9999	0	0	0
GHCND:USC00416060	MORGAN MILL TX US	313.9	32.36667	-98.16667	20041020	9999	9999	0	0	0
GHCND:USC00416060	MORGAN MILL TX US	313.9	32.36667	-98.16667	20041021	9999	9999	0	0	0
GHCND:USC00416060	MORGAN MILL TX US	313.9	32.36667	-98.16667	20041022	9999	9999	0	0	0
GHCND:USC00416060	MORGAN MILL TX US	313.9	32.36667	-98.16667	20041023	9999	9999	119	0	0
GHCND:USC00416060	MORGAN MILL TX US	313.9	32.36667	-98.16667	20041024	9999	9999	0	0	0
GHCND:USC00416060	MORGAN MILL TX US	313.9	32.36667	-98.16667	20041025	9999	9999	5	0	0

STATION	STATION_NAME	ELEVATION	LATITUDE	LONGITUDE	DATE	DAPR	MDPR	PRCP	SNOW	SNWD
GHCND:USC00416060	MORGAN MILL TX US	313.9	32.36667	-98.16667	20041026	9999	9999	8	0	0
GHCND:USC00416060	MORGAN MILL TX US	313.9	32.36667	-98.16667	20041027	9999	9999	28	0	0
GHCND:USC00416060	MORGAN MILL TX US	313.9	32.36667	-98.16667	20041028	9999	9999	28	0	0
GHCND:USC00416060	MORGAN MILL TX US	313.9	32.36667	-98.16667	20041029	9999	9999	0	0	0
GHCND:USC00416060	MORGAN MILL TX US	313.9	32.36667	-98.16667	20041030	9999	9999	0	0	0
GHCND:USC00416060	MORGAN MILL TX US	313.9	32.36667	-98.16667	20041031	9999	9999	38	0	0
GHCND:USC00416060	MORGAN MILL TX US	313.9	32.36667	-98.16667	20041101	9999	9999	140	0	0
GHCND:USC00416060	MORGAN MILL TX US	313.9	32.36667	-98.16667	20041102	9999	9999	10	0	0
GHCND:USC00416060	MORGAN MILL TX US	313.9	32.36667	-98.16667	20041103	9999	9999	183	0	0
GHCND:USC00416060	MORGAN MILL TX US	313.9	32.36667	-98.16667	20041104	9999	9999	3	0	0
GHCND:USC00416060	MORGAN MILL TX US	313.9	32.36667	-98.16667	20041105	9999	9999	0	0	0
GHCND:USC00416060	MORGAN MILL TX US	313.9	32.36667	-98.16667	20041106	9999	9999	0	0	0
GHCND:USC00416060	MORGAN MILL TX US	313.9	32.36667	-98.16667	20041107	9999	9999	0	0	0
GHCND:USC00416060	MORGAN MILL TX US	313.9	32.36667	-98.16667	20041108	9999	9999	0	0	0
GHCND:USC00416060	MORGAN MILL TX US	313.9	32.36667	-98.16667	20041109	9999	9999	0	0	0
GHCND:USC00416060	MORGAN MILL TX US	313.9	32.36667	-98.16667	20041110	9999	9999	0	0	0
GHCND:USC00416060	MORGAN MILL TX US	313.9	32.36667	-98.16667	20041111	9999	9999	0	0	0
GHCND:USC00416060	MORGAN MILL TX US	313.9	32.36667	-98.16667	20041112	9999	9999	0	0	0
GHCND:USC00416060	MORGAN MILL TX US	313.9	32.36667	-98.16667	20041113	9999	9999	0	0	0
GHCND:USC00416060	MORGAN MILL TX US	313.9	32.36667	-98.16667	20041114	9999	9999	262	0	0
GHCND:USC00416060	MORGAN MILL TX US	313.9	32.36667	-98.16667	20041115	9999	9999	97	0	0
GHCND:USC00416060	MORGAN MILL TX US	313.9	32.36667	-98.16667	20041116	9999	9999	241	0	0
GHCND:USC00416060	MORGAN MILL TX US	313.9	32.36667	-98.16667	20041117	9999	9999	450	0	0
GHCND:USC00416060	MORGAN MILL TX US	313.9	32.36667	-98.16667	20041118	9999	9999	102	0	0
GHCND:USC00416060	MORGAN MILL TX US	313.9	32.36667	-98.16667	20041119	9999	9999	0	0	0
GHCND:USC00416060	MORGAN MILL TX US	313.9	32.36667	-98.16667	20041120	9999	9999	0	0	0
GHCND:USC00416060	MORGAN MILL TX US	313.9	32.36667	-98.16667	20041121	9999	9999	147	0	0
GHCND:USC00416060	MORGAN MILL TX US	313.9	32.36667	-98.16667	20041122	9999	9999	109	0	0
GHCND:USC00416060	MORGAN MILL TX US	313.9	32.36667	-98.16667	20041123	9999	9999	152	0	0
GHCND:USC00416060	MORGAN MILL TX US	313.9	32.36667	-98.16667	20041124	9999	9999	15	0	0
GHCND:USC00416060	MORGAN MILL TX US	313.9	32.36667	-98.16667	20041125	9999	9999	0	0	0
GHCND:USC00416060	MORGAN MILL TX US	313.9	32.36667	-98.16667	20041126	9999	9999	0	0	0
GHCND:USC00416060	MORGAN MILL TX US	313.9	32.36667	-98.16667	20041127	9999	9999	0	0	0
GHCND:USC00416060	MORGAN MILL TX US	313.9	32.36667	-98.16667	20041128	9999	9999	0	0	0
GHCND:USC00416060	MORGAN MILL TX US	313.9	32.36667	-98.16667	20041129	9999	9999	51	0	0
GHCND:USC00416060	MORGAN MILL TX US	313.9	32.36667	-98.16667	20041130	9999	9999	71	0	0
GHCND:USC00416060	MORGAN MILL TX US	313.9	32.36667	-98.16667	20041201	9999	9999	0	0	0
GHCND:USC00416060	MORGAN MILL TX US	313.9	32.36667	-98.16667	20041202	9999	9999	0	0	0
GHCND:USC00416060	MORGAN MILL TX US	313.9	32.36667	-98.16667	20041203	9999	9999	0	0	0
GHCND:USC00416060	MORGAN MILL TX US	313.9	32.36667	-98.16667	20041204	9999	9999	0	0	0
GHCND:USC00416060	MORGAN MILL TX US	313.9	32.36667	-98.16667	20041205	9999	9999	0	0	0

STATION	STATION_NAME	ELEVATION	LATITUDE	LONGITUDE	DATE	DAPR	MDPR	PRCP	SNOW	SNWD
GHCND:USC00416060	MORGAN MILL TX US	313.9	32.36667	-98.16667	20041206	9999	9999	0	0	0
GHCND:USC00416060	MORGAN MILL TX US	313.9	32.36667	-98.16667	20041207	9999	9999	53	0	0
GHCND:USC00416060	MORGAN MILL TX US	313.9	32.36667	-98.16667	20041208	9999	9999	0	0	0
GHCND:USC00416060	MORGAN MILL TX US	313.9	32.36667	-98.16667	20041209	9999	9999	0	0	0
GHCND:USC00416060	MORGAN MILL TX US	313.9	32.36667	-98.16667	20041210	9999	9999	0	0	0
GHCND:USC00416060	MORGAN MILL TX US	313.9	32.36667	-98.16667	20041211	9999	9999	0	0	0
GHCND:USC00416060	MORGAN MILL TX US	313.9	32.36667	-98.16667	20041212	9999	9999	0	0	0
GHCND:USC00416060	MORGAN MILL TX US	313.9	32.36667	-98.16667	20041213	9999	9999	0	0	0
GHCND:USC00416060	MORGAN MILL TX US	313.9	32.36667	-98.16667	20041214	9999	9999	0	0	0
GHCND:USC00416060	MORGAN MILL TX US	313.9	32.36667	-98.16667	20041215	9999	9999	0	0	0
GHCND:USC00416060	MORGAN MILL TX US	313.9	32.36667	-98.16667	20041216	9999	9999	0	0	0
GHCND:USC00416060	MORGAN MILL TX US	321.9	32.38417	-98.17028	20041217	9999	9999	0	0	0
GHCND:USC00416060	MORGAN MILL TX US	321.9	32.38417	-98.17028	20041218	9999	9999	0	0	0
GHCND:USC00416060	MORGAN MILL TX US	321.9	32.38417	-98.17028	20041219	9999	9999	0	0	0
GHCND:USC00416060	MORGAN MILL TX US	321.9	32.38417	-98.17028	20041220	9999	9999	0	0	0
GHCND:USC00416060	MORGAN MILL TX US	321.9	32.38417	-98.17028	20041221	9999	9999	0	0	0
GHCND:USC00416060	MORGAN MILL TX US	321.9	32.38417	-98.17028	20041222	9999	9999	9999	25	9999
GHCND:USC00416060	MORGAN MILL TX US	321.9	32.38417	-98.17028	20041223	9999	9999	9999	33	9999
GHCND:USC00416060	MORGAN MILL TX US	321.9	32.38417	-98.17028	20041224	9999	9999	0	0	9999
GHCND:USC00416060	MORGAN MILL TX US	321.9	32.38417	-98.17028	20041225	9999	9999	0	0	9999
GHCND:USC00416060	MORGAN MILL TX US	321.9	32.38417	-98.17028	20041226	9999	9999	0	0	0
GHCND:USC00416060	MORGAN MILL TX US	321.9	32.38417	-98.17028	20041227	9999	9999	0	0	0
GHCND:USC00416060	MORGAN MILL TX US	321.9	32.38417	-98.17028	20041228	9999	9999	0	0	0
GHCND:USC00416060	MORGAN MILL TX US	321.9	32.38417	-98.17028	20041229	9999	9999	0	0	0
GHCND:USC00416060	MORGAN MILL TX US	321.9	32.38417	-98.17028	20041230	9999	9999	0	0	0
GHCND:USC00416060	MORGAN MILL TX US	321.9	32.38417	-98.17028	20041231	9999	9999	0	0	0
GHCND:USC00416060	MORGAN MILL TX US	321.9	32.38417	-98.17028	20050101	9999	9999	0	0	0
GHCND:USC00416060	MORGAN MILL TX US	321.9	32.38417	-98.17028	20050102	9999	9999	5	0	0
GHCND:USC00416060	MORGAN MILL TX US	321.9	32.38417	-98.17028	20050103	9999	9999	53	0	0
GHCND:USC00416060	MORGAN MILL TX US	321.9	32.38417	-98.17028	20050104	9999	9999	3	0	0
GHCND:USC00416060	MORGAN MILL TX US	321.9	32.38417	-98.17028	20050105	9999	9999	53	0	0
GHCND:USC00416060	MORGAN MILL TX US	321.9	32.38417	-98.17028	20050106	9999	9999	15	0	0
GHCND:USC00416060	MORGAN MILL TX US	321.9	32.38417	-98.17028	20050107	9999	9999	0	0	0
GHCND:USC00416060	MORGAN MILL TX US	321.9	32.38417	-98.17028	20050108	9999	9999	0	0	0
GHCND:USC00416060	MORGAN MILL TX US	321.9	32.38417	-98.17028	20050109	9999	9999	0	0	0
GHCND:USC00416060	MORGAN MILL TX US	321.9	32.38417	-98.17028	20050110	9999	9999	0	0	0
GHCND:USC00416060	MORGAN MILL TX US	321.9	32.38417	-98.17028	20050111	9999	9999	3	0	0
GHCND:USC00416060	MORGAN MILL TX US	321.9	32.38417	-98.17028	20050112	9999	9999	0	0	0
GHCND:USC00416060	MORGAN MILL TX US	321.9	32.38417	-98.17028	20050113	9999	9999	0	0	0
GHCND:USC00416060	MORGAN MILL TX US	321.9	32.38417	-98.17028	20050114	9999	9999	0	0	0
GHCND:USC00416060	MORGAN MILL TX US	321.9	32.38417	-98.17028	20050115	9999	9999	0	0	0

STATION	STATION_NAME	ELEVATION	LATITUDE	LONGITUDE	DATE	DAPR	MDPR	PRCP	SNOW	SNWD
GHCND:USC00416060	MORGAN MILL TX US	321.9	32.38417	-98.17028	20050116	9999	9999	0	0	0
GHCND:USC00416060	MORGAN MILL TX US	321.9	32.38417	-98.17028	20050117	9999	9999	0	0	0
GHCND:USC00416060	MORGAN MILL TX US	321.9	32.38417	-98.17028	20050118	9999	9999	0	0	0
GHCND:USC00416060	MORGAN MILL TX US	321.9	32.38417	-98.17028	20050119	9999	9999	0	0	0
GHCND:USC00416060	MORGAN MILL TX US	321.9	32.38417	-98.17028	20050120	9999	9999	0	0	0
GHCND:USC00416060	MORGAN MILL TX US	321.9	32.38417	-98.17028	20050121	9999	9999	0	0	0
GHCND:USC00416060	MORGAN MILL TX US	321.9	32.38417	-98.17028	20050122	9999	9999	0	0	0
GHCND:USC00416060	MORGAN MILL TX US	321.9	32.38417	-98.17028	20050123	9999	9999	0	0	0
GHCND:USC00416060	MORGAN MILL TX US	321.9	32.38417	-98.17028	20050124	9999	9999	0	0	0
GHCND:USC00416060	MORGAN MILL TX US	321.9	32.38417	-98.17028	20050125	9999	9999	0	0	0
GHCND:USC00416060	MORGAN MILL TX US	321.9	32.38417	-98.17028	20050126	9999	9999	0	0	0
GHCND:USC00416060	MORGAN MILL TX US	321.9	32.38417	-98.17028	20050127	9999	9999	0	0	0
GHCND:USC00416060	MORGAN MILL TX US	321.9	32.38417	-98.17028	20050128	9999	9999	224	0	0
GHCND:USC00416060	MORGAN MILL TX US	321.9	32.38417	-98.17028	20050129	9999	9999	15	0	0
GHCND:USC00416060	MORGAN MILL TX US	321.9	32.38417	-98.17028	20050130	9999	9999	0	0	0
GHCND:USC00416060	MORGAN MILL TX US	321.9	32.38417	-98.17028	20050131	9999	9999	142	0	0
GHCND:USC00416060	MORGAN MILL TX US	321.9	32.38417	-98.17028	20050201	9999	9999	99	0	0
GHCND:USC00416060	MORGAN MILL TX US	321.9	32.38417	-98.17028	20050202	9999	9999	0	0	0
GHCND:USC00416060	MORGAN MILL TX US	321.9	32.38417	-98.17028	20050203	9999	9999	0	0	0
GHCND:USC00416060	MORGAN MILL TX US	321.9	32.38417	-98.17028	20050204	9999	9999	0	0	0
GHCND:USC00416060	MORGAN MILL TX US	321.9	32.38417	-98.17028	20050205	9999	9999	0	0	0
GHCND:USC00416060	MORGAN MILL TX US	321.9	32.38417	-98.17028	20050206	9999	9999	66	0	0
GHCND:USC00416060	MORGAN MILL TX US	321.9	32.38417	-98.17028	20050207	9999	9999	0	0	0
GHCND:USC00416060	MORGAN MILL TX US	321.9	32.38417	-98.17028	20050208	9999	9999	0	0	0
GHCND:USC00416060	MORGAN MILL TX US	321.9	32.38417	-98.17028	20050209	9999	9999	0	0	0
GHCND:USC00416060	MORGAN MILL TX US	321.9	32.38417	-98.17028	20050210	9999	9999	0	0	0
GHCND:USC00416060	MORGAN MILL TX US	321.9	32.38417	-98.17028	20050211	9999	9999	0	0	0
GHCND:USC00416060	MORGAN MILL TX US	321.9	32.38417	-98.17028	20050212	9999	9999	0	0	0
GHCND:USC00416060	MORGAN MILL TX US	321.9	32.38417	-98.17028	20050213	9999	9999	25	0	0
GHCND:USC00416060	MORGAN MILL TX US	321.9	32.38417	-98.17028	20050214	9999	9999	0	0	0
GHCND:USC00416060	MORGAN MILL TX US	321.9	32.38417	-98.17028	20050215	9999	9999	0	0	0
GHCND:USC00416060	MORGAN MILL TX US	321.9	32.38417	-98.17028	20050216	9999	9999	0	0	0
GHCND:USC00416060	MORGAN MILL TX US	321.9	32.38417	-98.17028	20050217	9999	9999	0	0	0
GHCND:USC00416060	MORGAN MILL TX US	321.9	32.38417	-98.17028	20050218	9999	9999	0	0	0
GHCND:USC00416060	MORGAN MILL TX US	321.9	32.38417	-98.17028	20050219	9999	9999	0	0	0
GHCND:USC00416060	MORGAN MILL TX US	321.9	32.38417	-98.17028	20050220	9999	9999	0	0	0
GHCND:USC00416060	MORGAN MILL TX US	321.9	32.38417	-98.17028	20050221	9999	9999	0	0	0
GHCND:USC00416060	MORGAN MILL TX US	321.9	32.38417	-98.17028	20050222	9999	9999	0	0	0
GHCND:USC00416060	MORGAN MILL TX US	321.9	32.38417	-98.17028	20050223	9999	9999	127	0	0
GHCND:USC00416060	MORGAN MILL TX US	321.9	32.38417	-98.17028	20050224	9999	9999	51	0	0
GHCND:USC00416060	MORGAN MILL TX US	321.9	32.38417	-98.17028	20050225	9999	9999	0	0	0



STATION	STATION_NAME	ELEVATION	LATITUDE	LONGITUDE	DATE	DAPR	MDPR	PRCP	SNOW	SNWD
GHCND:USC00416060	MORGAN MILL TX US	321.9	32.38417	-98.17028	20050226	9999	9999	0	0	0
GHCND:USC00416060	MORGAN MILL TX US	321.9	32.38417	-98.17028	20050227	9999	9999	175	0	0
GHCND:USC00416060	MORGAN MILL TX US	321.9	32.38417	-98.17028	20050228	9999	9999	0	0	0
GHCND:USC00416060	MORGAN MILL TX US	321.9	32.38417	-98.17028	20050301	9999	9999	23	0	0
GHCND:USC00416060	MORGAN MILL TX US	321.9	32.38417	-98.17028	20050302	9999	9999	23	0	0
GHCND:USC00416060	MORGAN MILL TX US	321.9	32.38417	-98.17028	20050303	9999	9999	0	0	0
GHCND:USC00416060	MORGAN MILL TX US	321.9	32.38417	-98.17028	20050304	9999	9999	28	0	0
GHCND:USC00416060	MORGAN MILL TX US	321.9	32.38417	-98.17028	20050305	9999	9999	0	0	0
GHCND:USC00416060	MORGAN MILL TX US	321.9	32.38417	-98.17028	20050306	9999	9999	0	0	0
GHCND:USC00416060	MORGAN MILL TX US	321.9	32.38417	-98.17028	20050307	9999	9999	28	0	0
GHCND:USC00416060	MORGAN MILL TX US	321.9	32.38417	-98.17028	20050308	9999	9999	0	0	0
GHCND:USC00416060	MORGAN MILL TX US	321.9	32.38417	-98.17028	20050309	9999	9999	0	0	0
GHCND:USC00416060	MORGAN MILL TX US	321.9	32.38417	-98.17028	20050310	9999	9999	0	0	0
GHCND:USC00416060	MORGAN MILL TX US	321.9	32.38417	-98.17028	20050311	9999	9999	0	0	0
GHCND:USC00416060	MORGAN MILL TX US	321.9	32.38417	-98.17028	20050312	9999	9999	0	0	0
GHCND:USC00416060	MORGAN MILL TX US	321.9	32.38417	-98.17028	20050313	9999	9999	0	0	0
GHCND:USC00416060	MORGAN MILL TX US	321.9	32.38417	-98.17028	20050314	9999	9999	0	0	0
GHCND:USC00416060	MORGAN MILL TX US	321.9	32.38417	-98.17028	20050315	9999	9999	0	0	0
GHCND:USC00416060	MORGAN MILL TX US	321.9	32.38417	-98.17028	20050316	9999	9999	0	0	0
GHCND:USC00416060	MORGAN MILL TX US	321.9	32.38417	-98.17028	20050317	9999	9999	0	0	0
GHCND:USC00416060	MORGAN MILL TX US	321.9	32.38417	-98.17028	20050318	9999	9999	0	0	0
GHCND:USC00416060	MORGAN MILL TX US	321.9	32.38417	-98.17028	20050319	9999	9999	0	0	0
GHCND:USC00416060	MORGAN MILL TX US	321.9	32.38417	-98.17028	20050320	9999	9999	0	0	0
GHCND:USC00416060	MORGAN MILL TX US	321.9	32.38417	-98.17028	20050321	9999	9999	58	0	0
GHCND:USC00416060	MORGAN MILL TX US	321.9	32.38417	-98.17028	20050322	9999	9999	0	0	0
GHCND:USC00416060	MORGAN MILL TX US	321.9	32.38417	-98.17028	20050323	9999	9999	0	0	0
GHCND:USC00416060	MORGAN MILL TX US	321.9	32.38417	-98.17028	20050324	9999	9999	0	0	0
GHCND:USC00416060	MORGAN MILL TX US	321.9	32.38417	-98.17028	20050325	9999	9999	0	0	0
GHCND:USC00416060	MORGAN MILL TX US	321.9	32.38417	-98.17028	20050326	9999	9999	279	0	0
GHCND:USC00416060	MORGAN MILL TX US	321.9	32.38417	-98.17028	20050327	9999	9999	201	0	0
GHCND:USC00416060	MORGAN MILL TX US	321.9	32.38417	-98.17028	20050328	9999	9999	0	0	0
GHCND:USC00416060	MORGAN MILL TX US	321.9	32.38417	-98.17028	20050329	9999	9999	0	0	0
GHCND:USC00416060	MORGAN MILL TX US	321.9	32.38417	-98.17028	20050330	9999	9999	0	0	0
GHCND:USC00416060	MORGAN MILL TX US	321.9	32.38417	-98.17028	20050331	9999	9999	0	0	0
GHCND:USC00416060	MORGAN MILL TX US	321.9	32.38417	-98.17028	20050401	9999	9999	0	0	0
GHCND:USC00416060	MORGAN MILL TX US	321.9	32.38417	-98.17028	20050402	9999	9999	0	0	0
GHCND:USC00416060	MORGAN MILL TX US	321.9	32.38417	-98.17028	20050403	9999	9999	0	0	0
GHCND:USC00416060	MORGAN MILL TX US	321.9	32.38417	-98.17028	20050404	9999	9999	0	0	0
GHCND:USC00416060	MORGAN MILL TX US	321.9	32.38417	-98.17028	20050405	9999	9999	0	0	0
GHCND:USC00416060	MORGAN MILL TX US	321.9	32.38417	-98.17028	20050406	9999	9999	0	0	0
GHCND:USC00416060	MORGAN MILL TX US	321.9	32.38417	-98.17028	20050407	9999	9999	0	0	0



STATION	STATION_NAME	ELEVATION	LATITUDE	LONGITUDE	DATE	DAPR	MDPR	PRCP	SNOW	SNWD
GHCND:USC00416060	MORGAN MILL TX US	321.9	32.38417	-98.17028	20050519	9999	9999	0	0	0
GHCND:USC00416060	MORGAN MILL TX US	321.9	32.38417	-98.17028	20050520	9999	9999	0	0	0
GHCND:USC00416060	MORGAN MILL TX US	321.9	32.38417	-98.17028	20050521	9999	9999	0	0	0
GHCND:USC00416060	MORGAN MILL TX US	321.9	32.38417	-98.17028	20050522	9999	9999	0	0	0
GHCND:USC00416060	MORGAN MILL TX US	321.9	32.38417	-98.17028	20050523	9999	9999	0	0	0
GHCND:USC00416060	MORGAN MILL TX US	321.9	32.38417	-98.17028	20050524	9999	9999	0	0	0
GHCND:USC00416060	MORGAN MILL TX US	321.9	32.38417	-98.17028	20050525	9999	9999	0	0	0
GHCND:USC00416060	MORGAN MILL TX US	321.9	32.38417	-98.17028	20050526	9999	9999	0	0	0
GHCND:USC00416060	MORGAN MILL TX US	321.9	32.38417	-98.17028	20050527	9999	9999	157	0	0
GHCND:USC00416060	MORGAN MILL TX US	321.9	32.38417	-98.17028	20050528	9999	9999	28	0	0
GHCND:USC00416060	MORGAN MILL TX US	321.9	32.38417	-98.17028	20050529	9999	9999	224	0	0
GHCND:USC00416060	MORGAN MILL TX US	321.9	32.38417	-98.17028	20050530	9999	9999	0	0	0
GHCND:USC00416060	MORGAN MILL TX US	321.9	32.38417	-98.17028	20050531	9999	9999	66	0	0
GHCND:USC00416060	MORGAN MILL TX US	321.9	32.38417	-98.17028	20050601	9999	9999	127	0	0
GHCND:USC00416060	MORGAN MILL TX US	321.9	32.38417	-98.17028	20050602	9999	9999	0	0	0
GHCND:USC00416060	MORGAN MILL TX US	321.9	32.38417	-98.17028	20050603	9999	9999	0	0	0
GHCND:USC00416060	MORGAN MILL TX US	321.9	32.38417	-98.17028	20050604	9999	9999	28	0	0
GHCND:USC00416060	MORGAN MILL TX US	321.9	32.38417	-98.17028	20050605	9999	9999	0	0	0
GHCND:USC00416060	MORGAN MILL TX US	321.9	32.38417	-98.17028	20050606	9999	9999	0	0	0
GHCND:USC00416060	MORGAN MILL TX US	321.9	32.38417	-98.17028	20050607	9999	9999	0	0	0
GHCND:USC00416060	MORGAN MILL TX US	321.9	32.38417	-98.17028	20050608	9999	9999	0	0	0
GHCND:USC00416060	MORGAN MILL TX US	321.9	32.38417	-98.17028	20050609	9999	9999	0	0	0
GHCND:USC00416060	MORGAN MILL TX US	321.9	32.38417	-98.17028	20050610	9999	9999	0	0	0
GHCND:USC00416060	MORGAN MILL TX US	321.9	32.38417	-98.17028	20050611	9999	9999	0	0	0
GHCND:USC00416060	MORGAN MILL TX US	321.9	32.38417	-98.17028	20050612	9999	9999	0	0	0
GHCND:USC00416060	MORGAN MILL TX US	321.9	32.38417	-98.17028	20050613	9999	9999	0	0	0
GHCND:USC00416060	MORGAN MILL TX US	321.9	32.38417	-98.17028	20050614	9999	9999	51	0	0
GHCND:USC00416060	MORGAN MILL TX US	321.9	32.38417	-98.17028	20050615	9999	9999	0	0	0
GHCND:USC00416060	MORGAN MILL TX US	321.9	32.38417	-98.17028	20050616	9999	9999	0	0	0
GHCND:USC00416060	MORGAN MILL TX US	321.9	32.38417	-98.17028	20050617	9999	9999	0	0	0
GHCND:USC00416060	MORGAN MILL TX US	321.9	32.38417	-98.17028	20050618	9999	9999	0	0	0
GHCND:USC00416060	MORGAN MILL TX US	321.9	32.38417	-98.17028	20050619	9999	9999	0	0	0
GHCND:USC00416060	MORGAN MILL TX US	321.9	32.38417	-98.17028	20050620	9999	9999	0	0	0
GHCND:USC00416060	MORGAN MILL TX US	321.9	32.38417	-98.17028	20050621	9999	9999	0	0	0
GHCND:USC00416060	MORGAN MILL TX US	321.9	32.38417	-98.17028	20050622	9999	9999	0	0	0
GHCND:USC00416060	MORGAN MILL TX US	321.9	32.38417	-98.17028	20050623	9999	9999	0	0	0
GHCND:USC00416060	MORGAN MILL TX US	321.9	32.38417	-98.17028	20050624	9999	9999	0	0	0
GHCND:USC00416060	MORGAN MILL TX US	321.9	32.38417	-98.17028	20050625	9999	9999	0	0	0
GHCND:USC00416060	MORGAN MILL TX US	321.9	32.38417	-98.17028	20050626	9999	9999	0	0	0
GHCND:USC00416060	MORGAN MILL TX US	321.9	32.38417	-98.17028	20050627	9999	9999	0	0	0
GHCND:USC00416060	MORGAN MILL TX US	321.9	32.38417	-98.17028	20050628	9999	9999	0	0	0



STATION	STATION_NAME	ELEVATION	LATITUDE	LONGITUDE	DATE	DAPR	MDPR	PRCP	SNOW	SNWD
GHCND:USC00416060	MORGAN MILL TX US	321.9	32.38417	-98.17028	20050809	9999	9999	71	0	0
GHCND:USC00416060	MORGAN MILL TX US	321.9	32.38417	-98.17028	20050810	9999	9999	18	0	0
GHCND:USC00416060	MORGAN MILL TX US	321.9	32.38417	-98.17028	20050811	9999	9999	0	0	0
GHCND:USC00416060	MORGAN MILL TX US	321.9	32.38417	-98.17028	20050812	9999	9999	0	0	0
GHCND:USC00416060	MORGAN MILL TX US	321.9	32.38417	-98.17028	20050813	9999	9999	0	0	0
GHCND:USC00416060	MORGAN MILL TX US	321.9	32.38417	-98.17028	20050814	9999	9999	28	0	0
GHCND:USC00416060	MORGAN MILL TX US	321.9	32.38417	-98.17028	20050815	9999	9999	36	0	0
GHCND:USC00416060	MORGAN MILL TX US	321.9	32.38417	-98.17028	20050816	9999	9999	33	0	0
GHCND:USC00416060	MORGAN MILL TX US	321.9	32.38417	-98.17028	20050817	9999	9999	140	0	0
GHCND:USC00416060	MORGAN MILL TX US	321.9	32.38417	-98.17028	20050818	9999	9999	0	0	0
GHCND:USC00416060	MORGAN MILL TX US	321.9	32.38417	-98.17028	20050819	9999	9999	0	0	0
GHCND:USC00416060	MORGAN MILL TX US	321.9	32.38417	-98.17028	20050820	9999	9999	0	0	0
GHCND:USC00416060	MORGAN MILL TX US	321.9	32.38417	-98.17028	20050821	9999	9999	0	0	0
GHCND:USC00416060	MORGAN MILL TX US	321.9	32.38417	-98.17028	20050822	9999	9999	0	0	0
GHCND:USC00416060	MORGAN MILL TX US	321.9	32.38417	-98.17028	20050823	9999	9999	0	0	0
GHCND:USC00416060	MORGAN MILL TX US	321.9	32.38417	-98.17028	20050824	9999	9999	0	0	0
GHCND:USC00416060	MORGAN MILL TX US	321.9	32.38417	-98.17028	20050825	9999	9999	0	0	0
GHCND:USC00416060	MORGAN MILL TX US	321.9	32.38417	-98.17028	20050826	9999	9999	0	0	0
GHCND:USC00416060	MORGAN MILL TX US	321.9	32.38417	-98.17028	20050827	9999	9999	0	0	0
GHCND:USC00416060	MORGAN MILL TX US	321.9	32.38417	-98.17028	20050828	9999	9999	38	0	0
GHCND:USC00416060	MORGAN MILL TX US	321.9	32.38417	-98.17028	20050829	9999	9999	0	0	0
GHCND:USC00416060	MORGAN MILL TX US	321.9	32.38417	-98.17028	20050830	9999	9999	0	0	0
GHCND:USC00416060	MORGAN MILL TX US	321.9	32.38417	-98.17028	20050831	9999	9999	0	0	0
GHCND:USC00416060	MORGAN MILL TX US	321.9	32.38417	-98.17028	20050901	9999	9999	0	0	0
GHCND:USC00416060	MORGAN MILL TX US	321.9	32.38417	-98.17028	20050902	9999	9999	0	0	0
GHCND:USC00416060	MORGAN MILL TX US	321.9	32.38417	-98.17028	20050903	9999	9999	0	0	0
GHCND:USC00416060	MORGAN MILL TX US	321.9	32.38417	-98.17028	20050904	9999	9999	0	0	0
GHCND:USC00416060	MORGAN MILL TX US	321.9	32.38417	-98.17028	20050905	9999	9999	0	0	0
GHCND:USC00416060	MORGAN MILL TX US	321.9	32.38417	-98.17028	20050906	9999	9999	0	0	0
GHCND:USC00416060	MORGAN MILL TX US	321.9	32.38417	-98.17028	20050907	9999	9999	0	0	0
GHCND:USC00416060	MORGAN MILL TX US	321.9	32.38417	-98.17028	20050908	9999	9999	0	0	0
GHCND:USC00416060	MORGAN MILL TX US	321.9	32.38417	-98.17028	20050909	9999	9999	0	0	0
GHCND:USC00416060	MORGAN MILL TX US	321.9	32.38417	-98.17028	20050910	9999	9999	0	0	0
GHCND:USC00416060	MORGAN MILL TX US	321.9	32.38417	-98.17028	20050911	9999	9999	0	0	0
GHCND:USC00416060	MORGAN MILL TX US	321.9	32.38417	-98.17028	20050912	9999	9999	0	0	0
GHCND:USC00416060	MORGAN MILL TX US	321.9	32.38417	-98.17028	20050913	9999	9999	0	0	0
GHCND:USC00416060	MORGAN MILL TX US	321.9	32.38417	-98.17028	20050914	9999	9999	0	0	0
GHCND:USC00416060	MORGAN MILL TX US	321.9	32.38417	-98.17028	20050915	9999	9999	0	0	0
GHCND:USC00416060	MORGAN MILL TX US	321.9	32.38417	-98.17028	20050916	9999	9999	221	0	0
GHCND:USC00416060	MORGAN MILL TX US	321.9	32.38417	-98.17028	20050917	9999	9999	10	0	0
GHCND:USC00416060	MORGAN MILL TX US	321.9	32.38417	-98.17028	20050918	9999	9999	0	0	0









STATION	STATION_NAME	ELEVATION	LATITUDE	LONGITUDE	DATE	DAPR	MDPR	PRCP	SNOW	SNWD
GHCND:USC00416060	MORGAN MILL TX US	321.9	32.38417	-98.17028	20060120	9999	9999	0	0	0
GHCND:USC00416060	MORGAN MILL TX US	321.9	32.38417	-98.17028	20060121	9999	9999	0	0	0
GHCND:USC00416060	MORGAN MILL TX US	321.9	32.38417	-98.17028	20060122	9999	9999	61	0	0
GHCND:USC00416060	MORGAN MILL TX US	321.9	32.38417	-98.17028	20060123	9999	9999	274	0	0
GHCND:USC00416060	MORGAN MILL TX US	321.9	32.38417	-98.17028	20060124	9999	9999	0	0	0
GHCND:USC00416060	MORGAN MILL TX US	321.9	32.38417	-98.17028	20060125	9999	9999	0	0	0
GHCND:USC00416060	MORGAN MILL TX US	321.9	32.38417	-98.17028	20060126	9999	9999	0	0	0
GHCND:USC00416060	MORGAN MILL TX US	321.9	32.38417	-98.17028	20060127	9999	9999	0	0	0
GHCND:USC00416060	MORGAN MILL TX US	321.9	32.38417	-98.17028	20060128	9999	9999	124	0	0
GHCND:USC00416060	MORGAN MILL TX US	321.9	32.38417	-98.17028	20060129	9999	9999	0	0	0
GHCND:USC00416060	MORGAN MILL TX US	321.9	32.38417	-98.17028	20060130	9999	9999	0	0	0
GHCND:USC00416060	MORGAN MILL TX US	321.9	32.38417	-98.17028	20060131	9999	9999	0	0	0
GHCND:USC00416060	MORGAN MILL TX US	321.9	32.38417	-98.17028	20060201	9999	9999	0	0	0
GHCND:USC00416060	MORGAN MILL TX US	321.9	32.38417	-98.17028	20060202	9999	9999	0	0	0
GHCND:USC00416060	MORGAN MILL TX US	321.9	32.38417	-98.17028	20060203	9999	9999	0	0	0
GHCND:USC00416060	MORGAN MILL TX US	321.9	32.38417	-98.17028	20060204	9999	9999	8	0	0
GHCND:USC00416060	MORGAN MILL TX US	321.9	32.38417	-98.17028	20060205	9999	9999	0	0	0
GHCND:USC00416060	MORGAN MILL TX US	321.9	32.38417	-98.17028	20060206	9999	9999	0	0	0
GHCND:USC00416060	MORGAN MILL TX US	321.9	32.38417	-98.17028	20060207	9999	9999	0	0	0
GHCND:USC00416060	MORGAN MILL TX US	321.9	32.38417	-98.17028	20060208	9999	9999	0	0	0
GHCND:USC00416060	MORGAN MILL TX US	321.9	32.38417	-98.17028	20060209	9999	9999	0	0	0
GHCND:USC00416060	MORGAN MILL TX US	321.9	32.38417	-98.17028	20060210	9999	9999	0	0	0
GHCND:USC00416060	MORGAN MILL TX US	321.9	32.38417	-98.17028	20060211	9999	9999	10	0	0
GHCND:USC00416060	MORGAN MILL TX US	321.9	32.38417	-98.17028	20060212	9999	9999	0	0	0
GHCND:USC00416060	MORGAN MILL TX US	321.9	32.38417	-98.17028	20060213	9999	9999	0	0	0
GHCND:USC00416060	MORGAN MILL TX US	321.9	32.38417	-98.17028	20060214	9999	9999	0	0	0
GHCND:USC00416060	MORGAN MILL TX US	321.9	32.38417	-98.17028	20060215	9999	9999	0	0	0
GHCND:USC00416060	MORGAN MILL TX US	321.9	32.38417	-98.17028	20060216	9999	9999	0	0	0
GHCND:USC00416060	MORGAN MILL TX US	321.9	32.38417	-98.17028	20060217	9999	9999	0	0	0
GHCND:USC00416060	MORGAN MILL TX US	321.9	32.38417	-98.17028	20060218	9999	9999	0	0	0
GHCND:USC00416060	MORGAN MILL TX US	321.9	32.38417	-98.17028	20060219	9999	9999	0	0	0
GHCND:USC00416060	MORGAN MILL TX US	321.9	32.38417	-98.17028	20060220	9999	9999	3	0	0
GHCND:USC00416060	MORGAN MILL TX US	321.9	32.38417	-98.17028	20060221	9999	9999	3	0	0
GHCND:USC00416060	MORGAN MILL TX US	321.9	32.38417	-98.17028	20060222	9999	9999	3	0	0
GHCND:USC00416060	MORGAN MILL TX US	321.9	32.38417	-98.17028	20060223	9999	9999	0	0	0
GHCND:USC00416060	MORGAN MILL TX US	321.9	32.38417	-98.17028	20060224	9999	9999	0	0	0
GHCND:USC00416060	MORGAN MILL TX US	321.9	32.38417	-98.17028	20060225	9999	9999	638	0	0
GHCND:USC00416060	MORGAN MILL TX US	321.9	32.38417	-98.17028	20060226	9999	9999	36	0	0
GHCND:USC00416060	MORGAN MILL TX US	321.9	32.38417	-98.17028	20060227	9999	9999	0	0	0
GHCND:USC00416060	MORGAN MILL TX US	321.9	32.38417	-98.17028	20060228	9999	9999	0	0	0
GHCND:USC00416060	MORGAN MILL TX US	321.9	32.38417	-98.17028	20060301	9999	9999	0	0	0

STATION	STATION_NAME	ELEVATION	LATITUDE	LONGITUDE	DATE	DAPR	MDPR	PRCP	SNOW	SNWD
GHCND:USC00416060	MORGAN MILL TX US	321.9	32.38417	-98.17028	20060302	9999	9999	0	0	0
GHCND:USC00416060	MORGAN MILL TX US	321.9	32.38417	-98.17028	20060303	9999	9999	0	0	0
GHCND:USC00416060	MORGAN MILL TX US	321.9	32.38417	-98.17028	20060304	9999	9999	0	0	0
GHCND:USC00416060	MORGAN MILL TX US	321.9	32.38417	-98.17028	20060305	9999	9999	0	0	0
GHCND:USC00416060	MORGAN MILL TX US	321.9	32.38417	-98.17028	20060306	9999	9999	0	0	0
GHCND:USC00416060	MORGAN MILL TX US	321.9	32.38417	-98.17028	20060307	9999	9999	0	0	0
GHCND:USC00416060	MORGAN MILL TX US	321.9	32.38417	-98.17028	20060308	9999	9999	0	0	0
GHCND:USC00416060	MORGAN MILL TX US	321.9	32.38417	-98.17028	20060309	9999	9999	0	0	0
GHCND:USC00416060	MORGAN MILL TX US	321.9	32.38417	-98.17028	20060310	9999	9999	0	0	0
GHCND:USC00416060	MORGAN MILL TX US	321.9	32.38417	-98.17028	20060311	9999	9999	0	0	0
GHCND:USC00416060	MORGAN MILL TX US	321.9	32.38417	-98.17028	20060312	9999	9999	0	0	0
GHCND:USC00416060	MORGAN MILL TX US	321.9	32.38417	-98.17028	20060313	9999	9999	0	0	0
GHCND:USC00416060	MORGAN MILL TX US	321.9	32.38417	-98.17028	20060314	9999	9999	0	0	0
GHCND:USC00416060	MORGAN MILL TX US	321.9	32.38417	-98.17028	20060315	9999	9999	0	0	0
GHCND:USC00416060	MORGAN MILL TX US	321.9	32.38417	-98.17028	20060316	9999	9999	0	0	0
GHCND:USC00416060	MORGAN MILL TX US	321.9	32.38417	-98.17028	20060317	9999	9999	0	0	0
GHCND:USC00416060	MORGAN MILL TX US	321.9	32.38417	-98.17028	20060318	9999	9999	0	0	0
GHCND:USC00416060	MORGAN MILL TX US	321.9	32.38417	-98.17028	20060319	9999	9999	1021	0	0
GHCND:USC00416060	MORGAN MILL TX US	321.9	32.38417	-98.17028	20060320	9999	9999	335	0	0
GHCND:USC00416060	MORGAN MILL TX US	321.9	32.38417	-98.17028	20060321	9999	9999	0	0	0
GHCND:USC00416060	MORGAN MILL TX US	321.9	32.38417	-98.17028	20060322	9999	9999	0	0	0
GHCND:USC00416060	MORGAN MILL TX US	321.9	32.38417	-98.17028	20060323	9999	9999	25	0	0
GHCND:USC00416060	MORGAN MILL TX US	321.9	32.38417	-98.17028	20060324	9999	9999	0	0	0
GHCND:USC00416060	MORGAN MILL TX US	321.9	32.38417	-98.17028	20060325	9999	9999	0	0	0
GHCND:USC00416060	MORGAN MILL TX US	321.9	32.38417	-98.17028	20060326	9999	9999	0	0	0
GHCND:USC00416060	MORGAN MILL TX US	321.9	32.38417	-98.17028	20060327	9999	9999	0	0	0
GHCND:USC00416060	MORGAN MILL TX US	321.9	32.38417	-98.17028	20060328	9999	9999	0	0	0
GHCND:USC00416060	MORGAN MILL TX US	321.9	32.38417	-98.17028	20060329	9999	9999	74	0	0
GHCND:USC00416060	MORGAN MILL TX US	321.9	32.38417	-98.17028	20060330	9999	9999	0	0	0
GHCND:USC00416060	MORGAN MILL TX US	321.9	32.38417	-98.17028	20060331	9999	9999	0	0	0
GHCND:USC00416060	MORGAN MILL TX US	321.9	32.38417	-98.17028	20060420	9999	9999	239	9999	9999
GHCND:USC00416060	MORGAN MILL TX US	321.9	32.38417	-98.17028	20060421	9999	9999	122	9999	9999
GHCND:USC00416060	MORGAN MILL TX US	321.9	32.38417	-98.17028	20060427	9999	9999	25	9999	9999
GHCND:USC00416060	MORGAN MILL TX US	321.9	32.38417	-98.17028	20060429	9999	9999	307	9999	9999
GHCND:USC00416060	MORGAN MILL TX US	321.9	32.38417	-98.17028	20060501	9999	9999	0	0	9999
GHCND:USC00416060	MORGAN MILL TX US	321.9	32.38417	-98.17028	20060502	9999	9999	53	0	0
GHCND:USC00416060	MORGAN MILL TX US	321.9	32.38417	-98.17028	20060503	9999	9999	241	0	0
GHCND:USC00416060	MORGAN MILL TX US	321.9	32.38417	-98.17028	20060504	9999	9999	152	0	0
GHCND:USC00416060	MORGAN MILL TX US	321.9	32.38417	-98.17028	20060505	9999	9999	191	0	0
GHCND:USC00416060	MORGAN MILL TX US	321.9	32.38417	-98.17028	20060506	9999	9999	208	0	0
GHCND:USC00416060	MORGAN MILL TX US	321.9	32.38417	-98.17028	20060507	9999	9999	0	0	0



STATION	STATION_NAME	ELEVATION	LATITUDE	LONGITUDE	DATE	DAPR	MDPR	PRCP	SNOW	SNWD
GHCND:USC00416060	MORGAN MILL TX US	321.9	32.38417	-98.17028	20060618	9999	9999	401	0	0
GHCND:USC00416060	MORGAN MILL TX US	321.9	32.38417	-98.17028	20060619	9999	9999	0	0	0
GHCND:USC00416060	MORGAN MILL TX US	321.9	32.38417	-98.17028	20060620	9999	9999	0	0	0
GHCND:USC00416060	MORGAN MILL TX US	321.9	32.38417	-98.17028	20060621	9999	9999	13	0	0
GHCND:USC00416060	MORGAN MILL TX US	321.9	32.38417	-98.17028	20060622	9999	9999	0	0	0
GHCND:USC00416060	MORGAN MILL TX US	321.9	32.38417	-98.17028	20060623	9999	9999	0	0	0
GHCND:USC00416060	MORGAN MILL TX US	321.9	32.38417	-98.17028	20060624	9999	9999	876	0	0
GHCND:USC00416060	MORGAN MILL TX US	321.9	32.38417	-98.17028	20060625	9999	9999	0	0	0
GHCND:USC00416060	MORGAN MILL TX US	321.9	32.38417	-98.17028	20060626	9999	9999	0	0	0
GHCND:USC00416060	MORGAN MILL TX US	321.9	32.38417	-98.17028	20060627	9999	9999	0	0	0
GHCND:USC00416060	MORGAN MILL TX US	321.9	32.38417	-98.17028	20060628	9999	9999	0	0	0
GHCND:USC00416060	MORGAN MILL TX US	321.9	32.38417	-98.17028	20060629	9999	9999	0	0	0
GHCND:USC00416060	MORGAN MILL TX US	321.9	32.38417	-98.17028	20060630	9999	9999	0	0	0
GHCND:USC00416060	MORGAN MILL TX US	321.9	32.38417	-98.17028	20060701	9999	9999	0	0	0
GHCND:USC00416060	MORGAN MILL TX US	321.9	32.38417	-98.17028	20060702	9999	9999	0	0	0
GHCND:USC00416060	MORGAN MILL TX US	321.9	32.38417	-98.17028	20060703	9999	9999	0	0	0
GHCND:USC00416060	MORGAN MILL TX US	321.9	32.38417	-98.17028	20060704	9999	9999	0	0	0
GHCND:USC00416060	MORGAN MILL TX US	321.9	32.38417	-98.17028	20060705	9999	9999	0	0	0
GHCND:USC00416060	MORGAN MILL TX US	321.9	32.38417	-98.17028	20060706	9999	9999	25	0	0
GHCND:USC00416060	MORGAN MILL TX US	321.9	32.38417	-98.17028	20060707	9999	9999	0	0	0
GHCND:USC00416060	MORGAN MILL TX US	321.9	32.38417	-98.17028	20060708	9999	9999	0	0	0
GHCND:USC00416060	MORGAN MILL TX US	321.9	32.38417	-98.17028	20060709	9999	9999	0	0	0
GHCND:USC00416060	MORGAN MILL TX US	321.9	32.38417	-98.17028	20060710	9999	9999	0	0	0
GHCND:USC00416060	MORGAN MILL TX US	321.9	32.38417	-98.17028	20060711	9999	9999	0	0	0
GHCND:USC00416060	MORGAN MILL TX US	321.9	32.38417	-98.17028	20060712	9999	9999	0	0	0
GHCND:USC00416060	MORGAN MILL TX US	321.9	32.38417	-98.17028	20060713	9999	9999	0	0	0
GHCND:USC00416060	MORGAN MILL TX US	321.9	32.38417	-98.17028	20060714	9999	9999	0	0	0
GHCND:USC00416060	MORGAN MILL TX US	321.9	32.38417	-98.17028	20060715	9999	9999	0	0	0
GHCND:USC00416060	MORGAN MILL TX US	321.9	32.38417	-98.17028	20060716	9999	9999	0	0	0
GHCND:USC00416060	MORGAN MILL TX US	321.9	32.38417	-98.17028	20060717	9999	9999	0	0	0
GHCND:USC00416060	MORGAN MILL TX US	321.9	32.38417	-98.17028	20060718	9999	9999	0	0	0
GHCND:USC00416060	MORGAN MILL TX US	321.9	32.38417	-98.17028	20060719	9999	9999	0	0	0
GHCND:USC00416060	MORGAN MILL TX US	321.9	32.38417	-98.17028	20060720	9999	9999	0	0	0
GHCND:USC00416060	MORGAN MILL TX US	321.9	32.38417	-98.17028	20060721	9999	9999	0	0	0
GHCND:USC00416060	MORGAN MILL TX US	321.9	32.38417	-98.17028	20060722	9999	9999	0	0	0
GHCND:USC00416060	MORGAN MILL TX US	321.9	32.38417	-98.17028	20060723	9999	9999	20	0	0
GHCND:USC00416060	MORGAN MILL TX US	321.9	32.38417	-98.17028	20060724	9999	9999	0	0	0
GHCND:USC00416060	MORGAN MILL TX US	321.9	32.38417	-98.17028	20060725	9999	9999	0	0	0
GHCND:USC00416060	MORGAN MILL TX US	321.9	32.38417	-98.17028	20060726	9999	9999	0	0	0
GHCND:USC00416060	MORGAN MILL TX US	321.9	32.38417	-98.17028	20060727	9999	9999	0	0	0
GHCND:USC00416060	MORGAN MILL TX US	321.9	32.38417	-98.17028	20060728	9999	9999	0	0	0

STATION	STATION_NAME	ELEVATION	LATITUDE	LONGITUDE	DATE	DAPR	MDPR	PRCP	SNOW	SNWD
GHCND:USC00416060	MORGAN MILL TX US	321.9	32.38417	-98.17028	20060729	9999	9999	0	0	0
GHCND:USC00416060	MORGAN MILL TX US	321.9	32.38417	-98.17028	20060730	9999	9999	0	0	0
GHCND:USC00416060	MORGAN MILL TX US	321.9	32.38417	-98.17028	20060731	9999	9999	0	0	0
GHCND:USC00416060	MORGAN MILL TX US	321.9	32.38417	-98.17028	20060801	9999	9999	0	0	0
GHCND:USC00416060	MORGAN MILL TX US	321.9	32.38417	-98.17028	20060802	9999	9999	0	0	0
GHCND:USC00416060	MORGAN MILL TX US	321.9	32.38417	-98.17028	20060803	9999	9999	0	0	0
GHCND:USC00416060	MORGAN MILL TX US	321.9	32.38417	-98.17028	20060804	9999	9999	0	0	0
GHCND:USC00416060	MORGAN MILL TX US	321.9	32.38417	-98.17028	20060805	9999	9999	0	0	0
GHCND:USC00416060	MORGAN MILL TX US	321.9	32.38417	-98.17028	20060806	9999	9999	0	0	0
GHCND:USC00416060	MORGAN MILL TX US	321.9	32.38417	-98.17028	20060807	9999	9999	18	0	0
GHCND:USC00416060	MORGAN MILL TX US	321.9	32.38417	-98.17028	20060808	9999	9999	0	0	0
GHCND:USC00416060	MORGAN MILL TX US	321.9	32.38417	-98.17028	20060809	9999	9999	0	0	0
GHCND:USC00416060	MORGAN MILL TX US	321.9	32.38417	-98.17028	20060810	9999	9999	0	0	0
GHCND:USC00416060	MORGAN MILL TX US	321.9	32.38417	-98.17028	20060811	9999	9999	0	0	0
GHCND:USC00416060	MORGAN MILL TX US	321.9	32.38417	-98.17028	20060812	9999	9999	20	0	0
GHCND:USC00416060	MORGAN MILL TX US	321.9	32.38417	-98.17028	20060813	9999	9999	0	0	0
GHCND:USC00416060	MORGAN MILL TX US	321.9	32.38417	-98.17028	20060814	9999	9999	51	0	0
GHCND:USC00416060	MORGAN MILL TX US	321.9	32.38417	-98.17028	20060815	9999	9999	23	0	0
GHCND:USC00416060	MORGAN MILL TX US	321.9	32.38417	-98.17028	20060816	9999	9999	0	0	0
GHCND:USC00416060	MORGAN MILL TX US	321.9	32.38417	-98.17028	20060817	9999	9999	0	0	0
GHCND:USC00416060	MORGAN MILL TX US	321.9	32.38417	-98.17028	20060818	9999	9999	0	0	0
GHCND:USC00416060	MORGAN MILL TX US	321.9	32.38417	-98.17028	20060819	9999	9999	0	0	0
GHCND:USC00416060	MORGAN MILL TX US	321.9	32.38417	-98.17028	20060820	9999	9999	0	0	0
GHCND:USC00416060	MORGAN MILL TX US	321.9	32.38417	-98.17028	20060821	9999	9999	0	0	0
GHCND:USC00416060	MORGAN MILL TX US	321.9	32.38417	-98.17028	20060822	9999	9999	0	0	0
GHCND:USC00416060	MORGAN MILL TX US	321.9	32.38417	-98.17028	20060823	9999	9999	0	0	0
GHCND:USC00416060	MORGAN MILL TX US	321.9	32.38417	-98.17028	20060824	9999	9999	0	0	0
GHCND:USC00416060	MORGAN MILL TX US	321.9	32.38417	-98.17028	20060825	9999	9999	0	0	0
GHCND:USC00416060	MORGAN MILL TX US	321.9	32.38417	-98.17028	20060826	9999	9999	0	0	0
GHCND:USC00416060	MORGAN MILL TX US	321.9	32.38417	-98.17028	20060827	9999	9999	0	0	0
GHCND:USC00416060	MORGAN MILL TX US	321.9	32.38417	-98.17028	20060828	9999	9999	1161	0	0
GHCND:USC00416060	MORGAN MILL TX US	321.9	32.38417	-98.17028	20060829	9999	9999	135	0	0
GHCND:USC00416060	MORGAN MILL TX US	321.9	32.38417	-98.17028	20060830	9999	9999	0	0	0
GHCND:USC00416060	MORGAN MILL TX US	321.9	32.38417	-98.17028	20060831	9999	9999	0	0	0
GHCND:USC00416060	MORGAN MILL TX US	321.9	32.38417	-98.17028	20060901	9999	9999	0	0	0
GHCND:USC00416060	MORGAN MILL TX US	321.9	32.38417	-98.17028	20060902	9999	9999	13	0	0
GHCND:USC00416060	MORGAN MILL TX US	321.9	32.38417	-98.17028	20060903	9999	9999	0	0	0
GHCND:USC00416060	MORGAN MILL TX US	321.9	32.38417	-98.17028	20060904	9999	9999	0	0	0
GHCND:USC00416060	MORGAN MILL TX US	321.9	32.38417	-98.17028	20060905	9999	9999	330	0	0
GHCND:USC00416060	MORGAN MILL TX US	321.9	32.38417	-98.17028	20060906	9999	9999	0	0	0
GHCND:USC00416060	MORGAN MILL TX US	321.9	32.38417	-98.17028	20060907	9999	9999	0	0	0









STATION	STATION_NAME	ELEVATION	LATITUDE	LONGITUDE	DATE	DAPR	MDPR	PRCP	SNOW	SNWD
GHCND:USC00416060	MORGAN MILL TX US	321.9	32.38417	-98.17028	20070109	9999	9999	0	0	0
GHCND:USC00416060	MORGAN MILL TX US	321.9	32.38417	-98.17028	20070110	9999	9999	0	0	0
GHCND:USC00416060	MORGAN MILL TX US	321.9	32.38417	-98.17028	20070111	9999	9999	0	0	0
GHCND:USC00416060	MORGAN MILL TX US	321.9	32.38417	-98.17028	20070112	9999	9999	0	0	0
GHCND:USC00416060	MORGAN MILL TX US	321.9	32.38417	-98.17028	20070113	9999	9999	203	0	0
GHCND:USC00416060	MORGAN MILL TX US	321.9	32.38417	-98.17028	20070114	9999	9999	0	0	0
GHCND:USC00416060	MORGAN MILL TX US	321.9	32.38417	-98.17028	20070115	9999	9999	0	0	0
GHCND:USC00416060	MORGAN MILL TX US	321.9	32.38417	-98.17028	20070116	9999	9999	0	0	0
GHCND:USC00416060	MORGAN MILL TX US	321.9	32.38417	-98.17028	20070117	9999	9999	0	0	0
GHCND:USC00416060	MORGAN MILL TX US	321.9	32.38417	-98.17028	20070118	9999	9999	79	9999	51
GHCND:USC00416060	MORGAN MILL TX US	321.9	32.38417	-98.17028	20070119	9999	9999	8	0	9999
GHCND:USC00416060	MORGAN MILL TX US	321.9	32.38417	-98.17028	20070120	9999	9999	119	0	9999
GHCND:USC00416060	MORGAN MILL TX US	321.9	32.38417	-98.17028	20070121	9999	9999	0	0	0
GHCND:USC00416060	MORGAN MILL TX US	321.9	32.38417	-98.17028	20070122	9999	9999	99	0	0
GHCND:USC00416060	MORGAN MILL TX US	321.9	32.38417	-98.17028	20070123	9999	9999	0	0	0
GHCND:USC00416060	MORGAN MILL TX US	321.9	32.38417	-98.17028	20070124	9999	9999	8	0	0
GHCND:USC00416060	MORGAN MILL TX US	321.9	32.38417	-98.17028	20070125	9999	9999	0	0	0
GHCND:USC00416060	MORGAN MILL TX US	321.9	32.38417	-98.17028	20070126	9999	9999	0	0	0
GHCND:USC00416060	MORGAN MILL TX US	321.9	32.38417	-98.17028	20070127	9999	9999	0	0	0
GHCND:USC00416060	MORGAN MILL TX US	321.9	32.38417	-98.17028	20070128	9999	9999	0	0	0
GHCND:USC00416060	MORGAN MILL TX US	321.9	32.38417	-98.17028	20070129	9999	9999	0	0	0
GHCND:USC00416060	MORGAN MILL TX US	321.9	32.38417	-98.17028	20070130	9999	9999	0	0	0
GHCND:USC00416060	MORGAN MILL TX US	321.9	32.38417	-98.17028	20070131	9999	9999	10	0	0
GHCND:USC00416060	MORGAN MILL TX US	321.9	32.38417	-98.17028	20070201	9999	9999	43	0	0
GHCND:USC00416060	MORGAN MILL TX US	321.9	32.38417	-98.17028	20070202	9999	9999	71	0	0
GHCND:USC00416060	MORGAN MILL TX US	321.9	32.38417	-98.17028	20070203	9999	9999	0	0	0
GHCND:USC00416060	MORGAN MILL TX US	321.9	32.38417	-98.17028	20070204	9999	9999	0	0	0
GHCND:USC00416060	MORGAN MILL TX US	321.9	32.38417	-98.17028	20070205	9999	9999	0	0	0
GHCND:USC00416060	MORGAN MILL TX US	321.9	32.38417	-98.17028	20070206	9999	9999	0	0	0
GHCND:USC00416060	MORGAN MILL TX US	321.9	32.38417	-98.17028	20070207	9999	9999	0	0	0
GHCND:USC00416060	MORGAN MILL TX US	321.9	32.38417	-98.17028	20070208	9999	9999	0	0	0
GHCND:USC00416060	MORGAN MILL TX US	321.9	32.38417	-98.17028	20070209	9999	9999	0	0	0
GHCND:USC00416060	MORGAN MILL TX US	321.9	32.38417	-98.17028	20070210	9999	9999	0	0	0
GHCND:USC00416060	MORGAN MILL TX US	321.9	32.38417	-98.17028	20070211	9999	9999	0	0	0
GHCND:USC00416060	MORGAN MILL TX US	321.9	32.38417	-98.17028	20070212	9999	9999	18	0	0
GHCND:USC00416060	MORGAN MILL TX US	321.9	32.38417	-98.17028	20070213	9999	9999	0	0	0
GHCND:USC00416060	MORGAN MILL TX US	321.9	32.38417	-98.17028	20070214	9999	9999	0	0	0
GHCND:USC00416060	MORGAN MILL TX US	321.9	32.38417	-98.17028	20070215	9999	9999	0	0	0
GHCND:USC00416060	MORGAN MILL TX US	321.9	32.38417	-98.17028	20070216	9999	9999	0	0	0
GHCND:USC00416060	MORGAN MILL TX US	321.9	32.38417	-98.17028	20070217	9999	9999	0	0	0
GHCND:USC00416060	MORGAN MILL TX US	321.9	32.38417	-98.17028	20070218	9999	9999	0	0	0

STATION	STATION_NAME	ELEVATION	LATITUDE	LONGITUDE	DATE	DAPR	MDPR	PRCP	SNOW	SNWD
GHCND:USC00416060	MORGAN MILL TX US	321.9	32.38417	-98.17028	20070219	9999	9999	0	0	0
GHCND:USC00416060	MORGAN MILL TX US	321.9	32.38417	-98.17028	20070220	9999	9999	0	0	0
GHCND:USC00416060	MORGAN MILL TX US	321.9	32.38417	-98.17028	20070221	9999	9999	0	0	0
GHCND:USC00416060	MORGAN MILL TX US	321.9	32.38417	-98.17028	20070222	9999	9999	0	0	0
GHCND:USC00416060	MORGAN MILL TX US	321.9	32.38417	-98.17028	20070223	9999	9999	0	0	0
GHCND:USC00416060	MORGAN MILL TX US	321.9	32.38417	-98.17028	20070224	9999	9999	0	0	0
GHCND:USC00416060	MORGAN MILL TX US	321.9	32.38417	-98.17028	20070225	9999	9999	10	0	0
GHCND:USC00416060	MORGAN MILL TX US	321.9	32.38417	-98.17028	20070226	9999	9999	0	0	0
GHCND:USC00416060	MORGAN MILL TX US	321.9	32.38417	-98.17028	20070227	9999	9999	0	0	0
GHCND:USC00416060	MORGAN MILL TX US	321.9	32.38417	-98.17028	20070228	9999	9999	0	0	0
GHCND:USC00416060	MORGAN MILL TX US	321.9	32.38417	-98.17028	20070301	9999	9999	0	0	0
GHCND:USC00416060	MORGAN MILL TX US	321.9	32.38417	-98.17028	20070302	9999	9999	0	0	0
GHCND:USC00416060	MORGAN MILL TX US	321.9	32.38417	-98.17028	20070303	9999	9999	0	0	0
GHCND:USC00416060	MORGAN MILL TX US	321.9	32.38417	-98.17028	20070304	9999	9999	0	0	0
GHCND:USC00416060	MORGAN MILL TX US	321.9	32.38417	-98.17028	20070305	9999	9999	0	0	0
GHCND:USC00416060	MORGAN MILL TX US	321.9	32.38417	-98.17028	20070306	9999	9999	0	0	0
GHCND:USC00416060	MORGAN MILL TX US	321.9	32.38417	-98.17028	20070307	9999	9999	0	0	0
GHCND:USC00416060	MORGAN MILL TX US	321.9	32.38417	-98.17028	20070308	9999	9999	0	0	0
GHCND:USC00416060	MORGAN MILL TX US	321.9	32.38417	-98.17028	20070309	9999	9999	0	0	0
GHCND:USC00416060	MORGAN MILL TX US	321.9	32.38417	-98.17028	20070310	9999	9999	0	0	0
GHCND:USC00416060	MORGAN MILL TX US	321.9	32.38417	-98.17028	20070311	9999	9999	0	0	0
GHCND:USC00416060	MORGAN MILL TX US	321.9	32.38417	-98.17028	20070312	9999	9999	0	0	0
GHCND:USC00416060	MORGAN MILL TX US	321.9	32.38417	-98.17028	20070313	9999	9999	381	0	0
GHCND:USC00416060	MORGAN MILL TX US	321.9	32.38417	-98.17028	20070314	9999	9999	152	0	0
GHCND:USC00416060	MORGAN MILL TX US	321.9	32.38417	-98.17028	20070315	9999	9999	0	0	0
GHCND:USC00416060	MORGAN MILL TX US	321.9	32.38417	-98.17028	20070316	9999	9999	0	0	0
GHCND:USC00416060	MORGAN MILL TX US	321.9	32.38417	-98.17028	20070317	9999	9999	0	0	0
GHCND:USC00416060	MORGAN MILL TX US	321.9	32.38417	-98.17028	20070318	9999	9999	0	0	0
GHCND:USC00416060	MORGAN MILL TX US	321.9	32.38417	-98.17028	20070319	9999	9999	0	0	0
GHCND:USC00416060	MORGAN MILL TX US	321.9	32.38417	-98.17028	20070320	9999	9999	0	0	0
GHCND:USC00416060	MORGAN MILL TX US	321.9	32.38417	-98.17028	20070321	9999	9999	30	0	0
GHCND:USC00416060	MORGAN MILL TX US	321.9	32.38417	-98.17028	20070322	9999	9999	0	0	0
GHCND:USC00416060	MORGAN MILL TX US	321.9	32.38417	-98.17028	20070323	9999	9999	13	0	0
GHCND:USC00416060	MORGAN MILL TX US	321.9	32.38417	-98.17028	20070324	9999	9999	0	0	0
GHCND:USC00416060	MORGAN MILL TX US	321.9	32.38417	-98.17028	20070325	9999	9999	0	0	0
GHCND:USC00416060	MORGAN MILL TX US	321.9	32.38417	-98.17028	20070326	9999	9999	51	0	0
GHCND:USC00416060	MORGAN MILL TX US	321.9	32.38417	-98.17028	20070327	9999	9999	577	0	0
GHCND:USC00416060	MORGAN MILL TX US	321.9	32.38417	-98.17028	20070328	9999	9999	0	0	0
GHCND:USC00416060	MORGAN MILL TX US	321.9	32.38417	-98.17028	20070329	9999	9999	0	0	0
GHCND:USC00416060	MORGAN MILL TX US	321.9	32.38417	-98.17028	20070330	9999	9999	170	0	0
GHCND:USC00416060	MORGAN MILL TX US	321.9	32.38417	-98.17028	20070331	9999	9999	889	0	0

STATION	STATION_NAME	ELEVATION	LATITUDE	LONGITUDE	DATE	DAPR	MDPR	PRCP	SNOW	SNWD
GHCND:USC00416060	MORGAN MILL TX US	321.9	32.38417	-98.17028	20070401	9999	9999	0	0	0
GHCND:USC00416060	MORGAN MILL TX US	321.9	32.38417	-98.17028	20070402	9999	9999	0	0	0
GHCND:USC00416060	MORGAN MILL TX US	321.9	32.38417	-98.17028	20070403	9999	9999	0	0	0
GHCND:USC00416060	MORGAN MILL TX US	321.9	32.38417	-98.17028	20070404	9999	9999	0	0	0
GHCND:USC00416060	MORGAN MILL TX US	321.9	32.38417	-98.17028	20070405	9999	9999	0	0	0
GHCND:USC00416060	MORGAN MILL TX US	321.9	32.38417	-98.17028	20070406	9999	9999	0	0	0
GHCND:USC00416060	MORGAN MILL TX US	321.9	32.38417	-98.17028	20070407	9999	9999	0	0	0
GHCND:USC00416060	MORGAN MILL TX US	321.9	32.38417	-98.17028	20070408	9999	9999	64	64	9999
GHCND:USC00416060	MORGAN MILL TX US	321.9	32.38417	-98.17028	20070409	9999	9999	0	0	9999
GHCND:USC00416060	MORGAN MILL TX US	321.9	32.38417	-98.17028	20070410	9999	9999	0	0	9999
GHCND:USC00416060	MORGAN MILL TX US	321.9	32.38417	-98.17028	20070411	9999	9999	13	0	0
GHCND:USC00416060	MORGAN MILL TX US	321.9	32.38417	-98.17028	20070412	9999	9999	0	0	0
GHCND:USC00416060	MORGAN MILL TX US	321.9	32.38417	-98.17028	20070413	9999	9999	0	0	0
GHCND:USC00416060	MORGAN MILL TX US	321.9	32.38417	-98.17028	20070414	9999	9999	46	0	0
GHCND:USC00416060	MORGAN MILL TX US	321.9	32.38417	-98.17028	20070415	9999	9999	0	0	0
GHCND:USC00416060	MORGAN MILL TX US	321.9	32.38417	-98.17028	20070416	9999	9999	0	0	0
GHCND:USC00416060	MORGAN MILL TX US	321.9	32.38417	-98.17028	20070417	9999	9999	0	0	0
GHCND:USC00416060	MORGAN MILL TX US	321.9	32.38417	-98.17028	20070418	9999	9999	140	0	0
GHCND:USC00416060	MORGAN MILL TX US	321.9	32.38417	-98.17028	20070419	9999	9999	0	0	0
GHCND:USC00416060	MORGAN MILL TX US	321.9	32.38417	-98.17028	20070420	9999	9999	0	0	0
GHCND:USC00416060	MORGAN MILL TX US	321.9	32.38417	-98.17028	20070421	9999	9999	0	0	0
GHCND:USC00416060	MORGAN MILL TX US	321.9	32.38417	-98.17028	20070422	9999	9999	0	0	0
GHCND:USC00416060	MORGAN MILL TX US	321.9	32.38417	-98.17028	20070423	9999	9999	0	0	0
GHCND:USC00416060	MORGAN MILL TX US	321.9	32.38417	-98.17028	20070424	9999	9999	0	0	0
GHCND:USC00416060	MORGAN MILL TX US	321.9	32.38417	-98.17028	20070425	9999	9999	28	0	0
GHCND:USC00416060	MORGAN MILL TX US	321.9	32.38417	-98.17028	20070426	9999	9999	0	0	0
GHCND:USC00416060	MORGAN MILL TX US	321.9	32.38417	-98.17028	20070427	9999	9999	0	0	0
GHCND:USC00416060	MORGAN MILL TX US	321.9	32.38417	-98.17028	20070428	9999	9999	0	0	0
GHCND:USC00416060	MORGAN MILL TX US	321.9	32.38417	-98.17028	20070429	9999	9999	0	0	0
GHCND:USC00416060	MORGAN MILL TX US	321.9	32.38417	-98.17028	20070430	9999	9999	36	0	0
GHCND:USC00416060	MORGAN MILL TX US	321.9	32.38417	-98.17028	20070501	9999	9999	0	0	0
GHCND:USC00416060	MORGAN MILL TX US	321.9	32.38417	-98.17028	20070502	9999	9999	221	0	0
GHCND:USC00416060	MORGAN MILL TX US	321.9	32.38417	-98.17028	20070503	9999	9999	290	0	0
GHCND:USC00416060	MORGAN MILL TX US	321.9	32.38417	-98.17028	20070504	9999	9999	0	0	0
GHCND:USC00416060	MORGAN MILL TX US	321.9	32.38417	-98.17028	20070505	9999	9999	0	0	0
GHCND:USC00416060	MORGAN MILL TX US	321.9	32.38417	-98.17028	20070506	9999	9999	0	0	0
GHCND:USC00416060	MORGAN MILL TX US	321.9	32.38417	-98.17028	20070507	9999	9999	15	0	0
GHCND:USC00416060	MORGAN MILL TX US	321.9	32.38417	-98.17028	20070508	9999	9999	0	0	0
GHCND:USC00416060	MORGAN MILL TX US	321.9	32.38417	-98.17028	20070509	9999	9999	56	0	0
GHCND:USC00416060	MORGAN MILL TX US	321.9	32.38417	-98.17028	20070510	9999	9999	0	0	0
GHCND:USC00416060	MORGAN MILL TX US	321.9	32.38417	-98.17028	20070511	9999	9999	0	0	0

STATION	STATION_NAME	ELEVATION	LATITUDE	LONGITUDE	DATE	DAPR	MDPR	PRCP	SNOW	SNWD
GHCND:USC00416060	MORGAN MILL TX US	321.9	32.38417	-98.17028	20070512	9999	9999	30	0	0
GHCND:USC00416060	MORGAN MILL TX US	321.9	32.38417	-98.17028	20070513	9999	9999	0	0	0
GHCND:USC00416060	MORGAN MILL TX US	321.9	32.38417	-98.17028	20070514	9999	9999	0	0	0
GHCND:USC00416060	MORGAN MILL TX US	321.9	32.38417	-98.17028	20070515	9999	9999	0	0	0
GHCND:USC00416060	MORGAN MILL TX US	321.9	32.38417	-98.17028	20070516	9999	9999	0	0	0
GHCND:USC00416060	MORGAN MILL TX US	321.9	32.38417	-98.17028	20070517	9999	9999	0	0	0
GHCND:USC00416060	MORGAN MILL TX US	321.9	32.38417	-98.17028	20070518	9999	9999	0	0	0
GHCND:USC00416060	MORGAN MILL TX US	321.9	32.38417	-98.17028	20070519	9999	9999	0	0	0
GHCND:USC00416060	MORGAN MILL TX US	321.9	32.38417	-98.17028	20070520	9999	9999	0	0	0
GHCND:USC00416060	MORGAN MILL TX US	321.9	32.38417	-98.17028	20070521	9999	9999	0	0	0
GHCND:USC00416060	MORGAN MILL TX US	321.9	32.38417	-98.17028	20070522	9999	9999	0	0	0
GHCND:USC00416060	MORGAN MILL TX US	321.9	32.38417	-98.17028	20070523	9999	9999	0	0	0
GHCND:USC00416060	MORGAN MILL TX US	321.9	32.38417	-98.17028	20070524	9999	9999	152	0	0
GHCND:USC00416060	MORGAN MILL TX US	321.9	32.38417	-98.17028	20070525	9999	9999	229	0	0
GHCND:USC00416060	MORGAN MILL TX US	321.9	32.38417	-98.17028	20070526	9999	9999	0	0	0
GHCND:USC00416060	MORGAN MILL TX US	321.9	32.38417	-98.17028	20070527	9999	9999	0	0	0
GHCND:USC00416060	MORGAN MILL TX US	321.9	32.38417	-98.17028	20070528	9999	9999	0	0	0
GHCND:USC00416060	MORGAN MILL TX US	321.9	32.38417	-98.17028	20070529	9999	9999	74	0	0
GHCND:USC00416060	MORGAN MILL TX US	321.9	32.38417	-98.17028	20070530	9999	9999	310	0	0
GHCND:USC00416060	MORGAN MILL TX US	321.9	32.38417	-98.17028	20070531	9999	9999	0	0	0
GHCND:USC00416060	MORGAN MILL TX US	321.9	32.38417	-98.17028	20070601	9999	9999	0	0	0
GHCND:USC00416060	MORGAN MILL TX US	321.9	32.38417	-98.17028	20070602	9999	9999	0	0	0
GHCND:USC00416060	MORGAN MILL TX US	321.9	32.38417	-98.17028	20070603	9999	9999	381	0	0
GHCND:USC00416060	MORGAN MILL TX US	321.9	32.38417	-98.17028	20070604	9999	9999	0	0	0
GHCND:USC00416060	MORGAN MILL TX US	321.9	32.38417	-98.17028	20070605	9999	9999	198	0	0
GHCND:USC00416060	MORGAN MILL TX US	321.9	32.38417	-98.17028	20070606	9999	9999	0	0	0
GHCND:USC00416060	MORGAN MILL TX US	321.9	32.38417	-98.17028	20070607	9999	9999	0	0	0
GHCND:USC00416060	MORGAN MILL TX US	321.9	32.38417	-98.17028	20070608	9999	9999	0	0	0
GHCND:USC00416060	MORGAN MILL TX US	321.9	32.38417	-98.17028	20070609	9999	9999	0	0	0
GHCND:USC00416060	MORGAN MILL TX US	321.9	32.38417	-98.17028	20070610	9999	9999	0	0	0
GHCND:USC00416060	MORGAN MILL TX US	321.9	32.38417	-98.17028	20070611	9999	9999	0	0	0
GHCND:USC00416060	MORGAN MILL TX US	321.9	32.38417	-98.17028	20070612	9999	9999	0	0	0
GHCND:USC00416060	MORGAN MILL TX US	321.9	32.38417	-98.17028	20070613	9999	9999	0	0	0
GHCND:USC00416060	MORGAN MILL TX US	321.9	32.38417	-98.17028	20070614	9999	9999	0	0	0
GHCND:USC00416060	MORGAN MILL TX US	321.9	32.38417	-98.17028	20070615	9999	9999	343	0	0
GHCND:USC00416060	MORGAN MILL TX US	321.9	32.38417	-98.17028	20070616	9999	9999	9999	0	0
GHCND:USC00416060	MORGAN MILL TX US	321.9	32.38417	-98.17028	20070617	9999	9999	79	0	0
GHCND:USC00416060	MORGAN MILL TX US	321.9	32.38417	-98.17028	20070618	9999	9999	0	0	0
GHCND:USC00416060	MORGAN MILL TX US	321.9	32.38417	-98.17028	20070619	9999	9999	312	0	0
GHCND:USC00416060	MORGAN MILL TX US	321.9	32.38417	-98.17028	20070620	9999	9999	64	0	0
GHCND:USC00416060	MORGAN MILL TX US	321.9	32.38417	-98.17028	20070621	9999	9999	0	0	0

STATION	STATION_NAME	ELEVATION	LATITUDE	LONGITUDE	DATE	DAPR	MDPR	PRCP	SNOW	SNWD
GHCND:USC00416060	MORGAN MILL TX US	321.9	32.38417	-98.17028	20070622	9999	9999	0	0	0
GHCND:USC00416060	MORGAN MILL TX US	321.9	32.38417	-98.17028	20070623	9999	9999	79	0	0
GHCND:USC00416060	MORGAN MILL TX US	321.9	32.38417	-98.17028	20070624	9999	9999	0	0	0
GHCND:USC00416060	MORGAN MILL TX US	321.9	32.38417	-98.17028	20070625	9999	9999	0	0	0
GHCND:USC00416060	MORGAN MILL TX US	321.9	32.38417	-98.17028	20070626	9999	9999	333	0	0
GHCND:USC00416060	MORGAN MILL TX US	321.9	32.38417	-98.17028	20070627	9999	9999	1473	0	0
GHCND:USC00416060	MORGAN MILL TX US	321.9	32.38417	-98.17028	20070628	9999	9999	246	0	0
GHCND:USC00416060	MORGAN MILL TX US	321.9	32.38417	-98.17028	20070629	9999	9999	0	0	0
GHCND:USC00416060	MORGAN MILL TX US	321.9	32.38417	-98.17028	20070630	9999	9999	185	0	0
GHCND:USC00416060	MORGAN MILL TX US	321.9	32.38417	-98.17028	20070701	9999	9999	15	0	0
GHCND:USC00416060	MORGAN MILL TX US	321.9	32.38417	-98.17028	20070702	9999	9999	0	0	0
GHCND:USC00416060	MORGAN MILL TX US	321.9	32.38417	-98.17028	20070703	9999	9999	0	0	0
GHCND:USC00416060	MORGAN MILL TX US	321.9	32.38417	-98.17028	20070704	9999	9999	79	0	0
GHCND:USC00416060	MORGAN MILL TX US	321.9	32.38417	-98.17028	20070705	9999	9999	0	0	0
GHCND:USC00416060	MORGAN MILL TX US	321.9	32.38417	-98.17028	20070706	9999	9999	71	0	0
GHCND:USC00416060	MORGAN MILL TX US	321.9	32.38417	-98.17028	20070707	9999	9999	0	0	0
GHCND:USC00416060	MORGAN MILL TX US	321.9	32.38417	-98.17028	20070708	9999	9999	0	0	0
GHCND:USC00416060	MORGAN MILL TX US	321.9	32.38417	-98.17028	20070709	9999	9999	0	0	0
GHCND:USC00416060	MORGAN MILL TX US	321.9	32.38417	-98.17028	20070710	9999	9999	0	0	0
GHCND:USC00416060	MORGAN MILL TX US	321.9	32.38417	-98.17028	20070711	9999	9999	0	0	0
GHCND:USC00416060	MORGAN MILL TX US	321.9	32.38417	-98.17028	20070712	9999	9999	0	0	0
GHCND:USC00416060	MORGAN MILL TX US	321.9	32.38417	-98.17028	20070713	9999	9999	0	0	0
GHCND:USC00416060	MORGAN MILL TX US	321.9	32.38417	-98.17028	20070714	9999	9999	0	0	0
GHCND:USC00416060	MORGAN MILL TX US	321.9	32.38417	-98.17028	20070715	9999	9999	0	0	0
GHCND:USC00416060	MORGAN MILL TX US	321.9	32.38417	-98.17028	20070716	9999	9999	0	0	0
GHCND:USC00416060	MORGAN MILL TX US	321.9	32.38417	-98.17028	20070717	9999	9999	0	0	0
GHCND:USC00416060	MORGAN MILL TX US	321.9	32.38417	-98.17028	20070718	9999	9999	0	0	0
GHCND:USC00416060	MORGAN MILL TX US	321.9	32.38417	-98.17028	20070719	9999	9999	0	0	0
GHCND:USC00416060	MORGAN MILL TX US	321.9	32.38417	-98.17028	20070720	9999	9999	0	0	0
GHCND:USC00416060	MORGAN MILL TX US	321.9	32.38417	-98.17028	20070721	9999	9999	140	0	0
GHCND:USC00416060	MORGAN MILL TX US	321.9	32.38417	-98.17028	20070722	9999	9999	0	0	0
GHCND:USC00416060	MORGAN MILL TX US	321.9	32.38417	-98.17028	20070723	9999	9999	0	0	0
GHCND:USC00416060	MORGAN MILL TX US	321.9	32.38417	-98.17028	20070724	9999	9999	549	0	0
GHCND:USC00416060	MORGAN MILL TX US	321.9	32.38417	-98.17028	20070725	9999	9999	0	0	0
GHCND:USC00416060	MORGAN MILL TX US	321.9	32.38417	-98.17028	20070726	9999	9999	0	0	0
GHCND:USC00416060	MORGAN MILL TX US	321.9	32.38417	-98.17028	20070727	9999	9999	46	0	0
GHCND:USC00416060	MORGAN MILL TX US	321.9	32.38417	-98.17028	20070728	9999	9999	0	0	0
GHCND:USC00416060	MORGAN MILL TX US	321.9	32.38417	-98.17028	20070729	9999	9999	0	0	0
GHCND:USC00416060	MORGAN MILL TX US	321.9	32.38417	-98.17028	20070730	9999	9999	0	0	0
GHCND:USC00416060	MORGAN MILL TX US	321.9	32.38417	-98.17028	20070731	9999	9999	0	0	0
GHCND:USC00416060	MORGAN MILL TX US	321.9	32.38417	-98.17028	20070801	9999	9999	0	0	0











STATION	STATION_NAME	ELEVATION	LATITUDE	LONGITUDE	DATE	DAPR	MDPR	PRCP	SNOW	SNWD
GHCND:USC00416060	MORGAN MILL TX US	321.9	32.38417	-98.17028	20080113	9999	9999	0	0	0
GHCND:USC00416060	MORGAN MILL TX US	321.9	32.38417	-98.17028	20080114	9999	9999	0	0	0
GHCND:USC00416060	MORGAN MILL TX US	321.9	32.38417	-98.17028	20080115	9999	9999	0	0	0
GHCND:USC00416060	MORGAN MILL TX US	321.9	32.38417	-98.17028	20080116	9999	9999	0	0	0
GHCND:USC00416060	MORGAN MILL TX US	321.9	32.38417	-98.17028	20080117	9999	9999	0	0	0
GHCND:USC00416060	MORGAN MILL TX US	321.9	32.38417	-98.17028	20080118	9999	9999	0	0	0
GHCND:USC00416060	MORGAN MILL TX US	321.9	32.38417	-98.17028	20080119	9999	9999	0	0	0
GHCND:USC00416060	MORGAN MILL TX US	321.9	32.38417	-98.17028	20080120	9999	9999	0	0	0
GHCND:USC00416060	MORGAN MILL TX US	321.9	32.38417	-98.17028	20080121	9999	9999	0	0	0
GHCND:USC00416060	MORGAN MILL TX US	321.9	32.38417	-98.17028	20080122	9999	9999	3	0	0
GHCND:USC00416060	MORGAN MILL TX US	321.9	32.38417	-98.17028	20080123	9999	9999	0	0	0
GHCND:USC00416060	MORGAN MILL TX US	321.9	32.38417	-98.17028	20080124	9999	9999	0	0	0
GHCND:USC00416060	MORGAN MILL TX US	321.9	32.38417	-98.17028	20080125	9999	9999	94	0	0
GHCND:USC00416060	MORGAN MILL TX US	321.9	32.38417	-98.17028	20080126	9999	9999	36	0	0
GHCND:USC00416060	MORGAN MILL TX US	321.9	32.38417	-98.17028	20080127	9999	9999	0	0	0
GHCND:USC00416060	MORGAN MILL TX US	321.9	32.38417	-98.17028	20080128	9999	9999	0	0	0
GHCND:USC00416060	MORGAN MILL TX US	321.9	32.38417	-98.17028	20080129	9999	9999	0	0	0
GHCND:USC00416060	MORGAN MILL TX US	321.9	32.38417	-98.17028	20080130	9999	9999	0	0	0
GHCND:USC00416060	MORGAN MILL TX US	321.9	32.38417	-98.17028	20080131	9999	9999	0	0	0
GHCND:USC00416060	MORGAN MILL TX US	321.9	32.38417	-98.17028	20080205	9999	9999	48	9999	9999
GHCND:USC00416060	MORGAN MILL TX US	321.9	32.38417	-98.17028	20080212	9999	9999	99	9999	9999
GHCND:USC00416060	MORGAN MILL TX US	321.9	32.38417	-98.17028	20080216	9999	9999	147	9999	9999
GHCND:USC00416060	MORGAN MILL TX US	321.9	32.38417	-98.17028	20080218	9999	9999	56	9999	9999
GHCND:USC00416060	MORGAN MILL TX US	321.9	32.38417	-98.17028	20080303	9999	9999	203	9999	9999
GHCND:USC00416060	MORGAN MILL TX US	321.9	32.38417	-98.17028	20080307	9999	9999	180	3	51
GHCND:USC00416060	MORGAN MILL TX US	321.9	32.38417	-98.17028	20080311	9999	9999	104	9999	9999
GHCND:USC00416060	MORGAN MILL TX US	321.9	32.38417	-98.17028	20080318	9999	9999	335	9999	9999
GHCND:USC00416060	MORGAN MILL TX US	321.9	32.38417	-98.17028	20080319	9999	9999	269	9999	9999
GHCND:USC00416060	MORGAN MILL TX US	321.9	32.38417	-98.17028	20080401	9999	9999	0	0	9999
GHCND:USC00416060	MORGAN MILL TX US	321.9	32.38417	-98.17028	20080402	9999	9999	0	0	0
GHCND:USC00416060	MORGAN MILL TX US	321.9	32.38417	-98.17028	20080403	9999	9999	0	0	0
GHCND:USC00416060	MORGAN MILL TX US	321.9	32.38417	-98.17028	20080404	9999	9999	0	0	0
GHCND:USC00416060	MORGAN MILL TX US	321.9	32.38417	-98.17028	20080405	9999	9999	0	0	0
GHCND:USC00416060	MORGAN MILL TX US	321.9	32.38417	-98.17028	20080406	9999	9999	0	0	0
GHCND:USC00416060	MORGAN MILL TX US	321.9	32.38417	-98.17028	20080407	9999	9999	0	0	0
GHCND:USC00416060	MORGAN MILL TX US	321.9	32.38417	-98.17028	20080408	9999	9999	0	0	0
GHCND:USC00416060	MORGAN MILL TX US	321.9	32.38417	-98.17028	20080409	9999	9999	0	0	0
GHCND:USC00416060	MORGAN MILL TX US	321.9	32.38417	-98.17028	20080410	9999	9999	0	0	0
GHCND:USC00416060	MORGAN MILL TX US	321.9	32.38417	-98.17028	20080411	9999	9999	0	0	0
GHCND:USC00416060	MORGAN MILL TX US	321.9	32.38417	-98.17028	20080412	9999	9999	0	0	0
GHCND:USC00416060	MORGAN MILL TX US	321.9	32.38417	-98.17028	20080413	9999	9999	0	0	0







STATION	STATION_NAME	ELEVATION	LATITUDE	LONGITUDE	DATE	DAPR	MDPR	PRCP	SNOW	SNWD
GHCND:USC00416060	MORGAN MILL TX US	321.9	32.38417	-98.17028	20080815	9999	9999	0	0	0
GHCND:USC00416060	MORGAN MILL TX US	321.9	32.38417	-98.17028	20080816	9999	9999	0	0	0
GHCND:USC00416060	MORGAN MILL TX US	321.9	32.38417	-98.17028	20080817	9999	9999	69	0	0
GHCND:USC00416060	MORGAN MILL TX US	321.9	32.38417	-98.17028	20080818	9999	9999	0	0	0
GHCND:USC00416060	MORGAN MILL TX US	321.9	32.38417	-98.17028	20080819	9999	9999	376	0	0
GHCND:USC00416060	MORGAN MILL TX US	321.9	32.38417	-98.17028	20080820	9999	9999	211	0	0
GHCND:USC00416060	MORGAN MILL TX US	321.9	32.38417	-98.17028	20080821	9999	9999	15	0	0
GHCND:USC00416060	MORGAN MILL TX US	321.9	32.38417	-98.17028	20080822	9999	9999	0	0	0
GHCND:USC00416060	MORGAN MILL TX US	321.9	32.38417	-98.17028	20080823	9999	9999	0	0	0
GHCND:USC00416060	MORGAN MILL TX US	321.9	32.38417	-98.17028	20080824	9999	9999	0	0	0
GHCND:USC00416060	MORGAN MILL TX US	321.9	32.38417	-98.17028	20080825	9999	9999	0	0	0
GHCND:USC00416060	MORGAN MILL TX US	321.9	32.38417	-98.17028	20080826	9999	9999	0	0	0
GHCND:USC00416060	MORGAN MILL TX US	321.9	32.38417	-98.17028	20080827	9999	9999	3	0	0
GHCND:USC00416060	MORGAN MILL TX US	321.9	32.38417	-98.17028	20080828	9999	9999	0	0	0
GHCND:USC00416060	MORGAN MILL TX US	321.9	32.38417	-98.17028	20080829	9999	9999	0	0	0
GHCND:USC00416060	MORGAN MILL TX US	321.9	32.38417	-98.17028	20080830	9999	9999	0	0	0
GHCND:USC00416060	MORGAN MILL TX US	321.9	32.38417	-98.17028	20080831	9999	9999	5	0	0
GHCND:USC00416060	MORGAN MILL TX US	321.9	32.38417	-98.17028	20080901	9999	9999	0	0	0
GHCND:USC00416060	MORGAN MILL TX US	321.9	32.38417	-98.17028	20080902	9999	9999	0	0	0
GHCND:USC00416060	MORGAN MILL TX US	321.9	32.38417	-98.17028	20080903	9999	9999	0	0	0
GHCND:USC00416060	MORGAN MILL TX US	321.9	32.38417	-98.17028	20080904	9999	9999	0	0	0
GHCND:USC00416060	MORGAN MILL TX US	321.9	32.38417	-98.17028	20080905	9999	9999	0	0	0
GHCND:USC00416060	MORGAN MILL TX US	321.9	32.38417	-98.17028	20080906	9999	9999	0	0	0
GHCND:USC00416060	MORGAN MILL TX US	321.9	32.38417	-98.17028	20080907	9999	9999	0	0	0
GHCND:USC00416060	MORGAN MILL TX US	321.9	32.38417	-98.17028	20080908	9999	9999	0	0	0
GHCND:USC00416060	MORGAN MILL TX US	321.9	32.38417	-98.17028	20080909	9999	9999	185	0	0
GHCND:USC00416060	MORGAN MILL TX US	321.9	32.38417	-98.17028	20080910	9999	9999	180	0	0
GHCND:USC00416060	MORGAN MILL TX US	321.9	32.38417	-98.17028	20080911	9999	9999	0	0	0
GHCND:USC00416060	MORGAN MILL TX US	321.9	32.38417	-98.17028	20080912	9999	9999	0	0	0
GHCND:USC00416060	MORGAN MILL TX US	321.9	32.38417	-98.17028	20080913	9999	9999	0	0	0
GHCND:USC00416060	MORGAN MILL TX US	321.9	32.38417	-98.17028	20080914	9999	9999	0	0	0
GHCND:USC00416060	MORGAN MILL TX US	321.9	32.38417	-98.17028	20080915	9999	9999	15	0	0
GHCND:USC00416060	MORGAN MILL TX US	321.9	32.38417	-98.17028	20080916	9999	9999	0	0	0
GHCND:USC00416060	MORGAN MILL TX US	321.9	32.38417	-98.17028	20080917	9999	9999	0	0	0
GHCND:USC00416060	MORGAN MILL TX US	321.9	32.38417	-98.17028	20080918	9999	9999	0	0	0
GHCND:USC00416060	MORGAN MILL TX US	321.9	32.38417	-98.17028	20080919	9999	9999	0	0	0
GHCND:USC00416060	MORGAN MILL TX US	321.9	32.38417	-98.17028	20080920	9999	9999	0	0	0
GHCND:USC00416060	MORGAN MILL TX US	321.9	32.38417	-98.17028	20080921	9999	9999	0	0	0
GHCND:USC00416060	MORGAN MILL TX US	321.9	32.38417	-98.17028	20080922	9999	9999	0	0	0
GHCND:USC00416060	MORGAN MILL TX US	321.9	32.38417	-98.17028	20080923	9999	9999	0	0	0
GHCND:USC00416060	MORGAN MILL TX US	321.9	32.38417	-98.17028	20080924	9999	9999	0	0	0













STATION	STATION_NAME	ELEVATION	LATITUDE	LONGITUDE	DATE	DAPR	MDPR	PRCP	SNOW	SNWD
GHCND:USC00416060	MORGAN MILL TX US	321.9	32.38417	-98.17028	20090418	9999	9999	221	0	0
GHCND:USC00416060	MORGAN MILL TX US	321.9	32.38417	-98.17028	20090419	9999	9999	0	0	0
GHCND:USC00416060	MORGAN MILL TX US	321.9	32.38417	-98.17028	20090420	9999	9999	0	0	0
GHCND:USC00416060	MORGAN MILL TX US	321.9	32.38417	-98.17028	20090421	9999	9999	0	0	0
GHCND:USC00416060	MORGAN MILL TX US	321.9	32.38417	-98.17028	20090422	9999	9999	0	0	0
GHCND:USC00416060	MORGAN MILL TX US	321.9	32.38417	-98.17028	20090423	9999	9999	0	0	0
GHCND:USC00416060	MORGAN MILL TX US	321.9	32.38417	-98.17028	20090424	9999	9999	0	0	0
GHCND:USC00416060	MORGAN MILL TX US	321.9	32.38417	-98.17028	20090425	9999	9999	0	0	0
GHCND:USC00416060	MORGAN MILL TX US	321.9	32.38417	-98.17028	20090426	9999	9999	0	0	0
GHCND:USC00416060	MORGAN MILL TX US	321.9	32.38417	-98.17028	20090427	9999	9999	56	0	0
GHCND:USC00416060	MORGAN MILL TX US	321.9	32.38417	-98.17028	20090428	9999	9999	109	0	0
GHCND:USC00416060	MORGAN MILL TX US	321.9	32.38417	-98.17028	20090429	9999	9999	0	0	0
GHCND:USC00416060	MORGAN MILL TX US	321.9	32.38417	-98.17028	20090430	9999	9999	5	0	0
GHCND:USC00416060	MORGAN MILL TX US	321.9	32.38417	-98.17028	20090501	9999	9999	0	0	0
GHCND:USC00416060	MORGAN MILL TX US	321.9	32.38417	-98.17028	20090502	9999	9999	0	0	0
GHCND:USC00416060	MORGAN MILL TX US	321.9	32.38417	-98.17028	20090503	9999	9999	64	0	0
GHCND:USC00416060	MORGAN MILL TX US	321.9	32.38417	-98.17028	20090504	9999	9999	0	0	0
GHCND:USC00416060	MORGAN MILL TX US	321.9	32.38417	-98.17028	20090505	9999	9999	0	0	0
GHCND:USC00416060	MORGAN MILL TX US	321.9	32.38417	-98.17028	20090506	9999	9999	142	0	0
GHCND:USC00416060	MORGAN MILL TX US	321.9	32.38417	-98.17028	20090507	9999	9999	0	0	0
GHCND:USC00416060	MORGAN MILL TX US	321.9	32.38417	-98.17028	20090508	9999	9999	0	0	0
GHCND:USC00416060	MORGAN MILL TX US	321.9	32.38417	-98.17028	20090509	9999	9999	0	0	0
GHCND:USC00416060	MORGAN MILL TX US	321.9	32.38417	-98.17028	20090510	9999	9999	0	0	0
GHCND:USC00416060	MORGAN MILL TX US	321.9	32.38417	-98.17028	20090511	9999	9999	10	0	0
GHCND:USC00416060	MORGAN MILL TX US	321.9	32.38417	-98.17028	20090512	9999	9999	0	0	0
GHCND:USC00416060	MORGAN MILL TX US	321.9	32.38417	-98.17028	20090513	9999	9999	0	0	0
GHCND:USC00416060	MORGAN MILL TX US	321.9	32.38417	-98.17028	20090514	9999	9999	0	0	0
GHCND:USC00416060	MORGAN MILL TX US	321.9	32.38417	-98.17028	20090515	9999	9999	0	0	0
GHCND:USC00416060	MORGAN MILL TX US	321.9	32.38417	-98.17028	20090516	9999	9999	0	0	0
GHCND:USC00416060	MORGAN MILL TX US	321.9	32.38417	-98.17028	20090517	9999	9999	302	0	0
GHCND:USC00416060	MORGAN MILL TX US	321.9	32.38417	-98.17028	20090518	9999	9999	0	0	0
GHCND:USC00416060	MORGAN MILL TX US	321.9	32.38417	-98.17028	20090519	9999	9999	0	0	0
GHCND:USC00416060	MORGAN MILL TX US	321.9	32.38417	-98.17028	20090520	9999	9999	0	0	0
GHCND:USC00416060	MORGAN MILL TX US	321.9	32.38417	-98.17028	20090521	9999	9999	0	0	0
GHCND:USC00416060	MORGAN MILL TX US	321.9	32.38417	-98.17028	20090522	9999	9999	0	0	0
GHCND:USC00416060	MORGAN MILL TX US	321.9	32.38417	-98.17028	20090523	9999	9999	0	0	0
GHCND:USC00416060	MORGAN MILL TX US	321.9	32.38417	-98.17028	20090524	9999	9999	191	0	0
GHCND:USC00416060	MORGAN MILL TX US	321.9	32.38417	-98.17028	20090525	9999	9999	56	0	0
GHCND:USC00416060	MORGAN MILL TX US	321.9	32.38417	-98.17028	20090526	9999	9999	0	0	0
GHCND:USC00416060	MORGAN MILL TX US	321.9	32.38417	-98.17028	20090527	9999	9999	81	0	0
GHCND:USC00416060	MORGAN MILL TX US	321.9	32.38417	-98.17028	20090528	9999	9999	0	0	0

STATION	STATION_NAME	ELEVATION	LATITUDE	LONGITUDE	DATE	DAPR	MDPR	PRCP	SNOW	SNWD
GHCND:USC00416060	MORGAN MILL TX US	321.9	32.38417	-98.17028	20090529	9999	9999	0	0	0
GHCND:USC00416060	MORGAN MILL TX US	321.9	32.38417	-98.17028	20090530	9999	9999	0	0	0
GHCND:USC00416060	MORGAN MILL TX US	321.9	32.38417	-98.17028	20090531	9999	9999	0	0	0
GHCND:USC00416060	MORGAN MILL TX US	321.9	32.38417	-98.17028	20090601	9999	9999	0	0	9999
GHCND:USC00416060	MORGAN MILL TX US	321.9	32.38417	-98.17028	20090602	9999	9999	0	0	0
GHCND:USC00416060	MORGAN MILL TX US	321.9	32.38417	-98.17028	20090603	9999	9999	140	0	0
GHCND:USC00416060	MORGAN MILL TX US	321.9	32.38417	-98.17028	20090604	9999	9999	0	0	0
GHCND:USC00416060	MORGAN MILL TX US	321.9	32.38417	-98.17028	20090605	9999	9999	0	0	0
GHCND:USC00416060	MORGAN MILL TX US	321.9	32.38417	-98.17028	20090606	9999	9999	0	0	0
GHCND:USC00416060	MORGAN MILL TX US	321.9	32.38417	-98.17028	20090607	9999	9999	0	0	0
GHCND:USC00416060	MORGAN MILL TX US	321.9	32.38417	-98.17028	20090608	9999	9999	0	0	0
GHCND:USC00416060	MORGAN MILL TX US	321.9	32.38417	-98.17028	20090609	9999	9999	0	0	0
GHCND:USC00416060	MORGAN MILL TX US	321.9	32.38417	-98.17028	20090610	9999	9999	0	0	0
GHCND:USC00416060	MORGAN MILL TX US	321.9	32.38417	-98.17028	20090611	9999	9999	81	0	0
GHCND:USC00416060	MORGAN MILL TX US	321.9	32.38417	-98.17028	20090612	9999	9999	0	0	0
GHCND:USC00416060	MORGAN MILL TX US	321.9	32.38417	-98.17028	20090613	9999	9999	0	0	0
GHCND:USC00416060	MORGAN MILL TX US	321.9	32.38417	-98.17028	20090614	9999	9999	0	0	0
GHCND:USC00416060	MORGAN MILL TX US	321.9	32.38417	-98.17028	20090615	9999	9999	0	0	0
GHCND:USC00416060	MORGAN MILL TX US	321.9	32.38417	-98.17028	20090616	9999	9999	0	0	0
GHCND:USC00416060	MORGAN MILL TX US	321.9	32.38417	-98.17028	20090617	9999	9999	0	0	0
GHCND:USC00416060	MORGAN MILL TX US	321.9	32.38417	-98.17028	20090618	9999	9999	0	0	0
GHCND:USC00416060	MORGAN MILL TX US	321.9	32.38417	-98.17028	20090619	9999	9999	0	0	0
GHCND:USC00416060	MORGAN MILL TX US	321.9	32.38417	-98.17028	20090620	9999	9999	0	0	0
GHCND:USC00416060	MORGAN MILL TX US	321.9	32.38417	-98.17028	20090621	9999	9999	0	0	0
GHCND:USC00416060	MORGAN MILL TX US	321.9	32.38417	-98.17028	20090622	9999	9999	0	0	0
GHCND:USC00416060	MORGAN MILL TX US	321.9	32.38417	-98.17028	20090623	9999	9999	0	0	0
GHCND:USC00416060	MORGAN MILL TX US	321.9	32.38417	-98.17028	20090624	9999	9999	0	0	0
GHCND:USC00416060	MORGAN MILL TX US	321.9	32.38417	-98.17028	20090625	9999	9999	0	0	0
GHCND:USC00416060	MORGAN MILL TX US	321.9	32.38417	-98.17028	20090626	9999	9999	0	0	0
GHCND:USC00416060	MORGAN MILL TX US	321.9	32.38417	-98.17028	20090627	9999	9999	0	0	0
GHCND:USC00416060	MORGAN MILL TX US	321.9	32.38417	-98.17028	20090628	9999	9999	0	0	0
GHCND:USC00416060	MORGAN MILL TX US	321.9	32.38417	-98.17028	20090629	9999	9999	0	0	0
GHCND:USC00416060	MORGAN MILL TX US	321.9	32.38417	-98.17028	20090630	9999	9999	109	0	0
GHCND:USC00416060	MORGAN MILL TX US	321.9	32.38417	-98.17028	20090701	9999	9999	0	0	0
GHCND:USC00416060	MORGAN MILL TX US	321.9	32.38417	-98.17028	20090702	9999	9999	0	0	0
GHCND:USC00416060	MORGAN MILL TX US	321.9	32.38417	-98.17028	20090703	9999	9999	0	0	0
GHCND:USC00416060	MORGAN MILL TX US	321.9	32.38417	-98.17028	20090704	9999	9999	0	0	0
GHCND:USC00416060	MORGAN MILL TX US	321.9	32.38417	-98.17028	20090705	9999	9999	5	0	0
GHCND:USC00416060	MORGAN MILL TX US	321.9	32.38417	-98.17028	20090706	9999	9999	33	0	0
GHCND:USC00416060	MORGAN MILL TX US	321.9	32.38417	-98.17028	20090707	9999	9999	0	0	0
GHCND:USC00416060	MORGAN MILL TX US	321.9	32.38417	-98.17028	20090708	9999	9999	0	0	0

STATION	STATION_NAME	ELEVATION	LATITUDE	LONGITUDE	DATE	DAPR	MDPR	PRCP	SNOW	SNWD
GHCND:USC00416060	MORGAN MILL TX US	321.9	32.38417	-98.17028	20090709	9999	9999	0	0	0
GHCND:USC00416060	MORGAN MILL TX US	321.9	32.38417	-98.17028	20090710	9999	9999	0	0	0
GHCND:USC00416060	MORGAN MILL TX US	321.9	32.38417	-98.17028	20090711	9999	9999	0	0	0
GHCND:USC00416060	MORGAN MILL TX US	321.9	32.38417	-98.17028	20090712	9999	9999	0	0	0
GHCND:USC00416060	MORGAN MILL TX US	321.9	32.38417	-98.17028	20090713	9999	9999	0	0	0
GHCND:USC00416060	MORGAN MILL TX US	321.9	32.38417	-98.17028	20090714	9999	9999	0	0	0
GHCND:USC00416060	MORGAN MILL TX US	321.9	32.38417	-98.17028	20090715	9999	9999	0	0	0
GHCND:USC00416060	MORGAN MILL TX US	321.9	32.38417	-98.17028	20090716	9999	9999	0	0	0
GHCND:USC00416060	MORGAN MILL TX US	321.9	32.38417	-98.17028	20090717	9999	9999	53	0	0
GHCND:USC00416060	MORGAN MILL TX US	321.9	32.38417	-98.17028	20090718	9999	9999	0	0	0
GHCND:USC00416060	MORGAN MILL TX US	321.9	32.38417	-98.17028	20090719	9999	9999	152	0	0
GHCND:USC00416060	MORGAN MILL TX US	321.9	32.38417	-98.17028	20090720	9999	9999	0	0	0
GHCND:USC00416060	MORGAN MILL TX US	321.9	32.38417	-98.17028	20090721	9999	9999	64	0	0
GHCND:USC00416060	MORGAN MILL TX US	321.9	32.38417	-98.17028	20090722	9999	9999	48	0	0
GHCND:USC00416060	MORGAN MILL TX US	321.9	32.38417	-98.17028	20090723	9999	9999	0	0	0
GHCND:USC00416060	MORGAN MILL TX US	321.9	32.38417	-98.17028	20090724	9999	9999	13	0	0
GHCND:USC00416060	MORGAN MILL TX US	321.9	32.38417	-98.17028	20090725	9999	9999	0	0	0
GHCND:USC00416060	MORGAN MILL TX US	321.9	32.38417	-98.17028	20090726	9999	9999	0	0	0
GHCND:USC00416060	MORGAN MILL TX US	321.9	32.38417	-98.17028	20090727	9999	9999	18	0	0
GHCND:USC00416060	MORGAN MILL TX US	321.9	32.38417	-98.17028	20090728	9999	9999	188	0	0
GHCND:USC00416060	MORGAN MILL TX US	321.9	32.38417	-98.17028	20090729	9999	9999	137	0	0
GHCND:USC00416060	MORGAN MILL TX US	321.9	32.38417	-98.17028	20090730	9999	9999	267	0	0
GHCND:USC00416060	MORGAN MILL TX US	321.9	32.38417	-98.17028	20090731	9999	9999	0	0	0
GHCND:USC00416060	MORGAN MILL TX US	321.9	32.38417	-98.17028	20090801	9999	9999	196	0	0
GHCND:USC00416060	MORGAN MILL TX US	321.9	32.38417	-98.17028	20090802	9999	9999	185	0	0
GHCND:USC00416060	MORGAN MILL TX US	321.9	32.38417	-98.17028	20090803	9999	9999	0	0	0
GHCND:USC00416060	MORGAN MILL TX US	321.9	32.38417	-98.17028	20090804	9999	9999	0	0	0
GHCND:USC00416060	MORGAN MILL TX US	321.9	32.38417	-98.17028	20090805	9999	9999	0	0	0
GHCND:USC00416060	MORGAN MILL TX US	321.9	32.38417	-98.17028	20090806	9999	9999	0	0	0
GHCND:USC00416060	MORGAN MILL TX US	321.9	32.38417	-98.17028	20090807	9999	9999	0	0	0
GHCND:USC00416060	MORGAN MILL TX US	321.9	32.38417	-98.17028	20090808	9999	9999	0	0	0
GHCND:USC00416060	MORGAN MILL TX US	321.9	32.38417	-98.17028	20090809	9999	9999	0	0	0
GHCND:USC00416060	MORGAN MILL TX US	321.9	32.38417	-98.17028	20090810	9999	9999	0	0	0
GHCND:USC00416060	MORGAN MILL TX US	321.9	32.38417	-98.17028	20090811	9999	9999	0	0	0
GHCND:USC00416060	MORGAN MILL TX US	321.9	32.38417	-98.17028	20090812	9999	9999	3	0	0
GHCND:USC00416060	MORGAN MILL TX US	321.9	32.38417	-98.17028	20090813	9999	9999	0	0	0
GHCND:USC00416060	MORGAN MILL TX US	321.9	32.38417	-98.17028	20090814	9999	9999	13	0	0
GHCND:USC00416060	MORGAN MILL TX US	321.9	32.38417	-98.17028	20090815	9999	9999	0	0	0
GHCND:USC00416060	MORGAN MILL TX US	321.9	32.38417	-98.17028	20090816	9999	9999	0	0	0
GHCND:USC00416060	MORGAN MILL TX US	321.9	32.38417	-98.17028	20090817	9999	9999	0	0	0
GHCND:USC00416060	MORGAN MILL TX US	321.9	32.38417	-98.17028	20090818	9999	9999	0	0	0

STATION	STATION_NAME	ELEVATION	LATITUDE	LONGITUDE	DATE	DAPR	MDPR	PRCP	SNOW	SNWD
GHCND:USC00416060	MORGAN MILL TX US	321.9	32.38417	-98.17028	20090819	9999	9999	0	0	0
GHCND:USC00416060	MORGAN MILL TX US	321.9	32.38417	-98.17028	20090820	9999	9999	0	0	0
GHCND:USC00416060	MORGAN MILL TX US	321.9	32.38417	-98.17028	20090821	9999	9999	0	0	0
GHCND:USC00416060	MORGAN MILL TX US	321.9	32.38417	-98.17028	20090822	9999	9999	157	0	0
GHCND:USC00416060	MORGAN MILL TX US	321.9	32.38417	-98.17028	20090823	9999	9999	0	0	0
GHCND:USC00416060	MORGAN MILL TX US	321.9	32.38417	-98.17028	20090824	9999	9999	0	0	0
GHCND:USC00416060	MORGAN MILL TX US	321.9	32.38417	-98.17028	20090825	9999	9999	0	0	0
GHCND:USC00416060	MORGAN MILL TX US	321.9	32.38417	-98.17028	20090826	9999	9999	0	0	0
GHCND:USC00416060	MORGAN MILL TX US	321.9	32.38417	-98.17028	20090827	9999	9999	0	0	0
GHCND:USC00416060	MORGAN MILL TX US	321.9	32.38417	-98.17028	20090828	9999	9999	0	0	0
GHCND:USC00416060	MORGAN MILL TX US	321.9	32.38417	-98.17028	20090829	9999	9999	0	0	0
GHCND:USC00416060	MORGAN MILL TX US	321.9	32.38417	-98.17028	20090830	9999	9999	0	0	0
GHCND:USC00416060	MORGAN MILL TX US	321.9	32.38417	-98.17028	20090831	9999	9999	0	0	0
GHCND:USC00416060	MORGAN MILL TX US	321.9	32.38417	-98.17028	20090901	9999	9999	0	0	0
GHCND:USC00416060	MORGAN MILL TX US	321.9	32.38417	-98.17028	20090902	9999	9999	0	0	0
GHCND:USC00416060	MORGAN MILL TX US	321.9	32.38417	-98.17028	20090903	9999	9999	0	0	0
GHCND:USC00416060	MORGAN MILL TX US	321.9	32.38417	-98.17028	20090904	9999	9999	183	0	0
GHCND:USC00416060	MORGAN MILL TX US	321.9	32.38417	-98.17028	20090905	9999	9999	15	0	0
GHCND:USC00416060	MORGAN MILL TX US	321.9	32.38417	-98.17028	20090906	9999	9999	0	0	0
GHCND:USC00416060	MORGAN MILL TX US	321.9	32.38417	-98.17028	20090907	9999	9999	0	0	0
GHCND:USC00416060	MORGAN MILL TX US	321.9	32.38417	-98.17028	20090908	9999	9999	0	0	0
GHCND:USC00416060	MORGAN MILL TX US	321.9	32.38417	-98.17028	20090909	9999	9999	0	0	0
GHCND:USC00416060	MORGAN MILL TX US	321.9	32.38417	-98.17028	20090910	9999	9999	0	0	0
GHCND:USC00416060	MORGAN MILL TX US	321.9	32.38417	-98.17028	20090911	9999	9999	104	0	0
GHCND:USC00416060	MORGAN MILL TX US	321.9	32.38417	-98.17028	20090912	9999	9999	381	0	0
GHCND:USC00416060	MORGAN MILL TX US	321.9	32.38417	-98.17028	20090913	9999	9999	1298	0	0
GHCND:USC00416060	MORGAN MILL TX US	321.9	32.38417	-98.17028	20090914	9999	9999	254	0	0
GHCND:USC00416060	MORGAN MILL TX US	321.9	32.38417	-98.17028	20090915	9999	9999	0	0	0
GHCND:USC00416060	MORGAN MILL TX US	321.9	32.38417	-98.17028	20090916	9999	9999	0	0	0
GHCND:USC00416060	MORGAN MILL TX US	321.9	32.38417	-98.17028	20090917	9999	9999	0	0	0
GHCND:USC00416060	MORGAN MILL TX US	321.9	32.38417	-98.17028	20090918	9999	9999	66	0	0
GHCND:USC00416060	MORGAN MILL TX US	321.9	32.38417	-98.17028	20090919	9999	9999	0	0	0
GHCND:USC00416060	MORGAN MILL TX US	321.9	32.38417	-98.17028	20090920	9999	9999	0	0	0
GHCND:USC00416060	MORGAN MILL TX US	321.9	32.38417	-98.17028	20090921	9999	9999	0	0	0
GHCND:USC00416060	MORGAN MILL TX US	321.9	32.38417	-98.17028	20090922	9999	9999	434	0	0
GHCND:USC00416060	MORGAN MILL TX US	321.9	32.38417	-98.17028	20090923	9999	9999	0	0	0
GHCND:USC00416060	MORGAN MILL TX US	321.9	32.38417	-98.17028	20090924	9999	9999	0	0	0
GHCND:USC00416060	MORGAN MILL TX US	321.9	32.38417	-98.17028	20090925	9999	9999	8	0	0
GHCND:USC00416060	MORGAN MILL TX US	321.9	32.38417	-98.17028	20090926	9999	9999	0	0	0
GHCND:USC00416060	MORGAN MILL TX US	321.9	32.38417	-98.17028	20090927	9999	9999	0	0	0
GHCND:USC00416060	MORGAN MILL TX US	321.9	32.38417	-98.17028	20090928	9999	9999	0	0	0

STATION	STATION_NAME	ELEVATION	LATITUDE	LONGITUDE	DATE	DAPR	MDPR	PRCP	SNOW	SNWD
GHCND:USC00416060	MORGAN MILL TX US	321.9	32.38417	-98.17028	20090929	9999	9999	0	0	0
GHCND:USC00416060	MORGAN MILL TX US	321.9	32.38417	-98.17028	20090930	9999	9999	0	0	0
GHCND:USC00416060	MORGAN MILL TX US	321.9	32.38417	-98.17028	20091001	9999	9999	0	0	0
GHCND:USC00416060	MORGAN MILL TX US	321.9	32.38417	-98.17028	20091002	9999	9999	28	0	0
GHCND:USC00416060	MORGAN MILL TX US	321.9	32.38417	-98.17028	20091003	9999	9999	0	0	0
GHCND:USC00416060	MORGAN MILL TX US	321.9	32.38417	-98.17028	20091004	9999	9999	109	0	0
GHCND:USC00416060	MORGAN MILL TX US	321.9	32.38417	-98.17028	20091005	9999	9999	8	0	0
GHCND:USC00416060	MORGAN MILL TX US	321.9	32.38417	-98.17028	20091006	9999	9999	0	0	0
GHCND:USC00416060	MORGAN MILL TX US	321.9	32.38417	-98.17028	20091007	9999	9999	0	0	0
GHCND:USC00416060	MORGAN MILL TX US	321.9	32.38417	-98.17028	20091008	9999	9999	0	0	0
GHCND:USC00416060	MORGAN MILL TX US	321.9	32.38417	-98.17028	20091009	9999	9999	493	0	0
GHCND:USC00416060	MORGAN MILL TX US	321.9	32.38417	-98.17028	20091010	9999	9999	13	0	0
GHCND:USC00416060	MORGAN MILL TX US	321.9	32.38417	-98.17028	20091011	9999	9999	30	0	0
GHCND:USC00416060	MORGAN MILL TX US	321.9	32.38417	-98.17028	20091012	9999	9999	0	0	0
GHCND:USC00416060	MORGAN MILL TX US	321.9	32.38417	-98.17028	20091013	9999	9999	114	0	0
GHCND:USC00416060	MORGAN MILL TX US	321.9	32.38417	-98.17028	20091014	9999	9999	0	0	0
GHCND:USC00416060	MORGAN MILL TX US	321.9	32.38417	-98.17028	20091015	9999	9999	3	0	0
GHCND:USC00416060	MORGAN MILL TX US	321.9	32.38417	-98.17028	20091016	9999	9999	0	0	0
GHCND:USC00416060	MORGAN MILL TX US	321.9	32.38417	-98.17028	20091017	9999	9999	0	0	0
GHCND:USC00416060	MORGAN MILL TX US	321.9	32.38417	-98.17028	20091018	9999	9999	0	0	0
GHCND:USC00416060	MORGAN MILL TX US	321.9	32.38417	-98.17028	20091019	9999	9999	0	0	0
GHCND:USC00416060	MORGAN MILL TX US	321.9	32.38417	-98.17028	20091020	9999	9999	0	0	0
GHCND:USC00416060	MORGAN MILL TX US	321.9	32.38417	-98.17028	20091021	9999	9999	218	0	0
GHCND:USC00416060	MORGAN MILL TX US	321.9	32.38417	-98.17028	20091022	9999	9999	508	0	0
GHCND:USC00416060	MORGAN MILL TX US	321.9	32.38417	-98.17028	20091023	9999	9999	0	0	0
GHCND:USC00416060	MORGAN MILL TX US	321.9	32.38417	-98.17028	20091024	9999	9999	0	0	0
GHCND:USC00416060	MORGAN MILL TX US	321.9	32.38417	-98.17028	20091025	9999	9999	0	0	0
GHCND:USC00416060	MORGAN MILL TX US	321.9	32.38417	-98.17028	20091026	9999	9999	152	0	0
GHCND:USC00416060	MORGAN MILL TX US	321.9	32.38417	-98.17028	20091027	9999	9999	0	0	0
GHCND:USC00416060	MORGAN MILL TX US	321.9	32.38417	-98.17028	20091028	9999	9999	0	0	0
GHCND:USC00416060	MORGAN MILL TX US	321.9	32.38417	-98.17028	20091029	9999	9999	0	0	0
GHCND:USC00416060	MORGAN MILL TX US	321.9	32.38417	-98.17028	20091030	9999	9999	0	0	0
GHCND:USC00416060	MORGAN MILL TX US	321.9	32.38417	-98.17028	20091031	9999	9999	41	0	0
GHCND:USC00416060	MORGAN MILL TX US	321.9	32.38417	-98.17028	20091101	9999	9999	0	0	0
GHCND:USC00416060	MORGAN MILL TX US	321.9	32.38417	-98.17028	20091102	9999	9999	0	0	0
GHCND:USC00416060	MORGAN MILL TX US	321.9	32.38417	-98.17028	20091103	9999	9999	0	0	0
GHCND:USC00416060	MORGAN MILL TX US	321.9	32.38417	-98.17028	20091104	9999	9999	0	0	0
GHCND:USC00416060	MORGAN MILL TX US	321.9	32.38417	-98.17028	20091105	9999	9999	0	0	0
GHCND:USC00416060	MORGAN MILL TX US	321.9	32.38417	-98.17028	20091106	9999	9999	0	0	0
GHCND:USC00416060	MORGAN MILL TX US	321.9	32.38417	-98.17028	20091107	9999	9999	0	0	0
GHCND:USC00416060	MORGAN MILL TX US	321.9	32.38417	-98.17028	20091108	9999	9999	0	0	0





STATION	STATION_NAME	ELEVATION	LATITUDE	LONGITUDE	DATE	DAPR	MDPR	PRCP	SNOW	SNWD
GHCND:USC00416060	MORGAN MILL TX US	321.9	32.38417	-98.17028	20091220	9999	9999	0	0	0
GHCND:USC00416060	MORGAN MILL TX US	321.9	32.38417	-98.17028	20091221	9999	9999	0	0	0
GHCND:USC00416060	MORGAN MILL TX US	321.9	32.38417	-98.17028	20091222	9999	9999	0	0	0
GHCND:USC00416060	MORGAN MILL TX US	321.9	32.38417	-98.17028	20091223	9999	9999	0	0	0
GHCND:USC00416060	MORGAN MILL TX US	321.9	32.38417	-98.17028	20091224	9999	9999	0	0	0
GHCND:USC00416060	MORGAN MILL TX US	321.9	32.38417	-98.17028	20091225	9999	9999	0	0	0
GHCND:USC00416060	MORGAN MILL TX US	321.9	32.38417	-98.17028	20091226	9999	9999	76	76	9999
GHCND:USC00416060	MORGAN MILL TX US	321.9	32.38417	-98.17028	20091227	9999	9999	0	0	9999
GHCND:USC00416060	MORGAN MILL TX US	321.9	32.38417	-98.17028	20091228	9999	9999	0	0	9999
GHCND:USC00416060	MORGAN MILL TX US	321.9	32.38417	-98.17028	20091229	9999	9999	0	0	0
GHCND:USC00416060	MORGAN MILL TX US	321.9	32.38417	-98.17028	20091230	9999	9999	76	25	0
GHCND:USC00416060	MORGAN MILL TX US	321.9	32.38417	-98.17028	20091231	9999	9999	0	0	0
GHCND:USC00416060	MORGAN MILL TX US	321.9	32.38417	-98.17028	20100101	9999	9999	0	0	0
GHCND:USC00416060	MORGAN MILL TX US	321.9	32.38417	-98.17028	20100102	9999	9999	0	0	0
GHCND:USC00416060	MORGAN MILL TX US	321.9	32.38417	-98.17028	20100103	9999	9999	0	0	0
GHCND:USC00416060	MORGAN MILL TX US	321.9	32.38417	-98.17028	20100104	9999	9999	0	0	0
GHCND:USC00416060	MORGAN MILL TX US	321.9	32.38417	-98.17028	20100105	9999	9999	0	0	0
GHCND:USC00416060	MORGAN MILL TX US	321.9	32.38417	-98.17028	20100106	9999	9999	0	0	0
GHCND:USC00416060	MORGAN MILL TX US	321.9	32.38417	-98.17028	20100107	9999	9999	0	0	0
GHCND:USC00416060	MORGAN MILL TX US	321.9	32.38417	-98.17028	20100108	9999	9999	0	0	0
GHCND:USC00416060	MORGAN MILL TX US	321.9	32.38417	-98.17028	20100109	9999	9999	0	0	0
GHCND:USC00416060	MORGAN MILL TX US	321.9	32.38417	-98.17028	20100110	9999	9999	0	0	0
GHCND:USC00416060	MORGAN MILL TX US	321.9	32.38417	-98.17028	20100111	9999	9999	0	0	0
GHCND:USC00416060	MORGAN MILL TX US	321.9	32.38417	-98.17028	20100112	9999	9999	0	0	0
GHCND:USC00416060	MORGAN MILL TX US	321.9	32.38417	-98.17028	20100113	9999	9999	0	0	0
GHCND:USC00416060	MORGAN MILL TX US	321.9	32.38417	-98.17028	20100114	9999	9999	0	0	0
GHCND:USC00416060	MORGAN MILL TX US	321.9	32.38417	-98.17028	20100115	9999	9999	0	0	0
GHCND:USC00416060	MORGAN MILL TX US	321.9	32.38417	-98.17028	20100116	9999	9999	38	0	0
GHCND:USC00416060	MORGAN MILL TX US	321.9	32.38417	-98.17028	20100117	9999	9999	0	0	0
GHCND:USC00416060	MORGAN MILL TX US	321.9	32.38417	-98.17028	20100118	9999	9999	0	0	0
GHCND:USC00416060	MORGAN MILL TX US	321.9	32.38417	-98.17028	20100119	9999	9999	0	0	0
GHCND:USC00416060	MORGAN MILL TX US	321.9	32.38417	-98.17028	20100120	9999	9999	0	0	0
GHCND:USC00416060	MORGAN MILL TX US	321.9	32.38417	-98.17028	20100121	9999	9999	0	0	0
GHCND:USC00416060	MORGAN MILL TX US	321.9	32.38417	-98.17028	20100122	9999	9999	0	0	0
GHCND:USC00416060	MORGAN MILL TX US	321.9	32.38417	-98.17028	20100123	9999	9999	0	0	0
GHCND:USC00416060	MORGAN MILL TX US	321.9	32.38417	-98.17028	20100124	9999	9999	58	0	0
GHCND:USC00416060	MORGAN MILL TX US	321.9	32.38417	-98.17028	20100125	9999	9999	0	0	0
GHCND:USC00416060	MORGAN MILL TX US	321.9	32.38417	-98.17028	20100126	9999	9999	0	0	0
GHCND:USC00416060	MORGAN MILL TX US	321.9	32.38417	-98.17028	20100127	9999	9999	0	0	0
GHCND:USC00416060	MORGAN MILL TX US	321.9	32.38417	-98.17028	20100128	9999	9999	0	0	0
GHCND:USC00416060	MORGAN MILL TX US	321.9	32.38417	-98.17028	20100129	9999	9999	559	0	0

STATION	STATION_NAME	ELEVATION	LATITUDE	LONGITUDE	DATE	DAPR	MDPR	PRCP	SNOW	SNWD
GHCND:USC00416060	MORGAN MILL TX US	321.9	32.38417	-98.17028	20100130	9999	9999	0	0	0
GHCND:USC00416060	MORGAN MILL TX US	321.9	32.38417	-98.17028	20100131	9999	9999	132	0	0
GHCND:USC00416060	MORGAN MILL TX US	321.9	32.38417	-98.17028	20100201	9999	9999	0	0	0
GHCND:USC00416060	MORGAN MILL TX US	321.9	32.38417	-98.17028	20100202	9999	9999	0	0	0
GHCND:USC00416060	MORGAN MILL TX US	321.9	32.38417	-98.17028	20100203	9999	9999	0	0	0
GHCND:USC00416060	MORGAN MILL TX US	321.9	32.38417	-98.17028	20100204	9999	9999	406	0	0
GHCND:USC00416060	MORGAN MILL TX US	321.9	32.38417	-98.17028	20100205	9999	9999	0	0	0
GHCND:USC00416060	MORGAN MILL TX US	321.9	32.38417	-98.17028	20100206	9999	9999	0	0	0
GHCND:USC00416060	MORGAN MILL TX US	321.9	32.38417	-98.17028	20100207	9999	9999	0	0	0
GHCND:USC00416060	MORGAN MILL TX US	321.9	32.38417	-98.17028	20100208	9999	9999	0	0	0
GHCND:USC00416060	MORGAN MILL TX US	321.9	32.38417	-98.17028	20100209	9999	9999	173	0	0
GHCND:USC00416060	MORGAN MILL TX US	321.9	32.38417	-98.17028	20100210	9999	9999	0	0	0
GHCND:USC00416060	MORGAN MILL TX US	321.9	32.38417	-98.17028	20100211	9999	9999	0	0	0
GHCND:USC00416060	MORGAN MILL TX US	321.9	32.38417	-98.17028	20100212	9999	9999	0	0	0
GHCND:USC00416060	MORGAN MILL TX US	321.9	32.38417	-98.17028	20100213	9999	9999	279	127	0
GHCND:USC00416060	MORGAN MILL TX US	321.9	32.38417	-98.17028	20100214	9999	9999	0	0	0
GHCND:USC00416060	MORGAN MILL TX US	321.9	32.38417	-98.17028	20100215	9999	9999	0	0	0
GHCND:USC00416060	MORGAN MILL TX US	321.9	32.38417	-98.17028	20100216	9999	9999	0	0	0
GHCND:USC00416060	MORGAN MILL TX US	321.9	32.38417	-98.17028	20100217	9999	9999	0	0	0
GHCND:USC00416060	MORGAN MILL TX US	321.9	32.38417	-98.17028	20100218	9999	9999	0	0	0
GHCND:USC00416060	MORGAN MILL TX US	321.9	32.38417	-98.17028	20100219	9999	9999	0	0	0
GHCND:USC00416060	MORGAN MILL TX US	321.9	32.38417	-98.17028	20100220	9999	9999	0	0	0
GHCND:USC00416060	MORGAN MILL TX US	321.9	32.38417	-98.17028	20100221	9999	9999	0	0	0
GHCND:USC00416060	MORGAN MILL TX US	321.9	32.38417	-98.17028	20100222	9999	9999	0	0	0
GHCND:USC00416060	MORGAN MILL TX US	321.9	32.38417	-98.17028	20100223	9999	9999	0	0	0
GHCND:USC00416060	MORGAN MILL TX US	321.9	32.38417	-98.17028	20100224	9999	9999	36	25	9999
GHCND:USC00416060	MORGAN MILL TX US	321.9	32.38417	-98.17028	20100225	9999	9999	0	0	9999
GHCND:USC00416060	MORGAN MILL TX US	321.9	32.38417	-98.17028	20100226	9999	9999	0	0	0
GHCND:USC00416060	MORGAN MILL TX US	321.9	32.38417	-98.17028	20100227	9999	9999	0	0	0
GHCND:USC00416060	MORGAN MILL TX US	321.9	32.38417	-98.17028	20100228	9999	9999	0	0	0
GHCND:USC00416060	MORGAN MILL TX US	321.9	32.38417	-98.17028	20100301	9999	9999	0	0	0
GHCND:USC00416060	MORGAN MILL TX US	321.9	32.38417	-98.17028	20100302	9999	9999	0	0	0
GHCND:USC00416060	MORGAN MILL TX US	321.9	32.38417	-98.17028	20100303	9999	9999	127	0	0
GHCND:USC00416060	MORGAN MILL TX US	321.9	32.38417	-98.17028	20100304	9999	9999	0	0	0
GHCND:USC00416060	MORGAN MILL TX US	321.9	32.38417	-98.17028	20100305	9999	9999	0	0	0
GHCND:USC00416060	MORGAN MILL TX US	321.9	32.38417	-98.17028	20100306	9999	9999	0	0	0
GHCND:USC00416060	MORGAN MILL TX US	321.9	32.38417	-98.17028	20100307	9999	9999	0	0	0
GHCND:USC00416060	MORGAN MILL TX US	321.9	32.38417	-98.17028	20100308	9999	9999	51	0	0
GHCND:USC00416060	MORGAN MILL TX US	321.9	32.38417	-98.17028	20100309	9999	9999	81	0	0
GHCND:USC00416060	MORGAN MILL TX US	321.9	32.38417	-98.17028	20100310	9999	9999	0	0	0
GHCND:USC00416060	MORGAN MILL TX US	321.9	32.38417	-98.17028	20100311	9999	9999	10	0	0

STATION	STATION_NAME	ELEVATION	LATITUDE	LONGITUDE	DATE	DAPR	MDPR	PRCP	SNOW	SNWD
GHCND:USC00416060	MORGAN MILL TX US	321.9	32.38417	-98.17028	20100312	9999	9999	5	0	0
GHCND:USC00416060	MORGAN MILL TX US	321.9	32.38417	-98.17028	20100313	9999	9999	0	0	0
GHCND:USC00416060	MORGAN MILL TX US	321.9	32.38417	-98.17028	20100314	9999	9999	0	0	0
GHCND:USC00416060	MORGAN MILL TX US	321.9	32.38417	-98.17028	20100315	9999	9999	0	0	0
GHCND:USC00416060	MORGAN MILL TX US	321.9	32.38417	-98.17028	20100316	9999	9999	0	0	0
GHCND:USC00416060	MORGAN MILL TX US	321.9	32.38417	-98.17028	20100317	9999	9999	0	0	0
GHCND:USC00416060	MORGAN MILL TX US	321.9	32.38417	-98.17028	20100318	9999	9999	142	0	0
GHCND:USC00416060	MORGAN MILL TX US	321.9	32.38417	-98.17028	20100319	9999	9999	0	0	0
GHCND:USC00416060	MORGAN MILL TX US	321.9	32.38417	-98.17028	20100320	9999	9999	269	0	0
GHCND:USC00416060	MORGAN MILL TX US	321.9	32.38417	-98.17028	20100321	9999	9999	0	0	0
GHCND:USC00416060	MORGAN MILL TX US	321.9	32.38417	-98.17028	20100322	9999	9999	8	0	0
GHCND:USC00416060	MORGAN MILL TX US	321.9	32.38417	-98.17028	20100323	9999	9999	0	0	0
GHCND:USC00416060	MORGAN MILL TX US	321.9	32.38417	-98.17028	20100324	9999	9999	0	0	0
GHCND:USC00416060	MORGAN MILL TX US	321.9	32.38417	-98.17028	20100325	9999	9999	112	0	0
GHCND:USC00416060	MORGAN MILL TX US	321.9	32.38417	-98.17028	20100326	9999	9999	0	0	0
GHCND:USC00416060	MORGAN MILL TX US	321.9	32.38417	-98.17028	20100327	9999	9999	0	0	0
GHCND:USC00416060	MORGAN MILL TX US	321.9	32.38417	-98.17028	20100328	9999	9999	0	0	0
GHCND:USC00416060	MORGAN MILL TX US	321.9	32.38417	-98.17028	20100329	9999	9999	0	0	0
GHCND:USC00416060	MORGAN MILL TX US	321.9	32.38417	-98.17028	20100330	9999	9999	0	0	0
GHCND:USC00416060	MORGAN MILL TX US	321.9	32.38417	-98.17028	20100331	9999	9999	0	0	0
GHCND:USC00416060	MORGAN MILL TX US	321.9	32.38417	-98.17028	20100401	9999	9999	0	0	0
GHCND:USC00416060	MORGAN MILL TX US	321.9	32.38417	-98.17028	20100402	9999	9999	0	0	0
GHCND:USC00416060	MORGAN MILL TX US	321.9	32.38417	-98.17028	20100403	9999	9999	0	0	0
GHCND:USC00416060	MORGAN MILL TX US	321.9	32.38417	-98.17028	20100404	9999	9999	0	0	0
GHCND:USC00416060	MORGAN MILL TX US	321.9	32.38417	-98.17028	20100405	9999	9999	10	0	0
GHCND:USC00416060	MORGAN MILL TX US	321.9	32.38417	-98.17028	20100406	9999	9999	0	0	0
GHCND:USC00416060	MORGAN MILL TX US	321.9	32.38417	-98.17028	20100407	9999	9999	0	0	0
GHCND:USC00416060	MORGAN MILL TX US	321.9	32.38417	-98.17028	20100408	9999	9999	0	0	0
GHCND:USC00416060	MORGAN MILL TX US	321.9	32.38417	-98.17028	20100409	9999	9999	0	0	0
GHCND:USC00416060	MORGAN MILL TX US	321.9	32.38417	-98.17028	20100410	9999	9999	0	0	0
GHCND:USC00416060	MORGAN MILL TX US	321.9	32.38417	-98.17028	20100411	9999	9999	0	0	0
GHCND:USC00416060	MORGAN MILL TX US	321.9	32.38417	-98.17028	20100412	9999	9999	0	0	0
GHCND:USC00416060	MORGAN MILL TX US	321.9	32.38417	-98.17028	20100413	9999	9999	0	0	0
GHCND:USC00416060	MORGAN MILL TX US	321.9	32.38417	-98.17028	20100414	9999	9999	0	0	0
GHCND:USC00416060	MORGAN MILL TX US	321.9	32.38417	-98.17028	20100415	9999	9999	0	0	0
GHCND:USC00416060	MORGAN MILL TX US	321.9	32.38417	-98.17028	20100416	9999	9999	5	0	0
GHCND:USC00416060	MORGAN MILL TX US	321.9	32.38417	-98.17028	20100417	9999	9999	241	0	0
GHCND:USC00416060	MORGAN MILL TX US	321.9	32.38417	-98.17028	20100418	9999	9999	0	0	0
GHCND:USC00416060	MORGAN MILL TX US	321.9	32.38417	-98.17028	20100419	9999	9999	160	0	0
GHCND:USC00416060	MORGAN MILL TX US	321.9	32.38417	-98.17028	20100420	9999	9999	0	0	0
GHCND:USC00416060	MORGAN MILL TX US	321.9	32.38417	-98.17028	20100421	9999	9999	0	0	0



STATION	STATION_NAME	ELEVATION	LATITUDE	LONGITUDE	DATE	DAPR	MDPR	PRCP	SNOW	SNWD
GHCND:USC00416060	MORGAN MILL TX US	321.9	32.38417	-98.17028	20100602	9999	9999	0	0	0
GHCND:USC00416060	MORGAN MILL TX US	321.9	32.38417	-98.17028	20100603	9999	9999	0	0	0
GHCND:USC00416060	MORGAN MILL TX US	321.9	32.38417	-98.17028	20100604	9999	9999	46	0	0
GHCND:USC00416060	MORGAN MILL TX US	321.9	32.38417	-98.17028	20100605	9999	9999	0	0	0
GHCND:USC00416060	MORGAN MILL TX US	321.9	32.38417	-98.17028	20100606	9999	9999	0	0	0
GHCND:USC00416060	MORGAN MILL TX US	321.9	32.38417	-98.17028	20100607	9999	9999	0	0	0
GHCND:USC00416060	MORGAN MILL TX US	321.9	32.38417	-98.17028	20100608	9999	9999	0	0	0
GHCND:USC00416060	MORGAN MILL TX US	321.9	32.38417	-98.17028	20100609	9999	9999	0	0	0
GHCND:USC00416060	MORGAN MILL TX US	321.9	32.38417	-98.17028	20100610	9999	9999	0	0	0
GHCND:USC00416060	MORGAN MILL TX US	321.9	32.38417	-98.17028	20100611	9999	9999	0	0	0
GHCND:USC00416060	MORGAN MILL TX US	321.9	32.38417	-98.17028	20100612	9999	9999	0	0	0
GHCND:USC00416060	MORGAN MILL TX US	321.9	32.38417	-98.17028	20100613	9999	9999	0	0	0
GHCND:USC00416060	MORGAN MILL TX US	321.9	32.38417	-98.17028	20100614	9999	9999	0	0	0
GHCND:USC00416060	MORGAN MILL TX US	321.9	32.38417	-98.17028	20100615	9999	9999	132	0	0
GHCND:USC00416060	MORGAN MILL TX US	321.9	32.38417	-98.17028	20100616	9999	9999	0	0	0
GHCND:USC00416060	MORGAN MILL TX US	321.9	32.38417	-98.17028	20100617	9999	9999	0	0	0
GHCND:USC00416060	MORGAN MILL TX US	321.9	32.38417	-98.17028	20100618	9999	9999	0	0	0
GHCND:USC00416060	MORGAN MILL TX US	321.9	32.38417	-98.17028	20100619	9999	9999	0	0	0
GHCND:USC00416060	MORGAN MILL TX US	321.9	32.38417	-98.17028	20100620	9999	9999	0	0	0
GHCND:USC00416060	MORGAN MILL TX US	321.9	32.38417	-98.17028	20100621	9999	9999	0	0	0
GHCND:USC00416060	MORGAN MILL TX US	321.9	32.38417	-98.17028	20100622	9999	9999	0	0	0
GHCND:USC00416060	MORGAN MILL TX US	321.9	32.38417	-98.17028	20100623	9999	9999	0	0	0
GHCND:USC00416060	MORGAN MILL TX US	321.9	32.38417	-98.17028	20100624	9999	9999	0	0	0
GHCND:USC00416060	MORGAN MILL TX US	321.9	32.38417	-98.17028	20100625	9999	9999	0	0	0
GHCND:USC00416060	MORGAN MILL TX US	321.9	32.38417	-98.17028	20100626	9999	9999	191	0	0
GHCND:USC00416060	MORGAN MILL TX US	321.9	32.38417	-98.17028	20100627	9999	9999	0	0	0
GHCND:USC00416060	MORGAN MILL TX US	321.9	32.38417	-98.17028	20100628	9999	9999	0	0	0
GHCND:USC00416060	MORGAN MILL TX US	321.9	32.38417	-98.17028	20100629	9999	9999	0	0	0
GHCND:USC00416060	MORGAN MILL TX US	321.9	32.38417	-98.17028	20100630	9999	9999	114	0	0
GHCND:USC00416060	MORGAN MILL TX US	321.9	32.38417	-98.17028	20100701	9999	9999	0	0	0
GHCND:USC00416060	MORGAN MILL TX US	321.9	32.38417	-98.17028	20100702	9999	9999	38	0	0
GHCND:USC00416060	MORGAN MILL TX US	321.9	32.38417	-98.17028	20100703	9999	9999	56	0	0
GHCND:USC00416060	MORGAN MILL TX US	321.9	32.38417	-98.17028	20100704	9999	9999	0	0	0
GHCND:USC00416060	MORGAN MILL TX US	321.9	32.38417	-98.17028	20100705	9999	9999	0	0	0
GHCND:USC00416060	MORGAN MILL TX US	321.9	32.38417	-98.17028	20100706	9999	9999	0	0	0
GHCND:USC00416060	MORGAN MILL TX US	321.9	32.38417	-98.17028	20100707	9999	9999	0	0	0
GHCND:USC00416060	MORGAN MILL TX US	321.9	32.38417	-98.17028	20100708	9999	9999	13	0	0
GHCND:USC00416060	MORGAN MILL TX US	321.9	32.38417	-98.17028	20100709	9999	9999	33	0	0
GHCND:USC00416060	MORGAN MILL TX US	321.9	32.38417	-98.17028	20100710	9999	9999	391	0	0
GHCND:USC00416060	MORGAN MILL TX US	321.9	32.38417	-98.17028	20100711	9999	9999	0	0	0
GHCND:USC00416060	MORGAN MILL TX US	321.9	32.38417	-98.17028	20100712	9999	9999	0	0	0

































STATION	STATION_NAME	ELEVATION	LATITUDE	LONGITUDE	DATE	DAPR	MDPR	PRCP	SNOW	SNWD
GHCND:USC00416060	MORGAN MILL TX US	321.9	32.38417	-98.17028	20120210	9999	9999	0	9999	9999
GHCND:USC00416060	MORGAN MILL TX US	321.9	32.38417	-98.17028	20120211	9999	9999	0	9999	9999
GHCND:USC00416060	MORGAN MILL TX US	321.9	32.38417	-98.17028	20120212	9999	9999	79	9999	9999
GHCND:USC00416060	MORGAN MILL TX US	321.9	32.38417	-98.17028	20120213	9999	9999	0	9999	9999
GHCND:USC00416060	MORGAN MILL TX US	321.9	32.38417	-98.17028	20120214	9999	9999	0	9999	9999
GHCND:USC00416060	MORGAN MILL TX US	321.9	32.38417	-98.17028	20120215	9999	9999	0	9999	9999
GHCND:USC00416060	MORGAN MILL TX US	321.9	32.38417	-98.17028	20120216	9999	9999	0	9999	9999
GHCND:USC00416060	MORGAN MILL TX US	321.9	32.38417	-98.17028	20120217	9999	9999	0	9999	9999
GHCND:USC00416060	MORGAN MILL TX US	321.9	32.38417	-98.17028	20120218	9999	9999	0	9999	9999
GHCND:USC00416060	MORGAN MILL TX US	321.9	32.38417	-98.17028	20120219	9999	9999	587	9999	9999
GHCND:USC00416060	MORGAN MILL TX US	321.9	32.38417	-98.17028	20120220	9999	9999	0	9999	9999
GHCND:USC00416060	MORGAN MILL TX US	321.9	32.38417	-98.17028	20120221	9999	9999	0	9999	9999
GHCND:USC00416060	MORGAN MILL TX US	321.9	32.38417	-98.17028	20120222	9999	9999	0	9999	9999
GHCND:USC00416060	MORGAN MILL TX US	321.9	32.38417	-98.17028	20120223	9999	9999	0	9999	9999
GHCND:USC00416060	MORGAN MILL TX US	321.9	32.38417	-98.17028	20120224	9999	9999	0	9999	9999
GHCND:USC00416060	MORGAN MILL TX US	321.9	32.38417	-98.17028	20120225	9999	9999	0	9999	9999
GHCND:USC00416060	MORGAN MILL TX US	321.9	32.38417	-98.17028	20120226	9999	9999	0	9999	9999
GHCND:USC00416060	MORGAN MILL TX US	321.9	32.38417	-98.17028	20120227	9999	9999	0	9999	9999
GHCND:USC00416060	MORGAN MILL TX US	321.9	32.38417	-98.17028	20120228	9999	9999	0	9999	9999
GHCND:USC00416060	MORGAN MILL TX US	321.9	32.38417	-98.17028	20120229	9999	9999	0	9999	9999
GHCND:USC00416060	MORGAN MILL TX US	321.9	32.38417	-98.17028	20120310	9999	9999	561	9999	9999
GHCND:USC00416060	MORGAN MILL TX US	321.9	32.38417	-98.17028	20120320	9999	9999	622	9999	9999
GHCND:USC00416060	MORGAN MILL TX US	321.9	32.38417	-98.17028	20120322	9999	9999	13	9999	9999
GHCND:USC00416060	MORGAN MILL TX US	321.9	32.38417	-98.17028	20120404	9999	9999	142	9999	9999
GHCND:USC00416060	MORGAN MILL TX US	321.9	32.38417	-98.17028	20120421	9999	9999	38	9999	9999
GHCND:USC00416060	MORGAN MILL TX US	321.9	32.38417	-98.17028	20120507	9999	9999	386	9999	9999
GHCND:USC00416060	MORGAN MILL TX US	321.9	32.38417	-98.17028	20120508	9999	9999	28	9999	9999
GHCND:USC00416060	MORGAN MILL TX US	321.9	32.38417	-98.17028	20120511	9999	9999	196	9999	9999
GHCND:USC00416060	MORGAN MILL TX US	321.9	32.38417	-98.17028	20120529	9999	9999	76	9999	9999
GHCND:USC00416060	MORGAN MILL TX US	321.9	32.38417	-98.17028	20120531	9999	9999	25	9999	9999
GHCND:USC00416060	MORGAN MILL TX US	321.9	32.38417	-98.17028	20120601	9999	9999	0	9999	9999
GHCND:USC00416060	MORGAN MILL TX US	321.9	32.38417	-98.17028	20120602	9999	9999	0	9999	9999
GHCND:USC00416060	MORGAN MILL TX US	321.9	32.38417	-98.17028	20120603	9999	9999	0	9999	9999
GHCND:USC00416060	MORGAN MILL TX US	321.9	32.38417	-98.17028	20120604	9999	9999	0	9999	9999
GHCND:USC00416060	MORGAN MILL TX US	321.9	32.38417	-98.17028	20120605	9999	9999	0	9999	9999
GHCND:USC00416060	MORGAN MILL TX US	321.9	32.38417	-98.17028	20120606	9999	9999	0	9999	9999
GHCND:USC00416060	MORGAN MILL TX US	321.9	32.38417	-98.17028	20120607	9999	9999	432	9999	9999
GHCND:USC00416060	MORGAN MILL TX US	321.9	32.38417	-98.17028	20120608	9999	9999	51	9999	9999
GHCND:USC00416060	MORGAN MILL TX US	321.9	32.38417	-98.17028	20120609	9999	9999	0	9999	9999
GHCND:USC00416060	MORGAN MILL TX US	321.9	32.38417	-98.17028	20120610	9999	9999	0	9999	9999
GHCND:USC00416060	MORGAN MILL TX US	321.9	32.38417	-98.17028	20120611	9999	9999	0	9999	9999



STATION	STATION_NAME	ELEVATION	LATITUDE	LONGITUDE	DATE	DAPR	MDPR	PRCP	SNOW	SNWD
GHCND:USC00416060	MORGAN MILL TX US	321.9	32.38417	-98.17028	20120723	9999	9999	76	9999	9999
GHCND:USC00416060	MORGAN MILL TX US	321.9	32.38417	-98.17028	20120724	9999	9999	0	9999	9999
GHCND:USC00416060	MORGAN MILL TX US	321.9	32.38417	-98.17028	20120725	9999	9999	0	9999	9999
GHCND:USC00416060	MORGAN MILL TX US	321.9	32.38417	-98.17028	20120726	9999	9999	0	9999	9999
GHCND:USC00416060	MORGAN MILL TX US	321.9	32.38417	-98.17028	20120727	9999	9999	0	9999	9999
GHCND:USC00416060	MORGAN MILL TX US	321.9	32.38417	-98.17028	20120728	9999	9999	0	9999	9999
GHCND:USC00416060	MORGAN MILL TX US	321.9	32.38417	-98.17028	20120729	9999	9999	0	9999	9999
GHCND:USC00416060	MORGAN MILL TX US	321.9	32.38417	-98.17028	20120730	9999	9999	0	9999	9999
GHCND:USC00416060	MORGAN MILL TX US	321.9	32.38417	-98.17028	20120731	9999	9999	0	9999	9999
GHCND:USC00416060	MORGAN MILL TX US	321.9	32.38417	-98.17028	20120813	9999	9999	76	9999	9999
GHCND:USC00416060	MORGAN MILL TX US	321.9	32.38417	-98.17028	20120818	9999	9999	25	9999	9999
GHCND:USC00416060	MORGAN MILL TX US	321.9	32.38417	-98.17028	20120821	9999	9999	259	9999	9999
GHCND:USC00416060	MORGAN MILL TX US	321.9	32.38417	-98.17028	20120914	9999	9999	30	9999	9999
GHCND:USC00416060	MORGAN MILL TX US	321.9	32.38417	-98.17028	20120918	9999	9999	53	9999	9999
GHCND:USC00416060	MORGAN MILL TX US	321.9	32.38417	-98.17028	20120928	9999	9999	254	9999	9999
GHCND:USC00416060	MORGAN MILL TX US	321.9	32.3841	-98.1702	20121015	9999	9999	28	9999	9999

## Randall Lantz

**From:** NCDC CDO [noreply@noaa.gov]  
**Sent:** Tuesday, November 20, 2012 8:33 AM  
**To:** Randall Lantz  
**Subject:** Climate Data Online request 107187 complete

You are receiving this email because a request was made using this email address at the NCDC Climate Data Online website. This email is automatically created and distributed; please do not reply to this email.  
To ensure you receive emails from NCDC, please add [noreply@noaa.gov](mailto:noreply@noaa.gov) to your address book.

Having issues reading this email?  
[Click here to view in your browser.](#)



**Your data request is complete and ready to download**  
<http://www1.ncdc.noaa.gov/pub/orders/107187.csv>

### Order Summary

**Order Number:** 107187

**Order Status:** Complete

**Requested Format:** Custom GHCN-Daily CSV

**Email Address:** [rlantz@enercon.com](mailto:rlantz@enercon.com)

**Date Submitted:** 2012-11-20 9:19 EST

**Date Completed:** 2012-11-20 9:32 EST

### Period of Request

**Start Date:** 9/1/1977

**End Date:** 10/14/2012

### Documentation

**Link:** [View Documentation for ordered data](#)

### Requested Data

**Custom Options:** Station name, Geographic location

**Stations:** **GHCND:USC00411625 - CHALK MOUNTAIN, TX US**

**Data Types:** **DAPR** - Number of days included in the multiday precipitation total (MDPR)  
**SNWD** - Snow depth (mm)  
**MDPR** - Multiday precipitation total (tenths of mm; use with DAPR and DWPR, if available)  
**SNOW** - Snowfall (mm)  
**PRCP** - Precipitation (tenths of mm)

### CERTIFICATION

Certain data sets can be certified for court cases or insurance claims. Certification fees vary based on the amount of data requested. [Learn more about certification.](#)

### HELPFUL LINKS

[Track your request online](#)

[View the documentation for the data you ordered](#)

[Climate Data Online website](#)

[Report a problem](#)

### DID YOU KNOW?

The easiest way to download the files from this email is via right-click (Windows/Linux) or Command-Click (Mac)

Orders only reside on the server for up to 40 days

Data downloads are offered in multiple formats including Adobe PDF, fixed-width ASCII Text (.dat), and comma-separated value (.csv) files.

[NCDC](#) | [Climate Data Online](#) | [Check request status](#) | [CDO Help](#) | [FAQs](#) | [Data samples & documentation](#) | [Contact Us](#)

**Mailing Address:** National Climatic Data Center, Federal Building, 151 Patton Avenue, Asheville NC 28801-5001  
**Phone:** 828-271-4800 **Fax:** 828-271-4876



STATION	STATION_NAME	ELEVATION	LATITUDE	LONGITUDE	DATE	DAPR	MDPR	PRCP	SNOW	SNWD
GHCND:USC00411625	CHALK MOUNTAIN TX US	363	32.15	-97.91667	19770901	9999	9999	0	0	0
GHCND:USC00411625	CHALK MOUNTAIN TX US	363	32.15	-97.91667	19770902	9999	9999	0	0	0
GHCND:USC00411625	CHALK MOUNTAIN TX US	363	32.15	-97.91667	19770903	9999	9999	0	0	0
GHCND:USC00411625	CHALK MOUNTAIN TX US	363	32.15	-97.91667	19770904	9999	9999	0	0	0
GHCND:USC00411625	CHALK MOUNTAIN TX US	363	32.15	-97.91667	19770905	9999	9999	0	0	0
GHCND:USC00411625	CHALK MOUNTAIN TX US	363	32.15	-97.91667	19770906	9999	9999	0	0	0
GHCND:USC00411625	CHALK MOUNTAIN TX US	363	32.15	-97.91667	19770907	9999	9999	0	0	0
GHCND:USC00411625	CHALK MOUNTAIN TX US	363	32.15	-97.91667	19770908	9999	9999	544	0	0
GHCND:USC00411625	CHALK MOUNTAIN TX US	363	32.15	-97.91667	19770909	9999	9999	0	0	0
GHCND:USC00411625	CHALK MOUNTAIN TX US	363	32.15	-97.91667	19770910	9999	9999	114	0	0
GHCND:USC00411625	CHALK MOUNTAIN TX US	363	32.15	-97.91667	19770911	9999	9999	0	0	0
GHCND:USC00411625	CHALK MOUNTAIN TX US	363	32.15	-97.91667	19770912	9999	9999	0	0	0
GHCND:USC00411625	CHALK MOUNTAIN TX US	363	32.15	-97.91667	19770913	9999	9999	46	0	0
GHCND:USC00411625	CHALK MOUNTAIN TX US	363	32.15	-97.91667	19770914	9999	9999	0	0	0
GHCND:USC00411625	CHALK MOUNTAIN TX US	363	32.15	-97.91667	19770915	9999	9999	0	0	0
GHCND:USC00411625	CHALK MOUNTAIN TX US	363	32.15	-97.91667	19770916	9999	9999	0	0	0
GHCND:USC00411625	CHALK MOUNTAIN TX US	363	32.15	-97.91667	19770917	9999	9999	0	0	0
GHCND:USC00411625	CHALK MOUNTAIN TX US	363	32.15	-97.91667	19770918	9999	9999	0	0	0
GHCND:USC00411625	CHALK MOUNTAIN TX US	363	32.15	-97.91667	19770919	9999	9999	0	0	0
GHCND:USC00411625	CHALK MOUNTAIN TX US	363	32.15	-97.91667	19770920	9999	9999	0	0	0
GHCND:USC00411625	CHALK MOUNTAIN TX US	363	32.15	-97.91667	19770921	9999	9999	0	0	0
GHCND:USC00411625	CHALK MOUNTAIN TX US	363	32.15	-97.91667	19770922	9999	9999	0	0	0
GHCND:USC00411625	CHALK MOUNTAIN TX US	363	32.15	-97.91667	19770923	9999	9999	0	0	0
GHCND:USC00411625	CHALK MOUNTAIN TX US	363	32.15	-97.91667	19770924	9999	9999	0	0	0
GHCND:USC00411625	CHALK MOUNTAIN TX US	363	32.15	-97.91667	19770925	9999	9999	0	0	0
GHCND:USC00411625	CHALK MOUNTAIN TX US	363	32.15	-97.91667	19770926	9999	9999	0	0	0
GHCND:USC00411625	CHALK MOUNTAIN TX US	363	32.15	-97.91667	19770927	9999	9999	0	0	0
GHCND:USC00411625	CHALK MOUNTAIN TX US	363	32.15	-97.91667	19770928	9999	9999	0	0	0
GHCND:USC00411625	CHALK MOUNTAIN TX US	363	32.15	-97.91667	19770929	9999	9999	0	0	0
GHCND:USC00411625	CHALK MOUNTAIN TX US	363	32.15	-97.91667	19770930	9999	9999	0	0	0
GHCND:USC00411625	CHALK MOUNTAIN TX US	363	32.15	-97.91667	19771001	9999	9999	0	0	0
GHCND:USC00411625	CHALK MOUNTAIN TX US	363	32.15	-97.91667	19771002	9999	9999	0	0	0
GHCND:USC00411625	CHALK MOUNTAIN TX US	363	32.15	-97.91667	19771003	9999	9999	0	0	0
GHCND:USC00411625	CHALK MOUNTAIN TX US	363	32.15	-97.91667	19771004	9999	9999	0	0	0
GHCND:USC00411625	CHALK MOUNTAIN TX US	363	32.15	-97.91667	19771005	9999	9999	0	0	0
GHCND:USC00411625	CHALK MOUNTAIN TX US	363	32.15	-97.91667	19771006	9999	9999	8	0	0
GHCND:USC00411625	CHALK MOUNTAIN TX US	363	32.15	-97.91667	19771007	9999	9999	0	0	0
GHCND:USC00411625	CHALK MOUNTAIN TX US	363	32.15	-97.91667	19771008	9999	9999	61	0	0
GHCND:USC00411625	CHALK MOUNTAIN TX US	363	32.15	-97.91667	19771009	9999	9999	0	0	0
GHCND:USC00411625	CHALK MOUNTAIN TX US	363	32.15	-97.91667	19771010	9999	9999	8	0	0
GHCND:USC00411625	CHALK MOUNTAIN TX US	363	32.15	-97.91667	19771011	9999	9999	25	0	0
GHCND:USC00411625	CHALK MOUNTAIN TX US	363	32.15	-97.91667	19771012	9999	9999	0	0	0





STATION	STATION_NAME	ELEVATION	LATITUDE	LONGITUDE	DATE	DAPR	MDPR	PRCP	SNOW	SNWD
GHCND:USC00411625	CHALK MOUNTAIN TX US	363	32.15	-97.91667	19780105	9999	9999	0	0	0
GHCND:USC00411625	CHALK MOUNTAIN TX US	363	32.15	-97.91667	19780106	9999	9999	0	0	0
GHCND:USC00411625	CHALK MOUNTAIN TX US	363	32.15	-97.91667	19780107	9999	9999	0	0	0
GHCND:USC00411625	CHALK MOUNTAIN TX US	363	32.15	-97.91667	19780108	9999	9999	0	0	0
GHCND:USC00411625	CHALK MOUNTAIN TX US	363	32.15	-97.91667	19780109	9999	9999	0	0	0
GHCND:USC00411625	CHALK MOUNTAIN TX US	363	32.15	-97.91667	19780110	9999	9999	0	0	0
GHCND:USC00411625	CHALK MOUNTAIN TX US	363	32.15	-97.91667	19780111	9999	9999	0	0	0
GHCND:USC00411625	CHALK MOUNTAIN TX US	363	32.15	-97.91667	19780112	9999	9999	102	25	25
GHCND:USC00411625	CHALK MOUNTAIN TX US	363	32.15	-97.91667	19780113	9999	9999	0	0	25
GHCND:USC00411625	CHALK MOUNTAIN TX US	363	32.15	-97.91667	19780114	9999	9999	0	0	0
GHCND:USC00411625	CHALK MOUNTAIN TX US	363	32.15	-97.91667	19780115	9999	9999	0	0	0
GHCND:USC00411625	CHALK MOUNTAIN TX US	363	32.15	-97.91667	19780116	9999	9999	25	0	0
GHCND:USC00411625	CHALK MOUNTAIN TX US	363	32.15	-97.91667	19780117	9999	9999	0	0	0
GHCND:USC00411625	CHALK MOUNTAIN TX US	363	32.15	-97.91667	19780118	9999	9999	0	0	0
GHCND:USC00411625	CHALK MOUNTAIN TX US	363	32.15	-97.91667	19780119	9999	9999	91	64	76
GHCND:USC00411625	CHALK MOUNTAIN TX US	363	32.15	-97.91667	19780120	9999	9999	0	0	25
GHCND:USC00411625	CHALK MOUNTAIN TX US	363	32.15	-97.91667	19780121	9999	9999	0	0	0
GHCND:USC00411625	CHALK MOUNTAIN TX US	363	32.15	-97.91667	19780122	9999	9999	127	102	102
GHCND:USC00411625	CHALK MOUNTAIN TX US	363	32.15	-97.91667	19780123	9999	9999	0	0	0
GHCND:USC00411625	CHALK MOUNTAIN TX US	363	32.15	-97.91667	19780124	9999	9999	0	0	0
GHCND:USC00411625	CHALK MOUNTAIN TX US	363	32.15	-97.91667	19780125	9999	9999	13	0	0
GHCND:USC00411625	CHALK MOUNTAIN TX US	363	32.15	-97.91667	19780126	9999	9999	0	0	0
GHCND:USC00411625	CHALK MOUNTAIN TX US	363	32.15	-97.91667	19780127	9999	9999	0	0	0
GHCND:USC00411625	CHALK MOUNTAIN TX US	363	32.15	-97.91667	19780128	9999	9999	0	0	0
GHCND:USC00411625	CHALK MOUNTAIN TX US	363	32.15	-97.91667	19780129	9999	9999	0	0	0
GHCND:USC00411625	CHALK MOUNTAIN TX US	363	32.15	-97.91667	19780130	9999	9999	0	0	0
GHCND:USC00411625	CHALK MOUNTAIN TX US	363	32.15	-97.91667	19780131	9999	9999	25	0	0
GHCND:USC00411625	CHALK MOUNTAIN TX US	363	32.15	-97.91667	19780201	9999	9999	79	9999	0
GHCND:USC00411625	CHALK MOUNTAIN TX US	363	32.15	-97.91667	19780202	9999	9999	0	9999	0
GHCND:USC00411625	CHALK MOUNTAIN TX US	363	32.15	-97.91667	19780203	9999	9999	0	9999	0
GHCND:USC00411625	CHALK MOUNTAIN TX US	363	32.15	-97.91667	19780204	9999	9999	0	9999	0
GHCND:USC00411625	CHALK MOUNTAIN TX US	363	32.15	-97.91667	19780205	9999	9999	0	9999	0
GHCND:USC00411625	CHALK MOUNTAIN TX US	363	32.15	-97.91667	19780206	9999	9999	0	9999	0
GHCND:USC00411625	CHALK MOUNTAIN TX US	363	32.15	-97.91667	19780207	9999	9999	102	9999	25
GHCND:USC00411625	CHALK MOUNTAIN TX US	363	32.15	-97.91667	19780208	9999	9999	76	9999	25
GHCND:USC00411625	CHALK MOUNTAIN TX US	363	32.15	-97.91667	19780209	9999	9999	0	9999	25
GHCND:USC00411625	CHALK MOUNTAIN TX US	363	32.15	-97.91667	19780210	9999	9999	25	9999	25
GHCND:USC00411625	CHALK MOUNTAIN TX US	363	32.15	-97.91667	19780211	9999	9999	0	9999	9999
GHCND:USC00411625	CHALK MOUNTAIN TX US	363	32.15	-97.91667	19780212	9999	9999	114	9999	9999
GHCND:USC00411625	CHALK MOUNTAIN TX US	363	32.15	-97.91667	19780213	9999	9999	155	9999	9999
GHCND:USC00411625	CHALK MOUNTAIN TX US	363	32.15	-97.91667	19780214	9999	9999	0	9999	9999
GHCND:USC00411625	CHALK MOUNTAIN TX US	363	32.15	-97.91667	19780215	9999	9999	30	9999	51

STATION	STATION_NAME	ELEVATION	LATITUDE	LONGITUDE	DATE	DAPR	MDPR	PRCP	SNOW	SNWD
GHCND:USC00411625	CHALK MOUNTAIN TX US	363	32.15	-97.91667	19780216	9999	9999	0	9999	9999
GHCND:USC00411625	CHALK MOUNTAIN TX US	363	32.15	-97.91667	19780217	9999	9999	165	9999	127
GHCND:USC00411625	CHALK MOUNTAIN TX US	363	32.15	-97.91667	19780218	9999	9999	25	9999	127
GHCND:USC00411625	CHALK MOUNTAIN TX US	363	32.15	-97.91667	19780219	9999	9999	0	9999	51
GHCND:USC00411625	CHALK MOUNTAIN TX US	363	32.15	-97.91667	19780220	9999	9999	0	9999	0
GHCND:USC00411625	CHALK MOUNTAIN TX US	363	32.15	-97.91667	19780221	9999	9999	0	9999	0
GHCND:USC00411625	CHALK MOUNTAIN TX US	363	32.15	-97.91667	19780222	9999	9999	0	9999	0
GHCND:USC00411625	CHALK MOUNTAIN TX US	363	32.15	-97.91667	19780223	9999	9999	0	9999	0
GHCND:USC00411625	CHALK MOUNTAIN TX US	363	32.15	-97.91667	19780224	9999	9999	0	9999	0
GHCND:USC00411625	CHALK MOUNTAIN TX US	363	32.15	-97.91667	19780225	9999	9999	0	9999	0
GHCND:USC00411625	CHALK MOUNTAIN TX US	363	32.15	-97.91667	19780226	9999	9999	0	9999	0
GHCND:USC00411625	CHALK MOUNTAIN TX US	363	32.15	-97.91667	19780227	9999	9999	0	9999	0
GHCND:USC00411625	CHALK MOUNTAIN TX US	363	32.15	-97.91667	19780228	9999	9999	0	9999	0
GHCND:USC00411625	CHALK MOUNTAIN TX US	363	32.15	-97.91667	19780301	9999	9999	0	0	0
GHCND:USC00411625	CHALK MOUNTAIN TX US	363	32.15	-97.91667	19780302	9999	9999	0	0	0
GHCND:USC00411625	CHALK MOUNTAIN TX US	363	32.15	-97.91667	19780303	9999	9999	0	0	0
GHCND:USC00411625	CHALK MOUNTAIN TX US	363	32.15	-97.91667	19780304	9999	9999	30	51	25
GHCND:USC00411625	CHALK MOUNTAIN TX US	363	32.15	-97.91667	19780305	9999	9999	0	0	0
GHCND:USC00411625	CHALK MOUNTAIN TX US	363	32.15	-97.91667	19780306	9999	9999	0	0	0
GHCND:USC00411625	CHALK MOUNTAIN TX US	363	32.15	-97.91667	19780307	9999	9999	69	0	0
GHCND:USC00411625	CHALK MOUNTAIN TX US	363	32.15	-97.91667	19780308	9999	9999	0	0	0
GHCND:USC00411625	CHALK MOUNTAIN TX US	363	32.15	-97.91667	19780309	9999	9999	0	0	0
GHCND:USC00411625	CHALK MOUNTAIN TX US	363	32.15	-97.91667	19780310	9999	9999	0	0	0
GHCND:USC00411625	CHALK MOUNTAIN TX US	363	32.15	-97.91667	19780311	9999	9999	0	0	0
GHCND:USC00411625	CHALK MOUNTAIN TX US	363	32.15	-97.91667	19780312	9999	9999	0	0	0
GHCND:USC00411625	CHALK MOUNTAIN TX US	363	32.15	-97.91667	19780313	9999	9999	0	0	0
GHCND:USC00411625	CHALK MOUNTAIN TX US	363	32.15	-97.91667	19780314	9999	9999	0	0	0
GHCND:USC00411625	CHALK MOUNTAIN TX US	363	32.15	-97.91667	19780315	9999	9999	0	0	0
GHCND:USC00411625	CHALK MOUNTAIN TX US	363	32.15	-97.91667	19780316	9999	9999	0	0	0
GHCND:USC00411625	CHALK MOUNTAIN TX US	363	32.15	-97.91667	19780317	9999	9999	0	0	0
GHCND:USC00411625	CHALK MOUNTAIN TX US	363	32.15	-97.91667	19780318	9999	9999	0	0	0
GHCND:USC00411625	CHALK MOUNTAIN TX US	363	32.15	-97.91667	19780319	9999	9999	0	0	0
GHCND:USC00411625	CHALK MOUNTAIN TX US	363	32.15	-97.91667	19780320	9999	9999	0	0	0
GHCND:USC00411625	CHALK MOUNTAIN TX US	363	32.15	-97.91667	19780321	9999	9999	0	0	0
GHCND:USC00411625	CHALK MOUNTAIN TX US	363	32.15	-97.91667	19780322	9999	9999	0	0	0
GHCND:USC00411625	CHALK MOUNTAIN TX US	363	32.15	-97.91667	19780323	9999	9999	0	0	0
GHCND:USC00411625	CHALK MOUNTAIN TX US	363	32.15	-97.91667	19780324	9999	9999	147	0	0
GHCND:USC00411625	CHALK MOUNTAIN TX US	363	32.15	-97.91667	19780325	9999	9999	0	0	0
GHCND:USC00411625	CHALK MOUNTAIN TX US	363	32.15	-97.91667	19780326	9999	9999	0	0	0
GHCND:USC00411625	CHALK MOUNTAIN TX US	363	32.15	-97.91667	19780327	9999	9999	0	0	0
GHCND:USC00411625	CHALK MOUNTAIN TX US	363	32.15	-97.91667	19780328	9999	9999	0	0	0
GHCND:USC00411625	CHALK MOUNTAIN TX US	363	32.15	-97.91667	19780329	9999	9999	0	0	0



STATION	STATION_NAME	ELEVATION	LATITUDE	LONGITUDE	DATE	DAPR	MDPR	PRCP	SNOW	SNWD
GHCND:USC00411625	CHALK MOUNTAIN TX US	363	32.15	-97.91667	19780511	9999	9999	33	0	0
GHCND:USC00411625	CHALK MOUNTAIN TX US	363	32.15	-97.91667	19780512	9999	9999	406	0	0
GHCND:USC00411625	CHALK MOUNTAIN TX US	363	32.15	-97.91667	19780513	9999	9999	0	0	0
GHCND:USC00411625	CHALK MOUNTAIN TX US	363	32.15	-97.91667	19780514	9999	9999	0	0	0
GHCND:USC00411625	CHALK MOUNTAIN TX US	363	32.15	-97.91667	19780515	9999	9999	0	0	0
GHCND:USC00411625	CHALK MOUNTAIN TX US	363	32.15	-97.91667	19780516	9999	9999	0	0	0
GHCND:USC00411625	CHALK MOUNTAIN TX US	363	32.15	-97.91667	19780517	9999	9999	56	0	0
GHCND:USC00411625	CHALK MOUNTAIN TX US	363	32.15	-97.91667	19780518	9999	9999	0	0	0
GHCND:USC00411625	CHALK MOUNTAIN TX US	363	32.15	-97.91667	19780519	9999	9999	0	0	0
GHCND:USC00411625	CHALK MOUNTAIN TX US	363	32.15	-97.91667	19780520	9999	9999	0	0	0
GHCND:USC00411625	CHALK MOUNTAIN TX US	363	32.15	-97.91667	19780521	9999	9999	203	0	0
GHCND:USC00411625	CHALK MOUNTAIN TX US	363	32.15	-97.91667	19780522	9999	9999	71	0	0
GHCND:USC00411625	CHALK MOUNTAIN TX US	363	32.15	-97.91667	19780523	9999	9999	0	0	0
GHCND:USC00411625	CHALK MOUNTAIN TX US	363	32.15	-97.91667	19780524	9999	9999	0	0	0
GHCND:USC00411625	CHALK MOUNTAIN TX US	363	32.15	-97.91667	19780525	9999	9999	0	0	0
GHCND:USC00411625	CHALK MOUNTAIN TX US	363	32.15	-97.91667	19780526	9999	9999	0	0	0
GHCND:USC00411625	CHALK MOUNTAIN TX US	363	32.15	-97.91667	19780527	9999	9999	0	0	0
GHCND:USC00411625	CHALK MOUNTAIN TX US	363	32.15	-97.91667	19780528	9999	9999	0	0	0
GHCND:USC00411625	CHALK MOUNTAIN TX US	363	32.15	-97.91667	19780529	9999	9999	483	0	0
GHCND:USC00411625	CHALK MOUNTAIN TX US	363	32.15	-97.91667	19780530	9999	9999	0	0	0
GHCND:USC00411625	CHALK MOUNTAIN TX US	363	32.15	-97.91667	19780531	9999	9999	0	0	0
GHCND:USC00411625	CHALK MOUNTAIN TX US	363	32.15	-97.91667	19780601	9999	9999	0	0	0
GHCND:USC00411625	CHALK MOUNTAIN TX US	363	32.15	-97.91667	19780602	9999	9999	91	0	0
GHCND:USC00411625	CHALK MOUNTAIN TX US	363	32.15	-97.91667	19780603	9999	9999	0	0	0
GHCND:USC00411625	CHALK MOUNTAIN TX US	363	32.15	-97.91667	19780604	9999	9999	0	0	0
GHCND:USC00411625	CHALK MOUNTAIN TX US	363	32.15	-97.91667	19780605	9999	9999	0	0	0
GHCND:USC00411625	CHALK MOUNTAIN TX US	363	32.15	-97.91667	19780606	9999	9999	0	0	0
GHCND:USC00411625	CHALK MOUNTAIN TX US	363	32.15	-97.91667	19780607	9999	9999	206	0	0
GHCND:USC00411625	CHALK MOUNTAIN TX US	363	32.15	-97.91667	19780608	9999	9999	0	0	0
GHCND:USC00411625	CHALK MOUNTAIN TX US	363	32.15	-97.91667	19780609	9999	9999	0	0	0
GHCND:USC00411625	CHALK MOUNTAIN TX US	363	32.15	-97.91667	19780610	9999	9999	0	0	0
GHCND:USC00411625	CHALK MOUNTAIN TX US	363	32.15	-97.91667	19780611	9999	9999	0	0	0
GHCND:USC00411625	CHALK MOUNTAIN TX US	363	32.15	-97.91667	19780612	9999	9999	0	0	0
GHCND:USC00411625	CHALK MOUNTAIN TX US	363	32.15	-97.91667	19780613	9999	9999	0	0	0
GHCND:USC00411625	CHALK MOUNTAIN TX US	363	32.15	-97.91667	19780614	9999	9999	0	0	0
GHCND:USC00411625	CHALK MOUNTAIN TX US	363	32.15	-97.91667	19780615	9999	9999	0	0	0
GHCND:USC00411625	CHALK MOUNTAIN TX US	363	32.15	-97.91667	19780616	9999	9999	0	0	0
GHCND:USC00411625	CHALK MOUNTAIN TX US	363	32.15	-97.91667	19780617	9999	9999	0	0	0
GHCND:USC00411625	CHALK MOUNTAIN TX US	363	32.15	-97.91667	19780618	9999	9999	0	0	0
GHCND:USC00411625	CHALK MOUNTAIN TX US	363	32.15	-97.91667	19780619	9999	9999	0	0	0
GHCND:USC00411625	CHALK MOUNTAIN TX US	363	32.15	-97.91667	19780620	9999	9999	0	0	0
GHCND:USC00411625	CHALK MOUNTAIN TX US	363	32.15	-97.91667	19780621	9999	9999	0	0	0





STATION	STATION_NAME	ELEVATION	LATITUDE	LONGITUDE	DATE	DAPR	MDPR	PRCP	SNOW	SNWD
GHCND:USC00411625	CHALK MOUNTAIN TX US	363	32.15	-97.91667	19780803	9999	9999	216	0	0
GHCND:USC00411625	CHALK MOUNTAIN TX US	363	32.15	-97.91667	19780804	9999	9999	13	0	0
GHCND:USC00411625	CHALK MOUNTAIN TX US	363	32.15	-97.91667	19780805	9999	9999	51	0	0
GHCND:USC00411625	CHALK MOUNTAIN TX US	363	32.15	-97.91667	19780806	9999	9999	0	0	0
GHCND:USC00411625	CHALK MOUNTAIN TX US	363	32.15	-97.91667	19780807	9999	9999	0	0	0
GHCND:USC00411625	CHALK MOUNTAIN TX US	363	32.15	-97.91667	19780808	9999	9999	0	0	0
GHCND:USC00411625	CHALK MOUNTAIN TX US	363	32.15	-97.91667	19780809	9999	9999	0	0	0
GHCND:USC00411625	CHALK MOUNTAIN TX US	363	32.15	-97.91667	19780810	9999	9999	0	0	0
GHCND:USC00411625	CHALK MOUNTAIN TX US	363	32.15	-97.91667	19780811	9999	9999	0	0	0
GHCND:USC00411625	CHALK MOUNTAIN TX US	363	32.15	-97.91667	19780812	9999	9999	0	0	0
GHCND:USC00411625	CHALK MOUNTAIN TX US	363	32.15	-97.91667	19780813	9999	9999	0	0	0
GHCND:USC00411625	CHALK MOUNTAIN TX US	363	32.15	-97.91667	19780814	9999	9999	0	0	0
GHCND:USC00411625	CHALK MOUNTAIN TX US	363	32.15	-97.91667	19780815	9999	9999	0	0	0
GHCND:USC00411625	CHALK MOUNTAIN TX US	363	32.15	-97.91667	19780816	9999	9999	0	0	0
GHCND:USC00411625	CHALK MOUNTAIN TX US	363	32.15	-97.91667	19780817	9999	9999	0	0	0
GHCND:USC00411625	CHALK MOUNTAIN TX US	363	32.15	-97.91667	19780818	9999	9999	0	0	0
GHCND:USC00411625	CHALK MOUNTAIN TX US	363	32.15	-97.91667	19780819	9999	9999	0	0	0
GHCND:USC00411625	CHALK MOUNTAIN TX US	363	32.15	-97.91667	19780820	9999	9999	0	0	0
GHCND:USC00411625	CHALK MOUNTAIN TX US	363	32.15	-97.91667	19780821	9999	9999	0	0	0
GHCND:USC00411625	CHALK MOUNTAIN TX US	363	32.15	-97.91667	19780822	9999	9999	28	0	0
GHCND:USC00411625	CHALK MOUNTAIN TX US	363	32.15	-97.91667	19780823	9999	9999	0	0	0
GHCND:USC00411625	CHALK MOUNTAIN TX US	363	32.15	-97.91667	19780824	9999	9999	0	0	0
GHCND:USC00411625	CHALK MOUNTAIN TX US	363	32.15	-97.91667	19780825	9999	9999	0	0	0
GHCND:USC00411625	CHALK MOUNTAIN TX US	363	32.15	-97.91667	19780826	9999	9999	0	0	0
GHCND:USC00411625	CHALK MOUNTAIN TX US	363	32.15	-97.91667	19780827	9999	9999	0	0	0
GHCND:USC00411625	CHALK MOUNTAIN TX US	363	32.15	-97.91667	19780828	9999	9999	0	0	0
GHCND:USC00411625	CHALK MOUNTAIN TX US	363	32.15	-97.91667	19780829	9999	9999	61	0	0
GHCND:USC00411625	CHALK MOUNTAIN TX US	363	32.15	-97.91667	19780830	9999	9999	0	0	0
GHCND:USC00411625	CHALK MOUNTAIN TX US	363	32.15	-97.91667	19780831	9999	9999	0	0	0
GHCND:USC00411625	CHALK MOUNTAIN TX US	363	32.15	-97.91667	19780901	9999	9999	13	0	0
GHCND:USC00411625	CHALK MOUNTAIN TX US	363	32.15	-97.91667	19780902	9999	9999	203	0	0
GHCND:USC00411625	CHALK MOUNTAIN TX US	363	32.15	-97.91667	19780903	9999	9999	0	0	0
GHCND:USC00411625	CHALK MOUNTAIN TX US	363	32.15	-97.91667	19780904	9999	9999	0	0	0
GHCND:USC00411625	CHALK MOUNTAIN TX US	363	32.15	-97.91667	19780905	9999	9999	127	0	0
GHCND:USC00411625	CHALK MOUNTAIN TX US	363	32.15	-97.91667	19780906	9999	9999	0	0	0
GHCND:USC00411625	CHALK MOUNTAIN TX US	363	32.15	-97.91667	19780907	9999	9999	0	0	0
GHCND:USC00411625	CHALK MOUNTAIN TX US	363	32.15	-97.91667	19780908	9999	9999	25	0	0
GHCND:USC00411625	CHALK MOUNTAIN TX US	363	32.15	-97.91667	19780909	9999	9999	127	0	0
GHCND:USC00411625	CHALK MOUNTAIN TX US	363	32.15	-97.91667	19780910	9999	9999	0	0	0
GHCND:USC00411625	CHALK MOUNTAIN TX US	363	32.15	-97.91667	19780911	9999	9999	5	0	0
GHCND:USC00411625	CHALK MOUNTAIN TX US	363	32.15	-97.91667	19780912	9999	9999	97	0	0
GHCND:USC00411625	CHALK MOUNTAIN TX US	363	32.15	-97.91667	19780913	9999	9999	0	0	0



STATION	STATION_NAME	ELEVATION	LATITUDE	LONGITUDE	DATE	DAPR	MDPR	PRCP	SNOW	SNWD
GHCND:USC00411625	CHALK MOUNTAIN TX US	363	32.15	-97.91667	19781026	9999	9999	36	0	0
GHCND:USC00411625	CHALK MOUNTAIN TX US	363	32.15	-97.91667	19781027	9999	9999	0	0	0
GHCND:USC00411625	CHALK MOUNTAIN TX US	363	32.15	-97.91667	19781028	9999	9999	0	0	0
GHCND:USC00411625	CHALK MOUNTAIN TX US	363	32.15	-97.91667	19781029	9999	9999	0	0	0
GHCND:USC00411625	CHALK MOUNTAIN TX US	363	32.15	-97.91667	19781030	9999	9999	0	0	0
GHCND:USC00411625	CHALK MOUNTAIN TX US	363	32.15	-97.91667	19781031	9999	9999	0	0	0
GHCND:USC00411625	CHALK MOUNTAIN TX US	363	32.15	-97.91667	19781101	9999	9999	0	0	0
GHCND:USC00411625	CHALK MOUNTAIN TX US	363	32.15	-97.91667	19781102	9999	9999	0	0	0
GHCND:USC00411625	CHALK MOUNTAIN TX US	363	32.15	-97.91667	19781103	9999	9999	0	0	0
GHCND:USC00411625	CHALK MOUNTAIN TX US	363	32.15	-97.91667	19781104	9999	9999	0	0	0
GHCND:USC00411625	CHALK MOUNTAIN TX US	363	32.15	-97.91667	19781105	9999	9999	0	0	0
GHCND:USC00411625	CHALK MOUNTAIN TX US	363	32.15	-97.91667	19781106	9999	9999	343	0	0
GHCND:USC00411625	CHALK MOUNTAIN TX US	363	32.15	-97.91667	19781107	9999	9999	15	0	0
GHCND:USC00411625	CHALK MOUNTAIN TX US	363	32.15	-97.91667	19781108	9999	9999	0	0	0
GHCND:USC00411625	CHALK MOUNTAIN TX US	363	32.15	-97.91667	19781109	9999	9999	0	0	0
GHCND:USC00411625	CHALK MOUNTAIN TX US	363	32.15	-97.91667	19781110	9999	9999	0	0	0
GHCND:USC00411625	CHALK MOUNTAIN TX US	363	32.15	-97.91667	19781111	9999	9999	0	0	0
GHCND:USC00411625	CHALK MOUNTAIN TX US	363	32.15	-97.91667	19781112	9999	9999	23	0	0
GHCND:USC00411625	CHALK MOUNTAIN TX US	363	32.15	-97.91667	19781113	9999	9999	0	0	0
GHCND:USC00411625	CHALK MOUNTAIN TX US	363	32.15	-97.91667	19781114	9999	9999	0	0	0
GHCND:USC00411625	CHALK MOUNTAIN TX US	363	32.15	-97.91667	19781115	9999	9999	25	0	0
GHCND:USC00411625	CHALK MOUNTAIN TX US	363	32.15	-97.91667	19781116	9999	9999	254	0	0
GHCND:USC00411625	CHALK MOUNTAIN TX US	363	32.15	-97.91667	19781117	9999	9999	71	0	0
GHCND:USC00411625	CHALK MOUNTAIN TX US	363	32.15	-97.91667	19781118	9999	9999	0	0	0
GHCND:USC00411625	CHALK MOUNTAIN TX US	363	32.15	-97.91667	19781119	9999	9999	56	0	0
GHCND:USC00411625	CHALK MOUNTAIN TX US	363	32.15	-97.91667	19781120	9999	9999	84	0	0
GHCND:USC00411625	CHALK MOUNTAIN TX US	363	32.15	-97.91667	19781121	9999	9999	5	0	0
GHCND:USC00411625	CHALK MOUNTAIN TX US	363	32.15	-97.91667	19781122	9999	9999	3	0	0
GHCND:USC00411625	CHALK MOUNTAIN TX US	363	32.15	-97.91667	19781123	9999	9999	0	0	0
GHCND:USC00411625	CHALK MOUNTAIN TX US	363	32.15	-97.91667	19781124	9999	9999	0	0	0
GHCND:USC00411625	CHALK MOUNTAIN TX US	363	32.15	-97.91667	19781125	9999	9999	0	0	0
GHCND:USC00411625	CHALK MOUNTAIN TX US	363	32.15	-97.91667	19781126	9999	9999	56	0	0
GHCND:USC00411625	CHALK MOUNTAIN TX US	363	32.15	-97.91667	19781127	9999	9999	5	0	0
GHCND:USC00411625	CHALK MOUNTAIN TX US	363	32.15	-97.91667	19781128	9999	9999	0	0	0
GHCND:USC00411625	CHALK MOUNTAIN TX US	363	32.15	-97.91667	19781129	9999	9999	0	0	0
GHCND:USC00411625	CHALK MOUNTAIN TX US	363	32.15	-97.91667	19781130	9999	9999	0	0	0
GHCND:USC00411625	CHALK MOUNTAIN TX US	363	32.15	-97.91667	19781201	9999	9999	0	0	0
GHCND:USC00411625	CHALK MOUNTAIN TX US	363	32.15	-97.91667	19781202	9999	9999	0	0	0
GHCND:USC00411625	CHALK MOUNTAIN TX US	363	32.15	-97.91667	19781203	9999	9999	0	0	0
GHCND:USC00411625	CHALK MOUNTAIN TX US	363	32.15	-97.91667	19781204	9999	9999	0	0	0
GHCND:USC00411625	CHALK MOUNTAIN TX US	363	32.15	-97.91667	19781205	9999	9999	0	0	0
GHCND:USC00411625	CHALK MOUNTAIN TX US	363	32.15	-97.91667	19781206	9999	9999	0	0	0



STATION	STATION_NAME	ELEVATION	LATITUDE	LONGITUDE	DATE	DAPR	MDPR	PRCP	SNOW	SNWD
GHCND:USC00411625	CHALK MOUNTAIN TX US	363	32.15	-97.91667	19790118	9999	9999	5	0	0
GHCND:USC00411625	CHALK MOUNTAIN TX US	363	32.15	-97.91667	19790119	9999	9999	605	0	0
GHCND:USC00411625	CHALK MOUNTAIN TX US	363	32.15	-97.91667	19790120	9999	9999	56	0	0
GHCND:USC00411625	CHALK MOUNTAIN TX US	363	32.15	-97.91667	19790121	9999	9999	0	0	0
GHCND:USC00411625	CHALK MOUNTAIN TX US	363	32.15	-97.91667	19790122	9999	9999	0	0	0
GHCND:USC00411625	CHALK MOUNTAIN TX US	363	32.15	-97.91667	19790123	9999	9999	0	0	0
GHCND:USC00411625	CHALK MOUNTAIN TX US	363	32.15	-97.91667	19790124	9999	9999	0	0	0
GHCND:USC00411625	CHALK MOUNTAIN TX US	363	32.15	-97.91667	19790125	9999	9999	0	0	0
GHCND:USC00411625	CHALK MOUNTAIN TX US	363	32.15	-97.91667	19790126	9999	9999	64	0	0
GHCND:USC00411625	CHALK MOUNTAIN TX US	363	32.15	-97.91667	19790127	9999	9999	5	0	0
GHCND:USC00411625	CHALK MOUNTAIN TX US	363	32.15	-97.91667	19790128	9999	9999	0	0	0
GHCND:USC00411625	CHALK MOUNTAIN TX US	363	32.15	-97.91667	19790129	9999	9999	10	8	0
GHCND:USC00411625	CHALK MOUNTAIN TX US	363	32.15	-97.91667	19790130	9999	9999	0	0	0
GHCND:USC00411625	CHALK MOUNTAIN TX US	363	32.15	-97.91667	19790131	9999	9999	0	0	0
GHCND:USC00411625	CHALK MOUNTAIN TX US	363	32.15	-97.91667	19790201	9999	9999	0	0	0
GHCND:USC00411625	CHALK MOUNTAIN TX US	363	32.15	-97.91667	19790202	9999	9999	0	0	0
GHCND:USC00411625	CHALK MOUNTAIN TX US	363	32.15	-97.91667	19790203	9999	9999	8	0	0
GHCND:USC00411625	CHALK MOUNTAIN TX US	363	32.15	-97.91667	19790204	9999	9999	0	0	0
GHCND:USC00411625	CHALK MOUNTAIN TX US	363	32.15	-97.91667	19790205	9999	9999	127	0	0
GHCND:USC00411625	CHALK MOUNTAIN TX US	363	32.15	-97.91667	19790206	9999	9999	102	13	9999
GHCND:USC00411625	CHALK MOUNTAIN TX US	363	32.15	-97.91667	19790207	9999	9999	81	0	0
GHCND:USC00411625	CHALK MOUNTAIN TX US	363	32.15	-97.91667	19790208	9999	9999	0	0	0
GHCND:USC00411625	CHALK MOUNTAIN TX US	363	32.15	-97.91667	19790209	9999	9999	0	0	0
GHCND:USC00411625	CHALK MOUNTAIN TX US	363	32.15	-97.91667	19790210	9999	9999	0	0	0
GHCND:USC00411625	CHALK MOUNTAIN TX US	363	32.15	-97.91667	19790211	9999	9999	0	0	0
GHCND:USC00411625	CHALK MOUNTAIN TX US	363	32.15	-97.91667	19790212	9999	9999	0	0	0
GHCND:USC00411625	CHALK MOUNTAIN TX US	363	32.15	-97.91667	19790213	9999	9999	0	0	0
GHCND:USC00411625	CHALK MOUNTAIN TX US	363	32.15	-97.91667	19790214	9999	9999	0	0	0
GHCND:USC00411625	CHALK MOUNTAIN TX US	363	32.15	-97.91667	19790215	9999	9999	0	0	0
GHCND:USC00411625	CHALK MOUNTAIN TX US	363	32.15	-97.91667	19790216	9999	9999	0	0	0
GHCND:USC00411625	CHALK MOUNTAIN TX US	363	32.15	-97.91667	19790217	9999	9999	213	102	102
GHCND:USC00411625	CHALK MOUNTAIN TX US	363	32.15	-97.91667	19790218	9999	9999	0	0	102
GHCND:USC00411625	CHALK MOUNTAIN TX US	363	32.15	-97.91667	19790219	9999	9999	0	0	51
GHCND:USC00411625	CHALK MOUNTAIN TX US	363	32.15	-97.91667	19790220	9999	9999	0	0	25
GHCND:USC00411625	CHALK MOUNTAIN TX US	363	32.15	-97.91667	19790221	9999	9999	0	0	0
GHCND:USC00411625	CHALK MOUNTAIN TX US	363	32.15	-97.91667	19790222	9999	9999	10	0	0
GHCND:USC00411625	CHALK MOUNTAIN TX US	363	32.15	-97.91667	19790223	9999	9999	0	0	0
GHCND:USC00411625	CHALK MOUNTAIN TX US	363	32.15	-97.91667	19790224	9999	9999	81	0	0
GHCND:USC00411625	CHALK MOUNTAIN TX US	363	32.15	-97.91667	19790225	9999	9999	76	0	0
GHCND:USC00411625	CHALK MOUNTAIN TX US	363	32.15	-97.91667	19790226	9999	9999	0	0	0
GHCND:USC00411625	CHALK MOUNTAIN TX US	363	32.15	-97.91667	19790227	9999	9999	0	0	0
GHCND:USC00411625	CHALK MOUNTAIN TX US	363	32.15	-97.91667	19790228	9999	9999	91	0	0

STATION	STATION_NAME	ELEVATION	LATITUDE	LONGITUDE	DATE	DAPR	MDPR	PRCP	SNOW	SNWD
GHCND:USC00411625	CHALK MOUNTAIN TX US	363	32.15	-97.91667	19790301	9999	9999	0	0	0
GHCND:USC00411625	CHALK MOUNTAIN TX US	363	32.15	-97.91667	19790302	9999	9999	0	0	0
GHCND:USC00411625	CHALK MOUNTAIN TX US	363	32.15	-97.91667	19790303	9999	9999	173	0	0
GHCND:USC00411625	CHALK MOUNTAIN TX US	363	32.15	-97.91667	19790304	9999	9999	0	0	0
GHCND:USC00411625	CHALK MOUNTAIN TX US	363	32.15	-97.91667	19790305	9999	9999	0	0	0
GHCND:USC00411625	CHALK MOUNTAIN TX US	363	32.15	-97.91667	19790306	9999	9999	0	0	0
GHCND:USC00411625	CHALK MOUNTAIN TX US	363	32.15	-97.91667	19790307	9999	9999	0	0	0
GHCND:USC00411625	CHALK MOUNTAIN TX US	363	32.15	-97.91667	19790308	9999	9999	0	0	0
GHCND:USC00411625	CHALK MOUNTAIN TX US	363	32.15	-97.91667	19790309	9999	9999	0	0	0
GHCND:USC00411625	CHALK MOUNTAIN TX US	363	32.15	-97.91667	19790310	9999	9999	0	0	0
GHCND:USC00411625	CHALK MOUNTAIN TX US	363	32.15	-97.91667	19790311	9999	9999	0	0	0
GHCND:USC00411625	CHALK MOUNTAIN TX US	363	32.15	-97.91667	19790312	9999	9999	0	0	0
GHCND:USC00411625	CHALK MOUNTAIN TX US	363	32.15	-97.91667	19790313	9999	9999	0	0	0
GHCND:USC00411625	CHALK MOUNTAIN TX US	363	32.15	-97.91667	19790314	9999	9999	0	0	0
GHCND:USC00411625	CHALK MOUNTAIN TX US	363	32.15	-97.91667	19790315	9999	9999	33	0	0
GHCND:USC00411625	CHALK MOUNTAIN TX US	363	32.15	-97.91667	19790316	9999	9999	254	0	0
GHCND:USC00411625	CHALK MOUNTAIN TX US	363	32.15	-97.91667	19790317	9999	9999	74	0	0
GHCND:USC00411625	CHALK MOUNTAIN TX US	363	32.15	-97.91667	19790318	9999	9999	38	0	0
GHCND:USC00411625	CHALK MOUNTAIN TX US	363	32.15	-97.91667	19790319	9999	9999	102	0	0
GHCND:USC00411625	CHALK MOUNTAIN TX US	363	32.15	-97.91667	19790320	9999	9999	211	0	0
GHCND:USC00411625	CHALK MOUNTAIN TX US	363	32.15	-97.91667	19790321	9999	9999	25	0	0
GHCND:USC00411625	CHALK MOUNTAIN TX US	363	32.15	-97.91667	19790322	9999	9999	81	0	0
GHCND:USC00411625	CHALK MOUNTAIN TX US	363	32.15	-97.91667	19790323	9999	9999	0	0	0
GHCND:USC00411625	CHALK MOUNTAIN TX US	363	32.15	-97.91667	19790324	9999	9999	0	0	0
GHCND:USC00411625	CHALK MOUNTAIN TX US	363	32.15	-97.91667	19790325	9999	9999	0	0	0
GHCND:USC00411625	CHALK MOUNTAIN TX US	363	32.15	-97.91667	19790326	9999	9999	0	0	0
GHCND:USC00411625	CHALK MOUNTAIN TX US	363	32.15	-97.91667	19790327	9999	9999	170	0	0
GHCND:USC00411625	CHALK MOUNTAIN TX US	363	32.15	-97.91667	19790328	9999	9999	0	0	0
GHCND:USC00411625	CHALK MOUNTAIN TX US	363	32.15	-97.91667	19790329	9999	9999	25	0	0
GHCND:USC00411625	CHALK MOUNTAIN TX US	363	32.15	-97.91667	19790330	9999	9999	218	0	0
GHCND:USC00411625	CHALK MOUNTAIN TX US	363	32.15	-97.91667	19790331	9999	9999	8	0	0
GHCND:USC00411625	CHALK MOUNTAIN TX US	363	32.15	-97.91667	19790401	9999	9999	13	0	0
GHCND:USC00411625	CHALK MOUNTAIN TX US	363	32.15	-97.91667	19790402	9999	9999	0	0	0
GHCND:USC00411625	CHALK MOUNTAIN TX US	363	32.15	-97.91667	19790403	9999	9999	0	0	0
GHCND:USC00411625	CHALK MOUNTAIN TX US	363	32.15	-97.91667	19790404	9999	9999	13	0	0
GHCND:USC00411625	CHALK MOUNTAIN TX US	363	32.15	-97.91667	19790405	9999	9999	0	0	0
GHCND:USC00411625	CHALK MOUNTAIN TX US	363	32.15	-97.91667	19790406	9999	9999	0	0	0
GHCND:USC00411625	CHALK MOUNTAIN TX US	363	32.15	-97.91667	19790407	9999	9999	0	0	0
GHCND:USC00411625	CHALK MOUNTAIN TX US	363	32.15	-97.91667	19790408	9999	9999	10	0	0
GHCND:USC00411625	CHALK MOUNTAIN TX US	363	32.15	-97.91667	19790409	9999	9999	0	0	0
GHCND:USC00411625	CHALK MOUNTAIN TX US	363	32.15	-97.91667	19790410	9999	9999	20	0	0
GHCND:USC00411625	CHALK MOUNTAIN TX US	363	32.15	-97.91667	19790411	9999	9999	244	0	0

STATION	STATION_NAME	ELEVATION	LATITUDE	LONGITUDE	DATE	DAPR	MDPR	PRCP	SNOW	SNWD
GHCND:USC00411625	CHALK MOUNTAIN TX US	363	32.15	-97.91667	19790412	9999	9999	0	0	0
GHCND:USC00411625	CHALK MOUNTAIN TX US	363	32.15	-97.91667	19790413	9999	9999	0	0	0
GHCND:USC00411625	CHALK MOUNTAIN TX US	363	32.15	-97.91667	19790414	9999	9999	0	0	0
GHCND:USC00411625	CHALK MOUNTAIN TX US	363	32.15	-97.91667	19790415	9999	9999	0	0	0
GHCND:USC00411625	CHALK MOUNTAIN TX US	363	32.15	-97.91667	19790416	9999	9999	0	0	0
GHCND:USC00411625	CHALK MOUNTAIN TX US	363	32.15	-97.91667	19790417	9999	9999	8	0	0
GHCND:USC00411625	CHALK MOUNTAIN TX US	363	32.15	-97.91667	19790418	9999	9999	478	0	0
GHCND:USC00411625	CHALK MOUNTAIN TX US	363	32.15	-97.91667	19790419	9999	9999	0	0	0
GHCND:USC00411625	CHALK MOUNTAIN TX US	363	32.15	-97.91667	19790420	9999	9999	0	0	0
GHCND:USC00411625	CHALK MOUNTAIN TX US	363	32.15	-97.91667	19790421	9999	9999	0	0	0
GHCND:USC00411625	CHALK MOUNTAIN TX US	363	32.15	-97.91667	19790422	9999	9999	0	0	0
GHCND:USC00411625	CHALK MOUNTAIN TX US	363	32.15	-97.91667	19790423	9999	9999	0	0	0
GHCND:USC00411625	CHALK MOUNTAIN TX US	363	32.15	-97.91667	19790424	9999	9999	0	0	0
GHCND:USC00411625	CHALK MOUNTAIN TX US	363	32.15	-97.91667	19790425	9999	9999	0	0	0
GHCND:USC00411625	CHALK MOUNTAIN TX US	363	32.15	-97.91667	19790426	9999	9999	0	0	0
GHCND:USC00411625	CHALK MOUNTAIN TX US	363	32.15	-97.91667	19790427	9999	9999	36	0	0
GHCND:USC00411625	CHALK MOUNTAIN TX US	363	32.15	-97.91667	19790428	9999	9999	0	0	0
GHCND:USC00411625	CHALK MOUNTAIN TX US	363	32.15	-97.91667	19790429	9999	9999	170	0	0
GHCND:USC00411625	CHALK MOUNTAIN TX US	363	32.15	-97.91667	19790430	9999	9999	0	0	0
GHCND:USC00411625	CHALK MOUNTAIN TX US	363	32.15	-97.91667	19790501	9999	9999	224	0	0
GHCND:USC00411625	CHALK MOUNTAIN TX US	363	32.15	-97.91667	19790502	9999	9999	157	0	0
GHCND:USC00411625	CHALK MOUNTAIN TX US	363	32.15	-97.91667	19790503	9999	9999	0	0	0
GHCND:USC00411625	CHALK MOUNTAIN TX US	363	32.15	-97.91667	19790504	9999	9999	889	0	0
GHCND:USC00411625	CHALK MOUNTAIN TX US	363	32.15	-97.91667	19790505	9999	9999	0	0	0
GHCND:USC00411625	CHALK MOUNTAIN TX US	363	32.15	-97.91667	19790506	9999	9999	0	0	0
GHCND:USC00411625	CHALK MOUNTAIN TX US	363	32.15	-97.91667	19790507	9999	9999	0	0	0
GHCND:USC00411625	CHALK MOUNTAIN TX US	363	32.15	-97.91667	19790508	9999	9999	0	0	0
GHCND:USC00411625	CHALK MOUNTAIN TX US	363	32.15	-97.91667	19790509	9999	9999	0	0	0
GHCND:USC00411625	CHALK MOUNTAIN TX US	363	32.15	-97.91667	19790510	9999	9999	28	0	0
GHCND:USC00411625	CHALK MOUNTAIN TX US	363	32.15	-97.91667	19790511	9999	9999	157	0	0
GHCND:USC00411625	CHALK MOUNTAIN TX US	363	32.15	-97.91667	19790512	9999	9999	28	0	0
GHCND:USC00411625	CHALK MOUNTAIN TX US	363	32.15	-97.91667	19790513	9999	9999	0	0	0
GHCND:USC00411625	CHALK MOUNTAIN TX US	363	32.15	-97.91667	19790514	9999	9999	0	0	0
GHCND:USC00411625	CHALK MOUNTAIN TX US	363	32.15	-97.91667	19790515	9999	9999	0	0	0
GHCND:USC00411625	CHALK MOUNTAIN TX US	363	32.15	-97.91667	19790516	9999	9999	0	0	0
GHCND:USC00411625	CHALK MOUNTAIN TX US	363	32.15	-97.91667	19790517	9999	9999	0	0	0
GHCND:USC00411625	CHALK MOUNTAIN TX US	363	32.15	-97.91667	19790518	9999	9999	0	0	0
GHCND:USC00411625	CHALK MOUNTAIN TX US	363	32.15	-97.91667	19790519	9999	9999	0	0	0
GHCND:USC00411625	CHALK MOUNTAIN TX US	363	32.15	-97.91667	19790520	9999	9999	0	0	0
GHCND:USC00411625	CHALK MOUNTAIN TX US	363	32.15	-97.91667	19790521	9999	9999	0	0	0
GHCND:USC00411625	CHALK MOUNTAIN TX US	363	32.15	-97.91667	19790522	9999	9999	43	0	0
GHCND:USC00411625	CHALK MOUNTAIN TX US	363	32.15	-97.91667	19790523	9999	9999	46	0	0

STATION	STATION_NAME	ELEVATION	LATITUDE	LONGITUDE	DATE	DAPR	MDPR	PRCP	SNOW	SNWD
GHCND:USC00411625	CHALK MOUNTAIN TX US	363	32.15	-97.91667	19790524	9999	9999	0	0	0
GHCND:USC00411625	CHALK MOUNTAIN TX US	363	32.15	-97.91667	19790525	9999	9999	0	0	0
GHCND:USC00411625	CHALK MOUNTAIN TX US	363	32.15	-97.91667	19790526	9999	9999	0	0	0
GHCND:USC00411625	CHALK MOUNTAIN TX US	363	32.15	-97.91667	19790527	9999	9999	0	0	0
GHCND:USC00411625	CHALK MOUNTAIN TX US	363	32.15	-97.91667	19790528	9999	9999	0	0	0
GHCND:USC00411625	CHALK MOUNTAIN TX US	363	32.15	-97.91667	19790529	9999	9999	193	0	0
GHCND:USC00411625	CHALK MOUNTAIN TX US	363	32.15	-97.91667	19790530	9999	9999	10	0	0
GHCND:USC00411625	CHALK MOUNTAIN TX US	363	32.15	-97.91667	19790531	9999	9999	0	0	0
GHCND:USC00411625	CHALK MOUNTAIN TX US	363	32.15	-97.91667	19790601	9999	9999	0	0	0
GHCND:USC00411625	CHALK MOUNTAIN TX US	363	32.15	-97.91667	19790602	9999	9999	102	0	0
GHCND:USC00411625	CHALK MOUNTAIN TX US	363	32.15	-97.91667	19790603	9999	9999	0	0	0
GHCND:USC00411625	CHALK MOUNTAIN TX US	363	32.15	-97.91667	19790604	9999	9999	0	0	0
GHCND:USC00411625	CHALK MOUNTAIN TX US	363	32.15	-97.91667	19790605	9999	9999	356	0	0
GHCND:USC00411625	CHALK MOUNTAIN TX US	363	32.15	-97.91667	19790606	9999	9999	28	0	0
GHCND:USC00411625	CHALK MOUNTAIN TX US	363	32.15	-97.91667	19790607	9999	9999	0	0	0
GHCND:USC00411625	CHALK MOUNTAIN TX US	363	32.15	-97.91667	19790608	9999	9999	0	0	0
GHCND:USC00411625	CHALK MOUNTAIN TX US	363	32.15	-97.91667	19790609	9999	9999	0	0	0
GHCND:USC00411625	CHALK MOUNTAIN TX US	363	32.15	-97.91667	19790610	9999	9999	10	0	0
GHCND:USC00411625	CHALK MOUNTAIN TX US	363	32.15	-97.91667	19790611	9999	9999	0	0	0
GHCND:USC00411625	CHALK MOUNTAIN TX US	363	32.15	-97.91667	19790612	9999	9999	0	0	0
GHCND:USC00411625	CHALK MOUNTAIN TX US	363	32.15	-97.91667	19790613	9999	9999	0	0	0
GHCND:USC00411625	CHALK MOUNTAIN TX US	363	32.15	-97.91667	19790614	9999	9999	0	0	0
GHCND:USC00411625	CHALK MOUNTAIN TX US	363	32.15	-97.91667	19790615	9999	9999	0	0	0
GHCND:USC00411625	CHALK MOUNTAIN TX US	363	32.15	-97.91667	19790616	9999	9999	0	0	0
GHCND:USC00411625	CHALK MOUNTAIN TX US	363	32.15	-97.91667	19790617	9999	9999	0	0	0
GHCND:USC00411625	CHALK MOUNTAIN TX US	363	32.15	-97.91667	19790618	9999	9999	0	0	0
GHCND:USC00411625	CHALK MOUNTAIN TX US	363	32.15	-97.91667	19790619	9999	9999	0	0	0
GHCND:USC00411625	CHALK MOUNTAIN TX US	363	32.15	-97.91667	19790620	9999	9999	0	0	0
GHCND:USC00411625	CHALK MOUNTAIN TX US	363	32.15	-97.91667	19790621	9999	9999	0	0	0
GHCND:USC00411625	CHALK MOUNTAIN TX US	363	32.15	-97.91667	19790622	9999	9999	0	0	0
GHCND:USC00411625	CHALK MOUNTAIN TX US	363	32.15	-97.91667	19790623	9999	9999	0	0	0
GHCND:USC00411625	CHALK MOUNTAIN TX US	363	32.15	-97.91667	19790624	9999	9999	0	0	0
GHCND:USC00411625	CHALK MOUNTAIN TX US	363	32.15	-97.91667	19790625	9999	9999	0	0	0
GHCND:USC00411625	CHALK MOUNTAIN TX US	363	32.15	-97.91667	19790626	9999	9999	150	0	0
GHCND:USC00411625	CHALK MOUNTAIN TX US	363	32.15	-97.91667	19790627	9999	9999	18	0	0
GHCND:USC00411625	CHALK MOUNTAIN TX US	363	32.15	-97.91667	19790628	9999	9999	0	0	0
GHCND:USC00411625	CHALK MOUNTAIN TX US	363	32.15	-97.91667	19790629	9999	9999	0	0	0
GHCND:USC00411625	CHALK MOUNTAIN TX US	363	32.15	-97.91667	19790630	9999	9999	0	0	0
GHCND:USC00411625	CHALK MOUNTAIN TX US	363	32.15	-97.91667	19790701	9999	9999	0	0	0
GHCND:USC00411625	CHALK MOUNTAIN TX US	363	32.15	-97.91667	19790702	9999	9999	0	0	0
GHCND:USC00411625	CHALK MOUNTAIN TX US	363	32.15	-97.91667	19790703	9999	9999	0	0	0
GHCND:USC00411625	CHALK MOUNTAIN TX US	363	32.15	-97.91667	19790704	9999	9999	0	0	0



STATION	STATION_NAME	ELEVATION	LATITUDE	LONGITUDE	DATE	DAPR	MDPR	PRCP	SNOW	SNWD
GHCND:USC00411625	CHALK MOUNTAIN TX US	363	32.15	-97.91667	19790705	9999	9999	0	0	0
GHCND:USC00411625	CHALK MOUNTAIN TX US	363	32.15	-97.91667	19790706	9999	9999	0	0	0
GHCND:USC00411625	CHALK MOUNTAIN TX US	363	32.15	-97.91667	19790707	9999	9999	0	0	0
GHCND:USC00411625	CHALK MOUNTAIN TX US	363	32.15	-97.91667	19790708	9999	9999	0	0	0
GHCND:USC00411625	CHALK MOUNTAIN TX US	363	32.15	-97.91667	19790709	9999	9999	0	0	0
GHCND:USC00411625	CHALK MOUNTAIN TX US	363	32.15	-97.91667	19790710	9999	9999	0	0	0
GHCND:USC00411625	CHALK MOUNTAIN TX US	363	32.15	-97.91667	19790711	9999	9999	0	0	0
GHCND:USC00411625	CHALK MOUNTAIN TX US	363	32.15	-97.91667	19790712	9999	9999	0	0	0
GHCND:USC00411625	CHALK MOUNTAIN TX US	363	32.15	-97.91667	19790713	9999	9999	0	0	0
GHCND:USC00411625	CHALK MOUNTAIN TX US	363	32.15	-97.91667	19790714	9999	9999	0	0	0
GHCND:USC00411625	CHALK MOUNTAIN TX US	363	32.15	-97.91667	19790715	9999	9999	0	0	0
GHCND:USC00411625	CHALK MOUNTAIN TX US	363	32.15	-97.91667	19790716	9999	9999	0	0	0
GHCND:USC00411625	CHALK MOUNTAIN TX US	363	32.15	-97.91667	19790717	9999	9999	0	0	0
GHCND:USC00411625	CHALK MOUNTAIN TX US	363	32.15	-97.91667	19790718	9999	9999	112	0	0
GHCND:USC00411625	CHALK MOUNTAIN TX US	363	32.15	-97.91667	19790719	9999	9999	10	0	0
GHCND:USC00411625	CHALK MOUNTAIN TX US	363	32.15	-97.91667	19790720	9999	9999	0	0	0
GHCND:USC00411625	CHALK MOUNTAIN TX US	363	32.15	-97.91667	19790721	9999	9999	485	0	0
GHCND:USC00411625	CHALK MOUNTAIN TX US	363	32.15	-97.91667	19790722	9999	9999	0	0	0
GHCND:USC00411625	CHALK MOUNTAIN TX US	363	32.15	-97.91667	19790723	9999	9999	0	0	0
GHCND:USC00411625	CHALK MOUNTAIN TX US	363	32.15	-97.91667	19790724	9999	9999	0	0	0
GHCND:USC00411625	CHALK MOUNTAIN TX US	363	32.15	-97.91667	19790725	9999	9999	0	0	0
GHCND:USC00411625	CHALK MOUNTAIN TX US	363	32.15	-97.91667	19790726	9999	9999	0	0	0
GHCND:USC00411625	CHALK MOUNTAIN TX US	363	32.15	-97.91667	19790727	9999	9999	5	0	0
GHCND:USC00411625	CHALK MOUNTAIN TX US	363	32.15	-97.91667	19790728	9999	9999	0	0	0
GHCND:USC00411625	CHALK MOUNTAIN TX US	363	32.15	-97.91667	19790729	9999	9999	0	0	0
GHCND:USC00411625	CHALK MOUNTAIN TX US	363	32.15	-97.91667	19790730	9999	9999	0	0	0
GHCND:USC00411625	CHALK MOUNTAIN TX US	363	32.15	-97.91667	19790731	9999	9999	0	0	0
GHCND:USC00411625	CHALK MOUNTAIN TX US	363	32.15	-97.91667	19790801	9999	9999	315	0	0
GHCND:USC00411625	CHALK MOUNTAIN TX US	363	32.15	-97.91667	19790802	9999	9999	127	0	0
GHCND:USC00411625	CHALK MOUNTAIN TX US	363	32.15	-97.91667	19790803	9999	9999	20	0	0
GHCND:USC00411625	CHALK MOUNTAIN TX US	363	32.15	-97.91667	19790804	9999	9999	0	0	0
GHCND:USC00411625	CHALK MOUNTAIN TX US	363	32.15	-97.91667	19790805	9999	9999	0	0	0
GHCND:USC00411625	CHALK MOUNTAIN TX US	363	32.15	-97.91667	19790806	9999	9999	0	0	0
GHCND:USC00411625	CHALK MOUNTAIN TX US	363	32.15	-97.91667	19790807	9999	9999	0	0	0
GHCND:USC00411625	CHALK MOUNTAIN TX US	363	32.15	-97.91667	19790808	9999	9999	0	0	0
GHCND:USC00411625	CHALK MOUNTAIN TX US	363	32.15	-97.91667	19790809	9999	9999	0	0	0
GHCND:USC00411625	CHALK MOUNTAIN TX US	363	32.15	-97.91667	19790810	9999	9999	0	0	0
GHCND:USC00411625	CHALK MOUNTAIN TX US	363	32.15	-97.91667	19790811	9999	9999	191	0	0
GHCND:USC00411625	CHALK MOUNTAIN TX US	363	32.15	-97.91667	19790812	9999	9999	0	0	0
GHCND:USC00411625	CHALK MOUNTAIN TX US	363	32.15	-97.91667	19790813	9999	9999	0	0	0
GHCND:USC00411625	CHALK MOUNTAIN TX US	363	32.15	-97.91667	19790814	9999	9999	0	0	0
GHCND:USC00411625	CHALK MOUNTAIN TX US	363	32.15	-97.91667	19790815	9999	9999	0	0	0

STATION	STATION_NAME	ELEVATION	LATITUDE	LONGITUDE	DATE	DAPR	MDPR	PRCP	SNOW	SNWD
GHCND:USC00411625	CHALK MOUNTAIN TX US	363	32.15	-97.91667	19790816	9999	9999	0	0	0
GHCND:USC00411625	CHALK MOUNTAIN TX US	363	32.15	-97.91667	19790817	9999	9999	0	0	0
GHCND:USC00411625	CHALK MOUNTAIN TX US	363	32.15	-97.91667	19790818	9999	9999	0	0	0
GHCND:USC00411625	CHALK MOUNTAIN TX US	363	32.15	-97.91667	19790819	9999	9999	0	0	0
GHCND:USC00411625	CHALK MOUNTAIN TX US	363	32.15	-97.91667	19790820	9999	9999	0	0	0
GHCND:USC00411625	CHALK MOUNTAIN TX US	363	32.15	-97.91667	19790821	9999	9999	41	0	0
GHCND:USC00411625	CHALK MOUNTAIN TX US	363	32.15	-97.91667	19790822	9999	9999	0	0	0
GHCND:USC00411625	CHALK MOUNTAIN TX US	363	32.15	-97.91667	19790823	9999	9999	180	0	0
GHCND:USC00411625	CHALK MOUNTAIN TX US	363	32.15	-97.91667	19790824	9999	9999	0	0	0
GHCND:USC00411625	CHALK MOUNTAIN TX US	363	32.15	-97.91667	19790825	9999	9999	0	0	0
GHCND:USC00411625	CHALK MOUNTAIN TX US	363	32.15	-97.91667	19790826	9999	9999	81	0	0
GHCND:USC00411625	CHALK MOUNTAIN TX US	363	32.15	-97.91667	19790827	9999	9999	0	0	0
GHCND:USC00411625	CHALK MOUNTAIN TX US	363	32.15	-97.91667	19790828	9999	9999	0	0	0
GHCND:USC00411625	CHALK MOUNTAIN TX US	363	32.15	-97.91667	19790829	9999	9999	0	0	0
GHCND:USC00411625	CHALK MOUNTAIN TX US	363	32.15	-97.91667	19790830	9999	9999	0	0	0
GHCND:USC00411625	CHALK MOUNTAIN TX US	363	32.15	-97.91667	19790831	9999	9999	0	0	0
GHCND:USC00411625	CHALK MOUNTAIN TX US	363	32.15	-97.91667	19790901	9999	9999	0	0	0
GHCND:USC00411625	CHALK MOUNTAIN TX US	363	32.15	-97.91667	19790902	9999	9999	0	0	0
GHCND:USC00411625	CHALK MOUNTAIN TX US	363	32.15	-97.91667	19790903	9999	9999	0	0	0
GHCND:USC00411625	CHALK MOUNTAIN TX US	363	32.15	-97.91667	19790904	9999	9999	0	0	0
GHCND:USC00411625	CHALK MOUNTAIN TX US	363	32.15	-97.91667	19790905	9999	9999	0	0	0
GHCND:USC00411625	CHALK MOUNTAIN TX US	363	32.15	-97.91667	19790906	9999	9999	0	0	0
GHCND:USC00411625	CHALK MOUNTAIN TX US	363	32.15	-97.91667	19790907	9999	9999	5	0	0
GHCND:USC00411625	CHALK MOUNTAIN TX US	363	32.15	-97.91667	19790908	9999	9999	0	0	0
GHCND:USC00411625	CHALK MOUNTAIN TX US	363	32.15	-97.91667	19790909	9999	9999	0	0	0
GHCND:USC00411625	CHALK MOUNTAIN TX US	363	32.15	-97.91667	19790910	9999	9999	0	0	0
GHCND:USC00411625	CHALK MOUNTAIN TX US	363	32.15	-97.91667	19790911	9999	9999	0	0	0
GHCND:USC00411625	CHALK MOUNTAIN TX US	363	32.15	-97.91667	19790912	9999	9999	0	0	0
GHCND:USC00411625	CHALK MOUNTAIN TX US	363	32.15	-97.91667	19790913	9999	9999	0	0	0
GHCND:USC00411625	CHALK MOUNTAIN TX US	363	32.15	-97.91667	19790914	9999	9999	0	0	0
GHCND:USC00411625	CHALK MOUNTAIN TX US	363	32.15	-97.91667	19790915	9999	9999	0	0	0
GHCND:USC00411625	CHALK MOUNTAIN TX US	363	32.15	-97.91667	19790916	9999	9999	0	0	0
GHCND:USC00411625	CHALK MOUNTAIN TX US	363	32.15	-97.91667	19790917	9999	9999	0	0	0
GHCND:USC00411625	CHALK MOUNTAIN TX US	363	32.15	-97.91667	19790918	9999	9999	0	0	0
GHCND:USC00411625	CHALK MOUNTAIN TX US	363	32.15	-97.91667	19790919	9999	9999	0	0	0
GHCND:USC00411625	CHALK MOUNTAIN TX US	363	32.15	-97.91667	19790920	9999	9999	198	0	0
GHCND:USC00411625	CHALK MOUNTAIN TX US	363	32.15	-97.91667	19790921	9999	9999	25	0	0
GHCND:USC00411625	CHALK MOUNTAIN TX US	363	32.15	-97.91667	19790922	9999	9999	0	0	0
GHCND:USC00411625	CHALK MOUNTAIN TX US	363	32.15	-97.91667	19790923	9999	9999	0	0	0
GHCND:USC00411625	CHALK MOUNTAIN TX US	363	32.15	-97.91667	19790924	9999	9999	0	0	0
GHCND:USC00411625	CHALK MOUNTAIN TX US	363	32.15	-97.91667	19790925	9999	9999	0	0	0
GHCND:USC00411625	CHALK MOUNTAIN TX US	363	32.15	-97.91667	19790926	9999	9999	0	0	0





STATION	STATION_NAME	ELEVATION	LATITUDE	LONGITUDE	DATE	DAPR	MDPR	PRCP	SNOW	SNWD
GHCND:USC00411625	CHALK MOUNTAIN TX US	363	32.15	-97.91667	19791220	9999	9999	0	0	0
GHCND:USC00411625	CHALK MOUNTAIN TX US	363	32.15	-97.91667	19791221	9999	9999	0	0	0
GHCND:USC00411625	CHALK MOUNTAIN TX US	363	32.15	-97.91667	19791222	9999	9999	132	0	0
GHCND:USC00411625	CHALK MOUNTAIN TX US	363	32.15	-97.91667	19791223	9999	9999	137	0	0
GHCND:USC00411625	CHALK MOUNTAIN TX US	363	32.15	-97.91667	19791224	9999	9999	142	0	0
GHCND:USC00411625	CHALK MOUNTAIN TX US	363	32.15	-97.91667	19791225	9999	9999	0	0	0
GHCND:USC00411625	CHALK MOUNTAIN TX US	363	32.15	-97.91667	19791226	9999	9999	0	0	0
GHCND:USC00411625	CHALK MOUNTAIN TX US	363	32.15	-97.91667	19791227	9999	9999	0	0	0
GHCND:USC00411625	CHALK MOUNTAIN TX US	363	32.15	-97.91667	19791228	9999	9999	0	0	0
GHCND:USC00411625	CHALK MOUNTAIN TX US	363	32.15	-97.91667	19791229	9999	9999	310	0	0
GHCND:USC00411625	CHALK MOUNTAIN TX US	363	32.15	-97.91667	19791230	9999	9999	0	0	0
GHCND:USC00411625	CHALK MOUNTAIN TX US	363	32.15	-97.91667	19791231	9999	9999	0	0	0
GHCND:USC00411625	CHALK MOUNTAIN TX US	363	32.15	-97.91667	19800101	9999	9999	0	0	0
GHCND:USC00411625	CHALK MOUNTAIN TX US	363	32.15	-97.91667	19800102	9999	9999	0	0	0
GHCND:USC00411625	CHALK MOUNTAIN TX US	363	32.15	-97.91667	19800103	9999	9999	0	0	0
GHCND:USC00411625	CHALK MOUNTAIN TX US	363	32.15	-97.91667	19800104	9999	9999	0	0	0
GHCND:USC00411625	CHALK MOUNTAIN TX US	363	32.15	-97.91667	19800105	9999	9999	0	0	0
GHCND:USC00411625	CHALK MOUNTAIN TX US	363	32.15	-97.91667	19800106	9999	9999	0	0	0
GHCND:USC00411625	CHALK MOUNTAIN TX US	363	32.15	-97.91667	19800107	9999	9999	0	0	0
GHCND:USC00411625	CHALK MOUNTAIN TX US	363	32.15	-97.91667	19800108	9999	9999	0	0	0
GHCND:USC00411625	CHALK MOUNTAIN TX US	363	32.15	-97.91667	19800109	9999	9999	0	0	0
GHCND:USC00411625	CHALK MOUNTAIN TX US	363	32.15	-97.91667	19800110	9999	9999	0	0	0
GHCND:USC00411625	CHALK MOUNTAIN TX US	363	32.15	-97.91667	19800111	9999	9999	0	0	0
GHCND:USC00411625	CHALK MOUNTAIN TX US	363	32.15	-97.91667	19800112	9999	9999	0	0	0
GHCND:USC00411625	CHALK MOUNTAIN TX US	363	32.15	-97.91667	19800113	9999	9999	0	0	0
GHCND:USC00411625	CHALK MOUNTAIN TX US	363	32.15	-97.91667	19800114	9999	9999	0	0	0
GHCND:USC00411625	CHALK MOUNTAIN TX US	363	32.15	-97.91667	19800115	9999	9999	0	0	0
GHCND:USC00411625	CHALK MOUNTAIN TX US	363	32.15	-97.91667	19800116	9999	9999	0	0	0
GHCND:USC00411625	CHALK MOUNTAIN TX US	363	32.15	-97.91667	19800117	9999	9999	0	0	0
GHCND:USC00411625	CHALK MOUNTAIN TX US	363	32.15	-97.91667	19800118	9999	9999	0	0	0
GHCND:USC00411625	CHALK MOUNTAIN TX US	363	32.15	-97.91667	19800119	9999	9999	0	0	0
GHCND:USC00411625	CHALK MOUNTAIN TX US	363	32.15	-97.91667	19800120	9999	9999	56	0	0
GHCND:USC00411625	CHALK MOUNTAIN TX US	363	32.15	-97.91667	19800121	9999	9999	41	0	0
GHCND:USC00411625	CHALK MOUNTAIN TX US	363	32.15	-97.91667	19800122	9999	9999	254	0	0
GHCND:USC00411625	CHALK MOUNTAIN TX US	363	32.15	-97.91667	19800123	9999	9999	25	0	0
GHCND:USC00411625	CHALK MOUNTAIN TX US	363	32.15	-97.91667	19800124	9999	9999	0	0	0
GHCND:USC00411625	CHALK MOUNTAIN TX US	363	32.15	-97.91667	19800125	9999	9999	0	0	0
GHCND:USC00411625	CHALK MOUNTAIN TX US	363	32.15	-97.91667	19800126	9999	9999	0	0	0
GHCND:USC00411625	CHALK MOUNTAIN TX US	363	32.15	-97.91667	19800127	9999	9999	0	0	0
GHCND:USC00411625	CHALK MOUNTAIN TX US	363	32.15	-97.91667	19800128	9999	9999	0	0	0
GHCND:USC00411625	CHALK MOUNTAIN TX US	363	32.15	-97.91667	19800129	9999	9999	38	0	0
GHCND:USC00411625	CHALK MOUNTAIN TX US	363	32.15	-97.91667	19800130	9999	9999	0	0	0





STATION	STATION_NAME	ELEVATION	LATITUDE	LONGITUDE	DATE	DAPR	MDPR	PRCP	SNOW	SNWD
GHCND:USC00411625	CHALK MOUNTAIN TX US	363	32.15	-97.91667	19800424	9999	9999	0	0	0
GHCND:USC00411625	CHALK MOUNTAIN TX US	363	32.15	-97.91667	19800425	9999	9999	33	0	0
GHCND:USC00411625	CHALK MOUNTAIN TX US	363	32.15	-97.91667	19800426	9999	9999	0	0	0
GHCND:USC00411625	CHALK MOUNTAIN TX US	363	32.15	-97.91667	19800427	9999	9999	0	0	0
GHCND:USC00411625	CHALK MOUNTAIN TX US	363	32.15	-97.91667	19800428	9999	9999	0	0	0
GHCND:USC00411625	CHALK MOUNTAIN TX US	363	32.15	-97.91667	19800429	9999	9999	0	0	0
GHCND:USC00411625	CHALK MOUNTAIN TX US	363	32.15	-97.91667	19800430	9999	9999	0	0	0
GHCND:USC00411625	CHALK MOUNTAIN TX US	363	32.15	-97.91667	19800501	9999	9999	10	0	0
GHCND:USC00411625	CHALK MOUNTAIN TX US	363	32.15	-97.91667	19800502	9999	9999	61	0	0
GHCND:USC00411625	CHALK MOUNTAIN TX US	363	32.15	-97.91667	19800503	9999	9999	0	0	0
GHCND:USC00411625	CHALK MOUNTAIN TX US	363	32.15	-97.91667	19800504	9999	9999	0	0	0
GHCND:USC00411625	CHALK MOUNTAIN TX US	363	32.15	-97.91667	19800505	9999	9999	0	0	0
GHCND:USC00411625	CHALK MOUNTAIN TX US	363	32.15	-97.91667	19800506	9999	9999	0	0	0
GHCND:USC00411625	CHALK MOUNTAIN TX US	363	32.15	-97.91667	19800507	9999	9999	427	0	0
GHCND:USC00411625	CHALK MOUNTAIN TX US	363	32.15	-97.91667	19800508	9999	9999	203	0	0
GHCND:USC00411625	CHALK MOUNTAIN TX US	363	32.15	-97.91667	19800509	9999	9999	91	0	0
GHCND:USC00411625	CHALK MOUNTAIN TX US	363	32.15	-97.91667	19800510	9999	9999	0	0	0
GHCND:USC00411625	CHALK MOUNTAIN TX US	363	32.15	-97.91667	19800511	9999	9999	0	0	0
GHCND:USC00411625	CHALK MOUNTAIN TX US	363	32.15	-97.91667	19800512	9999	9999	8	0	0
GHCND:USC00411625	CHALK MOUNTAIN TX US	363	32.15	-97.91667	19800513	9999	9999	36	0	0
GHCND:USC00411625	CHALK MOUNTAIN TX US	363	32.15	-97.91667	19800514	9999	9999	33	0	0
GHCND:USC00411625	CHALK MOUNTAIN TX US	363	32.15	-97.91667	19800515	9999	9999	508	0	0
GHCND:USC00411625	CHALK MOUNTAIN TX US	363	32.15	-97.91667	19800516	9999	9999	150	0	0
GHCND:USC00411625	CHALK MOUNTAIN TX US	363	32.15	-97.91667	19800517	9999	9999	0	0	0
GHCND:USC00411625	CHALK MOUNTAIN TX US	363	32.15	-97.91667	19800518	9999	9999	0	0	0
GHCND:USC00411625	CHALK MOUNTAIN TX US	363	32.15	-97.91667	19800519	9999	9999	0	0	0
GHCND:USC00411625	CHALK MOUNTAIN TX US	363	32.15	-97.91667	19800520	9999	9999	0	0	0
GHCND:USC00411625	CHALK MOUNTAIN TX US	363	32.15	-97.91667	19800521	9999	9999	114	0	0
GHCND:USC00411625	CHALK MOUNTAIN TX US	363	32.15	-97.91667	19800522	9999	9999	0	0	0
GHCND:USC00411625	CHALK MOUNTAIN TX US	363	32.15	-97.91667	19800523	9999	9999	0	0	0
GHCND:USC00411625	CHALK MOUNTAIN TX US	363	32.15	-97.91667	19800524	9999	9999	0	0	0
GHCND:USC00411625	CHALK MOUNTAIN TX US	363	32.15	-97.91667	19800525	9999	9999	0	0	0
GHCND:USC00411625	CHALK MOUNTAIN TX US	363	32.15	-97.91667	19800526	9999	9999	0	0	0
GHCND:USC00411625	CHALK MOUNTAIN TX US	363	32.15	-97.91667	19800527	9999	9999	0	0	0
GHCND:USC00411625	CHALK MOUNTAIN TX US	363	32.15	-97.91667	19800528	9999	9999	28	0	0
GHCND:USC00411625	CHALK MOUNTAIN TX US	363	32.15	-97.91667	19800529	9999	9999	0	0	0
GHCND:USC00411625	CHALK MOUNTAIN TX US	363	32.15	-97.91667	19800530	9999	9999	0	0	0
GHCND:USC00411625	CHALK MOUNTAIN TX US	363	32.15	-97.91667	19800531	9999	9999	0	0	0
GHCND:USC00411625	CHALK MOUNTAIN TX US	363	32.15	-97.91667	19800601	9999	9999	0	0	0
GHCND:USC00411625	CHALK MOUNTAIN TX US	363	32.15	-97.91667	19800602	9999	9999	0	0	0
GHCND:USC00411625	CHALK MOUNTAIN TX US	363	32.15	-97.91667	19800603	9999	9999	0	0	0
GHCND:USC00411625	CHALK MOUNTAIN TX US	363	32.15	-97.91667	19800604	9999	9999	0	0	0







STATION	STATION_NAME	ELEVATION	LATITUDE	LONGITUDE	DATE	DAPR	MDPR	PRCP	SNOW	SNWD
GHCND:USC00411625	CHALK MOUNTAIN TX US	363	32.15	-97.91667	19800828	9999	9999	0	0	0
GHCND:USC00411625	CHALK MOUNTAIN TX US	363	32.15	-97.91667	19800829	9999	9999	43	0	0
GHCND:USC00411625	CHALK MOUNTAIN TX US	363	32.15	-97.91667	19800830	9999	9999	0	0	0
GHCND:USC00411625	CHALK MOUNTAIN TX US	363	32.15	-97.91667	19800831	9999	9999	0	0	0
GHCND:USC00411625	CHALK MOUNTAIN TX US	363	32.15	-97.91667	19800901	9999	9999	0	0	0
GHCND:USC00411625	CHALK MOUNTAIN TX US	363	32.15	-97.91667	19800902	9999	9999	0	0	0
GHCND:USC00411625	CHALK MOUNTAIN TX US	363	32.15	-97.91667	19800903	9999	9999	0	0	0
GHCND:USC00411625	CHALK MOUNTAIN TX US	363	32.15	-97.91667	19800904	9999	9999	0	0	0
GHCND:USC00411625	CHALK MOUNTAIN TX US	363	32.15	-97.91667	19800905	9999	9999	0	0	0
GHCND:USC00411625	CHALK MOUNTAIN TX US	363	32.15	-97.91667	19800906	9999	9999	0	0	0
GHCND:USC00411625	CHALK MOUNTAIN TX US	363	32.15	-97.91667	19800907	9999	9999	15	0	0
GHCND:USC00411625	CHALK MOUNTAIN TX US	363	32.15	-97.91667	19800908	9999	9999	38	0	0
GHCND:USC00411625	CHALK MOUNTAIN TX US	363	32.15	-97.91667	19800909	9999	9999	338	0	0
GHCND:USC00411625	CHALK MOUNTAIN TX US	363	32.15	-97.91667	19800910	9999	9999	43	0	0
GHCND:USC00411625	CHALK MOUNTAIN TX US	363	32.15	-97.91667	19800911	9999	9999	0	0	0
GHCND:USC00411625	CHALK MOUNTAIN TX US	363	32.15	-97.91667	19800912	9999	9999	0	0	0
GHCND:USC00411625	CHALK MOUNTAIN TX US	363	32.15	-97.91667	19800913	9999	9999	0	0	0
GHCND:USC00411625	CHALK MOUNTAIN TX US	363	32.15	-97.91667	19800914	9999	9999	0	0	0
GHCND:USC00411625	CHALK MOUNTAIN TX US	363	32.15	-97.91667	19800915	9999	9999	0	0	0
GHCND:USC00411625	CHALK MOUNTAIN TX US	363	32.15	-97.91667	19800916	9999	9999	0	0	0
GHCND:USC00411625	CHALK MOUNTAIN TX US	363	32.15	-97.91667	19800917	9999	9999	0	0	0
GHCND:USC00411625	CHALK MOUNTAIN TX US	363	32.15	-97.91667	19800918	9999	9999	0	0	0
GHCND:USC00411625	CHALK MOUNTAIN TX US	363	32.15	-97.91667	19800919	9999	9999	0	0	0
GHCND:USC00411625	CHALK MOUNTAIN TX US	363	32.15	-97.91667	19800920	9999	9999	0	0	0
GHCND:USC00411625	CHALK MOUNTAIN TX US	363	32.15	-97.91667	19800921	9999	9999	0	0	0
GHCND:USC00411625	CHALK MOUNTAIN TX US	363	32.15	-97.91667	19800922	9999	9999	0	0	0
GHCND:USC00411625	CHALK MOUNTAIN TX US	363	32.15	-97.91667	19800923	9999	9999	0	0	0
GHCND:USC00411625	CHALK MOUNTAIN TX US	363	32.15	-97.91667	19800924	9999	9999	0	0	0
GHCND:USC00411625	CHALK MOUNTAIN TX US	363	32.15	-97.91667	19800925	9999	9999	76	0	0
GHCND:USC00411625	CHALK MOUNTAIN TX US	363	32.15	-97.91667	19800926	9999	9999	43	0	0
GHCND:USC00411625	CHALK MOUNTAIN TX US	363	32.15	-97.91667	19800927	9999	9999	254	0	0
GHCND:USC00411625	CHALK MOUNTAIN TX US	363	32.15	-97.91667	19800928	9999	9999	46	0	0
GHCND:USC00411625	CHALK MOUNTAIN TX US	363	32.15	-97.91667	19800929	9999	9999	53	0	0
GHCND:USC00411625	CHALK MOUNTAIN TX US	363	32.15	-97.91667	19800930	9999	9999	257	0	0
GHCND:USC00411625	CHALK MOUNTAIN TX US	363	32.15	-97.91667	19801001	9999	9999	5	0	0
GHCND:USC00411625	CHALK MOUNTAIN TX US	363	32.15	-97.91667	19801002	9999	9999	0	0	0
GHCND:USC00411625	CHALK MOUNTAIN TX US	363	32.15	-97.91667	19801003	9999	9999	0	0	0
GHCND:USC00411625	CHALK MOUNTAIN TX US	363	32.15	-97.91667	19801004	9999	9999	0	0	0
GHCND:USC00411625	CHALK MOUNTAIN TX US	363	32.15	-97.91667	19801005	9999	9999	0	0	0
GHCND:USC00411625	CHALK MOUNTAIN TX US	363	32.15	-97.91667	19801006	9999	9999	0	0	0
GHCND:USC00411625	CHALK MOUNTAIN TX US	363	32.15	-97.91667	19801007	9999	9999	0	0	0
GHCND:USC00411625	CHALK MOUNTAIN TX US	363	32.15	-97.91667	19801008	9999	9999	0	0	0



STATION	STATION_NAME	ELEVATION	LATITUDE	LONGITUDE	DATE	DAPR	MDPR	PRCP	SNOW	SNWD
GHCND:USC00411625	CHALK MOUNTAIN TX US	363	32.15	-97.91667	19801120	9999	9999	0	0	0
GHCND:USC00411625	CHALK MOUNTAIN TX US	363	32.15	-97.91667	19801121	9999	9999	0	0	0
GHCND:USC00411625	CHALK MOUNTAIN TX US	363	32.15	-97.91667	19801122	9999	9999	8	0	0
GHCND:USC00411625	CHALK MOUNTAIN TX US	363	32.15	-97.91667	19801123	9999	9999	69	0	0
GHCND:USC00411625	CHALK MOUNTAIN TX US	363	32.15	-97.91667	19801124	9999	9999	0	0	0
GHCND:USC00411625	CHALK MOUNTAIN TX US	363	32.15	-97.91667	19801125	9999	9999	0	0	0
GHCND:USC00411625	CHALK MOUNTAIN TX US	363	32.15	-97.91667	19801126	9999	9999	33	9999	0
GHCND:USC00411625	CHALK MOUNTAIN TX US	363	32.15	-97.91667	19801127	9999	9999	0	0	0
GHCND:USC00411625	CHALK MOUNTAIN TX US	363	32.15	-97.91667	19801128	9999	9999	0	0	0
GHCND:USC00411625	CHALK MOUNTAIN TX US	363	32.15	-97.91667	19801129	9999	9999	0	0	0
GHCND:USC00411625	CHALK MOUNTAIN TX US	363	32.15	-97.91667	19801130	9999	9999	0	0	0
GHCND:USC00411625	CHALK MOUNTAIN TX US	363	32.15	-97.91667	19801201	9999	9999	0	0	0
GHCND:USC00411625	CHALK MOUNTAIN TX US	363	32.15	-97.91667	19801202	9999	9999	0	0	0
GHCND:USC00411625	CHALK MOUNTAIN TX US	363	32.15	-97.91667	19801203	9999	9999	0	0	0
GHCND:USC00411625	CHALK MOUNTAIN TX US	363	32.15	-97.91667	19801204	9999	9999	0	0	0
GHCND:USC00411625	CHALK MOUNTAIN TX US	363	32.15	-97.91667	19801205	9999	9999	13	0	0
GHCND:USC00411625	CHALK MOUNTAIN TX US	363	32.15	-97.91667	19801206	9999	9999	8	0	0
GHCND:USC00411625	CHALK MOUNTAIN TX US	363	32.15	-97.91667	19801207	9999	9999	0	0	0
GHCND:USC00411625	CHALK MOUNTAIN TX US	363	32.15	-97.91667	19801208	9999	9999	508	0	0
GHCND:USC00411625	CHALK MOUNTAIN TX US	363	32.15	-97.91667	19801209	9999	9999	178	0	0
GHCND:USC00411625	CHALK MOUNTAIN TX US	363	32.15	-97.91667	19801210	9999	9999	0	0	0
GHCND:USC00411625	CHALK MOUNTAIN TX US	363	32.15	-97.91667	19801211	9999	9999	0	0	0
GHCND:USC00411625	CHALK MOUNTAIN TX US	363	32.15	-97.91667	19801212	9999	9999	0	0	0
GHCND:USC00411625	CHALK MOUNTAIN TX US	363	32.15	-97.91667	19801213	9999	9999	0	0	0
GHCND:USC00411625	CHALK MOUNTAIN TX US	363	32.15	-97.91667	19801214	9999	9999	0	0	0
GHCND:USC00411625	CHALK MOUNTAIN TX US	363	32.15	-97.91667	19801215	9999	9999	0	0	0
GHCND:USC00411625	CHALK MOUNTAIN TX US	363	32.15	-97.91667	19801216	9999	9999	0	0	0
GHCND:USC00411625	CHALK MOUNTAIN TX US	363	32.15	-97.91667	19801217	9999	9999	0	0	0
GHCND:USC00411625	CHALK MOUNTAIN TX US	363	32.15	-97.91667	19801218	9999	9999	0	0	0
GHCND:USC00411625	CHALK MOUNTAIN TX US	363	32.15	-97.91667	19801219	9999	9999	0	0	0
GHCND:USC00411625	CHALK MOUNTAIN TX US	363	32.15	-97.91667	19801220	9999	9999	0	0	0
GHCND:USC00411625	CHALK MOUNTAIN TX US	363	32.15	-97.91667	19801221	9999	9999	0	0	0
GHCND:USC00411625	CHALK MOUNTAIN TX US	363	32.15	-97.91667	19801222	9999	9999	0	0	0
GHCND:USC00411625	CHALK MOUNTAIN TX US	363	32.15	-97.91667	19801223	9999	9999	0	0	0
GHCND:USC00411625	CHALK MOUNTAIN TX US	363	32.15	-97.91667	19801224	9999	9999	0	0	0
GHCND:USC00411625	CHALK MOUNTAIN TX US	363	32.15	-97.91667	19801225	9999	9999	0	0	0
GHCND:USC00411625	CHALK MOUNTAIN TX US	363	32.15	-97.91667	19801226	9999	9999	0	0	0
GHCND:USC00411625	CHALK MOUNTAIN TX US	363	32.15	-97.91667	19801227	9999	9999	0	0	0
GHCND:USC00411625	CHALK MOUNTAIN TX US	363	32.15	-97.91667	19801228	9999	9999	0	0	0
GHCND:USC00411625	CHALK MOUNTAIN TX US	363	32.15	-97.91667	19801229	9999	9999	0	0	0
GHCND:USC00411625	CHALK MOUNTAIN TX US	363	32.15	-97.91667	19801230	9999	9999	0	0	0
GHCND:USC00411625	CHALK MOUNTAIN TX US	363	32.15	-97.91667	19801231	9999	9999	0	0	0





STATION	STATION_NAME	ELEVATION	LATITUDE	LONGITUDE	DATE	DAPR	MDPR	PRCP	SNOW	SNWD
GHCND:USC00411625	CHALK MOUNTAIN TX US	363	32.15	-97.91667	19810326	9999	9999	53	0	0
GHCND:USC00411625	CHALK MOUNTAIN TX US	363	32.15	-97.91667	19810327	9999	9999	0	0	0
GHCND:USC00411625	CHALK MOUNTAIN TX US	363	32.15	-97.91667	19810328	9999	9999	0	0	0
GHCND:USC00411625	CHALK MOUNTAIN TX US	363	32.15	-97.91667	19810329	9999	9999	135	0	0
GHCND:USC00411625	CHALK MOUNTAIN TX US	363	32.15	-97.91667	19810330	9999	9999	0	0	0
GHCND:USC00411625	CHALK MOUNTAIN TX US	363	32.15	-97.91667	19810331	9999	9999	0	0	0
GHCND:USC00411625	CHALK MOUNTAIN TX US	363	32.15	-97.91667	19810401	9999	9999	0	0	0
GHCND:USC00411625	CHALK MOUNTAIN TX US	363	32.15	-97.91667	19810402	9999	9999	0	0	0
GHCND:USC00411625	CHALK MOUNTAIN TX US	363	32.15	-97.91667	19810403	9999	9999	0	0	0
GHCND:USC00411625	CHALK MOUNTAIN TX US	363	32.15	-97.91667	19810404	9999	9999	53	0	0
GHCND:USC00411625	CHALK MOUNTAIN TX US	363	32.15	-97.91667	19810405	9999	9999	0	0	0
GHCND:USC00411625	CHALK MOUNTAIN TX US	363	32.15	-97.91667	19810406	9999	9999	0	0	0
GHCND:USC00411625	CHALK MOUNTAIN TX US	363	32.15	-97.91667	19810407	9999	9999	0	0	0
GHCND:USC00411625	CHALK MOUNTAIN TX US	363	32.15	-97.91667	19810408	9999	9999	0	0	0
GHCND:USC00411625	CHALK MOUNTAIN TX US	363	32.15	-97.91667	19810409	9999	9999	0	0	0
GHCND:USC00411625	CHALK MOUNTAIN TX US	363	32.15	-97.91667	19810410	9999	9999	0	0	0
GHCND:USC00411625	CHALK MOUNTAIN TX US	363	32.15	-97.91667	19810411	9999	9999	20	0	0
GHCND:USC00411625	CHALK MOUNTAIN TX US	363	32.15	-97.91667	19810412	9999	9999	0	0	0
GHCND:USC00411625	CHALK MOUNTAIN TX US	363	32.15	-97.91667	19810413	9999	9999	0	0	0
GHCND:USC00411625	CHALK MOUNTAIN TX US	363	32.15	-97.91667	19810414	9999	9999	0	0	0
GHCND:USC00411625	CHALK MOUNTAIN TX US	363	32.15	-97.91667	19810415	9999	9999	13	0	0
GHCND:USC00411625	CHALK MOUNTAIN TX US	363	32.15	-97.91667	19810416	9999	9999	0	0	0
GHCND:USC00411625	CHALK MOUNTAIN TX US	363	32.15	-97.91667	19810417	9999	9999	0	0	0
GHCND:USC00411625	CHALK MOUNTAIN TX US	363	32.15	-97.91667	19810418	9999	9999	13	0	0
GHCND:USC00411625	CHALK MOUNTAIN TX US	363	32.15	-97.91667	19810419	9999	9999	76	0	0
GHCND:USC00411625	CHALK MOUNTAIN TX US	363	32.15	-97.91667	19810420	9999	9999	0	0	0
GHCND:USC00411625	CHALK MOUNTAIN TX US	363	32.15	-97.91667	19810421	9999	9999	18	0	0
GHCND:USC00411625	CHALK MOUNTAIN TX US	363	32.15	-97.91667	19810422	9999	9999	0	0	0
GHCND:USC00411625	CHALK MOUNTAIN TX US	363	32.15	-97.91667	19810423	9999	9999	267	0	0
GHCND:USC00411625	CHALK MOUNTAIN TX US	363	32.15	-97.91667	19810424	9999	9999	33	0	0
GHCND:USC00411625	CHALK MOUNTAIN TX US	363	32.15	-97.91667	19810425	9999	9999	0	0	0
GHCND:USC00411625	CHALK MOUNTAIN TX US	363	32.15	-97.91667	19810426	9999	9999	0	0	0
GHCND:USC00411625	CHALK MOUNTAIN TX US	363	32.15	-97.91667	19810427	9999	9999	0	0	0
GHCND:USC00411625	CHALK MOUNTAIN TX US	363	32.15	-97.91667	19810428	9999	9999	0	0	0
GHCND:USC00411625	CHALK MOUNTAIN TX US	363	32.15	-97.91667	19810429	9999	9999	0	0	0
GHCND:USC00411625	CHALK MOUNTAIN TX US	363	32.15	-97.91667	19810430	9999	9999	0	0	0
GHCND:USC00411625	CHALK MOUNTAIN TX US	363	32.15	-97.91667	19810501	9999	9999	89	0	0
GHCND:USC00411625	CHALK MOUNTAIN TX US	363	32.15	-97.91667	19810502	9999	9999	185	0	0
GHCND:USC00411625	CHALK MOUNTAIN TX US	363	32.15	-97.91667	19810503	9999	9999	18	0	0
GHCND:USC00411625	CHALK MOUNTAIN TX US	363	32.15	-97.91667	19810504	9999	9999	5	0	0
GHCND:USC00411625	CHALK MOUNTAIN TX US	363	32.15	-97.91667	19810505	9999	9999	0	0	0
GHCND:USC00411625	CHALK MOUNTAIN TX US	363	32.15	-97.91667	19810506	9999	9999	0	0	0



STATION	STATION_NAME	ELEVATION	LATITUDE	LONGITUDE	DATE	DAPR	MDPR	PRCP	SNOW	SNWD
GHCND:USC00411625	CHALK MOUNTAIN TX US	363	32.15	-97.91667	19810507	9999	9999	0	0	0
GHCND:USC00411625	CHALK MOUNTAIN TX US	363	32.15	-97.91667	19810508	9999	9999	0	0	0
GHCND:USC00411625	CHALK MOUNTAIN TX US	363	32.15	-97.91667	19810509	9999	9999	0	0	0
GHCND:USC00411625	CHALK MOUNTAIN TX US	363	32.15	-97.91667	19810510	9999	9999	0	0	0
GHCND:USC00411625	CHALK MOUNTAIN TX US	363	32.15	-97.91667	19810511	9999	9999	0	0	0
GHCND:USC00411625	CHALK MOUNTAIN TX US	363	32.15	-97.91667	19810512	9999	9999	0	0	0
GHCND:USC00411625	CHALK MOUNTAIN TX US	363	32.15	-97.91667	19810513	9999	9999	0	0	0
GHCND:USC00411625	CHALK MOUNTAIN TX US	363	32.15	-97.91667	19810514	9999	9999	0	0	0
GHCND:USC00411625	CHALK MOUNTAIN TX US	363	32.15	-97.91667	19810515	9999	9999	0	0	0
GHCND:USC00411625	CHALK MOUNTAIN TX US	363	32.15	-97.91667	19810516	9999	9999	737	0	0
GHCND:USC00411625	CHALK MOUNTAIN TX US	363	32.15	-97.91667	19810517	9999	9999	0	0	0
GHCND:USC00411625	CHALK MOUNTAIN TX US	363	32.15	-97.91667	19810518	9999	9999	0	0	0
GHCND:USC00411625	CHALK MOUNTAIN TX US	363	32.15	-97.91667	19810519	9999	9999	0	0	0
GHCND:USC00411625	CHALK MOUNTAIN TX US	363	32.15	-97.91667	19810520	9999	9999	0	0	0
GHCND:USC00411625	CHALK MOUNTAIN TX US	363	32.15	-97.91667	19810521	9999	9999	0	0	0
GHCND:USC00411625	CHALK MOUNTAIN TX US	363	32.15	-97.91667	19810522	9999	9999	0	0	0
GHCND:USC00411625	CHALK MOUNTAIN TX US	363	32.15	-97.91667	19810523	9999	9999	0	0	0
GHCND:USC00411625	CHALK MOUNTAIN TX US	363	32.15	-97.91667	19810524	9999	9999	0	0	0
GHCND:USC00411625	CHALK MOUNTAIN TX US	363	32.15	-97.91667	19810525	9999	9999	89	0	0
GHCND:USC00411625	CHALK MOUNTAIN TX US	363	32.15	-97.91667	19810526	9999	9999	0	0	0
GHCND:USC00411625	CHALK MOUNTAIN TX US	363	32.15	-97.91667	19810527	9999	9999	0	0	0
GHCND:USC00411625	CHALK MOUNTAIN TX US	363	32.15	-97.91667	19810528	9999	9999	0	0	0
GHCND:USC00411625	CHALK MOUNTAIN TX US	363	32.15	-97.91667	19810529	9999	9999	0	0	0
GHCND:USC00411625	CHALK MOUNTAIN TX US	363	32.15	-97.91667	19810530	9999	9999	33	0	0
GHCND:USC00411625	CHALK MOUNTAIN TX US	363	32.15	-97.91667	19810531	9999	9999	0	0	0
GHCND:USC00411625	CHALK MOUNTAIN TX US	363	32.15	-97.91667	19810601	9999	9999	0	0	0
GHCND:USC00411625	CHALK MOUNTAIN TX US	363	32.15	-97.91667	19810602	9999	9999	102	0	0
GHCND:USC00411625	CHALK MOUNTAIN TX US	363	32.15	-97.91667	19810603	9999	9999	130	0	0
GHCND:USC00411625	CHALK MOUNTAIN TX US	363	32.15	-97.91667	19810604	9999	9999	607	0	0
GHCND:USC00411625	CHALK MOUNTAIN TX US	363	32.15	-97.91667	19810605	9999	9999	170	0	0
GHCND:USC00411625	CHALK MOUNTAIN TX US	363	32.15	-97.91667	19810606	9999	9999	20	0	0
GHCND:USC00411625	CHALK MOUNTAIN TX US	363	32.15	-97.91667	19810607	9999	9999	33	0	0
GHCND:USC00411625	CHALK MOUNTAIN TX US	363	32.15	-97.91667	19810608	9999	9999	0	0	0
GHCND:USC00411625	CHALK MOUNTAIN TX US	363	32.15	-97.91667	19810609	9999	9999	0	0	0
GHCND:USC00411625	CHALK MOUNTAIN TX US	363	32.15	-97.91667	19810610	9999	9999	0	0	0
GHCND:USC00411625	CHALK MOUNTAIN TX US	363	32.15	-97.91667	19810611	9999	9999	0	0	0
GHCND:USC00411625	CHALK MOUNTAIN TX US	363	32.15	-97.91667	19810612	9999	9999	25	0	0
GHCND:USC00411625	CHALK MOUNTAIN TX US	363	32.15	-97.91667	19810613	9999	9999	5	0	0
GHCND:USC00411625	CHALK MOUNTAIN TX US	363	32.15	-97.91667	19810614	9999	9999	15	0	0
GHCND:USC00411625	CHALK MOUNTAIN TX US	363	32.15	-97.91667	19810615	9999	9999	25	0	0
GHCND:USC00411625	CHALK MOUNTAIN TX US	363	32.15	-97.91667	19810616	9999	9999	470	0	0
GHCND:USC00411625	CHALK MOUNTAIN TX US	363	32.15	-97.91667	19810617	9999	9999	25	0	0



STATION	STATION_NAME	ELEVATION	LATITUDE	LONGITUDE	DATE	DAPR	MDPR	PRCP	SNOW	SNWD
GHCND:USC00411625	CHALK MOUNTAIN TX US	363	32.15	-97.91667	19810730	9999	9999	0	0	0
GHCND:USC00411625	CHALK MOUNTAIN TX US	363	32.15	-97.91667	19810731	9999	9999	0	0	0
GHCND:USC00411625	CHALK MOUNTAIN TX US	363	32.15	-97.91667	19810801	9999	9999	0	0	0
GHCND:USC00411625	CHALK MOUNTAIN TX US	363	32.15	-97.91667	19810802	9999	9999	0	0	0
GHCND:USC00411625	CHALK MOUNTAIN TX US	363	32.15	-97.91667	19810803	9999	9999	0	0	0
GHCND:USC00411625	CHALK MOUNTAIN TX US	363	32.15	-97.91667	19810804	9999	9999	0	0	0
GHCND:USC00411625	CHALK MOUNTAIN TX US	363	32.15	-97.91667	19810805	9999	9999	0	0	0
GHCND:USC00411625	CHALK MOUNTAIN TX US	363	32.15	-97.91667	19810806	9999	9999	0	0	0
GHCND:USC00411625	CHALK MOUNTAIN TX US	363	32.15	-97.91667	19810807	9999	9999	18	0	0
GHCND:USC00411625	CHALK MOUNTAIN TX US	363	32.15	-97.91667	19810808	9999	9999	0	0	0
GHCND:USC00411625	CHALK MOUNTAIN TX US	363	32.15	-97.91667	19810809	9999	9999	0	0	0
GHCND:USC00411625	CHALK MOUNTAIN TX US	363	32.15	-97.91667	19810810	9999	9999	0	0	0
GHCND:USC00411625	CHALK MOUNTAIN TX US	363	32.15	-97.91667	19810811	9999	9999	0	0	0
GHCND:USC00411625	CHALK MOUNTAIN TX US	363	32.15	-97.91667	19810812	9999	9999	0	0	0
GHCND:USC00411625	CHALK MOUNTAIN TX US	363	32.15	-97.91667	19810813	9999	9999	0	0	0
GHCND:USC00411625	CHALK MOUNTAIN TX US	363	32.15	-97.91667	19810814	9999	9999	0	0	0
GHCND:USC00411625	CHALK MOUNTAIN TX US	363	32.15	-97.91667	19810815	9999	9999	0	0	0
GHCND:USC00411625	CHALK MOUNTAIN TX US	363	32.15	-97.91667	19810816	9999	9999	0	0	0
GHCND:USC00411625	CHALK MOUNTAIN TX US	363	32.15	-97.91667	19810817	9999	9999	119	0	0
GHCND:USC00411625	CHALK MOUNTAIN TX US	363	32.15	-97.91667	19810818	9999	9999	236	0	0
GHCND:USC00411625	CHALK MOUNTAIN TX US	363	32.15	-97.91667	19810819	9999	9999	0	0	0
GHCND:USC00411625	CHALK MOUNTAIN TX US	363	32.15	-97.91667	19810820	9999	9999	0	0	0
GHCND:USC00411625	CHALK MOUNTAIN TX US	363	32.15	-97.91667	19810821	9999	9999	0	0	0
GHCND:USC00411625	CHALK MOUNTAIN TX US	363	32.15	-97.91667	19810822	9999	9999	0	0	0
GHCND:USC00411625	CHALK MOUNTAIN TX US	363	32.15	-97.91667	19810823	9999	9999	0	0	0
GHCND:USC00411625	CHALK MOUNTAIN TX US	363	32.15	-97.91667	19810824	9999	9999	0	0	0
GHCND:USC00411625	CHALK MOUNTAIN TX US	363	32.15	-97.91667	19810825	9999	9999	0	0	0
GHCND:USC00411625	CHALK MOUNTAIN TX US	363	32.15	-97.91667	19810826	9999	9999	0	0	0
GHCND:USC00411625	CHALK MOUNTAIN TX US	363	32.15	-97.91667	19810827	9999	9999	0	0	0
GHCND:USC00411625	CHALK MOUNTAIN TX US	363	32.15	-97.91667	19810828	9999	9999	5	0	0
GHCND:USC00411625	CHALK MOUNTAIN TX US	363	32.15	-97.91667	19810829	9999	9999	0	0	0
GHCND:USC00411625	CHALK MOUNTAIN TX US	363	32.15	-97.91667	19810830	9999	9999	0	0	0
GHCND:USC00411625	CHALK MOUNTAIN TX US	363	32.15	-97.91667	19810831	9999	9999	5	0	0
GHCND:USC00411625	CHALK MOUNTAIN TX US	363	32.15	-97.91667	19810901	9999	9999	5	0	0
GHCND:USC00411625	CHALK MOUNTAIN TX US	363	32.15	-97.91667	19810902	9999	9999	41	0	0
GHCND:USC00411625	CHALK MOUNTAIN TX US	363	32.15	-97.91667	19810903	9999	9999	25	0	0
GHCND:USC00411625	CHALK MOUNTAIN TX US	363	32.15	-97.91667	19810904	9999	9999	13	0	0
GHCND:USC00411625	CHALK MOUNTAIN TX US	363	32.15	-97.91667	19810905	9999	9999	0	0	0
GHCND:USC00411625	CHALK MOUNTAIN TX US	363	32.15	-97.91667	19810906	9999	9999	0	0	0
GHCND:USC00411625	CHALK MOUNTAIN TX US	363	32.15	-97.91667	19810907	9999	9999	0	0	0
GHCND:USC00411625	CHALK MOUNTAIN TX US	363	32.15	-97.91667	19810908	9999	9999	279	0	0
GHCND:USC00411625	CHALK MOUNTAIN TX US	363	32.15	-97.91667	19810909	9999	9999	0	0	0

STATION	STATION_NAME	ELEVATION	LATITUDE	LONGITUDE	DATE	DAPR	MDPR	PRCP	SNOW	SNWD
GHCND:USC00411625	CHALK MOUNTAIN TX US	363	32.15	-97.91667	19810910	9999	9999	0	0	0
GHCND:USC00411625	CHALK MOUNTAIN TX US	363	32.15	-97.91667	19810911	9999	9999	0	0	0
GHCND:USC00411625	CHALK MOUNTAIN TX US	363	32.15	-97.91667	19810912	9999	9999	0	0	0
GHCND:USC00411625	CHALK MOUNTAIN TX US	363	32.15	-97.91667	19810913	9999	9999	0	0	0
GHCND:USC00411625	CHALK MOUNTAIN TX US	363	32.15	-97.91667	19810914	9999	9999	445	0	0
GHCND:USC00411625	CHALK MOUNTAIN TX US	363	32.15	-97.91667	19810915	9999	9999	76	0	0
GHCND:USC00411625	CHALK MOUNTAIN TX US	363	32.15	-97.91667	19810916	9999	9999	13	0	0
GHCND:USC00411625	CHALK MOUNTAIN TX US	363	32.15	-97.91667	19810917	9999	9999	0	0	0
GHCND:USC00411625	CHALK MOUNTAIN TX US	363	32.15	-97.91667	19810918	9999	9999	0	0	0
GHCND:USC00411625	CHALK MOUNTAIN TX US	363	32.15	-97.91667	19810919	9999	9999	0	0	0
GHCND:USC00411625	CHALK MOUNTAIN TX US	363	32.15	-97.91667	19810920	9999	9999	0	0	0
GHCND:USC00411625	CHALK MOUNTAIN TX US	363	32.15	-97.91667	19810921	9999	9999	0	0	0
GHCND:USC00411625	CHALK MOUNTAIN TX US	363	32.15	-97.91667	19810922	9999	9999	0	0	0
GHCND:USC00411625	CHALK MOUNTAIN TX US	363	32.15	-97.91667	19810923	9999	9999	0	0	0
GHCND:USC00411625	CHALK MOUNTAIN TX US	363	32.15	-97.91667	19810924	9999	9999	0	0	0
GHCND:USC00411625	CHALK MOUNTAIN TX US	363	32.15	-97.91667	19810925	9999	9999	0	0	0
GHCND:USC00411625	CHALK MOUNTAIN TX US	363	32.15	-97.91667	19810926	9999	9999	0	0	0
GHCND:USC00411625	CHALK MOUNTAIN TX US	363	32.15	-97.91667	19810927	9999	9999	0	0	0
GHCND:USC00411625	CHALK MOUNTAIN TX US	363	32.15	-97.91667	19810928	9999	9999	0	0	0
GHCND:USC00411625	CHALK MOUNTAIN TX US	363	32.15	-97.91667	19810929	9999	9999	0	0	0
GHCND:USC00411625	CHALK MOUNTAIN TX US	363	32.15	-97.91667	19810930	9999	9999	0	0	0
GHCND:USC00411625	CHALK MOUNTAIN TX US	363	32.15	-97.91667	19811001	9999	9999	0	0	0
GHCND:USC00411625	CHALK MOUNTAIN TX US	363	32.15	-97.91667	19811002	9999	9999	0	0	0
GHCND:USC00411625	CHALK MOUNTAIN TX US	363	32.15	-97.91667	19811003	9999	9999	0	0	0
GHCND:USC00411625	CHALK MOUNTAIN TX US	363	32.15	-97.91667	19811004	9999	9999	0	0	0
GHCND:USC00411625	CHALK MOUNTAIN TX US	363	32.15	-97.91667	19811005	9999	9999	0	0	0
GHCND:USC00411625	CHALK MOUNTAIN TX US	363	32.15	-97.91667	19811006	9999	9999	0	0	0
GHCND:USC00411625	CHALK MOUNTAIN TX US	363	32.15	-97.91667	19811007	9999	9999	406	0	0
GHCND:USC00411625	CHALK MOUNTAIN TX US	363	32.15	-97.91667	19811008	9999	9999	102	0	0
GHCND:USC00411625	CHALK MOUNTAIN TX US	363	32.15	-97.91667	19811009	9999	9999	25	0	0
GHCND:USC00411625	CHALK MOUNTAIN TX US	363	32.15	-97.91667	19811010	9999	9999	5	0	0
GHCND:USC00411625	CHALK MOUNTAIN TX US	363	32.15	-97.91667	19811011	9999	9999	0	0	0
GHCND:USC00411625	CHALK MOUNTAIN TX US	363	32.15	-97.91667	19811012	9999	9999	41	0	0
GHCND:USC00411625	CHALK MOUNTAIN TX US	363	32.15	-97.91667	19811013	9999	9999	43	0	0
GHCND:USC00411625	CHALK MOUNTAIN TX US	363	32.15	-97.91667	19811014	9999	9999	483	0	0
GHCND:USC00411625	CHALK MOUNTAIN TX US	363	32.15	-97.91667	19811015	9999	9999	0	0	0
GHCND:USC00411625	CHALK MOUNTAIN TX US	363	32.15	-97.91667	19811016	9999	9999	178	0	0
GHCND:USC00411625	CHALK MOUNTAIN TX US	363	32.15	-97.91667	19811017	9999	9999	0	0	0
GHCND:USC00411625	CHALK MOUNTAIN TX US	363	32.15	-97.91667	19811018	9999	9999	0	0	0
GHCND:USC00411625	CHALK MOUNTAIN TX US	363	32.15	-97.91667	19811019	9999	9999	0	0	0
GHCND:USC00411625	CHALK MOUNTAIN TX US	363	32.15	-97.91667	19811020	9999	9999	0	0	0
GHCND:USC00411625	CHALK MOUNTAIN TX US	363	32.15	-97.91667	19811021	9999	9999	0	0	0





STATION	STATION_NAME	ELEVATION	LATITUDE	LONGITUDE	DATE	DAPR	MDPR	PRCP	SNOW	SNWD
GHCND:USC00411625	CHALK MOUNTAIN TX US	363	32.15	-97.91667	19820114	9999	9999	89	9999	102
GHCND:USC00411625	CHALK MOUNTAIN TX US	363	32.15	-97.91667	19820115	9999	9999	0	0	0
GHCND:USC00411625	CHALK MOUNTAIN TX US	363	32.15	-97.91667	19820116	9999	9999	0	0	0
GHCND:USC00411625	CHALK MOUNTAIN TX US	363	32.15	-97.91667	19820117	9999	9999	0	0	0
GHCND:USC00411625	CHALK MOUNTAIN TX US	363	32.15	-97.91667	19820118	9999	9999	0	0	0
GHCND:USC00411625	CHALK MOUNTAIN TX US	363	32.15	-97.91667	19820119	9999	9999	0	0	0
GHCND:USC00411625	CHALK MOUNTAIN TX US	363	32.15	-97.91667	19820120	9999	9999	0	0	0
GHCND:USC00411625	CHALK MOUNTAIN TX US	363	32.15	-97.91667	19820121	9999	9999	0	0	0
GHCND:USC00411625	CHALK MOUNTAIN TX US	363	32.15	-97.91667	19820122	9999	9999	15	0	0
GHCND:USC00411625	CHALK MOUNTAIN TX US	363	32.15	-97.91667	19820123	9999	9999	0	0	0
GHCND:USC00411625	CHALK MOUNTAIN TX US	363	32.15	-97.91667	19820124	9999	9999	0	0	0
GHCND:USC00411625	CHALK MOUNTAIN TX US	363	32.15	-97.91667	19820125	9999	9999	0	0	0
GHCND:USC00411625	CHALK MOUNTAIN TX US	363	32.15	-97.91667	19820126	9999	9999	0	0	0
GHCND:USC00411625	CHALK MOUNTAIN TX US	363	32.15	-97.91667	19820127	9999	9999	0	0	0
GHCND:USC00411625	CHALK MOUNTAIN TX US	363	32.15	-97.91667	19820128	9999	9999	0	0	0
GHCND:USC00411625	CHALK MOUNTAIN TX US	363	32.15	-97.91667	19820129	9999	9999	0	0	0
GHCND:USC00411625	CHALK MOUNTAIN TX US	363	32.15	-97.91667	19820130	9999	9999	51	0	0
GHCND:USC00411625	CHALK MOUNTAIN TX US	363	32.15	-97.91667	19820131	9999	9999	124	9999	25
GHCND:USC00411625	CHALK MOUNTAIN TX US	363	32.15	-97.91667	19820201	9999	9999	0	0	0
GHCND:USC00411625	CHALK MOUNTAIN TX US	363	32.15	-97.91667	19820202	9999	9999	33	0	0
GHCND:USC00411625	CHALK MOUNTAIN TX US	363	32.15	-97.91667	19820203	9999	9999	10	0	0
GHCND:USC00411625	CHALK MOUNTAIN TX US	363	32.15	-97.91667	19820204	9999	9999	0	0	0
GHCND:USC00411625	CHALK MOUNTAIN TX US	363	32.15	-97.91667	19820205	9999	9999	0	0	0
GHCND:USC00411625	CHALK MOUNTAIN TX US	363	32.15	-97.91667	19820206	9999	9999	0	0	0
GHCND:USC00411625	CHALK MOUNTAIN TX US	363	32.15	-97.91667	19820207	9999	9999	0	0	0
GHCND:USC00411625	CHALK MOUNTAIN TX US	363	32.15	-97.91667	19820208	9999	9999	0	0	0
GHCND:USC00411625	CHALK MOUNTAIN TX US	363	32.15	-97.91667	19820209	9999	9999	10	0	0
GHCND:USC00411625	CHALK MOUNTAIN TX US	363	32.15	-97.91667	19820210	9999	9999	0	0	0
GHCND:USC00411625	CHALK MOUNTAIN TX US	363	32.15	-97.91667	19820211	9999	9999	0	0	0
GHCND:USC00411625	CHALK MOUNTAIN TX US	363	32.15	-97.91667	19820212	9999	9999	0	0	0
GHCND:USC00411625	CHALK MOUNTAIN TX US	363	32.15	-97.91667	19820213	9999	9999	0	0	0
GHCND:USC00411625	CHALK MOUNTAIN TX US	363	32.15	-97.91667	19820214	9999	9999	0	0	0
GHCND:USC00411625	CHALK MOUNTAIN TX US	363	32.15	-97.91667	19820215	9999	9999	0	0	0
GHCND:USC00411625	CHALK MOUNTAIN TX US	363	32.15	-97.91667	19820216	9999	9999	0	0	0
GHCND:USC00411625	CHALK MOUNTAIN TX US	363	32.15	-97.91667	19820217	9999	9999	0	0	0
GHCND:USC00411625	CHALK MOUNTAIN TX US	363	32.15	-97.91667	19820218	9999	9999	0	0	0
GHCND:USC00411625	CHALK MOUNTAIN TX US	363	32.15	-97.91667	19820219	9999	9999	0	0	0
GHCND:USC00411625	CHALK MOUNTAIN TX US	363	32.15	-97.91667	19820220	9999	9999	0	0	0
GHCND:USC00411625	CHALK MOUNTAIN TX US	363	32.15	-97.91667	19820221	9999	9999	0	0	0
GHCND:USC00411625	CHALK MOUNTAIN TX US	363	32.15	-97.91667	19820222	9999	9999	0	0	0
GHCND:USC00411625	CHALK MOUNTAIN TX US	363	32.15	-97.91667	19820223	9999	9999	0	0	0
GHCND:USC00411625	CHALK MOUNTAIN TX US	363	32.15	-97.91667	19820224	9999	9999	0	0	0

STATION	STATION_NAME	ELEVATION	LATITUDE	LONGITUDE	DATE	DAPR	MDPR	PRCP	SNOW	SNWD
GHCND:USC00411625	CHALK MOUNTAIN TX US	363	32.15	-97.91667	19820225	9999	9999	267	0	0
GHCND:USC00411625	CHALK MOUNTAIN TX US	363	32.15	-97.91667	19820226	9999	9999	351	3	0
GHCND:USC00411625	CHALK MOUNTAIN TX US	363	32.15	-97.91667	19820227	9999	9999	0	0	0
GHCND:USC00411625	CHALK MOUNTAIN TX US	363	32.15	-97.91667	19820228	9999	9999	0	0	0
GHCND:USC00411625	CHALK MOUNTAIN TX US	363	32.15	-97.91667	19820301	9999	9999	0	0	0
GHCND:USC00411625	CHALK MOUNTAIN TX US	363	32.15	-97.91667	19820302	9999	9999	0	0	0
GHCND:USC00411625	CHALK MOUNTAIN TX US	363	32.15	-97.91667	19820303	9999	9999	0	0	0
GHCND:USC00411625	CHALK MOUNTAIN TX US	363	32.15	-97.91667	19820304	9999	9999	0	0	0
GHCND:USC00411625	CHALK MOUNTAIN TX US	363	32.15	-97.91667	19820305	9999	9999	0	0	0
GHCND:USC00411625	CHALK MOUNTAIN TX US	363	32.15	-97.91667	19820306	9999	9999	64	0	0
GHCND:USC00411625	CHALK MOUNTAIN TX US	363	32.15	-97.91667	19820307	9999	9999	0	0	0
GHCND:USC00411625	CHALK MOUNTAIN TX US	363	32.15	-97.91667	19820308	9999	9999	0	0	0
GHCND:USC00411625	CHALK MOUNTAIN TX US	363	32.15	-97.91667	19820309	9999	9999	0	0	0
GHCND:USC00411625	CHALK MOUNTAIN TX US	363	32.15	-97.91667	19820310	9999	9999	0	0	0
GHCND:USC00411625	CHALK MOUNTAIN TX US	363	32.15	-97.91667	19820311	9999	9999	0	0	0
GHCND:USC00411625	CHALK MOUNTAIN TX US	363	32.15	-97.91667	19820312	9999	9999	0	0	0
GHCND:USC00411625	CHALK MOUNTAIN TX US	363	32.15	-97.91667	19820313	9999	9999	0	0	0
GHCND:USC00411625	CHALK MOUNTAIN TX US	363	32.15	-97.91667	19820314	9999	9999	165	0	0
GHCND:USC00411625	CHALK MOUNTAIN TX US	363	32.15	-97.91667	19820315	9999	9999	0	0	0
GHCND:USC00411625	CHALK MOUNTAIN TX US	363	32.15	-97.91667	19820316	9999	9999	0	0	0
GHCND:USC00411625	CHALK MOUNTAIN TX US	363	32.15	-97.91667	19820317	9999	9999	0	0	0
GHCND:USC00411625	CHALK MOUNTAIN TX US	363	32.15	-97.91667	19820318	9999	9999	0	0	0
GHCND:USC00411625	CHALK MOUNTAIN TX US	363	32.15	-97.91667	19820319	9999	9999	0	0	0
GHCND:USC00411625	CHALK MOUNTAIN TX US	363	32.15	-97.91667	19820320	9999	9999	0	0	0
GHCND:USC00411625	CHALK MOUNTAIN TX US	363	32.15	-97.91667	19820321	9999	9999	0	0	0
GHCND:USC00411625	CHALK MOUNTAIN TX US	363	32.15	-97.91667	19820322	9999	9999	218	0	0
GHCND:USC00411625	CHALK MOUNTAIN TX US	363	32.15	-97.91667	19820323	9999	9999	0	0	0
GHCND:USC00411625	CHALK MOUNTAIN TX US	363	32.15	-97.91667	19820324	9999	9999	0	0	0
GHCND:USC00411625	CHALK MOUNTAIN TX US	363	32.15	-97.91667	19820325	9999	9999	0	0	0
GHCND:USC00411625	CHALK MOUNTAIN TX US	363	32.15	-97.91667	19820326	9999	9999	0	0	0
GHCND:USC00411625	CHALK MOUNTAIN TX US	363	32.15	-97.91667	19820327	9999	9999	114	0	0
GHCND:USC00411625	CHALK MOUNTAIN TX US	363	32.15	-97.91667	19820328	9999	9999	28	0	0
GHCND:USC00411625	CHALK MOUNTAIN TX US	363	32.15	-97.91667	19820329	9999	9999	0	0	0
GHCND:USC00411625	CHALK MOUNTAIN TX US	363	32.15	-97.91667	19820330	9999	9999	23	0	0
GHCND:USC00411625	CHALK MOUNTAIN TX US	363	32.15	-97.91667	19820331	9999	9999	0	0	0
GHCND:USC00411625	CHALK MOUNTAIN TX US	363	32.15	-97.91667	19820401	9999	9999	0	0	0
GHCND:USC00411625	CHALK MOUNTAIN TX US	363	32.15	-97.91667	19820402	9999	9999	5	0	0
GHCND:USC00411625	CHALK MOUNTAIN TX US	363	32.15	-97.91667	19820403	9999	9999	0	0	0
GHCND:USC00411625	CHALK MOUNTAIN TX US	363	32.15	-97.91667	19820404	9999	9999	0	0	0
GHCND:USC00411625	CHALK MOUNTAIN TX US	363	32.15	-97.91667	19820405	9999	9999	0	0	0
GHCND:USC00411625	CHALK MOUNTAIN TX US	363	32.15	-97.91667	19820406	9999	9999	0	0	0
GHCND:USC00411625	CHALK MOUNTAIN TX US	363	32.15	-97.91667	19820407	9999	9999	0	0	0



STATION	STATION_NAME	ELEVATION	LATITUDE	LONGITUDE	DATE	DAPR	MDPR	PRCP	SNOW	SNWD
GHCND:USC00411625	CHALK MOUNTAIN TX US	363	32.15	-97.91667	19820408	9999	9999	3	0	0
GHCND:USC00411625	CHALK MOUNTAIN TX US	363	32.15	-97.91667	19820409	9999	9999	0	0	0
GHCND:USC00411625	CHALK MOUNTAIN TX US	363	32.15	-97.91667	19820410	9999	9999	61	0	0
GHCND:USC00411625	CHALK MOUNTAIN TX US	363	32.15	-97.91667	19820411	9999	9999	15	0	0
GHCND:USC00411625	CHALK MOUNTAIN TX US	363	32.15	-97.91667	19820412	9999	9999	0	0	0
GHCND:USC00411625	CHALK MOUNTAIN TX US	363	32.15	-97.91667	19820413	9999	9999	0	0	0
GHCND:USC00411625	CHALK MOUNTAIN TX US	363	32.15	-97.91667	19820414	9999	9999	0	0	0
GHCND:USC00411625	CHALK MOUNTAIN TX US	363	32.15	-97.91667	19820415	9999	9999	8	0	0
GHCND:USC00411625	CHALK MOUNTAIN TX US	363	32.15	-97.91667	19820416	9999	9999	0	0	0
GHCND:USC00411625	CHALK MOUNTAIN TX US	363	32.15	-97.91667	19820417	9999	9999	0	0	0
GHCND:USC00411625	CHALK MOUNTAIN TX US	363	32.15	-97.91667	19820418	9999	9999	0	0	0
GHCND:USC00411625	CHALK MOUNTAIN TX US	363	32.15	-97.91667	19820419	9999	9999	0	0	0
GHCND:USC00411625	CHALK MOUNTAIN TX US	363	32.15	-97.91667	19820420	9999	9999	0	0	0
GHCND:USC00411625	CHALK MOUNTAIN TX US	363	32.15	-97.91667	19820421	9999	9999	0	0	0
GHCND:USC00411625	CHALK MOUNTAIN TX US	363	32.15	-97.91667	19820422	9999	9999	196	0	0
GHCND:USC00411625	CHALK MOUNTAIN TX US	363	32.15	-97.91667	19820423	9999	9999	74	0	0
GHCND:USC00411625	CHALK MOUNTAIN TX US	363	32.15	-97.91667	19820424	9999	9999	51	0	0
GHCND:USC00411625	CHALK MOUNTAIN TX US	363	32.15	-97.91667	19820425	9999	9999	76	0	0
GHCND:USC00411625	CHALK MOUNTAIN TX US	363	32.15	-97.91667	19820426	9999	9999	0	0	0
GHCND:USC00411625	CHALK MOUNTAIN TX US	363	32.15	-97.91667	19820427	9999	9999	0	0	0
GHCND:USC00411625	CHALK MOUNTAIN TX US	363	32.15	-97.91667	19820428	9999	9999	0	0	0
GHCND:USC00411625	CHALK MOUNTAIN TX US	363	32.15	-97.91667	19820429	9999	9999	213	0	0
GHCND:USC00411625	CHALK MOUNTAIN TX US	363	32.15	-97.91667	19820430	9999	9999	0	0	0
GHCND:USC00411625	CHALK MOUNTAIN TX US	363	32.15	-97.91667	19820501	9999	9999	221	0	0
GHCND:USC00411625	CHALK MOUNTAIN TX US	363	32.15	-97.91667	19820502	9999	9999	15	0	0
GHCND:USC00411625	CHALK MOUNTAIN TX US	363	32.15	-97.91667	19820503	9999	9999	0	0	0
GHCND:USC00411625	CHALK MOUNTAIN TX US	363	32.15	-97.91667	19820504	9999	9999	0	0	0
GHCND:USC00411625	CHALK MOUNTAIN TX US	363	32.15	-97.91667	19820505	9999	9999	0	0	0
GHCND:USC00411625	CHALK MOUNTAIN TX US	363	32.15	-97.91667	19820506	9999	9999	483	0	0
GHCND:USC00411625	CHALK MOUNTAIN TX US	363	32.15	-97.91667	19820507	9999	9999	0	0	0
GHCND:USC00411625	CHALK MOUNTAIN TX US	363	32.15	-97.91667	19820508	9999	9999	0	0	0
GHCND:USC00411625	CHALK MOUNTAIN TX US	363	32.15	-97.91667	19820509	9999	9999	0	0	0
GHCND:USC00411625	CHALK MOUNTAIN TX US	363	32.15	-97.91667	19820510	9999	9999	0	0	0
GHCND:USC00411625	CHALK MOUNTAIN TX US	363	32.15	-97.91667	19820511	9999	9999	0	0	0
GHCND:USC00411625	CHALK MOUNTAIN TX US	363	32.15	-97.91667	19820512	9999	9999	10	0	0
GHCND:USC00411625	CHALK MOUNTAIN TX US	363	32.15	-97.91667	19820513	9999	9999	213	0	0
GHCND:USC00411625	CHALK MOUNTAIN TX US	363	32.15	-97.91667	19820514	9999	9999	48	0	0
GHCND:USC00411625	CHALK MOUNTAIN TX US	363	32.15	-97.91667	19820515	9999	9999	0	0	0
GHCND:USC00411625	CHALK MOUNTAIN TX US	363	32.15	-97.91667	19820516	9999	9999	0	0	0
GHCND:USC00411625	CHALK MOUNTAIN TX US	363	32.15	-97.91667	19820517	9999	9999	66	0	0
GHCND:USC00411625	CHALK MOUNTAIN TX US	363	32.15	-97.91667	19820518	9999	9999	64	0	0
GHCND:USC00411625	CHALK MOUNTAIN TX US	363	32.15	-97.91667	19820519	9999	9999	38	0	0

STATION	STATION_NAME	ELEVATION	LATITUDE	LONGITUDE	DATE	DAPR	MDPR	PRCP	SNOW	SNWD
GHCND:USC00411625	CHALK MOUNTAIN TX US	363	32.15	-97.91667	19820520	9999	9999	0	0	0
GHCND:USC00411625	CHALK MOUNTAIN TX US	363	32.15	-97.91667	19820521	9999	9999	56	0	0
GHCND:USC00411625	CHALK MOUNTAIN TX US	363	32.15	-97.91667	19820522	9999	9999	51	0	0
GHCND:USC00411625	CHALK MOUNTAIN TX US	363	32.15	-97.91667	19820523	9999	9999	1118	0	0
GHCND:USC00411625	CHALK MOUNTAIN TX US	363	32.15	-97.91667	19820524	9999	9999	86	0	0
GHCND:USC00411625	CHALK MOUNTAIN TX US	363	32.15	-97.91667	19820525	9999	9999	135	0	0
GHCND:USC00411625	CHALK MOUNTAIN TX US	363	32.15	-97.91667	19820526	9999	9999	48	0	0
GHCND:USC00411625	CHALK MOUNTAIN TX US	363	32.15	-97.91667	19820527	9999	9999	0	0	0
GHCND:USC00411625	CHALK MOUNTAIN TX US	363	32.15	-97.91667	19820528	9999	9999	25	0	0
GHCND:USC00411625	CHALK MOUNTAIN TX US	363	32.15	-97.91667	19820529	9999	9999	170	0	0
GHCND:USC00411625	CHALK MOUNTAIN TX US	363	32.15	-97.91667	19820530	9999	9999	0	0	0
GHCND:USC00411625	CHALK MOUNTAIN TX US	363	32.15	-97.91667	19820531	9999	9999	0	0	0
GHCND:USC00411625	CHALK MOUNTAIN TX US	363	32.15	-97.91667	19820601	9999	9999	0	0	0
GHCND:USC00411625	CHALK MOUNTAIN TX US	363	32.15	-97.91667	19820602	9999	9999	0	0	0
GHCND:USC00411625	CHALK MOUNTAIN TX US	363	32.15	-97.91667	19820603	9999	9999	0	0	0
GHCND:USC00411625	CHALK MOUNTAIN TX US	363	32.15	-97.91667	19820604	9999	9999	0	0	0
GHCND:USC00411625	CHALK MOUNTAIN TX US	363	32.15	-97.91667	19820605	9999	9999	0	0	0
GHCND:USC00411625	CHALK MOUNTAIN TX US	363	32.15	-97.91667	19820606	9999	9999	0	0	0
GHCND:USC00411625	CHALK MOUNTAIN TX US	363	32.15	-97.91667	19820607	9999	9999	0	0	0
GHCND:USC00411625	CHALK MOUNTAIN TX US	363	32.15	-97.91667	19820608	9999	9999	0	0	0
GHCND:USC00411625	CHALK MOUNTAIN TX US	363	32.15	-97.91667	19820609	9999	9999	0	0	0
GHCND:USC00411625	CHALK MOUNTAIN TX US	363	32.15	-97.91667	19820610	9999	9999	0	0	0
GHCND:USC00411625	CHALK MOUNTAIN TX US	363	32.15	-97.91667	19820611	9999	9999	0	0	0
GHCND:USC00411625	CHALK MOUNTAIN TX US	363	32.15	-97.91667	19820612	9999	9999	254	0	0
GHCND:USC00411625	CHALK MOUNTAIN TX US	363	32.15	-97.91667	19820613	9999	9999	0	0	0
GHCND:USC00411625	CHALK MOUNTAIN TX US	363	32.15	-97.91667	19820614	9999	9999	0	0	0
GHCND:USC00411625	CHALK MOUNTAIN TX US	363	32.15	-97.91667	19820615	9999	9999	0	0	0
GHCND:USC00411625	CHALK MOUNTAIN TX US	363	32.15	-97.91667	19820616	9999	9999	191	0	0
GHCND:USC00411625	CHALK MOUNTAIN TX US	363	32.15	-97.91667	19820617	9999	9999	0	0	0
GHCND:USC00411625	CHALK MOUNTAIN TX US	363	32.15	-97.91667	19820618	9999	9999	267	0	0
GHCND:USC00411625	CHALK MOUNTAIN TX US	363	32.15	-97.91667	19820619	9999	9999	25	0	0
GHCND:USC00411625	CHALK MOUNTAIN TX US	363	32.15	-97.91667	19820620	9999	9999	30	0	0
GHCND:USC00411625	CHALK MOUNTAIN TX US	363	32.15	-97.91667	19820621	9999	9999	8	0	0
GHCND:USC00411625	CHALK MOUNTAIN TX US	363	32.15	-97.91667	19820622	9999	9999	10	0	0
GHCND:USC00411625	CHALK MOUNTAIN TX US	363	32.15	-97.91667	19820623	9999	9999	0	0	0
GHCND:USC00411625	CHALK MOUNTAIN TX US	363	32.15	-97.91667	19820624	9999	9999	330	0	0
GHCND:USC00411625	CHALK MOUNTAIN TX US	363	32.15	-97.91667	19820625	9999	9999	145	0	0
GHCND:USC00411625	CHALK MOUNTAIN TX US	363	32.15	-97.91667	19820626	9999	9999	0	0	0
GHCND:USC00411625	CHALK MOUNTAIN TX US	363	32.15	-97.91667	19820627	9999	9999	76	0	0
GHCND:USC00411625	CHALK MOUNTAIN TX US	363	32.15	-97.91667	19820628	9999	9999	20	0	0
GHCND:USC00411625	CHALK MOUNTAIN TX US	363	32.15	-97.91667	19820629	9999	9999	0	0	0
GHCND:USC00411625	CHALK MOUNTAIN TX US	363	32.15	-97.91667	19820630	9999	9999	0	0	0





STATION	STATION_NAME	ELEVATION	LATITUDE	LONGITUDE	DATE	DAPR	MDPR	PRCP	SNOW	SNWD
GHCND:USC00411625	CHALK MOUNTAIN TX US	363	32.15	-97.91667	19820923	9999	9999	0	0	0
GHCND:USC00411625	CHALK MOUNTAIN TX US	363	32.15	-97.91667	19820924	9999	9999	0	0	0
GHCND:USC00411625	CHALK MOUNTAIN TX US	363	32.15	-97.91667	19820925	9999	9999	0	0	0
GHCND:USC00411625	CHALK MOUNTAIN TX US	363	32.15	-97.91667	19820926	9999	9999	0	0	0
GHCND:USC00411625	CHALK MOUNTAIN TX US	363	32.15	-97.91667	19820927	9999	9999	0	0	0
GHCND:USC00411625	CHALK MOUNTAIN TX US	363	32.15	-97.91667	19820928	9999	9999	0	0	0
GHCND:USC00411625	CHALK MOUNTAIN TX US	363	32.15	-97.91667	19820929	9999	9999	0	0	0
GHCND:USC00411625	CHALK MOUNTAIN TX US	363	32.15	-97.91667	19820930	9999	9999	0	0	0
GHCND:USC00411625	CHALK MOUNTAIN TX US	363	32.15	-97.91667	19821001	9999	9999	0	0	0
GHCND:USC00411625	CHALK MOUNTAIN TX US	363	32.15	-97.91667	19821002	9999	9999	0	0	0
GHCND:USC00411625	CHALK MOUNTAIN TX US	363	32.15	-97.91667	19821003	9999	9999	0	0	0
GHCND:USC00411625	CHALK MOUNTAIN TX US	363	32.15	-97.91667	19821004	9999	9999	0	0	0
GHCND:USC00411625	CHALK MOUNTAIN TX US	363	32.15	-97.91667	19821005	9999	9999	0	0	0
GHCND:USC00411625	CHALK MOUNTAIN TX US	363	32.15	-97.91667	19821006	9999	9999	0	0	0
GHCND:USC00411625	CHALK MOUNTAIN TX US	363	32.15	-97.91667	19821007	9999	9999	0	0	0
GHCND:USC00411625	CHALK MOUNTAIN TX US	363	32.15	-97.91667	19821008	9999	9999	0	0	0
GHCND:USC00411625	CHALK MOUNTAIN TX US	363	32.15	-97.91667	19821009	9999	9999	254	0	0
GHCND:USC00411625	CHALK MOUNTAIN TX US	363	32.15	-97.91667	19821010	9999	9999	0	0	0
GHCND:USC00411625	CHALK MOUNTAIN TX US	363	32.15	-97.91667	19821011	9999	9999	0	0	0
GHCND:USC00411625	CHALK MOUNTAIN TX US	363	32.15	-97.91667	19821012	9999	9999	18	0	0
GHCND:USC00411625	CHALK MOUNTAIN TX US	363	32.15	-97.91667	19821013	9999	9999	229	0	0
GHCND:USC00411625	CHALK MOUNTAIN TX US	363	32.15	-97.91667	19821014	9999	9999	0	0	0
GHCND:USC00411625	CHALK MOUNTAIN TX US	363	32.15	-97.91667	19821015	9999	9999	0	0	0
GHCND:USC00411625	CHALK MOUNTAIN TX US	363	32.15	-97.91667	19821016	9999	9999	0	0	0
GHCND:USC00411625	CHALK MOUNTAIN TX US	363	32.15	-97.91667	19821017	9999	9999	0	0	0
GHCND:USC00411625	CHALK MOUNTAIN TX US	363	32.15	-97.91667	19821018	9999	9999	0	0	0
GHCND:USC00411625	CHALK MOUNTAIN TX US	363	32.15	-97.91667	19821019	9999	9999	0	0	0
GHCND:USC00411625	CHALK MOUNTAIN TX US	363	32.15	-97.91667	19821020	9999	9999	0	0	0
GHCND:USC00411625	CHALK MOUNTAIN TX US	363	32.15	-97.91667	19821021	9999	9999	66	0	0
GHCND:USC00411625	CHALK MOUNTAIN TX US	363	32.15	-97.91667	19821022	9999	9999	28	0	0
GHCND:USC00411625	CHALK MOUNTAIN TX US	363	32.15	-97.91667	19821023	9999	9999	0	0	0
GHCND:USC00411625	CHALK MOUNTAIN TX US	363	32.15	-97.91667	19821024	9999	9999	0	0	0
GHCND:USC00411625	CHALK MOUNTAIN TX US	363	32.15	-97.91667	19821025	9999	9999	0	0	0
GHCND:USC00411625	CHALK MOUNTAIN TX US	363	32.15	-97.91667	19821026	9999	9999	0	0	0
GHCND:USC00411625	CHALK MOUNTAIN TX US	363	32.15	-97.91667	19821027	9999	9999	0	0	0
GHCND:USC00411625	CHALK MOUNTAIN TX US	363	32.15	-97.91667	19821028	9999	9999	0	0	0
GHCND:USC00411625	CHALK MOUNTAIN TX US	363	32.15	-97.91667	19821029	9999	9999	0	0	0
GHCND:USC00411625	CHALK MOUNTAIN TX US	363	32.15	-97.91667	19821030	9999	9999	0	0	0
GHCND:USC00411625	CHALK MOUNTAIN TX US	363	32.15	-97.91667	19821031	9999	9999	0	0	0
GHCND:USC00411625	CHALK MOUNTAIN TX US	363	32.15	-97.91667	19821101	9999	9999	0	0	0
GHCND:USC00411625	CHALK MOUNTAIN TX US	363	32.15	-97.91667	19821102	9999	9999	318	0	0
GHCND:USC00411625	CHALK MOUNTAIN TX US	363	32.15	-97.91667	19821103	9999	9999	64	0	0



STATION	STATION_NAME	ELEVATION	LATITUDE	LONGITUDE	DATE	DAPR	MDPR	PRCP	SNOW	SNWD
GHCND:USC00411625	CHALK MOUNTAIN TX US	363	32.15	-97.91667	19821216	9999	9999	0	0	9999
GHCND:USC00411625	CHALK MOUNTAIN TX US	363	32.15	-97.91667	19821217	9999	9999	0	0	9999
GHCND:USC00411625	CHALK MOUNTAIN TX US	363	32.15	-97.91667	19821218	9999	9999	0	0	9999
GHCND:USC00411625	CHALK MOUNTAIN TX US	363	32.15	-97.91667	19821219	9999	9999	0	0	9999
GHCND:USC00411625	CHALK MOUNTAIN TX US	363	32.15	-97.91667	19821220	9999	9999	0	0	9999
GHCND:USC00411625	CHALK MOUNTAIN TX US	363	32.15	-97.91667	19821221	9999	9999	0	0	9999
GHCND:USC00411625	CHALK MOUNTAIN TX US	363	32.15	-97.91667	19821222	9999	9999	0	0	9999
GHCND:USC00411625	CHALK MOUNTAIN TX US	363	32.15	-97.91667	19821223	9999	9999	0	0	9999
GHCND:USC00411625	CHALK MOUNTAIN TX US	363	32.15	-97.91667	19821224	9999	9999	0	0	9999
GHCND:USC00411625	CHALK MOUNTAIN TX US	363	32.15	-97.91667	19821225	9999	9999	0	0	9999
GHCND:USC00411625	CHALK MOUNTAIN TX US	363	32.15	-97.91667	19821226	9999	9999	13	0	9999
GHCND:USC00411625	CHALK MOUNTAIN TX US	363	32.15	-97.91667	19821227	9999	9999	254	0	9999
GHCND:USC00411625	CHALK MOUNTAIN TX US	363	32.15	-97.91667	19821228	9999	9999	0	0	9999
GHCND:USC00411625	CHALK MOUNTAIN TX US	363	32.15	-97.91667	19821229	9999	9999	0	0	9999
GHCND:USC00411625	CHALK MOUNTAIN TX US	363	32.15	-97.91667	19821230	9999	9999	0	0	9999
GHCND:USC00411625	CHALK MOUNTAIN TX US	363	32.15	-97.91667	19821231	9999	9999	25	33	9999
GHCND:USC00411625	CHALK MOUNTAIN TX US	363	32.15	-97.91667	19830101	9999	9999	76	0	0
GHCND:USC00411625	CHALK MOUNTAIN TX US	363	32.15	-97.91667	19830102	9999	9999	30	0	0
GHCND:USC00411625	CHALK MOUNTAIN TX US	363	32.15	-97.91667	19830103	9999	9999	0	0	0
GHCND:USC00411625	CHALK MOUNTAIN TX US	363	32.15	-97.91667	19830104	9999	9999	0	0	0
GHCND:USC00411625	CHALK MOUNTAIN TX US	363	32.15	-97.91667	19830105	9999	9999	0	0	0
GHCND:USC00411625	CHALK MOUNTAIN TX US	363	32.15	-97.91667	19830106	9999	9999	0	0	0
GHCND:USC00411625	CHALK MOUNTAIN TX US	363	32.15	-97.91667	19830107	9999	9999	0	0	0
GHCND:USC00411625	CHALK MOUNTAIN TX US	363	32.15	-97.91667	19830108	9999	9999	5	0	0
GHCND:USC00411625	CHALK MOUNTAIN TX US	363	32.15	-97.91667	19830109	9999	9999	0	0	0
GHCND:USC00411625	CHALK MOUNTAIN TX US	363	32.15	-97.91667	19830110	9999	9999	0	0	0
GHCND:USC00411625	CHALK MOUNTAIN TX US	363	32.15	-97.91667	19830111	9999	9999	0	0	0
GHCND:USC00411625	CHALK MOUNTAIN TX US	363	32.15	-97.91667	19830112	9999	9999	0	0	0
GHCND:USC00411625	CHALK MOUNTAIN TX US	363	32.15	-97.91667	19830113	9999	9999	0	0	0
GHCND:USC00411625	CHALK MOUNTAIN TX US	363	32.15	-97.91667	19830114	9999	9999	0	0	0
GHCND:USC00411625	CHALK MOUNTAIN TX US	363	32.15	-97.91667	19830115	9999	9999	0	0	0
GHCND:USC00411625	CHALK MOUNTAIN TX US	363	32.15	-97.91667	19830116	9999	9999	0	0	0
GHCND:USC00411625	CHALK MOUNTAIN TX US	363	32.15	-97.91667	19830117	9999	9999	0	0	0
GHCND:USC00411625	CHALK MOUNTAIN TX US	363	32.15	-97.91667	19830118	9999	9999	18	0	0
GHCND:USC00411625	CHALK MOUNTAIN TX US	363	32.15	-97.91667	19830119	9999	9999	64	0	0
GHCND:USC00411625	CHALK MOUNTAIN TX US	363	32.15	-97.91667	19830120	9999	9999	13	0	0
GHCND:USC00411625	CHALK MOUNTAIN TX US	363	32.15	-97.91667	19830121	9999	9999	25	0	0
GHCND:USC00411625	CHALK MOUNTAIN TX US	363	32.15	-97.91667	19830122	9999	9999	56	0	0
GHCND:USC00411625	CHALK MOUNTAIN TX US	363	32.15	-97.91667	19830123	9999	9999	0	0	0
GHCND:USC00411625	CHALK MOUNTAIN TX US	363	32.15	-97.91667	19830124	9999	9999	0	0	0
GHCND:USC00411625	CHALK MOUNTAIN TX US	363	32.15	-97.91667	19830125	9999	9999	0	0	0
GHCND:USC00411625	CHALK MOUNTAIN TX US	363	32.15	-97.91667	19830126	9999	9999	0	0	0







STATION	STATION_NAME	ELEVATION	LATITUDE	LONGITUDE	DATE	DAPR	MDPR	PRCP	SNOW	SNWD
GHCND:USC00411625	CHALK MOUNTAIN TX US	363	32.15	-97.91667	19830421	9999	9999	0	0	0
GHCND:USC00411625	CHALK MOUNTAIN TX US	363	32.15	-97.91667	19830422	9999	9999	0	0	0
GHCND:USC00411625	CHALK MOUNTAIN TX US	363	32.15	-97.91667	19830423	9999	9999	132	0	0
GHCND:USC00411625	CHALK MOUNTAIN TX US	363	32.15	-97.91667	19830424	9999	9999	0	0	0
GHCND:USC00411625	CHALK MOUNTAIN TX US	363	32.15	-97.91667	19830425	9999	9999	0	0	0
GHCND:USC00411625	CHALK MOUNTAIN TX US	363	32.15	-97.91667	19830426	9999	9999	0	0	0
GHCND:USC00411625	CHALK MOUNTAIN TX US	363	32.15	-97.91667	19830427	9999	9999	0	0	0
GHCND:USC00411625	CHALK MOUNTAIN TX US	363	32.15	-97.91667	19830428	9999	9999	0	0	0
GHCND:USC00411625	CHALK MOUNTAIN TX US	363	32.15	-97.91667	19830429	9999	9999	0	0	0
GHCND:USC00411625	CHALK MOUNTAIN TX US	363	32.15	-97.91667	19830430	9999	9999	0	0	0
GHCND:USC00411625	CHALK MOUNTAIN TX US	363	32.15	-97.91667	19830501	9999	9999	0	0	0
GHCND:USC00411625	CHALK MOUNTAIN TX US	363	32.15	-97.91667	19830502	9999	9999	51	0	0
GHCND:USC00411625	CHALK MOUNTAIN TX US	363	32.15	-97.91667	19830503	9999	9999	284	0	0
GHCND:USC00411625	CHALK MOUNTAIN TX US	363	32.15	-97.91667	19830504	9999	9999	0	0	0
GHCND:USC00411625	CHALK MOUNTAIN TX US	363	32.15	-97.91667	19830505	9999	9999	0	0	0
GHCND:USC00411625	CHALK MOUNTAIN TX US	363	32.15	-97.91667	19830506	9999	9999	0	0	0
GHCND:USC00411625	CHALK MOUNTAIN TX US	363	32.15	-97.91667	19830507	9999	9999	0	0	0
GHCND:USC00411625	CHALK MOUNTAIN TX US	363	32.15	-97.91667	19830508	9999	9999	0	0	0
GHCND:USC00411625	CHALK MOUNTAIN TX US	363	32.15	-97.91667	19830509	9999	9999	0	0	0
GHCND:USC00411625	CHALK MOUNTAIN TX US	363	32.15	-97.91667	19830510	9999	9999	0	0	0
GHCND:USC00411625	CHALK MOUNTAIN TX US	363	32.15	-97.91667	19830511	9999	9999	109	0	0
GHCND:USC00411625	CHALK MOUNTAIN TX US	363	32.15	-97.91667	19830512	9999	9999	0	0	0
GHCND:USC00411625	CHALK MOUNTAIN TX US	363	32.15	-97.91667	19830513	9999	9999	0	0	0
GHCND:USC00411625	CHALK MOUNTAIN TX US	363	32.15	-97.91667	19830514	9999	9999	0	0	0
GHCND:USC00411625	CHALK MOUNTAIN TX US	363	32.15	-97.91667	19830515	9999	9999	216	0	0
GHCND:USC00411625	CHALK MOUNTAIN TX US	363	32.15	-97.91667	19830516	9999	9999	0	0	0
GHCND:USC00411625	CHALK MOUNTAIN TX US	363	32.15	-97.91667	19830517	9999	9999	0	0	0
GHCND:USC00411625	CHALK MOUNTAIN TX US	363	32.15	-97.91667	19830518	9999	9999	58	0	0
GHCND:USC00411625	CHALK MOUNTAIN TX US	363	32.15	-97.91667	19830519	9999	9999	0	0	0
GHCND:USC00411625	CHALK MOUNTAIN TX US	363	32.15	-97.91667	19830520	9999	9999	0	0	0
GHCND:USC00411625	CHALK MOUNTAIN TX US	363	32.15	-97.91667	19830521	9999	9999	122	0	0
GHCND:USC00411625	CHALK MOUNTAIN TX US	363	32.15	-97.91667	19830522	9999	9999	0	0	0
GHCND:USC00411625	CHALK MOUNTAIN TX US	363	32.15	-97.91667	19830523	9999	9999	419	0	0
GHCND:USC00411625	CHALK MOUNTAIN TX US	363	32.15	-97.91667	19830524	9999	9999	0	0	0
GHCND:USC00411625	CHALK MOUNTAIN TX US	363	32.15	-97.91667	19830525	9999	9999	0	0	0
GHCND:USC00411625	CHALK MOUNTAIN TX US	363	32.15	-97.91667	19830526	9999	9999	0	0	0
GHCND:USC00411625	CHALK MOUNTAIN TX US	363	32.15	-97.91667	19830527	9999	9999	0	0	0
GHCND:USC00411625	CHALK MOUNTAIN TX US	363	32.15	-97.91667	19830528	9999	9999	0	0	0
GHCND:USC00411625	CHALK MOUNTAIN TX US	363	32.15	-97.91667	19830529	9999	9999	0	0	0
GHCND:USC00411625	CHALK MOUNTAIN TX US	363	32.15	-97.91667	19830530	9999	9999	0	0	0
GHCND:USC00411625	CHALK MOUNTAIN TX US	363	32.15	-97.91667	19830531	9999	9999	483	0	0
GHCND:USC00411625	CHALK MOUNTAIN TX US	363	32.15	-97.91667	19830601	9999	9999	0	0	0



STATION	STATION_NAME	ELEVATION	LATITUDE	LONGITUDE	DATE	DAPR	MDPR	PRCP	SNOW	SNWD
GHCND:USC00411625	CHALK MOUNTAIN TX US	363	32.15	-97.91667	19830714	9999	9999	23	0	0
GHCND:USC00411625	CHALK MOUNTAIN TX US	363	32.15	-97.91667	19830715	9999	9999	20	0	0
GHCND:USC00411625	CHALK MOUNTAIN TX US	363	32.15	-97.91667	19830716	9999	9999	76	0	0
GHCND:USC00411625	CHALK MOUNTAIN TX US	363	32.15	-97.91667	19830717	9999	9999	0	0	0
GHCND:USC00411625	CHALK MOUNTAIN TX US	363	32.15	-97.91667	19830718	9999	9999	0	0	0
GHCND:USC00411625	CHALK MOUNTAIN TX US	363	32.15	-97.91667	19830719	9999	9999	0	0	0
GHCND:USC00411625	CHALK MOUNTAIN TX US	363	32.15	-97.91667	19830720	9999	9999	0	0	0
GHCND:USC00411625	CHALK MOUNTAIN TX US	363	32.15	-97.91667	19830721	9999	9999	0	0	0
GHCND:USC00411625	CHALK MOUNTAIN TX US	363	32.15	-97.91667	19830722	9999	9999	0	0	0
GHCND:USC00411625	CHALK MOUNTAIN TX US	363	32.15	-97.91667	19830723	9999	9999	0	0	0
GHCND:USC00411625	CHALK MOUNTAIN TX US	363	32.15	-97.91667	19830724	9999	9999	0	0	0
GHCND:USC00411625	CHALK MOUNTAIN TX US	363	32.15	-97.91667	19830725	9999	9999	0	0	0
GHCND:USC00411625	CHALK MOUNTAIN TX US	363	32.15	-97.91667	19830726	9999	9999	0	0	0
GHCND:USC00411625	CHALK MOUNTAIN TX US	363	32.15	-97.91667	19830727	9999	9999	0	0	0
GHCND:USC00411625	CHALK MOUNTAIN TX US	363	32.15	-97.91667	19830728	9999	9999	0	0	0
GHCND:USC00411625	CHALK MOUNTAIN TX US	363	32.15	-97.91667	19830729	9999	9999	0	0	0
GHCND:USC00411625	CHALK MOUNTAIN TX US	363	32.15	-97.91667	19830730	9999	9999	0	0	0
GHCND:USC00411625	CHALK MOUNTAIN TX US	363	32.15	-97.91667	19830731	9999	9999	0	0	0
GHCND:USC00411625	CHALK MOUNTAIN TX US	363	32.15	-97.91667	19830801	9999	9999	0	0	0
GHCND:USC00411625	CHALK MOUNTAIN TX US	363	32.15	-97.91667	19830802	9999	9999	0	0	0
GHCND:USC00411625	CHALK MOUNTAIN TX US	363	32.15	-97.91667	19830803	9999	9999	0	0	0
GHCND:USC00411625	CHALK MOUNTAIN TX US	363	32.15	-97.91667	19830804	9999	9999	0	0	0
GHCND:USC00411625	CHALK MOUNTAIN TX US	363	32.15	-97.91667	19830805	9999	9999	64	0	0
GHCND:USC00411625	CHALK MOUNTAIN TX US	363	32.15	-97.91667	19830806	9999	9999	0	0	0
GHCND:USC00411625	CHALK MOUNTAIN TX US	363	32.15	-97.91667	19830807	9999	9999	25	0	0
GHCND:USC00411625	CHALK MOUNTAIN TX US	363	32.15	-97.91667	19830808	9999	9999	30	0	0
GHCND:USC00411625	CHALK MOUNTAIN TX US	363	32.15	-97.91667	19830809	9999	9999	0	0	0
GHCND:USC00411625	CHALK MOUNTAIN TX US	363	32.15	-97.91667	19830810	9999	9999	0	0	0
GHCND:USC00411625	CHALK MOUNTAIN TX US	363	32.15	-97.91667	19830811	9999	9999	8	0	0
GHCND:USC00411625	CHALK MOUNTAIN TX US	363	32.15	-97.91667	19830812	9999	9999	25	0	0
GHCND:USC00411625	CHALK MOUNTAIN TX US	363	32.15	-97.91667	19830813	9999	9999	0	0	0
GHCND:USC00411625	CHALK MOUNTAIN TX US	363	32.15	-97.91667	19830814	9999	9999	0	0	0
GHCND:USC00411625	CHALK MOUNTAIN TX US	363	32.15	-97.91667	19830815	9999	9999	0	0	0
GHCND:USC00411625	CHALK MOUNTAIN TX US	363	32.15	-97.91667	19830816	9999	9999	0	0	0
GHCND:USC00411625	CHALK MOUNTAIN TX US	363	32.15	-97.91667	19830817	9999	9999	0	0	0
GHCND:USC00411625	CHALK MOUNTAIN TX US	363	32.15	-97.91667	19830818	9999	9999	0	0	0
GHCND:USC00411625	CHALK MOUNTAIN TX US	363	32.15	-97.91667	19830819	9999	9999	305	0	0
GHCND:USC00411625	CHALK MOUNTAIN TX US	363	32.15	-97.91667	19830820	9999	9999	5	0	0
GHCND:USC00411625	CHALK MOUNTAIN TX US	363	32.15	-97.91667	19830821	9999	9999	0	0	0
GHCND:USC00411625	CHALK MOUNTAIN TX US	363	32.15	-97.91667	19830822	9999	9999	0	0	0
GHCND:USC00411625	CHALK MOUNTAIN TX US	363	32.15	-97.91667	19830823	9999	9999	0	0	0
GHCND:USC00411625	CHALK MOUNTAIN TX US	363	32.15	-97.91667	19830824	9999	9999	0	0	0



STATION	STATION_NAME	ELEVATION	LATITUDE	LONGITUDE	DATE	DAPR	MDPR	PRCP	SNOW	SNWD
GHCND:USC00411625	CHALK MOUNTAIN TX US	363	32.15	-97.91667	19831006	9999	9999	0	0	0
GHCND:USC00411625	CHALK MOUNTAIN TX US	363	32.15	-97.91667	19831007	9999	9999	323	0	0
GHCND:USC00411625	CHALK MOUNTAIN TX US	363	32.15	-97.91667	19831008	9999	9999	43	0	0
GHCND:USC00411625	CHALK MOUNTAIN TX US	363	32.15	-97.91667	19831009	9999	9999	102	0	0
GHCND:USC00411625	CHALK MOUNTAIN TX US	363	32.15	-97.91667	19831010	9999	9999	0	0	0
GHCND:USC00411625	CHALK MOUNTAIN TX US	363	32.15	-97.91667	19831011	9999	9999	0	0	0
GHCND:USC00411625	CHALK MOUNTAIN TX US	363	32.15	-97.91667	19831012	9999	9999	46	0	0
GHCND:USC00411625	CHALK MOUNTAIN TX US	363	32.15	-97.91667	19831013	9999	9999	0	0	0
GHCND:USC00411625	CHALK MOUNTAIN TX US	363	32.15	-97.91667	19831014	9999	9999	0	0	0
GHCND:USC00411625	CHALK MOUNTAIN TX US	363	32.15	-97.91667	19831015	9999	9999	0	0	0
GHCND:USC00411625	CHALK MOUNTAIN TX US	363	32.15	-97.91667	19831016	9999	9999	0	0	0
GHCND:USC00411625	CHALK MOUNTAIN TX US	363	32.15	-97.91667	19831017	9999	9999	0	0	0
GHCND:USC00411625	CHALK MOUNTAIN TX US	363	32.15	-97.91667	19831018	9999	9999	0	0	0
GHCND:USC00411625	CHALK MOUNTAIN TX US	363	32.15	-97.91667	19831019	9999	9999	0	0	0
GHCND:USC00411625	CHALK MOUNTAIN TX US	363	32.15	-97.91667	19831020	9999	9999	25	0	0
GHCND:USC00411625	CHALK MOUNTAIN TX US	363	32.15	-97.91667	19831021	9999	9999	25	0	0
GHCND:USC00411625	CHALK MOUNTAIN TX US	363	32.15	-97.91667	19831022	9999	9999	0	0	0
GHCND:USC00411625	CHALK MOUNTAIN TX US	363	32.15	-97.91667	19831023	9999	9999	0	0	0
GHCND:USC00411625	CHALK MOUNTAIN TX US	363	32.15	-97.91667	19831024	9999	9999	0	0	0
GHCND:USC00411625	CHALK MOUNTAIN TX US	363	32.15	-97.91667	19831025	9999	9999	0	0	0
GHCND:USC00411625	CHALK MOUNTAIN TX US	363	32.15	-97.91667	19831026	9999	9999	0	0	0
GHCND:USC00411625	CHALK MOUNTAIN TX US	363	32.15	-97.91667	19831027	9999	9999	0	0	0
GHCND:USC00411625	CHALK MOUNTAIN TX US	363	32.15	-97.91667	19831028	9999	9999	0	0	0
GHCND:USC00411625	CHALK MOUNTAIN TX US	363	32.15	-97.91667	19831029	9999	9999	0	0	0
GHCND:USC00411625	CHALK MOUNTAIN TX US	363	32.15	-97.91667	19831030	9999	9999	0	0	0
GHCND:USC00411625	CHALK MOUNTAIN TX US	363	32.15	-97.91667	19831031	9999	9999	0	0	0
GHCND:USC00411625	CHALK MOUNTAIN TX US	363	32.15	-97.91667	19831101	9999	9999	0	0	0
GHCND:USC00411625	CHALK MOUNTAIN TX US	363	32.15	-97.91667	19831102	9999	9999	0	0	0
GHCND:USC00411625	CHALK MOUNTAIN TX US	363	32.15	-97.91667	19831103	9999	9999	0	0	0
GHCND:USC00411625	CHALK MOUNTAIN TX US	363	32.15	-97.91667	19831104	9999	9999	0	0	0
GHCND:USC00411625	CHALK MOUNTAIN TX US	363	32.15	-97.91667	19831105	9999	9999	0	0	0
GHCND:USC00411625	CHALK MOUNTAIN TX US	363	32.15	-97.91667	19831106	9999	9999	36	0	0
GHCND:USC00411625	CHALK MOUNTAIN TX US	363	32.15	-97.91667	19831107	9999	9999	38	0	0
GHCND:USC00411625	CHALK MOUNTAIN TX US	363	32.15	-97.91667	19831108	9999	9999	0	0	0
GHCND:USC00411625	CHALK MOUNTAIN TX US	363	32.15	-97.91667	19831109	9999	9999	0	0	0
GHCND:USC00411625	CHALK MOUNTAIN TX US	363	32.15	-97.91667	19831110	9999	9999	0	0	0
GHCND:USC00411625	CHALK MOUNTAIN TX US	363	32.15	-97.91667	19831111	9999	9999	0	0	0
GHCND:USC00411625	CHALK MOUNTAIN TX US	363	32.15	-97.91667	19831112	9999	9999	0	0	0
GHCND:USC00411625	CHALK MOUNTAIN TX US	363	32.15	-97.91667	19831113	9999	9999	0	0	0
GHCND:USC00411625	CHALK MOUNTAIN TX US	363	32.15	-97.91667	19831114	9999	9999	0	0	0
GHCND:USC00411625	CHALK MOUNTAIN TX US	363	32.15	-97.91667	19831115	9999	9999	0	0	0
GHCND:USC00411625	CHALK MOUNTAIN TX US	363	32.15	-97.91667	19831116	9999	9999	0	0	0

STATION	STATION_NAME	ELEVATION	LATITUDE	LONGITUDE	DATE	DAPR	MDPR	PRCP	SNOW	SNWD
GHCND:USC00411625	CHALK MOUNTAIN TX US	363	32.15	-97.91667	19831117	9999	9999	0	0	0
GHCND:USC00411625	CHALK MOUNTAIN TX US	363	32.15	-97.91667	19831118	9999	9999	0	0	0
GHCND:USC00411625	CHALK MOUNTAIN TX US	363	32.15	-97.91667	19831119	9999	9999	18	0	0
GHCND:USC00411625	CHALK MOUNTAIN TX US	363	32.15	-97.91667	19831120	9999	9999	0	0	0
GHCND:USC00411625	CHALK MOUNTAIN TX US	363	32.15	-97.91667	19831121	9999	9999	0	0	0
GHCND:USC00411625	CHALK MOUNTAIN TX US	363	32.15	-97.91667	19831122	9999	9999	0	0	0
GHCND:USC00411625	CHALK MOUNTAIN TX US	363	32.15	-97.91667	19831123	9999	9999	86	0	0
GHCND:USC00411625	CHALK MOUNTAIN TX US	363	32.15	-97.91667	19831124	9999	9999	0	0	0
GHCND:USC00411625	CHALK MOUNTAIN TX US	363	32.15	-97.91667	19831125	9999	9999	0	0	0
GHCND:USC00411625	CHALK MOUNTAIN TX US	363	32.15	-97.91667	19831126	9999	9999	0	0	0
GHCND:USC00411625	CHALK MOUNTAIN TX US	363	32.15	-97.91667	19831127	9999	9999	97	0	0
GHCND:USC00411625	CHALK MOUNTAIN TX US	363	32.15	-97.91667	19831128	9999	9999	0	0	0
GHCND:USC00411625	CHALK MOUNTAIN TX US	363	32.15	-97.91667	19831129	9999	9999	0	0	0
GHCND:USC00411625	CHALK MOUNTAIN TX US	363	32.15	-97.91667	19831130	9999	9999	0	0	0
GHCND:USC00411625	CHALK MOUNTAIN TX US	363	32.15	-97.91667	19831201	9999	9999	0	0	0
GHCND:USC00411625	CHALK MOUNTAIN TX US	363	32.15	-97.91667	19831202	9999	9999	0	0	0
GHCND:USC00411625	CHALK MOUNTAIN TX US	363	32.15	-97.91667	19831203	9999	9999	71	0	0
GHCND:USC00411625	CHALK MOUNTAIN TX US	363	32.15	-97.91667	19831204	9999	9999	0	0	0
GHCND:USC00411625	CHALK MOUNTAIN TX US	363	32.15	-97.91667	19831205	9999	9999	0	0	0
GHCND:USC00411625	CHALK MOUNTAIN TX US	363	32.15	-97.91667	19831206	9999	9999	0	0	0
GHCND:USC00411625	CHALK MOUNTAIN TX US	363	32.15	-97.91667	19831207	9999	9999	0	0	0
GHCND:USC00411625	CHALK MOUNTAIN TX US	363	32.15	-97.91667	19831208	9999	9999	0	0	0
GHCND:USC00411625	CHALK MOUNTAIN TX US	363	32.15	-97.91667	19831209	9999	9999	0	0	0
GHCND:USC00411625	CHALK MOUNTAIN TX US	363	32.15	-97.91667	19831210	9999	9999	0	0	0
GHCND:USC00411625	CHALK MOUNTAIN TX US	363	32.15	-97.91667	19831211	9999	9999	0	0	0
GHCND:USC00411625	CHALK MOUNTAIN TX US	363	32.15	-97.91667	19831212	9999	9999	0	0	0
GHCND:USC00411625	CHALK MOUNTAIN TX US	363	32.15	-97.91667	19831213	9999	9999	0	0	0
GHCND:USC00411625	CHALK MOUNTAIN TX US	363	32.15	-97.91667	19831214	9999	9999	0	0	0
GHCND:USC00411625	CHALK MOUNTAIN TX US	363	32.15	-97.91667	19831215	9999	9999	0	0	0
GHCND:USC00411625	CHALK MOUNTAIN TX US	363	32.15	-97.91667	19831216	9999	9999	157	102	102
GHCND:USC00411625	CHALK MOUNTAIN TX US	363	32.15	-97.91667	19831217	9999	9999	0	0	76
GHCND:USC00411625	CHALK MOUNTAIN TX US	363	32.15	-97.91667	19831218	9999	9999	0	0	25
GHCND:USC00411625	CHALK MOUNTAIN TX US	363	32.15	-97.91667	19831219	9999	9999	0	0	25
GHCND:USC00411625	CHALK MOUNTAIN TX US	363	32.15	-97.91667	19831220	9999	9999	0	0	0
GHCND:USC00411625	CHALK MOUNTAIN TX US	363	32.15	-97.91667	19831221	9999	9999	30	0	0
GHCND:USC00411625	CHALK MOUNTAIN TX US	363	32.15	-97.91667	19831222	9999	9999	0	0	0
GHCND:USC00411625	CHALK MOUNTAIN TX US	363	32.15	-97.91667	19831223	9999	9999	0	0	0
GHCND:USC00411625	CHALK MOUNTAIN TX US	363	32.15	-97.91667	19831224	9999	9999	0	0	0
GHCND:USC00411625	CHALK MOUNTAIN TX US	363	32.15	-97.91667	19831225	9999	9999	0	0	0
GHCND:USC00411625	CHALK MOUNTAIN TX US	363	32.15	-97.91667	19831226	9999	9999	0	0	0
GHCND:USC00411625	CHALK MOUNTAIN TX US	363	32.15	-97.91667	19831227	9999	9999	0	0	0
GHCND:USC00411625	CHALK MOUNTAIN TX US	363	32.15	-97.91667	19831228	9999	9999	0	0	0





STATION	STATION_NAME	ELEVATION	LATITUDE	LONGITUDE	DATE	DAPR	MDPR	PRCP	SNOW	SNWD
GHCND:USC00411625	CHALK MOUNTAIN TX US	363	32.15	-97.91667	19840209	9999	9999	18	0	9999
GHCND:USC00411625	CHALK MOUNTAIN TX US	363	32.15	-97.91667	19840210	9999	9999	0	0	9999
GHCND:USC00411625	CHALK MOUNTAIN TX US	363	32.15	-97.91667	19840211	9999	9999	0	0	9999
GHCND:USC00411625	CHALK MOUNTAIN TX US	363	32.15	-97.91667	19840212	9999	9999	3	0	9999
GHCND:USC00411625	CHALK MOUNTAIN TX US	363	32.15	-97.91667	19840213	9999	9999	0	0	9999
GHCND:USC00411625	CHALK MOUNTAIN TX US	363	32.15	-97.91667	19840214	9999	9999	0	0	9999
GHCND:USC00411625	CHALK MOUNTAIN TX US	363	32.15	-97.91667	19840215	9999	9999	0	0	9999
GHCND:USC00411625	CHALK MOUNTAIN TX US	363	32.15	-97.91667	19840216	9999	9999	0	0	9999
GHCND:USC00411625	CHALK MOUNTAIN TX US	363	32.15	-97.91667	19840217	9999	9999	0	0	9999
GHCND:USC00411625	CHALK MOUNTAIN TX US	363	32.15	-97.91667	19840218	9999	9999	56	0	9999
GHCND:USC00411625	CHALK MOUNTAIN TX US	363	32.15	-97.91667	19840219	9999	9999	0	0	9999
GHCND:USC00411625	CHALK MOUNTAIN TX US	363	32.15	-97.91667	19840220	9999	9999	0	0	9999
GHCND:USC00411625	CHALK MOUNTAIN TX US	363	32.15	-97.91667	19840221	9999	9999	51	0	9999
GHCND:USC00411625	CHALK MOUNTAIN TX US	363	32.15	-97.91667	19840222	9999	9999	0	0	9999
GHCND:USC00411625	CHALK MOUNTAIN TX US	363	32.15	-97.91667	19840223	9999	9999	0	0	9999
GHCND:USC00411625	CHALK MOUNTAIN TX US	363	32.15	-97.91667	19840224	9999	9999	0	0	9999
GHCND:USC00411625	CHALK MOUNTAIN TX US	363	32.15	-97.91667	19840225	9999	9999	0	0	9999
GHCND:USC00411625	CHALK MOUNTAIN TX US	363	32.15	-97.91667	19840226	9999	9999	221	0	9999
GHCND:USC00411625	CHALK MOUNTAIN TX US	363	32.15	-97.91667	19840227	9999	9999	0	0	9999
GHCND:USC00411625	CHALK MOUNTAIN TX US	363	32.15	-97.91667	19840228	9999	9999	0	0	9999
GHCND:USC00411625	CHALK MOUNTAIN TX US	363	32.15	-97.91667	19840229	9999	9999	0	0	9999
GHCND:USC00411625	CHALK MOUNTAIN TX US	363	32.15	-97.91667	19840301	9999	9999	0	0	9999
GHCND:USC00411625	CHALK MOUNTAIN TX US	363	32.15	-97.91667	19840302	9999	9999	0	0	9999
GHCND:USC00411625	CHALK MOUNTAIN TX US	363	32.15	-97.91667	19840303	9999	9999	0	0	9999
GHCND:USC00411625	CHALK MOUNTAIN TX US	363	32.15	-97.91667	19840304	9999	9999	0	0	9999
GHCND:USC00411625	CHALK MOUNTAIN TX US	363	32.15	-97.91667	19840305	9999	9999	25	0	9999
GHCND:USC00411625	CHALK MOUNTAIN TX US	363	32.15	-97.91667	19840306	9999	9999	0	0	9999
GHCND:USC00411625	CHALK MOUNTAIN TX US	363	32.15	-97.91667	19840307	9999	9999	0	0	9999
GHCND:USC00411625	CHALK MOUNTAIN TX US	363	32.15	-97.91667	19840308	9999	9999	0	0	9999
GHCND:USC00411625	CHALK MOUNTAIN TX US	363	32.15	-97.91667	19840309	9999	9999	0	0	9999
GHCND:USC00411625	CHALK MOUNTAIN TX US	363	32.15	-97.91667	19840310	9999	9999	25	0	9999
GHCND:USC00411625	CHALK MOUNTAIN TX US	363	32.15	-97.91667	19840311	9999	9999	41	0	9999
GHCND:USC00411625	CHALK MOUNTAIN TX US	363	32.15	-97.91667	19840312	9999	9999	445	0	9999
GHCND:USC00411625	CHALK MOUNTAIN TX US	363	32.15	-97.91667	19840313	9999	9999	0	0	9999
GHCND:USC00411625	CHALK MOUNTAIN TX US	363	32.15	-97.91667	19840314	9999	9999	0	0	9999
GHCND:USC00411625	CHALK MOUNTAIN TX US	363	32.15	-97.91667	19840315	9999	9999	0	0	9999
GHCND:USC00411625	CHALK MOUNTAIN TX US	363	32.15	-97.91667	19840316	9999	9999	0	0	9999
GHCND:USC00411625	CHALK MOUNTAIN TX US	363	32.15	-97.91667	19840317	9999	9999	0	0	9999
GHCND:USC00411625	CHALK MOUNTAIN TX US	363	32.15	-97.91667	19840318	9999	9999	0	0	9999
GHCND:USC00411625	CHALK MOUNTAIN TX US	363	32.15	-97.91667	19840319	9999	9999	0	0	9999
GHCND:USC00411625	CHALK MOUNTAIN TX US	363	32.15	-97.91667	19840320	9999	9999	0	0	9999
GHCND:USC00411625	CHALK MOUNTAIN TX US	363	32.15	-97.91667	19840321	9999	9999	0	0	9999









STATION	STATION_NAME	ELEVATION	LATITUDE	LONGITUDE	DATE	DAPR	MDPR	PRCP	SNOW	SNWD
GHCND:USC00411625	CHALK MOUNTAIN TX US	363	32.15	-97.91667	19840906	9999	9999	0	0	0
GHCND:USC00411625	CHALK MOUNTAIN TX US	363	32.15	-97.91667	19840907	9999	9999	0	0	0
GHCND:USC00411625	CHALK MOUNTAIN TX US	363	32.15	-97.91667	19840908	9999	9999	0	0	0
GHCND:USC00411625	CHALK MOUNTAIN TX US	363	32.15	-97.91667	19840909	9999	9999	0	0	0
GHCND:USC00411625	CHALK MOUNTAIN TX US	363	32.15	-97.91667	19840910	9999	9999	0	0	0
GHCND:USC00411625	CHALK MOUNTAIN TX US	363	32.15	-97.91667	19840911	9999	9999	0	0	0
GHCND:USC00411625	CHALK MOUNTAIN TX US	363	32.15	-97.91667	19840912	9999	9999	0	0	0
GHCND:USC00411625	CHALK MOUNTAIN TX US	363	32.15	-97.91667	19840913	9999	9999	0	0	0
GHCND:USC00411625	CHALK MOUNTAIN TX US	363	32.15	-97.91667	19840914	9999	9999	0	0	0
GHCND:USC00411625	CHALK MOUNTAIN TX US	363	32.15	-97.91667	19840915	9999	9999	0	0	0
GHCND:USC00411625	CHALK MOUNTAIN TX US	363	32.15	-97.91667	19840916	9999	9999	0	0	0
GHCND:USC00411625	CHALK MOUNTAIN TX US	363	32.15	-97.91667	19840917	9999	9999	0	0	0
GHCND:USC00411625	CHALK MOUNTAIN TX US	363	32.15	-97.91667	19840918	9999	9999	0	0	0
GHCND:USC00411625	CHALK MOUNTAIN TX US	363	32.15	-97.91667	19840919	9999	9999	0	0	0
GHCND:USC00411625	CHALK MOUNTAIN TX US	363	32.15	-97.91667	19840920	9999	9999	0	0	0
GHCND:USC00411625	CHALK MOUNTAIN TX US	363	32.15	-97.91667	19840921	9999	9999	33	0	0
GHCND:USC00411625	CHALK MOUNTAIN TX US	363	32.15	-97.91667	19840922	9999	9999	13	0	0
GHCND:USC00411625	CHALK MOUNTAIN TX US	363	32.15	-97.91667	19840923	9999	9999	0	0	0
GHCND:USC00411625	CHALK MOUNTAIN TX US	363	32.15	-97.91667	19840924	9999	9999	0	0	0
GHCND:USC00411625	CHALK MOUNTAIN TX US	363	32.15	-97.91667	19840925	9999	9999	0	0	0
GHCND:USC00411625	CHALK MOUNTAIN TX US	363	32.15	-97.91667	19840926	9999	9999	0	0	0
GHCND:USC00411625	CHALK MOUNTAIN TX US	363	32.15	-97.91667	19840927	9999	9999	0	0	0
GHCND:USC00411625	CHALK MOUNTAIN TX US	363	32.15	-97.91667	19840928	9999	9999	94	0	0
GHCND:USC00411625	CHALK MOUNTAIN TX US	363	32.15	-97.91667	19840929	9999	9999	41	0	0
GHCND:USC00411625	CHALK MOUNTAIN TX US	363	32.15	-97.91667	19840930	9999	9999	0	0	0
GHCND:USC00411625	CHALK MOUNTAIN TX US	363	32.15	-97.91667	19841001	9999	9999	0	0	0
GHCND:USC00411625	CHALK MOUNTAIN TX US	363	32.15	-97.91667	19841002	9999	9999	0	0	0
GHCND:USC00411625	CHALK MOUNTAIN TX US	363	32.15	-97.91667	19841003	9999	9999	0	0	0
GHCND:USC00411625	CHALK MOUNTAIN TX US	363	32.15	-97.91667	19841004	9999	9999	0	0	0
GHCND:USC00411625	CHALK MOUNTAIN TX US	363	32.15	-97.91667	19841005	9999	9999	18	0	0
GHCND:USC00411625	CHALK MOUNTAIN TX US	363	32.15	-97.91667	19841006	9999	9999	15	0	0
GHCND:USC00411625	CHALK MOUNTAIN TX US	363	32.15	-97.91667	19841007	9999	9999	305	0	0
GHCND:USC00411625	CHALK MOUNTAIN TX US	363	32.15	-97.91667	19841008	9999	9999	0	0	0
GHCND:USC00411625	CHALK MOUNTAIN TX US	363	32.15	-97.91667	19841009	9999	9999	0	0	0
GHCND:USC00411625	CHALK MOUNTAIN TX US	363	32.15	-97.91667	19841010	9999	9999	8	0	0
GHCND:USC00411625	CHALK MOUNTAIN TX US	363	32.15	-97.91667	19841011	9999	9999	0	0	0
GHCND:USC00411625	CHALK MOUNTAIN TX US	363	32.15	-97.91667	19841012	9999	9999	51	0	0
GHCND:USC00411625	CHALK MOUNTAIN TX US	363	32.15	-97.91667	19841013	9999	9999	0	0	0
GHCND:USC00411625	CHALK MOUNTAIN TX US	363	32.15	-97.91667	19841014	9999	9999	127	0	0
GHCND:USC00411625	CHALK MOUNTAIN TX US	363	32.15	-97.91667	19841015	9999	9999	0	0	0
GHCND:USC00411625	CHALK MOUNTAIN TX US	363	32.15	-97.91667	19841016	9999	9999	0	0	0
GHCND:USC00411625	CHALK MOUNTAIN TX US	363	32.15	-97.91667	19841017	9999	9999	0	0	0

STATION	STATION_NAME	ELEVATION	LATITUDE	LONGITUDE	DATE	DAPR	MDPR	PRCP	SNOW	SNWD
GHCND:USC00411625	CHALK MOUNTAIN TX US	363	32.15	-97.91667	19841018	9999	9999	0	0	0
GHCND:USC00411625	CHALK MOUNTAIN TX US	363	32.15	-97.91667	19841019	9999	9999	15	0	0
GHCND:USC00411625	CHALK MOUNTAIN TX US	363	32.15	-97.91667	19841020	9999	9999	0	0	0
GHCND:USC00411625	CHALK MOUNTAIN TX US	363	32.15	-97.91667	19841021	9999	9999	185	0	0
GHCND:USC00411625	CHALK MOUNTAIN TX US	363	32.15	-97.91667	19841022	9999	9999	3	0	0
GHCND:USC00411625	CHALK MOUNTAIN TX US	363	32.15	-97.91667	19841023	9999	9999	94	0	0
GHCND:USC00411625	CHALK MOUNTAIN TX US	363	32.15	-97.91667	19841024	9999	9999	18	0	0
GHCND:USC00411625	CHALK MOUNTAIN TX US	363	32.15	-97.91667	19841025	9999	9999	185	0	0
GHCND:USC00411625	CHALK MOUNTAIN TX US	363	32.15	-97.91667	19841026	9999	9999	178	0	0
GHCND:USC00411625	CHALK MOUNTAIN TX US	363	32.15	-97.91667	19841027	9999	9999	51	0	0
GHCND:USC00411625	CHALK MOUNTAIN TX US	363	32.15	-97.91667	19841028	9999	9999	76	0	0
GHCND:USC00411625	CHALK MOUNTAIN TX US	363	32.15	-97.91667	19841029	9999	9999	43	0	0
GHCND:USC00411625	CHALK MOUNTAIN TX US	363	32.15	-97.91667	19841030	9999	9999	0	0	0
GHCND:USC00411625	CHALK MOUNTAIN TX US	363	32.15	-97.91667	19841031	9999	9999	0	0	0
GHCND:USC00411625	CHALK MOUNTAIN TX US	363	32.15	-97.91667	19841101	9999	9999	30	0	0
GHCND:USC00411625	CHALK MOUNTAIN TX US	363	32.15	-97.91667	19841102	9999	9999	69	0	0
GHCND:USC00411625	CHALK MOUNTAIN TX US	363	32.15	-97.91667	19841103	9999	9999	0	0	0
GHCND:USC00411625	CHALK MOUNTAIN TX US	363	32.15	-97.91667	19841104	9999	9999	0	0	0
GHCND:USC00411625	CHALK MOUNTAIN TX US	363	32.15	-97.91667	19841105	9999	9999	0	0	0
GHCND:USC00411625	CHALK MOUNTAIN TX US	363	32.15	-97.91667	19841106	9999	9999	0	0	0
GHCND:USC00411625	CHALK MOUNTAIN TX US	363	32.15	-97.91667	19841107	9999	9999	0	0	0
GHCND:USC00411625	CHALK MOUNTAIN TX US	363	32.15	-97.91667	19841108	9999	9999	0	0	0
GHCND:USC00411625	CHALK MOUNTAIN TX US	363	32.15	-97.91667	19841109	9999	9999	0	0	0
GHCND:USC00411625	CHALK MOUNTAIN TX US	363	32.15	-97.91667	19841110	9999	9999	0	0	0
GHCND:USC00411625	CHALK MOUNTAIN TX US	363	32.15	-97.91667	19841111	9999	9999	0	0	0
GHCND:USC00411625	CHALK MOUNTAIN TX US	363	32.15	-97.91667	19841112	9999	9999	0	0	0
GHCND:USC00411625	CHALK MOUNTAIN TX US	363	32.15	-97.91667	19841113	9999	9999	0	0	0
GHCND:USC00411625	CHALK MOUNTAIN TX US	363	32.15	-97.91667	19841114	9999	9999	0	0	0
GHCND:USC00411625	CHALK MOUNTAIN TX US	363	32.15	-97.91667	19841115	9999	9999	0	0	0
GHCND:USC00411625	CHALK MOUNTAIN TX US	363	32.15	-97.91667	19841116	9999	9999	0	0	0
GHCND:USC00411625	CHALK MOUNTAIN TX US	363	32.15	-97.91667	19841117	9999	9999	0	0	0
GHCND:USC00411625	CHALK MOUNTAIN TX US	363	32.15	-97.91667	19841118	9999	9999	229	0	0
GHCND:USC00411625	CHALK MOUNTAIN TX US	363	32.15	-97.91667	19841119	9999	9999	0	0	0
GHCND:USC00411625	CHALK MOUNTAIN TX US	363	32.15	-97.91667	19841120	9999	9999	0	0	0
GHCND:USC00411625	CHALK MOUNTAIN TX US	363	32.15	-97.91667	19841121	9999	9999	0	0	0
GHCND:USC00411625	CHALK MOUNTAIN TX US	363	32.15	-97.91667	19841122	9999	9999	0	0	0
GHCND:USC00411625	CHALK MOUNTAIN TX US	363	32.15	-97.91667	19841123	9999	9999	0	0	0
GHCND:USC00411625	CHALK MOUNTAIN TX US	363	32.15	-97.91667	19841124	9999	9999	0	0	0
GHCND:USC00411625	CHALK MOUNTAIN TX US	363	32.15	-97.91667	19841125	9999	9999	142	0	0
GHCND:USC00411625	CHALK MOUNTAIN TX US	363	32.15	-97.91667	19841126	9999	9999	0	0	0
GHCND:USC00411625	CHALK MOUNTAIN TX US	363	32.15	-97.91667	19841127	9999	9999	10	0	0
GHCND:USC00411625	CHALK MOUNTAIN TX US	363	32.15	-97.91667	19841128	9999	9999	0	0	0

STATION	STATION_NAME	ELEVATION	LATITUDE	LONGITUDE	DATE	DAPR	MDPR	PRCP	SNOW	SNWD
GHCND:USC00411625	CHALK MOUNTAIN TX US	363	32.15	-97.91667	19841129	9999	9999	0	0	0
GHCND:USC00411625	CHALK MOUNTAIN TX US	363	32.15	-97.91667	19841130	9999	9999	0	0	0
GHCND:USC00411625	CHALK MOUNTAIN TX US	363	32.15	-97.91667	19841201	9999	9999	0	0	0
GHCND:USC00411625	CHALK MOUNTAIN TX US	363	32.15	-97.91667	19841202	9999	9999	0	0	0
GHCND:USC00411625	CHALK MOUNTAIN TX US	363	32.15	-97.91667	19841203	9999	9999	0	0	0
GHCND:USC00411625	CHALK MOUNTAIN TX US	363	32.15	-97.91667	19841204	9999	9999	15	0	0
GHCND:USC00411625	CHALK MOUNTAIN TX US	363	32.15	-97.91667	19841205	9999	9999	203	0	0
GHCND:USC00411625	CHALK MOUNTAIN TX US	363	32.15	-97.91667	19841206	9999	9999	0	0	0
GHCND:USC00411625	CHALK MOUNTAIN TX US	363	32.15	-97.91667	19841207	9999	9999	0	0	0
GHCND:USC00411625	CHALK MOUNTAIN TX US	363	32.15	-97.91667	19841208	9999	9999	0	0	0
GHCND:USC00411625	CHALK MOUNTAIN TX US	363	32.15	-97.91667	19841209	9999	9999	0	0	0
GHCND:USC00411625	CHALK MOUNTAIN TX US	363	32.15	-97.91667	19841210	9999	9999	0	0	0
GHCND:USC00411625	CHALK MOUNTAIN TX US	363	32.15	-97.91667	19841211	9999	9999	0	0	0
GHCND:USC00411625	CHALK MOUNTAIN TX US	363	32.15	-97.91667	19841212	9999	9999	0	0	0
GHCND:USC00411625	CHALK MOUNTAIN TX US	363	32.15	-97.91667	19841213	9999	9999	30	0	0
GHCND:USC00411625	CHALK MOUNTAIN TX US	363	32.15	-97.91667	19841214	9999	9999	53	0	0
GHCND:USC00411625	CHALK MOUNTAIN TX US	363	32.15	-97.91667	19841215	9999	9999	23	0	0
GHCND:USC00411625	CHALK MOUNTAIN TX US	363	32.15	-97.91667	19841216	9999	9999	191	0	0
GHCND:USC00411625	CHALK MOUNTAIN TX US	363	32.15	-97.91667	19841217	9999	9999	0	0	0
GHCND:USC00411625	CHALK MOUNTAIN TX US	363	32.15	-97.91667	19841218	9999	9999	56	0	0
GHCND:USC00411625	CHALK MOUNTAIN TX US	363	32.15	-97.91667	19841219	9999	9999	0	0	0
GHCND:USC00411625	CHALK MOUNTAIN TX US	363	32.15	-97.91667	19841220	9999	9999	0	0	0
GHCND:USC00411625	CHALK MOUNTAIN TX US	363	32.15	-97.91667	19841221	9999	9999	0	0	0
GHCND:USC00411625	CHALK MOUNTAIN TX US	363	32.15	-97.91667	19841222	9999	9999	0	0	0
GHCND:USC00411625	CHALK MOUNTAIN TX US	363	32.15	-97.91667	19841223	9999	9999	0	0	0
GHCND:USC00411625	CHALK MOUNTAIN TX US	363	32.15	-97.91667	19841224	9999	9999	0	0	0
GHCND:USC00411625	CHALK MOUNTAIN TX US	363	32.15	-97.91667	19841225	9999	9999	0	0	0
GHCND:USC00411625	CHALK MOUNTAIN TX US	363	32.15	-97.91667	19841226	9999	9999	0	0	0
GHCND:USC00411625	CHALK MOUNTAIN TX US	363	32.15	-97.91667	19841227	9999	9999	10	0	0
GHCND:USC00411625	CHALK MOUNTAIN TX US	363	32.15	-97.91667	19841228	9999	9999	13	0	0
GHCND:USC00411625	CHALK MOUNTAIN TX US	363	32.15	-97.91667	19841229	9999	9999	0	0	0
GHCND:USC00411625	CHALK MOUNTAIN TX US	363	32.15	-97.91667	19841230	9999	9999	137	0	0
GHCND:USC00411625	CHALK MOUNTAIN TX US	363	32.15	-97.91667	19841231	9999	9999	107	0	0
GHCND:USC00411625	CHALK MOUNTAIN TX US	363	32.15	-97.91667	19850101	9999	9999	71	9999	0
GHCND:USC00411625	CHALK MOUNTAIN TX US	363	32.15	-97.91667	19850102	9999	9999	71	9999	102
GHCND:USC00411625	CHALK MOUNTAIN TX US	363	32.15	-97.91667	19850103	9999	9999	0	9999	76
GHCND:USC00411625	CHALK MOUNTAIN TX US	363	32.15	-97.91667	19850104	9999	9999	0	9999	0
GHCND:USC00411625	CHALK MOUNTAIN TX US	363	32.15	-97.91667	19850105	9999	9999	0	9999	0
GHCND:USC00411625	CHALK MOUNTAIN TX US	363	32.15	-97.91667	19850106	9999	9999	0	9999	0
GHCND:USC00411625	CHALK MOUNTAIN TX US	363	32.15	-97.91667	19850107	9999	9999	0	9999	9999
GHCND:USC00411625	CHALK MOUNTAIN TX US	363	32.15	-97.91667	19850108	9999	9999	0	9999	9999
GHCND:USC00411625	CHALK MOUNTAIN TX US	363	32.15	-97.91667	19850109	9999	9999	0	9999	9999





STATION	STATION_NAME	ELEVATION	LATITUDE	LONGITUDE	DATE	DAPR	MDPR	PRCP	SNOW	SNWD
GHCND:USC00411625	CHALK MOUNTAIN TX US	363	32.15	-97.91667	19850221	9999	9999	0	9999	0
GHCND:USC00411625	CHALK MOUNTAIN TX US	363	32.15	-97.91667	19850222	9999	9999	10	9999	0
GHCND:USC00411625	CHALK MOUNTAIN TX US	363	32.15	-97.91667	19850223	9999	9999	470	9999	0
GHCND:USC00411625	CHALK MOUNTAIN TX US	363	32.15	-97.91667	19850224	9999	9999	0	9999	0
GHCND:USC00411625	CHALK MOUNTAIN TX US	363	32.15	-97.91667	19850225	9999	9999	0	9999	0
GHCND:USC00411625	CHALK MOUNTAIN TX US	363	32.15	-97.91667	19850226	9999	9999	0	9999	0
GHCND:USC00411625	CHALK MOUNTAIN TX US	363	32.15	-97.91667	19850227	9999	9999	0	9999	0
GHCND:USC00411625	CHALK MOUNTAIN TX US	363	32.15	-97.91667	19850228	9999	9999	0	9999	0
GHCND:USC00411625	CHALK MOUNTAIN TX US	363	32.15	-97.91667	19850301	9999	9999	46	0	0
GHCND:USC00411625	CHALK MOUNTAIN TX US	363	32.15	-97.91667	19850302	9999	9999	0	0	0
GHCND:USC00411625	CHALK MOUNTAIN TX US	363	32.15	-97.91667	19850303	9999	9999	0	0	0
GHCND:USC00411625	CHALK MOUNTAIN TX US	363	32.15	-97.91667	19850304	9999	9999	43	0	0
GHCND:USC00411625	CHALK MOUNTAIN TX US	363	32.15	-97.91667	19850305	9999	9999	0	0	0
GHCND:USC00411625	CHALK MOUNTAIN TX US	363	32.15	-97.91667	19850306	9999	9999	0	0	0
GHCND:USC00411625	CHALK MOUNTAIN TX US	363	32.15	-97.91667	19850307	9999	9999	0	0	0
GHCND:USC00411625	CHALK MOUNTAIN TX US	363	32.15	-97.91667	19850308	9999	9999	0	0	0
GHCND:USC00411625	CHALK MOUNTAIN TX US	363	32.15	-97.91667	19850309	9999	9999	0	0	0
GHCND:USC00411625	CHALK MOUNTAIN TX US	363	32.15	-97.91667	19850310	9999	9999	0	0	0
GHCND:USC00411625	CHALK MOUNTAIN TX US	363	32.15	-97.91667	19850311	9999	9999	0	0	0
GHCND:USC00411625	CHALK MOUNTAIN TX US	363	32.15	-97.91667	19850312	9999	9999	0	0	0
GHCND:USC00411625	CHALK MOUNTAIN TX US	363	32.15	-97.91667	19850313	9999	9999	0	0	0
GHCND:USC00411625	CHALK MOUNTAIN TX US	363	32.15	-97.91667	19850314	9999	9999	241	0	0
GHCND:USC00411625	CHALK MOUNTAIN TX US	363	32.15	-97.91667	19850315	9999	9999	0	0	0
GHCND:USC00411625	CHALK MOUNTAIN TX US	363	32.15	-97.91667	19850316	9999	9999	0	0	0
GHCND:USC00411625	CHALK MOUNTAIN TX US	363	32.15	-97.91667	19850317	9999	9999	0	0	0
GHCND:USC00411625	CHALK MOUNTAIN TX US	363	32.15	-97.91667	19850318	9999	9999	0	0	0
GHCND:USC00411625	CHALK MOUNTAIN TX US	363	32.15	-97.91667	19850319	9999	9999	0	0	0
GHCND:USC00411625	CHALK MOUNTAIN TX US	363	32.15	-97.91667	19850320	9999	9999	193	0	0
GHCND:USC00411625	CHALK MOUNTAIN TX US	363	32.15	-97.91667	19850321	9999	9999	8	0	0
GHCND:USC00411625	CHALK MOUNTAIN TX US	363	32.15	-97.91667	19850322	9999	9999	0	0	0
GHCND:USC00411625	CHALK MOUNTAIN TX US	363	32.15	-97.91667	19850323	9999	9999	0	0	0
GHCND:USC00411625	CHALK MOUNTAIN TX US	363	32.15	-97.91667	19850324	9999	9999	0	0	0
GHCND:USC00411625	CHALK MOUNTAIN TX US	363	32.15	-97.91667	19850325	9999	9999	0	0	0
GHCND:USC00411625	CHALK MOUNTAIN TX US	363	32.15	-97.91667	19850326	9999	9999	0	0	0
GHCND:USC00411625	CHALK MOUNTAIN TX US	363	32.15	-97.91667	19850327	9999	9999	0	0	0
GHCND:USC00411625	CHALK MOUNTAIN TX US	363	32.15	-97.91667	19850328	9999	9999	0	0	0
GHCND:USC00411625	CHALK MOUNTAIN TX US	363	32.15	-97.91667	19850329	9999	9999	0	0	0
GHCND:USC00411625	CHALK MOUNTAIN TX US	363	32.15	-97.91667	19850330	9999	9999	18	0	0
GHCND:USC00411625	CHALK MOUNTAIN TX US	363	32.15	-97.91667	19850331	9999	9999	0	0	0
GHCND:USC00411625	CHALK MOUNTAIN TX US	363	32.15	-97.91667	19850401	9999	9999	0	0	0
GHCND:USC00411625	CHALK MOUNTAIN TX US	363	32.15	-97.91667	19850402	9999	9999	0	0	0
GHCND:USC00411625	CHALK MOUNTAIN TX US	363	32.15	-97.91667	19850403	9999	9999	0	0	0



STATION	STATION_NAME	ELEVATION	LATITUDE	LONGITUDE	DATE	DAPR	MDPR	PRCP	SNOW	SNWD
GHCND:USC00411625	CHALK MOUNTAIN TX US	363	32.15	-97.91667	19850516	9999	9999	0	0	0
GHCND:USC00411625	CHALK MOUNTAIN TX US	363	32.15	-97.91667	19850517	9999	9999	0	0	0
GHCND:USC00411625	CHALK MOUNTAIN TX US	363	32.15	-97.91667	19850518	9999	9999	0	0	0
GHCND:USC00411625	CHALK MOUNTAIN TX US	363	32.15	-97.91667	19850519	9999	9999	0	0	0
GHCND:USC00411625	CHALK MOUNTAIN TX US	363	32.15	-97.91667	19850520	9999	9999	0	0	0
GHCND:USC00411625	CHALK MOUNTAIN TX US	363	32.15	-97.91667	19850521	9999	9999	305	0	0
GHCND:USC00411625	CHALK MOUNTAIN TX US	363	32.15	-97.91667	19850522	9999	9999	0	0	0
GHCND:USC00411625	CHALK MOUNTAIN TX US	363	32.15	-97.91667	19850523	9999	9999	97	0	0
GHCND:USC00411625	CHALK MOUNTAIN TX US	363	32.15	-97.91667	19850524	9999	9999	0	0	0
GHCND:USC00411625	CHALK MOUNTAIN TX US	363	32.15	-97.91667	19850525	9999	9999	0	0	0
GHCND:USC00411625	CHALK MOUNTAIN TX US	363	32.15	-97.91667	19850526	9999	9999	0	0	0
GHCND:USC00411625	CHALK MOUNTAIN TX US	363	32.15	-97.91667	19850527	9999	9999	0	0	0
GHCND:USC00411625	CHALK MOUNTAIN TX US	363	32.15	-97.91667	19850528	9999	9999	0	0	0
GHCND:USC00411625	CHALK MOUNTAIN TX US	363	32.15	-97.91667	19850529	9999	9999	0	0	0
GHCND:USC00411625	CHALK MOUNTAIN TX US	363	32.15	-97.91667	19850530	9999	9999	0	0	0
GHCND:USC00411625	CHALK MOUNTAIN TX US	363	32.15	-97.91667	19850601	9999	9999	0	0	0
GHCND:USC00411625	CHALK MOUNTAIN TX US	363	32.15	-97.91667	19850602	9999	9999	0	0	0
GHCND:USC00411625	CHALK MOUNTAIN TX US	363	32.15	-97.91667	19850603	9999	9999	0	0	0
GHCND:USC00411625	CHALK MOUNTAIN TX US	363	32.15	-97.91667	19850604	9999	9999	0	0	0
GHCND:USC00411625	CHALK MOUNTAIN TX US	363	32.15	-97.91667	19850605	9999	9999	0	0	0
GHCND:USC00411625	CHALK MOUNTAIN TX US	363	32.15	-97.91667	19850606	9999	9999	305	0	0
GHCND:USC00411625	CHALK MOUNTAIN TX US	363	32.15	-97.91667	19850607	9999	9999	25	0	0
GHCND:USC00411625	CHALK MOUNTAIN TX US	363	32.15	-97.91667	19850608	9999	9999	0	0	0
GHCND:USC00411625	CHALK MOUNTAIN TX US	363	32.15	-97.91667	19850609	9999	9999	0	0	0
GHCND:USC00411625	CHALK MOUNTAIN TX US	363	32.15	-97.91667	19850610	9999	9999	0	0	0
GHCND:USC00411625	CHALK MOUNTAIN TX US	363	32.15	-97.91667	19850611	9999	9999	0	0	0
GHCND:USC00411625	CHALK MOUNTAIN TX US	363	32.15	-97.91667	19850612	9999	9999	76	0	0
GHCND:USC00411625	CHALK MOUNTAIN TX US	363	32.15	-97.91667	19850613	9999	9999	0	0	0
GHCND:USC00411625	CHALK MOUNTAIN TX US	363	32.15	-97.91667	19850614	9999	9999	0	0	0
GHCND:USC00411625	CHALK MOUNTAIN TX US	363	32.15	-97.91667	19850615	9999	9999	0	0	0
GHCND:USC00411625	CHALK MOUNTAIN TX US	363	32.15	-97.91667	19850616	9999	9999	0	0	0
GHCND:USC00411625	CHALK MOUNTAIN TX US	363	32.15	-97.91667	19850617	9999	9999	0	0	0
GHCND:USC00411625	CHALK MOUNTAIN TX US	363	32.15	-97.91667	19850618	9999	9999	0	0	0
GHCND:USC00411625	CHALK MOUNTAIN TX US	363	32.15	-97.91667	19850619	9999	9999	0	0	0
GHCND:USC00411625	CHALK MOUNTAIN TX US	363	32.15	-97.91667	19850620	9999	9999	0	0	0
GHCND:USC00411625	CHALK MOUNTAIN TX US	363	32.15	-97.91667	19850621	9999	9999	0	0	0
GHCND:USC00411625	CHALK MOUNTAIN TX US	363	32.15	-97.91667	19850622	9999	9999	0	0	0
GHCND:USC00411625	CHALK MOUNTAIN TX US	363	32.15	-97.91667	19850623	9999	9999	0	0	0
GHCND:USC00411625	CHALK MOUNTAIN TX US	363	32.15	-97.91667	19850624	9999	9999	8	0	0
GHCND:USC00411625	CHALK MOUNTAIN TX US	363	32.15	-97.91667	19850625	9999	9999	0	0	0
GHCND:USC00411625	CHALK MOUNTAIN TX US	363	32.15	-97.91667	19850626	9999	9999	0	0	0
GHCND:USC00411625	CHALK MOUNTAIN TX US	363	32.15	-97.91667	19850627	9999	9999	203	0	0





STATION	STATION_NAME	ELEVATION	LATITUDE	LONGITUDE	DATE	DAPR	MDPR	PRCP	SNOW	SNWD
GHCND:USC00411625	CHALK MOUNTAIN TX US	363	32.15	-97.91667	19850920	9999	9999	0	0	0
GHCND:USC00411625	CHALK MOUNTAIN TX US	363	32.15	-97.91667	19850921	9999	9999	0	0	0
GHCND:USC00411625	CHALK MOUNTAIN TX US	363	32.15	-97.91667	19850922	9999	9999	0	0	0
GHCND:USC00411625	CHALK MOUNTAIN TX US	363	32.15	-97.91667	19850923	9999	9999	0	0	0
GHCND:USC00411625	CHALK MOUNTAIN TX US	363	32.15	-97.91667	19850924	9999	9999	0	0	0
GHCND:USC00411625	CHALK MOUNTAIN TX US	363	32.15	-97.91667	19850925	9999	9999	0	0	0
GHCND:USC00411625	CHALK MOUNTAIN TX US	363	32.15	-97.91667	19850926	9999	9999	0	0	0
GHCND:USC00411625	CHALK MOUNTAIN TX US	363	32.15	-97.91667	19850927	9999	9999	0	0	0
GHCND:USC00411625	CHALK MOUNTAIN TX US	363	32.15	-97.91667	19850928	9999	9999	0	0	0
GHCND:USC00411625	CHALK MOUNTAIN TX US	363	32.15	-97.91667	19850929	9999	9999	97	0	0
GHCND:USC00411625	CHALK MOUNTAIN TX US	363	32.15	-97.91667	19850930	9999	9999	51	0	0
GHCND:USC00411625	CHALK MOUNTAIN TX US	363	32.15	-97.91667	19851001	9999	9999	0	0	0
GHCND:USC00411625	CHALK MOUNTAIN TX US	363	32.15	-97.91667	19851002	9999	9999	0	0	0
GHCND:USC00411625	CHALK MOUNTAIN TX US	363	32.15	-97.91667	19851003	9999	9999	0	0	0
GHCND:USC00411625	CHALK MOUNTAIN TX US	363	32.15	-97.91667	19851004	9999	9999	0	0	0
GHCND:USC00411625	CHALK MOUNTAIN TX US	363	32.15	-97.91667	19851005	9999	9999	0	0	0
GHCND:USC00411625	CHALK MOUNTAIN TX US	363	32.15	-97.91667	19851006	9999	9999	0	0	0
GHCND:USC00411625	CHALK MOUNTAIN TX US	363	32.15	-97.91667	19851007	9999	9999	0	0	0
GHCND:USC00411625	CHALK MOUNTAIN TX US	363	32.15	-97.91667	19851008	9999	9999	0	0	0
GHCND:USC00411625	CHALK MOUNTAIN TX US	363	32.15	-97.91667	19851009	9999	9999	0	0	0
GHCND:USC00411625	CHALK MOUNTAIN TX US	363	32.15	-97.91667	19851010	9999	9999	0	0	0
GHCND:USC00411625	CHALK MOUNTAIN TX US	363	32.15	-97.91667	19851011	9999	9999	46	0	0
GHCND:USC00411625	CHALK MOUNTAIN TX US	363	32.15	-97.91667	19851012	9999	9999	0	0	0
GHCND:USC00411625	CHALK MOUNTAIN TX US	363	32.15	-97.91667	19851013	9999	9999	0	0	0
GHCND:USC00411625	CHALK MOUNTAIN TX US	363	32.15	-97.91667	19851014	9999	9999	0	0	0
GHCND:USC00411625	CHALK MOUNTAIN TX US	363	32.15	-97.91667	19851015	9999	9999	36	0	0
GHCND:USC00411625	CHALK MOUNTAIN TX US	363	32.15	-97.91667	19851016	9999	9999	38	0	0
GHCND:USC00411625	CHALK MOUNTAIN TX US	363	32.15	-97.91667	19851017	9999	9999	0	0	0
GHCND:USC00411625	CHALK MOUNTAIN TX US	363	32.15	-97.91667	19851018	9999	9999	297	0	0
GHCND:USC00411625	CHALK MOUNTAIN TX US	363	32.15	-97.91667	19851019	9999	9999	615	0	0
GHCND:USC00411625	CHALK MOUNTAIN TX US	363	32.15	-97.91667	19851020	9999	9999	206	0	0
GHCND:USC00411625	CHALK MOUNTAIN TX US	363	32.15	-97.91667	19851021	9999	9999	0	0	0
GHCND:USC00411625	CHALK MOUNTAIN TX US	363	32.15	-97.91667	19851022	9999	9999	0	0	0
GHCND:USC00411625	CHALK MOUNTAIN TX US	363	32.15	-97.91667	19851023	9999	9999	0	0	0
GHCND:USC00411625	CHALK MOUNTAIN TX US	363	32.15	-97.91667	19851024	9999	9999	0	0	0
GHCND:USC00411625	CHALK MOUNTAIN TX US	363	32.15	-97.91667	19851025	9999	9999	0	0	0
GHCND:USC00411625	CHALK MOUNTAIN TX US	363	32.15	-97.91667	19851026	9999	9999	0	0	0
GHCND:USC00411625	CHALK MOUNTAIN TX US	363	32.15	-97.91667	19851027	9999	9999	0	0	0
GHCND:USC00411625	CHALK MOUNTAIN TX US	363	32.15	-97.91667	19851028	9999	9999	0	0	0
GHCND:USC00411625	CHALK MOUNTAIN TX US	363	32.15	-97.91667	19851029	9999	9999	0	0	0
GHCND:USC00411625	CHALK MOUNTAIN TX US	363	32.15	-97.91667	19851030	9999	9999	140	0	0
GHCND:USC00411625	CHALK MOUNTAIN TX US	363	32.15	-97.91667	19851031	9999	9999	89	0	0

STATION	STATION_NAME	ELEVATION	LATITUDE	LONGITUDE	DATE	DAPR	MDPR	PRCP	SNOW	SNWD
GHCND:USC00411625	CHALK MOUNTAIN TX US	363	32.15	-97.91667	19851101	9999	9999	0	0	0
GHCND:USC00411625	CHALK MOUNTAIN TX US	363	32.15	-97.91667	19851102	9999	9999	58	0	0
GHCND:USC00411625	CHALK MOUNTAIN TX US	363	32.15	-97.91667	19851103	9999	9999	0	0	0
GHCND:USC00411625	CHALK MOUNTAIN TX US	363	32.15	-97.91667	19851104	9999	9999	0	0	0
GHCND:USC00411625	CHALK MOUNTAIN TX US	363	32.15	-97.91667	19851105	9999	9999	0	0	0
GHCND:USC00411625	CHALK MOUNTAIN TX US	363	32.15	-97.91667	19851106	9999	9999	0	0	0
GHCND:USC00411625	CHALK MOUNTAIN TX US	363	32.15	-97.91667	19851107	9999	9999	0	0	0
GHCND:USC00411625	CHALK MOUNTAIN TX US	363	32.15	-97.91667	19851108	9999	9999	0	0	0
GHCND:USC00411625	CHALK MOUNTAIN TX US	363	32.15	-97.91667	19851109	9999	9999	0	0	0
GHCND:USC00411625	CHALK MOUNTAIN TX US	363	32.15	-97.91667	19851110	9999	9999	0	0	0
GHCND:USC00411625	CHALK MOUNTAIN TX US	363	32.15	-97.91667	19851111	9999	9999	0	0	0
GHCND:USC00411625	CHALK MOUNTAIN TX US	363	32.15	-97.91667	19851112	9999	9999	0	0	0
GHCND:USC00411625	CHALK MOUNTAIN TX US	363	32.15	-97.91667	19851113	9999	9999	0	0	0
GHCND:USC00411625	CHALK MOUNTAIN TX US	363	32.15	-97.91667	19851114	9999	9999	0	0	0
GHCND:USC00411625	CHALK MOUNTAIN TX US	363	32.15	-97.91667	19851115	9999	9999	267	0	0
GHCND:USC00411625	CHALK MOUNTAIN TX US	363	32.15	-97.91667	19851116	9999	9999	0	0	0
GHCND:USC00411625	CHALK MOUNTAIN TX US	363	32.15	-97.91667	19851117	9999	9999	0	0	0
GHCND:USC00411625	CHALK MOUNTAIN TX US	363	32.15	-97.91667	19851118	9999	9999	0	0	0
GHCND:USC00411625	CHALK MOUNTAIN TX US	363	32.15	-97.91667	19851119	9999	9999	0	0	0
GHCND:USC00411625	CHALK MOUNTAIN TX US	363	32.15	-97.91667	19851120	9999	9999	0	0	0
GHCND:USC00411625	CHALK MOUNTAIN TX US	363	32.15	-97.91667	19851121	9999	9999	18	0	0
GHCND:USC00411625	CHALK MOUNTAIN TX US	363	32.15	-97.91667	19851122	9999	9999	5	0	0
GHCND:USC00411625	CHALK MOUNTAIN TX US	363	32.15	-97.91667	19851123	9999	9999	0	0	0
GHCND:USC00411625	CHALK MOUNTAIN TX US	363	32.15	-97.91667	19851124	9999	9999	0	0	0
GHCND:USC00411625	CHALK MOUNTAIN TX US	363	32.15	-97.91667	19851125	9999	9999	0	0	0
GHCND:USC00411625	CHALK MOUNTAIN TX US	363	32.15	-97.91667	19851126	9999	9999	51	0	0
GHCND:USC00411625	CHALK MOUNTAIN TX US	363	32.15	-97.91667	19851127	9999	9999	56	0	0
GHCND:USC00411625	CHALK MOUNTAIN TX US	363	32.15	-97.91667	19851128	9999	9999	0	0	0
GHCND:USC00411625	CHALK MOUNTAIN TX US	363	32.15	-97.91667	19851129	9999	9999	0	0	0
GHCND:USC00411625	CHALK MOUNTAIN TX US	363	32.15	-97.91667	19851130	9999	9999	0	0	0
GHCND:USC00411625	CHALK MOUNTAIN TX US	363	32.15	-97.91667	19851201	9999	9999	8	0	0
GHCND:USC00411625	CHALK MOUNTAIN TX US	363	32.15	-97.91667	19851202	9999	9999	0	0	0
GHCND:USC00411625	CHALK MOUNTAIN TX US	363	32.15	-97.91667	19851204	9999	9999	0	0	9999
GHCND:USC00411625	CHALK MOUNTAIN TX US	363	32.15	-97.91667	19851205	9999	9999	0	0	9999
GHCND:USC00411625	CHALK MOUNTAIN TX US	363	32.15	-97.91667	19851206	9999	9999	0	0	9999
GHCND:USC00411625	CHALK MOUNTAIN TX US	363	32.15	-97.91667	19851207	9999	9999	0	0	9999
GHCND:USC00411625	CHALK MOUNTAIN TX US	363	32.15	-97.91667	19851208	9999	9999	0	0	9999
GHCND:USC00411625	CHALK MOUNTAIN TX US	363	32.15	-97.91667	19851209	9999	9999	0	0	9999
GHCND:USC00411625	CHALK MOUNTAIN TX US	363	32.15	-97.91667	19851210	9999	9999	0	0	9999
GHCND:USC00411625	CHALK MOUNTAIN TX US	363	32.15	-97.91667	19851211	9999	9999	178	0	9999
GHCND:USC00411625	CHALK MOUNTAIN TX US	363	32.15	-97.91667	19851212	9999	9999	25	0	9999
GHCND:USC00411625	CHALK MOUNTAIN TX US	363	32.15	-97.91667	19851213	9999	9999	0	0	9999





STATION	STATION_NAME	ELEVATION	LATITUDE	LONGITUDE	DATE	DAPR	MDPR	PRCP	SNOW	SNWD
GHCND:USC00411625	CHALK MOUNTAIN TX US	363	32.15	-97.91667	19860125	9999	9999	0	0	0
GHCND:USC00411625	CHALK MOUNTAIN TX US	363	32.15	-97.91667	19860126	9999	9999	0	0	0
GHCND:USC00411625	CHALK MOUNTAIN TX US	363	32.15	-97.91667	19860127	9999	9999	0	0	0
GHCND:USC00411625	CHALK MOUNTAIN TX US	363	32.15	-97.91667	19860128	9999	9999	0	0	0
GHCND:USC00411625	CHALK MOUNTAIN TX US	363	32.15	-97.91667	19860129	9999	9999	0	0	0
GHCND:USC00411625	CHALK MOUNTAIN TX US	363	32.15	-97.91667	19860130	9999	9999	0	0	0
GHCND:USC00411625	CHALK MOUNTAIN TX US	363	32.15	-97.91667	19860131	9999	9999	0	0	0
GHCND:USC00411625	CHALK MOUNTAIN TX US	363	32.15	-97.91667	19860201	9999	9999	0	0	0
GHCND:USC00411625	CHALK MOUNTAIN TX US	363	32.15	-97.91667	19860202	9999	9999	0	0	0
GHCND:USC00411625	CHALK MOUNTAIN TX US	363	32.15	-97.91667	19860203	9999	9999	157	0	0
GHCND:USC00411625	CHALK MOUNTAIN TX US	363	32.15	-97.91667	19860204	9999	9999	104	0	0
GHCND:USC00411625	CHALK MOUNTAIN TX US	363	32.15	-97.91667	19860205	9999	9999	0	0	0
GHCND:USC00411625	CHALK MOUNTAIN TX US	363	32.15	-97.91667	19860206	9999	9999	127	0	0
GHCND:USC00411625	CHALK MOUNTAIN TX US	363	32.15	-97.91667	19860207	9999	9999	0	0	0
GHCND:USC00411625	CHALK MOUNTAIN TX US	363	32.15	-97.91667	19860208	9999	9999	20	0	0
GHCND:USC00411625	CHALK MOUNTAIN TX US	363	32.15	-97.91667	19860209	9999	9999	0	0	0
GHCND:USC00411625	CHALK MOUNTAIN TX US	363	32.15	-97.91667	19860210	9999	9999	38	0	0
GHCND:USC00411625	CHALK MOUNTAIN TX US	363	32.15	-97.91667	19860211	9999	9999	0	0	0
GHCND:USC00411625	CHALK MOUNTAIN TX US	363	32.15	-97.91667	19860212	9999	9999	0	0	0
GHCND:USC00411625	CHALK MOUNTAIN TX US	363	32.15	-97.91667	19860213	9999	9999	0	0	0
GHCND:USC00411625	CHALK MOUNTAIN TX US	363	32.15	-97.91667	19860214	9999	9999	0	0	0
GHCND:USC00411625	CHALK MOUNTAIN TX US	363	32.15	-97.91667	19860215	9999	9999	0	0	0
GHCND:USC00411625	CHALK MOUNTAIN TX US	363	32.15	-97.91667	19860216	9999	9999	0	0	0
GHCND:USC00411625	CHALK MOUNTAIN TX US	363	32.15	-97.91667	19860217	9999	9999	0	0	0
GHCND:USC00411625	CHALK MOUNTAIN TX US	363	32.15	-97.91667	19860218	9999	9999	0	0	0
GHCND:USC00411625	CHALK MOUNTAIN TX US	363	32.15	-97.91667	19860219	9999	9999	0	0	0
GHCND:USC00411625	CHALK MOUNTAIN TX US	363	32.15	-97.91667	19860220	9999	9999	0	0	0
GHCND:USC00411625	CHALK MOUNTAIN TX US	363	32.15	-97.91667	19860221	9999	9999	0	0	0
GHCND:USC00411625	CHALK MOUNTAIN TX US	363	32.15	-97.91667	19860222	9999	9999	0	0	0
GHCND:USC00411625	CHALK MOUNTAIN TX US	363	32.15	-97.91667	19860223	9999	9999	0	0	0
GHCND:USC00411625	CHALK MOUNTAIN TX US	363	32.15	-97.91667	19860224	9999	9999	0	0	0
GHCND:USC00411625	CHALK MOUNTAIN TX US	363	32.15	-97.91667	19860225	9999	9999	0	0	0
GHCND:USC00411625	CHALK MOUNTAIN TX US	363	32.15	-97.91667	19860226	9999	9999	0	0	0
GHCND:USC00411625	CHALK MOUNTAIN TX US	363	32.15	-97.91667	19860227	9999	9999	0	0	0
GHCND:USC00411625	CHALK MOUNTAIN TX US	363	32.15	-97.91667	19860228	9999	9999	0	0	0
GHCND:USC00411625	CHALK MOUNTAIN TX US	363	32.15	-97.91667	19860301	9999	9999	0	0	0
GHCND:USC00411625	CHALK MOUNTAIN TX US	363	32.15	-97.91667	19860302	9999	9999	0	0	0
GHCND:USC00411625	CHALK MOUNTAIN TX US	363	32.15	-97.91667	19860303	9999	9999	0	0	0
GHCND:USC00411625	CHALK MOUNTAIN TX US	363	32.15	-97.91667	19860304	9999	9999	46	0	0
GHCND:USC00411625	CHALK MOUNTAIN TX US	363	32.15	-97.91667	19860305	9999	9999	0	0	0
GHCND:USC00411625	CHALK MOUNTAIN TX US	363	32.15	-97.91667	19860306	9999	9999	0	0	0
GHCND:USC00411625	CHALK MOUNTAIN TX US	363	32.15	-97.91667	19860307	9999	9999	0	0	0

STATION	STATION_NAME	ELEVATION	LATITUDE	LONGITUDE	DATE	DAPR	MDPR	PRCP	SNOW	SNWD	
GHCND:USC00411625	CHALK MOUNTAIN TX US	363	32.15	-97.91667	19860308	9999	9999	0	0	0	
GHCND:USC00411625	CHALK MOUNTAIN TX US	363	32.15	-97.91667	19860309	9999	9999	0	0	0	
GHCND:USC00411625	CHALK MOUNTAIN TX US	363	32.15	-97.91667	19860310	9999	9999	0	0	0	
GHCND:USC00411625	CHALK MOUNTAIN TX US	363	32.15	-97.91667	19860311	9999	9999	0	0	0	
GHCND:USC00411625	CHALK MOUNTAIN TX US	363	32.15	-97.91667	19860312	9999	9999	30	0	0	
GHCND:USC00411625	CHALK MOUNTAIN TX US	363	32.15	-97.91667	19860313	9999	9999	0	0	0	
GHCND:USC00411625	CHALK MOUNTAIN TX US	363	32.15	-97.91667	19860314	9999	9999	5	0	0	
GHCND:USC00411625	CHALK MOUNTAIN TX US	363	32.15	-97.91667	19860315	9999	9999	23	0	0	
GHCND:USC00411625	CHALK MOUNTAIN TX US	363	32.15	-97.91667	19860316	9999	9999	0	0	0	
GHCND:USC00411625	CHALK MOUNTAIN TX US	363	32.15	-97.91667	19860317	9999	9999	0	0	0	
GHCND:USC00411625	CHALK MOUNTAIN TX US	363	32.15	-97.91667	19860318	9999	9999	79	0	0	
GHCND:USC00411625	CHALK MOUNTAIN TX US	363	32.15	-97.91667	19860319	9999	9999	0	0	0	
GHCND:USC00411625	CHALK MOUNTAIN TX US	363	32.15	-97.91667	19860320	9999	9999	0	0	0	
GHCND:USC00411625	CHALK MOUNTAIN TX US	363	32.15	-97.91667	19860321	9999	9999	0	0	0	
GHCND:USC00411625	CHALK MOUNTAIN TX US	363	32.15	-97.91667	19860322	9999	9999	0	0	0	
GHCND:USC00411625	CHALK MOUNTAIN TX US	363	32.15	-97.91667	19860323	9999	9999	0	0	0	
GHCND:USC00411625	CHALK MOUNTAIN TX US	363	32.15	-97.91667	19860324	9999	9999	0	0	0	
GHCND:USC00411625	CHALK MOUNTAIN TX US	363	32.15	-97.91667	19860325	9999	9999	0	0	0	
GHCND:USC00411625	CHALK MOUNTAIN TX US	363	32.15	-97.91667	19860326	9999	9999	0	0	0	
GHCND:USC00411625	CHALK MOUNTAIN TX US	363	32.15	-97.91667	19860327	9999	9999	0	0	0	
GHCND:USC00411625	CHALK MOUNTAIN TX US	363	32.15	-97.91667	19860328	9999	9999	0	0	0	
GHCND:USC00411625	CHALK MOUNTAIN TX US	363	32.15	-97.91667	19860329	9999	9999	0	0	0	
GHCND:USC00411625	CHALK MOUNTAIN TX US	363	32.15	-97.91667	19860330	9999	9999	9999	0	0	
GHCND:USC00411625	CHALK MOUNTAIN TX US	363	32.15	-97.91667	19860401	9999	9999	0	0	0	
GHCND:USC00411625	CHALK MOUNTAIN TX US	363	32.15	-97.91667	19860402	9999	9999	0	0	0	
GHCND:USC00411625	CHALK MOUNTAIN TX US	363	32.15	-97.91667	19860403	9999	9999	0	0	0	
GHCND:USC00411625	CHALK MOUNTAIN TX US	363	32.15	-97.91667	19860404	9999	9999	25	0	0	
GHCND:USC00411625	CHALK MOUNTAIN TX US	363	32.15	-97.91667	19860405	9999	9999	0	0	0	
GHCND:USC00411625	CHALK MOUNTAIN TX US	363	32.15	-97.91667	19860406	9999	9999	0	0	0	
GHCND:USC00411625	CHALK MOUNTAIN TX US	363	32.15	-97.91667	19860407	9999	9999	0	0	0	
GHCND:USC00411625	CHALK MOUNTAIN TX US	363	32.15	-97.91667	19860408	9999	9999	0	0	0	
GHCND:USC00411625	CHALK MOUNTAIN TX US	363	32.15	-97.91667	19860409	9999	9999	0	0	0	
GHCND:USC00411625	CHALK MOUNTAIN TX US	363	32.15	-97.91667	19860410	9999	9999	122	0	0	
GHCND:USC00411625	CHALK MOUNTAIN TX US	363	32.15	-97.91667	19860411	9999	9999	13	0	0	
GHCND:USC00411625	CHALK MOUNTAIN TX US	363	32.15	-97.91667	19860412	9999	9999	0	0	0	
GHCND:USC00411625	CHALK MOUNTAIN TX US	363	32.15	-97.91667	19860413	9999	9999	0	0	0	
GHCND:USC00411625	CHALK MOUNTAIN TX US	363	32.15	-97.91667	19860414	9999	9999	0	0	0	
GHCND:USC00411625	CHALK MOUNTAIN TX US	363	32.15	-97.91667	19860415	9999	9999	0	0	0	
GHCND:USC00411625	CHALK MOUNTAIN TX US	363	32.15	-97.91667	19860416	9999	9999	0	0	0	
GHCND:USC00411625	CHALK MOUNTAIN TX US	363	32.15	-97.91667	19860417	9999	9999	0	0	0	
GHCND:USC00411625	CHALK MOUNTAIN TX US	363	32.15	-97.91667	19860418	9999	9999	0	0	0	
GHCND:USC00411625	CHALK MOUNTAIN TX US	363	32.15	-97.91667	19860419	9999	9999	25	0	0	

STATION	STATION_NAME	ELEVATION	LATITUDE	LONGITUDE	DATE	DAPR	MDPR	PRCP	SNOW	SNWD
GHCND:USC00411625	CHALK MOUNTAIN TX US	363	32.15	-97.91667	19860420	9999	9999	84	0	0
GHCND:USC00411625	CHALK MOUNTAIN TX US	363	32.15	-97.91667	19860421	9999	9999	0	0	0
GHCND:USC00411625	CHALK MOUNTAIN TX US	363	32.15	-97.91667	19860422	9999	9999	0	0	0
GHCND:USC00411625	CHALK MOUNTAIN TX US	363	32.15	-97.91667	19860423	9999	9999	0	0	0
GHCND:USC00411625	CHALK MOUNTAIN TX US	363	32.15	-97.91667	19860424	9999	9999	0	0	0
GHCND:USC00411625	CHALK MOUNTAIN TX US	363	32.15	-97.91667	19860425	9999	9999	0	0	0
GHCND:USC00411625	CHALK MOUNTAIN TX US	363	32.15	-97.91667	19860426	9999	9999	0	0	0
GHCND:USC00411625	CHALK MOUNTAIN TX US	363	32.15	-97.91667	19860427	9999	9999	0	0	0
GHCND:USC00411625	CHALK MOUNTAIN TX US	363	32.15	-97.91667	19860428	9999	9999	28	0	0
GHCND:USC00411625	CHALK MOUNTAIN TX US	363	32.15	-97.91667	19860429	9999	9999	0	0	0
GHCND:USC00411625	CHALK MOUNTAIN TX US	363	32.15	-97.91667	19860430	9999	9999	5	0	0
GHCND:USC00411625	CHALK MOUNTAIN TX US	363	32.15	-97.91667	19860501	9999	9999	140	0	0
GHCND:USC00411625	CHALK MOUNTAIN TX US	363	32.15	-97.91667	19860502	9999	9999	81	0	0
GHCND:USC00411625	CHALK MOUNTAIN TX US	363	32.15	-97.91667	19860503	9999	9999	0	0	0
GHCND:USC00411625	CHALK MOUNTAIN TX US	363	32.15	-97.91667	19860504	9999	9999	0	0	0
GHCND:USC00411625	CHALK MOUNTAIN TX US	363	32.15	-97.91667	19860505	9999	9999	0	0	0
GHCND:USC00411625	CHALK MOUNTAIN TX US	363	32.15	-97.91667	19860506	9999	9999	0	0	0
GHCND:USC00411625	CHALK MOUNTAIN TX US	363	32.15	-97.91667	19860507	9999	9999	0	0	0
GHCND:USC00411625	CHALK MOUNTAIN TX US	363	32.15	-97.91667	19860508	9999	9999	0	0	0
GHCND:USC00411625	CHALK MOUNTAIN TX US	363	32.15	-97.91667	19860509	9999	9999	1003	0	0
GHCND:USC00411625	CHALK MOUNTAIN TX US	363	32.15	-97.91667	19860510	9999	9999	279	0	0
GHCND:USC00411625	CHALK MOUNTAIN TX US	363	32.15	-97.91667	19860511	9999	9999	5	0	0
GHCND:USC00411625	CHALK MOUNTAIN TX US	363	32.15	-97.91667	19860512	9999	9999	0	0	0
GHCND:USC00411625	CHALK MOUNTAIN TX US	363	32.15	-97.91667	19860513	9999	9999	0	0	0
GHCND:USC00411625	CHALK MOUNTAIN TX US	363	32.15	-97.91667	19860514	9999	9999	0	0	0
GHCND:USC00411625	CHALK MOUNTAIN TX US	363	32.15	-97.91667	19860515	9999	9999	0	0	0
GHCND:USC00411625	CHALK MOUNTAIN TX US	363	32.15	-97.91667	19860516	9999	9999	0	0	0
GHCND:USC00411625	CHALK MOUNTAIN TX US	363	32.15	-97.91667	19860517	9999	9999	5	0	0
GHCND:USC00411625	CHALK MOUNTAIN TX US	363	32.15	-97.91667	19860518	9999	9999	465	0	0
GHCND:USC00411625	CHALK MOUNTAIN TX US	363	32.15	-97.91667	19860519	9999	9999	0	0	0
GHCND:USC00411625	CHALK MOUNTAIN TX US	363	32.15	-97.91667	19860520	9999	9999	0	0	0
GHCND:USC00411625	CHALK MOUNTAIN TX US	363	32.15	-97.91667	19860521	9999	9999	0	0	0
GHCND:USC00411625	CHALK MOUNTAIN TX US	363	32.15	-97.91667	19860522	9999	9999	0	0	0
GHCND:USC00411625	CHALK MOUNTAIN TX US	363	32.15	-97.91667	19860523	9999	9999	0	0	0
GHCND:USC00411625	CHALK MOUNTAIN TX US	363	32.15	-97.91667	19860524	9999	9999	0	0	0
GHCND:USC00411625	CHALK MOUNTAIN TX US	363	32.15	-97.91667	19860525	9999	9999	102	0	0
GHCND:USC00411625	CHALK MOUNTAIN TX US	363	32.15	-97.91667	19860526	9999	9999	13	0	0
GHCND:USC00411625	CHALK MOUNTAIN TX US	363	32.15	-97.91667	19860527	9999	9999	13	0	0
GHCND:USC00411625	CHALK MOUNTAIN TX US	363	32.15	-97.91667	19860528	9999	9999	0	0	0
GHCND:USC00411625	CHALK MOUNTAIN TX US	363	32.15	-97.91667	19860529	9999	9999	0	0	0
GHCND:USC00411625	CHALK MOUNTAIN TX US	363	32.15	-97.91667	19860530	9999	9999	0	0	0
GHCND:USC00411625	CHALK MOUNTAIN TX US	363	32.15	-97.91667	19860531	9999	9999	30	0	0

STATION	STATION_NAME	ELEVATION	LATITUDE	LONGITUDE	DATE	DAPR	MDPR	PRCP	SNOW	SNWD
GHCND:USC00411625	CHALK MOUNTAIN TX US	363	32.15	-97.91667	19860601	9999	9999	178	0	0
GHCND:USC00411625	CHALK MOUNTAIN TX US	363	32.15	-97.91667	19860602	9999	9999	843	0	0
GHCND:USC00411625	CHALK MOUNTAIN TX US	363	32.15	-97.91667	19860603	9999	9999	229	0	0
GHCND:USC00411625	CHALK MOUNTAIN TX US	363	32.15	-97.91667	19860604	9999	9999	25	0	0
GHCND:USC00411625	CHALK MOUNTAIN TX US	363	32.15	-97.91667	19860605	9999	9999	478	0	0
GHCND:USC00411625	CHALK MOUNTAIN TX US	363	32.15	-97.91667	19860606	9999	9999	216	0	0
GHCND:USC00411625	CHALK MOUNTAIN TX US	363	32.15	-97.91667	19860607	9999	9999	58	0	0
GHCND:USC00411625	CHALK MOUNTAIN TX US	363	32.15	-97.91667	19860608	9999	9999	0	0	0
GHCND:USC00411625	CHALK MOUNTAIN TX US	363	32.15	-97.91667	19860609	9999	9999	0	0	0
GHCND:USC00411625	CHALK MOUNTAIN TX US	363	32.15	-97.91667	19860610	9999	9999	0	0	0
GHCND:USC00411625	CHALK MOUNTAIN TX US	363	32.15	-97.91667	19860611	9999	9999	114	0	0
GHCND:USC00411625	CHALK MOUNTAIN TX US	363	32.15	-97.91667	19860612	9999	9999	0	0	0
GHCND:USC00411625	CHALK MOUNTAIN TX US	363	32.15	-97.91667	19860613	9999	9999	0	0	0
GHCND:USC00411625	CHALK MOUNTAIN TX US	363	32.15	-97.91667	19860614	9999	9999	0	0	0
GHCND:USC00411625	CHALK MOUNTAIN TX US	363	32.15	-97.91667	19860615	9999	9999	0	0	0
GHCND:USC00411625	CHALK MOUNTAIN TX US	363	32.15	-97.91667	19860616	9999	9999	0	0	0
GHCND:USC00411625	CHALK MOUNTAIN TX US	363	32.15	-97.91667	19860617	9999	9999	33	0	0
GHCND:USC00411625	CHALK MOUNTAIN TX US	363	32.15	-97.91667	19860618	9999	9999	66	0	0
GHCND:USC00411625	CHALK MOUNTAIN TX US	363	32.15	-97.91667	19860619	9999	9999	0	0	0
GHCND:USC00411625	CHALK MOUNTAIN TX US	363	32.15	-97.91667	19860620	9999	9999	0	0	0
GHCND:USC00411625	CHALK MOUNTAIN TX US	363	32.15	-97.91667	19860621	9999	9999	0	0	0
GHCND:USC00411625	CHALK MOUNTAIN TX US	363	32.15	-97.91667	19860622	9999	9999	0	0	0
GHCND:USC00411625	CHALK MOUNTAIN TX US	363	32.15	-97.91667	19860623	9999	9999	0	0	0
GHCND:USC00411625	CHALK MOUNTAIN TX US	363	32.15	-97.91667	19860624	9999	9999	0	0	0
GHCND:USC00411625	CHALK MOUNTAIN TX US	363	32.15	-97.91667	19860625	9999	9999	0	0	0
GHCND:USC00411625	CHALK MOUNTAIN TX US	363	32.15	-97.91667	19860626	9999	9999	0	0	0
GHCND:USC00411625	CHALK MOUNTAIN TX US	363	32.15	-97.91667	19860627	9999	9999	0	0	0
GHCND:USC00411625	CHALK MOUNTAIN TX US	363	32.15	-97.91667	19860628	9999	9999	0	0	0
GHCND:USC00411625	CHALK MOUNTAIN TX US	363	32.15	-97.91667	19860629	9999	9999	0	0	0
GHCND:USC00411625	CHALK MOUNTAIN TX US	363	32.15	-97.91667	19860630	9999	9999	0	0	0
GHCND:USC00411625	CHALK MOUNTAIN TX US	363	32.15	-97.91667	19860701	9999	9999	0	0	0
GHCND:USC00411625	CHALK MOUNTAIN TX US	363	32.15	-97.91667	19860702	9999	9999	0	0	0
GHCND:USC00411625	CHALK MOUNTAIN TX US	363	32.15	-97.91667	19860703	9999	9999	114	0	0
GHCND:USC00411625	CHALK MOUNTAIN TX US	363	32.15	-97.91667	19860704	9999	9999	117	0	0
GHCND:USC00411625	CHALK MOUNTAIN TX US	363	32.15	-97.91667	19860705	9999	9999	0	0	0
GHCND:USC00411625	CHALK MOUNTAIN TX US	363	32.15	-97.91667	19860706	9999	9999	0	0	0
GHCND:USC00411625	CHALK MOUNTAIN TX US	363	32.15	-97.91667	19860707	9999	9999	0	0	0
GHCND:USC00411625	CHALK MOUNTAIN TX US	363	32.15	-97.91667	19860708	9999	9999	0	0	0
GHCND:USC00411625	CHALK MOUNTAIN TX US	363	32.15	-97.91667	19860709	9999	9999	0	0	0
GHCND:USC00411625	CHALK MOUNTAIN TX US	363	32.15	-97.91667	19860710	9999	9999	0	0	0
GHCND:USC00411625	CHALK MOUNTAIN TX US	363	32.15	-97.91667	19860711	9999	9999	0	0	0
GHCND:USC00411625	CHALK MOUNTAIN TX US	363	32.15	-97.91667	19860712	9999	9999	0	0	0



STATION	STATION_NAME	ELEVATION	LATITUDE	LONGITUDE	DATE	DAPR	MDPR	PRCP	SNOW	SNWD
GHCND:USC00411625	CHALK MOUNTAIN TX US	363	32.15	-97.91667	19860824	9999	9999	13	0	0
GHCND:USC00411625	CHALK MOUNTAIN TX US	363	32.15	-97.91667	19860825	9999	9999	0	0	0
GHCND:USC00411625	CHALK MOUNTAIN TX US	363	32.15	-97.91667	19860826	9999	9999	0	0	0
GHCND:USC00411625	CHALK MOUNTAIN TX US	363	32.15	-97.91667	19860827	9999	9999	0	0	0
GHCND:USC00411625	CHALK MOUNTAIN TX US	363	32.15	-97.91667	19860828	9999	9999	51	0	0
GHCND:USC00411625	CHALK MOUNTAIN TX US	363	32.15	-97.91667	19860829	9999	9999	0	0	0
GHCND:USC00411625	CHALK MOUNTAIN TX US	363	32.15	-97.91667	19860830	9999	9999	0	0	0
GHCND:USC00411625	CHALK MOUNTAIN TX US	363	32.15	-97.91667	19860831	9999	9999	0	0	0
GHCND:USC00411625	CHALK MOUNTAIN TX US	363	32.15	-97.91667	19860901	9999	9999	135	0	0
GHCND:USC00411625	CHALK MOUNTAIN TX US	363	32.15	-97.91667	19860902	9999	9999	1435	0	0
GHCND:USC00411625	CHALK MOUNTAIN TX US	363	32.15	-97.91667	19860903	9999	9999	318	0	0
GHCND:USC00411625	CHALK MOUNTAIN TX US	363	32.15	-97.91667	19860904	9999	9999	508	0	0
GHCND:USC00411625	CHALK MOUNTAIN TX US	363	32.15	-97.91667	19860905	9999	9999	0	0	0
GHCND:USC00411625	CHALK MOUNTAIN TX US	363	32.15	-97.91667	19860906	9999	9999	381	0	0
GHCND:USC00411625	CHALK MOUNTAIN TX US	363	32.15	-97.91667	19860907	9999	9999	711	0	0
GHCND:USC00411625	CHALK MOUNTAIN TX US	363	32.15	-97.91667	19860908	9999	9999	102	0	0
GHCND:USC00411625	CHALK MOUNTAIN TX US	363	32.15	-97.91667	19860909	9999	9999	0	0	0
GHCND:USC00411625	CHALK MOUNTAIN TX US	363	32.15	-97.91667	19860910	9999	9999	38	0	0
GHCND:USC00411625	CHALK MOUNTAIN TX US	363	32.15	-97.91667	19860911	9999	9999	0	0	0
GHCND:USC00411625	CHALK MOUNTAIN TX US	363	32.15	-97.91667	19860912	9999	9999	0	0	0
GHCND:USC00411625	CHALK MOUNTAIN TX US	363	32.15	-97.91667	19860913	9999	9999	0	0	0
GHCND:USC00411625	CHALK MOUNTAIN TX US	363	32.15	-97.91667	19860914	9999	9999	0	0	0
GHCND:USC00411625	CHALK MOUNTAIN TX US	363	32.15	-97.91667	19860915	9999	9999	0	0	0
GHCND:USC00411625	CHALK MOUNTAIN TX US	363	32.15	-97.91667	19860916	9999	9999	0	0	0
GHCND:USC00411625	CHALK MOUNTAIN TX US	363	32.15	-97.91667	19860917	9999	9999	0	0	0
GHCND:USC00411625	CHALK MOUNTAIN TX US	363	32.15	-97.91667	19860918	9999	9999	0	0	0
GHCND:USC00411625	CHALK MOUNTAIN TX US	363	32.15	-97.91667	19860919	9999	9999	0	0	0
GHCND:USC00411625	CHALK MOUNTAIN TX US	363	32.15	-97.91667	19860920	9999	9999	0	0	0
GHCND:USC00411625	CHALK MOUNTAIN TX US	363	32.15	-97.91667	19860921	9999	9999	0	0	0
GHCND:USC00411625	CHALK MOUNTAIN TX US	363	32.15	-97.91667	19860922	9999	9999	13	0	0
GHCND:USC00411625	CHALK MOUNTAIN TX US	363	32.15	-97.91667	19860923	9999	9999	0	0	0
GHCND:USC00411625	CHALK MOUNTAIN TX US	363	32.15	-97.91667	19860924	9999	9999	0	0	0
GHCND:USC00411625	CHALK MOUNTAIN TX US	363	32.15	-97.91667	19860925	9999	9999	0	0	0
GHCND:USC00411625	CHALK MOUNTAIN TX US	363	32.15	-97.91667	19860926	9999	9999	0	0	0
GHCND:USC00411625	CHALK MOUNTAIN TX US	363	32.15	-97.91667	19860927	9999	9999	0	0	0
GHCND:USC00411625	CHALK MOUNTAIN TX US	363	32.15	-97.91667	19860928	9999	9999	0	0	0
GHCND:USC00411625	CHALK MOUNTAIN TX US	363	32.15	-97.91667	19860929	9999	9999	13	0	0
GHCND:USC00411625	CHALK MOUNTAIN TX US	363	32.15	-97.91667	19860930	9999	9999	0	0	0
GHCND:USC00411625	CHALK MOUNTAIN TX US	363	32.15	-97.91667	19861001	9999	9999	0	0	0
GHCND:USC00411625	CHALK MOUNTAIN TX US	363	32.15	-97.91667	19861002	9999	9999	0	0	0
GHCND:USC00411625	CHALK MOUNTAIN TX US	363	32.15	-97.91667	19861003	9999	9999	0	0	0
GHCND:USC00411625	CHALK MOUNTAIN TX US	363	32.15	-97.91667	19861004	9999	9999	0	0	0

STATION	STATION_NAME	ELEVATION	LATITUDE	LONGITUDE	DATE	DAPR	MDPR	PRCP	SNOW	SNWD
GHCND:USC00411625	CHALK MOUNTAIN TX US	363	32.15	-97.91667	19861005	9999	9999	112	0	0
GHCND:USC00411625	CHALK MOUNTAIN TX US	363	32.15	-97.91667	19861006	9999	9999	241	0	0
GHCND:USC00411625	CHALK MOUNTAIN TX US	363	32.15	-97.91667	19861007	9999	9999	168	0	0
GHCND:USC00411625	CHALK MOUNTAIN TX US	363	32.15	-97.91667	19861008	9999	9999	41	0	0
GHCND:USC00411625	CHALK MOUNTAIN TX US	363	32.15	-97.91667	19861009	9999	9999	0	0	0
GHCND:USC00411625	CHALK MOUNTAIN TX US	363	32.15	-97.91667	19861010	9999	9999	0	0	0
GHCND:USC00411625	CHALK MOUNTAIN TX US	363	32.15	-97.91667	19861011	9999	9999	0	0	0
GHCND:USC00411625	CHALK MOUNTAIN TX US	363	32.15	-97.91667	19861012	9999	9999	81	0	0
GHCND:USC00411625	CHALK MOUNTAIN TX US	363	32.15	-97.91667	19861013	9999	9999	0	0	0
GHCND:USC00411625	CHALK MOUNTAIN TX US	363	32.15	-97.91667	19861014	9999	9999	0	0	0
GHCND:USC00411625	CHALK MOUNTAIN TX US	363	32.15	-97.91667	19861015	9999	9999	0	0	0
GHCND:USC00411625	CHALK MOUNTAIN TX US	363	32.15	-97.91667	19861016	9999	9999	0	0	0
GHCND:USC00411625	CHALK MOUNTAIN TX US	363	32.15	-97.91667	19861017	9999	9999	0	0	0
GHCND:USC00411625	CHALK MOUNTAIN TX US	363	32.15	-97.91667	19861018	9999	9999	0	0	0
GHCND:USC00411625	CHALK MOUNTAIN TX US	363	32.15	-97.91667	19861019	9999	9999	0	0	0
GHCND:USC00411625	CHALK MOUNTAIN TX US	363	32.15	-97.91667	19861020	9999	9999	0	0	0
GHCND:USC00411625	CHALK MOUNTAIN TX US	363	32.15	-97.91667	19861021	9999	9999	0	0	0
GHCND:USC00411625	CHALK MOUNTAIN TX US	363	32.15	-97.91667	19861022	9999	9999	76	0	0
GHCND:USC00411625	CHALK MOUNTAIN TX US	363	32.15	-97.91667	19861023	9999	9999	81	0	0
GHCND:USC00411625	CHALK MOUNTAIN TX US	363	32.15	-97.91667	19861024	9999	9999	48	0	0
GHCND:USC00411625	CHALK MOUNTAIN TX US	363	32.15	-97.91667	19861025	9999	9999	0	0	0
GHCND:USC00411625	CHALK MOUNTAIN TX US	363	32.15	-97.91667	19861026	9999	9999	0	0	0
GHCND:USC00411625	CHALK MOUNTAIN TX US	363	32.15	-97.91667	19861027	9999	9999	0	0	0
GHCND:USC00411625	CHALK MOUNTAIN TX US	363	32.15	-97.91667	19861028	9999	9999	0	0	0
GHCND:USC00411625	CHALK MOUNTAIN TX US	363	32.15	-97.91667	19861029	9999	9999	0	0	0
GHCND:USC00411625	CHALK MOUNTAIN TX US	363	32.15	-97.91667	19861030	9999	9999	0	0	0
GHCND:USC00411625	CHALK MOUNTAIN TX US	363	32.15	-97.91667	19861031	9999	9999	0	0	0
GHCND:USC00411625	CHALK MOUNTAIN TX US	363	32.15	-97.91667	19861101	9999	9999	0	0	0
GHCND:USC00411625	CHALK MOUNTAIN TX US	363	32.15	-97.91667	19861102	9999	9999	0	0	0
GHCND:USC00411625	CHALK MOUNTAIN TX US	363	32.15	-97.91667	19861103	9999	9999	0	0	0
GHCND:USC00411625	CHALK MOUNTAIN TX US	363	32.15	-97.91667	19861104	9999	9999	102	0	0
GHCND:USC00411625	CHALK MOUNTAIN TX US	363	32.15	-97.91667	19861105	9999	9999	13	0	0
GHCND:USC00411625	CHALK MOUNTAIN TX US	363	32.15	-97.91667	19861106	9999	9999	0	0	0
GHCND:USC00411625	CHALK MOUNTAIN TX US	363	32.15	-97.91667	19861107	9999	9999	0	0	0
GHCND:USC00411625	CHALK MOUNTAIN TX US	363	32.15	-97.91667	19861108	9999	9999	0	0	0
GHCND:USC00411625	CHALK MOUNTAIN TX US	363	32.15	-97.91667	19861109	9999	9999	0	0	0
GHCND:USC00411625	CHALK MOUNTAIN TX US	363	32.15	-97.91667	19861110	9999	9999	0	0	0
GHCND:USC00411625	CHALK MOUNTAIN TX US	363	32.15	-97.91667	19861111	9999	9999	38	0	0
GHCND:USC00411625	CHALK MOUNTAIN TX US	363	32.15	-97.91667	19861112	9999	9999	0	0	0
GHCND:USC00411625	CHALK MOUNTAIN TX US	363	32.15	-97.91667	19861113	9999	9999	0	0	0
GHCND:USC00411625	CHALK MOUNTAIN TX US	363	32.15	-97.91667	19861114	9999	9999	38	0	0
GHCND:USC00411625	CHALK MOUNTAIN TX US	363	32.15	-97.91667	19861115	9999	9999	0	0	0



STATION	STATION_NAME	ELEVATION	LATITUDE	LONGITUDE	DATE	DAPR	MDPR	PRCP	SNOW	SNWD
GHCND:USC00411625	CHALK MOUNTAIN TX US	363	32.15	-97.91667	19861116	9999	9999	0	0	0
GHCND:USC00411625	CHALK MOUNTAIN TX US	363	32.15	-97.91667	19861117	9999	9999	0	0	0
GHCND:USC00411625	CHALK MOUNTAIN TX US	363	32.15	-97.91667	19861118	9999	9999	0	0	0
GHCND:USC00411625	CHALK MOUNTAIN TX US	363	32.15	-97.91667	19861119	9999	9999	0	0	0
GHCND:USC00411625	CHALK MOUNTAIN TX US	363	32.15	-97.91667	19861120	9999	9999	0	0	0
GHCND:USC00411625	CHALK MOUNTAIN TX US	363	32.15	-97.91667	19861121	9999	9999	0	0	0
GHCND:USC00411625	CHALK MOUNTAIN TX US	363	32.15	-97.91667	19861122	9999	9999	0	0	0
GHCND:USC00411625	CHALK MOUNTAIN TX US	363	32.15	-97.91667	19861123	9999	9999	0	0	0
GHCND:USC00411625	CHALK MOUNTAIN TX US	363	32.15	-97.91667	19861124	9999	9999	0	0	0
GHCND:USC00411625	CHALK MOUNTAIN TX US	363	32.15	-97.91667	19861125	9999	9999	241	0	0
GHCND:USC00411625	CHALK MOUNTAIN TX US	363	32.15	-97.91667	19861126	9999	9999	13	0	0
GHCND:USC00411625	CHALK MOUNTAIN TX US	363	32.15	-97.91667	19861127	9999	9999	0	0	0
GHCND:USC00411625	CHALK MOUNTAIN TX US	363	32.15	-97.91667	19861128	9999	9999	0	0	0
GHCND:USC00411625	CHALK MOUNTAIN TX US	363	32.15	-97.91667	19861129	9999	9999	0	0	0
GHCND:USC00411625	CHALK MOUNTAIN TX US	363	32.15	-97.91667	19861130	9999	9999	0	0	0
GHCND:USC00411625	CHALK MOUNTAIN TX US	363	32.15	-97.91667	19861201	9999	9999	114	9999	0
GHCND:USC00411625	CHALK MOUNTAIN TX US	363	32.15	-97.91667	19861202	9999	9999	0	0	0
GHCND:USC00411625	CHALK MOUNTAIN TX US	363	32.15	-97.91667	19861203	9999	9999	0	0	0
GHCND:USC00411625	CHALK MOUNTAIN TX US	363	32.15	-97.91667	19861204	9999	9999	0	0	0
GHCND:USC00411625	CHALK MOUNTAIN TX US	363	32.15	-97.91667	19861205	9999	9999	0	0	0
GHCND:USC00411625	CHALK MOUNTAIN TX US	363	32.15	-97.91667	19861206	9999	9999	0	0	0
GHCND:USC00411625	CHALK MOUNTAIN TX US	363	32.15	-97.91667	19861207	9999	9999	102	0	0
GHCND:USC00411625	CHALK MOUNTAIN TX US	363	32.15	-97.91667	19861208	9999	9999	13	0	0
GHCND:USC00411625	CHALK MOUNTAIN TX US	363	32.15	-97.91667	19861209	9999	9999	0	0	0
GHCND:USC00411625	CHALK MOUNTAIN TX US	363	32.15	-97.91667	19861210	9999	9999	0	0	0
GHCND:USC00411625	CHALK MOUNTAIN TX US	363	32.15	-97.91667	19861211	9999	9999	0	0	0
GHCND:USC00411625	CHALK MOUNTAIN TX US	363	32.15	-97.91667	19861212	9999	9999	1146	9999	127
GHCND:USC00411625	CHALK MOUNTAIN TX US	363	32.15	-97.91667	19861213	9999	9999	0	0	0
GHCND:USC00411625	CHALK MOUNTAIN TX US	363	32.15	-97.91667	19861214	9999	9999	25	0	0
GHCND:USC00411625	CHALK MOUNTAIN TX US	363	32.15	-97.91667	19861215	9999	9999	81	0	0
GHCND:USC00411625	CHALK MOUNTAIN TX US	363	32.15	-97.91667	19861216	9999	9999	0	0	0
GHCND:USC00411625	CHALK MOUNTAIN TX US	363	32.15	-97.91667	19861217	9999	9999	0	0	0
GHCND:USC00411625	CHALK MOUNTAIN TX US	363	32.15	-97.91667	19861218	9999	9999	178	0	0
GHCND:USC00411625	CHALK MOUNTAIN TX US	363	32.15	-97.91667	19861219	9999	9999	0	0	0
GHCND:USC00411625	CHALK MOUNTAIN TX US	363	32.15	-97.91667	19861220	9999	9999	0	0	0
GHCND:USC00411625	CHALK MOUNTAIN TX US	363	32.15	-97.91667	19861221	9999	9999	0	0	0
GHCND:USC00411625	CHALK MOUNTAIN TX US	363	32.15	-97.91667	19861222	9999	9999	119	0	0
GHCND:USC00411625	CHALK MOUNTAIN TX US	363	32.15	-97.91667	19861223	9999	9999	102	0	0
GHCND:USC00411625	CHALK MOUNTAIN TX US	363	32.15	-97.91667	19861224	9999	9999	0	0	0
GHCND:USC00411625	CHALK MOUNTAIN TX US	363	32.15	-97.91667	19861225	9999	9999	0	0	0
GHCND:USC00411625	CHALK MOUNTAIN TX US	363	32.15	-97.91667	19861226	9999	9999	0	0	0
GHCND:USC00411625	CHALK MOUNTAIN TX US	363	32.15	-97.91667	19861227	9999	9999	0	0	0

STATION	STATION_NAME	ELEVATION	LATITUDE	LONGITUDE	DATE	DAPR	MDPR	PRCP	SNOW	SNWD
GHCND:USC00411625	CHALK MOUNTAIN TX US	363	32.15	-97.91667	19861228	9999	9999	0	0	0
GHCND:USC00411625	CHALK MOUNTAIN TX US	363	32.15	-97.91667	19861229	9999	9999	0	0	0
GHCND:USC00411625	CHALK MOUNTAIN TX US	363	32.15	-97.91667	19861230	9999	9999	0	0	0
GHCND:USC00411625	CHALK MOUNTAIN TX US	363	32.15	-97.91667	19861231	9999	9999	0	0	0
GHCND:USC00411625	CHALK MOUNTAIN TX US	363	32.15	-97.91667	19870101	9999	9999	0	0	0
GHCND:USC00411625	CHALK MOUNTAIN TX US	363	32.15	-97.91667	19870102	9999	9999	0	0	0
GHCND:USC00411625	CHALK MOUNTAIN TX US	363	32.15	-97.91667	19870103	9999	9999	18	0	0
GHCND:USC00411625	CHALK MOUNTAIN TX US	363	32.15	-97.91667	19870104	9999	9999	0	0	0
GHCND:USC00411625	CHALK MOUNTAIN TX US	363	32.15	-97.91667	19870105	9999	9999	0	0	0
GHCND:USC00411625	CHALK MOUNTAIN TX US	363	32.15	-97.91667	19870106	9999	9999	0	0	0
GHCND:USC00411625	CHALK MOUNTAIN TX US	363	32.15	-97.91667	19870107	9999	9999	0	0	0
GHCND:USC00411625	CHALK MOUNTAIN TX US	363	32.15	-97.91667	19870108	9999	9999	0	0	0
GHCND:USC00411625	CHALK MOUNTAIN TX US	363	32.15	-97.91667	19870109	9999	9999	145	0	0
GHCND:USC00411625	CHALK MOUNTAIN TX US	363	32.15	-97.91667	19870110	9999	9999	0	0	0
GHCND:USC00411625	CHALK MOUNTAIN TX US	363	32.15	-97.91667	19870111	9999	9999	0	0	0
GHCND:USC00411625	CHALK MOUNTAIN TX US	363	32.15	-97.91667	19870112	9999	9999	0	0	0
GHCND:USC00411625	CHALK MOUNTAIN TX US	363	32.15	-97.91667	19870113	9999	9999	0	0	0
GHCND:USC00411625	CHALK MOUNTAIN TX US	363	32.15	-97.91667	19870114	9999	9999	0	0	0
GHCND:USC00411625	CHALK MOUNTAIN TX US	363	32.15	-97.91667	19870115	9999	9999	0	0	0
GHCND:USC00411625	CHALK MOUNTAIN TX US	363	32.15	-97.91667	19870116	9999	9999	0	0	0
GHCND:USC00411625	CHALK MOUNTAIN TX US	363	32.15	-97.91667	19870117	9999	9999	8	9999	0
GHCND:USC00411625	CHALK MOUNTAIN TX US	363	32.15	-97.91667	19870118	9999	9999	163	9999	0
GHCND:USC00411625	CHALK MOUNTAIN TX US	363	32.15	-97.91667	19870119	9999	9999	0	9999	0
GHCND:USC00411625	CHALK MOUNTAIN TX US	363	32.15	-97.91667	19870120	9999	9999	0	0	0
GHCND:USC00411625	CHALK MOUNTAIN TX US	363	32.15	-97.91667	19870121	9999	9999	0	0	0
GHCND:USC00411625	CHALK MOUNTAIN TX US	363	32.15	-97.91667	19870122	9999	9999	0	0	0
GHCND:USC00411625	CHALK MOUNTAIN TX US	363	32.15	-97.91667	19870123	9999	9999	0	0	0
GHCND:USC00411625	CHALK MOUNTAIN TX US	363	32.15	-97.91667	19870124	9999	9999	0	0	0
GHCND:USC00411625	CHALK MOUNTAIN TX US	363	32.15	-97.91667	19870125	9999	9999	0	0	0
GHCND:USC00411625	CHALK MOUNTAIN TX US	363	32.15	-97.91667	19870126	9999	9999	0	0	0
GHCND:USC00411625	CHALK MOUNTAIN TX US	363	32.15	-97.91667	19870127	9999	9999	0	0	0
GHCND:USC00411625	CHALK MOUNTAIN TX US	363	32.15	-97.91667	19870128	9999	9999	0	0	0
GHCND:USC00411625	CHALK MOUNTAIN TX US	363	32.15	-97.91667	19870129	9999	9999	0	0	0
GHCND:USC00411625	CHALK MOUNTAIN TX US	363	32.15	-97.91667	19870130	9999	9999	0	0	0
GHCND:USC00411625	CHALK MOUNTAIN TX US	363	32.15	-97.91667	19870131	9999	9999	0	0	0
GHCND:USC00411625	CHALK MOUNTAIN TX US	363	32.15	-97.91667	19870201	9999	9999	107	0	0
GHCND:USC00411625	CHALK MOUNTAIN TX US	363	32.15	-97.91667	19870202	9999	9999	8	0	0
GHCND:USC00411625	CHALK MOUNTAIN TX US	363	32.15	-97.91667	19870203	9999	9999	0	0	0
GHCND:USC00411625	CHALK MOUNTAIN TX US	363	32.15	-97.91667	19870204	9999	9999	0	0	0
GHCND:USC00411625	CHALK MOUNTAIN TX US	363	32.15	-97.91667	19870205	9999	9999	0	0	0
GHCND:USC00411625	CHALK MOUNTAIN TX US	363	32.15	-97.91667	19870206	9999	9999	102	0	0
GHCND:USC00411625	CHALK MOUNTAIN TX US	363	32.15	-97.91667	19870207	9999	9999	0	0	0

STATION	STATION_NAME	ELEVATION	LATITUDE	LONGITUDE	DATE	DAPR	MDPR	PRCP	SNOW	SNWD
GHCND:USC00411625	CHALK MOUNTAIN TX US	363	32.15	-97.91667	19870208	9999	9999	0	0	0
GHCND:USC00411625	CHALK MOUNTAIN TX US	363	32.15	-97.91667	19870209	9999	9999	0	0	0
GHCND:USC00411625	CHALK MOUNTAIN TX US	363	32.15	-97.91667	19870210	9999	9999	0	0	0
GHCND:USC00411625	CHALK MOUNTAIN TX US	363	32.15	-97.91667	19870211	9999	9999	0	0	0
GHCND:USC00411625	CHALK MOUNTAIN TX US	363	32.15	-97.91667	19870212	9999	9999	0	0	0
GHCND:USC00411625	CHALK MOUNTAIN TX US	363	32.15	-97.91667	19870213	9999	9999	0	0	0
GHCND:USC00411625	CHALK MOUNTAIN TX US	363	32.15	-97.91667	19870214	9999	9999	0	0	0
GHCND:USC00411625	CHALK MOUNTAIN TX US	363	32.15	-97.91667	19870215	9999	9999	104	0	0
GHCND:USC00411625	CHALK MOUNTAIN TX US	363	32.15	-97.91667	19870216	9999	9999	8	0	0
GHCND:USC00411625	CHALK MOUNTAIN TX US	363	32.15	-97.91667	19870217	9999	9999	0	0	0
GHCND:USC00411625	CHALK MOUNTAIN TX US	363	32.15	-97.91667	19870218	9999	9999	0	0	0
GHCND:USC00411625	CHALK MOUNTAIN TX US	363	32.15	-97.91667	19870219	9999	9999	0	0	0
GHCND:USC00411625	CHALK MOUNTAIN TX US	363	32.15	-97.91667	19870220	9999	9999	269	0	0
GHCND:USC00411625	CHALK MOUNTAIN TX US	363	32.15	-97.91667	19870221	9999	9999	15	0	0
GHCND:USC00411625	CHALK MOUNTAIN TX US	363	32.15	-97.91667	19870222	9999	9999	0	0	0
GHCND:USC00411625	CHALK MOUNTAIN TX US	363	32.15	-97.91667	19870223	9999	9999	0	0	0
GHCND:USC00411625	CHALK MOUNTAIN TX US	363	32.15	-97.91667	19870224	9999	9999	117	0	0
GHCND:USC00411625	CHALK MOUNTAIN TX US	363	32.15	-97.91667	19870225	9999	9999	5	0	0
GHCND:USC00411625	CHALK MOUNTAIN TX US	363	32.15	-97.91667	19870226	9999	9999	124	0	0
GHCND:USC00411625	CHALK MOUNTAIN TX US	363	32.15	-97.91667	19870227	9999	9999	84	0	0
GHCND:USC00411625	CHALK MOUNTAIN TX US	363	32.15	-97.91667	19870228	9999	9999	203	0	0
GHCND:USC00411625	CHALK MOUNTAIN TX US	363	32.15	-97.91667	19870301	9999	9999	0	0	0
GHCND:USC00411625	CHALK MOUNTAIN TX US	363	32.15	-97.91667	19870302	9999	9999	0	0	0
GHCND:USC00411625	CHALK MOUNTAIN TX US	363	32.15	-97.91667	19870303	9999	9999	0	0	0
GHCND:USC00411625	CHALK MOUNTAIN TX US	363	32.15	-97.91667	19870304	9999	9999	0	0	0
GHCND:USC00411625	CHALK MOUNTAIN TX US	363	32.15	-97.91667	19870305	9999	9999	0	0	0
GHCND:USC00411625	CHALK MOUNTAIN TX US	363	32.15	-97.91667	19870306	9999	9999	0	0	0
GHCND:USC00411625	CHALK MOUNTAIN TX US	363	32.15	-97.91667	19870307	9999	9999	0	0	0
GHCND:USC00411625	CHALK MOUNTAIN TX US	363	32.15	-97.91667	19870308	9999	9999	0	0	0
GHCND:USC00411625	CHALK MOUNTAIN TX US	363	32.15	-97.91667	19870309	9999	9999	0	0	0
GHCND:USC00411625	CHALK MOUNTAIN TX US	363	32.15	-97.91667	19870310	9999	9999	0	0	0
GHCND:USC00411625	CHALK MOUNTAIN TX US	363	32.15	-97.91667	19870311	9999	9999	53	0	0
GHCND:USC00411625	CHALK MOUNTAIN TX US	363	32.15	-97.91667	19870312	9999	9999	0	0	0
GHCND:USC00411625	CHALK MOUNTAIN TX US	363	32.15	-97.91667	19870313	9999	9999	0	0	0
GHCND:USC00411625	CHALK MOUNTAIN TX US	363	32.15	-97.91667	19870314	9999	9999	0	0	0
GHCND:USC00411625	CHALK MOUNTAIN TX US	363	32.15	-97.91667	19870315	9999	9999	0	0	0
GHCND:USC00411625	CHALK MOUNTAIN TX US	363	32.15	-97.91667	19870316	9999	9999	0	0	0
GHCND:USC00411625	CHALK MOUNTAIN TX US	363	32.15	-97.91667	19870317	9999	9999	203	0	0
GHCND:USC00411625	CHALK MOUNTAIN TX US	363	32.15	-97.91667	19870318	9999	9999	0	0	0
GHCND:USC00411625	CHALK MOUNTAIN TX US	363	32.15	-97.91667	19870319	9999	9999	0	0	0
GHCND:USC00411625	CHALK MOUNTAIN TX US	363	32.15	-97.91667	19870320	9999	9999	0	0	0
GHCND:USC00411625	CHALK MOUNTAIN TX US	363	32.15	-97.91667	19870321	9999	9999	0	0	0

STATION	STATION_NAME	ELEVATION	LATITUDE	LONGITUDE	DATE	DAPR	MDPR	PRCP	SNOW	SNWD
GHCND:USC00411625	CHALK MOUNTAIN TX US	363	32.15	-97.91667	19870322	9999	9999	30	0	0
GHCND:USC00411625	CHALK MOUNTAIN TX US	363	32.15	-97.91667	19870323	9999	9999	58	0	0
GHCND:USC00411625	CHALK MOUNTAIN TX US	363	32.15	-97.91667	19870324	9999	9999	0	0	0
GHCND:USC00411625	CHALK MOUNTAIN TX US	363	32.15	-97.91667	19870325	9999	9999	0	0	0
GHCND:USC00411625	CHALK MOUNTAIN TX US	363	32.15	-97.91667	19870326	9999	9999	0	0	0
GHCND:USC00411625	CHALK MOUNTAIN TX US	363	32.15	-97.91667	19870327	9999	9999	0	0	0
GHCND:USC00411625	CHALK MOUNTAIN TX US	363	32.15	-97.91667	19870328	9999	9999	0	0	0
GHCND:USC00411625	CHALK MOUNTAIN TX US	363	32.15	-97.91667	19870329	9999	9999	10	0	0
GHCND:USC00411625	CHALK MOUNTAIN TX US	363	32.15	-97.91667	19870330	9999	9999	25	0	0
GHCND:USC00411625	CHALK MOUNTAIN TX US	363	32.15	-97.91667	19870331	9999	9999	0	0	0
GHCND:USC00411625	CHALK MOUNTAIN TX US	363	32.15	-97.91667	19870401	9999	9999	0	0	0
GHCND:USC00411625	CHALK MOUNTAIN TX US	363	32.15	-97.91667	19870402	9999	9999	0	0	0
GHCND:USC00411625	CHALK MOUNTAIN TX US	363	32.15	-97.91667	19870403	9999	9999	0	0	0
GHCND:USC00411625	CHALK MOUNTAIN TX US	363	32.15	-97.91667	19870404	9999	9999	0	0	0
GHCND:USC00411625	CHALK MOUNTAIN TX US	363	32.15	-97.91667	19870405	9999	9999	0	0	0
GHCND:USC00411625	CHALK MOUNTAIN TX US	363	32.15	-97.91667	19870406	9999	9999	64	0	0
GHCND:USC00411625	CHALK MOUNTAIN TX US	363	32.15	-97.91667	19870407	9999	9999	0	0	0
GHCND:USC00411625	CHALK MOUNTAIN TX US	363	32.15	-97.91667	19870408	9999	9999	0	0	0
GHCND:USC00411625	CHALK MOUNTAIN TX US	363	32.15	-97.91667	19870409	9999	9999	0	0	0
GHCND:USC00411625	CHALK MOUNTAIN TX US	363	32.15	-97.91667	19870410	9999	9999	0	0	0
GHCND:USC00411625	CHALK MOUNTAIN TX US	363	32.15	-97.91667	19870411	9999	9999	0	0	0
GHCND:USC00411625	CHALK MOUNTAIN TX US	363	32.15	-97.91667	19870412	9999	9999	0	0	0
GHCND:USC00411625	CHALK MOUNTAIN TX US	363	32.15	-97.91667	19870413	9999	9999	0	0	0
GHCND:USC00411625	CHALK MOUNTAIN TX US	363	32.15	-97.91667	19870414	9999	9999	0	0	0
GHCND:USC00411625	CHALK MOUNTAIN TX US	363	32.15	-97.91667	19870415	9999	9999	0	0	0
GHCND:USC00411625	CHALK MOUNTAIN TX US	363	32.15	-97.91667	19870416	9999	9999	0	0	0
GHCND:USC00411625	CHALK MOUNTAIN TX US	363	32.15	-97.91667	19870417	9999	9999	0	0	0
GHCND:USC00411625	CHALK MOUNTAIN TX US	363	32.15	-97.91667	19870418	9999	9999	0	0	0
GHCND:USC00411625	CHALK MOUNTAIN TX US	363	32.15	-97.91667	19870419	9999	9999	0	0	0
GHCND:USC00411625	CHALK MOUNTAIN TX US	363	32.15	-97.91667	19870420	9999	9999	0	0	0
GHCND:USC00411625	CHALK MOUNTAIN TX US	363	32.15	-97.91667	19870421	9999	9999	0	0	0
GHCND:USC00411625	CHALK MOUNTAIN TX US	363	32.15	-97.91667	19870422	9999	9999	5	0	0
GHCND:USC00411625	CHALK MOUNTAIN TX US	363	32.15	-97.91667	19870423	9999	9999	0	0	0
GHCND:USC00411625	CHALK MOUNTAIN TX US	363	32.15	-97.91667	19870424	9999	9999	0	0	0
GHCND:USC00411625	CHALK MOUNTAIN TX US	363	32.15	-97.91667	19870425	9999	9999	0	0	0
GHCND:USC00411625	CHALK MOUNTAIN TX US	363	32.15	-97.91667	19870426	9999	9999	0	0	0
GHCND:USC00411625	CHALK MOUNTAIN TX US	363	32.15	-97.91667	19870427	9999	9999	0	0	0
GHCND:USC00411625	CHALK MOUNTAIN TX US	363	32.15	-97.91667	19870428	9999	9999	0	0	0
GHCND:USC00411625	CHALK MOUNTAIN TX US	363	32.15	-97.91667	19870429	9999	9999	0	0	0
GHCND:USC00411625	CHALK MOUNTAIN TX US	363	32.15	-97.91667	19870430	9999	9999	0	0	0
GHCND:USC00411625	CHALK MOUNTAIN TX US	363	32.15	-97.91667	19870501	9999	9999	8	0	0
GHCND:USC00411625	CHALK MOUNTAIN TX US	363	32.15	-97.91667	19870502	9999	9999	56	0	0

STATION	STATION_NAME	ELEVATION	LATITUDE	LONGITUDE	DATE	DAPR	MDPR	PRCP	SNOW	SNWD
GHCND:USC00411625	CHALK MOUNTAIN TX US	363	32.15	-97.91667	19870503	9999	9999	25	0	0
GHCND:USC00411625	CHALK MOUNTAIN TX US	363	32.15	-97.91667	19870504	9999	9999	89	0	0
GHCND:USC00411625	CHALK MOUNTAIN TX US	363	32.15	-97.91667	19870505	9999	9999	0	0	0
GHCND:USC00411625	CHALK MOUNTAIN TX US	363	32.15	-97.91667	19870506	9999	9999	0	0	0
GHCND:USC00411625	CHALK MOUNTAIN TX US	363	32.15	-97.91667	19870507	9999	9999	0	0	0
GHCND:USC00411625	CHALK MOUNTAIN TX US	363	32.15	-97.91667	19870508	9999	9999	0	0	0
GHCND:USC00411625	CHALK MOUNTAIN TX US	363	32.15	-97.91667	19870509	9999	9999	76	0	0
GHCND:USC00411625	CHALK MOUNTAIN TX US	363	32.15	-97.91667	19870510	9999	9999	0	0	0
GHCND:USC00411625	CHALK MOUNTAIN TX US	363	32.15	-97.91667	19870511	9999	9999	0	0	0
GHCND:USC00411625	CHALK MOUNTAIN TX US	363	32.15	-97.91667	19870512	9999	9999	0	0	0
GHCND:USC00411625	CHALK MOUNTAIN TX US	363	32.15	-97.91667	19870513	9999	9999	0	0	0
GHCND:USC00411625	CHALK MOUNTAIN TX US	363	32.15	-97.91667	19870514	9999	9999	0	0	0
GHCND:USC00411625	CHALK MOUNTAIN TX US	363	32.15	-97.91667	19870515	9999	9999	3	0	0
GHCND:USC00411625	CHALK MOUNTAIN TX US	363	32.15	-97.91667	19870516	9999	9999	246	0	0
GHCND:USC00411625	CHALK MOUNTAIN TX US	363	32.15	-97.91667	19870517	9999	9999	0	0	0
GHCND:USC00411625	CHALK MOUNTAIN TX US	363	32.15	-97.91667	19870518	9999	9999	0	0	0
GHCND:USC00411625	CHALK MOUNTAIN TX US	363	32.15	-97.91667	19870519	9999	9999	0	0	0
GHCND:USC00411625	CHALK MOUNTAIN TX US	363	32.15	-97.91667	19870520	9999	9999	203	0	0
GHCND:USC00411625	CHALK MOUNTAIN TX US	363	32.15	-97.91667	19870521	9999	9999	0	0	0
GHCND:USC00411625	CHALK MOUNTAIN TX US	363	32.15	-97.91667	19870522	9999	9999	0	0	0
GHCND:USC00411625	CHALK MOUNTAIN TX US	363	32.15	-97.91667	19870523	9999	9999	0	0	0
GHCND:USC00411625	CHALK MOUNTAIN TX US	363	32.15	-97.91667	19870524	9999	9999	203	0	0
GHCND:USC00411625	CHALK MOUNTAIN TX US	363	32.15	-97.91667	19870525	9999	9999	0	0	0
GHCND:USC00411625	CHALK MOUNTAIN TX US	363	32.15	-97.91667	19870526	9999	9999	0	0	0
GHCND:USC00411625	CHALK MOUNTAIN TX US	363	32.15	-97.91667	19870527	9999	9999	0	0	0
GHCND:USC00411625	CHALK MOUNTAIN TX US	363	32.15	-97.91667	19870528	9999	9999	58	0	0
GHCND:USC00411625	CHALK MOUNTAIN TX US	363	32.15	-97.91667	19870529	9999	9999	851	0	0
GHCND:USC00411625	CHALK MOUNTAIN TX US	363	32.15	-97.91667	19870530	9999	9999	0	0	0
GHCND:USC00411625	CHALK MOUNTAIN TX US	363	32.15	-97.91667	19870531	9999	9999	0	0	0
GHCND:USC00411625	CHALK MOUNTAIN TX US	363	32.15	-97.91667	19870601	9999	9999	0	0	0
GHCND:USC00411625	CHALK MOUNTAIN TX US	363	32.15	-97.91667	19870602	9999	9999	0	0	0
GHCND:USC00411625	CHALK MOUNTAIN TX US	363	32.15	-97.91667	19870603	9999	9999	69	0	0
GHCND:USC00411625	CHALK MOUNTAIN TX US	363	32.15	-97.91667	19870604	9999	9999	56	0	0
GHCND:USC00411625	CHALK MOUNTAIN TX US	363	32.15	-97.91667	19870605	9999	9999	0	0	0
GHCND:USC00411625	CHALK MOUNTAIN TX US	363	32.15	-97.91667	19870606	9999	9999	0	0	0
GHCND:USC00411625	CHALK MOUNTAIN TX US	363	32.15	-97.91667	19870607	9999	9999	0	0	0
GHCND:USC00411625	CHALK MOUNTAIN TX US	363	32.15	-97.91667	19870608	9999	9999	0	0	0
GHCND:USC00411625	CHALK MOUNTAIN TX US	363	32.15	-97.91667	19870609	9999	9999	51	0	0
GHCND:USC00411625	CHALK MOUNTAIN TX US	363	32.15	-97.91667	19870610	9999	9999	183	0	0
GHCND:USC00411625	CHALK MOUNTAIN TX US	363	32.15	-97.91667	19870611	9999	9999	305	0	0
GHCND:USC00411625	CHALK MOUNTAIN TX US	363	32.15	-97.91667	19870612	9999	9999	84	0	0
GHCND:USC00411625	CHALK MOUNTAIN TX US	363	32.15	-97.91667	19870613	9999	9999	51	0	0

STATION	STATION_NAME	ELEVATION	LATITUDE	LONGITUDE	DATE	DAPR	MDPR	PRCP	SNOW	SNWD
GHCND:USC00411625	CHALK MOUNTAIN TX US	363	32.15	-97.91667	19870614	9999	9999	5	0	0
GHCND:USC00411625	CHALK MOUNTAIN TX US	363	32.15	-97.91667	19870615	9999	9999	0	0	0
GHCND:USC00411625	CHALK MOUNTAIN TX US	363	32.15	-97.91667	19870616	9999	9999	0	0	0
GHCND:USC00411625	CHALK MOUNTAIN TX US	363	32.15	-97.91667	19870617	9999	9999	0	0	0
GHCND:USC00411625	CHALK MOUNTAIN TX US	363	32.15	-97.91667	19870618	9999	9999	69	0	0
GHCND:USC00411625	CHALK MOUNTAIN TX US	363	32.15	-97.91667	19870619	9999	9999	0	0	0
GHCND:USC00411625	CHALK MOUNTAIN TX US	363	32.15	-97.91667	19870620	9999	9999	0	0	0
GHCND:USC00411625	CHALK MOUNTAIN TX US	363	32.15	-97.91667	19870621	9999	9999	69	0	0
GHCND:USC00411625	CHALK MOUNTAIN TX US	363	32.15	-97.91667	19870622	9999	9999	0	0	0
GHCND:USC00411625	CHALK MOUNTAIN TX US	363	32.15	-97.91667	19870623	9999	9999	0	0	0
GHCND:USC00411625	CHALK MOUNTAIN TX US	363	32.15	-97.91667	19870624	9999	9999	0	0	0
GHCND:USC00411625	CHALK MOUNTAIN TX US	363	32.15	-97.91667	19870625	9999	9999	0	0	0
GHCND:USC00411625	CHALK MOUNTAIN TX US	363	32.15	-97.91667	19870626	9999	9999	0	0	0
GHCND:USC00411625	CHALK MOUNTAIN TX US	363	32.15	-97.91667	19870627	9999	9999	0	0	0
GHCND:USC00411625	CHALK MOUNTAIN TX US	363	32.15	-97.91667	19870628	9999	9999	0	0	0
GHCND:USC00411625	CHALK MOUNTAIN TX US	363	32.15	-97.91667	19870629	9999	9999	0	0	0
GHCND:USC00411625	CHALK MOUNTAIN TX US	363	32.15	-97.91667	19870630	9999	9999	30	0	0
GHCND:USC00411625	CHALK MOUNTAIN TX US	363	32.15	-97.91667	19870701	9999	9999	0	0	0
GHCND:USC00411625	CHALK MOUNTAIN TX US	363	32.15	-97.91667	19870702	9999	9999	0	0	0
GHCND:USC00411625	CHALK MOUNTAIN TX US	363	32.15	-97.91667	19870703	9999	9999	191	0	0
GHCND:USC00411625	CHALK MOUNTAIN TX US	363	32.15	-97.91667	19870704	9999	9999	0	0	0
GHCND:USC00411625	CHALK MOUNTAIN TX US	363	32.15	-97.91667	19870705	9999	9999	0	0	0
GHCND:USC00411625	CHALK MOUNTAIN TX US	363	32.15	-97.91667	19870706	9999	9999	0	0	0
GHCND:USC00411625	CHALK MOUNTAIN TX US	363	32.15	-97.91667	19870707	9999	9999	0	0	0
GHCND:USC00411625	CHALK MOUNTAIN TX US	363	32.15	-97.91667	19870708	9999	9999	0	0	0
GHCND:USC00411625	CHALK MOUNTAIN TX US	363	32.15	-97.91667	19870709	9999	9999	0	0	0
GHCND:USC00411625	CHALK MOUNTAIN TX US	363	32.15	-97.91667	19870710	9999	9999	0	0	0
GHCND:USC00411625	CHALK MOUNTAIN TX US	363	32.15	-97.91667	19870711	9999	9999	0	0	0
GHCND:USC00411625	CHALK MOUNTAIN TX US	363	32.15	-97.91667	19870712	9999	9999	0	0	0
GHCND:USC00411625	CHALK MOUNTAIN TX US	363	32.15	-97.91667	19870713	9999	9999	0	0	0
GHCND:USC00411625	CHALK MOUNTAIN TX US	363	32.15	-97.91667	19870714	9999	9999	8	0	0
GHCND:USC00411625	CHALK MOUNTAIN TX US	363	32.15	-97.91667	19870715	9999	9999	0	0	0
GHCND:USC00411625	CHALK MOUNTAIN TX US	363	32.15	-97.91667	19870716	9999	9999	64	0	0
GHCND:USC00411625	CHALK MOUNTAIN TX US	363	32.15	-97.91667	19870717	9999	9999	84	0	0
GHCND:USC00411625	CHALK MOUNTAIN TX US	363	32.15	-97.91667	19870718	9999	9999	0	0	0
GHCND:USC00411625	CHALK MOUNTAIN TX US	363	32.15	-97.91667	19870719	9999	9999	0	0	0
GHCND:USC00411625	CHALK MOUNTAIN TX US	363	32.15	-97.91667	19870720	9999	9999	0	0	0
GHCND:USC00411625	CHALK MOUNTAIN TX US	363	32.15	-97.91667	19870721	9999	9999	0	0	0
GHCND:USC00411625	CHALK MOUNTAIN TX US	363	32.15	-97.91667	19870722	9999	9999	0	0	0
GHCND:USC00411625	CHALK MOUNTAIN TX US	363	32.15	-97.91667	19870723	9999	9999	0	0	0
GHCND:USC00411625	CHALK MOUNTAIN TX US	363	32.15	-97.91667	19870724	9999	9999	0	0	0
GHCND:USC00411625	CHALK MOUNTAIN TX US	363	32.15	-97.91667	19870725	9999	9999	0	0	0



STATION	STATION_NAME	ELEVATION	LATITUDE	LONGITUDE	DATE	DAPR	MDPR	PRCP	SNOW	SNWD
GHCND:USC00411625	CHALK MOUNTAIN TX US	363	32.15	-97.91667	19870906	9999	9999	0	0	0
GHCND:USC00411625	CHALK MOUNTAIN TX US	363	32.15	-97.91667	19870907	9999	9999	0	0	0
GHCND:USC00411625	CHALK MOUNTAIN TX US	363	32.15	-97.91667	19870908	9999	9999	157	0	0
GHCND:USC00411625	CHALK MOUNTAIN TX US	363	32.15	-97.91667	19870909	9999	9999	0	0	0
GHCND:USC00411625	CHALK MOUNTAIN TX US	363	32.15	-97.91667	19870910	9999	9999	0	0	0
GHCND:USC00411625	CHALK MOUNTAIN TX US	363	32.15	-97.91667	19870911	9999	9999	0	0	0
GHCND:USC00411625	CHALK MOUNTAIN TX US	363	32.15	-97.91667	19870912	9999	9999	0	0	0
GHCND:USC00411625	CHALK MOUNTAIN TX US	363	32.15	-97.91667	19870913	9999	9999	170	0	0
GHCND:USC00411625	CHALK MOUNTAIN TX US	363	32.15	-97.91667	19870914	9999	9999	0	0	0
GHCND:USC00411625	CHALK MOUNTAIN TX US	363	32.15	-97.91667	19870915	9999	9999	0	0	0
GHCND:USC00411625	CHALK MOUNTAIN TX US	363	32.15	-97.91667	19870916	9999	9999	89	0	0
GHCND:USC00411625	CHALK MOUNTAIN TX US	363	32.15	-97.91667	19870917	9999	9999	0	0	0
GHCND:USC00411625	CHALK MOUNTAIN TX US	363	32.15	-97.91667	19870918	9999	9999	18	0	0
GHCND:USC00411625	CHALK MOUNTAIN TX US	363	32.15	-97.91667	19870919	9999	9999	203	0	0
GHCND:USC00411625	CHALK MOUNTAIN TX US	363	32.15	-97.91667	19870920	9999	9999	0	0	0
GHCND:USC00411625	CHALK MOUNTAIN TX US	363	32.15	-97.91667	19870921	9999	9999	0	0	0
GHCND:USC00411625	CHALK MOUNTAIN TX US	363	32.15	-97.91667	19870922	9999	9999	0	0	0
GHCND:USC00411625	CHALK MOUNTAIN TX US	363	32.15	-97.91667	19870923	9999	9999	0	0	0
GHCND:USC00411625	CHALK MOUNTAIN TX US	363	32.15	-97.91667	19870924	9999	9999	0	0	0
GHCND:USC00411625	CHALK MOUNTAIN TX US	363	32.15	-97.91667	19870925	9999	9999	0	0	0
GHCND:USC00411625	CHALK MOUNTAIN TX US	363	32.15	-97.91667	19870926	9999	9999	0	0	0
GHCND:USC00411625	CHALK MOUNTAIN TX US	363	32.15	-97.91667	19870927	9999	9999	0	0	0
GHCND:USC00411625	CHALK MOUNTAIN TX US	363	32.15	-97.91667	19870928	9999	9999	0	0	0
GHCND:USC00411625	CHALK MOUNTAIN TX US	363	32.15	-97.91667	19870929	9999	9999	0	0	0
GHCND:USC00411625	CHALK MOUNTAIN TX US	363	32.15	-97.91667	19870930	9999	9999	0	0	0
GHCND:USC00411625	CHALK MOUNTAIN TX US	363	32.15	-97.91667	19871001	9999	9999	0	0	0
GHCND:USC00411625	CHALK MOUNTAIN TX US	363	32.15	-97.91667	19871002	9999	9999	0	0	0
GHCND:USC00411625	CHALK MOUNTAIN TX US	363	32.15	-97.91667	19871003	9999	9999	0	0	0
GHCND:USC00411625	CHALK MOUNTAIN TX US	363	32.15	-97.91667	19871004	9999	9999	0	0	0
GHCND:USC00411625	CHALK MOUNTAIN TX US	363	32.15	-97.91667	19871005	9999	9999	0	0	0
GHCND:USC00411625	CHALK MOUNTAIN TX US	363	32.15	-97.91667	19871006	9999	9999	0	0	0
GHCND:USC00411625	CHALK MOUNTAIN TX US	363	32.15	-97.91667	19871007	9999	9999	0	0	0
GHCND:USC00411625	CHALK MOUNTAIN TX US	363	32.15	-97.91667	19871008	9999	9999	0	0	0
GHCND:USC00411625	CHALK MOUNTAIN TX US	363	32.15	-97.91667	19871009	9999	9999	0	0	0
GHCND:USC00411625	CHALK MOUNTAIN TX US	363	32.15	-97.91667	19871010	9999	9999	0	0	0
GHCND:USC00411625	CHALK MOUNTAIN TX US	363	32.15	-97.91667	19871011	9999	9999	0	0	0
GHCND:USC00411625	CHALK MOUNTAIN TX US	363	32.15	-97.91667	19871012	9999	9999	0	0	0
GHCND:USC00411625	CHALK MOUNTAIN TX US	363	32.15	-97.91667	19871013	9999	9999	0	0	0
GHCND:USC00411625	CHALK MOUNTAIN TX US	363	32.15	-97.91667	19871014	9999	9999	0	0	0
GHCND:USC00411625	CHALK MOUNTAIN TX US	363	32.15	-97.91667	19871015	9999	9999	0	0	0
GHCND:USC00411625	CHALK MOUNTAIN TX US	363	32.15	-97.91667	19871016	9999	9999	0	0	0
GHCND:USC00411625	CHALK MOUNTAIN TX US	363	32.15	-97.91667	19871017	9999	9999	0	0	0



STATION	STATION_NAME	ELEVATION	LATITUDE	LONGITUDE	DATE	DAPR	MDPR	PRCP	SNOW	SNWD
GHCND:USC00411625	CHALK MOUNTAIN TX US	363	32.15	-97.91667	19871018	9999	9999	0	0	0
GHCND:USC00411625	CHALK MOUNTAIN TX US	363	32.15	-97.91667	19871019	9999	9999	279	0	0
GHCND:USC00411625	CHALK MOUNTAIN TX US	363	32.15	-97.91667	19871020	9999	9999	0	0	0
GHCND:USC00411625	CHALK MOUNTAIN TX US	363	32.15	-97.91667	19871021	9999	9999	0	0	0
GHCND:USC00411625	CHALK MOUNTAIN TX US	363	32.15	-97.91667	19871022	9999	9999	0	0	0
GHCND:USC00411625	CHALK MOUNTAIN TX US	363	32.15	-97.91667	19871023	9999	9999	0	0	0
GHCND:USC00411625	CHALK MOUNTAIN TX US	363	32.15	-97.91667	19871024	9999	9999	0	0	0
GHCND:USC00411625	CHALK MOUNTAIN TX US	363	32.15	-97.91667	19871025	9999	9999	10	0	0
GHCND:USC00411625	CHALK MOUNTAIN TX US	363	32.15	-97.91667	19871026	9999	9999	0	0	0
GHCND:USC00411625	CHALK MOUNTAIN TX US	363	32.15	-97.91667	19871027	9999	9999	0	0	0
GHCND:USC00411625	CHALK MOUNTAIN TX US	363	32.15	-97.91667	19871028	9999	9999	0	0	0
GHCND:USC00411625	CHALK MOUNTAIN TX US	363	32.15	-97.91667	19871029	9999	9999	0	0	0
GHCND:USC00411625	CHALK MOUNTAIN TX US	363	32.15	-97.91667	19871030	9999	9999	0	0	0
GHCND:USC00411625	CHALK MOUNTAIN TX US	363	32.15	-97.91667	19871031	9999	9999	0	0	0
GHCND:USC00411625	CHALK MOUNTAIN TX US	363	32.15	-97.91667	19871101	9999	9999	0	0	0
GHCND:USC00411625	CHALK MOUNTAIN TX US	363	32.15	-97.91667	19871102	9999	9999	0	0	0
GHCND:USC00411625	CHALK MOUNTAIN TX US	363	32.15	-97.91667	19871103	9999	9999	0	0	0
GHCND:USC00411625	CHALK MOUNTAIN TX US	363	32.15	-97.91667	19871104	9999	9999	0	0	0
GHCND:USC00411625	CHALK MOUNTAIN TX US	363	32.15	-97.91667	19871105	9999	9999	0	0	0
GHCND:USC00411625	CHALK MOUNTAIN TX US	363	32.15	-97.91667	19871106	9999	9999	0	0	0
GHCND:USC00411625	CHALK MOUNTAIN TX US	363	32.15	-97.91667	19871107	9999	9999	0	0	0
GHCND:USC00411625	CHALK MOUNTAIN TX US	363	32.15	-97.91667	19871108	9999	9999	109	0	0
GHCND:USC00411625	CHALK MOUNTAIN TX US	363	32.15	-97.91667	19871109	9999	9999	0	0	0
GHCND:USC00411625	CHALK MOUNTAIN TX US	363	32.15	-97.91667	19871110	9999	9999	0	0	0
GHCND:USC00411625	CHALK MOUNTAIN TX US	363	32.15	-97.91667	19871111	9999	9999	0	0	0
GHCND:USC00411625	CHALK MOUNTAIN TX US	363	32.15	-97.91667	19871112	9999	9999	0	0	0
GHCND:USC00411625	CHALK MOUNTAIN TX US	363	32.15	-97.91667	19871113	9999	9999	0	0	0
GHCND:USC00411625	CHALK MOUNTAIN TX US	363	32.15	-97.91667	19871114	9999	9999	0	0	0
GHCND:USC00411625	CHALK MOUNTAIN TX US	363	32.15	-97.91667	19871115	9999	9999	0	0	0
GHCND:USC00411625	CHALK MOUNTAIN TX US	363	32.15	-97.91667	19871116	9999	9999	267	0	0
GHCND:USC00411625	CHALK MOUNTAIN TX US	363	32.15	-97.91667	19871117	9999	9999	5	0	0
GHCND:USC00411625	CHALK MOUNTAIN TX US	363	32.15	-97.91667	19871118	9999	9999	0	0	0
GHCND:USC00411625	CHALK MOUNTAIN TX US	363	32.15	-97.91667	19871119	9999	9999	0	0	0
GHCND:USC00411625	CHALK MOUNTAIN TX US	363	32.15	-97.91667	19871120	9999	9999	0	0	0
GHCND:USC00411625	CHALK MOUNTAIN TX US	363	32.15	-97.91667	19871121	9999	9999	0	0	0
GHCND:USC00411625	CHALK MOUNTAIN TX US	363	32.15	-97.91667	19871122	9999	9999	0	0	0
GHCND:USC00411625	CHALK MOUNTAIN TX US	363	32.15	-97.91667	19871123	9999	9999	10	0	0
GHCND:USC00411625	CHALK MOUNTAIN TX US	363	32.15	-97.91667	19871124	9999	9999	0	0	0
GHCND:USC00411625	CHALK MOUNTAIN TX US	363	32.15	-97.91667	19871125	9999	9999	76	0	0
GHCND:USC00411625	CHALK MOUNTAIN TX US	363	32.15	-97.91667	19871126	9999	9999	0	0	0
GHCND:USC00411625	CHALK MOUNTAIN TX US	363	32.15	-97.91667	19871127	9999	9999	64	0	0
GHCND:USC00411625	CHALK MOUNTAIN TX US	363	32.15	-97.91667	19871128	9999	9999	0	0	0

STATION	STATION_NAME	ELEVATION	LATITUDE	LONGITUDE	DATE	DAPR	MDPR	PRCP	SNOW	SNWD
GHCND:USC00411625	CHALK MOUNTAIN TX US	363	32.15	-97.91667	19871129	9999	9999	0	0	0
GHCND:USC00411625	CHALK MOUNTAIN TX US	363	32.15	-97.91667	19871130	9999	9999	0	0	0
GHCND:USC00411625	CHALK MOUNTAIN TX US	363	32.15	-97.91667	19871201	9999	9999	0	0	0
GHCND:USC00411625	CHALK MOUNTAIN TX US	363	32.15	-97.91667	19871202	9999	9999	0	0	0
GHCND:USC00411625	CHALK MOUNTAIN TX US	363	32.15	-97.91667	19871203	9999	9999	0	0	0
GHCND:USC00411625	CHALK MOUNTAIN TX US	363	32.15	-97.91667	19871204	9999	9999	0	0	0
GHCND:USC00411625	CHALK MOUNTAIN TX US	363	32.15	-97.91667	19871205	9999	9999	0	0	0
GHCND:USC00411625	CHALK MOUNTAIN TX US	363	32.15	-97.91667	19871206	9999	9999	0	0	0
GHCND:USC00411625	CHALK MOUNTAIN TX US	363	32.15	-97.91667	19871207	9999	9999	10	0	0
GHCND:USC00411625	CHALK MOUNTAIN TX US	363	32.15	-97.91667	19871208	9999	9999	0	0	0
GHCND:USC00411625	CHALK MOUNTAIN TX US	363	32.15	-97.91667	19871209	9999	9999	0	0	0
GHCND:USC00411625	CHALK MOUNTAIN TX US	363	32.15	-97.91667	19871210	9999	9999	0	0	0
GHCND:USC00411625	CHALK MOUNTAIN TX US	363	32.15	-97.91667	19871211	9999	9999	0	0	0
GHCND:USC00411625	CHALK MOUNTAIN TX US	363	32.15	-97.91667	19871212	9999	9999	0	0	0
GHCND:USC00411625	CHALK MOUNTAIN TX US	363	32.15	-97.91667	19871213	9999	9999	8	0	0
GHCND:USC00411625	CHALK MOUNTAIN TX US	363	32.15	-97.91667	19871214	9999	9999	28	0	0
GHCND:USC00411625	CHALK MOUNTAIN TX US	363	32.15	-97.91667	19871215	9999	9999	5	0	0
GHCND:USC00411625	CHALK MOUNTAIN TX US	363	32.15	-97.91667	19871216	9999	9999	0	0	0
GHCND:USC00411625	CHALK MOUNTAIN TX US	363	32.15	-97.91667	19871217	9999	9999	0	0	0
GHCND:USC00411625	CHALK MOUNTAIN TX US	363	32.15	-97.91667	19871218	9999	9999	8	0	0
GHCND:USC00411625	CHALK MOUNTAIN TX US	363	32.15	-97.91667	19871219	9999	9999	81	0	0
GHCND:USC00411625	CHALK MOUNTAIN TX US	363	32.15	-97.91667	19871220	9999	9999	0	0	0
GHCND:USC00411625	CHALK MOUNTAIN TX US	363	32.15	-97.91667	19871221	9999	9999	0	0	0
GHCND:USC00411625	CHALK MOUNTAIN TX US	363	32.15	-97.91667	19871222	9999	9999	0	0	0
GHCND:USC00411625	CHALK MOUNTAIN TX US	363	32.15	-97.91667	19871223	9999	9999	0	0	0
GHCND:USC00411625	CHALK MOUNTAIN TX US	363	32.15	-97.91667	19871224	9999	9999	0	0	0
GHCND:USC00411625	CHALK MOUNTAIN TX US	363	32.15	-97.91667	19871225	9999	9999	30	0	0
GHCND:USC00411625	CHALK MOUNTAIN TX US	363	32.15	-97.91667	19871226	9999	9999	191	0	0
GHCND:USC00411625	CHALK MOUNTAIN TX US	363	32.15	-97.91667	19871227	9999	9999	0	0	0
GHCND:USC00411625	CHALK MOUNTAIN TX US	363	32.15	-97.91667	19871228	9999	9999	0	0	0
GHCND:USC00411625	CHALK MOUNTAIN TX US	363	32.15	-97.91667	19871229	9999	9999	0	0	0
GHCND:USC00411625	CHALK MOUNTAIN TX US	363	32.15	-97.91667	19871230	9999	9999	0	0	0
GHCND:USC00411625	CHALK MOUNTAIN TX US	363	32.15	-97.91667	19871231	9999	9999	0	0	0
GHCND:USC00411625	CHALK MOUNTAIN TX US	363	32.15	-97.91667	19880101	9999	9999	0	0	0
GHCND:USC00411625	CHALK MOUNTAIN TX US	363	32.15	-97.91667	19880102	9999	9999	0	0	0
GHCND:USC00411625	CHALK MOUNTAIN TX US	363	32.15	-97.91667	19880103	9999	9999	0	0	0
GHCND:USC00411625	CHALK MOUNTAIN TX US	363	32.15	-97.91667	19880104	9999	9999	0	0	0
GHCND:USC00411625	CHALK MOUNTAIN TX US	363	32.15	-97.91667	19880105	9999	9999	0	0	0
GHCND:USC00411625	CHALK MOUNTAIN TX US	363	32.15	-97.91667	19880106	9999	9999	0	0	0
GHCND:USC00411625	CHALK MOUNTAIN TX US	363	32.15	-97.91667	19880107	9999	9999	76	9999	0
GHCND:USC00411625	CHALK MOUNTAIN TX US	363	32.15	-97.91667	19880108	9999	9999	0	0	0
GHCND:USC00411625	CHALK MOUNTAIN TX US	363	32.15	-97.91667	19880109	9999	9999	0	0	0







STATION	STATION_NAME	ELEVATION	LATITUDE	LONGITUDE	DATE	DAPR	MDPR	PRCP	SNOW	SNWD
GHCND:USC00411625	CHALK MOUNTAIN TX US	363	32.15	-97.91667	19880515	9999	9999	0	0	0
GHCND:USC00411625	CHALK MOUNTAIN TX US	363	32.15	-97.91667	19880516	9999	9999	325	0	0
GHCND:USC00411625	CHALK MOUNTAIN TX US	363	32.15	-97.91667	19880517	9999	9999	0	0	0
GHCND:USC00411625	CHALK MOUNTAIN TX US	363	32.15	-97.91667	19880518	9999	9999	0	0	0
GHCND:USC00411625	CHALK MOUNTAIN TX US	363	32.15	-97.91667	19880519	9999	9999	0	0	0
GHCND:USC00411625	CHALK MOUNTAIN TX US	363	32.15	-97.91667	19880520	9999	9999	71	0	0
GHCND:USC00411625	CHALK MOUNTAIN TX US	363	32.15	-97.91667	19880521	9999	9999	191	0	0
GHCND:USC00411625	CHALK MOUNTAIN TX US	363	32.15	-97.91667	19880522	9999	9999	0	0	0
GHCND:USC00411625	CHALK MOUNTAIN TX US	363	32.15	-97.91667	19880523	9999	9999	0	0	0
GHCND:USC00411625	CHALK MOUNTAIN TX US	363	32.15	-97.91667	19880524	9999	9999	0	0	0
GHCND:USC00411625	CHALK MOUNTAIN TX US	363	32.15	-97.91667	19880525	9999	9999	0	0	0
GHCND:USC00411625	CHALK MOUNTAIN TX US	363	32.15	-97.91667	19880526	9999	9999	0	0	0
GHCND:USC00411625	CHALK MOUNTAIN TX US	363	32.15	-97.91667	19880527	9999	9999	0	0	0
GHCND:USC00411625	CHALK MOUNTAIN TX US	363	32.15	-97.91667	19880528	9999	9999	0	0	0
GHCND:USC00411625	CHALK MOUNTAIN TX US	363	32.15	-97.91667	19880529	9999	9999	0	0	0
GHCND:USC00411625	CHALK MOUNTAIN TX US	363	32.15	-97.91667	19880530	9999	9999	0	0	0
GHCND:USC00411625	CHALK MOUNTAIN TX US	363	32.15	-97.91667	19880531	9999	9999	0	0	0
GHCND:USC00411625	CHALK MOUNTAIN TX US	363	32.15	-97.91667	19880601	9999	9999	1181	0	0
GHCND:USC00411625	CHALK MOUNTAIN TX US	363	32.15	-97.91667	19880602	9999	9999	51	0	0
GHCND:USC00411625	CHALK MOUNTAIN TX US	363	32.15	-97.91667	19880603	9999	9999	160	0	0
GHCND:USC00411625	CHALK MOUNTAIN TX US	363	32.15	-97.91667	19880604	9999	9999	267	0	0
GHCND:USC00411625	CHALK MOUNTAIN TX US	363	32.15	-97.91667	19880605	9999	9999	0	0	0
GHCND:USC00411625	CHALK MOUNTAIN TX US	363	32.15	-97.91667	19880606	9999	9999	0	0	0
GHCND:USC00411625	CHALK MOUNTAIN TX US	363	32.15	-97.91667	19880607	9999	9999	0	0	0
GHCND:USC00411625	CHALK MOUNTAIN TX US	363	32.15	-97.91667	19880608	9999	9999	0	0	0
GHCND:USC00411625	CHALK MOUNTAIN TX US	363	32.15	-97.91667	19880609	9999	9999	0	0	0
GHCND:USC00411625	CHALK MOUNTAIN TX US	363	32.15	-97.91667	19880610	9999	9999	0	0	0
GHCND:USC00411625	CHALK MOUNTAIN TX US	363	32.15	-97.91667	19880611	9999	9999	0	0	0
GHCND:USC00411625	CHALK MOUNTAIN TX US	363	32.15	-97.91667	19880612	9999	9999	0	0	0
GHCND:USC00411625	CHALK MOUNTAIN TX US	363	32.15	-97.91667	19880613	9999	9999	0	0	0
GHCND:USC00411625	CHALK MOUNTAIN TX US	363	32.15	-97.91667	19880614	9999	9999	0	0	0
GHCND:USC00411625	CHALK MOUNTAIN TX US	363	32.15	-97.91667	19880615	9999	9999	0	0	0
GHCND:USC00411625	CHALK MOUNTAIN TX US	363	32.15	-97.91667	19880616	9999	9999	0	0	0
GHCND:USC00411625	CHALK MOUNTAIN TX US	363	32.15	-97.91667	19880617	9999	9999	25	0	0
GHCND:USC00411625	CHALK MOUNTAIN TX US	363	32.15	-97.91667	19880618	9999	9999	0	0	0
GHCND:USC00411625	CHALK MOUNTAIN TX US	363	32.15	-97.91667	19880619	9999	9999	0	0	0
GHCND:USC00411625	CHALK MOUNTAIN TX US	363	32.15	-97.91667	19880620	9999	9999	0	0	0
GHCND:USC00411625	CHALK MOUNTAIN TX US	363	32.15	-97.91667	19880621	9999	9999	0	0	0
GHCND:USC00411625	CHALK MOUNTAIN TX US	363	32.15	-97.91667	19880622	9999	9999	0	0	0
GHCND:USC00411625	CHALK MOUNTAIN TX US	363	32.15	-97.91667	19880623	9999	9999	0	0	0
GHCND:USC00411625	CHALK MOUNTAIN TX US	363	32.15	-97.91667	19880624	9999	9999	0	0	0
GHCND:USC00411625	CHALK MOUNTAIN TX US	363	32.15	-97.91667	19880625	9999	9999	0	0	0













STATION	STATION_NAME	ELEVATION	LATITUDE	LONGITUDE	DATE	DAPR	MDPR	PRCP	SNOW	SNWD
GHCND:USC00411625	CHALK MOUNTAIN TX US	362.4	32.15	-97.91667	19890122	9999	9999	0	0	0
GHCND:USC00411625	CHALK MOUNTAIN TX US	362.4	32.15	-97.91667	19890123	9999	9999	0	0	0
GHCND:USC00411625	CHALK MOUNTAIN TX US	362.4	32.15	-97.91667	19890124	9999	9999	0	0	0
GHCND:USC00411625	CHALK MOUNTAIN TX US	362.4	32.15	-97.91667	19890125	9999	9999	20	0	0
GHCND:USC00411625	CHALK MOUNTAIN TX US	362.4	32.15	-97.91667	19890126	9999	9999	122	0	0
GHCND:USC00411625	CHALK MOUNTAIN TX US	362.4	32.15	-97.91667	19890127	9999	9999	0	0	0
GHCND:USC00411625	CHALK MOUNTAIN TX US	362.4	32.15	-97.91667	19890128	9999	9999	267	0	0
GHCND:USC00411625	CHALK MOUNTAIN TX US	362.4	32.15	-97.91667	19890129	9999	9999	74	0	0
GHCND:USC00411625	CHALK MOUNTAIN TX US	362.4	32.15	-97.91667	19890130	9999	9999	13	0	0
GHCND:USC00411625	CHALK MOUNTAIN TX US	362.4	32.15	-97.91667	19890131	9999	9999	0	0	0
GHCND:USC00411625	CHALK MOUNTAIN TX US	362.4	32.15	-97.91667	19890201	9999	9999	0	0	0
GHCND:USC00411625	CHALK MOUNTAIN TX US	362.4	32.15	-97.91667	19890202	9999	9999	0	0	0
GHCND:USC00411625	CHALK MOUNTAIN TX US	362.4	32.15	-97.91667	19890203	9999	9999	135	25	25
GHCND:USC00411625	CHALK MOUNTAIN TX US	362.4	32.15	-97.91667	19890204	9999	9999	10	9999	25
GHCND:USC00411625	CHALK MOUNTAIN TX US	362.4	32.15	-97.91667	19890205	9999	9999	0	0	25
GHCND:USC00411625	CHALK MOUNTAIN TX US	362.4	32.15	-97.91667	19890206	9999	9999	0	0	9999
GHCND:USC00411625	CHALK MOUNTAIN TX US	362.4	32.15	-97.91667	19890207	9999	9999	0	0	0
GHCND:USC00411625	CHALK MOUNTAIN TX US	362.4	32.15	-97.91667	19890208	9999	9999	0	0	0
GHCND:USC00411625	CHALK MOUNTAIN TX US	362.4	32.15	-97.91667	19890209	9999	9999	0	0	0
GHCND:USC00411625	CHALK MOUNTAIN TX US	362.4	32.15	-97.91667	19890210	9999	9999	0	0	0
GHCND:USC00411625	CHALK MOUNTAIN TX US	362.4	32.15	-97.91667	19890211	9999	9999	0	0	0
GHCND:USC00411625	CHALK MOUNTAIN TX US	362.4	32.15	-97.91667	19890212	9999	9999	8	0	0
GHCND:USC00411625	CHALK MOUNTAIN TX US	362.4	32.15	-97.91667	19890213	9999	9999	28	0	0
GHCND:USC00411625	CHALK MOUNTAIN TX US	362.4	32.15	-97.91667	19890214	9999	9999	0	0	0
GHCND:USC00411625	CHALK MOUNTAIN TX US	362.4	32.15	-97.91667	19890215	9999	9999	76	0	0
GHCND:USC00411625	CHALK MOUNTAIN TX US	362.4	32.15	-97.91667	19890216	9999	9999	130	0	0
GHCND:USC00411625	CHALK MOUNTAIN TX US	362.4	32.15	-97.91667	19890217	9999	9999	409	0	0
GHCND:USC00411625	CHALK MOUNTAIN TX US	362.4	32.15	-97.91667	19890218	9999	9999	244	0	0
GHCND:USC00411625	CHALK MOUNTAIN TX US	362.4	32.15	-97.91667	19890219	9999	9999	3	0	0
GHCND:USC00411625	CHALK MOUNTAIN TX US	362.4	32.15	-97.91667	19890220	9999	9999	0	0	0
GHCND:USC00411625	CHALK MOUNTAIN TX US	362.4	32.15	-97.91667	19890221	9999	9999	0	0	0
GHCND:USC00411625	CHALK MOUNTAIN TX US	362.4	32.15	-97.91667	19890222	9999	9999	0	0	0
GHCND:USC00411625	CHALK MOUNTAIN TX US	362.4	32.15	-97.91667	19890223	9999	9999	0	0	0
GHCND:USC00411625	CHALK MOUNTAIN TX US	362.4	32.15	-97.91667	19890224	9999	9999	0	0	0
GHCND:USC00411625	CHALK MOUNTAIN TX US	362.4	32.15	-97.91667	19890225	9999	9999	0	0	0
GHCND:USC00411625	CHALK MOUNTAIN TX US	362.4	32.15	-97.91667	19890226	9999	9999	0	0	0
GHCND:USC00411625	CHALK MOUNTAIN TX US	362.4	32.15	-97.91667	19890227	9999	9999	0	0	0
GHCND:USC00411625	CHALK MOUNTAIN TX US	362.4	32.15	-97.91667	19890228	9999	9999	0	0	0
GHCND:USC00411625	CHALK MOUNTAIN TX US	362.4	32.15	-97.91667	19890301	9999	9999	0	0	0
GHCND:USC00411625	CHALK MOUNTAIN TX US	362.4	32.15	-97.91667	19890302	9999	9999	0	0	0
GHCND:USC00411625	CHALK MOUNTAIN TX US	362.4	32.15	-97.91667	19890303	9999	9999	0	25	25
GHCND:USC00411625	CHALK MOUNTAIN TX US	362.4	32.15	-97.91667	19890304	9999	9999	76	25	25



STATION	STATION_NAME	ELEVATION	LATITUDE	LONGITUDE	DATE	DAPR	MDPR	PRCP	SNOW	SNWD
GHCND:USC00411625	CHALK MOUNTAIN TX US	362.4	32.15	-97.91667	19890416	9999	9999	0	0	0
GHCND:USC00411625	CHALK MOUNTAIN TX US	362.4	32.15	-97.91667	19890417	9999	9999	0	0	0
GHCND:USC00411625	CHALK MOUNTAIN TX US	362.4	32.15	-97.91667	19890418	9999	9999	0	0	0
GHCND:USC00411625	CHALK MOUNTAIN TX US	362.4	32.15	-97.91667	19890419	9999	9999	5	0	0
GHCND:USC00411625	CHALK MOUNTAIN TX US	362.4	32.15	-97.91667	19890420	9999	9999	0	0	0
GHCND:USC00411625	CHALK MOUNTAIN TX US	362.4	32.15	-97.91667	19890421	9999	9999	0	0	0
GHCND:USC00411625	CHALK MOUNTAIN TX US	362.4	32.15	-97.91667	19890422	9999	9999	0	0	0
GHCND:USC00411625	CHALK MOUNTAIN TX US	362.4	32.15	-97.91667	19890423	9999	9999	0	0	0
GHCND:USC00411625	CHALK MOUNTAIN TX US	362.4	32.15	-97.91667	19890424	9999	9999	0	0	0
GHCND:USC00411625	CHALK MOUNTAIN TX US	362.4	32.15	-97.91667	19890425	9999	9999	0	0	0
GHCND:USC00411625	CHALK MOUNTAIN TX US	362.4	32.15	-97.91667	19890426	9999	9999	0	0	0
GHCND:USC00411625	CHALK MOUNTAIN TX US	362.4	32.15	-97.91667	19890427	9999	9999	0	0	0
GHCND:USC00411625	CHALK MOUNTAIN TX US	362.4	32.15	-97.91667	19890428	9999	9999	0	0	0
GHCND:USC00411625	CHALK MOUNTAIN TX US	362.4	32.15	-97.91667	19890429	9999	9999	0	0	0
GHCND:USC00411625	CHALK MOUNTAIN TX US	362.4	32.15	-97.91667	19890430	9999	9999	0	0	0
GHCND:USC00411625	CHALK MOUNTAIN TX US	362.4	32.15	-97.91667	19890501	9999	9999	30	0	0
GHCND:USC00411625	CHALK MOUNTAIN TX US	362.4	32.15	-97.91667	19890502	9999	9999	0	0	0
GHCND:USC00411625	CHALK MOUNTAIN TX US	362.4	32.15	-97.91667	19890503	9999	9999	127	0	0
GHCND:USC00411625	CHALK MOUNTAIN TX US	362.4	32.15	-97.91667	19890504	9999	9999	279	0	0
GHCND:USC00411625	CHALK MOUNTAIN TX US	362.4	32.15	-97.91667	19890505	9999	9999	102	0	0
GHCND:USC00411625	CHALK MOUNTAIN TX US	362.4	32.15	-97.91667	19890506	9999	9999	0	0	0
GHCND:USC00411625	CHALK MOUNTAIN TX US	362.4	32.15	-97.91667	19890507	9999	9999	0	0	0
GHCND:USC00411625	CHALK MOUNTAIN TX US	362.4	32.15	-97.91667	19890508	9999	9999	51	0	0
GHCND:USC00411625	CHALK MOUNTAIN TX US	362.4	32.15	-97.91667	19890509	9999	9999	0	0	0
GHCND:USC00411625	CHALK MOUNTAIN TX US	362.4	32.15	-97.91667	19890510	9999	9999	0	0	0
GHCND:USC00411625	CHALK MOUNTAIN TX US	362.4	32.15	-97.91667	19890511	9999	9999	0	0	0
GHCND:USC00411625	CHALK MOUNTAIN TX US	362.4	32.15	-97.91667	19890512	9999	9999	0	0	0
GHCND:USC00411625	CHALK MOUNTAIN TX US	362.4	32.15	-97.91667	19890513	9999	9999	218	0	0
GHCND:USC00411625	CHALK MOUNTAIN TX US	362.4	32.15	-97.91667	19890514	9999	9999	64	0	0
GHCND:USC00411625	CHALK MOUNTAIN TX US	362.4	32.15	-97.91667	19890515	9999	9999	0	0	0
GHCND:USC00411625	CHALK MOUNTAIN TX US	362.4	32.15	-97.91667	19890516	9999	9999	8	0	0
GHCND:USC00411625	CHALK MOUNTAIN TX US	362.4	32.15	-97.91667	19890517	9999	9999	1257	0	0
GHCND:USC00411625	CHALK MOUNTAIN TX US	362.4	32.15	-97.91667	19890518	9999	9999	51	0	0
GHCND:USC00411625	CHALK MOUNTAIN TX US	362.4	32.15	-97.91667	19890519	9999	9999	0	0	0
GHCND:USC00411625	CHALK MOUNTAIN TX US	362.4	32.15	-97.91667	19890520	9999	9999	0	0	0
GHCND:USC00411625	CHALK MOUNTAIN TX US	362.4	32.15	-97.91667	19890521	9999	9999	0	0	0
GHCND:USC00411625	CHALK MOUNTAIN TX US	362.4	32.15	-97.91667	19890522	9999	9999	0	0	0
GHCND:USC00411625	CHALK MOUNTAIN TX US	362.4	32.15	-97.91667	19890523	9999	9999	0	0	0
GHCND:USC00411625	CHALK MOUNTAIN TX US	362.4	32.15	-97.91667	19890524	9999	9999	0	0	0
GHCND:USC00411625	CHALK MOUNTAIN TX US	362.4	32.15	-97.91667	19890525	9999	9999	0	0	0
GHCND:USC00411625	CHALK MOUNTAIN TX US	362.4	32.15	-97.91667	19890526	9999	9999	0	0	0
GHCND:USC00411625	CHALK MOUNTAIN TX US	362.4	32.15	-97.91667	19890527	9999	9999	0	0	0

STATION	STATION_NAME	ELEVATION	LATITUDE	LONGITUDE	DATE	DAPR	MDPR	PRCP	SNOW	SNWD
GHCND:USC00411625	CHALK MOUNTAIN TX US	362.4	32.15	-97.91667	19890528	9999	9999	0	0	0
GHCND:USC00411625	CHALK MOUNTAIN TX US	362.4	32.15	-97.91667	19890529	9999	9999	0	0	0
GHCND:USC00411625	CHALK MOUNTAIN TX US	362.4	32.15	-97.91667	19890530	9999	9999	0	0	0
GHCND:USC00411625	CHALK MOUNTAIN TX US	362.4	32.15	-97.91667	19890531	9999	9999	0	0	0
GHCND:USC00411625	CHALK MOUNTAIN TX US	362.4	32.15	-97.91667	19890601	9999	9999	0	0	0
GHCND:USC00411625	CHALK MOUNTAIN TX US	362.4	32.15	-97.91667	19890602	9999	9999	0	0	0
GHCND:USC00411625	CHALK MOUNTAIN TX US	362.4	32.15	-97.91667	19890603	9999	9999	102	0	0
GHCND:USC00411625	CHALK MOUNTAIN TX US	362.4	32.15	-97.91667	19890604	9999	9999	0	0	0
GHCND:USC00411625	CHALK MOUNTAIN TX US	362.4	32.15	-97.91667	19890605	9999	9999	249	0	0
GHCND:USC00411625	CHALK MOUNTAIN TX US	362.4	32.15	-97.91667	19890606	9999	9999	0	0	0
GHCND:USC00411625	CHALK MOUNTAIN TX US	362.4	32.15	-97.91667	19890607	9999	9999	0	0	0
GHCND:USC00411625	CHALK MOUNTAIN TX US	362.4	32.15	-97.91667	19890608	9999	9999	305	0	0
GHCND:USC00411625	CHALK MOUNTAIN TX US	362.4	32.15	-97.91667	19890609	9999	9999	0	0	0
GHCND:USC00411625	CHALK MOUNTAIN TX US	362.4	32.15	-97.91667	19890610	9999	9999	0	0	0
GHCND:USC00411625	CHALK MOUNTAIN TX US	362.4	32.15	-97.91667	19890611	9999	9999	518	0	0
GHCND:USC00411625	CHALK MOUNTAIN TX US	362.4	32.15	-97.91667	19890612	9999	9999	0	0	0
GHCND:USC00411625	CHALK MOUNTAIN TX US	362.4	32.15	-97.91667	19890613	9999	9999	432	0	0
GHCND:USC00411625	CHALK MOUNTAIN TX US	362.4	32.15	-97.91667	19890614	9999	9999	307	0	0
GHCND:USC00411625	CHALK MOUNTAIN TX US	362.4	32.15	-97.91667	19890615	9999	9999	76	0	0
GHCND:USC00411625	CHALK MOUNTAIN TX US	362.4	32.15	-97.91667	19890616	9999	9999	0	0	0
GHCND:USC00411625	CHALK MOUNTAIN TX US	362.4	32.15	-97.91667	19890617	9999	9999	0	0	0
GHCND:USC00411625	CHALK MOUNTAIN TX US	362.4	32.15	-97.91667	19890618	9999	9999	0	0	0
GHCND:USC00411625	CHALK MOUNTAIN TX US	362.4	32.15	-97.91667	19890619	9999	9999	0	0	0
GHCND:USC00411625	CHALK MOUNTAIN TX US	362.4	32.15	-97.91667	19890620	9999	9999	0	0	0
GHCND:USC00411625	CHALK MOUNTAIN TX US	362.4	32.15	-97.91667	19890621	9999	9999	0	0	0
GHCND:USC00411625	CHALK MOUNTAIN TX US	362.4	32.15	-97.91667	19890622	9999	9999	0	0	0
GHCND:USC00411625	CHALK MOUNTAIN TX US	362.4	32.15	-97.91667	19890623	9999	9999	0	0	0
GHCND:USC00411625	CHALK MOUNTAIN TX US	362.4	32.15	-97.91667	19890624	9999	9999	0	0	0
GHCND:USC00411625	CHALK MOUNTAIN TX US	362.4	32.15	-97.91667	19890625	9999	9999	0	0	0
GHCND:USC00411625	CHALK MOUNTAIN TX US	362.4	32.15	-97.91667	19890626	9999	9999	0	0	0
GHCND:USC00411625	CHALK MOUNTAIN TX US	362.4	32.15	-97.91667	19890627	9999	9999	0	0	0
GHCND:USC00411625	CHALK MOUNTAIN TX US	362.4	32.15	-97.91667	19890628	9999	9999	0	0	0
GHCND:USC00411625	CHALK MOUNTAIN TX US	362.4	32.15	-97.91667	19890629	9999	9999	0	0	0
GHCND:USC00411625	CHALK MOUNTAIN TX US	362.4	32.15	-97.91667	19890630	9999	9999	0	0	0
GHCND:USC00411625	CHALK MOUNTAIN TX US	362.4	32.15	-97.91667	19890701	9999	9999	0	0	0
GHCND:USC00411625	CHALK MOUNTAIN TX US	362.4	32.15	-97.91667	19890702	9999	9999	0	0	0
GHCND:USC00411625	CHALK MOUNTAIN TX US	362.4	32.15	-97.91667	19890703	9999	9999	0	0	0
GHCND:USC00411625	CHALK MOUNTAIN TX US	362.4	32.15	-97.91667	19890704	9999	9999	0	0	0
GHCND:USC00411625	CHALK MOUNTAIN TX US	362.4	32.15	-97.91667	19890705	9999	9999	0	0	0
GHCND:USC00411625	CHALK MOUNTAIN TX US	362.4	32.15	-97.91667	19890706	9999	9999	0	0	0
GHCND:USC00411625	CHALK MOUNTAIN TX US	362.4	32.15	-97.91667	19890707	9999	9999	0	0	0
GHCND:USC00411625	CHALK MOUNTAIN TX US	362.4	32.15	-97.91667	19890708	9999	9999	0	0	0











STATION	STATION_NAME	ELEVATION	LATITUDE	LONGITUDE	DATE	DAPR	MDPR	PRCP	SNOW	SNWD
GHCND:USC00411625	CHALK MOUNTAIN TX US	362.4	32.15	-97.91667	19891224	9999	9999	0	0	0
GHCND:USC00411625	CHALK MOUNTAIN TX US	362.4	32.15	-97.91667	19891225	9999	9999	0	0	0
GHCND:USC00411625	CHALK MOUNTAIN TX US	362.4	32.15	-97.91667	19891226	9999	9999	0	0	0
GHCND:USC00411625	CHALK MOUNTAIN TX US	362.4	32.15	-97.91667	19891227	9999	9999	0	0	0
GHCND:USC00411625	CHALK MOUNTAIN TX US	362.4	32.15	-97.91667	19891228	9999	9999	0	0	0
GHCND:USC00411625	CHALK MOUNTAIN TX US	362.4	32.15	-97.91667	19891229	9999	9999	33	0	0
GHCND:USC00411625	CHALK MOUNTAIN TX US	362.4	32.15	-97.91667	19891230	9999	9999	0	0	0
GHCND:USC00411625	CHALK MOUNTAIN TX US	362.4	32.15	-97.91667	19891231	9999	9999	71	0	0
GHCND:USC00411625	CHALK MOUNTAIN TX US	362.4	32.15	-97.91667	19900101	9999	9999	0	0	0
GHCND:USC00411625	CHALK MOUNTAIN TX US	362.4	32.15	-97.91667	19900102	9999	9999	0	0	0
GHCND:USC00411625	CHALK MOUNTAIN TX US	362.4	32.15	-97.91667	19900103	9999	9999	5	0	0
GHCND:USC00411625	CHALK MOUNTAIN TX US	362.4	32.15	-97.91667	19900104	9999	9999	13	0	0
GHCND:USC00411625	CHALK MOUNTAIN TX US	362.4	32.15	-97.91667	19900105	9999	9999	0	0	0
GHCND:USC00411625	CHALK MOUNTAIN TX US	362.4	32.15	-97.91667	19900106	9999	9999	0	0	0
GHCND:USC00411625	CHALK MOUNTAIN TX US	362.4	32.15	-97.91667	19900107	9999	9999	0	0	0
GHCND:USC00411625	CHALK MOUNTAIN TX US	362.4	32.15	-97.91667	19900108	9999	9999	0	0	0
GHCND:USC00411625	CHALK MOUNTAIN TX US	362.4	32.15	-97.91667	19900109	9999	9999	0	0	0
GHCND:USC00411625	CHALK MOUNTAIN TX US	362.4	32.15	-97.91667	19900110	9999	9999	0	0	0
GHCND:USC00411625	CHALK MOUNTAIN TX US	362.4	32.15	-97.91667	19900111	9999	9999	0	0	0
GHCND:USC00411625	CHALK MOUNTAIN TX US	362.4	32.15	-97.91667	19900112	9999	9999	0	0	0
GHCND:USC00411625	CHALK MOUNTAIN TX US	362.4	32.15	-97.91667	19900113	9999	9999	0	0	0
GHCND:USC00411625	CHALK MOUNTAIN TX US	362.4	32.15	-97.91667	19900114	9999	9999	0	0	0
GHCND:USC00411625	CHALK MOUNTAIN TX US	362.4	32.15	-97.91667	19900115	9999	9999	0	0	0
GHCND:USC00411625	CHALK MOUNTAIN TX US	362.4	32.15	-97.91667	19900116	9999	9999	0	0	0
GHCND:USC00411625	CHALK MOUNTAIN TX US	362.4	32.15	-97.91667	19900117	9999	9999	25	0	0
GHCND:USC00411625	CHALK MOUNTAIN TX US	362.4	32.15	-97.91667	19900118	9999	9999	112	0	0
GHCND:USC00411625	CHALK MOUNTAIN TX US	362.4	32.15	-97.91667	19900119	9999	9999	262	0	0
GHCND:USC00411625	CHALK MOUNTAIN TX US	362.4	32.15	-97.91667	19900120	9999	9999	51	0	0
GHCND:USC00411625	CHALK MOUNTAIN TX US	362.4	32.15	-97.91667	19900121	9999	9999	0	0	0
GHCND:USC00411625	CHALK MOUNTAIN TX US	362.4	32.15	-97.91667	19900122	9999	9999	0	0	0
GHCND:USC00411625	CHALK MOUNTAIN TX US	362.4	32.15	-97.91667	19900123	9999	9999	0	0	0
GHCND:USC00411625	CHALK MOUNTAIN TX US	362.4	32.15	-97.91667	19900124	9999	9999	0	0	0
GHCND:USC00411625	CHALK MOUNTAIN TX US	362.4	32.15	-97.91667	19900125	9999	9999	0	0	0
GHCND:USC00411625	CHALK MOUNTAIN TX US	362.4	32.15	-97.91667	19900126	9999	9999	0	0	0
GHCND:USC00411625	CHALK MOUNTAIN TX US	362.4	32.15	-97.91667	19900127	9999	9999	0	0	0
GHCND:USC00411625	CHALK MOUNTAIN TX US	362.4	32.15	-97.91667	19900128	9999	9999	0	0	0
GHCND:USC00411625	CHALK MOUNTAIN TX US	362.4	32.15	-97.91667	19900129	9999	9999	30	0	0
GHCND:USC00411625	CHALK MOUNTAIN TX US	362.4	32.15	-97.91667	19900130	9999	9999	0	0	0
GHCND:USC00411625	CHALK MOUNTAIN TX US	362.4	32.15	-97.91667	19900131	9999	9999	0	0	0
GHCND:USC00411625	CHALK MOUNTAIN TX US	362.4	32.15	-97.91667	19900201	9999	9999	411	0	0
GHCND:USC00411625	CHALK MOUNTAIN TX US	362.4	32.15	-97.91667	19900202	9999	9999	81	0	0
GHCND:USC00411625	CHALK MOUNTAIN TX US	362.4	32.15	-97.91667	19900203	9999	9999	0	0	0

STATION	STATION_NAME	ELEVATION	LATITUDE	LONGITUDE	DATE	DAPR	MDPR	PRCP	SNOW	SNWD
GHCND:USC00411625	CHALK MOUNTAIN TX US	362.4	32.15	-97.91667	19900204	9999	9999	0	0	0
GHCND:USC00411625	CHALK MOUNTAIN TX US	362.4	32.15	-97.91667	19900205	9999	9999	0	0	0
GHCND:USC00411625	CHALK MOUNTAIN TX US	362.4	32.15	-97.91667	19900206	9999	9999	0	0	0
GHCND:USC00411625	CHALK MOUNTAIN TX US	362.4	32.15	-97.91667	19900207	9999	9999	0	0	0
GHCND:USC00411625	CHALK MOUNTAIN TX US	362.4	32.15	-97.91667	19900208	9999	9999	0	0	0
GHCND:USC00411625	CHALK MOUNTAIN TX US	362.4	32.15	-97.91667	19900209	9999	9999	0	0	0
GHCND:USC00411625	CHALK MOUNTAIN TX US	362.4	32.15	-97.91667	19900210	9999	9999	91	0	0
GHCND:USC00411625	CHALK MOUNTAIN TX US	362.4	32.15	-97.91667	19900211	9999	9999	0	0	0
GHCND:USC00411625	CHALK MOUNTAIN TX US	362.4	32.15	-97.91667	19900212	9999	9999	0	0	0
GHCND:USC00411625	CHALK MOUNTAIN TX US	362.4	32.15	-97.91667	19900213	9999	9999	0	0	0
GHCND:USC00411625	CHALK MOUNTAIN TX US	362.4	32.15	-97.91667	19900214	9999	9999	0	0	0
GHCND:USC00411625	CHALK MOUNTAIN TX US	362.4	32.15	-97.91667	19900215	9999	9999	5	0	0
GHCND:USC00411625	CHALK MOUNTAIN TX US	362.4	32.15	-97.91667	19900216	9999	9999	0	0	0
GHCND:USC00411625	CHALK MOUNTAIN TX US	362.4	32.15	-97.91667	19900217	9999	9999	0	0	0
GHCND:USC00411625	CHALK MOUNTAIN TX US	362.4	32.15	-97.91667	19900218	9999	9999	0	0	0
GHCND:USC00411625	CHALK MOUNTAIN TX US	362.4	32.15	-97.91667	19900219	9999	9999	0	0	0
GHCND:USC00411625	CHALK MOUNTAIN TX US	362.4	32.15	-97.91667	19900220	9999	9999	0	0	0
GHCND:USC00411625	CHALK MOUNTAIN TX US	362.4	32.15	-97.91667	19900221	9999	9999	178	0	0
GHCND:USC00411625	CHALK MOUNTAIN TX US	362.4	32.15	-97.91667	19900222	9999	9999	157	0	0
GHCND:USC00411625	CHALK MOUNTAIN TX US	362.4	32.15	-97.91667	19900223	9999	9999	0	0	0
GHCND:USC00411625	CHALK MOUNTAIN TX US	362.4	32.15	-97.91667	19900224	9999	9999	0	0	0
GHCND:USC00411625	CHALK MOUNTAIN TX US	362.4	32.15	-97.91667	19900225	9999	9999	0	0	0
GHCND:USC00411625	CHALK MOUNTAIN TX US	362.4	32.15	-97.91667	19900226	9999	9999	0	0	0
GHCND:USC00411625	CHALK MOUNTAIN TX US	362.4	32.15	-97.91667	19900227	9999	9999	0	0	0
GHCND:USC00411625	CHALK MOUNTAIN TX US	362.4	32.15	-97.91667	19900228	9999	9999	0	0	0
GHCND:USC00411625	CHALK MOUNTAIN TX US	362.4	32.15	-97.91667	19900301	9999	9999	8	0	0
GHCND:USC00411625	CHALK MOUNTAIN TX US	362.4	32.15	-97.91667	19900302	9999	9999	0	0	0
GHCND:USC00411625	CHALK MOUNTAIN TX US	362.4	32.15	-97.91667	19900303	9999	9999	0	0	0
GHCND:USC00411625	CHALK MOUNTAIN TX US	362.4	32.15	-97.91667	19900304	9999	9999	0	0	0
GHCND:USC00411625	CHALK MOUNTAIN TX US	362.4	32.15	-97.91667	19900305	9999	9999	0	0	0
GHCND:USC00411625	CHALK MOUNTAIN TX US	362.4	32.15	-97.91667	19900306	9999	9999	0	0	0
GHCND:USC00411625	CHALK MOUNTAIN TX US	362.4	32.15	-97.91667	19900307	9999	9999	109	0	0
GHCND:USC00411625	CHALK MOUNTAIN TX US	362.4	32.15	-97.91667	19900308	9999	9999	38	0	0
GHCND:USC00411625	CHALK MOUNTAIN TX US	362.4	32.15	-97.91667	19900309	9999	9999	0	0	0
GHCND:USC00411625	CHALK MOUNTAIN TX US	362.4	32.15	-97.91667	19900310	9999	9999	0	0	0
GHCND:USC00411625	CHALK MOUNTAIN TX US	362.4	32.15	-97.91667	19900311	9999	9999	711	0	0
GHCND:USC00411625	CHALK MOUNTAIN TX US	362.4	32.15	-97.91667	19900312	9999	9999	109	0	0
GHCND:USC00411625	CHALK MOUNTAIN TX US	362.4	32.15	-97.91667	19900313	9999	9999	0	0	0
GHCND:USC00411625	CHALK MOUNTAIN TX US	362.4	32.15	-97.91667	19900314	9999	9999	0	0	0
GHCND:USC00411625	CHALK MOUNTAIN TX US	362.4	32.15	-97.91667	19900315	9999	9999	51	0	0
GHCND:USC00411625	CHALK MOUNTAIN TX US	362.4	32.15	-97.91667	19900316	9999	9999	0	0	0
GHCND:USC00411625	CHALK MOUNTAIN TX US	362.4	32.15	-97.91667	19900317	9999	9999	0	0	0

STATION	STATION_NAME	ELEVATION	LATITUDE	LONGITUDE	DATE	DAPR	MDPR	PRCP	SNOW	SNWD
GHCND:USC00411625	CHALK MOUNTAIN TX US	362.4	32.15	-97.91667	19900318	9999	9999	0	0	0
GHCND:USC00411625	CHALK MOUNTAIN TX US	362.4	32.15	-97.91667	19900319	9999	9999	0	0	0
GHCND:USC00411625	CHALK MOUNTAIN TX US	362.4	32.15	-97.91667	19900320	9999	9999	0	0	0
GHCND:USC00411625	CHALK MOUNTAIN TX US	362.4	32.15	-97.91667	19900321	9999	9999	0	0	0
GHCND:USC00411625	CHALK MOUNTAIN TX US	362.4	32.15	-97.91667	19900322	9999	9999	0	0	0
GHCND:USC00411625	CHALK MOUNTAIN TX US	362.4	32.15	-97.91667	19900323	9999	9999	0	0	0
GHCND:USC00411625	CHALK MOUNTAIN TX US	362.4	32.15	-97.91667	19900324	9999	9999	0	0	0
GHCND:USC00411625	CHALK MOUNTAIN TX US	362.4	32.15	-97.91667	19900325	9999	9999	13	0	0
GHCND:USC00411625	CHALK MOUNTAIN TX US	362.4	32.15	-97.91667	19900326	9999	9999	36	0	0
GHCND:USC00411625	CHALK MOUNTAIN TX US	362.4	32.15	-97.91667	19900327	9999	9999	0	0	0
GHCND:USC00411625	CHALK MOUNTAIN TX US	362.4	32.15	-97.91667	19900328	9999	9999	102	0	0
GHCND:USC00411625	CHALK MOUNTAIN TX US	362.4	32.15	-97.91667	19900329	9999	9999	10	0	0
GHCND:USC00411625	CHALK MOUNTAIN TX US	362.4	32.15	-97.91667	19900330	9999	9999	8	0	0
GHCND:USC00411625	CHALK MOUNTAIN TX US	362.4	32.15	-97.91667	19900331	9999	9999	0	0	0
GHCND:USC00411625	CHALK MOUNTAIN TX US	362.4	32.15	-97.91667	19900401	9999	9999	0	0	0
GHCND:USC00411625	CHALK MOUNTAIN TX US	362.4	32.15	-97.91667	19900402	9999	9999	15	0	0
GHCND:USC00411625	CHALK MOUNTAIN TX US	362.4	32.15	-97.91667	19900403	9999	9999	0	0	0
GHCND:USC00411625	CHALK MOUNTAIN TX US	362.4	32.15	-97.91667	19900404	9999	9999	0	0	0
GHCND:USC00411625	CHALK MOUNTAIN TX US	362.4	32.15	-97.91667	19900405	9999	9999	0	0	0
GHCND:USC00411625	CHALK MOUNTAIN TX US	362.4	32.15	-97.91667	19900406	9999	9999	152	0	0
GHCND:USC00411625	CHALK MOUNTAIN TX US	362.4	32.15	-97.91667	19900407	9999	9999	0	0	0
GHCND:USC00411625	CHALK MOUNTAIN TX US	362.4	32.15	-97.91667	19900408	9999	9999	0	0	0
GHCND:USC00411625	CHALK MOUNTAIN TX US	362.4	32.15	-97.91667	19900409	9999	9999	0	0	0
GHCND:USC00411625	CHALK MOUNTAIN TX US	362.4	32.15	-97.91667	19900410	9999	9999	0	0	0
GHCND:USC00411625	CHALK MOUNTAIN TX US	362.4	32.15	-97.91667	19900411	9999	9999	0	0	0
GHCND:USC00411625	CHALK MOUNTAIN TX US	362.4	32.15	-97.91667	19900412	9999	9999	0	0	0
GHCND:USC00411625	CHALK MOUNTAIN TX US	362.4	32.15	-97.91667	19900413	9999	9999	0	0	0
GHCND:USC00411625	CHALK MOUNTAIN TX US	362.4	32.15	-97.91667	19900414	9999	9999	119	0	0
GHCND:USC00411625	CHALK MOUNTAIN TX US	362.4	32.15	-97.91667	19900415	9999	9999	0	0	0
GHCND:USC00411625	CHALK MOUNTAIN TX US	362.4	32.15	-97.91667	19900416	9999	9999	20	0	0
GHCND:USC00411625	CHALK MOUNTAIN TX US	362.4	32.15	-97.91667	19900417	9999	9999	0	0	0
GHCND:USC00411625	CHALK MOUNTAIN TX US	362.4	32.15	-97.91667	19900418	9999	9999	102	0	0
GHCND:USC00411625	CHALK MOUNTAIN TX US	362.4	32.15	-97.91667	19900419	9999	9999	13	0	0
GHCND:USC00411625	CHALK MOUNTAIN TX US	362.4	32.15	-97.91667	19900420	9999	9999	25	0	0
GHCND:USC00411625	CHALK MOUNTAIN TX US	362.4	32.15	-97.91667	19900421	9999	9999	165	0	0
GHCND:USC00411625	CHALK MOUNTAIN TX US	362.4	32.15	-97.91667	19900422	9999	9999	0	0	0
GHCND:USC00411625	CHALK MOUNTAIN TX US	362.4	32.15	-97.91667	19900423	9999	9999	0	0	0
GHCND:USC00411625	CHALK MOUNTAIN TX US	362.4	32.15	-97.91667	19900424	9999	9999	0	0	0
GHCND:USC00411625	CHALK MOUNTAIN TX US	362.4	32.15	-97.91667	19900425	9999	9999	0	0	0
GHCND:USC00411625	CHALK MOUNTAIN TX US	362.4	32.15	-97.91667	19900426	9999	9999	1054	0	0
GHCND:USC00411625	CHALK MOUNTAIN TX US	362.4	32.15	-97.91667	19900427	9999	9999	0	0	0
GHCND:USC00411625	CHALK MOUNTAIN TX US	362.4	32.15	-97.91667	19900428	9999	9999	0	0	0

STATION	STATION_NAME	ELEVATION	LATITUDE	LONGITUDE	DATE	DAPR	MDPR	PRCP	SNOW	SNWD
GHCND:USC00411625	CHALK MOUNTAIN TX US	362.4	32.15	-97.91667	19900429	9999	9999	0	0	0
GHCND:USC00411625	CHALK MOUNTAIN TX US	362.4	32.15	-97.91667	19900430	9999	9999	0	0	0
GHCND:USC00411625	CHALK MOUNTAIN TX US	362.4	32.15	-97.91667	19900501	9999	9999	0	0	0
GHCND:USC00411625	CHALK MOUNTAIN TX US	362.4	32.15	-97.91667	19900502	9999	9999	229	0	0
GHCND:USC00411625	CHALK MOUNTAIN TX US	362.4	32.15	-97.91667	19900503	9999	9999	445	0	0
GHCND:USC00411625	CHALK MOUNTAIN TX US	362.4	32.15	-97.91667	19900504	9999	9999	0	0	0
GHCND:USC00411625	CHALK MOUNTAIN TX US	362.4	32.15	-97.91667	19900505	9999	9999	0	0	0
GHCND:USC00411625	CHALK MOUNTAIN TX US	362.4	32.15	-97.91667	19900506	9999	9999	0	0	0
GHCND:USC00411625	CHALK MOUNTAIN TX US	362.4	32.15	-97.91667	19900507	9999	9999	0	0	0
GHCND:USC00411625	CHALK MOUNTAIN TX US	362.4	32.15	-97.91667	19900508	9999	9999	0	0	0
GHCND:USC00411625	CHALK MOUNTAIN TX US	362.4	32.15	-97.91667	19900509	9999	9999	0	0	0
GHCND:USC00411625	CHALK MOUNTAIN TX US	362.4	32.15	-97.91667	19900510	9999	9999	0	0	0
GHCND:USC00411625	CHALK MOUNTAIN TX US	362.4	32.15	-97.91667	19900511	9999	9999	13	0	0
GHCND:USC00411625	CHALK MOUNTAIN TX US	362.4	32.15	-97.91667	19900512	9999	9999	165	0	0
GHCND:USC00411625	CHALK MOUNTAIN TX US	362.4	32.15	-97.91667	19900513	9999	9999	0	0	0
GHCND:USC00411625	CHALK MOUNTAIN TX US	362.4	32.15	-97.91667	19900514	9999	9999	0	0	0
GHCND:USC00411625	CHALK MOUNTAIN TX US	362.4	32.15	-97.91667	19900515	9999	9999	0	0	0
GHCND:USC00411625	CHALK MOUNTAIN TX US	362.4	32.15	-97.91667	19900516	9999	9999	0	0	0
GHCND:USC00411625	CHALK MOUNTAIN TX US	362.4	32.15	-97.91667	19900517	9999	9999	51	0	0
GHCND:USC00411625	CHALK MOUNTAIN TX US	362.4	32.15	-97.91667	19900518	9999	9999	0	0	0
GHCND:USC00411625	CHALK MOUNTAIN TX US	362.4	32.15	-97.91667	19900519	9999	9999	38	0	0
GHCND:USC00411625	CHALK MOUNTAIN TX US	362.4	32.15	-97.91667	19900520	9999	9999	0	0	0
GHCND:USC00411625	CHALK MOUNTAIN TX US	362.4	32.15	-97.91667	19900521	9999	9999	38	0	0
GHCND:USC00411625	CHALK MOUNTAIN TX US	362.4	32.15	-97.91667	19900522	9999	9999	0	0	0
GHCND:USC00411625	CHALK MOUNTAIN TX US	362.4	32.15	-97.91667	19900523	9999	9999	0	0	0
GHCND:USC00411625	CHALK MOUNTAIN TX US	362.4	32.15	-97.91667	19900524	9999	9999	0	0	0
GHCND:USC00411625	CHALK MOUNTAIN TX US	362.4	32.15	-97.91667	19900525	9999	9999	0	0	0
GHCND:USC00411625	CHALK MOUNTAIN TX US	362.4	32.15	-97.91667	19900526	9999	9999	0	0	0
GHCND:USC00411625	CHALK MOUNTAIN TX US	362.4	32.15	-97.91667	19900527	9999	9999	20	0	0
GHCND:USC00411625	CHALK MOUNTAIN TX US	362.4	32.15	-97.91667	19900528	9999	9999	56	0	0
GHCND:USC00411625	CHALK MOUNTAIN TX US	362.4	32.15	-97.91667	19900529	9999	9999	0	0	0
GHCND:USC00411625	CHALK MOUNTAIN TX US	362.4	32.15	-97.91667	19900530	9999	9999	5	0	0
GHCND:USC00411625	CHALK MOUNTAIN TX US	362.4	32.15	-97.91667	19900531	9999	9999	0	0	0
GHCND:USC00411625	CHALK MOUNTAIN TX US	362.4	32.15	-97.91667	19900601	9999	9999	0	0	0
GHCND:USC00411625	CHALK MOUNTAIN TX US	362.4	32.15	-97.91667	19900602	9999	9999	0	0	0
GHCND:USC00411625	CHALK MOUNTAIN TX US	362.4	32.15	-97.91667	19900603	9999	9999	0	0	0
GHCND:USC00411625	CHALK MOUNTAIN TX US	362.4	32.15	-97.91667	19900604	9999	9999	617	0	0
GHCND:USC00411625	CHALK MOUNTAIN TX US	362.4	32.15	-97.91667	19900605	9999	9999	0	0	0
GHCND:USC00411625	CHALK MOUNTAIN TX US	362.4	32.15	-97.91667	19900606	9999	9999	0	0	0
GHCND:USC00411625	CHALK MOUNTAIN TX US	362.4	32.15	-97.91667	19900607	9999	9999	0	0	0
GHCND:USC00411625	CHALK MOUNTAIN TX US	362.4	32.15	-97.91667	19900608	9999	9999	0	0	0
GHCND:USC00411625	CHALK MOUNTAIN TX US	362.4	32.15	-97.91667	19900609	9999	9999	0	0	0





STATION	STATION_NAME	ELEVATION	LATITUDE	LONGITUDE	DATE	DAPR	MDPR	PRCP	SNOW	SNWD
GHCND:USC00411625	CHALK MOUNTAIN TX US	362.4	32.15	-97.91667	19900722	9999	9999	0	0	0
GHCND:USC00411625	CHALK MOUNTAIN TX US	362.4	32.15	-97.91667	19900723	9999	9999	0	0	0
GHCND:USC00411625	CHALK MOUNTAIN TX US	362.4	32.15	-97.91667	19900724	9999	9999	114	0	0
GHCND:USC00411625	CHALK MOUNTAIN TX US	362.4	32.15	-97.91667	19900725	9999	9999	361	0	0
GHCND:USC00411625	CHALK MOUNTAIN TX US	362.4	32.15	-97.91667	19900726	9999	9999	0	0	0
GHCND:USC00411625	CHALK MOUNTAIN TX US	362.4	32.15	-97.91667	19900727	9999	9999	0	0	0
GHCND:USC00411625	CHALK MOUNTAIN TX US	362.4	32.15	-97.91667	19900728	9999	9999	0	0	0
GHCND:USC00411625	CHALK MOUNTAIN TX US	362.4	32.15	-97.91667	19900729	9999	9999	0	0	0
GHCND:USC00411625	CHALK MOUNTAIN TX US	362.4	32.15	-97.91667	19900730	9999	9999	81	0	0
GHCND:USC00411625	CHALK MOUNTAIN TX US	362.4	32.15	-97.91667	19900731	9999	9999	0	0	0
GHCND:USC00411625	CHALK MOUNTAIN TX US	362.4	32.15	-97.91667	19900801	9999	9999	0	0	0
GHCND:USC00411625	CHALK MOUNTAIN TX US	362.4	32.15	-97.91667	19900802	9999	9999	203	0	0
GHCND:USC00411625	CHALK MOUNTAIN TX US	362.4	32.15	-97.91667	19900803	9999	9999	0	0	0
GHCND:USC00411625	CHALK MOUNTAIN TX US	362.4	32.15	-97.91667	19900804	9999	9999	254	0	0
GHCND:USC00411625	CHALK MOUNTAIN TX US	362.4	32.15	-97.91667	19900805	9999	9999	163	0	0
GHCND:USC00411625	CHALK MOUNTAIN TX US	362.4	32.15	-97.91667	19900806	9999	9999	135	0	0
GHCND:USC00411625	CHALK MOUNTAIN TX US	362.4	32.15	-97.91667	19900807	9999	9999	0	0	0
GHCND:USC00411625	CHALK MOUNTAIN TX US	362.4	32.15	-97.91667	19900808	9999	9999	0	0	0
GHCND:USC00411625	CHALK MOUNTAIN TX US	362.4	32.15	-97.91667	19900809	9999	9999	0	0	0
GHCND:USC00411625	CHALK MOUNTAIN TX US	362.4	32.15	-97.91667	19900810	9999	9999	0	0	0
GHCND:USC00411625	CHALK MOUNTAIN TX US	362.4	32.15	-97.91667	19900811	9999	9999	0	0	0
GHCND:USC00411625	CHALK MOUNTAIN TX US	362.4	32.15	-97.91667	19900812	9999	9999	0	0	0
GHCND:USC00411625	CHALK MOUNTAIN TX US	362.4	32.15	-97.91667	19900813	9999	9999	0	0	0
GHCND:USC00411625	CHALK MOUNTAIN TX US	362.4	32.15	-97.91667	19900814	9999	9999	0	0	0
GHCND:USC00411625	CHALK MOUNTAIN TX US	362.4	32.15	-97.91667	19900815	9999	9999	0	0	0
GHCND:USC00411625	CHALK MOUNTAIN TX US	362.4	32.15	-97.91667	19900816	9999	9999	0	0	0
GHCND:USC00411625	CHALK MOUNTAIN TX US	362.4	32.15	-97.91667	19900817	9999	9999	0	0	0
GHCND:USC00411625	CHALK MOUNTAIN TX US	362.4	32.15	-97.91667	19900818	9999	9999	51	0	0
GHCND:USC00411625	CHALK MOUNTAIN TX US	362.4	32.15	-97.91667	19900819	9999	9999	0	0	0
GHCND:USC00411625	CHALK MOUNTAIN TX US	362.4	32.15	-97.91667	19900820	9999	9999	0	0	0
GHCND:USC00411625	CHALK MOUNTAIN TX US	362.4	32.15	-97.91667	19900821	9999	9999	0	0	0
GHCND:USC00411625	CHALK MOUNTAIN TX US	362.4	32.15	-97.91667	19900822	9999	9999	0	0	0
GHCND:USC00411625	CHALK MOUNTAIN TX US	362.4	32.15	-97.91667	19900823	9999	9999	5	0	0
GHCND:USC00411625	CHALK MOUNTAIN TX US	362.4	32.15	-97.91667	19900824	9999	9999	25	0	0
GHCND:USC00411625	CHALK MOUNTAIN TX US	362.4	32.15	-97.91667	19900825	9999	9999	0	0	0
GHCND:USC00411625	CHALK MOUNTAIN TX US	362.4	32.15	-97.91667	19900826	9999	9999	0	0	0
GHCND:USC00411625	CHALK MOUNTAIN TX US	362.4	32.15	-97.91667	19900827	9999	9999	0	0	0
GHCND:USC00411625	CHALK MOUNTAIN TX US	362.4	32.15	-97.91667	19900828	9999	9999	0	0	0
GHCND:USC00411625	CHALK MOUNTAIN TX US	362.4	32.15	-97.91667	19900829	9999	9999	0	0	0
GHCND:USC00411625	CHALK MOUNTAIN TX US	362.4	32.15	-97.91667	19900830	9999	9999	0	0	0
GHCND:USC00411625	CHALK MOUNTAIN TX US	362.4	32.15	-97.91667	19900831	9999	9999	582	0	0
GHCND:USC00411625	CHALK MOUNTAIN TX US	362.4	32.15	-97.91667	19900901	9999	9999	0	0	0

STATION	STATION_NAME	ELEVATION	LATITUDE	LONGITUDE	DATE	DAPR	MDPR	PRCP	SNOW	SNWD
GHCND:USC00411625	CHALK MOUNTAIN TX US	362.4	32.15	-97.91667	19900902	9999	9999	117	0	0
GHCND:USC00411625	CHALK MOUNTAIN TX US	362.4	32.15	-97.91667	19900903	9999	9999	0	0	0
GHCND:USC00411625	CHALK MOUNTAIN TX US	362.4	32.15	-97.91667	19900904	9999	9999	0	0	0
GHCND:USC00411625	CHALK MOUNTAIN TX US	362.4	32.15	-97.91667	19900905	9999	9999	0	0	0
GHCND:USC00411625	CHALK MOUNTAIN TX US	362.4	32.15	-97.91667	19900906	9999	9999	0	0	0
GHCND:USC00411625	CHALK MOUNTAIN TX US	362.4	32.15	-97.91667	19900907	9999	9999	0	0	0
GHCND:USC00411625	CHALK MOUNTAIN TX US	362.4	32.15	-97.91667	19900908	9999	9999	0	0	0
GHCND:USC00411625	CHALK MOUNTAIN TX US	362.4	32.15	-97.91667	19900909	9999	9999	211	0	0
GHCND:USC00411625	CHALK MOUNTAIN TX US	362.4	32.15	-97.91667	19900910	9999	9999	0	0	0
GHCND:USC00411625	CHALK MOUNTAIN TX US	362.4	32.15	-97.91667	19900911	9999	9999	0	0	0
GHCND:USC00411625	CHALK MOUNTAIN TX US	362.4	32.15	-97.91667	19900912	9999	9999	0	0	0
GHCND:USC00411625	CHALK MOUNTAIN TX US	362.4	32.15	-97.91667	19900913	9999	9999	0	0	0
GHCND:USC00411625	CHALK MOUNTAIN TX US	362.4	32.15	-97.91667	19900914	9999	9999	0	0	0
GHCND:USC00411625	CHALK MOUNTAIN TX US	362.4	32.15	-97.91667	19900915	9999	9999	0	0	0
GHCND:USC00411625	CHALK MOUNTAIN TX US	362.4	32.15	-97.91667	19900916	9999	9999	0	0	0
GHCND:USC00411625	CHALK MOUNTAIN TX US	362.4	32.15	-97.91667	19900917	9999	9999	36	0	0
GHCND:USC00411625	CHALK MOUNTAIN TX US	362.4	32.15	-97.91667	19900918	9999	9999	0	0	0
GHCND:USC00411625	CHALK MOUNTAIN TX US	362.4	32.15	-97.91667	19900919	9999	9999	0	0	0
GHCND:USC00411625	CHALK MOUNTAIN TX US	362.4	32.15	-97.91667	19900920	9999	9999	13	0	0
GHCND:USC00411625	CHALK MOUNTAIN TX US	362.4	32.15	-97.91667	19900921	9999	9999	127	0	0
GHCND:USC00411625	CHALK MOUNTAIN TX US	362.4	32.15	-97.91667	19900922	9999	9999	267	0	0
GHCND:USC00411625	CHALK MOUNTAIN TX US	362.4	32.15	-97.91667	19900923	9999	9999	124	0	0
GHCND:USC00411625	CHALK MOUNTAIN TX US	362.4	32.15	-97.91667	19900924	9999	9999	0	0	0
GHCND:USC00411625	CHALK MOUNTAIN TX US	362.4	32.15	-97.91667	19900925	9999	9999	0	0	0
GHCND:USC00411625	CHALK MOUNTAIN TX US	362.4	32.15	-97.91667	19900926	9999	9999	0	0	0
GHCND:USC00411625	CHALK MOUNTAIN TX US	362.4	32.15	-97.91667	19900927	9999	9999	0	0	0
GHCND:USC00411625	CHALK MOUNTAIN TX US	362.4	32.15	-97.91667	19900928	9999	9999	0	0	0
GHCND:USC00411625	CHALK MOUNTAIN TX US	362.4	32.15	-97.91667	19900929	9999	9999	0	0	0
GHCND:USC00411625	CHALK MOUNTAIN TX US	362.4	32.15	-97.91667	19900930	9999	9999	0	0	0
GHCND:USC00411625	CHALK MOUNTAIN TX US	362.4	32.15	-97.91667	19901001	9999	9999	0	0	0
GHCND:USC00411625	CHALK MOUNTAIN TX US	362.4	32.15	-97.91667	19901002	9999	9999	0	0	0
GHCND:USC00411625	CHALK MOUNTAIN TX US	362.4	32.15	-97.91667	19901003	9999	9999	8	0	0
GHCND:USC00411625	CHALK MOUNTAIN TX US	362.4	32.15	-97.91667	19901004	9999	9999	89	0	0
GHCND:USC00411625	CHALK MOUNTAIN TX US	362.4	32.15	-97.91667	19901005	9999	9999	0	0	0
GHCND:USC00411625	CHALK MOUNTAIN TX US	362.4	32.15	-97.91667	19901006	9999	9999	0	0	0
GHCND:USC00411625	CHALK MOUNTAIN TX US	362.4	32.15	-97.91667	19901007	9999	9999	0	0	0
GHCND:USC00411625	CHALK MOUNTAIN TX US	362.4	32.15	-97.91667	19901008	9999	9999	0	0	0
GHCND:USC00411625	CHALK MOUNTAIN TX US	362.4	32.15	-97.91667	19901009	9999	9999	394	0	0
GHCND:USC00411625	CHALK MOUNTAIN TX US	362.4	32.15	-97.91667	19901010	9999	9999	0	0	0
GHCND:USC00411625	CHALK MOUNTAIN TX US	362.4	32.15	-97.91667	19901011	9999	9999	0	0	0
GHCND:USC00411625	CHALK MOUNTAIN TX US	362.4	32.15	-97.91667	19901012	9999	9999	0	0	0
GHCND:USC00411625	CHALK MOUNTAIN TX US	362.4	32.15	-97.91667	19901013	9999	9999	0	0	0



STATION	STATION_NAME	ELEVATION	LATITUDE	LONGITUDE	DATE	DAPR	MDPR	PRCP	SNOW	SNWD
GHCND:USC00411625	CHALK MOUNTAIN TX US	362.4	32.15	-97.91667	19901125	9999	9999	0	0	0
GHCND:USC00411625	CHALK MOUNTAIN TX US	362.4	32.15	-97.91667	19901126	9999	9999	0	0	0
GHCND:USC00411625	CHALK MOUNTAIN TX US	362.4	32.15	-97.91667	19901127	9999	9999	10	0	0
GHCND:USC00411625	CHALK MOUNTAIN TX US	362.4	32.15	-97.91667	19901128	9999	9999	20	0	0
GHCND:USC00411625	CHALK MOUNTAIN TX US	362.4	32.15	-97.91667	19901129	9999	9999	0	0	0
GHCND:USC00411625	CHALK MOUNTAIN TX US	362.4	32.15	-97.91667	19901130	9999	9999	0	0	0
GHCND:USC00411625	CHALK MOUNTAIN TX US	362.4	32.15	-97.91667	19901201	9999	9999	0	0	0
GHCND:USC00411625	CHALK MOUNTAIN TX US	362.4	32.15	-97.91667	19901202	9999	9999	0	0	0
GHCND:USC00411625	CHALK MOUNTAIN TX US	362.4	32.15	-97.91667	19901203	9999	9999	46	0	0
GHCND:USC00411625	CHALK MOUNTAIN TX US	362.4	32.15	-97.91667	19901204	9999	9999	0	0	0
GHCND:USC00411625	CHALK MOUNTAIN TX US	362.4	32.15	-97.91667	19901205	9999	9999	0	0	0
GHCND:USC00411625	CHALK MOUNTAIN TX US	362.4	32.15	-97.91667	19901206	9999	9999	0	0	0
GHCND:USC00411625	CHALK MOUNTAIN TX US	362.4	32.15	-97.91667	19901207	9999	9999	0	0	0
GHCND:USC00411625	CHALK MOUNTAIN TX US	362.4	32.15	-97.91667	19901208	9999	9999	0	0	0
GHCND:USC00411625	CHALK MOUNTAIN TX US	362.4	32.15	-97.91667	19901209	9999	9999	0	0	0
GHCND:USC00411625	CHALK MOUNTAIN TX US	362.4	32.15	-97.91667	19901210	9999	9999	0	0	0
GHCND:USC00411625	CHALK MOUNTAIN TX US	362.4	32.15	-97.91667	19901211	9999	9999	0	0	0
GHCND:USC00411625	CHALK MOUNTAIN TX US	362.4	32.15	-97.91667	19901212	9999	9999	0	0	0
GHCND:USC00411625	CHALK MOUNTAIN TX US	362.4	32.15	-97.91667	19901213	9999	9999	0	0	0
GHCND:USC00411625	CHALK MOUNTAIN TX US	362.4	32.15	-97.91667	19901214	9999	9999	0	0	0
GHCND:USC00411625	CHALK MOUNTAIN TX US	362.4	32.15	-97.91667	19901215	9999	9999	0	0	0
GHCND:USC00411625	CHALK MOUNTAIN TX US	362.4	32.15	-97.91667	19901216	9999	9999	5	0	0
GHCND:USC00411625	CHALK MOUNTAIN TX US	362.4	32.15	-97.91667	19901217	9999	9999	8	0	0
GHCND:USC00411625	CHALK MOUNTAIN TX US	362.4	32.15	-97.91667	19901218	9999	9999	46	0	0
GHCND:USC00411625	CHALK MOUNTAIN TX US	362.4	32.15	-97.91667	19901219	9999	9999	0	0	0
GHCND:USC00411625	CHALK MOUNTAIN TX US	362.4	32.15	-97.91667	19901220	9999	9999	0	0	0
GHCND:USC00411625	CHALK MOUNTAIN TX US	362.4	32.15	-97.91667	19901221	9999	9999	0	0	0
GHCND:USC00411625	CHALK MOUNTAIN TX US	362.4	32.15	-97.91667	19901222	9999	9999	9999	25	51
GHCND:USC00411625	CHALK MOUNTAIN TX US	362.4	32.15	-97.91667	19901223	9999	9999	9999	25	0
GHCND:USC00411625	CHALK MOUNTAIN TX US	362.4	32.15	-97.91667	19901224	9999	9999	0	0	0
GHCND:USC00411625	CHALK MOUNTAIN TX US	362.4	32.15	-97.91667	19901225	9999	9999	0	0	0
GHCND:USC00411625	CHALK MOUNTAIN TX US	362.4	32.15	-97.91667	19901226	9999	9999	8	0	0
GHCND:USC00411625	CHALK MOUNTAIN TX US	362.4	32.15	-97.91667	19901227	9999	9999	43	0	0
GHCND:USC00411625	CHALK MOUNTAIN TX US	362.4	32.15	-97.91667	19901228	9999	9999	0	0	0
GHCND:USC00411625	CHALK MOUNTAIN TX US	362.4	32.15	-97.91667	19901229	9999	9999	38	0	0
GHCND:USC00411625	CHALK MOUNTAIN TX US	362.4	32.15	-97.91667	19901230	9999	9999	8	3	0
GHCND:USC00411625	CHALK MOUNTAIN TX US	362.4	32.15	-97.91667	19901231	9999	9999	0	0	0
GHCND:USC00411625	CHALK MOUNTAIN TX US	362.4	32.15	-97.91667	19910101	9999	9999	0	0	0
GHCND:USC00411625	CHALK MOUNTAIN TX US	362.4	32.15	-97.91667	19910102	9999	9999	0	0	0
GHCND:USC00411625	CHALK MOUNTAIN TX US	362.4	32.15	-97.91667	19910103	9999	9999	8	0	0
GHCND:USC00411625	CHALK MOUNTAIN TX US	362.4	32.15	-97.91667	19910104	9999	9999	15	0	0
GHCND:USC00411625	CHALK MOUNTAIN TX US	362.4	32.15	-97.91667	19910105	9999	9999	5	0	0

STATION	STATION_NAME	ELEVATION	LATITUDE	LONGITUDE	DATE	DAPR	MDPR	PRCP	SNOW	SNWD
GHCND:USC00411625	CHALK MOUNTAIN TX US	362.4	32.15	-97.91667	19910106	9999	9999	38	0	0
GHCND:USC00411625	CHALK MOUNTAIN TX US	362.4	32.15	-97.91667	19910107	9999	9999	13	0	0
GHCND:USC00411625	CHALK MOUNTAIN TX US	362.4	32.15	-97.91667	19910108	9999	9999	0	0	0
GHCND:USC00411625	CHALK MOUNTAIN TX US	362.4	32.15	-97.91667	19910109	9999	9999	0	0	0
GHCND:USC00411625	CHALK MOUNTAIN TX US	362.4	32.15	-97.91667	19910110	9999	9999	330	0	0
GHCND:USC00411625	CHALK MOUNTAIN TX US	362.4	32.15	-97.91667	19910111	9999	9999	0	0	0
GHCND:USC00411625	CHALK MOUNTAIN TX US	362.4	32.15	-97.91667	19910112	9999	9999	0	0	0
GHCND:USC00411625	CHALK MOUNTAIN TX US	362.4	32.15	-97.91667	19910113	9999	9999	0	0	0
GHCND:USC00411625	CHALK MOUNTAIN TX US	362.4	32.15	-97.91667	19910114	9999	9999	0	0	0
GHCND:USC00411625	CHALK MOUNTAIN TX US	362.4	32.15	-97.91667	19910115	9999	9999	8	0	0
GHCND:USC00411625	CHALK MOUNTAIN TX US	362.4	32.15	-97.91667	19910116	9999	9999	0	0	0
GHCND:USC00411625	CHALK MOUNTAIN TX US	362.4	32.15	-97.91667	19910117	9999	9999	0	0	0
GHCND:USC00411625	CHALK MOUNTAIN TX US	362.4	32.15	-97.91667	19910118	9999	9999	330	0	0
GHCND:USC00411625	CHALK MOUNTAIN TX US	362.4	32.15	-97.91667	19910119	9999	9999	104	0	0
GHCND:USC00411625	CHALK MOUNTAIN TX US	362.4	32.15	-97.91667	19910120	9999	9999	0	0	0
GHCND:USC00411625	CHALK MOUNTAIN TX US	362.4	32.15	-97.91667	19910121	9999	9999	0	0	0
GHCND:USC00411625	CHALK MOUNTAIN TX US	362.4	32.15	-97.91667	19910122	9999	9999	0	0	0
GHCND:USC00411625	CHALK MOUNTAIN TX US	362.4	32.15	-97.91667	19910123	9999	9999	0	0	0
GHCND:USC00411625	CHALK MOUNTAIN TX US	362.4	32.15	-97.91667	19910124	9999	9999	56	0	0
GHCND:USC00411625	CHALK MOUNTAIN TX US	362.4	32.15	-97.91667	19910125	9999	9999	0	0	0
GHCND:USC00411625	CHALK MOUNTAIN TX US	362.4	32.15	-97.91667	19910126	9999	9999	0	0	0
GHCND:USC00411625	CHALK MOUNTAIN TX US	362.4	32.15	-97.91667	19910127	9999	9999	0	0	0
GHCND:USC00411625	CHALK MOUNTAIN TX US	362.4	32.15	-97.91667	19910128	9999	9999	0	0	0
GHCND:USC00411625	CHALK MOUNTAIN TX US	362.4	32.15	-97.91667	19910129	9999	9999	0	0	0
GHCND:USC00411625	CHALK MOUNTAIN TX US	362.4	32.15	-97.91667	19910130	9999	9999	5	9999	0
GHCND:USC00411625	CHALK MOUNTAIN TX US	362.4	32.15	-97.91667	19910131	9999	9999	0	0	0
GHCND:USC00411625	CHALK MOUNTAIN TX US	362.4	32.15	-97.91667	19910201	9999	9999	0	0	0
GHCND:USC00411625	CHALK MOUNTAIN TX US	362.4	32.15	-97.91667	19910202	9999	9999	0	0	0
GHCND:USC00411625	CHALK MOUNTAIN TX US	362.4	32.15	-97.91667	19910203	9999	9999	0	0	0
GHCND:USC00411625	CHALK MOUNTAIN TX US	362.4	32.15	-97.91667	19910204	9999	9999	56	0	0
GHCND:USC00411625	CHALK MOUNTAIN TX US	362.4	32.15	-97.91667	19910205	9999	9999	25	0	0
GHCND:USC00411625	CHALK MOUNTAIN TX US	362.4	32.15	-97.91667	19910206	9999	9999	13	0	0
GHCND:USC00411625	CHALK MOUNTAIN TX US	362.4	32.15	-97.91667	19910207	9999	9999	0	0	0
GHCND:USC00411625	CHALK MOUNTAIN TX US	362.4	32.15	-97.91667	19910208	9999	9999	0	0	0
GHCND:USC00411625	CHALK MOUNTAIN TX US	362.4	32.15	-97.91667	19910209	9999	9999	0	0	0
GHCND:USC00411625	CHALK MOUNTAIN TX US	362.4	32.15	-97.91667	19910210	9999	9999	0	0	0
GHCND:USC00411625	CHALK MOUNTAIN TX US	362.4	32.15	-97.91667	19910211	9999	9999	0	0	0
GHCND:USC00411625	CHALK MOUNTAIN TX US	362.4	32.15	-97.91667	19910212	9999	9999	8	0	0
GHCND:USC00411625	CHALK MOUNTAIN TX US	362.4	32.15	-97.91667	19910213	9999	9999	0	0	0
GHCND:USC00411625	CHALK MOUNTAIN TX US	362.4	32.15	-97.91667	19910214	9999	9999	0	0	0
GHCND:USC00411625	CHALK MOUNTAIN TX US	362.4	32.15	-97.91667	19910215	9999	9999	0	0	0
GHCND:USC00411625	CHALK MOUNTAIN TX US	362.4	32.15	-97.91667	19910216	9999	9999	0	0	0



STATION	STATION_NAME	ELEVATION	LATITUDE	LONGITUDE	DATE	DAPR	MDPR	PRCP	SNOW	SNWD
GHCND:USC00411625	CHALK MOUNTAIN TX US	362.4	32.15	-97.91667	19910331	9999	9999	0	0	0
GHCND:USC00411625	CHALK MOUNTAIN TX US	362.4	32.15	-97.91667	19910401	9999	9999	0	0	0
GHCND:USC00411625	CHALK MOUNTAIN TX US	362.4	32.15	-97.91667	19910402	9999	9999	0	0	0
GHCND:USC00411625	CHALK MOUNTAIN TX US	362.4	32.15	-97.91667	19910403	9999	9999	0	0	0
GHCND:USC00411625	CHALK MOUNTAIN TX US	362.4	32.15	-97.91667	19910404	9999	9999	0	0	0
GHCND:USC00411625	CHALK MOUNTAIN TX US	362.4	32.15	-97.91667	19910405	9999	9999	0	0	0
GHCND:USC00411625	CHALK MOUNTAIN TX US	362.4	32.15	-97.91667	19910406	9999	9999	0	0	0
GHCND:USC00411625	CHALK MOUNTAIN TX US	362.4	32.15	-97.91667	19910407	9999	9999	0	0	0
GHCND:USC00411625	CHALK MOUNTAIN TX US	362.4	32.15	-97.91667	19910408	9999	9999	0	0	0
GHCND:USC00411625	CHALK MOUNTAIN TX US	362.4	32.15	-97.91667	19910409	9999	9999	0	0	0
GHCND:USC00411625	CHALK MOUNTAIN TX US	362.4	32.15	-97.91667	19910410	9999	9999	0	0	0
GHCND:USC00411625	CHALK MOUNTAIN TX US	362.4	32.15	-97.91667	19910411	9999	9999	0	0	0
GHCND:USC00411625	CHALK MOUNTAIN TX US	362.4	32.15	-97.91667	19910412	9999	9999	18	0	0
GHCND:USC00411625	CHALK MOUNTAIN TX US	362.4	32.15	-97.91667	19910413	9999	9999	0	0	0
GHCND:USC00411625	CHALK MOUNTAIN TX US	362.4	32.15	-97.91667	19910414	9999	9999	523	0	0
GHCND:USC00411625	CHALK MOUNTAIN TX US	362.4	32.15	-97.91667	19910415	9999	9999	0	0	0
GHCND:USC00411625	CHALK MOUNTAIN TX US	362.4	32.15	-97.91667	19910416	9999	9999	0	0	0
GHCND:USC00411625	CHALK MOUNTAIN TX US	362.4	32.15	-97.91667	19910417	9999	9999	0	0	0
GHCND:USC00411625	CHALK MOUNTAIN TX US	362.4	32.15	-97.91667	19910418	9999	9999	267	0	0
GHCND:USC00411625	CHALK MOUNTAIN TX US	362.4	32.15	-97.91667	19910419	9999	9999	0	0	0
GHCND:USC00411625	CHALK MOUNTAIN TX US	362.4	32.15	-97.91667	19910420	9999	9999	0	0	0
GHCND:USC00411625	CHALK MOUNTAIN TX US	362.4	32.15	-97.91667	19910421	9999	9999	0	0	0
GHCND:USC00411625	CHALK MOUNTAIN TX US	362.4	32.15	-97.91667	19910422	9999	9999	0	0	0
GHCND:USC00411625	CHALK MOUNTAIN TX US	362.4	32.15	-97.91667	19910423	9999	9999	0	0	0
GHCND:USC00411625	CHALK MOUNTAIN TX US	362.4	32.15	-97.91667	19910424	9999	9999	0	0	0
GHCND:USC00411625	CHALK MOUNTAIN TX US	362.4	32.15	-97.91667	19910425	9999	9999	13	0	0
GHCND:USC00411625	CHALK MOUNTAIN TX US	362.4	32.15	-97.91667	19910426	9999	9999	0	0	0
GHCND:USC00411625	CHALK MOUNTAIN TX US	362.4	32.15	-97.91667	19910427	9999	9999	0	0	0
GHCND:USC00411625	CHALK MOUNTAIN TX US	362.4	32.15	-97.91667	19910428	9999	9999	0	0	0
GHCND:USC00411625	CHALK MOUNTAIN TX US	362.4	32.15	-97.91667	19910429	9999	9999	20	0	0
GHCND:USC00411625	CHALK MOUNTAIN TX US	362.4	32.15	-97.91667	19910430	9999	9999	0	0	0
GHCND:USC00411625	CHALK MOUNTAIN TX US	362.4	32.15	-97.91667	19910501	9999	9999	0	0	0
GHCND:USC00411625	CHALK MOUNTAIN TX US	362.4	32.15	-97.91667	19910502	9999	9999	0	0	0
GHCND:USC00411625	CHALK MOUNTAIN TX US	362.4	32.15	-97.91667	19910503	9999	9999	36	0	0
GHCND:USC00411625	CHALK MOUNTAIN TX US	362.4	32.15	-97.91667	19910504	9999	9999	20	0	0
GHCND:USC00411625	CHALK MOUNTAIN TX US	362.4	32.15	-97.91667	19910505	9999	9999	165	0	0
GHCND:USC00411625	CHALK MOUNTAIN TX US	362.4	32.15	-97.91667	19910506	9999	9999	0	0	0
GHCND:USC00411625	CHALK MOUNTAIN TX US	362.4	32.15	-97.91667	19910507	9999	9999	0	0	0
GHCND:USC00411625	CHALK MOUNTAIN TX US	362.4	32.15	-97.91667	19910508	9999	9999	445	0	0
GHCND:USC00411625	CHALK MOUNTAIN TX US	362.4	32.15	-97.91667	19910509	9999	9999	0	0	0
GHCND:USC00411625	CHALK MOUNTAIN TX US	362.4	32.15	-97.91667	19910510	9999	9999	0	0	0
GHCND:USC00411625	CHALK MOUNTAIN TX US	362.4	32.15	-97.91667	19910511	9999	9999	0	0	0

STATION	STATION_NAME	ELEVATION	LATITUDE	LONGITUDE	DATE	DAPR	MDPR	PRCP	SNOW	SNWD
GHCND:USC00411625	CHALK MOUNTAIN TX US	362.4	32.15	-97.91667	19910512	9999	9999	0	0	0
GHCND:USC00411625	CHALK MOUNTAIN TX US	362.4	32.15	-97.91667	19910513	9999	9999	0	0	0
GHCND:USC00411625	CHALK MOUNTAIN TX US	362.4	32.15	-97.91667	19910514	9999	9999	0	0	0
GHCND:USC00411625	CHALK MOUNTAIN TX US	362.4	32.15	-97.91667	19910515	9999	9999	165	0	0
GHCND:USC00411625	CHALK MOUNTAIN TX US	362.4	32.15	-97.91667	19910516	9999	9999	0	0	0
GHCND:USC00411625	CHALK MOUNTAIN TX US	362.4	32.15	-97.91667	19910517	9999	9999	0	0	0
GHCND:USC00411625	CHALK MOUNTAIN TX US	362.4	32.15	-97.91667	19910518	9999	9999	0	0	0
GHCND:USC00411625	CHALK MOUNTAIN TX US	362.4	32.15	-97.91667	19910519	9999	9999	0	0	0
GHCND:USC00411625	CHALK MOUNTAIN TX US	362.4	32.15	-97.91667	19910520	9999	9999	0	0	0
GHCND:USC00411625	CHALK MOUNTAIN TX US	362.4	32.15	-97.91667	19910521	9999	9999	170	0	0
GHCND:USC00411625	CHALK MOUNTAIN TX US	362.4	32.15	-97.91667	19910522	9999	9999	8	0	0
GHCND:USC00411625	CHALK MOUNTAIN TX US	362.4	32.15	-97.91667	19910523	9999	9999	0	0	0
GHCND:USC00411625	CHALK MOUNTAIN TX US	362.4	32.15	-97.91667	19910524	9999	9999	0	0	0
GHCND:USC00411625	CHALK MOUNTAIN TX US	362.4	32.15	-97.91667	19910525	9999	9999	358	0	0
GHCND:USC00411625	CHALK MOUNTAIN TX US	362.4	32.15	-97.91667	19910526	9999	9999	0	0	0
GHCND:USC00411625	CHALK MOUNTAIN TX US	362.4	32.15	-97.91667	19910527	9999	9999	0	0	0
GHCND:USC00411625	CHALK MOUNTAIN TX US	362.4	32.15	-97.91667	19910528	9999	9999	0	0	0
GHCND:USC00411625	CHALK MOUNTAIN TX US	362.4	32.15	-97.91667	19910529	9999	9999	0	0	0
GHCND:USC00411625	CHALK MOUNTAIN TX US	362.4	32.15	-97.91667	19910530	9999	9999	0	0	0
GHCND:USC00411625	CHALK MOUNTAIN TX US	362.4	32.15	-97.91667	19910531	9999	9999	0	0	0
GHCND:USC00411625	CHALK MOUNTAIN TX US	362.4	32.15	-97.91667	19910601	9999	9999	0	0	0
GHCND:USC00411625	CHALK MOUNTAIN TX US	362.4	32.15	-97.91667	19910602	9999	9999	0	0	0
GHCND:USC00411625	CHALK MOUNTAIN TX US	362.4	32.15	-97.91667	19910603	9999	9999	615	0	0
GHCND:USC00411625	CHALK MOUNTAIN TX US	362.4	32.15	-97.91667	19910604	9999	9999	64	0	0
GHCND:USC00411625	CHALK MOUNTAIN TX US	362.4	32.15	-97.91667	19910605	9999	9999	0	0	0
GHCND:USC00411625	CHALK MOUNTAIN TX US	362.4	32.15	-97.91667	19910606	9999	9999	0	0	0
GHCND:USC00411625	CHALK MOUNTAIN TX US	362.4	32.15	-97.91667	19910607	9999	9999	51	0	0
GHCND:USC00411625	CHALK MOUNTAIN TX US	362.4	32.15	-97.91667	19910608	9999	9999	0	0	0
GHCND:USC00411625	CHALK MOUNTAIN TX US	362.4	32.15	-97.91667	19910609	9999	9999	0	0	0
GHCND:USC00411625	CHALK MOUNTAIN TX US	362.4	32.15	-97.91667	19910610	9999	9999	135	0	0
GHCND:USC00411625	CHALK MOUNTAIN TX US	362.4	32.15	-97.91667	19910611	9999	9999	0	0	0
GHCND:USC00411625	CHALK MOUNTAIN TX US	362.4	32.15	-97.91667	19910612	9999	9999	0	0	0
GHCND:USC00411625	CHALK MOUNTAIN TX US	362.4	32.15	-97.91667	19910613	9999	9999	0	0	0
GHCND:USC00411625	CHALK MOUNTAIN TX US	362.4	32.15	-97.91667	19910614	9999	9999	0	0	0
GHCND:USC00411625	CHALK MOUNTAIN TX US	362.4	32.15	-97.91667	19910615	9999	9999	224	0	0
GHCND:USC00411625	CHALK MOUNTAIN TX US	362.4	32.15	-97.91667	19910616	9999	9999	0	0	0
GHCND:USC00411625	CHALK MOUNTAIN TX US	362.4	32.15	-97.91667	19910617	9999	9999	81	0	0
GHCND:USC00411625	CHALK MOUNTAIN TX US	362.4	32.15	-97.91667	19910618	9999	9999	0	0	0
GHCND:USC00411625	CHALK MOUNTAIN TX US	362.4	32.15	-97.91667	19910619	9999	9999	0	0	0
GHCND:USC00411625	CHALK MOUNTAIN TX US	362.4	32.15	-97.91667	19910620	9999	9999	0	0	0
GHCND:USC00411625	CHALK MOUNTAIN TX US	362.4	32.15	-97.91667	19910621	9999	9999	0	0	0
GHCND:USC00411625	CHALK MOUNTAIN TX US	362.4	32.15	-97.91667	19910622	9999	9999	0	0	0



STATION	STATION_NAME	ELEVATION	LATITUDE	LONGITUDE	DATE	DAPR	MDPR	PRCP	SNOW	SNWD
GHCND:USC00411625	CHALK MOUNTAIN TX US	362.4	32.15	-97.91667	19910623	9999	9999	0	0	0
GHCND:USC00411625	CHALK MOUNTAIN TX US	362.4	32.15	-97.91667	19910624	9999	9999	0	0	0
GHCND:USC00411625	CHALK MOUNTAIN TX US	362.4	32.15	-97.91667	19910625	9999	9999	0	0	0
GHCND:USC00411625	CHALK MOUNTAIN TX US	362.4	32.15	-97.91667	19910626	9999	9999	0	0	0
GHCND:USC00411625	CHALK MOUNTAIN TX US	362.4	32.15	-97.91667	19910627	9999	9999	0	0	0
GHCND:USC00411625	CHALK MOUNTAIN TX US	362.4	32.15	-97.91667	19910628	9999	9999	0	0	0
GHCND:USC00411625	CHALK MOUNTAIN TX US	362.4	32.15	-97.91667	19910629	9999	9999	25	0	0
GHCND:USC00411625	CHALK MOUNTAIN TX US	362.4	32.15	-97.91667	19910630	9999	9999	0	0	0
GHCND:USC00411625	CHALK MOUNTAIN TX US	362.4	32.15	-97.91667	19910701	9999	9999	0	0	0
GHCND:USC00411625	CHALK MOUNTAIN TX US	362.4	32.15	-97.91667	19910702	9999	9999	0	0	0
GHCND:USC00411625	CHALK MOUNTAIN TX US	362.4	32.15	-97.91667	19910703	9999	9999	0	0	0
GHCND:USC00411625	CHALK MOUNTAIN TX US	362.4	32.15	-97.91667	19910704	9999	9999	41	0	0
GHCND:USC00411625	CHALK MOUNTAIN TX US	362.4	32.15	-97.91667	19910705	9999	9999	0	0	0
GHCND:USC00411625	CHALK MOUNTAIN TX US	362.4	32.15	-97.91667	19910706	9999	9999	0	0	0
GHCND:USC00411625	CHALK MOUNTAIN TX US	362.4	32.15	-97.91667	19910707	9999	9999	0	0	0
GHCND:USC00411625	CHALK MOUNTAIN TX US	362.4	32.15	-97.91667	19910708	9999	9999	0	0	0
GHCND:USC00411625	CHALK MOUNTAIN TX US	362.4	32.15	-97.91667	19910709	9999	9999	0	0	0
GHCND:USC00411625	CHALK MOUNTAIN TX US	362.4	32.15	-97.91667	19910710	9999	9999	0	0	0
GHCND:USC00411625	CHALK MOUNTAIN TX US	362.4	32.15	-97.91667	19910711	9999	9999	0	0	0
GHCND:USC00411625	CHALK MOUNTAIN TX US	362.4	32.15	-97.91667	19910712	9999	9999	0	0	0
GHCND:USC00411625	CHALK MOUNTAIN TX US	362.4	32.15	-97.91667	19910713	9999	9999	0	0	0
GHCND:USC00411625	CHALK MOUNTAIN TX US	362.4	32.15	-97.91667	19910714	9999	9999	0	0	0
GHCND:USC00411625	CHALK MOUNTAIN TX US	362.4	32.15	-97.91667	19910715	9999	9999	0	0	0
GHCND:USC00411625	CHALK MOUNTAIN TX US	362.4	32.15	-97.91667	19910716	9999	9999	0	0	0
GHCND:USC00411625	CHALK MOUNTAIN TX US	362.4	32.15	-97.91667	19910717	9999	9999	0	0	0
GHCND:USC00411625	CHALK MOUNTAIN TX US	362.4	32.15	-97.91667	19910718	9999	9999	0	0	0
GHCND:USC00411625	CHALK MOUNTAIN TX US	362.4	32.15	-97.91667	19910719	9999	9999	0	0	0
GHCND:USC00411625	CHALK MOUNTAIN TX US	362.4	32.15	-97.91667	19910720	9999	9999	0	0	0
GHCND:USC00411625	CHALK MOUNTAIN TX US	362.4	32.15	-97.91667	19910721	9999	9999	0	0	0
GHCND:USC00411625	CHALK MOUNTAIN TX US	362.4	32.15	-97.91667	19910722	9999	9999	0	0	0
GHCND:USC00411625	CHALK MOUNTAIN TX US	362.4	32.15	-97.91667	19910723	9999	9999	0	0	0
GHCND:USC00411625	CHALK MOUNTAIN TX US	362.4	32.15	-97.91667	19910724	9999	9999	0	0	0
GHCND:USC00411625	CHALK MOUNTAIN TX US	362.4	32.15	-97.91667	19910725	9999	9999	89	0	0
GHCND:USC00411625	CHALK MOUNTAIN TX US	362.4	32.15	-97.91667	19910726	9999	9999	0	0	0
GHCND:USC00411625	CHALK MOUNTAIN TX US	362.4	32.15	-97.91667	19910727	9999	9999	0	0	0
GHCND:USC00411625	CHALK MOUNTAIN TX US	362.4	32.15	-97.91667	19910728	9999	9999	0	0	0
GHCND:USC00411625	CHALK MOUNTAIN TX US	362.4	32.15	-97.91667	19910729	9999	9999	53	0	0
GHCND:USC00411625	CHALK MOUNTAIN TX US	362.4	32.15	-97.91667	19910730	9999	9999	0	0	0
GHCND:USC00411625	CHALK MOUNTAIN TX US unknown	unknown	unknown	unknown	19910731	9999	9999	0	0	0
GHCND:USC00411625	CHALK MOUNTAIN TX US	350.5	32.15	-97.93333	19910901	9999	9999	0	0	0
GHCND:USC00411625	CHALK MOUNTAIN TX US	350.5	32.15	-97.93333	19910902	9999	9999	5	0	0
GHCND:USC00411625	CHALK MOUNTAIN TX US	350.5	32.15	-97.93333	19910903	9999	9999	0	0	0





STATION	STATION_NAME	ELEVATION	LATITUDE	LONGITUDE	DATE	DAPR	MDPR	PRCP	SNOW	SNWD
GHCND:USC00411625	CHALK MOUNTAIN TX US	350.5	32.15	-97.93333	19911127	9999	9999	0	0	0
GHCND:USC00411625	CHALK MOUNTAIN TX US	350.5	32.15	-97.93333	19911128	9999	9999	0	0	0
GHCND:USC00411625	CHALK MOUNTAIN TX US	350.5	32.15	-97.93333	19911129	9999	9999	0	0	0
GHCND:USC00411625	CHALK MOUNTAIN TX US	350.5	32.15	-97.93333	19911130	9999	9999	0	0	0
GHCND:USC00411625	CHALK MOUNTAIN TX US	350.5	32.15	-97.93333	19911201	9999	9999	74	0	0
GHCND:USC00411625	CHALK MOUNTAIN TX US	350.5	32.15	-97.93333	19911202	9999	9999	0	0	0
GHCND:USC00411625	CHALK MOUNTAIN TX US	350.5	32.15	-97.93333	19911203	9999	9999	0	0	0
GHCND:USC00411625	CHALK MOUNTAIN TX US	350.5	32.15	-97.93333	19911204	9999	9999	0	0	0
GHCND:USC00411625	CHALK MOUNTAIN TX US	350.5	32.15	-97.93333	19911205	9999	9999	0	0	0
GHCND:USC00411625	CHALK MOUNTAIN TX US	350.5	32.15	-97.93333	19911206	9999	9999	0	0	0
GHCND:USC00411625	CHALK MOUNTAIN TX US	350.5	32.15	-97.93333	19911207	9999	9999	0	0	0
GHCND:USC00411625	CHALK MOUNTAIN TX US	350.5	32.15	-97.93333	19911208	9999	9999	0	0	0
GHCND:USC00411625	CHALK MOUNTAIN TX US	350.5	32.15	-97.93333	19911209	9999	9999	66	0	0
GHCND:USC00411625	CHALK MOUNTAIN TX US	350.5	32.15	-97.93333	19911210	9999	9999	203	0	0
GHCND:USC00411625	CHALK MOUNTAIN TX US	350.5	32.15	-97.93333	19911211	9999	9999	122	0	0
GHCND:USC00411625	CHALK MOUNTAIN TX US	350.5	32.15	-97.93333	19911212	9999	9999	0	0	0
GHCND:USC00411625	CHALK MOUNTAIN TX US	350.5	32.15	-97.93333	19911213	9999	9999	0	0	0
GHCND:USC00411625	CHALK MOUNTAIN TX US	350.5	32.15	-97.93333	19911214	9999	9999	0	0	0
GHCND:USC00411625	CHALK MOUNTAIN TX US	350.5	32.15	-97.93333	19911215	9999	9999	0	0	0
GHCND:USC00411625	CHALK MOUNTAIN TX US	350.5	32.15	-97.93333	19911216	9999	9999	0	0	0
GHCND:USC00411625	CHALK MOUNTAIN TX US	350.5	32.15	-97.93333	19911217	9999	9999	15	0	0
GHCND:USC00411625	CHALK MOUNTAIN TX US	350.5	32.15	-97.93333	19911218	9999	9999	229	0	0
GHCND:USC00411625	CHALK MOUNTAIN TX US	350.5	32.15	-97.93333	19911219	9999	9999	597	0	0
GHCND:USC00411625	CHALK MOUNTAIN TX US	350.5	32.15	-97.93333	19911220	9999	9999	1054	0	0
GHCND:USC00411625	CHALK MOUNTAIN TX US	350.5	32.15	-97.93333	19911221	9999	9999	66	0	0
GHCND:USC00411625	CHALK MOUNTAIN TX US	350.5	32.15	-97.93333	19911222	9999	9999	0	0	0
GHCND:USC00411625	CHALK MOUNTAIN TX US	350.5	32.15	-97.93333	19911223	9999	9999	0	0	0
GHCND:USC00411625	CHALK MOUNTAIN TX US	350.5	32.15	-97.93333	19911224	9999	9999	0	0	0
GHCND:USC00411625	CHALK MOUNTAIN TX US	350.5	32.15	-97.93333	19911225	9999	9999	79	0	0
GHCND:USC00411625	CHALK MOUNTAIN TX US	350.5	32.15	-97.93333	19911226	9999	9999	0	0	0
GHCND:USC00411625	CHALK MOUNTAIN TX US	350.5	32.15	-97.93333	19911227	9999	9999	0	0	0
GHCND:USC00411625	CHALK MOUNTAIN TX US	350.5	32.15	-97.93333	19911228	9999	9999	0	0	0
GHCND:USC00411625	CHALK MOUNTAIN TX US	350.5	32.15	-97.93333	19911229	9999	9999	0	0	0
GHCND:USC00411625	CHALK MOUNTAIN TX US	350.5	32.15	-97.93333	19911230	9999	9999	0	0	0
GHCND:USC00411625	CHALK MOUNTAIN TX US	350.5	32.15	-97.93333	19911231	9999	9999	0	0	0
GHCND:USC00411625	CHALK MOUNTAIN TX US	350.5	32.15	-97.93333	19920101	9999	9999	104	9999	0
GHCND:USC00411625	CHALK MOUNTAIN TX US	350.5	32.15	-97.93333	19920104	9999	9999	119	9999	9999
GHCND:USC00411625	CHALK MOUNTAIN TX US	350.5	32.15	-97.93333	19920106	9999	9999	13	9999	9999
GHCND:USC00411625	CHALK MOUNTAIN TX US	350.5	32.15	-97.93333	19920111	9999	9999	38	9999	9999
GHCND:USC00411625	CHALK MOUNTAIN TX US	350.5	32.15	-97.93333	19920117	9999	9999	193	9999	9999
GHCND:USC00411625	CHALK MOUNTAIN TX US	350.5	32.15	-97.93333	19920118	9999	9999	28	9999	9999
GHCND:USC00411625	CHALK MOUNTAIN TX US	350.5	32.15	-97.93333	19920121	9999	9999	53	9999	9999

STATION	STATION_NAME	ELEVATION	LATITUDE	LONGITUDE	DATE	DAPR	MDPR	PRCP	SNOW	SNWD
GHCND:USC00411625	CHALK MOUNTAIN TX US	350.5	32.15	-97.93333	19920126	9999	9999	251	9999	9999
GHCND:USC00411625	CHALK MOUNTAIN TX US	350.5	32.15	-97.93333	19920127	9999	9999	13	9999	9999
GHCND:USC00411625	CHALK MOUNTAIN TX US	350.5	32.15	-97.93333	19920128	9999	9999	13	9999	9999
GHCND:USC00411625	CHALK MOUNTAIN TX US	350.5	32.15	-97.93333	19920201	9999	9999	0	0	0
GHCND:USC00411625	CHALK MOUNTAIN TX US	350.5	32.15	-97.93333	19920202	9999	9999	13	0	0
GHCND:USC00411625	CHALK MOUNTAIN TX US	350.5	32.15	-97.93333	19920203	9999	9999	81	0	0
GHCND:USC00411625	CHALK MOUNTAIN TX US	350.5	32.15	-97.93333	19920204	9999	9999	452	0	0
GHCND:USC00411625	CHALK MOUNTAIN TX US	350.5	32.15	-97.93333	19920205	9999	9999	46	0	0
GHCND:USC00411625	CHALK MOUNTAIN TX US	350.5	32.15	-97.93333	19920206	9999	9999	0	0	0
GHCND:USC00411625	CHALK MOUNTAIN TX US	350.5	32.15	-97.93333	19920207	9999	9999	0	0	0
GHCND:USC00411625	CHALK MOUNTAIN TX US	350.5	32.15	-97.93333	19920208	9999	9999	0	0	0
GHCND:USC00411625	CHALK MOUNTAIN TX US	350.5	32.15	-97.93333	19920209	9999	9999	0	0	0
GHCND:USC00411625	CHALK MOUNTAIN TX US	350.5	32.15	-97.93333	19920210	9999	9999	13	0	0
GHCND:USC00411625	CHALK MOUNTAIN TX US	350.5	32.15	-97.93333	19920211	9999	9999	25	0	0
GHCND:USC00411625	CHALK MOUNTAIN TX US	350.5	32.15	-97.93333	19920212	9999	9999	0	0	0
GHCND:USC00411625	CHALK MOUNTAIN TX US	350.5	32.15	-97.93333	19920213	9999	9999	0	0	0
GHCND:USC00411625	CHALK MOUNTAIN TX US	350.5	32.15	-97.93333	19920214	9999	9999	0	0	0
GHCND:USC00411625	CHALK MOUNTAIN TX US	350.5	32.15	-97.93333	19920215	9999	9999	0	0	0
GHCND:USC00411625	CHALK MOUNTAIN TX US	350.5	32.15	-97.93333	19920216	9999	9999	0	0	0
GHCND:USC00411625	CHALK MOUNTAIN TX US	350.5	32.15	-97.93333	19920217	9999	9999	0	0	0
GHCND:USC00411625	CHALK MOUNTAIN TX US	350.5	32.15	-97.93333	19920218	9999	9999	0	0	0
GHCND:USC00411625	CHALK MOUNTAIN TX US	350.5	32.15	-97.93333	19920219	9999	9999	0	0	0
GHCND:USC00411625	CHALK MOUNTAIN TX US	350.5	32.15	-97.93333	19920220	9999	9999	0	0	0
GHCND:USC00411625	CHALK MOUNTAIN TX US	350.5	32.15	-97.93333	19920221	9999	9999	0	0	0
GHCND:USC00411625	CHALK MOUNTAIN TX US	350.5	32.15	-97.93333	19920222	9999	9999	0	0	0
GHCND:USC00411625	CHALK MOUNTAIN TX US	350.5	32.15	-97.93333	19920223	9999	9999	0	0	0
GHCND:USC00411625	CHALK MOUNTAIN TX US	350.5	32.15	-97.93333	19920224	9999	9999	508	0	0
GHCND:USC00411625	CHALK MOUNTAIN TX US	350.5	32.15	-97.93333	19920225	9999	9999	36	0	0
GHCND:USC00411625	CHALK MOUNTAIN TX US	350.5	32.15	-97.93333	19920226	9999	9999	0	0	0
GHCND:USC00411625	CHALK MOUNTAIN TX US	350.5	32.15	-97.93333	19920227	9999	9999	0	0	0
GHCND:USC00411625	CHALK MOUNTAIN TX US	350.5	32.15	-97.93333	19920228	9999	9999	0	0	0
GHCND:USC00411625	CHALK MOUNTAIN TX US	350.5	32.15	-97.93333	19920229	9999	9999	0	0	0
GHCND:USC00411625	CHALK MOUNTAIN TX US	350.5	32.15	-97.93333	19920301	9999	9999	0	0	0
GHCND:USC00411625	CHALK MOUNTAIN TX US	350.5	32.15	-97.93333	19920302	9999	9999	0	0	0
GHCND:USC00411625	CHALK MOUNTAIN TX US	350.5	32.15	-97.93333	19920303	9999	9999	104	0	0
GHCND:USC00411625	CHALK MOUNTAIN TX US	350.5	32.15	-97.93333	19920304	9999	9999	140	0	0
GHCND:USC00411625	CHALK MOUNTAIN TX US	350.5	32.15	-97.93333	19920305	9999	9999	0	0	0
GHCND:USC00411625	CHALK MOUNTAIN TX US	350.5	32.15	-97.93333	19920306	9999	9999	0	0	0
GHCND:USC00411625	CHALK MOUNTAIN TX US	350.5	32.15	-97.93333	19920307	9999	9999	0	0	0
GHCND:USC00411625	CHALK MOUNTAIN TX US	350.5	32.15	-97.93333	19920308	9999	9999	0	0	0
GHCND:USC00411625	CHALK MOUNTAIN TX US	350.5	32.15	-97.93333	19920309	9999	9999	56	0	0
GHCND:USC00411625	CHALK MOUNTAIN TX US	350.5	32.15	-97.93333	19920310	9999	9999	0	0	0

STATION	STATION_NAME	ELEVATION	LATITUDE	LONGITUDE	DATE	DAPR	MDPR	PRCP	SNOW	SNWD
GHCND:USC00411625	CHALK MOUNTAIN TX US	350.5	32.15	-97.93333	19920311	9999	9999	0	0	0
GHCND:USC00411625	CHALK MOUNTAIN TX US	350.5	32.15	-97.93333	19920312	9999	9999	0	0	0
GHCND:USC00411625	CHALK MOUNTAIN TX US	350.5	32.15	-97.93333	19920313	9999	9999	0	0	0
GHCND:USC00411625	CHALK MOUNTAIN TX US	350.5	32.15	-97.93333	19920314	9999	9999	0	0	0
GHCND:USC00411625	CHALK MOUNTAIN TX US	350.5	32.15	-97.93333	19920315	9999	9999	0	0	0
GHCND:USC00411625	CHALK MOUNTAIN TX US	350.5	32.15	-97.93333	19920316	9999	9999	53	0	0
GHCND:USC00411625	CHALK MOUNTAIN TX US	350.5	32.15	-97.93333	19920317	9999	9999	0	0	0
GHCND:USC00411625	CHALK MOUNTAIN TX US	350.5	32.15	-97.93333	19920318	9999	9999	0	0	0
GHCND:USC00411625	CHALK MOUNTAIN TX US	350.5	32.15	-97.93333	19920319	9999	9999	0	0	0
GHCND:USC00411625	CHALK MOUNTAIN TX US	350.5	32.15	-97.93333	19920320	9999	9999	0	0	0
GHCND:USC00411625	CHALK MOUNTAIN TX US	350.5	32.15	-97.93333	19920321	9999	9999	0	0	0
GHCND:USC00411625	CHALK MOUNTAIN TX US	350.5	32.15	-97.93333	19920322	9999	9999	0	0	0
GHCND:USC00411625	CHALK MOUNTAIN TX US	350.5	32.15	-97.93333	19920323	9999	9999	0	0	0
GHCND:USC00411625	CHALK MOUNTAIN TX US	350.5	32.15	-97.93333	19920324	9999	9999	0	0	0
GHCND:USC00411625	CHALK MOUNTAIN TX US	350.5	32.15	-97.93333	19920325	9999	9999	0	0	0
GHCND:USC00411625	CHALK MOUNTAIN TX US	350.5	32.15	-97.93333	19920326	9999	9999	0	0	0
GHCND:USC00411625	CHALK MOUNTAIN TX US	350.5	32.15	-97.93333	19920327	9999	9999	33	0	0
GHCND:USC00411625	CHALK MOUNTAIN TX US	350.5	32.15	-97.93333	19920328	9999	9999	46	0	0
GHCND:USC00411625	CHALK MOUNTAIN TX US	350.5	32.15	-97.93333	19920329	9999	9999	0	0	0
GHCND:USC00411625	CHALK MOUNTAIN TX US	350.5	32.15	-97.93333	19920330	9999	9999	0	0	0
GHCND:USC00411625	CHALK MOUNTAIN TX US	350.5	32.15	-97.93333	19920331	9999	9999	3	0	0
GHCND:USC00411625	CHALK MOUNTAIN TX US	350.5	32.15	-97.93333	19920401	9999	9999	0	0	0
GHCND:USC00411625	CHALK MOUNTAIN TX US	350.5	32.15	-97.93333	19920402	9999	9999	94	0	0
GHCND:USC00411625	CHALK MOUNTAIN TX US	350.5	32.15	-97.93333	19920403	9999	9999	0	0	0
GHCND:USC00411625	CHALK MOUNTAIN TX US	350.5	32.15	-97.93333	19920404	9999	9999	0	0	0
GHCND:USC00411625	CHALK MOUNTAIN TX US	350.5	32.15	-97.93333	19920405	9999	9999	155	0	0
GHCND:USC00411625	CHALK MOUNTAIN TX US	350.5	32.15	-97.93333	19920406	9999	9999	0	0	0
GHCND:USC00411625	CHALK MOUNTAIN TX US	350.5	32.15	-97.93333	19920407	9999	9999	0	0	0
GHCND:USC00411625	CHALK MOUNTAIN TX US	350.5	32.15	-97.93333	19920408	9999	9999	0	0	0
GHCND:USC00411625	CHALK MOUNTAIN TX US	350.5	32.15	-97.93333	19920409	9999	9999	0	0	0
GHCND:USC00411625	CHALK MOUNTAIN TX US	350.5	32.15	-97.93333	19920410	9999	9999	0	0	0
GHCND:USC00411625	CHALK MOUNTAIN TX US	350.5	32.15	-97.93333	19920411	9999	9999	0	0	0
GHCND:USC00411625	CHALK MOUNTAIN TX US	350.5	32.15	-97.93333	19920412	9999	9999	0	0	0
GHCND:USC00411625	CHALK MOUNTAIN TX US	350.5	32.15	-97.93333	19920413	9999	9999	0	0	0
GHCND:USC00411625	CHALK MOUNTAIN TX US	350.5	32.15	-97.93333	19920414	9999	9999	0	0	0
GHCND:USC00411625	CHALK MOUNTAIN TX US	350.5	32.15	-97.93333	19920415	9999	9999	0	0	0
GHCND:USC00411625	CHALK MOUNTAIN TX US	350.5	32.15	-97.93333	19920416	9999	9999	25	0	0
GHCND:USC00411625	CHALK MOUNTAIN TX US	350.5	32.15	-97.93333	19920417	9999	9999	109	0	0
GHCND:USC00411625	CHALK MOUNTAIN TX US	350.5	32.15	-97.93333	19920418	9999	9999	0	0	0
GHCND:USC00411625	CHALK MOUNTAIN TX US	350.5	32.15	-97.93333	19920419	9999	9999	165	0	0
GHCND:USC00411625	CHALK MOUNTAIN TX US	350.5	32.15	-97.93333	19920420	9999	9999	0	0	0
GHCND:USC00411625	CHALK MOUNTAIN TX US	350.5	32.15	-97.93333	19920421	9999	9999	0	0	0

STATION	STATION_NAME	ELEVATION	LATITUDE	LONGITUDE	DATE	DAPR	MDPR	PRCP	SNOW	SNWD
GHCND:USC00411625	CHALK MOUNTAIN TX US	350.5	32.15	-97.93333	19920422	9999	9999	0	0	0
GHCND:USC00411625	CHALK MOUNTAIN TX US	350.5	32.15	-97.93333	19920423	9999	9999	0	0	0
GHCND:USC00411625	CHALK MOUNTAIN TX US	350.5	32.15	-97.93333	19920424	9999	9999	0	0	0
GHCND:USC00411625	CHALK MOUNTAIN TX US	350.5	32.15	-97.93333	19920425	9999	9999	0	0	0
GHCND:USC00411625	CHALK MOUNTAIN TX US	350.5	32.15	-97.93333	19920426	9999	9999	0	0	0
GHCND:USC00411625	CHALK MOUNTAIN TX US	350.5	32.15	-97.93333	19920427	9999	9999	0	0	0
GHCND:USC00411625	CHALK MOUNTAIN TX US	350.5	32.15	-97.93333	19920428	9999	9999	0	0	0
GHCND:USC00411625	CHALK MOUNTAIN TX US	350.5	32.15	-97.93333	19920429	9999	9999	0	0	0
GHCND:USC00411625	CHALK MOUNTAIN TX US	350.5	32.15	-97.93333	19920430	9999	9999	0	0	0
GHCND:USC00411625	CHALK MOUNTAIN TX US	350.5	32.15	-97.93333	19920501	9999	9999	0	0	0
GHCND:USC00411625	CHALK MOUNTAIN TX US	350.5	32.15	-97.93333	19920502	9999	9999	0	0	0
GHCND:USC00411625	CHALK MOUNTAIN TX US	350.5	32.15	-97.93333	19920503	9999	9999	0	0	0
GHCND:USC00411625	CHALK MOUNTAIN TX US	350.5	32.15	-97.93333	19920504	9999	9999	64	0	0
GHCND:USC00411625	CHALK MOUNTAIN TX US	350.5	32.15	-97.93333	19920505	9999	9999	0	0	0
GHCND:USC00411625	CHALK MOUNTAIN TX US	350.5	32.15	-97.93333	19920506	9999	9999	0	0	0
GHCND:USC00411625	CHALK MOUNTAIN TX US	350.5	32.15	-97.93333	19920507	9999	9999	0	0	0
GHCND:USC00411625	CHALK MOUNTAIN TX US	350.5	32.15	-97.93333	19920508	9999	9999	0	0	0
GHCND:USC00411625	CHALK MOUNTAIN TX US	350.5	32.15	-97.93333	19920509	9999	9999	0	0	0
GHCND:USC00411625	CHALK MOUNTAIN TX US	350.5	32.15	-97.93333	19920510	9999	9999	0	0	0
GHCND:USC00411625	CHALK MOUNTAIN TX US	350.5	32.15	-97.93333	19920511	9999	9999	0	0	0
GHCND:USC00411625	CHALK MOUNTAIN TX US	350.5	32.15	-97.93333	19920512	9999	9999	0	0	0
GHCND:USC00411625	CHALK MOUNTAIN TX US	350.5	32.15	-97.93333	19920513	9999	9999	0	0	0
GHCND:USC00411625	CHALK MOUNTAIN TX US	350.5	32.15	-97.93333	19920514	9999	9999	0	0	0
GHCND:USC00411625	CHALK MOUNTAIN TX US	350.5	32.15	-97.93333	19920515	9999	9999	0	0	0
GHCND:USC00411625	CHALK MOUNTAIN TX US	350.5	32.15	-97.93333	19920516	9999	9999	178	0	0
GHCND:USC00411625	CHALK MOUNTAIN TX US	350.5	32.15	-97.93333	19920517	9999	9999	30	0	0
GHCND:USC00411625	CHALK MOUNTAIN TX US	350.5	32.15	-97.93333	19920518	9999	9999	0	0	0
GHCND:USC00411625	CHALK MOUNTAIN TX US	350.5	32.15	-97.93333	19920519	9999	9999	38	0	0
GHCND:USC00411625	CHALK MOUNTAIN TX US	350.5	32.15	-97.93333	19920520	9999	9999	23	0	0
GHCND:USC00411625	CHALK MOUNTAIN TX US	350.5	32.15	-97.93333	19920521	9999	9999	234	0	0
GHCND:USC00411625	CHALK MOUNTAIN TX US	350.5	32.15	-97.93333	19920522	9999	9999	0	0	0
GHCND:USC00411625	CHALK MOUNTAIN TX US	350.5	32.15	-97.93333	19920523	9999	9999	0	0	0
GHCND:USC00411625	CHALK MOUNTAIN TX US	350.5	32.15	-97.93333	19920524	9999	9999	0	0	0
GHCND:USC00411625	CHALK MOUNTAIN TX US	350.5	32.15	-97.93333	19920525	9999	9999	122	0	0
GHCND:USC00411625	CHALK MOUNTAIN TX US	350.5	32.15	-97.93333	19920526	9999	9999	38	0	0
GHCND:USC00411625	CHALK MOUNTAIN TX US	350.5	32.15	-97.93333	19920527	9999	9999	0	0	0
GHCND:USC00411625	CHALK MOUNTAIN TX US	350.5	32.15	-97.93333	19920528	9999	9999	198	0	0
GHCND:USC00411625	CHALK MOUNTAIN TX US	350.5	32.15	-97.93333	19920529	9999	9999	0	0	0
GHCND:USC00411625	CHALK MOUNTAIN TX US	350.5	32.15	-97.93333	19920530	9999	9999	0	0	0
GHCND:USC00411625	CHALK MOUNTAIN TX US	350.5	32.15	-97.93333	19920531	9999	9999	76	0	0
GHCND:USC00411625	CHALK MOUNTAIN TX US	350.5	32.15	-97.93333	19920601	9999	9999	0	0	0
GHCND:USC00411625	CHALK MOUNTAIN TX US	350.5	32.15	-97.93333	19920602	9999	9999	48	0	0





STATION	STATION_NAME	ELEVATION	LATITUDE	LONGITUDE	DATE	DAPR	MDPR	PRCP	SNOW	SNWD
GHCND:USC00411625	CHALK MOUNTAIN TX US	350.5	32.15	-97.93333	19920715	9999	9999	0	0	0
GHCND:USC00411625	CHALK MOUNTAIN TX US	350.5	32.15	-97.93333	19920716	9999	9999	0	0	0
GHCND:USC00411625	CHALK MOUNTAIN TX US	350.5	32.15	-97.93333	19920717	9999	9999	142	0	0
GHCND:USC00411625	CHALK MOUNTAIN TX US	350.5	32.15	-97.93333	19920718	9999	9999	0	0	0
GHCND:USC00411625	CHALK MOUNTAIN TX US	350.5	32.15	-97.93333	19920719	9999	9999	0	0	0
GHCND:USC00411625	CHALK MOUNTAIN TX US	350.5	32.15	-97.93333	19920720	9999	9999	46	0	0
GHCND:USC00411625	CHALK MOUNTAIN TX US	350.5	32.15	-97.93333	19920721	9999	9999	10	0	0
GHCND:USC00411625	CHALK MOUNTAIN TX US	350.5	32.15	-97.93333	19920722	9999	9999	0	0	0
GHCND:USC00411625	CHALK MOUNTAIN TX US	350.5	32.15	-97.93333	19920723	9999	9999	0	0	0
GHCND:USC00411625	CHALK MOUNTAIN TX US	350.5	32.15	-97.93333	19920724	9999	9999	0	0	0
GHCND:USC00411625	CHALK MOUNTAIN TX US	350.5	32.15	-97.93333	19920725	9999	9999	0	0	0
GHCND:USC00411625	CHALK MOUNTAIN TX US	350.5	32.15	-97.93333	19920726	9999	9999	0	0	0
GHCND:USC00411625	CHALK MOUNTAIN TX US	350.5	32.15	-97.93333	19920727	9999	9999	43	0	0
GHCND:USC00411625	CHALK MOUNTAIN TX US	350.5	32.15	-97.93333	19920728	9999	9999	0	0	0
GHCND:USC00411625	CHALK MOUNTAIN TX US	350.5	32.15	-97.93333	19920729	9999	9999	0	0	0
GHCND:USC00411625	CHALK MOUNTAIN TX US	350.5	32.15	-97.93333	19920730	9999	9999	0	0	0
GHCND:USC00411625	CHALK MOUNTAIN TX US	350.5	32.15	-97.93333	19920731	9999	9999	0	0	0
GHCND:USC00411625	CHALK MOUNTAIN TX US	350.5	32.15	-97.93333	19920801	9999	9999	0	0	0
GHCND:USC00411625	CHALK MOUNTAIN TX US	350.5	32.15	-97.93333	19920802	9999	9999	391	0	0
GHCND:USC00411625	CHALK MOUNTAIN TX US	350.5	32.15	-97.93333	19920803	9999	9999	0	0	0
GHCND:USC00411625	CHALK MOUNTAIN TX US	350.5	32.15	-97.93333	19920804	9999	9999	0	0	0
GHCND:USC00411625	CHALK MOUNTAIN TX US	350.5	32.15	-97.93333	19920805	9999	9999	0	0	0
GHCND:USC00411625	CHALK MOUNTAIN TX US	350.5	32.15	-97.93333	19920806	9999	9999	0	0	0
GHCND:USC00411625	CHALK MOUNTAIN TX US	350.5	32.15	-97.93333	19920807	9999	9999	0	0	0
GHCND:USC00411625	CHALK MOUNTAIN TX US	350.5	32.15	-97.93333	19920808	9999	9999	0	0	0
GHCND:USC00411625	CHALK MOUNTAIN TX US	350.5	32.15	-97.93333	19920809	9999	9999	0	0	0
GHCND:USC00411625	CHALK MOUNTAIN TX US	350.5	32.15	-97.93333	19920810	9999	9999	0	0	0
GHCND:USC00411625	CHALK MOUNTAIN TX US	350.5	32.15	-97.93333	19920811	9999	9999	0	0	0
GHCND:USC00411625	CHALK MOUNTAIN TX US	350.5	32.15	-97.93333	19920812	9999	9999	0	0	0
GHCND:USC00411625	CHALK MOUNTAIN TX US	350.5	32.15	-97.93333	19920813	9999	9999	0	0	0
GHCND:USC00411625	CHALK MOUNTAIN TX US	350.5	32.15	-97.93333	19920814	9999	9999	0	0	0
GHCND:USC00411625	CHALK MOUNTAIN TX US	350.5	32.15	-97.93333	19920815	9999	9999	0	0	0
GHCND:USC00411625	CHALK MOUNTAIN TX US	350.5	32.15	-97.93333	19920816	9999	9999	0	0	0
GHCND:USC00411625	CHALK MOUNTAIN TX US	350.5	32.15	-97.93333	19920817	9999	9999	0	0	0
GHCND:USC00411625	CHALK MOUNTAIN TX US	350.5	32.15	-97.93333	19920818	9999	9999	0	0	0
GHCND:USC00411625	CHALK MOUNTAIN TX US	350.5	32.15	-97.93333	19920819	9999	9999	64	0	0
GHCND:USC00411625	CHALK MOUNTAIN TX US	350.5	32.15	-97.93333	19920820	9999	9999	0	0	0
GHCND:USC00411625	CHALK MOUNTAIN TX US	350.5	32.15	-97.93333	19920821	9999	9999	0	0	0
GHCND:USC00411625	CHALK MOUNTAIN TX US	350.5	32.15	-97.93333	19920822	9999	9999	0	0	0
GHCND:USC00411625	CHALK MOUNTAIN TX US	350.5	32.15	-97.93333	19920823	9999	9999	0	0	0
GHCND:USC00411625	CHALK MOUNTAIN TX US	350.5	32.15	-97.93333	19920824	9999	9999	0	0	0
GHCND:USC00411625	CHALK MOUNTAIN TX US	350.5	32.15	-97.93333	19920825	9999	9999	0	0	0





STATION	STATION_NAME	ELEVATION	LATITUDE	LONGITUDE	DATE	DAPR	MDPR	PRCP	SNOW	SNWD
GHCND:USC00411625	CHALK MOUNTAIN TX US	350.5	32.15	-97.93333	19921118	9999	9999	0	0	0
GHCND:USC00411625	CHALK MOUNTAIN TX US	350.5	32.15	-97.93333	19921119	9999	9999	470	0	0
GHCND:USC00411625	CHALK MOUNTAIN TX US	350.5	32.15	-97.93333	19921120	9999	9999	0	0	0
GHCND:USC00411625	CHALK MOUNTAIN TX US	350.5	32.15	-97.93333	19921121	9999	9999	61	0	0
GHCND:USC00411625	CHALK MOUNTAIN TX US	350.5	32.15	-97.93333	19921122	9999	9999	51	0	0
GHCND:USC00411625	CHALK MOUNTAIN TX US	350.5	32.15	-97.93333	19921123	9999	9999	0	0	0
GHCND:USC00411625	CHALK MOUNTAIN TX US	350.5	32.15	-97.93333	19921124	9999	9999	114	0	0
GHCND:USC00411625	CHALK MOUNTAIN TX US	350.5	32.15	-97.93333	19921125	9999	9999	0	0	0
GHCND:USC00411625	CHALK MOUNTAIN TX US	350.5	32.15	-97.93333	19921126	9999	9999	0	0	0
GHCND:USC00411625	CHALK MOUNTAIN TX US	350.5	32.15	-97.93333	19921127	9999	9999	0	0	0
GHCND:USC00411625	CHALK MOUNTAIN TX US	350.5	32.15	-97.93333	19921128	9999	9999	0	0	0
GHCND:USC00411625	CHALK MOUNTAIN TX US	350.5	32.15	-97.93333	19921129	9999	9999	0	0	0
GHCND:USC00411625	CHALK MOUNTAIN TX US	350.5	32.15	-97.93333	19921130	9999	9999	0	0	0
GHCND:USC00411625	CHALK MOUNTAIN TX US	350.5	32.15	-97.93333	19921201	9999	9999	0	0	0
GHCND:USC00411625	CHALK MOUNTAIN TX US	350.5	32.15	-97.93333	19921202	9999	9999	0	0	0
GHCND:USC00411625	CHALK MOUNTAIN TX US	350.5	32.15	-97.93333	19921203	9999	9999	0	0	0
GHCND:USC00411625	CHALK MOUNTAIN TX US	350.5	32.15	-97.93333	19921204	9999	9999	0	0	0
GHCND:USC00411625	CHALK MOUNTAIN TX US	350.5	32.15	-97.93333	19921205	9999	9999	0	0	0
GHCND:USC00411625	CHALK MOUNTAIN TX US	350.5	32.15	-97.93333	19921206	9999	9999	0	0	0
GHCND:USC00411625	CHALK MOUNTAIN TX US	350.5	32.15	-97.93333	19921207	9999	9999	0	0	0
GHCND:USC00411625	CHALK MOUNTAIN TX US	350.5	32.15	-97.93333	19921208	9999	9999	102	0	0
GHCND:USC00411625	CHALK MOUNTAIN TX US	350.5	32.15	-97.93333	19921209	9999	9999	0	0	0
GHCND:USC00411625	CHALK MOUNTAIN TX US	350.5	32.15	-97.93333	19921210	9999	9999	0	0	0
GHCND:USC00411625	CHALK MOUNTAIN TX US	350.5	32.15	-97.93333	19921211	9999	9999	0	0	0
GHCND:USC00411625	CHALK MOUNTAIN TX US	350.5	32.15	-97.93333	19921212	9999	9999	0	0	0
GHCND:USC00411625	CHALK MOUNTAIN TX US	350.5	32.15	-97.93333	19921213	9999	9999	902	0	0
GHCND:USC00411625	CHALK MOUNTAIN TX US	350.5	32.15	-97.93333	19921214	9999	9999	170	0	0
GHCND:USC00411625	CHALK MOUNTAIN TX US	350.5	32.15	-97.93333	19921215	9999	9999	0	0	0
GHCND:USC00411625	CHALK MOUNTAIN TX US	350.5	32.15	-97.93333	19921216	9999	9999	28	0	0
GHCND:USC00411625	CHALK MOUNTAIN TX US	350.5	32.15	-97.93333	19921217	9999	9999	0	0	0
GHCND:USC00411625	CHALK MOUNTAIN TX US	350.5	32.15	-97.93333	19921218	9999	9999	0	0	0
GHCND:USC00411625	CHALK MOUNTAIN TX US	350.5	32.15	-97.93333	19921219	9999	9999	0	0	0
GHCND:USC00411625	CHALK MOUNTAIN TX US	350.5	32.15	-97.93333	19921220	9999	9999	0	0	0
GHCND:USC00411625	CHALK MOUNTAIN TX US	350.5	32.15	-97.93333	19921221	9999	9999	0	0	0
GHCND:USC00411625	CHALK MOUNTAIN TX US	350.5	32.15	-97.93333	19921222	9999	9999	0	0	0
GHCND:USC00411625	CHALK MOUNTAIN TX US	350.5	32.15	-97.93333	19921223	9999	9999	0	0	0
GHCND:USC00411625	CHALK MOUNTAIN TX US	350.5	32.15	-97.93333	19921224	9999	9999	0	0	0
GHCND:USC00411625	CHALK MOUNTAIN TX US	350.5	32.15	-97.93333	19921225	9999	9999	0	0	0
GHCND:USC00411625	CHALK MOUNTAIN TX US	350.5	32.15	-97.93333	19921226	9999	9999	0	0	0
GHCND:USC00411625	CHALK MOUNTAIN TX US	350.5	32.15	-97.93333	19921227	9999	9999	0	0	0
GHCND:USC00411625	CHALK MOUNTAIN TX US	350.5	32.15	-97.93333	19921228	9999	9999	0	0	0
GHCND:USC00411625	CHALK MOUNTAIN TX US	350.5	32.15	-97.93333	19921229	9999	9999	0	0	0

STATION	STATION_NAME	ELEVATION	LATITUDE	LONGITUDE	DATE	DAPR	MDPR	PRCP	SNOW	SNWD
GHCND:USC00411625	CHALK MOUNTAIN TX US	350.5	32.15	-97.93333	19921230	9999	9999	0	0	0
GHCND:USC00411625	CHALK MOUNTAIN TX US	350.5	32.15	-97.93333	19921231	9999	9999	79	0	0
GHCND:USC00411625	CHALK MOUNTAIN TX US	350.5	32.15	-97.93333	19930101	9999	9999	0	0	0
GHCND:USC00411625	CHALK MOUNTAIN TX US	350.5	32.15	-97.93333	19930102	9999	9999	0	0	0
GHCND:USC00411625	CHALK MOUNTAIN TX US	350.5	32.15	-97.93333	19930103	9999	9999	48	0	0
GHCND:USC00411625	CHALK MOUNTAIN TX US	350.5	32.15	-97.93333	19930104	9999	9999	0	0	0
GHCND:USC00411625	CHALK MOUNTAIN TX US	350.5	32.15	-97.93333	19930105	9999	9999	0	0	0
GHCND:USC00411625	CHALK MOUNTAIN TX US	350.5	32.15	-97.93333	19930106	9999	9999	41	0	0
GHCND:USC00411625	CHALK MOUNTAIN TX US	350.5	32.15	-97.93333	19930107	9999	9999	0	0	0
GHCND:USC00411625	CHALK MOUNTAIN TX US	350.5	32.15	-97.93333	19930108	9999	9999	0	0	0
GHCND:USC00411625	CHALK MOUNTAIN TX US	350.5	32.15	-97.93333	19930109	9999	9999	109	0	0
GHCND:USC00411625	CHALK MOUNTAIN TX US	350.5	32.15	-97.93333	19930110	9999	9999	20	0	0
GHCND:USC00411625	CHALK MOUNTAIN TX US	350.5	32.15	-97.93333	19930111	9999	9999	0	0	0
GHCND:USC00411625	CHALK MOUNTAIN TX US	350.5	32.15	-97.93333	19930112	9999	9999	0	0	0
GHCND:USC00411625	CHALK MOUNTAIN TX US	350.5	32.15	-97.93333	19930113	9999	9999	0	0	0
GHCND:USC00411625	CHALK MOUNTAIN TX US	350.5	32.15	-97.93333	19930114	9999	9999	0	0	0
GHCND:USC00411625	CHALK MOUNTAIN TX US	350.5	32.15	-97.93333	19930115	9999	9999	0	0	0
GHCND:USC00411625	CHALK MOUNTAIN TX US	350.5	32.15	-97.93333	19930116	9999	9999	0	0	0
GHCND:USC00411625	CHALK MOUNTAIN TX US	350.5	32.15	-97.93333	19930117	9999	9999	0	0	0
GHCND:USC00411625	CHALK MOUNTAIN TX US	350.5	32.15	-97.93333	19930118	9999	9999	0	0	0
GHCND:USC00411625	CHALK MOUNTAIN TX US	350.5	32.15	-97.93333	19930119	9999	9999	216	0	0
GHCND:USC00411625	CHALK MOUNTAIN TX US	350.5	32.15	-97.93333	19930120	9999	9999	0	0	0
GHCND:USC00411625	CHALK MOUNTAIN TX US	350.5	32.15	-97.93333	19930121	9999	9999	0	0	0
GHCND:USC00411625	CHALK MOUNTAIN TX US	350.5	32.15	-97.93333	19930122	9999	9999	0	0	0
GHCND:USC00411625	CHALK MOUNTAIN TX US	350.5	32.15	-97.93333	19930123	9999	9999	0	0	0
GHCND:USC00411625	CHALK MOUNTAIN TX US	350.5	32.15	-97.93333	19930124	9999	9999	0	0	0
GHCND:USC00411625	CHALK MOUNTAIN TX US	350.5	32.15	-97.93333	19930125	9999	9999	0	0	0
GHCND:USC00411625	CHALK MOUNTAIN TX US	350.5	32.15	-97.93333	19930126	9999	9999	0	0	0
GHCND:USC00411625	CHALK MOUNTAIN TX US	350.5	32.15	-97.93333	19930127	9999	9999	0	0	0
GHCND:USC00411625	CHALK MOUNTAIN TX US	350.5	32.15	-97.93333	19930128	9999	9999	0	0	0
GHCND:USC00411625	CHALK MOUNTAIN TX US	350.5	32.15	-97.93333	19930129	9999	9999	109	0	0
GHCND:USC00411625	CHALK MOUNTAIN TX US	350.5	32.15	-97.93333	19930130	9999	9999	0	0	0
GHCND:USC00411625	CHALK MOUNTAIN TX US	350.5	32.15	-97.93333	19930131	9999	9999	0	0	0
GHCND:USC00411625	CHALK MOUNTAIN TX US	350.5	32.15	-97.93333	19930201	9999	9999	0	0	0
GHCND:USC00411625	CHALK MOUNTAIN TX US	350.5	32.15	-97.93333	19930202	9999	9999	0	0	0
GHCND:USC00411625	CHALK MOUNTAIN TX US	350.5	32.15	-97.93333	19930203	9999	9999	203	0	0
GHCND:USC00411625	CHALK MOUNTAIN TX US	350.5	32.15	-97.93333	19930204	9999	9999	3	0	0
GHCND:USC00411625	CHALK MOUNTAIN TX US	350.5	32.15	-97.93333	19930205	9999	9999	0	0	0
GHCND:USC00411625	CHALK MOUNTAIN TX US	350.5	32.15	-97.93333	19930206	9999	9999	0	0	0
GHCND:USC00411625	CHALK MOUNTAIN TX US	350.5	32.15	-97.93333	19930207	9999	9999	0	0	0
GHCND:USC00411625	CHALK MOUNTAIN TX US	350.5	32.15	-97.93333	19930208	9999	9999	0	0	0
GHCND:USC00411625	CHALK MOUNTAIN TX US	350.5	32.15	-97.93333	19930209	9999	9999	127	0	0

STATION	STATION_NAME	ELEVATION	LATITUDE	LONGITUDE	DATE	DAPR	MDPR	PRCP	SNOW	SNWD
GHCND:USC00411625	CHALK MOUNTAIN TX US	350.5	32.15	-97.93333	19930210	9999	9999	0	0	0
GHCND:USC00411625	CHALK MOUNTAIN TX US	350.5	32.15	-97.93333	19930211	9999	9999	0	0	0
GHCND:USC00411625	CHALK MOUNTAIN TX US	350.5	32.15	-97.93333	19930212	9999	9999	0	0	0
GHCND:USC00411625	CHALK MOUNTAIN TX US	350.5	32.15	-97.93333	19930213	9999	9999	0	0	0
GHCND:USC00411625	CHALK MOUNTAIN TX US	350.5	32.15	-97.93333	19930214	9999	9999	18	0	0
GHCND:USC00411625	CHALK MOUNTAIN TX US	350.5	32.15	-97.93333	19930215	9999	9999	130	0	0
GHCND:USC00411625	CHALK MOUNTAIN TX US	350.5	32.15	-97.93333	19930216	9999	9999	0	0	0
GHCND:USC00411625	CHALK MOUNTAIN TX US	350.5	32.15	-97.93333	19930217	9999	9999	0	0	0
GHCND:USC00411625	CHALK MOUNTAIN TX US	350.5	32.15	-97.93333	19930218	9999	9999	0	0	0
GHCND:USC00411625	CHALK MOUNTAIN TX US	350.5	32.15	-97.93333	19930219	9999	9999	0	0	0
GHCND:USC00411625	CHALK MOUNTAIN TX US	350.5	32.15	-97.93333	19930220	9999	9999	0	0	0
GHCND:USC00411625	CHALK MOUNTAIN TX US	350.5	32.15	-97.93333	19930221	9999	9999	0	0	0
GHCND:USC00411625	CHALK MOUNTAIN TX US	350.5	32.15	-97.93333	19930222	9999	9999	0	0	0
GHCND:USC00411625	CHALK MOUNTAIN TX US	350.5	32.15	-97.93333	19930223	9999	9999	0	0	0
GHCND:USC00411625	CHALK MOUNTAIN TX US	350.5	32.15	-97.93333	19930224	9999	9999	102	0	0
GHCND:USC00411625	CHALK MOUNTAIN TX US	350.5	32.15	-97.93333	19930225	9999	9999	267	0	0
GHCND:USC00411625	CHALK MOUNTAIN TX US	350.5	32.15	-97.93333	19930226	9999	9999	0	0	0
GHCND:USC00411625	CHALK MOUNTAIN TX US	350.5	32.15	-97.93333	19930227	9999	9999	0	0	0
GHCND:USC00411625	CHALK MOUNTAIN TX US	350.5	32.15	-97.93333	19930228	9999	9999	61	0	0
GHCND:USC00411625	CHALK MOUNTAIN TX US	350.5	32.15	-97.93333	19930301	9999	9999	0	0	0
GHCND:USC00411625	CHALK MOUNTAIN TX US	350.5	32.15	-97.93333	19930302	9999	9999	0	0	0
GHCND:USC00411625	CHALK MOUNTAIN TX US	350.5	32.15	-97.93333	19930303	9999	9999	0	0	0
GHCND:USC00411625	CHALK MOUNTAIN TX US	350.5	32.15	-97.93333	19930304	9999	9999	0	0	0
GHCND:USC00411625	CHALK MOUNTAIN TX US	350.5	32.15	-97.93333	19930305	9999	9999	0	0	0
GHCND:USC00411625	CHALK MOUNTAIN TX US	350.5	32.15	-97.93333	19930306	9999	9999	0	0	0
GHCND:USC00411625	CHALK MOUNTAIN TX US	350.5	32.15	-97.93333	19930307	9999	9999	0	0	0
GHCND:USC00411625	CHALK MOUNTAIN TX US	350.5	32.15	-97.93333	19930308	9999	9999	0	0	0
GHCND:USC00411625	CHALK MOUNTAIN TX US	350.5	32.15	-97.93333	19930309	9999	9999	0	0	0
GHCND:USC00411625	CHALK MOUNTAIN TX US	350.5	32.15	-97.93333	19930310	9999	9999	0	0	0
GHCND:USC00411625	CHALK MOUNTAIN TX US	350.5	32.15	-97.93333	19930311	9999	9999	211	0	0
GHCND:USC00411625	CHALK MOUNTAIN TX US	350.5	32.15	-97.93333	19930312	9999	9999	0	0	0
GHCND:USC00411625	CHALK MOUNTAIN TX US	350.5	32.15	-97.93333	19930313	9999	9999	0	0	0
GHCND:USC00411625	CHALK MOUNTAIN TX US	350.5	32.15	-97.93333	19930314	9999	9999	0	0	0
GHCND:USC00411625	CHALK MOUNTAIN TX US	350.5	32.15	-97.93333	19930315	9999	9999	0	0	0
GHCND:USC00411625	CHALK MOUNTAIN TX US	350.5	32.15	-97.93333	19930316	9999	9999	0	0	0
GHCND:USC00411625	CHALK MOUNTAIN TX US	350.5	32.15	-97.93333	19930317	9999	9999	0	0	0
GHCND:USC00411625	CHALK MOUNTAIN TX US	350.5	32.15	-97.93333	19930318	9999	9999	0	0	0
GHCND:USC00411625	CHALK MOUNTAIN TX US	350.5	32.15	-97.93333	19930319	9999	9999	180	0	0
GHCND:USC00411625	CHALK MOUNTAIN TX US	350.5	32.15	-97.93333	19930320	9999	9999	9999	0	0
GHCND:USC00411625	CHALK MOUNTAIN TX US	350.5	32.15	-97.93333	19930321	9999	9999	0	0	0
GHCND:USC00411625	CHALK MOUNTAIN TX US	350.5	32.15	-97.93333	19930322	9999	9999	25	0	0
GHCND:USC00411625	CHALK MOUNTAIN TX US	350.5	32.15	-97.93333	19930323	9999	9999	0	0	0

STATION	STATION_NAME	ELEVATION	LATITUDE	LONGITUDE	DATE	DAPR	MDPR	PRCP	SNOW	SNWD
GHCND:USC00411625	CHALK MOUNTAIN TX US	350.5	32.15	-97.93333	19930324	9999	9999	0	0	0
GHCND:USC00411625	CHALK MOUNTAIN TX US	350.5	32.15	-97.93333	19930325	9999	9999	0	0	0
GHCND:USC00411625	CHALK MOUNTAIN TX US	350.5	32.15	-97.93333	19930326	9999	9999	0	0	0
GHCND:USC00411625	CHALK MOUNTAIN TX US	350.5	32.15	-97.93333	19930327	9999	9999	0	0	0
GHCND:USC00411625	CHALK MOUNTAIN TX US	350.5	32.15	-97.93333	19930328	9999	9999	241	0	0
GHCND:USC00411625	CHALK MOUNTAIN TX US	350.5	32.15	-97.93333	19930329	9999	9999	0	0	0
GHCND:USC00411625	CHALK MOUNTAIN TX US	350.5	32.15	-97.93333	19930330	9999	9999	0	0	0
GHCND:USC00411625	CHALK MOUNTAIN TX US	350.5	32.15	-97.93333	19930331	9999	9999	0	0	0
GHCND:USC00411625	CHALK MOUNTAIN TX US	350.5	32.15	-97.93333	19930401	9999	9999	0	0	0
GHCND:USC00411625	CHALK MOUNTAIN TX US	350.5	32.15	-97.93333	19930402	9999	9999	0	0	0
GHCND:USC00411625	CHALK MOUNTAIN TX US	350.5	32.15	-97.93333	19930403	9999	9999	51	0	0
GHCND:USC00411625	CHALK MOUNTAIN TX US	350.5	32.15	-97.93333	19930404	9999	9999	0	0	0
GHCND:USC00411625	CHALK MOUNTAIN TX US	350.5	32.15	-97.93333	19930405	9999	9999	0	0	0
GHCND:USC00411625	CHALK MOUNTAIN TX US	350.5	32.15	-97.93333	19930406	9999	9999	0	0	0
GHCND:USC00411625	CHALK MOUNTAIN TX US	350.5	32.15	-97.93333	19930407	9999	9999	81	0	0
GHCND:USC00411625	CHALK MOUNTAIN TX US	350.5	32.15	-97.93333	19930408	9999	9999	0	0	0
GHCND:USC00411625	CHALK MOUNTAIN TX US	350.5	32.15	-97.93333	19930409	9999	9999	0	0	0
GHCND:USC00411625	CHALK MOUNTAIN TX US	350.5	32.15	-97.93333	19930410	9999	9999	0	0	0
GHCND:USC00411625	CHALK MOUNTAIN TX US	350.5	32.15	-97.93333	19930411	9999	9999	0	0	0
GHCND:USC00411625	CHALK MOUNTAIN TX US	350.5	32.15	-97.93333	19930412	9999	9999	0	0	0
GHCND:USC00411625	CHALK MOUNTAIN TX US	350.5	32.15	-97.93333	19930413	9999	9999	0	0	0
GHCND:USC00411625	CHALK MOUNTAIN TX US	350.5	32.15	-97.93333	19930414	9999	9999	112	0	0
GHCND:USC00411625	CHALK MOUNTAIN TX US	350.5	32.15	-97.93333	19930415	9999	9999	0	0	0
GHCND:USC00411625	CHALK MOUNTAIN TX US	350.5	32.15	-97.93333	19930416	9999	9999	0	0	0
GHCND:USC00411625	CHALK MOUNTAIN TX US	350.5	32.15	-97.93333	19930417	9999	9999	0	0	0
GHCND:USC00411625	CHALK MOUNTAIN TX US	350.5	32.15	-97.93333	19930418	9999	9999	0	0	0
GHCND:USC00411625	CHALK MOUNTAIN TX US	350.5	32.15	-97.93333	19930419	9999	9999	0	0	0
GHCND:USC00411625	CHALK MOUNTAIN TX US	350.5	32.15	-97.93333	19930420	9999	9999	0	0	0
GHCND:USC00411625	CHALK MOUNTAIN TX US	350.5	32.15	-97.93333	19930421	9999	9999	0	0	0
GHCND:USC00411625	CHALK MOUNTAIN TX US	350.5	32.15	-97.93333	19930422	9999	9999	0	0	0
GHCND:USC00411625	CHALK MOUNTAIN TX US	350.5	32.15	-97.93333	19930423	9999	9999	0	0	0
GHCND:USC00411625	CHALK MOUNTAIN TX US	350.5	32.15	-97.93333	19930424	9999	9999	0	0	0
GHCND:USC00411625	CHALK MOUNTAIN TX US	350.5	32.15	-97.93333	19930425	9999	9999	0	0	0
GHCND:USC00411625	CHALK MOUNTAIN TX US	350.5	32.15	-97.93333	19930426	9999	9999	0	0	0
GHCND:USC00411625	CHALK MOUNTAIN TX US	350.5	32.15	-97.93333	19930427	9999	9999	0	0	0
GHCND:USC00411625	CHALK MOUNTAIN TX US	350.5	32.15	-97.93333	19930428	9999	9999	0	0	0
GHCND:USC00411625	CHALK MOUNTAIN TX US	350.5	32.15	-97.93333	19930429	9999	9999	356	0	0
GHCND:USC00411625	CHALK MOUNTAIN TX US	350.5	32.15	-97.93333	19930430	9999	9999	0	0	0
GHCND:USC00411625	CHALK MOUNTAIN TX US	350.5	32.15	-97.93333	19930501	9999	9999	152	0	0
GHCND:USC00411625	CHALK MOUNTAIN TX US	350.5	32.15	-97.93333	19930502	9999	9999	0	0	0
GHCND:USC00411625	CHALK MOUNTAIN TX US	350.5	32.15	-97.93333	19930503	9999	9999	0	0	0
GHCND:USC00411625	CHALK MOUNTAIN TX US	350.5	32.15	-97.93333	19930504	9999	9999	0	0	0









STATION	STATION_NAME	ELEVATION	LATITUDE	LONGITUDE	DATE	DAPR	MDPR	PRCP	SNOW	SNWD
GHCND:USC00411625	CHALK MOUNTAIN TX US	350.5	32.15	-97.93333	19930908	9999	9999	0	0	0
GHCND:USC00411625	CHALK MOUNTAIN TX US	350.5	32.15	-97.93333	19930909	9999	9999	0	0	0
GHCND:USC00411625	CHALK MOUNTAIN TX US	350.5	32.15	-97.93333	19930910	9999	9999	0	0	0
GHCND:USC00411625	CHALK MOUNTAIN TX US	350.5	32.15	-97.93333	19930911	9999	9999	0	0	0
GHCND:USC00411625	CHALK MOUNTAIN TX US	350.5	32.15	-97.93333	19930912	9999	9999	0	0	0
GHCND:USC00411625	CHALK MOUNTAIN TX US	350.5	32.15	-97.93333	19930913	9999	9999	89	0	0
GHCND:USC00411625	CHALK MOUNTAIN TX US	350.5	32.15	-97.93333	19930914	9999	9999	325	0	0
GHCND:USC00411625	CHALK MOUNTAIN TX US	350.5	32.15	-97.93333	19930915	9999	9999	0	0	0
GHCND:USC00411625	CHALK MOUNTAIN TX US	350.5	32.15	-97.93333	19930916	9999	9999	0	0	0
GHCND:USC00411625	CHALK MOUNTAIN TX US	350.5	32.15	-97.93333	19930917	9999	9999	0	0	0
GHCND:USC00411625	CHALK MOUNTAIN TX US	350.5	32.15	-97.93333	19930918	9999	9999	0	0	0
GHCND:USC00411625	CHALK MOUNTAIN TX US	350.5	32.15	-97.93333	19930919	9999	9999	0	0	0
GHCND:USC00411625	CHALK MOUNTAIN TX US	350.5	32.15	-97.93333	19930920	9999	9999	0	0	0
GHCND:USC00411625	CHALK MOUNTAIN TX US	350.5	32.15	-97.93333	19930921	9999	9999	0	0	0
GHCND:USC00411625	CHALK MOUNTAIN TX US	350.5	32.15	-97.93333	19930922	9999	9999	0	0	0
GHCND:USC00411625	CHALK MOUNTAIN TX US	350.5	32.15	-97.93333	19930923	9999	9999	0	0	0
GHCND:USC00411625	CHALK MOUNTAIN TX US	350.5	32.15	-97.93333	19930924	9999	9999	0	0	0
GHCND:USC00411625	CHALK MOUNTAIN TX US	350.5	32.15	-97.93333	19930925	9999	9999	386	0	0
GHCND:USC00411625	CHALK MOUNTAIN TX US	350.5	32.15	-97.93333	19930926	9999	9999	0	0	0
GHCND:USC00411625	CHALK MOUNTAIN TX US	350.5	32.15	-97.93333	19930927	9999	9999	0	0	0
GHCND:USC00411625	CHALK MOUNTAIN TX US	350.5	32.15	-97.93333	19930928	9999	9999	0	0	0
GHCND:USC00411625	CHALK MOUNTAIN TX US	350.5	32.15	-97.93333	19930929	9999	9999	0	0	0
GHCND:USC00411625	CHALK MOUNTAIN TX US	350.5	32.15	-97.93333	19930930	9999	9999	0	0	0
GHCND:USC00411625	CHALK MOUNTAIN TX US	350.5	32.15	-97.93333	19931001	9999	9999	0	0	0
GHCND:USC00411625	CHALK MOUNTAIN TX US	350.5	32.15	-97.93333	19931002	9999	9999	0	0	0
GHCND:USC00411625	CHALK MOUNTAIN TX US	350.5	32.15	-97.93333	19931003	9999	9999	485	0	0
GHCND:USC00411625	CHALK MOUNTAIN TX US	350.5	32.15	-97.93333	19931004	9999	9999	0	0	0
GHCND:USC00411625	CHALK MOUNTAIN TX US	350.5	32.15	-97.93333	19931005	9999	9999	0	0	0
GHCND:USC00411625	CHALK MOUNTAIN TX US	350.5	32.15	-97.93333	19931006	9999	9999	0	0	0
GHCND:USC00411625	CHALK MOUNTAIN TX US	350.5	32.15	-97.93333	19931007	9999	9999	0	0	0
GHCND:USC00411625	CHALK MOUNTAIN TX US	350.5	32.15	-97.93333	19931008	9999	9999	0	0	0
GHCND:USC00411625	CHALK MOUNTAIN TX US	350.5	32.15	-97.93333	19931009	9999	9999	0	0	0
GHCND:USC00411625	CHALK MOUNTAIN TX US	350.5	32.15	-97.93333	19931010	9999	9999	0	0	0
GHCND:USC00411625	CHALK MOUNTAIN TX US	350.5	32.15	-97.93333	19931011	9999	9999	0	0	0
GHCND:USC00411625	CHALK MOUNTAIN TX US	350.5	32.15	-97.93333	19931012	9999	9999	201	0	0
GHCND:USC00411625	CHALK MOUNTAIN TX US	350.5	32.15	-97.93333	19931013	9999	9999	0	0	0
GHCND:USC00411625	CHALK MOUNTAIN TX US	350.5	32.15	-97.93333	19931014	9999	9999	0	0	0
GHCND:USC00411625	CHALK MOUNTAIN TX US	350.5	32.15	-97.93333	19931015	9999	9999	0	0	0
GHCND:USC00411625	CHALK MOUNTAIN TX US	350.5	32.15	-97.93333	19931016	9999	9999	0	0	0
GHCND:USC00411625	CHALK MOUNTAIN TX US	350.5	32.15	-97.93333	19931017	9999	9999	0	0	0
GHCND:USC00411625	CHALK MOUNTAIN TX US	350.5	32.15	-97.93333	19931018	9999	9999	592	0	0
GHCND:USC00411625	CHALK MOUNTAIN TX US	350.5	32.15	-97.93333	19931019	9999	9999	165	0	0

















STATION	STATION_NAME	ELEVATION	LATITUDE	LONGITUDE	DATE	DAPR	MDPR	PRCP	SNOW	SNWD
GHCND:USC00411625	CHALK MOUNTAIN TX US	350.5	32.15	-97.93333	19940810	9999	9999	0	0	0
GHCND:USC00411625	CHALK MOUNTAIN TX US	350.5	32.15	-97.93333	19940811	9999	9999	0	0	0
GHCND:USC00411625	CHALK MOUNTAIN TX US	350.5	32.15	-97.93333	19940812	9999	9999	0	0	0
GHCND:USC00411625	CHALK MOUNTAIN TX US	350.5	32.15	-97.93333	19940813	9999	9999	0	0	0
GHCND:USC00411625	CHALK MOUNTAIN TX US	350.5	32.15	-97.93333	19940814	9999	9999	0	0	0
GHCND:USC00411625	CHALK MOUNTAIN TX US	350.5	32.15	-97.93333	19940815	9999	9999	0	0	0
GHCND:USC00411625	CHALK MOUNTAIN TX US	350.5	32.15	-97.93333	19940816	9999	9999	0	0	0
GHCND:USC00411625	CHALK MOUNTAIN TX US	350.5	32.15	-97.93333	19940817	9999	9999	46	0	0
GHCND:USC00411625	CHALK MOUNTAIN TX US	350.5	32.15	-97.93333	19940818	9999	9999	0	0	0
GHCND:USC00411625	CHALK MOUNTAIN TX US	350.5	32.15	-97.93333	19940819	9999	9999	0	0	0
GHCND:USC00411625	CHALK MOUNTAIN TX US	350.5	32.15	-97.93333	19940820	9999	9999	328	0	0
GHCND:USC00411625	CHALK MOUNTAIN TX US	350.5	32.15	-97.93333	19940821	9999	9999	218	0	0
GHCND:USC00411625	CHALK MOUNTAIN TX US	350.5	32.15	-97.93333	19940822	9999	9999	0	0	0
GHCND:USC00411625	CHALK MOUNTAIN TX US	350.5	32.15	-97.93333	19940823	9999	9999	0	0	0
GHCND:USC00411625	CHALK MOUNTAIN TX US	350.5	32.15	-97.93333	19940824	9999	9999	0	0	0
GHCND:USC00411625	CHALK MOUNTAIN TX US	350.5	32.15	-97.93333	19940825	9999	9999	0	0	0
GHCND:USC00411625	CHALK MOUNTAIN TX US	350.5	32.15	-97.93333	19940826	9999	9999	0	0	0
GHCND:USC00411625	CHALK MOUNTAIN TX US	350.5	32.15	-97.93333	19940827	9999	9999	0	0	0
GHCND:USC00411625	CHALK MOUNTAIN TX US	350.5	32.15	-97.93333	19940828	9999	9999	0	0	0
GHCND:USC00411625	CHALK MOUNTAIN TX US	350.5	32.15	-97.93333	19940829	9999	9999	0	0	0
GHCND:USC00411625	CHALK MOUNTAIN TX US	350.5	32.15	-97.93333	19940830	9999	9999	0	0	0
GHCND:USC00411625	CHALK MOUNTAIN TX US	350.5	32.15	-97.93333	19940831	9999	9999	945	0	0
GHCND:USC00411625	CHALK MOUNTAIN TX US	350.5	32.15	-97.93333	19940901	9999	9999	127	0	0
GHCND:USC00411625	CHALK MOUNTAIN TX US	350.5	32.15	-97.93333	19940902	9999	9999	0	0	0
GHCND:USC00411625	CHALK MOUNTAIN TX US	350.5	32.15	-97.93333	19940903	9999	9999	0	0	0
GHCND:USC00411625	CHALK MOUNTAIN TX US	350.5	32.15	-97.93333	19940904	9999	9999	0	0	0
GHCND:USC00411625	CHALK MOUNTAIN TX US	350.5	32.15	-97.93333	19940905	9999	9999	0	0	0
GHCND:USC00411625	CHALK MOUNTAIN TX US	350.5	32.15	-97.93333	19940906	9999	9999	0	0	0
GHCND:USC00411625	CHALK MOUNTAIN TX US	350.5	32.15	-97.93333	19940907	9999	9999	51	0	0
GHCND:USC00411625	CHALK MOUNTAIN TX US	350.5	32.15	-97.93333	19940908	9999	9999	460	0	0
GHCND:USC00411625	CHALK MOUNTAIN TX US	350.5	32.15	-97.93333	19940909	9999	9999	81	0	0
GHCND:USC00411625	CHALK MOUNTAIN TX US	350.5	32.15	-97.93333	19940910	9999	9999	0	0	0
GHCND:USC00411625	CHALK MOUNTAIN TX US	350.5	32.15	-97.93333	19940911	9999	9999	0	0	0
GHCND:USC00411625	CHALK MOUNTAIN TX US	350.5	32.15	-97.93333	19940912	9999	9999	0	0	0
GHCND:USC00411625	CHALK MOUNTAIN TX US	350.5	32.15	-97.93333	19940913	9999	9999	0	0	0
GHCND:USC00411625	CHALK MOUNTAIN TX US	350.5	32.15	-97.93333	19940914	9999	9999	0	0	0
GHCND:USC00411625	CHALK MOUNTAIN TX US	350.5	32.15	-97.93333	19940915	9999	9999	0	0	0
GHCND:USC00411625	CHALK MOUNTAIN TX US	350.5	32.15	-97.93333	19940916	9999	9999	953	0	0
GHCND:USC00411625	CHALK MOUNTAIN TX US	350.5	32.15	-97.93333	19940917	9999	9999	0	0	0
GHCND:USC00411625	CHALK MOUNTAIN TX US	350.5	32.15	-97.93333	19940918	9999	9999	0	0	0
GHCND:USC00411625	CHALK MOUNTAIN TX US	350.5	32.15	-97.93333	19940919	9999	9999	0	0	0
GHCND:USC00411625	CHALK MOUNTAIN TX US	350.5	32.15	-97.93333	19940920	9999	9999	0	0	0

STATION	STATION_NAME	ELEVATION	LATITUDE	LONGITUDE	DATE	DAPR	MDPR	PRCP	SNOW	SNWD
GHCND:USC00411625	CHALK MOUNTAIN TX US	350.5	32.15	-97.93333	19940921	9999	9999	0	0	0
GHCND:USC00411625	CHALK MOUNTAIN TX US	350.5	32.15	-97.93333	19940922	9999	9999	0	0	0
GHCND:USC00411625	CHALK MOUNTAIN TX US	350.5	32.15	-97.93333	19940923	9999	9999	0	0	0
GHCND:USC00411625	CHALK MOUNTAIN TX US	350.5	32.15	-97.93333	19940924	9999	9999	0	0	0
GHCND:USC00411625	CHALK MOUNTAIN TX US	350.5	32.15	-97.93333	19940925	9999	9999	0	0	0
GHCND:USC00411625	CHALK MOUNTAIN TX US	350.5	32.15	-97.93333	19940926	9999	9999	0	0	0
GHCND:USC00411625	CHALK MOUNTAIN TX US	350.5	32.15	-97.93333	19940927	9999	9999	0	0	0
GHCND:USC00411625	CHALK MOUNTAIN TX US	350.5	32.15	-97.93333	19940928	9999	9999	0	0	0
GHCND:USC00411625	CHALK MOUNTAIN TX US	350.5	32.15	-97.93333	19940929	9999	9999	0	0	0
GHCND:USC00411625	CHALK MOUNTAIN TX US	350.5	32.15	-97.93333	19940930	9999	9999	0	0	0
GHCND:USC00411625	CHALK MOUNTAIN TX US	350.5	32.15	-97.93333	19941001	9999	9999	0	0	0
GHCND:USC00411625	CHALK MOUNTAIN TX US	350.5	32.15	-97.93333	19941002	9999	9999	0	0	0
GHCND:USC00411625	CHALK MOUNTAIN TX US	350.5	32.15	-97.93333	19941003	9999	9999	104	0	0
GHCND:USC00411625	CHALK MOUNTAIN TX US	350.5	32.15	-97.93333	19941004	9999	9999	0	0	0
GHCND:USC00411625	CHALK MOUNTAIN TX US	350.5	32.15	-97.93333	19941005	9999	9999	0	0	0
GHCND:USC00411625	CHALK MOUNTAIN TX US	350.5	32.15	-97.93333	19941006	9999	9999	0	0	0
GHCND:USC00411625	CHALK MOUNTAIN TX US	350.5	32.15	-97.93333	19941007	9999	9999	112	0	0
GHCND:USC00411625	CHALK MOUNTAIN TX US	350.5	32.15	-97.93333	19941008	9999	9999	0	0	0
GHCND:USC00411625	CHALK MOUNTAIN TX US	350.5	32.15	-97.93333	19941009	9999	9999	0	0	0
GHCND:USC00411625	CHALK MOUNTAIN TX US	350.5	32.15	-97.93333	19941010	9999	9999	0	0	0
GHCND:USC00411625	CHALK MOUNTAIN TX US	350.5	32.15	-97.93333	19941011	9999	9999	0	0	0
GHCND:USC00411625	CHALK MOUNTAIN TX US	350.5	32.15	-97.93333	19941012	9999	9999	0	0	0
GHCND:USC00411625	CHALK MOUNTAIN TX US	350.5	32.15	-97.93333	19941013	9999	9999	0	0	0
GHCND:USC00411625	CHALK MOUNTAIN TX US	350.5	32.15	-97.93333	19941014	9999	9999	38	0	0
GHCND:USC00411625	CHALK MOUNTAIN TX US	350.5	32.15	-97.93333	19941015	9999	9999	64	0	0
GHCND:USC00411625	CHALK MOUNTAIN TX US	350.5	32.15	-97.93333	19941016	9999	9999	0	0	0
GHCND:USC00411625	CHALK MOUNTAIN TX US	350.5	32.15	-97.93333	19941017	9999	9999	0	0	0
GHCND:USC00411625	CHALK MOUNTAIN TX US	350.5	32.15	-97.93333	19941018	9999	9999	335	0	0
GHCND:USC00411625	CHALK MOUNTAIN TX US	350.5	32.15	-97.93333	19941019	9999	9999	330	0	0
GHCND:USC00411625	CHALK MOUNTAIN TX US	350.5	32.15	-97.93333	19941020	9999	9999	119	0	0
GHCND:USC00411625	CHALK MOUNTAIN TX US	350.5	32.15	-97.93333	19941021	9999	9999	0	0	0
GHCND:USC00411625	CHALK MOUNTAIN TX US	350.5	32.15	-97.93333	19941022	9999	9999	0	0	0
GHCND:USC00411625	CHALK MOUNTAIN TX US	350.5	32.15	-97.93333	19941023	9999	9999	0	0	0
GHCND:USC00411625	CHALK MOUNTAIN TX US	350.5	32.15	-97.93333	19941024	9999	9999	318	0	0
GHCND:USC00411625	CHALK MOUNTAIN TX US	350.5	32.15	-97.93333	19941025	9999	9999	76	0	0
GHCND:USC00411625	CHALK MOUNTAIN TX US	350.5	32.15	-97.93333	19941026	9999	9999	0	0	0
GHCND:USC00411625	CHALK MOUNTAIN TX US	350.5	32.15	-97.93333	19941027	9999	9999	0	0	0
GHCND:USC00411625	CHALK MOUNTAIN TX US	350.5	32.15	-97.93333	19941028	9999	9999	0	0	0
GHCND:USC00411625	CHALK MOUNTAIN TX US	350.5	32.15	-97.93333	19941029	9999	9999	0	0	0
GHCND:USC00411625	CHALK MOUNTAIN TX US	350.5	32.15	-97.93333	19941030	9999	9999	0	0	0
GHCND:USC00411625	CHALK MOUNTAIN TX US	350.5	32.15	-97.93333	19941031	9999	9999	0	0	0
GHCND:USC00411625	CHALK MOUNTAIN TX US	350.5	32.15	-97.93333	19941101	9999	9999	0	0	0



STATION	STATION_NAME	ELEVATION	LATITUDE	LONGITUDE	DATE	DAPR	MDPR	PRCP	SNOW	SNWD
GHCND:USC00411625	CHALK MOUNTAIN TX US	350.5	32.15	-97.93333	19941214	9999	9999	64	0	0
GHCND:USC00411625	CHALK MOUNTAIN TX US	350.5	32.15	-97.93333	19941215	9999	9999	13	0	0
GHCND:USC00411625	CHALK MOUNTAIN TX US	350.5	32.15	-97.93333	19941216	9999	9999	0	0	0
GHCND:USC00411625	CHALK MOUNTAIN TX US	350.5	32.15	-97.93333	19941217	9999	9999	0	0	0
GHCND:USC00411625	CHALK MOUNTAIN TX US	350.5	32.15	-97.93333	19941218	9999	9999	0	0	0
GHCND:USC00411625	CHALK MOUNTAIN TX US	350.5	32.15	-97.93333	19941219	9999	9999	0	0	0
GHCND:USC00411625	CHALK MOUNTAIN TX US	350.5	32.15	-97.93333	19941220	9999	9999	0	0	0
GHCND:USC00411625	CHALK MOUNTAIN TX US	350.5	32.15	-97.93333	19941221	9999	9999	0	0	0
GHCND:USC00411625	CHALK MOUNTAIN TX US	350.5	32.15	-97.93333	19941222	9999	9999	0	0	0
GHCND:USC00411625	CHALK MOUNTAIN TX US	350.5	32.15	-97.93333	19941223	9999	9999	0	0	0
GHCND:USC00411625	CHALK MOUNTAIN TX US	350.5	32.15	-97.93333	19941224	9999	9999	0	0	0
GHCND:USC00411625	CHALK MOUNTAIN TX US	350.5	32.15	-97.93333	19941225	9999	9999	0	0	0
GHCND:USC00411625	CHALK MOUNTAIN TX US	350.5	32.15	-97.93333	19941226	9999	9999	0	0	0
GHCND:USC00411625	CHALK MOUNTAIN TX US	350.5	32.15	-97.93333	19941227	9999	9999	147	0	0
GHCND:USC00411625	CHALK MOUNTAIN TX US	350.5	32.15	-97.93333	19941228	9999	9999	114	0	0
GHCND:USC00411625	CHALK MOUNTAIN TX US	350.5	32.15	-97.93333	19941229	9999	9999	0	0	0
GHCND:USC00411625	CHALK MOUNTAIN TX US	350.5	32.15	-97.93333	19941230	9999	9999	0	0	0
GHCND:USC00411625	CHALK MOUNTAIN TX US	350.5	32.15	-97.93333	19941231	9999	9999	36	0	0
GHCND:USC00411625	CHALK MOUNTAIN TX US	350.5	32.15	-97.93333	19950101	9999	9999	0	0	0
GHCND:USC00411625	CHALK MOUNTAIN TX US	350.5	32.15	-97.93333	19950102	9999	9999	0	0	0
GHCND:USC00411625	CHALK MOUNTAIN TX US	350.5	32.15	-97.93333	19950103	9999	9999	0	0	0
GHCND:USC00411625	CHALK MOUNTAIN TX US	350.5	32.15	-97.93333	19950104	9999	9999	0	0	0
GHCND:USC00411625	CHALK MOUNTAIN TX US	350.5	32.15	-97.93333	19950105	9999	9999	0	0	0
GHCND:USC00411625	CHALK MOUNTAIN TX US	350.5	32.15	-97.93333	19950106	9999	9999	0	0	0
GHCND:USC00411625	CHALK MOUNTAIN TX US	350.5	32.15	-97.93333	19950107	9999	9999	0	0	0
GHCND:USC00411625	CHALK MOUNTAIN TX US	350.5	32.15	-97.93333	19950108	9999	9999	0	0	0
GHCND:USC00411625	CHALK MOUNTAIN TX US	350.5	32.15	-97.93333	19950109	9999	9999	0	0	0
GHCND:USC00411625	CHALK MOUNTAIN TX US	350.5	32.15	-97.93333	19950110	9999	9999	0	0	0
GHCND:USC00411625	CHALK MOUNTAIN TX US	350.5	32.15	-97.93333	19950111	9999	9999	0	0	0
GHCND:USC00411625	CHALK MOUNTAIN TX US	350.5	32.15	-97.93333	19950112	9999	9999	0	0	0
GHCND:USC00411625	CHALK MOUNTAIN TX US	350.5	32.15	-97.93333	19950113	9999	9999	0	0	0
GHCND:USC00411625	CHALK MOUNTAIN TX US	350.5	32.15	-97.93333	19950114	9999	9999	0	0	0
GHCND:USC00411625	CHALK MOUNTAIN TX US	350.5	32.15	-97.93333	19950115	9999	9999	0	0	0
GHCND:USC00411625	CHALK MOUNTAIN TX US	350.5	32.15	-97.93333	19950116	9999	9999	112	0	0
GHCND:USC00411625	CHALK MOUNTAIN TX US	350.5	32.15	-97.93333	19950117	9999	9999	0	0	0
GHCND:USC00411625	CHALK MOUNTAIN TX US	350.5	32.15	-97.93333	19950118	9999	9999	262	0	0
GHCND:USC00411625	CHALK MOUNTAIN TX US	350.5	32.15	-97.93333	19950119	9999	9999	0	0	0
GHCND:USC00411625	CHALK MOUNTAIN TX US	350.5	32.15	-97.93333	19950120	9999	9999	0	0	0
GHCND:USC00411625	CHALK MOUNTAIN TX US	350.5	32.15	-97.93333	19950121	9999	9999	0	0	0
GHCND:USC00411625	CHALK MOUNTAIN TX US	350.5	32.15	-97.93333	19950122	9999	9999	0	0	0
GHCND:USC00411625	CHALK MOUNTAIN TX US	350.5	32.15	-97.93333	19950123	9999	9999	0	0	0
GHCND:USC00411625	CHALK MOUNTAIN TX US	350.5	32.15	-97.93333	19950124	9999	9999	0	0	0



STATION	STATION_NAME	ELEVATION	LATITUDE	LONGITUDE	DATE	DAPR	MDPR	PRCP	SNOW	SNWD
GHCND:USC00411625	CHALK MOUNTAIN TX US	350.5	32.15	-97.93333	19950308	9999	9999	0	0	0
GHCND:USC00411625	CHALK MOUNTAIN TX US	350.5	32.15	-97.93333	19950309	9999	9999	0	0	0
GHCND:USC00411625	CHALK MOUNTAIN TX US	350.5	32.15	-97.93333	19950310	9999	9999	0	0	0
GHCND:USC00411625	CHALK MOUNTAIN TX US	350.5	32.15	-97.93333	19950311	9999	9999	531	0	0
GHCND:USC00411625	CHALK MOUNTAIN TX US	350.5	32.15	-97.93333	19950312	9999	9999	107	0	0
GHCND:USC00411625	CHALK MOUNTAIN TX US	350.5	32.15	-97.93333	19950313	9999	9999	38	0	0
GHCND:USC00411625	CHALK MOUNTAIN TX US	350.5	32.15	-97.93333	19950314	9999	9999	48	0	0
GHCND:USC00411625	CHALK MOUNTAIN TX US	350.5	32.15	-97.93333	19950315	9999	9999	0	0	0
GHCND:USC00411625	CHALK MOUNTAIN TX US	350.5	32.15	-97.93333	19950316	9999	9999	0	0	0
GHCND:USC00411625	CHALK MOUNTAIN TX US	350.5	32.15	-97.93333	19950317	9999	9999	0	0	0
GHCND:USC00411625	CHALK MOUNTAIN TX US	350.5	32.15	-97.93333	19950318	9999	9999	0	0	0
GHCND:USC00411625	CHALK MOUNTAIN TX US	350.5	32.15	-97.93333	19950319	9999	9999	0	0	0
GHCND:USC00411625	CHALK MOUNTAIN TX US	350.5	32.15	-97.93333	19950320	9999	9999	0	0	0
GHCND:USC00411625	CHALK MOUNTAIN TX US	350.5	32.15	-97.93333	19950321	9999	9999	0	0	0
GHCND:USC00411625	CHALK MOUNTAIN TX US	350.5	32.15	-97.93333	19950322	9999	9999	0	0	0
GHCND:USC00411625	CHALK MOUNTAIN TX US	350.5	32.15	-97.93333	19950323	9999	9999	0	0	0
GHCND:USC00411625	CHALK MOUNTAIN TX US	350.5	32.15	-97.93333	19950324	9999	9999	0	0	0
GHCND:USC00411625	CHALK MOUNTAIN TX US	350.5	32.15	-97.93333	19950325	9999	9999	89	0	0
GHCND:USC00411625	CHALK MOUNTAIN TX US	350.5	32.15	-97.93333	19950326	9999	9999	13	0	0
GHCND:USC00411625	CHALK MOUNTAIN TX US	350.5	32.15	-97.93333	19950327	9999	9999	41	0	0
GHCND:USC00411625	CHALK MOUNTAIN TX US	350.5	32.15	-97.93333	19950328	9999	9999	79	0	0
GHCND:USC00411625	CHALK MOUNTAIN TX US	350.5	32.15	-97.93333	19950329	9999	9999	0	0	0
GHCND:USC00411625	CHALK MOUNTAIN TX US	350.5	32.15	-97.93333	19950330	9999	9999	0	0	0
GHCND:USC00411625	CHALK MOUNTAIN TX US	350.5	32.15	-97.93333	19950331	9999	9999	0	0	0
GHCND:USC00411625	CHALK MOUNTAIN TX US	350.5	32.15	-97.93333	19950401	9999	9999	0	0	0
GHCND:USC00411625	CHALK MOUNTAIN TX US	350.5	32.15	-97.93333	19950402	9999	9999	0	0	0
GHCND:USC00411625	CHALK MOUNTAIN TX US	350.5	32.15	-97.93333	19950403	9999	9999	119	0	0
GHCND:USC00411625	CHALK MOUNTAIN TX US	350.5	32.15	-97.93333	19950404	9999	9999	163	0	0
GHCND:USC00411625	CHALK MOUNTAIN TX US	350.5	32.15	-97.93333	19950405	9999	9999	5	0	0
GHCND:USC00411625	CHALK MOUNTAIN TX US	350.5	32.15	-97.93333	19950406	9999	9999	0	0	0
GHCND:USC00411625	CHALK MOUNTAIN TX US	350.5	32.15	-97.93333	19950407	9999	9999	0	0	0
GHCND:USC00411625	CHALK MOUNTAIN TX US	350.5	32.15	-97.93333	19950408	9999	9999	0	0	0
GHCND:USC00411625	CHALK MOUNTAIN TX US	350.5	32.15	-97.93333	19950409	9999	9999	0	0	0
GHCND:USC00411625	CHALK MOUNTAIN TX US	350.5	32.15	-97.93333	19950410	9999	9999	183	0	0
GHCND:USC00411625	CHALK MOUNTAIN TX US	350.5	32.15	-97.93333	19950411	9999	9999	0	0	0
GHCND:USC00411625	CHALK MOUNTAIN TX US	350.5	32.15	-97.93333	19950412	9999	9999	0	0	0
GHCND:USC00411625	CHALK MOUNTAIN TX US	350.5	32.15	-97.93333	19950413	9999	9999	0	0	0
GHCND:USC00411625	CHALK MOUNTAIN TX US	350.5	32.15	-97.93333	19950414	9999	9999	0	0	0
GHCND:USC00411625	CHALK MOUNTAIN TX US	350.5	32.15	-97.93333	19950415	9999	9999	0	0	0
GHCND:USC00411625	CHALK MOUNTAIN TX US	350.5	32.15	-97.93333	19950416	9999	9999	0	0	0
GHCND:USC00411625	CHALK MOUNTAIN TX US	350.5	32.15	-97.93333	19950417	9999	9999	127	0	0
GHCND:USC00411625	CHALK MOUNTAIN TX US	350.5	32.15	-97.93333	19950418	9999	9999	109	0	0









STATION	STATION_NAME	ELEVATION	LATITUDE	LONGITUDE	DATE	DAPR	MDPR	PRCP	SNOW	SNWD
GHCND:USC00411625	CHALK MOUNTAIN TX US	350.5	32.15	-97.93333	19950823	9999	9999	0	0	0
GHCND:USC00411625	CHALK MOUNTAIN TX US	350.5	32.15	-97.93333	19950824	9999	9999	0	0	0
GHCND:USC00411625	CHALK MOUNTAIN TX US	350.5	32.15	-97.93333	19950825	9999	9999	0	0	0
GHCND:USC00411625	CHALK MOUNTAIN TX US	350.5	32.15	-97.93333	19950826	9999	9999	0	0	0
GHCND:USC00411625	CHALK MOUNTAIN TX US	350.5	32.15	-97.93333	19950827	9999	9999	0	0	0
GHCND:USC00411625	CHALK MOUNTAIN TX US	350.5	32.15	-97.93333	19950828	9999	9999	0	0	0
GHCND:USC00411625	CHALK MOUNTAIN TX US	350.5	32.15	-97.93333	19950829	9999	9999	0	0	0
GHCND:USC00411625	CHALK MOUNTAIN TX US	350.5	32.15	-97.93333	19950830	9999	9999	15	0	0
GHCND:USC00411625	CHALK MOUNTAIN TX US	350.5	32.15	-97.93333	19950831	9999	9999	0	0	0
GHCND:USC00411625	CHALK MOUNTAIN TX US	350.5	32.15	-97.93333	19950901	9999	9999	0	0	0
GHCND:USC00411625	CHALK MOUNTAIN TX US	350.5	32.15	-97.93333	19950902	9999	9999	0	0	0
GHCND:USC00411625	CHALK MOUNTAIN TX US	350.5	32.15	-97.93333	19950903	9999	9999	0	0	0
GHCND:USC00411625	CHALK MOUNTAIN TX US	350.5	32.15	-97.93333	19950904	9999	9999	0	0	0
GHCND:USC00411625	CHALK MOUNTAIN TX US	350.5	32.15	-97.93333	19950905	9999	9999	0	0	0
GHCND:USC00411625	CHALK MOUNTAIN TX US	350.5	32.15	-97.93333	19950906	9999	9999	0	0	0
GHCND:USC00411625	CHALK MOUNTAIN TX US	350.5	32.15	-97.93333	19950907	9999	9999	0	0	0
GHCND:USC00411625	CHALK MOUNTAIN TX US	350.5	32.15	-97.93333	19950908	9999	9999	0	0	0
GHCND:USC00411625	CHALK MOUNTAIN TX US	350.5	32.15	-97.93333	19950909	9999	9999	0	0	0
GHCND:USC00411625	CHALK MOUNTAIN TX US	350.5	32.15	-97.93333	19950910	9999	9999	0	0	0
GHCND:USC00411625	CHALK MOUNTAIN TX US	350.5	32.15	-97.93333	19950911	9999	9999	0	0	0
GHCND:USC00411625	CHALK MOUNTAIN TX US	350.5	32.15	-97.93333	19950912	9999	9999	0	0	0
GHCND:USC00411625	CHALK MOUNTAIN TX US	350.5	32.15	-97.93333	19950913	9999	9999	257	0	0
GHCND:USC00411625	CHALK MOUNTAIN TX US	350.5	32.15	-97.93333	19950914	9999	9999	20	0	0
GHCND:USC00411625	CHALK MOUNTAIN TX US	350.5	32.15	-97.93333	19950915	9999	9999	0	0	0
GHCND:USC00411625	CHALK MOUNTAIN TX US	350.5	32.15	-97.93333	19950916	9999	9999	0	0	0
GHCND:USC00411625	CHALK MOUNTAIN TX US	350.5	32.15	-97.93333	19950917	9999	9999	127	0	0
GHCND:USC00411625	CHALK MOUNTAIN TX US	350.5	32.15	-97.93333	19950918	9999	9999	81	0	0
GHCND:USC00411625	CHALK MOUNTAIN TX US	350.5	32.15	-97.93333	19950919	9999	9999	13	0	0
GHCND:USC00411625	CHALK MOUNTAIN TX US	350.5	32.15	-97.93333	19950920	9999	9999	0	0	0
GHCND:USC00411625	CHALK MOUNTAIN TX US	350.5	32.15	-97.93333	19950921	9999	9999	191	0	0
GHCND:USC00411625	CHALK MOUNTAIN TX US	350.5	32.15	-97.93333	19950922	9999	9999	0	0	0
GHCND:USC00411625	CHALK MOUNTAIN TX US	350.5	32.15	-97.93333	19950923	9999	9999	0	0	0
GHCND:USC00411625	CHALK MOUNTAIN TX US	350.5	32.15	-97.93333	19950924	9999	9999	0	0	0
GHCND:USC00411625	CHALK MOUNTAIN TX US	350.5	32.15	-97.93333	19950925	9999	9999	0	0	0
GHCND:USC00411625	CHALK MOUNTAIN TX US	350.5	32.15	-97.93333	19950926	9999	9999	0	0	0
GHCND:USC00411625	CHALK MOUNTAIN TX US	350.5	32.15	-97.93333	19950927	9999	9999	0	0	0
GHCND:USC00411625	CHALK MOUNTAIN TX US	350.5	32.15	-97.93333	19950928	9999	9999	0	0	0
GHCND:USC00411625	CHALK MOUNTAIN TX US	350.5	32.15	-97.93333	19950929	9999	9999	0	0	0
GHCND:USC00411625	CHALK MOUNTAIN TX US	350.5	32.15	-97.93333	19950930	9999	9999	0	0	0
GHCND:USC00411625	CHALK MOUNTAIN TX US	350.5	32.15	-97.93333	19951001	9999	9999	0	0	0
GHCND:USC00411625	CHALK MOUNTAIN TX US	350.5	32.15	-97.93333	19951002	9999	9999	53	0	0
GHCND:USC00411625	CHALK MOUNTAIN TX US	350.5	32.15	-97.93333	19951003	9999	9999	0	0	0











STATION	STATION_NAME	ELEVATION	LATITUDE	LONGITUDE	DATE	DAPR	MDPR	PRCP	SNOW	SNWD
GHCND:USC00411625	CHALK MOUNTAIN TX US	350.5	32.15	-97.93333	19960320	9999	9999	0	0	0
GHCND:USC00411625	CHALK MOUNTAIN TX US	350.5	32.15	-97.93333	19960321	9999	9999	0	0	0
GHCND:USC00411625	CHALK MOUNTAIN TX US	350.5	32.15	-97.93333	19960322	9999	9999	0	0	0
GHCND:USC00411625	CHALK MOUNTAIN TX US	350.5	32.15	-97.93333	19960323	9999	9999	0	0	0
GHCND:USC00411625	CHALK MOUNTAIN TX US	350.5	32.15	-97.93333	19960324	9999	9999	5	0	0
GHCND:USC00411625	CHALK MOUNTAIN TX US	350.5	32.15	-97.93333	19960325	9999	9999	0	0	0
GHCND:USC00411625	CHALK MOUNTAIN TX US	350.5	32.15	-97.93333	19960326	9999	9999	0	9999	0
GHCND:USC00411625	CHALK MOUNTAIN TX US	350.5	32.15	-97.93333	19960327	9999	9999	264	9999	0
GHCND:USC00411625	CHALK MOUNTAIN TX US	350.5	32.15	-97.93333	19960328	9999	9999	0	0	0
GHCND:USC00411625	CHALK MOUNTAIN TX US	350.5	32.15	-97.93333	19960329	9999	9999	0	0	0
GHCND:USC00411625	CHALK MOUNTAIN TX US	350.5	32.15	-97.93333	19960330	9999	9999	0	0	0
GHCND:USC00411625	CHALK MOUNTAIN TX US	350.5	32.15	-97.93333	19960331	9999	9999	0	0	0
GHCND:USC00411625	CHALK MOUNTAIN TX US	350.5	32.15	-97.93333	19960401	9999	9999	0	0	0
GHCND:USC00411625	CHALK MOUNTAIN TX US	350.5	32.15	-97.93333	19960402	9999	9999	0	0	0
GHCND:USC00411625	CHALK MOUNTAIN TX US	350.5	32.15	-97.93333	19960403	9999	9999	0	0	0
GHCND:USC00411625	CHALK MOUNTAIN TX US	350.5	32.15	-97.93333	19960404	9999	9999	0	0	0
GHCND:USC00411625	CHALK MOUNTAIN TX US	350.5	32.15	-97.93333	19960405	9999	9999	427	0	0
GHCND:USC00411625	CHALK MOUNTAIN TX US	350.5	32.15	-97.93333	19960406	9999	9999	0	0	0
GHCND:USC00411625	CHALK MOUNTAIN TX US	350.5	32.15	-97.93333	19960407	9999	9999	0	0	0
GHCND:USC00411625	CHALK MOUNTAIN TX US	350.5	32.15	-97.93333	19960408	9999	9999	0	0	0
GHCND:USC00411625	CHALK MOUNTAIN TX US	350.5	32.15	-97.93333	19960409	9999	9999	0	0	0
GHCND:USC00411625	CHALK MOUNTAIN TX US	350.5	32.15	-97.93333	19960410	9999	9999	0	0	0
GHCND:USC00411625	CHALK MOUNTAIN TX US	350.5	32.15	-97.93333	19960411	9999	9999	0	0	0
GHCND:USC00411625	CHALK MOUNTAIN TX US	350.5	32.15	-97.93333	19960412	9999	9999	0	0	0
GHCND:USC00411625	CHALK MOUNTAIN TX US	350.5	32.15	-97.93333	19960413	9999	9999	13	0	0
GHCND:USC00411625	CHALK MOUNTAIN TX US	350.5	32.15	-97.93333	19960414	9999	9999	0	0	0
GHCND:USC00411625	CHALK MOUNTAIN TX US	350.5	32.15	-97.93333	19960415	9999	9999	0	0	0
GHCND:USC00411625	CHALK MOUNTAIN TX US	350.5	32.15	-97.93333	19960416	9999	9999	0	0	0
GHCND:USC00411625	CHALK MOUNTAIN TX US	350.5	32.15	-97.93333	19960417	9999	9999	0	0	0
GHCND:USC00411625	CHALK MOUNTAIN TX US	350.5	32.15	-97.93333	19960418	9999	9999	0	0	0
GHCND:USC00411625	CHALK MOUNTAIN TX US	350.5	32.15	-97.93333	19960419	9999	9999	0	0	0
GHCND:USC00411625	CHALK MOUNTAIN TX US	350.5	32.15	-97.93333	19960420	9999	9999	0	0	0
GHCND:USC00411625	CHALK MOUNTAIN TX US	350.5	32.15	-97.93333	19960421	9999	9999	0	0	0
GHCND:USC00411625	CHALK MOUNTAIN TX US	350.5	32.15	-97.93333	19960422	9999	9999	185	0	0
GHCND:USC00411625	CHALK MOUNTAIN TX US	350.5	32.15	-97.93333	19960423	9999	9999	0	0	0
GHCND:USC00411625	CHALK MOUNTAIN TX US	350.5	32.15	-97.93333	19960424	9999	9999	0	0	0
GHCND:USC00411625	CHALK MOUNTAIN TX US	350.5	32.15	-97.93333	19960425	9999	9999	0	0	0
GHCND:USC00411625	CHALK MOUNTAIN TX US	350.5	32.15	-97.93333	19960426	9999	9999	0	0	0
GHCND:USC00411625	CHALK MOUNTAIN TX US	350.5	32.15	-97.93333	19960427	9999	9999	0	0	0
GHCND:USC00411625	CHALK MOUNTAIN TX US	350.5	32.15	-97.93333	19960428	9999	9999	0	0	0
GHCND:USC00411625	CHALK MOUNTAIN TX US	350.5	32.15	-97.93333	19960429	9999	9999	0	0	0
GHCND:USC00411625	CHALK MOUNTAIN TX US	350.5	32.15	-97.93333	19960430	9999	9999	0	0	0





STATION	STATION_NAME	ELEVATION	LATITUDE	LONGITUDE	DATE	DAPR	MDPR	PRCP	SNOW	SNWD
GHCND:USC00411625	CHALK MOUNTAIN TX US	350.5	32.15	-97.93333	19960724	9999	9999	0	0	0
GHCND:USC00411625	CHALK MOUNTAIN TX US	350.5	32.15	-97.93333	19960725	9999	9999	0	0	0
GHCND:USC00411625	CHALK MOUNTAIN TX US	350.5	32.15	-97.93333	19960726	9999	9999	0	0	0
GHCND:USC00411625	CHALK MOUNTAIN TX US	350.5	32.15	-97.93333	19960727	9999	9999	0	0	0
GHCND:USC00411625	CHALK MOUNTAIN TX US	350.5	32.15	-97.93333	19960728	9999	9999	236	0	0
GHCND:USC00411625	CHALK MOUNTAIN TX US	350.5	32.15	-97.93333	19960729	9999	9999	0	0	0
GHCND:USC00411625	CHALK MOUNTAIN TX US	350.5	32.15	-97.93333	19960730	9999	9999	0	0	0
GHCND:USC00411625	CHALK MOUNTAIN TX US	350.5	32.15	-97.93333	19960731	9999	9999	0	0	0
GHCND:USC00411625	CHALK MOUNTAIN TX US	350.5	32.15	-97.93333	19960801	9999	9999	0	0	0
GHCND:USC00411625	CHALK MOUNTAIN TX US	350.5	32.15	-97.93333	19960802	9999	9999	0	0	0
GHCND:USC00411625	CHALK MOUNTAIN TX US	350.5	32.15	-97.93333	19960803	9999	9999	0	0	0
GHCND:USC00411625	CHALK MOUNTAIN TX US	350.5	32.15	-97.93333	19960804	9999	9999	0	0	0
GHCND:USC00411625	CHALK MOUNTAIN TX US	350.5	32.15	-97.93333	19960805	9999	9999	0	0	0
GHCND:USC00411625	CHALK MOUNTAIN TX US	350.5	32.15	-97.93333	19960806	9999	9999	0	0	0
GHCND:USC00411625	CHALK MOUNTAIN TX US	350.5	32.15	-97.93333	19960807	9999	9999	0	0	0
GHCND:USC00411625	CHALK MOUNTAIN TX US	350.5	32.15	-97.93333	19960808	9999	9999	0	0	0
GHCND:USC00411625	CHALK MOUNTAIN TX US	350.5	32.15	-97.93333	19960809	9999	9999	71	0	0
GHCND:USC00411625	CHALK MOUNTAIN TX US	350.5	32.15	-97.93333	19960810	9999	9999	185	0	0
GHCND:USC00411625	CHALK MOUNTAIN TX US	350.5	32.15	-97.93333	19960811	9999	9999	0	0	0
GHCND:USC00411625	CHALK MOUNTAIN TX US	350.5	32.15	-97.93333	19960812	9999	9999	0	0	0
GHCND:USC00411625	CHALK MOUNTAIN TX US	350.5	32.15	-97.93333	19960813	9999	9999	0	0	0
GHCND:USC00411625	CHALK MOUNTAIN TX US	350.5	32.15	-97.93333	19960814	9999	9999	0	0	0
GHCND:USC00411625	CHALK MOUNTAIN TX US	350.5	32.15	-97.93333	19960815	9999	9999	46	0	0
GHCND:USC00411625	CHALK MOUNTAIN TX US	350.5	32.15	-97.93333	19960816	9999	9999	0	0	0
GHCND:USC00411625	CHALK MOUNTAIN TX US	350.5	32.15	-97.93333	19960817	9999	9999	0	0	0
GHCND:USC00411625	CHALK MOUNTAIN TX US	350.5	32.15	-97.93333	19960818	9999	9999	25	0	0
GHCND:USC00411625	CHALK MOUNTAIN TX US	350.5	32.15	-97.93333	19960819	9999	9999	0	0	0
GHCND:USC00411625	CHALK MOUNTAIN TX US	350.5	32.15	-97.93333	19960820	9999	9999	0	0	0
GHCND:USC00411625	CHALK MOUNTAIN TX US	350.5	32.15	-97.93333	19960821	9999	9999	0	0	0
GHCND:USC00411625	CHALK MOUNTAIN TX US	350.5	32.15	-97.93333	19960822	9999	9999	0	0	0
GHCND:USC00411625	CHALK MOUNTAIN TX US	350.5	32.15	-97.93333	19960823	9999	9999	46	0	0
GHCND:USC00411625	CHALK MOUNTAIN TX US	350.5	32.15	-97.93333	19960824	9999	9999	300	0	0
GHCND:USC00411625	CHALK MOUNTAIN TX US	350.5	32.15	-97.93333	19960825	9999	9999	0	0	0
GHCND:USC00411625	CHALK MOUNTAIN TX US	350.5	32.15	-97.93333	19960826	9999	9999	0	0	0
GHCND:USC00411625	CHALK MOUNTAIN TX US	350.5	32.15	-97.93333	19960827	9999	9999	71	0	0
GHCND:USC00411625	CHALK MOUNTAIN TX US	350.5	32.15	-97.93333	19960828	9999	9999	203	0	0
GHCND:USC00411625	CHALK MOUNTAIN TX US	350.5	32.15	-97.93333	19960829	9999	9999	447	0	0
GHCND:USC00411625	CHALK MOUNTAIN TX US	350.5	32.15	-97.93333	19960830	9999	9999	239	0	0
GHCND:USC00411625	CHALK MOUNTAIN TX US	350.5	32.15	-97.93333	19960831	9999	9999	127	0	0
GHCND:USC00411625	CHALK MOUNTAIN TX US	350.5	32.15	-97.93333	19960901	9999	9999	0	0	0
GHCND:USC00411625	CHALK MOUNTAIN TX US	350.5	32.15	-97.93333	19960902	9999	9999	0	0	0
GHCND:USC00411625	CHALK MOUNTAIN TX US	350.5	32.15	-97.93333	19960903	9999	9999	224	0	0











STATION	STATION_NAME	ELEVATION	LATITUDE	LONGITUDE	DATE	DAPR	MDPR	PRCP	SNOW	SNWD
GHCND:USC00411625	CHALK MOUNTAIN TX US	350.5	32.15	-97.93333	19970219	9999	9999	521	0	0
GHCND:USC00411625	CHALK MOUNTAIN TX US	350.5	32.15	-97.93333	19970220	9999	9999	272	0	0
GHCND:USC00411625	CHALK MOUNTAIN TX US	350.5	32.15	-97.93333	19970221	9999	9999	0	0	0
GHCND:USC00411625	CHALK MOUNTAIN TX US	350.5	32.15	-97.93333	19970222	9999	9999	0	0	0
GHCND:USC00411625	CHALK MOUNTAIN TX US	350.5	32.15	-97.93333	19970223	9999	9999	0	0	0
GHCND:USC00411625	CHALK MOUNTAIN TX US	350.5	32.15	-97.93333	19970224	9999	9999	145	0	0
GHCND:USC00411625	CHALK MOUNTAIN TX US	350.5	32.15	-97.93333	19970225	9999	9999	25	0	0
GHCND:USC00411625	CHALK MOUNTAIN TX US	350.5	32.15	-97.93333	19970226	9999	9999	97	0	0
GHCND:USC00411625	CHALK MOUNTAIN TX US	350.5	32.15	-97.93333	19970227	9999	9999	0	0	0
GHCND:USC00411625	CHALK MOUNTAIN TX US	350.5	32.15	-97.93333	19970228	9999	9999	0	0	0
GHCND:USC00411625	CHALK MOUNTAIN TX US	350.5	32.15	-97.93333	19970301	9999	9999	0	0	0
GHCND:USC00411625	CHALK MOUNTAIN TX US	350.5	32.15	-97.93333	19970302	9999	9999	323	0	0
GHCND:USC00411625	CHALK MOUNTAIN TX US	350.5	32.15	-97.93333	19970303	9999	9999	0	0	0
GHCND:USC00411625	CHALK MOUNTAIN TX US	350.5	32.15	-97.93333	19970304	9999	9999	0	0	0
GHCND:USC00411625	CHALK MOUNTAIN TX US	350.5	32.15	-97.93333	19970305	9999	9999	0	0	0
GHCND:USC00411625	CHALK MOUNTAIN TX US	350.5	32.15	-97.93333	19970306	9999	9999	0	0	0
GHCND:USC00411625	CHALK MOUNTAIN TX US	350.5	32.15	-97.93333	19970307	9999	9999	0	0	0
GHCND:USC00411625	CHALK MOUNTAIN TX US	350.5	32.15	-97.93333	19970308	9999	9999	0	0	0
GHCND:USC00411625	CHALK MOUNTAIN TX US	350.5	32.15	-97.93333	19970309	9999	9999	97	0	0
GHCND:USC00411625	CHALK MOUNTAIN TX US	350.5	32.15	-97.93333	19970310	9999	9999	0	0	0
GHCND:USC00411625	CHALK MOUNTAIN TX US	350.5	32.15	-97.93333	19970311	9999	9999	0	0	0
GHCND:USC00411625	CHALK MOUNTAIN TX US	350.5	32.15	-97.93333	19970312	9999	9999	140	0	0
GHCND:USC00411625	CHALK MOUNTAIN TX US	350.5	32.15	-97.93333	19970313	9999	9999	0	0	0
GHCND:USC00411625	CHALK MOUNTAIN TX US	350.5	32.15	-97.93333	19970314	9999	9999	0	0	0
GHCND:USC00411625	CHALK MOUNTAIN TX US	350.5	32.15	-97.93333	19970315	9999	9999	0	0	0
GHCND:USC00411625	CHALK MOUNTAIN TX US	350.5	32.15	-97.93333	19970316	9999	9999	0	0	0
GHCND:USC00411625	CHALK MOUNTAIN TX US	350.5	32.15	-97.93333	19970317	9999	9999	0	0	0
GHCND:USC00411625	CHALK MOUNTAIN TX US	350.5	32.15	-97.93333	19970318	9999	9999	0	0	0
GHCND:USC00411625	CHALK MOUNTAIN TX US	350.5	32.15	-97.93333	19970319	9999	9999	0	0	0
GHCND:USC00411625	CHALK MOUNTAIN TX US	350.5	32.15	-97.93333	19970320	9999	9999	0	0	0
GHCND:USC00411625	CHALK MOUNTAIN TX US	350.5	32.15	-97.93333	19970321	9999	9999	0	0	0
GHCND:USC00411625	CHALK MOUNTAIN TX US	350.5	32.15	-97.93333	19970322	9999	9999	0	0	0
GHCND:USC00411625	CHALK MOUNTAIN TX US	350.5	32.15	-97.93333	19970323	9999	9999	0	0	0
GHCND:USC00411625	CHALK MOUNTAIN TX US	350.5	32.15	-97.93333	19970324	9999	9999	0	0	0
GHCND:USC00411625	CHALK MOUNTAIN TX US	350.5	32.15	-97.93333	19970325	9999	9999	216	0	0
GHCND:USC00411625	CHALK MOUNTAIN TX US	350.5	32.15	-97.93333	19970326	9999	9999	0	0	0
GHCND:USC00411625	CHALK MOUNTAIN TX US	350.5	32.15	-97.93333	19970327	9999	9999	0	0	0
GHCND:USC00411625	CHALK MOUNTAIN TX US	350.5	32.15	-97.93333	19970328	9999	9999	0	0	0
GHCND:USC00411625	CHALK MOUNTAIN TX US	350.5	32.15	-97.93333	19970329	9999	9999	0	0	0
GHCND:USC00411625	CHALK MOUNTAIN TX US	350.5	32.15	-97.93333	19970330	9999	9999	0	0	0
GHCND:USC00411625	CHALK MOUNTAIN TX US	350.5	32.15	-97.93333	19970331	9999	9999	0	0	0
GHCND:USC00411625	CHALK MOUNTAIN TX US	350.5	32.15	-97.93333	19970401	9999	9999	0	0	0



STATION	STATION_NAME	ELEVATION	LATITUDE	LONGITUDE	DATE	DAPR	MDPR	PRCP	SNOW	SNWD
GHCND:USC00411625	CHALK MOUNTAIN TX US	350.5	32.15	-97.93333	19970514	9999	9999	0	0	0
GHCND:USC00411625	CHALK MOUNTAIN TX US	350.5	32.15	-97.93333	19970515	9999	9999	0	0	0
GHCND:USC00411625	CHALK MOUNTAIN TX US	350.5	32.15	-97.93333	19970516	9999	9999	0	0	0
GHCND:USC00411625	CHALK MOUNTAIN TX US	350.5	32.15	-97.93333	19970517	9999	9999	0	0	0
GHCND:USC00411625	CHALK MOUNTAIN TX US	350.5	32.15	-97.93333	19970518	9999	9999	0	0	0
GHCND:USC00411625	CHALK MOUNTAIN TX US	350.5	32.15	-97.93333	19970519	9999	9999	36	0	0
GHCND:USC00411625	CHALK MOUNTAIN TX US	350.5	32.15	-97.93333	19970520	9999	9999	0	0	0
GHCND:USC00411625	CHALK MOUNTAIN TX US	350.5	32.15	-97.93333	19970521	9999	9999	38	0	0
GHCND:USC00411625	CHALK MOUNTAIN TX US	350.5	32.15	-97.93333	19970522	9999	9999	0	0	0
GHCND:USC00411625	CHALK MOUNTAIN TX US	350.5	32.15	-97.93333	19970523	9999	9999	279	0	0
GHCND:USC00411625	CHALK MOUNTAIN TX US	350.5	32.15	-97.93333	19970524	9999	9999	0	0	0
GHCND:USC00411625	CHALK MOUNTAIN TX US	350.5	32.15	-97.93333	19970525	9999	9999	0	0	0
GHCND:USC00411625	CHALK MOUNTAIN TX US	350.5	32.15	-97.93333	19970526	9999	9999	0	0	0
GHCND:USC00411625	CHALK MOUNTAIN TX US	350.5	32.15	-97.93333	19970527	9999	9999	0	0	0
GHCND:USC00411625	CHALK MOUNTAIN TX US	350.5	32.15	-97.93333	19970528	9999	9999	0	0	0
GHCND:USC00411625	CHALK MOUNTAIN TX US	350.5	32.15	-97.93333	19970529	9999	9999	0	0	0
GHCND:USC00411625	CHALK MOUNTAIN TX US	350.5	32.15	-97.93333	19970530	9999	9999	66	0	0
GHCND:USC00411625	CHALK MOUNTAIN TX US	350.5	32.15	-97.93333	19970531	9999	9999	0	0	0
GHCND:USC00411625	CHALK MOUNTAIN TX US	350.5	32.15	-97.93333	19970601	9999	9999	0	0	0
GHCND:USC00411625	CHALK MOUNTAIN TX US	350.5	32.15	-97.93333	19970602	9999	9999	0	0	0
GHCND:USC00411625	CHALK MOUNTAIN TX US	350.5	32.15	-97.93333	19970603	9999	9999	0	0	0
GHCND:USC00411625	CHALK MOUNTAIN TX US	350.5	32.15	-97.93333	19970604	9999	9999	0	0	0
GHCND:USC00411625	CHALK MOUNTAIN TX US	350.5	32.15	-97.93333	19970605	9999	9999	0	0	0
GHCND:USC00411625	CHALK MOUNTAIN TX US	350.5	32.15	-97.93333	19970606	9999	9999	127	0	0
GHCND:USC00411625	CHALK MOUNTAIN TX US	350.5	32.15	-97.93333	19970607	9999	9999	0	0	0
GHCND:USC00411625	CHALK MOUNTAIN TX US	350.5	32.15	-97.93333	19970608	9999	9999	41	0	0
GHCND:USC00411625	CHALK MOUNTAIN TX US	350.5	32.15	-97.93333	19970609	9999	9999	594	0	0
GHCND:USC00411625	CHALK MOUNTAIN TX US	350.5	32.15	-97.93333	19970610	9999	9999	0	0	0
GHCND:USC00411625	CHALK MOUNTAIN TX US	350.5	32.15	-97.93333	19970611	9999	9999	0	0	0
GHCND:USC00411625	CHALK MOUNTAIN TX US	350.5	32.15	-97.93333	19970612	9999	9999	0	0	0
GHCND:USC00411625	CHALK MOUNTAIN TX US	350.5	32.15	-97.93333	19970613	9999	9999	0	0	0
GHCND:USC00411625	CHALK MOUNTAIN TX US	350.5	32.15	-97.93333	19970614	9999	9999	114	0	0
GHCND:USC00411625	CHALK MOUNTAIN TX US	350.5	32.15	-97.93333	19970615	9999	9999	0	0	0
GHCND:USC00411625	CHALK MOUNTAIN TX US	350.5	32.15	-97.93333	19970616	9999	9999	150	0	0
GHCND:USC00411625	CHALK MOUNTAIN TX US	350.5	32.15	-97.93333	19970617	9999	9999	0	0	0
GHCND:USC00411625	CHALK MOUNTAIN TX US	350.5	32.15	-97.93333	19970618	9999	9999	0	0	0
GHCND:USC00411625	CHALK MOUNTAIN TX US	350.5	32.15	-97.93333	19970619	9999	9999	0	0	0
GHCND:USC00411625	CHALK MOUNTAIN TX US	350.5	32.15	-97.93333	19970620	9999	9999	0	0	0
GHCND:USC00411625	CHALK MOUNTAIN TX US	350.5	32.15	-97.93333	19970621	9999	9999	0	0	0
GHCND:USC00411625	CHALK MOUNTAIN TX US	350.5	32.15	-97.93333	19970622	9999	9999	424	0	0
GHCND:USC00411625	CHALK MOUNTAIN TX US	350.5	32.15	-97.93333	19970623	9999	9999	97	0	0
GHCND:USC00411625	CHALK MOUNTAIN TX US	350.5	32.15	-97.93333	19970624	9999	9999	0	0	0





STATION	STATION_NAME	ELEVATION	LATITUDE	LONGITUDE	DATE	DAPR	MDPR	PRCP	SNOW	SNWD
GHCND:USC00411625	CHALK MOUNTAIN TX US	350.5	32.15	-97.93333	19970917	9999	9999	0	0	0
GHCND:USC00411625	CHALK MOUNTAIN TX US	350.5	32.15	-97.93333	19970918	9999	9999	0	0	0
GHCND:USC00411625	CHALK MOUNTAIN TX US	350.5	32.15	-97.93333	19970919	9999	9999	0	0	0
GHCND:USC00411625	CHALK MOUNTAIN TX US	350.5	32.15	-97.93333	19970920	9999	9999	0	0	0
GHCND:USC00411625	CHALK MOUNTAIN TX US	350.5	32.15	-97.93333	19970921	9999	9999	0	0	0
GHCND:USC00411625	CHALK MOUNTAIN TX US	350.5	32.15	-97.93333	19970922	9999	9999	119	0	0
GHCND:USC00411625	CHALK MOUNTAIN TX US	350.5	32.15	-97.93333	19970923	9999	9999	0	0	0
GHCND:USC00411625	CHALK MOUNTAIN TX US	350.5	32.15	-97.93333	19970924	9999	9999	0	0	0
GHCND:USC00411625	CHALK MOUNTAIN TX US	350.5	32.15	-97.93333	19970925	9999	9999	0	0	0
GHCND:USC00411625	CHALK MOUNTAIN TX US	350.5	32.15	-97.93333	19970926	9999	9999	0	0	0
GHCND:USC00411625	CHALK MOUNTAIN TX US	350.5	32.15	-97.93333	19970927	9999	9999	0	0	0
GHCND:USC00411625	CHALK MOUNTAIN TX US	350.5	32.15	-97.93333	19970928	9999	9999	0	0	0
GHCND:USC00411625	CHALK MOUNTAIN TX US	350.5	32.15	-97.93333	19970929	9999	9999	0	0	0
GHCND:USC00411625	CHALK MOUNTAIN TX US	350.5	32.15	-97.93333	19970930	9999	9999	0	0	0
GHCND:USC00411625	CHALK MOUNTAIN TX US	350.5	32.15	-97.93333	19971001	9999	9999	0	0	0
GHCND:USC00411625	CHALK MOUNTAIN TX US	350.5	32.15	-97.93333	19971002	9999	9999	0	0	0
GHCND:USC00411625	CHALK MOUNTAIN TX US	350.5	32.15	-97.93333	19971003	9999	9999	0	0	0
GHCND:USC00411625	CHALK MOUNTAIN TX US	350.5	32.15	-97.93333	19971004	9999	9999	0	0	0
GHCND:USC00411625	CHALK MOUNTAIN TX US	350.5	32.15	-97.93333	19971005	9999	9999	0	0	0
GHCND:USC00411625	CHALK MOUNTAIN TX US	350.5	32.15	-97.93333	19971006	9999	9999	86	0	0
GHCND:USC00411625	CHALK MOUNTAIN TX US	350.5	32.15	-97.93333	19971007	9999	9999	86	0	0
GHCND:USC00411625	CHALK MOUNTAIN TX US	350.5	32.15	-97.93333	19971008	9999	9999	20	0	0
GHCND:USC00411625	CHALK MOUNTAIN TX US	350.5	32.15	-97.93333	19971009	9999	9999	99	0	0
GHCND:USC00411625	CHALK MOUNTAIN TX US	350.5	32.15	-97.93333	19971010	9999	9999	36	0	0
GHCND:USC00411625	CHALK MOUNTAIN TX US	350.5	32.15	-97.93333	19971011	9999	9999	249	0	0
GHCND:USC00411625	CHALK MOUNTAIN TX US	350.5	32.15	-97.93333	19971012	9999	9999	246	0	0
GHCND:USC00411625	CHALK MOUNTAIN TX US	350.5	32.15	-97.93333	19971013	9999	9999	0	0	0
GHCND:USC00411625	CHALK MOUNTAIN TX US	350.5	32.15	-97.93333	19971014	9999	9999	0	0	0
GHCND:USC00411625	CHALK MOUNTAIN TX US	350.5	32.15	-97.93333	19971015	9999	9999	0	0	0
GHCND:USC00411625	CHALK MOUNTAIN TX US	350.5	32.15	-97.93333	19971016	9999	9999	0	0	0
GHCND:USC00411625	CHALK MOUNTAIN TX US	350.5	32.15	-97.93333	19971017	9999	9999	0	0	0
GHCND:USC00411625	CHALK MOUNTAIN TX US	350.5	32.15	-97.93333	19971018	9999	9999	0	0	0
GHCND:USC00411625	CHALK MOUNTAIN TX US	350.5	32.15	-97.93333	19971019	9999	9999	0	0	0
GHCND:USC00411625	CHALK MOUNTAIN TX US	350.5	32.15	-97.93333	19971020	9999	9999	0	0	0
GHCND:USC00411625	CHALK MOUNTAIN TX US	350.5	32.15	-97.93333	19971021	9999	9999	0	0	0
GHCND:USC00411625	CHALK MOUNTAIN TX US	350.5	32.15	-97.93333	19971022	9999	9999	0	0	0
GHCND:USC00411625	CHALK MOUNTAIN TX US	350.5	32.15	-97.93333	19971023	9999	9999	485	0	0
GHCND:USC00411625	CHALK MOUNTAIN TX US	350.5	32.15	-97.93333	19971024	9999	9999	0	0	0
GHCND:USC00411625	CHALK MOUNTAIN TX US	350.5	32.15	-97.93333	19971025	9999	9999	0	0	0
GHCND:USC00411625	CHALK MOUNTAIN TX US	350.5	32.15	-97.93333	19971026	9999	9999	0	0	0
GHCND:USC00411625	CHALK MOUNTAIN TX US	350.5	32.15	-97.93333	19971027	9999	9999	0	0	0
GHCND:USC00411625	CHALK MOUNTAIN TX US	350.5	32.15	-97.93333	19971028	9999	9999	0	0	0



STATION	STATION_NAME	ELEVATION	LATITUDE	LONGITUDE	DATE	DAPR	MDPR	PRCP	SNOW	SNWD
GHCND:USC00411625	CHALK MOUNTAIN TX US	350.5	32.15	-97.93333	19971210	9999	9999	0	0	0
GHCND:USC00411625	CHALK MOUNTAIN TX US	350.5	32.15	-97.93333	19971211	9999	9999	0	0	0
GHCND:USC00411625	CHALK MOUNTAIN TX US	350.5	32.15	-97.93333	19971212	9999	9999	0	0	0
GHCND:USC00411625	CHALK MOUNTAIN TX US	350.5	32.15	-97.93333	19971213	9999	9999	0	0	0
GHCND:USC00411625	CHALK MOUNTAIN TX US	350.5	32.15	-97.93333	19971214	9999	9999	0	0	0
GHCND:USC00411625	CHALK MOUNTAIN TX US	350.5	32.15	-97.93333	19971215	9999	9999	0	0	0
GHCND:USC00411625	CHALK MOUNTAIN TX US	350.5	32.15	-97.93333	19971216	9999	9999	0	0	0
GHCND:USC00411625	CHALK MOUNTAIN TX US	350.5	32.15	-97.93333	19971217	9999	9999	0	0	0
GHCND:USC00411625	CHALK MOUNTAIN TX US	350.5	32.15	-97.93333	19971218	9999	9999	0	0	0
GHCND:USC00411625	CHALK MOUNTAIN TX US	350.5	32.15	-97.93333	19971219	9999	9999	0	0	0
GHCND:USC00411625	CHALK MOUNTAIN TX US	350.5	32.15	-97.93333	19971220	9999	9999	516	0	0
GHCND:USC00411625	CHALK MOUNTAIN TX US	350.5	32.15	-97.93333	19971221	9999	9999	0	0	0
GHCND:USC00411625	CHALK MOUNTAIN TX US	350.5	32.15	-97.93333	19971222	9999	9999	0	0	0
GHCND:USC00411625	CHALK MOUNTAIN TX US	350.5	32.15	-97.93333	19971223	9999	9999	81	0	0
GHCND:USC00411625	CHALK MOUNTAIN TX US	350.5	32.15	-97.93333	19971224	9999	9999	0	0	0
GHCND:USC00411625	CHALK MOUNTAIN TX US	350.5	32.15	-97.93333	19971225	9999	9999	0	0	0
GHCND:USC00411625	CHALK MOUNTAIN TX US	350.5	32.15	-97.93333	19971226	9999	9999	69	76	9999
GHCND:USC00411625	CHALK MOUNTAIN TX US	350.5	32.15	-97.93333	19971227	9999	9999	0	0	9999
GHCND:USC00411625	CHALK MOUNTAIN TX US	350.5	32.15	-97.93333	19971228	9999	9999	0	0	9999
GHCND:USC00411625	CHALK MOUNTAIN TX US	350.5	32.15	-97.93333	19971229	9999	9999	0	0	0
GHCND:USC00411625	CHALK MOUNTAIN TX US	350.5	32.15	-97.93333	19971230	9999	9999	0	0	0
GHCND:USC00411625	CHALK MOUNTAIN TX US	350.5	32.15	-97.93333	19971231	9999	9999	0	0	0
GHCND:USC00411625	CHALK MOUNTAIN TX US	350.5	32.15	-97.93333	19980101	9999	9999	0	0	0
GHCND:USC00411625	CHALK MOUNTAIN TX US	350.5	32.15	-97.93333	19980102	9999	9999	0	0	0
GHCND:USC00411625	CHALK MOUNTAIN TX US	350.5	32.15	-97.93333	19980103	9999	9999	10	0	0
GHCND:USC00411625	CHALK MOUNTAIN TX US	350.5	32.15	-97.93333	19980104	9999	9999	33	0	0
GHCND:USC00411625	CHALK MOUNTAIN TX US	350.5	32.15	-97.93333	19980105	9999	9999	0	0	0
GHCND:USC00411625	CHALK MOUNTAIN TX US	350.5	32.15	-97.93333	19980106	9999	9999	203	0	0
GHCND:USC00411625	CHALK MOUNTAIN TX US	350.5	32.15	-97.93333	19980107	9999	9999	0	0	0
GHCND:USC00411625	CHALK MOUNTAIN TX US	350.5	32.15	-97.93333	19980108	9999	9999	0	0	0
GHCND:USC00411625	CHALK MOUNTAIN TX US	350.5	32.15	-97.93333	19980109	9999	9999	0	0	0
GHCND:USC00411625	CHALK MOUNTAIN TX US	350.5	32.15	-97.93333	19980110	9999	9999	0	0	0
GHCND:USC00411625	CHALK MOUNTAIN TX US	350.5	32.15	-97.93333	19980111	9999	9999	69	0	0
GHCND:USC00411625	CHALK MOUNTAIN TX US	350.5	32.15	-97.93333	19980112	9999	9999	0	0	0
GHCND:USC00411625	CHALK MOUNTAIN TX US	350.5	32.15	-97.93333	19980113	9999	9999	0	0	0
GHCND:USC00411625	CHALK MOUNTAIN TX US	350.5	32.15	-97.93333	19980114	9999	9999	0	0	0
GHCND:USC00411625	CHALK MOUNTAIN TX US	350.5	32.15	-97.93333	19980115	9999	9999	0	0	0
GHCND:USC00411625	CHALK MOUNTAIN TX US	350.5	32.15	-97.93333	19980116	9999	9999	0	0	0
GHCND:USC00411625	CHALK MOUNTAIN TX US	350.5	32.15	-97.93333	19980117	9999	9999	0	0	0
GHCND:USC00411625	CHALK MOUNTAIN TX US	350.5	32.15	-97.93333	19980118	9999	9999	0	0	0
GHCND:USC00411625	CHALK MOUNTAIN TX US	350.5	32.15	-97.93333	19980119	9999	9999	0	0	0
GHCND:USC00411625	CHALK MOUNTAIN TX US	350.5	32.15	-97.93333	19980120	9999	9999	0	0	0

























































STATION	STATION_NAME	ELEVATION	LATITUDE	LONGITUDE	DATE	DAPR	MDPR	PRCP	SNOW	SNWD
GHCND:USC00411625	CHALK MOUNTAIN TX US	350.5	32.15	-97.93333	20001025	9999	9999	0	0	0
GHCND:USC00411625	CHALK MOUNTAIN TX US	350.5	32.15	-97.93333	20001026	9999	9999	0	0	0
GHCND:USC00411625	CHALK MOUNTAIN TX US	350.5	32.15	-97.93333	20001027	9999	9999	0	0	0
GHCND:USC00411625	CHALK MOUNTAIN TX US	350.5	32.15	-97.93333	20001028	9999	9999	102	0	0
GHCND:USC00411625	CHALK MOUNTAIN TX US	350.5	32.15	-97.93333	20001029	9999	9999	668	0	0
GHCND:USC00411625	CHALK MOUNTAIN TX US	350.5	32.15	-97.93333	20001030	9999	9999	0	0	0
GHCND:USC00411625	CHALK MOUNTAIN TX US	350.5	32.15	-97.93333	20001031	9999	9999	0	0	0
GHCND:USC00411625	CHALK MOUNTAIN TX US	350.5	32.15	-97.93333	20001101	9999	9999	43	0	0
GHCND:USC00411625	CHALK MOUNTAIN TX US	350.5	32.15	-97.93333	20001102	9999	9999	0	0	0
GHCND:USC00411625	CHALK MOUNTAIN TX US	350.5	32.15	-97.93333	20001103	9999	9999	302	0	0
GHCND:USC00411625	CHALK MOUNTAIN TX US	350.5	32.15	-97.93333	20001104	9999	9999	0	0	0
GHCND:USC00411625	CHALK MOUNTAIN TX US	350.5	32.15	-97.93333	20001105	9999	9999	533	0	0
GHCND:USC00411625	CHALK MOUNTAIN TX US	350.5	32.15	-97.93333	20001106	9999	9999	0	0	0
GHCND:USC00411625	CHALK MOUNTAIN TX US	350.5	32.15	-97.93333	20001107	9999	9999	0	0	0
GHCND:USC00411625	CHALK MOUNTAIN TX US	350.5	32.15	-97.93333	20001108	9999	9999	122	0	0
GHCND:USC00411625	CHALK MOUNTAIN TX US	350.5	32.15	-97.93333	20001109	9999	9999	0	0	0
GHCND:USC00411625	CHALK MOUNTAIN TX US	350.5	32.15	-97.93333	20001110	9999	9999	0	0	0
GHCND:USC00411625	CHALK MOUNTAIN TX US	350.5	32.15	-97.93333	20001111	9999	9999	0	0	0
GHCND:USC00411625	CHALK MOUNTAIN TX US	350.5	32.15	-97.93333	20001112	9999	9999	262	0	0
GHCND:USC00411625	CHALK MOUNTAIN TX US	350.5	32.15	-97.93333	20001113	9999	9999	0	0	0
GHCND:USC00411625	CHALK MOUNTAIN TX US	350.5	32.15	-97.93333	20001114	9999	9999	0	0	0
GHCND:USC00411625	CHALK MOUNTAIN TX US	350.5	32.15	-97.93333	20001115	9999	9999	0	0	0
GHCND:USC00411625	CHALK MOUNTAIN TX US	350.5	32.15	-97.93333	20001116	9999	9999	0	0	0
GHCND:USC00411625	CHALK MOUNTAIN TX US	350.5	32.15	-97.93333	20001117	9999	9999	0	0	0
GHCND:USC00411625	CHALK MOUNTAIN TX US	350.5	32.15	-97.93333	20001118	9999	9999	0	0	0
GHCND:USC00411625	CHALK MOUNTAIN TX US	350.5	32.15	-97.93333	20001119	9999	9999	0	0	0
GHCND:USC00411625	CHALK MOUNTAIN TX US	350.5	32.15	-97.93333	20001120	9999	9999	0	0	0
GHCND:USC00411625	CHALK MOUNTAIN TX US	350.5	32.15	-97.93333	20001121	9999	9999	0	0	0
GHCND:USC00411625	CHALK MOUNTAIN TX US	350.5	32.15	-97.93333	20001122	9999	9999	58	0	0
GHCND:USC00411625	CHALK MOUNTAIN TX US	350.5	32.15	-97.93333	20001123	9999	9999	61	0	0
GHCND:USC00411625	CHALK MOUNTAIN TX US	350.5	32.15	-97.93333	20001124	9999	9999	0	0	0
GHCND:USC00411625	CHALK MOUNTAIN TX US	350.5	32.15	-97.93333	20001125	9999	9999	0	0	0
GHCND:USC00411625	CHALK MOUNTAIN TX US	350.5	32.15	-97.93333	20001126	9999	9999	0	0	0
GHCND:USC00411625	CHALK MOUNTAIN TX US	350.5	32.15	-97.93333	20001127	9999	9999	0	0	0
GHCND:USC00411625	CHALK MOUNTAIN TX US	350.5	32.15	-97.93333	20001128	9999	9999	0	0	0
GHCND:USC00411625	CHALK MOUNTAIN TX US	350.5	32.15	-97.93333	20001129	9999	9999	0	0	0
GHCND:USC00411625	CHALK MOUNTAIN TX US	350.5	32.15	-97.93333	20001130	9999	9999	0	0	0
GHCND:USC00411625	CHALK MOUNTAIN TX US	350.5	32.15	-97.93333	20001201	9999	9999	0	0	0
GHCND:USC00411625	CHALK MOUNTAIN TX US	350.5	32.15	-97.93333	20001202	9999	9999	0	0	0
GHCND:USC00411625	CHALK MOUNTAIN TX US	350.5	32.15	-97.93333	20001203	9999	9999	0	0	0
GHCND:USC00411625	CHALK MOUNTAIN TX US	350.5	32.15	-97.93333	20001204	9999	9999	0	0	0
GHCND:USC00411625	CHALK MOUNTAIN TX US	350.5	32.15	-97.93333	20001205	9999	9999	0	0	0



STATION	STATION_NAME	ELEVATION	LATITUDE	LONGITUDE	DATE	DAPR	MDPR	PRCP	SNOW	SNWD
GHCND:USC00411625	CHALK MOUNTAIN TX US	350.5	32.15	-97.93333	20010117	9999	9999	13	0	0
GHCND:USC00411625	CHALK MOUNTAIN TX US	350.5	32.15	-97.93333	20010118	9999	9999	0	0	0
GHCND:USC00411625	CHALK MOUNTAIN TX US	350.5	32.15	-97.93333	20010119	9999	9999	0	0	0
GHCND:USC00411625	CHALK MOUNTAIN TX US	350.5	32.15	-97.93333	20010120	9999	9999	0	0	0
GHCND:USC00411625	CHALK MOUNTAIN TX US	350.5	32.15	-97.93333	20010121	9999	9999	0	0	0
GHCND:USC00411625	CHALK MOUNTAIN TX US	350.5	32.15	-97.93333	20010122	9999	9999	0	0	0
GHCND:USC00411625	CHALK MOUNTAIN TX US	350.5	32.15	-97.93333	20010123	9999	9999	0	0	0
GHCND:USC00411625	CHALK MOUNTAIN TX US	350.5	32.15	-97.93333	20010124	9999	9999	0	0	0
GHCND:USC00411625	CHALK MOUNTAIN TX US	350.5	32.15	-97.93333	20010125	9999	9999	0	0	0
GHCND:USC00411625	CHALK MOUNTAIN TX US	350.5	32.15	-97.93333	20010126	9999	9999	0	0	0
GHCND:USC00411625	CHALK MOUNTAIN TX US	350.5	32.15	-97.93333	20010127	9999	9999	305	0	0
GHCND:USC00411625	CHALK MOUNTAIN TX US	350.5	32.15	-97.93333	20010128	9999	9999	307	0	0
GHCND:USC00411625	CHALK MOUNTAIN TX US	350.5	32.15	-97.93333	20010129	9999	9999	0	0	0
GHCND:USC00411625	CHALK MOUNTAIN TX US	350.5	32.15	-97.93333	20010130	9999	9999	0	0	0
GHCND:USC00411625	CHALK MOUNTAIN TX US	350.5	32.15	-97.93333	20010131	9999	9999	0	0	0
GHCND:USC00411625	CHALK MOUNTAIN TX US	350.5	32.15	-97.93333	20010201	9999	9999	0	0	0
GHCND:USC00411625	CHALK MOUNTAIN TX US	350.5	32.15	-97.93333	20010202	9999	9999	0	0	0
GHCND:USC00411625	CHALK MOUNTAIN TX US	350.5	32.15	-97.93333	20010203	9999	9999	0	0	0
GHCND:USC00411625	CHALK MOUNTAIN TX US	350.5	32.15	-97.93333	20010204	9999	9999	0	0	0
GHCND:USC00411625	CHALK MOUNTAIN TX US	350.5	32.15	-97.93333	20010205	9999	9999	0	0	0
GHCND:USC00411625	CHALK MOUNTAIN TX US	350.5	32.15	-97.93333	20010206	9999	9999	0	0	0
GHCND:USC00411625	CHALK MOUNTAIN TX US	350.5	32.15	-97.93333	20010207	9999	9999	0	0	0
GHCND:USC00411625	CHALK MOUNTAIN TX US	350.5	32.15	-97.93333	20010208	9999	9999	0	0	0
GHCND:USC00411625	CHALK MOUNTAIN TX US	350.5	32.15	-97.93333	20010209	9999	9999	53	0	0
GHCND:USC00411625	CHALK MOUNTAIN TX US	350.5	32.15	-97.93333	20010210	9999	9999	0	0	0
GHCND:USC00411625	CHALK MOUNTAIN TX US	350.5	32.15	-97.93333	20010211	9999	9999	0	0	0
GHCND:USC00411625	CHALK MOUNTAIN TX US	350.5	32.15	-97.93333	20010212	9999	9999	58	0	0
GHCND:USC00411625	CHALK MOUNTAIN TX US	350.5	32.15	-97.93333	20010213	9999	9999	69	0	0
GHCND:USC00411625	CHALK MOUNTAIN TX US	350.5	32.15	-97.93333	20010214	9999	9999	0	0	0
GHCND:USC00411625	CHALK MOUNTAIN TX US	350.5	32.15	-97.93333	20010215	9999	9999	279	0	0
GHCND:USC00411625	CHALK MOUNTAIN TX US	350.5	32.15	-97.93333	20010216	9999	9999	130	0	0
GHCND:USC00411625	CHALK MOUNTAIN TX US	350.5	32.15	-97.93333	20010217	9999	9999	0	0	0
GHCND:USC00411625	CHALK MOUNTAIN TX US	350.5	32.15	-97.93333	20010218	9999	9999	0	0	0
GHCND:USC00411625	CHALK MOUNTAIN TX US	350.5	32.15	-97.93333	20010219	9999	9999	0	0	0
GHCND:USC00411625	CHALK MOUNTAIN TX US	350.5	32.15	-97.93333	20010220	9999	9999	0	0	0
GHCND:USC00411625	CHALK MOUNTAIN TX US	350.5	32.15	-97.93333	20010221	9999	9999	0	0	0
GHCND:USC00411625	CHALK MOUNTAIN TX US	350.5	32.15	-97.93333	20010222	9999	9999	0	0	0
GHCND:USC00411625	CHALK MOUNTAIN TX US	350.5	32.15	-97.93333	20010223	9999	9999	140	0	0
GHCND:USC00411625	CHALK MOUNTAIN TX US	350.5	32.15	-97.93333	20010224	9999	9999	0	0	0
GHCND:USC00411625	CHALK MOUNTAIN TX US	350.5	32.15	-97.93333	20010225	9999	9999	0	0	0
GHCND:USC00411625	CHALK MOUNTAIN TX US	350.5	32.15	-97.93333	20010226	9999	9999	0	0	0
GHCND:USC00411625	CHALK MOUNTAIN TX US	350.5	32.15	-97.93333	20010227	9999	9999	292	0	0

STATION	STATION_NAME	ELEVATION	LATITUDE	LONGITUDE	DATE	DAPR	MDPR	PRCP	SNOW	SNWD
GHCND:USC00411625	CHALK MOUNTAIN TX US	350.5	32.15	-97.93333	20010228	9999	9999	132	0	0
GHCND:USC00411625	CHALK MOUNTAIN TX US	350.5	32.15	-97.93333	20010301	9999	9999	114	0	0
GHCND:USC00411625	CHALK MOUNTAIN TX US	350.5	32.15	-97.93333	20010302	9999	9999	0	0	0
GHCND:USC00411625	CHALK MOUNTAIN TX US	350.5	32.15	-97.93333	20010303	9999	9999	86	0	0
GHCND:USC00411625	CHALK MOUNTAIN TX US	350.5	32.15	-97.93333	20010304	9999	9999	0	0	0
GHCND:USC00411625	CHALK MOUNTAIN TX US	350.5	32.15	-97.93333	20010305	9999	9999	0	0	0
GHCND:USC00411625	CHALK MOUNTAIN TX US	350.5	32.15	-97.93333	20010306	9999	9999	0	0	0
GHCND:USC00411625	CHALK MOUNTAIN TX US	350.5	32.15	-97.93333	20010307	9999	9999	0	0	0
GHCND:USC00411625	CHALK MOUNTAIN TX US	350.5	32.15	-97.93333	20010308	9999	9999	300	0	0
GHCND:USC00411625	CHALK MOUNTAIN TX US	350.5	32.15	-97.93333	20010309	9999	9999	0	0	0
GHCND:USC00411625	CHALK MOUNTAIN TX US	350.5	32.15	-97.93333	20010310	9999	9999	0	0	0
GHCND:USC00411625	CHALK MOUNTAIN TX US	350.5	32.15	-97.93333	20010311	9999	9999	61	0	0
GHCND:USC00411625	CHALK MOUNTAIN TX US	350.5	32.15	-97.93333	20010312	9999	9999	0	0	0
GHCND:USC00411625	CHALK MOUNTAIN TX US	350.5	32.15	-97.93333	20010313	9999	9999	0	0	0
GHCND:USC00411625	CHALK MOUNTAIN TX US	350.5	32.15	-97.93333	20010314	9999	9999	53	0	0
GHCND:USC00411625	CHALK MOUNTAIN TX US	350.5	32.15	-97.93333	20010315	9999	9999	0	0	0
GHCND:USC00411625	CHALK MOUNTAIN TX US	350.5	32.15	-97.93333	20010316	9999	9999	0	0	0
GHCND:USC00411625	CHALK MOUNTAIN TX US	350.5	32.15	-97.93333	20010317	9999	9999	0	0	0
GHCND:USC00411625	CHALK MOUNTAIN TX US	350.5	32.15	-97.93333	20010318	9999	9999	0	0	0
GHCND:USC00411625	CHALK MOUNTAIN TX US	350.5	32.15	-97.93333	20010319	9999	9999	0	0	0
GHCND:USC00411625	CHALK MOUNTAIN TX US	350.5	32.15	-97.93333	20010320	9999	9999	0	0	0
GHCND:USC00411625	CHALK MOUNTAIN TX US	350.5	32.15	-97.93333	20010321	9999	9999	0	0	0
GHCND:USC00411625	CHALK MOUNTAIN TX US	350.5	32.15	-97.93333	20010322	9999	9999	0	0	0
GHCND:USC00411625	CHALK MOUNTAIN TX US	350.5	32.15	-97.93333	20010323	9999	9999	0	0	0
GHCND:USC00411625	CHALK MOUNTAIN TX US	350.5	32.15	-97.93333	20010324	9999	9999	170	0	0
GHCND:USC00411625	CHALK MOUNTAIN TX US	350.5	32.15	-97.93333	20010325	9999	9999	0	0	0
GHCND:USC00411625	CHALK MOUNTAIN TX US	350.5	32.15	-97.93333	20010326	9999	9999	0	0	0
GHCND:USC00411625	CHALK MOUNTAIN TX US	350.5	32.15	-97.93333	20010327	9999	9999	99	0	0
GHCND:USC00411625	CHALK MOUNTAIN TX US	350.5	32.15	-97.93333	20010328	9999	9999	0	0	0
GHCND:USC00411625	CHALK MOUNTAIN TX US	350.5	32.15	-97.93333	20010329	9999	9999	13	0	0
GHCND:USC00411625	CHALK MOUNTAIN TX US	350.5	32.15	-97.93333	20010330	9999	9999	51	0	0
GHCND:USC00411625	CHALK MOUNTAIN TX US	350.5	32.15	-97.93333	20010331	9999	9999	0	0	0
GHCND:USC00411625	CHALK MOUNTAIN TX US	350.5	32.15	-97.93333	20010401	9999	9999	0	0	0
GHCND:USC00411625	CHALK MOUNTAIN TX US	350.5	32.15	-97.93333	20010402	9999	9999	0	0	0
GHCND:USC00411625	CHALK MOUNTAIN TX US	350.5	32.15	-97.93333	20010403	9999	9999	0	0	0
GHCND:USC00411625	CHALK MOUNTAIN TX US	350.5	32.15	-97.93333	20010404	9999	9999	0	0	0
GHCND:USC00411625	CHALK MOUNTAIN TX US	350.5	32.15	-97.93333	20010405	9999	9999	0	0	0
GHCND:USC00411625	CHALK MOUNTAIN TX US	350.5	32.15	-97.93333	20010406	9999	9999	0	0	0
GHCND:USC00411625	CHALK MOUNTAIN TX US	350.5	32.15	-97.93333	20010407	9999	9999	0	0	0
GHCND:USC00411625	CHALK MOUNTAIN TX US	350.5	32.15	-97.93333	20010408	9999	9999	0	0	0
GHCND:USC00411625	CHALK MOUNTAIN TX US	350.5	32.15	-97.93333	20010409	9999	9999	0	0	0
GHCND:USC00411625	CHALK MOUNTAIN TX US	350.5	32.15	-97.93333	20010410	9999	9999	0	0	0







STATION	STATION_NAME	ELEVATION	LATITUDE	LONGITUDE	DATE	DAPR	MDPR	PRCP	SNOW	SNWD
GHCND:USC00411625	CHALK MOUNTAIN TX US	350.5	32.15	-97.93333	20010815	9999	9999	0	0	0
GHCND:USC00411625	CHALK MOUNTAIN TX US	350.5	32.15	-97.93333	20010816	9999	9999	56	0	0
GHCND:USC00411625	CHALK MOUNTAIN TX US	350.5	32.15	-97.93333	20010817	9999	9999	320	0	0
GHCND:USC00411625	CHALK MOUNTAIN TX US	350.5	32.15	-97.93333	20010818	9999	9999	0	0	0
GHCND:USC00411625	CHALK MOUNTAIN TX US	350.5	32.15	-97.93333	20010819	9999	9999	0	0	0
GHCND:USC00411625	CHALK MOUNTAIN TX US	350.5	32.15	-97.93333	20010820	9999	9999	0	0	0
GHCND:USC00411625	CHALK MOUNTAIN TX US	350.5	32.15	-97.93333	20010821	9999	9999	0	0	0
GHCND:USC00411625	CHALK MOUNTAIN TX US	350.5	32.15	-97.93333	20010822	9999	9999	0	0	0
GHCND:USC00411625	CHALK MOUNTAIN TX US	350.5	32.15	-97.93333	20010823	9999	9999	0	0	0
GHCND:USC00411625	CHALK MOUNTAIN TX US	350.5	32.15	-97.93333	20010824	9999	9999	0	0	0
GHCND:USC00411625	CHALK MOUNTAIN TX US	350.5	32.15	-97.93333	20010825	9999	9999	0	0	0
GHCND:USC00411625	CHALK MOUNTAIN TX US	350.5	32.15	-97.93333	20010826	9999	9999	51	0	0
GHCND:USC00411625	CHALK MOUNTAIN TX US	350.5	32.15	-97.93333	20010827	9999	9999	0	0	0
GHCND:USC00411625	CHALK MOUNTAIN TX US	350.5	32.15	-97.93333	20010828	9999	9999	173	0	0
GHCND:USC00411625	CHALK MOUNTAIN TX US	350.5	32.15	-97.93333	20010829	9999	9999	0	0	0
GHCND:USC00411625	CHALK MOUNTAIN TX US	350.5	32.15	-97.93333	20010830	9999	9999	0	0	0
GHCND:USC00411625	CHALK MOUNTAIN TX US	350.5	32.15	-97.93333	20010831	9999	9999	470	0	0
GHCND:USC00411625	CHALK MOUNTAIN TX US	350.5	32.15	-97.93333	20010901	9999	9999	64	0	0
GHCND:USC00411625	CHALK MOUNTAIN TX US	350.5	32.15	-97.93333	20010902	9999	9999	0	0	0
GHCND:USC00411625	CHALK MOUNTAIN TX US	350.5	32.15	-97.93333	20010903	9999	9999	173	0	0
GHCND:USC00411625	CHALK MOUNTAIN TX US	350.5	32.15	-97.93333	20010904	9999	9999	20	0	0
GHCND:USC00411625	CHALK MOUNTAIN TX US	350.5	32.15	-97.93333	20010905	9999	9999	86	0	0
GHCND:USC00411625	CHALK MOUNTAIN TX US	350.5	32.15	-97.93333	20010906	9999	9999	0	0	0
GHCND:USC00411625	CHALK MOUNTAIN TX US	350.5	32.15	-97.93333	20010907	9999	9999	0	0	0
GHCND:USC00411625	CHALK MOUNTAIN TX US	350.5	32.15	-97.93333	20010908	9999	9999	0	0	0
GHCND:USC00411625	CHALK MOUNTAIN TX US	350.5	32.15	-97.93333	20010909	9999	9999	104	0	0
GHCND:USC00411625	CHALK MOUNTAIN TX US	350.5	32.15	-97.93333	20010910	9999	9999	0	0	0
GHCND:USC00411625	CHALK MOUNTAIN TX US	350.5	32.15	-97.93333	20010911	9999	9999	0	0	0
GHCND:USC00411625	CHALK MOUNTAIN TX US	350.5	32.15	-97.93333	20010912	9999	9999	0	0	0
GHCND:USC00411625	CHALK MOUNTAIN TX US	350.5	32.15	-97.93333	20010913	9999	9999	0	0	0
GHCND:USC00411625	CHALK MOUNTAIN TX US	350.5	32.15	-97.93333	20010914	9999	9999	0	0	0
GHCND:USC00411625	CHALK MOUNTAIN TX US	350.5	32.15	-97.93333	20010915	9999	9999	0	0	0
GHCND:USC00411625	CHALK MOUNTAIN TX US	350.5	32.15	-97.93333	20010916	9999	9999	0	0	0
GHCND:USC00411625	CHALK MOUNTAIN TX US	350.5	32.15	-97.93333	20010917	9999	9999	0	0	0
GHCND:USC00411625	CHALK MOUNTAIN TX US	350.5	32.15	-97.93333	20010918	9999	9999	0	0	0
GHCND:USC00411625	CHALK MOUNTAIN TX US	350.5	32.15	-97.93333	20010919	9999	9999	0	0	0
GHCND:USC00411625	CHALK MOUNTAIN TX US	350.5	32.15	-97.93333	20010920	9999	9999	0	0	0
GHCND:USC00411625	CHALK MOUNTAIN TX US	350.5	32.15	-97.93333	20010921	9999	9999	89	0	0
GHCND:USC00411625	CHALK MOUNTAIN TX US	350.5	32.15	-97.93333	20010922	9999	9999	0	0	0
GHCND:USC00411625	CHALK MOUNTAIN TX US	350.5	32.15	-97.93333	20010923	9999	9999	13	0	0
GHCND:USC00411625	CHALK MOUNTAIN TX US	350.5	32.15	-97.93333	20010924	9999	9999	0	0	0
GHCND:USC00411625	CHALK MOUNTAIN TX US	350.5	32.15	-97.93333	20010925	9999	9999	0	0	0





STATION	STATION_NAME	ELEVATION	LATITUDE	LONGITUDE	DATE	DAPR	MDPR	PRCP	SNOW	SNWD
GHCND:USC00411625	CHALK MOUNTAIN TX US	350.5	32.15	-97.93333	20011107	9999	9999	0	0	0
GHCND:USC00411625	CHALK MOUNTAIN TX US	350.5	32.15	-97.93333	20011108	9999	9999	0	0	0
GHCND:USC00411625	CHALK MOUNTAIN TX US	350.5	32.15	-97.93333	20011109	9999	9999	0	0	0
GHCND:USC00411625	CHALK MOUNTAIN TX US	350.5	32.15	-97.93333	20011110	9999	9999	0	0	0
GHCND:USC00411625	CHALK MOUNTAIN TX US	350.5	32.15	-97.93333	20011111	9999	9999	335	0	0
GHCND:USC00411625	CHALK MOUNTAIN TX US	350.5	32.15	-97.93333	20011112	9999	9999	0	0	0
GHCND:USC00411625	CHALK MOUNTAIN TX US	350.5	32.15	-97.93333	20011113	9999	9999	0	0	0
GHCND:USC00411625	CHALK MOUNTAIN TX US	350.5	32.15	-97.93333	20011114	9999	9999	0	0	0
GHCND:USC00411625	CHALK MOUNTAIN TX US	350.5	32.15	-97.93333	20011115	9999	9999	612	0	0
GHCND:USC00411625	CHALK MOUNTAIN TX US	350.5	32.15	-97.93333	20011116	9999	9999	0	0	0
GHCND:USC00411625	CHALK MOUNTAIN TX US	350.5	32.15	-97.93333	20011117	9999	9999	43	0	0
GHCND:USC00411625	CHALK MOUNTAIN TX US	350.5	32.15	-97.93333	20011118	9999	9999	0	0	0
GHCND:USC00411625	CHALK MOUNTAIN TX US	350.5	32.15	-97.93333	20011119	9999	9999	0	0	0
GHCND:USC00411625	CHALK MOUNTAIN TX US	350.5	32.15	-97.93333	20011120	9999	9999	0	0	0
GHCND:USC00411625	CHALK MOUNTAIN TX US	350.5	32.15	-97.93333	20011121	9999	9999	0	0	0
GHCND:USC00411625	CHALK MOUNTAIN TX US	350.5	32.15	-97.93333	20011122	9999	9999	0	0	0
GHCND:USC00411625	CHALK MOUNTAIN TX US	350.5	32.15	-97.93333	20011123	9999	9999	0	0	0
GHCND:USC00411625	CHALK MOUNTAIN TX US	350.5	32.15	-97.93333	20011124	9999	9999	0	0	0
GHCND:USC00411625	CHALK MOUNTAIN TX US	350.5	32.15	-97.93333	20011125	9999	9999	0	0	0
GHCND:USC00411625	CHALK MOUNTAIN TX US	350.5	32.15	-97.93333	20011126	9999	9999	0	0	0
GHCND:USC00411625	CHALK MOUNTAIN TX US	350.5	32.15	-97.93333	20011127	9999	9999	0	0	0
GHCND:USC00411625	CHALK MOUNTAIN TX US	350.5	32.15	-97.93333	20011128	9999	9999	0	0	0
GHCND:USC00411625	CHALK MOUNTAIN TX US	350.5	32.15	-97.93333	20011129	9999	9999	89	0	0
GHCND:USC00411625	CHALK MOUNTAIN TX US	350.5	32.15	-97.93333	20011130	9999	9999	0	0	0
GHCND:USC00411625	CHALK MOUNTAIN TX US	350.5	32.15	-97.93333	20011201	9999	9999	0	0	0
GHCND:USC00411625	CHALK MOUNTAIN TX US	350.5	32.15	-97.93333	20011202	9999	9999	0	0	0
GHCND:USC00411625	CHALK MOUNTAIN TX US	350.5	32.15	-97.93333	20011203	9999	9999	0	0	0
GHCND:USC00411625	CHALK MOUNTAIN TX US	350.5	32.15	-97.93333	20011204	9999	9999	0	0	0
GHCND:USC00411625	CHALK MOUNTAIN TX US	350.5	32.15	-97.93333	20011205	9999	9999	0	0	0
GHCND:USC00411625	CHALK MOUNTAIN TX US	350.5	32.15	-97.93333	20011206	9999	9999	81	0	0
GHCND:USC00411625	CHALK MOUNTAIN TX US	350.5	32.15	-97.93333	20011207	9999	9999	0	0	0
GHCND:USC00411625	CHALK MOUNTAIN TX US	350.5	32.15	-97.93333	20011208	9999	9999	0	0	0
GHCND:USC00411625	CHALK MOUNTAIN TX US	350.5	32.15	-97.93333	20011209	9999	9999	0	0	0
GHCND:USC00411625	CHALK MOUNTAIN TX US	350.5	32.15	-97.93333	20011210	9999	9999	0	0	0
GHCND:USC00411625	CHALK MOUNTAIN TX US	350.5	32.15	-97.93333	20011211	9999	9999	0	0	0
GHCND:USC00411625	CHALK MOUNTAIN TX US	350.5	32.15	-97.93333	20011212	9999	9999	53	0	0
GHCND:USC00411625	CHALK MOUNTAIN TX US	350.5	32.15	-97.93333	20011213	9999	9999	64	0	0
GHCND:USC00411625	CHALK MOUNTAIN TX US	350.5	32.15	-97.93333	20011214	9999	9999	0	0	0
GHCND:USC00411625	CHALK MOUNTAIN TX US	350.5	32.15	-97.93333	20011215	9999	9999	183	0	0
GHCND:USC00411625	CHALK MOUNTAIN TX US	350.5	32.15	-97.93333	20011216	9999	9999	132	0	0
GHCND:USC00411625	CHALK MOUNTAIN TX US	350.5	32.15	-97.93333	20011217	9999	9999	0	0	0
GHCND:USC00411625	CHALK MOUNTAIN TX US	350.5	32.15	-97.93333	20011218	9999	9999	0	0	0







STATION	STATION_NAME	ELEVATION	LATITUDE	LONGITUDE	DATE	DAPR	MDPR	PRCP	SNOW	SNWD
GHCND:USC00411625	CHALK MOUNTAIN TX US	350.5	32.15	-97.93333	20020424	9999	9999	284	0	0
GHCND:USC00411625	CHALK MOUNTAIN TX US	350.5	32.15	-97.93333	20020425	9999	9999	0	0	0
GHCND:USC00411625	CHALK MOUNTAIN TX US	350.5	32.15	-97.93333	20020426	9999	9999	30	0	0
GHCND:USC00411625	CHALK MOUNTAIN TX US	350.5	32.15	-97.93333	20020427	9999	9999	0	0	0
GHCND:USC00411625	CHALK MOUNTAIN TX US	350.5	32.15	-97.93333	20020428	9999	9999	0	0	0
GHCND:USC00411625	CHALK MOUNTAIN TX US	350.5	32.15	-97.93333	20020429	9999	9999	0	0	0
GHCND:USC00411625	CHALK MOUNTAIN TX US	350.5	32.15	-97.93333	20020430	9999	9999	0	0	0
GHCND:USC00411625	CHALK MOUNTAIN TX US	350.5	32.15	-97.93333	20020501	9999	9999	0	0	0
GHCND:USC00411625	CHALK MOUNTAIN TX US	350.5	32.15	-97.93333	20020502	9999	9999	0	0	0
GHCND:USC00411625	CHALK MOUNTAIN TX US	350.5	32.15	-97.93333	20020503	9999	9999	559	0	0
GHCND:USC00411625	CHALK MOUNTAIN TX US	350.5	32.15	-97.93333	20020504	9999	9999	0	0	0
GHCND:USC00411625	CHALK MOUNTAIN TX US	350.5	32.15	-97.93333	20020505	9999	9999	30	0	0
GHCND:USC00411625	CHALK MOUNTAIN TX US	350.5	32.15	-97.93333	20020506	9999	9999	0	0	0
GHCND:USC00411625	CHALK MOUNTAIN TX US	350.5	32.15	-97.93333	20020507	9999	9999	0	0	0
GHCND:USC00411625	CHALK MOUNTAIN TX US	350.5	32.15	-97.93333	20020508	9999	9999	0	0	0
GHCND:USC00411625	CHALK MOUNTAIN TX US	350.5	32.15	-97.93333	20020509	9999	9999	277	0	0
GHCND:USC00411625	CHALK MOUNTAIN TX US	350.5	32.15	-97.93333	20020510	9999	9999	0	0	0
GHCND:USC00411625	CHALK MOUNTAIN TX US	350.5	32.15	-97.93333	20020511	9999	9999	0	0	0
GHCND:USC00411625	CHALK MOUNTAIN TX US	350.5	32.15	-97.93333	20020512	9999	9999	117	0	0
GHCND:USC00411625	CHALK MOUNTAIN TX US	350.5	32.15	-97.93333	20020513	9999	9999	0	0	0
GHCND:USC00411625	CHALK MOUNTAIN TX US	350.5	32.15	-97.93333	20020514	9999	9999	0	0	0
GHCND:USC00411625	CHALK MOUNTAIN TX US	350.5	32.15	-97.93333	20020515	9999	9999	0	0	0
GHCND:USC00411625	CHALK MOUNTAIN TX US	350.5	32.15	-97.93333	20020516	9999	9999	0	0	0
GHCND:USC00411625	CHALK MOUNTAIN TX US	350.5	32.15	-97.93333	20020517	9999	9999	0	0	0
GHCND:USC00411625	CHALK MOUNTAIN TX US	350.5	32.15	-97.93333	20020518	9999	9999	0	0	0
GHCND:USC00411625	CHALK MOUNTAIN TX US	350.5	32.15	-97.93333	20020519	9999	9999	0	0	0
GHCND:USC00411625	CHALK MOUNTAIN TX US	350.5	32.15	-97.93333	20020520	9999	9999	0	0	0
GHCND:USC00411625	CHALK MOUNTAIN TX US	350.5	32.15	-97.93333	20020521	9999	9999	0	0	0
GHCND:USC00411625	CHALK MOUNTAIN TX US	350.5	32.15	-97.93333	20020522	9999	9999	0	0	0
GHCND:USC00411625	CHALK MOUNTAIN TX US	350.5	32.15	-97.93333	20020523	9999	9999	0	0	0
GHCND:USC00411625	CHALK MOUNTAIN TX US	350.5	32.15	-97.93333	20020524	9999	9999	0	0	0
GHCND:USC00411625	CHALK MOUNTAIN TX US	350.5	32.15	-97.93333	20020525	9999	9999	249	0	0
GHCND:USC00411625	CHALK MOUNTAIN TX US	350.5	32.15	-97.93333	20020526	9999	9999	0	0	0
GHCND:USC00411625	CHALK MOUNTAIN TX US	350.5	32.15	-97.93333	20020527	9999	9999	318	0	0
GHCND:USC00411625	CHALK MOUNTAIN TX US	350.5	32.15	-97.93333	20020528	9999	9999	46	0	0
GHCND:USC00411625	CHALK MOUNTAIN TX US	350.5	32.15	-97.93333	20020529	9999	9999	203	0	0
GHCND:USC00411625	CHALK MOUNTAIN TX US	350.5	32.15	-97.93333	20020530	9999	9999	0	0	0
GHCND:USC00411625	CHALK MOUNTAIN TX US	350.5	32.15	-97.93333	20020531	9999	9999	0	0	0
GHCND:USC00411625	CHALK MOUNTAIN TX US	350.5	32.15	-97.93333	20020601	9999	9999	0	0	0
GHCND:USC00411625	CHALK MOUNTAIN TX US	350.5	32.15	-97.93333	20020602	9999	9999	0	0	0
GHCND:USC00411625	CHALK MOUNTAIN TX US	350.5	32.15	-97.93333	20020603	9999	9999	0	0	0
GHCND:USC00411625	CHALK MOUNTAIN TX US	350.5	32.15	-97.93333	20020604	9999	9999	0	0	0

STATION	STATION_NAME	ELEVATION	LATITUDE	LONGITUDE	DATE	DAPR	MDPR	PRCP	SNOW	SNWD
GHCND:USC00411625	CHALK MOUNTAIN TX US	350.5	32.15	-97.93333	20020605	9999	9999	89	0	0
GHCND:USC00411625	CHALK MOUNTAIN TX US	350.5	32.15	-97.93333	20020606	9999	9999	0	0	0
GHCND:USC00411625	CHALK MOUNTAIN TX US	350.5	32.15	-97.93333	20020607	9999	9999	0	0	0
GHCND:USC00411625	CHALK MOUNTAIN TX US	350.5	32.15	-97.93333	20020608	9999	9999	0	0	0
GHCND:USC00411625	CHALK MOUNTAIN TX US	350.5	32.15	-97.93333	20020609	9999	9999	0	0	0
GHCND:USC00411625	CHALK MOUNTAIN TX US	350.5	32.15	-97.93333	20020610	9999	9999	0	0	0
GHCND:USC00411625	CHALK MOUNTAIN TX US	350.5	32.15	-97.93333	20020611	9999	9999	0	0	0
GHCND:USC00411625	CHALK MOUNTAIN TX US	350.5	32.15	-97.93333	20020612	9999	9999	0	0	0
GHCND:USC00411625	CHALK MOUNTAIN TX US	350.5	32.15	-97.93333	20020613	9999	9999	56	0	0
GHCND:USC00411625	CHALK MOUNTAIN TX US	350.5	32.15	-97.93333	20020614	9999	9999	0	0	0
GHCND:USC00411625	CHALK MOUNTAIN TX US	350.5	32.15	-97.93333	20020615	9999	9999	254	0	0
GHCND:USC00411625	CHALK MOUNTAIN TX US	350.5	32.15	-97.93333	20020616	9999	9999	0	0	0
GHCND:USC00411625	CHALK MOUNTAIN TX US	350.5	32.15	-97.93333	20020617	9999	9999	0	0	0
GHCND:USC00411625	CHALK MOUNTAIN TX US	350.5	32.15	-97.93333	20020618	9999	9999	0	0	0
GHCND:USC00411625	CHALK MOUNTAIN TX US	350.5	32.15	-97.93333	20020619	9999	9999	0	0	0
GHCND:USC00411625	CHALK MOUNTAIN TX US	350.5	32.15	-97.93333	20020620	9999	9999	0	0	0
GHCND:USC00411625	CHALK MOUNTAIN TX US	350.5	32.15	-97.93333	20020621	9999	9999	0	0	0
GHCND:USC00411625	CHALK MOUNTAIN TX US	350.5	32.15	-97.93333	20020622	9999	9999	0	0	0
GHCND:USC00411625	CHALK MOUNTAIN TX US	350.5	32.15	-97.93333	20020623	9999	9999	0	0	0
GHCND:USC00411625	CHALK MOUNTAIN TX US	350.5	32.15	-97.93333	20020624	9999	9999	0	0	0
GHCND:USC00411625	CHALK MOUNTAIN TX US	350.5	32.15	-97.93333	20020625	9999	9999	0	0	0
GHCND:USC00411625	CHALK MOUNTAIN TX US	350.5	32.15	-97.93333	20020626	9999	9999	0	0	0
GHCND:USC00411625	CHALK MOUNTAIN TX US	350.5	32.15	-97.93333	20020627	9999	9999	0	0	0
GHCND:USC00411625	CHALK MOUNTAIN TX US	350.5	32.15	-97.93333	20020628	9999	9999	0	0	0
GHCND:USC00411625	CHALK MOUNTAIN TX US	350.5	32.15	-97.93333	20020629	9999	9999	0	0	0
GHCND:USC00411625	CHALK MOUNTAIN TX US	350.5	32.15	-97.93333	20020630	9999	9999	516	0	0
GHCND:USC00411625	CHALK MOUNTAIN TX US	350.5	32.15	-97.93333	20020701	9999	9999	0	0	0
GHCND:USC00411625	CHALK MOUNTAIN TX US	350.5	32.15	-97.93333	20020702	9999	9999	213	0	0
GHCND:USC00411625	CHALK MOUNTAIN TX US	350.5	32.15	-97.93333	20020703	9999	9999	41	0	0
GHCND:USC00411625	CHALK MOUNTAIN TX US	350.5	32.15	-97.93333	20020704	9999	9999	64	0	0
GHCND:USC00411625	CHALK MOUNTAIN TX US	350.5	32.15	-97.93333	20020705	9999	9999	264	0	0
GHCND:USC00411625	CHALK MOUNTAIN TX US	350.5	32.15	-97.93333	20020706	9999	9999	0	0	0
GHCND:USC00411625	CHALK MOUNTAIN TX US	350.5	32.15	-97.93333	20020707	9999	9999	0	0	0
GHCND:USC00411625	CHALK MOUNTAIN TX US	350.5	32.15	-97.93333	20020708	9999	9999	0	0	0
GHCND:USC00411625	CHALK MOUNTAIN TX US	350.5	32.15	-97.93333	20020709	9999	9999	0	0	0
GHCND:USC00411625	CHALK MOUNTAIN TX US	350.5	32.15	-97.93333	20020710	9999	9999	0	0	0
GHCND:USC00411625	CHALK MOUNTAIN TX US	350.5	32.15	-97.93333	20020711	9999	9999	0	0	0
GHCND:USC00411625	CHALK MOUNTAIN TX US	350.5	32.15	-97.93333	20020712	9999	9999	0	0	0
GHCND:USC00411625	CHALK MOUNTAIN TX US	350.5	32.15	-97.93333	20020713	9999	9999	0	0	0
GHCND:USC00411625	CHALK MOUNTAIN TX US	350.5	32.15	-97.93333	20020714	9999	9999	0	0	0
GHCND:USC00411625	CHALK MOUNTAIN TX US	350.5	32.15	-97.93333	20020715	9999	9999	0	0	0
GHCND:USC00411625	CHALK MOUNTAIN TX US	350.5	32.15	-97.93333	20020716	9999	9999	102	0	0







STATION	STATION_NAME	ELEVATION	LATITUDE	LONGITUDE	DATE	DAPR	MDPR	PRCP	SNOW	SNWD
GHCND:USC00411625	CHALK MOUNTAIN TX US	350.5	32.15	-97.93333	20021009	9999	9999	282	0	0
GHCND:USC00411625	CHALK MOUNTAIN TX US	350.5	32.15	-97.93333	20021010	9999	9999	33	0	0
GHCND:USC00411625	CHALK MOUNTAIN TX US	350.5	32.15	-97.93333	20021011	9999	9999	0	0	0
GHCND:USC00411625	CHALK MOUNTAIN TX US	350.5	32.15	-97.93333	20021012	9999	9999	0	0	0
GHCND:USC00411625	CHALK MOUNTAIN TX US	350.5	32.15	-97.93333	20021013	9999	9999	0	0	0
GHCND:USC00411625	CHALK MOUNTAIN TX US	350.5	32.15	-97.93333	20021014	9999	9999	0	0	0
GHCND:USC00411625	CHALK MOUNTAIN TX US	350.5	32.15	-97.93333	20021015	9999	9999	0	0	0
GHCND:USC00411625	CHALK MOUNTAIN TX US	350.5	32.15	-97.93333	20021016	9999	9999	0	0	0
GHCND:USC00411625	CHALK MOUNTAIN TX US	350.5	32.15	-97.93333	20021017	9999	9999	0	0	0
GHCND:USC00411625	CHALK MOUNTAIN TX US	350.5	32.15	-97.93333	20021018	9999	9999	284	0	0
GHCND:USC00411625	CHALK MOUNTAIN TX US	350.5	32.15	-97.93333	20021019	9999	9999	137	0	0
GHCND:USC00411625	CHALK MOUNTAIN TX US	350.5	32.15	-97.93333	20021020	9999	9999	0	0	0
GHCND:USC00411625	CHALK MOUNTAIN TX US	350.5	32.15	-97.93333	20021021	9999	9999	229	0	0
GHCND:USC00411625	CHALK MOUNTAIN TX US	350.5	32.15	-97.93333	20021022	9999	9999	157	0	0
GHCND:USC00411625	CHALK MOUNTAIN TX US	350.5	32.15	-97.93333	20021023	9999	9999	13	0	0
GHCND:USC00411625	CHALK MOUNTAIN TX US	350.5	32.15	-97.93333	20021024	9999	9999	38	0	0
GHCND:USC00411625	CHALK MOUNTAIN TX US	350.5	32.15	-97.93333	20021025	9999	9999	0	0	0
GHCND:USC00411625	CHALK MOUNTAIN TX US	350.5	32.15	-97.93333	20021026	9999	9999	0	0	0
GHCND:USC00411625	CHALK MOUNTAIN TX US	350.5	32.15	-97.93333	20021027	9999	9999	0	0	0
GHCND:USC00411625	CHALK MOUNTAIN TX US	350.5	32.15	-97.93333	20021028	9999	9999	0	0	0
GHCND:USC00411625	CHALK MOUNTAIN TX US	350.5	32.15	-97.93333	20021029	9999	9999	0	0	0
GHCND:USC00411625	CHALK MOUNTAIN TX US	350.5	32.15	-97.93333	20021030	9999	9999	0	0	0
GHCND:USC00411625	CHALK MOUNTAIN TX US	350.5	32.15	-97.93333	20021031	9999	9999	0	0	0
GHCND:USC00411625	CHALK MOUNTAIN TX US	350.5	32.15	-97.93333	20021101	9999	9999	119	0	0
GHCND:USC00411625	CHALK MOUNTAIN TX US	350.5	32.15	-97.93333	20021102	9999	9999	0	0	0
GHCND:USC00411625	CHALK MOUNTAIN TX US	350.5	32.15	-97.93333	20021103	9999	9999	48	0	0
GHCND:USC00411625	CHALK MOUNTAIN TX US	350.5	32.15	-97.93333	20021104	9999	9999	58	0	0
GHCND:USC00411625	CHALK MOUNTAIN TX US	350.5	32.15	-97.93333	20021105	9999	9999	0	0	0
GHCND:USC00411625	CHALK MOUNTAIN TX US	350.5	32.15	-97.93333	20021106	9999	9999	0	0	0
GHCND:USC00411625	CHALK MOUNTAIN TX US	350.5	32.15	-97.93333	20021107	9999	9999	0	0	0
GHCND:USC00411625	CHALK MOUNTAIN TX US	350.5	32.15	-97.93333	20021108	9999	9999	0	0	0
GHCND:USC00411625	CHALK MOUNTAIN TX US	350.5	32.15	-97.93333	20021109	9999	9999	0	0	0
GHCND:USC00411625	CHALK MOUNTAIN TX US	350.5	32.15	-97.93333	20021110	9999	9999	0	0	0
GHCND:USC00411625	CHALK MOUNTAIN TX US	350.5	32.15	-97.93333	20021111	9999	9999	0	0	0
GHCND:USC00411625	CHALK MOUNTAIN TX US	350.5	32.15	-97.93333	20021112	9999	9999	0	0	0
GHCND:USC00411625	CHALK MOUNTAIN TX US	350.5	32.15	-97.93333	20021113	9999	9999	0	0	0
GHCND:USC00411625	CHALK MOUNTAIN TX US	350.5	32.15	-97.93333	20021114	9999	9999	0	0	0
GHCND:USC00411625	CHALK MOUNTAIN TX US	350.5	32.15	-97.93333	20021115	9999	9999	0	0	0
GHCND:USC00411625	CHALK MOUNTAIN TX US	350.5	32.15	-97.93333	20021116	9999	9999	0	0	0
GHCND:USC00411625	CHALK MOUNTAIN TX US	350.5	32.15	-97.93333	20021117	9999	9999	0	0	0
GHCND:USC00411625	CHALK MOUNTAIN TX US	350.5	32.15	-97.93333	20021118	9999	9999	0	0	0
GHCND:USC00411625	CHALK MOUNTAIN TX US	350.5	32.15	-97.93333	20021119	9999	9999	0	0	0





STATION	STATION_NAME	ELEVATION	LATITUDE	LONGITUDE	DATE	DAPR	MDPR	PRCP	SNOW	SNWD
GHCND:USC00411625	CHALK MOUNTAIN TX US	350.5	32.15	-97.93333	20030212	9999	9999	0	0	0
GHCND:USC00411625	CHALK MOUNTAIN TX US	350.5	32.15	-97.93333	20030213	9999	9999	0	0	0
GHCND:USC00411625	CHALK MOUNTAIN TX US	350.5	32.15	-97.93333	20030214	9999	9999	91	0	0
GHCND:USC00411625	CHALK MOUNTAIN TX US	350.5	32.15	-97.93333	20030215	9999	9999	0	0	0
GHCND:USC00411625	CHALK MOUNTAIN TX US	350.5	32.15	-97.93333	20030216	9999	9999	0	0	0
GHCND:USC00411625	CHALK MOUNTAIN TX US	350.5	32.15	-97.93333	20030217	9999	9999	0	0	0
GHCND:USC00411625	CHALK MOUNTAIN TX US	350.5	32.15	-97.93333	20030218	9999	9999	0	0	0
GHCND:USC00411625	CHALK MOUNTAIN TX US	350.5	32.15	-97.93333	20030219	9999	9999	0	0	0
GHCND:USC00411625	CHALK MOUNTAIN TX US	350.5	32.15	-97.93333	20030220	9999	9999	287	0	0
GHCND:USC00411625	CHALK MOUNTAIN TX US	350.5	32.15	-97.93333	20030221	9999	9999	292	0	0
GHCND:USC00411625	CHALK MOUNTAIN TX US	350.5	32.15	-97.93333	20030222	9999	9999	0	0	0
GHCND:USC00411625	CHALK MOUNTAIN TX US	350.5	32.15	-97.93333	20030223	9999	9999	0	0	0
GHCND:USC00411625	CHALK MOUNTAIN TX US	350.5	32.15	-97.93333	20030224	9999	9999	89	0	0
GHCND:USC00411625	CHALK MOUNTAIN TX US	350.5	32.15	-97.93333	20030225	9999	9999	0	0	0
GHCND:USC00411625	CHALK MOUNTAIN TX US	350.5	32.15	-97.93333	20030226	9999	9999	0	0	0
GHCND:USC00411625	CHALK MOUNTAIN TX US	350.5	32.15	-97.93333	20030227	9999	9999	0	0	0
GHCND:USC00411625	CHALK MOUNTAIN TX US	350.5	32.15	-97.93333	20030228	9999	9999	0	0	0
GHCND:USC00411625	CHALK MOUNTAIN TX US	350.5	32.15	-97.93333	20030301	9999	9999	0	0	0
GHCND:USC00411625	CHALK MOUNTAIN TX US	350.5	32.15	-97.93333	20030302	9999	9999	0	0	0
GHCND:USC00411625	CHALK MOUNTAIN TX US	350.5	32.15	-97.93333	20030303	9999	9999	71	0	0
GHCND:USC00411625	CHALK MOUNTAIN TX US	350.5	32.15	-97.93333	20030304	9999	9999	0	0	0
GHCND:USC00411625	CHALK MOUNTAIN TX US	350.5	32.15	-97.93333	20030305	9999	9999	0	0	0
GHCND:USC00411625	CHALK MOUNTAIN TX US	350.5	32.15	-97.93333	20030306	9999	9999	0	0	0
GHCND:USC00411625	CHALK MOUNTAIN TX US	350.5	32.15	-97.93333	20030307	9999	9999	0	0	0
GHCND:USC00411625	CHALK MOUNTAIN TX US	350.5	32.15	-97.93333	20030308	9999	9999	0	0	0
GHCND:USC00411625	CHALK MOUNTAIN TX US	350.5	32.15	-97.93333	20030309	9999	9999	0	0	0
GHCND:USC00411625	CHALK MOUNTAIN TX US	350.5	32.15	-97.93333	20030310	9999	9999	0	0	0
GHCND:USC00411625	CHALK MOUNTAIN TX US	350.5	32.15	-97.93333	20030311	9999	9999	0	0	0
GHCND:USC00411625	CHALK MOUNTAIN TX US	350.5	32.15	-97.93333	20030312	9999	9999	0	0	0
GHCND:USC00411625	CHALK MOUNTAIN TX US	350.5	32.15	-97.93333	20030313	9999	9999	0	0	0
GHCND:USC00411625	CHALK MOUNTAIN TX US	350.5	32.15	-97.93333	20030314	9999	9999	0	0	0
GHCND:USC00411625	CHALK MOUNTAIN TX US	350.5	32.15	-97.93333	20030315	9999	9999	0	0	0
GHCND:USC00411625	CHALK MOUNTAIN TX US	350.5	32.15	-97.93333	20030316	9999	9999	0	0	0
GHCND:USC00411625	CHALK MOUNTAIN TX US	350.5	32.15	-97.93333	20030317	9999	9999	0	0	0
GHCND:USC00411625	CHALK MOUNTAIN TX US	350.5	32.15	-97.93333	20030318	9999	9999	229	0	0
GHCND:USC00411625	CHALK MOUNTAIN TX US	350.5	32.15	-97.93333	20030319	9999	9999	0	0	0
GHCND:USC00411625	CHALK MOUNTAIN TX US	350.5	32.15	-97.93333	20030320	9999	9999	0	0	0
GHCND:USC00411625	CHALK MOUNTAIN TX US	350.5	32.15	-97.93333	20030321	9999	9999	0	0	0
GHCND:USC00411625	CHALK MOUNTAIN TX US	350.5	32.15	-97.93333	20030322	9999	9999	117	0	0
GHCND:USC00411625	CHALK MOUNTAIN TX US	350.5	32.15	-97.93333	20030323	9999	9999	0	0	0
GHCND:USC00411625	CHALK MOUNTAIN TX US	350.5	32.15	-97.93333	20030324	9999	9999	0	0	0
GHCND:USC00411625	CHALK MOUNTAIN TX US	350.5	32.15	-97.93333	20030325	9999	9999	0	0	0



STATION	STATION_NAME	ELEVATION	LATITUDE	LONGITUDE	DATE	DAPR	MDPR	PRCP	SNOW	SNWD
GHCND:USC00411625	CHALK MOUNTAIN TX US	350.5	32.15	-97.93333	20030507	9999	9999	0	0	0
GHCND:USC00411625	CHALK MOUNTAIN TX US	350.5	32.15	-97.93333	20030508	9999	9999	0	0	0
GHCND:USC00411625	CHALK MOUNTAIN TX US	350.5	32.15	-97.93333	20030509	9999	9999	0	0	0
GHCND:USC00411625	CHALK MOUNTAIN TX US	350.5	32.15	-97.93333	20030510	9999	9999	0	0	0
GHCND:USC00411625	CHALK MOUNTAIN TX US	350.5	32.15	-97.93333	20030511	9999	9999	0	0	0
GHCND:USC00411625	CHALK MOUNTAIN TX US	350.5	32.15	-97.93333	20030512	9999	9999	0	0	0
GHCND:USC00411625	CHALK MOUNTAIN TX US	350.5	32.15	-97.93333	20030513	9999	9999	0	0	0
GHCND:USC00411625	CHALK MOUNTAIN TX US	350.5	32.15	-97.93333	20030514	9999	9999	0	0	0
GHCND:USC00411625	CHALK MOUNTAIN TX US	350.5	32.15	-97.93333	20030515	9999	9999	0	0	0
GHCND:USC00411625	CHALK MOUNTAIN TX US	350.5	32.15	-97.93333	20030516	9999	9999	5	0	0
GHCND:USC00411625	CHALK MOUNTAIN TX US	350.5	32.15	-97.93333	20030517	9999	9999	0	0	0
GHCND:USC00411625	CHALK MOUNTAIN TX US	350.5	32.15	-97.93333	20030518	9999	9999	0	0	0
GHCND:USC00411625	CHALK MOUNTAIN TX US	350.5	32.15	-97.93333	20030519	9999	9999	0	0	0
GHCND:USC00411625	CHALK MOUNTAIN TX US	350.5	32.15	-97.93333	20030520	9999	9999	211	0	0
GHCND:USC00411625	CHALK MOUNTAIN TX US	350.5	32.15	-97.93333	20030521	9999	9999	196	0	0
GHCND:USC00411625	CHALK MOUNTAIN TX US	350.5	32.15	-97.93333	20030522	9999	9999	0	0	0
GHCND:USC00411625	CHALK MOUNTAIN TX US	350.5	32.15	-97.93333	20030523	9999	9999	0	0	0
GHCND:USC00411625	CHALK MOUNTAIN TX US	350.5	32.15	-97.93333	20030524	9999	9999	191	0	0
GHCND:USC00411625	CHALK MOUNTAIN TX US	350.5	32.15	-97.93333	20030525	9999	9999	0	0	0
GHCND:USC00411625	CHALK MOUNTAIN TX US	350.5	32.15	-97.93333	20030526	9999	9999	25	0	0
GHCND:USC00411625	CHALK MOUNTAIN TX US	350.5	32.15	-97.93333	20030527	9999	9999	0	0	0
GHCND:USC00411625	CHALK MOUNTAIN TX US	350.5	32.15	-97.93333	20030528	9999	9999	0	0	0
GHCND:USC00411625	CHALK MOUNTAIN TX US	350.5	32.15	-97.93333	20030529	9999	9999	0	0	0
GHCND:USC00411625	CHALK MOUNTAIN TX US	350.5	32.15	-97.93333	20030530	9999	9999	0	0	0
GHCND:USC00411625	CHALK MOUNTAIN TX US	350.5	32.15	-97.93333	20030531	9999	9999	0	0	0
GHCND:USC00411625	CHALK MOUNTAIN TX US	350.5	32.15	-97.93333	20030601	9999	9999	0	0	0
GHCND:USC00411625	CHALK MOUNTAIN TX US	350.5	32.15	-97.93333	20030602	9999	9999	0	0	0
GHCND:USC00411625	CHALK MOUNTAIN TX US	350.5	32.15	-97.93333	20030603	9999	9999	0	0	0
GHCND:USC00411625	CHALK MOUNTAIN TX US	350.5	32.15	-97.93333	20030604	9999	9999	89	0	0
GHCND:USC00411625	CHALK MOUNTAIN TX US	350.5	32.15	-97.93333	20030605	9999	9999	211	0	0
GHCND:USC00411625	CHALK MOUNTAIN TX US	350.5	32.15	-97.93333	20030606	9999	9999	183	0	0
GHCND:USC00411625	CHALK MOUNTAIN TX US	350.5	32.15	-97.93333	20030607	9999	9999	0	0	0
GHCND:USC00411625	CHALK MOUNTAIN TX US	350.5	32.15	-97.93333	20030608	9999	9999	127	0	0
GHCND:USC00411625	CHALK MOUNTAIN TX US	350.5	32.15	-97.93333	20030609	9999	9999	0	0	0
GHCND:USC00411625	CHALK MOUNTAIN TX US	350.5	32.15	-97.93333	20030610	9999	9999	0	0	0
GHCND:USC00411625	CHALK MOUNTAIN TX US	350.5	32.15	-97.93333	20030611	9999	9999	310	0	0
GHCND:USC00411625	CHALK MOUNTAIN TX US	350.5	32.15	-97.93333	20030612	9999	9999	13	0	0
GHCND:USC00411625	CHALK MOUNTAIN TX US	350.5	32.15	-97.93333	20030613	9999	9999	132	0	0
GHCND:USC00411625	CHALK MOUNTAIN TX US	350.5	32.15	-97.93333	20030614	9999	9999	0	0	0
GHCND:USC00411625	CHALK MOUNTAIN TX US	350.5	32.15	-97.93333	20030615	9999	9999	160	0	0
GHCND:USC00411625	CHALK MOUNTAIN TX US	350.5	32.15	-97.93333	20030616	9999	9999	0	0	0
GHCND:USC00411625	CHALK MOUNTAIN TX US	350.5	32.15	-97.93333	20030617	9999	9999	0	0	0







STATION	STATION_NAME	ELEVATION	LATITUDE	LONGITUDE	DATE	DAPR	MDPR	PRCP	SNOW	SNWD
GHCND:USC00411625	CHALK MOUNTAIN TX US	350.5	32.15	-97.93333	20030910	9999	9999	0	0	0
GHCND:USC00411625	CHALK MOUNTAIN TX US	350.5	32.15	-97.93333	20030911	9999	9999	366	0	0
GHCND:USC00411625	CHALK MOUNTAIN TX US	350.5	32.15	-97.93333	20030912	9999	9999	56	0	0
GHCND:USC00411625	CHALK MOUNTAIN TX US	350.5	32.15	-97.93333	20030913	9999	9999	0	0	0
GHCND:USC00411625	CHALK MOUNTAIN TX US	350.5	32.15	-97.93333	20030914	9999	9999	69	0	0
GHCND:USC00411625	CHALK MOUNTAIN TX US	350.5	32.15	-97.93333	20030915	9999	9999	0	0	0
GHCND:USC00411625	CHALK MOUNTAIN TX US	350.5	32.15	-97.93333	20030916	9999	9999	0	0	0
GHCND:USC00411625	CHALK MOUNTAIN TX US	350.5	32.15	-97.93333	20030917	9999	9999	0	0	0
GHCND:USC00411625	CHALK MOUNTAIN TX US	350.5	32.15	-97.93333	20030918	9999	9999	483	0	0
GHCND:USC00411625	CHALK MOUNTAIN TX US	350.5	32.15	-97.93333	20030919	9999	9999	0	0	0
GHCND:USC00411625	CHALK MOUNTAIN TX US	350.5	32.15	-97.93333	20030920	9999	9999	0	0	0
GHCND:USC00411625	CHALK MOUNTAIN TX US	350.5	32.15	-97.93333	20030921	9999	9999	0	0	0
GHCND:USC00411625	CHALK MOUNTAIN TX US	350.5	32.15	-97.93333	20030922	9999	9999	0	0	0
GHCND:USC00411625	CHALK MOUNTAIN TX US	350.5	32.15	-97.93333	20030923	9999	9999	0	0	0
GHCND:USC00411625	CHALK MOUNTAIN TX US	350.5	32.15	-97.93333	20030924	9999	9999	0	0	0
GHCND:USC00411625	CHALK MOUNTAIN TX US	350.5	32.15	-97.93333	20030925	9999	9999	0	0	0
GHCND:USC00411625	CHALK MOUNTAIN TX US	350.5	32.15	-97.93333	20030926	9999	9999	0	0	0
GHCND:USC00411625	CHALK MOUNTAIN TX US	350.5	32.15	-97.93333	20030927	9999	9999	0	0	0
GHCND:USC00411625	CHALK MOUNTAIN TX US	350.5	32.15	-97.93333	20030928	9999	9999	0	0	0
GHCND:USC00411625	CHALK MOUNTAIN TX US	350.5	32.15	-97.93333	20030929	9999	9999	0	0	0
GHCND:USC00411625	CHALK MOUNTAIN TX US	350.5	32.15	-97.93333	20030930	9999	9999	0	0	0
GHCND:USC00411625	CHALK MOUNTAIN TX US	350.5	32.15	-97.93333	20031001	9999	9999	0	0	0
GHCND:USC00411625	CHALK MOUNTAIN TX US	350.5	32.15	-97.93333	20031002	9999	9999	0	0	0
GHCND:USC00411625	CHALK MOUNTAIN TX US	350.5	32.15	-97.93333	20031003	9999	9999	0	0	0
GHCND:USC00411625	CHALK MOUNTAIN TX US	350.5	32.15	-97.93333	20031004	9999	9999	0	0	0
GHCND:USC00411625	CHALK MOUNTAIN TX US	350.5	32.15	-97.93333	20031005	9999	9999	0	0	0
GHCND:USC00411625	CHALK MOUNTAIN TX US	350.5	32.15	-97.93333	20031006	9999	9999	0	0	0
GHCND:USC00411625	CHALK MOUNTAIN TX US	350.5	32.15	-97.93333	20031007	9999	9999	0	0	0
GHCND:USC00411625	CHALK MOUNTAIN TX US	350.5	32.15	-97.93333	20031008	9999	9999	0	0	0
GHCND:USC00411625	CHALK MOUNTAIN TX US	350.5	32.15	-97.93333	20031009	9999	9999	521	0	0
GHCND:USC00411625	CHALK MOUNTAIN TX US	350.5	32.15	-97.93333	20031010	9999	9999	0	0	0
GHCND:USC00411625	CHALK MOUNTAIN TX US	350.5	32.15	-97.93333	20031011	9999	9999	91	0	0
GHCND:USC00411625	CHALK MOUNTAIN TX US	350.5	32.15	-97.93333	20031012	9999	9999	0	0	0
GHCND:USC00411625	CHALK MOUNTAIN TX US	350.5	32.15	-97.93333	20031013	9999	9999	0	0	0
GHCND:USC00411625	CHALK MOUNTAIN TX US	350.5	32.15	-97.93333	20031014	9999	9999	0	0	0
GHCND:USC00411625	CHALK MOUNTAIN TX US	350.5	32.15	-97.93333	20031015	9999	9999	0	0	0
GHCND:USC00411625	CHALK MOUNTAIN TX US	350.5	32.15	-97.93333	20031016	9999	9999	0	0	0
GHCND:USC00411625	CHALK MOUNTAIN TX US	350.5	32.15	-97.93333	20031017	9999	9999	0	0	0
GHCND:USC00411625	CHALK MOUNTAIN TX US	350.5	32.15	-97.93333	20031018	9999	9999	0	0	0
GHCND:USC00411625	CHALK MOUNTAIN TX US	350.5	32.15	-97.93333	20031019	9999	9999	0	0	0
GHCND:USC00411625	CHALK MOUNTAIN TX US	350.5	32.15	-97.93333	20031020	9999	9999	0	0	0
GHCND:USC00411625	CHALK MOUNTAIN TX US	350.5	32.15	-97.93333	20031021	9999	9999	0	0	0





STATION	STATION_NAME	ELEVATION	LATITUDE	LONGITUDE	DATE	DAPR	MDPR	PRCP	SNOW	SNWD
GHCND:USC00411625	CHALK MOUNTAIN TX US	350.5	32.15	-97.93333	20040114	9999	9999	0	0	0
GHCND:USC00411625	CHALK MOUNTAIN TX US	350.5	32.15	-97.93333	20040115	9999	9999	61	0	0
GHCND:USC00411625	CHALK MOUNTAIN TX US	350.5	32.15	-97.93333	20040116	9999	9999	290	0	0
GHCND:USC00411625	CHALK MOUNTAIN TX US	350.5	32.15	-97.93333	20040117	9999	9999	9999	0	0
GHCND:USC00411625	CHALK MOUNTAIN TX US	350.5	32.15	-97.93333	20040118	9999	9999	46	0	0
GHCND:USC00411625	CHALK MOUNTAIN TX US	350.5	32.15	-97.93333	20040119	9999	9999	0	0	0
GHCND:USC00411625	CHALK MOUNTAIN TX US	350.5	32.15	-97.93333	20040120	9999	9999	0	0	0
GHCND:USC00411625	CHALK MOUNTAIN TX US	350.5	32.15	-97.93333	20040121	9999	9999	0	0	0
GHCND:USC00411625	CHALK MOUNTAIN TX US	350.5	32.15	-97.93333	20040122	9999	9999	0	0	0
GHCND:USC00411625	CHALK MOUNTAIN TX US	350.5	32.15	-97.93333	20040123	9999	9999	0	0	0
GHCND:USC00411625	CHALK MOUNTAIN TX US	350.5	32.15	-97.93333	20040124	9999	9999	8	0	0
GHCND:USC00411625	CHALK MOUNTAIN TX US	350.5	32.15	-97.93333	20040125	9999	9999	0	0	0
GHCND:USC00411625	CHALK MOUNTAIN TX US	350.5	32.15	-97.93333	20040126	9999	9999	0	0	0
GHCND:USC00411625	CHALK MOUNTAIN TX US	350.5	32.15	-97.93333	20040127	9999	9999	0	0	0
GHCND:USC00411625	CHALK MOUNTAIN TX US	350.5	32.15	-97.93333	20040128	9999	9999	0	0	0
GHCND:USC00411625	CHALK MOUNTAIN TX US	350.5	32.15	-97.93333	20040129	9999	9999	0	0	0
GHCND:USC00411625	CHALK MOUNTAIN TX US	350.5	32.15	-97.93333	20040130	9999	9999	0	0	0
GHCND:USC00411625	CHALK MOUNTAIN TX US	350.5	32.15	-97.93333	20040131	9999	9999	0	0	0
GHCND:USC00411625	CHALK MOUNTAIN TX US	350.5	32.15	-97.93333	20040201	9999	9999	58	0	0
GHCND:USC00411625	CHALK MOUNTAIN TX US	350.5	32.15	-97.93333	20040202	9999	9999	0	0	0
GHCND:USC00411625	CHALK MOUNTAIN TX US	350.5	32.15	-97.93333	20040203	9999	9999	0	0	0
GHCND:USC00411625	CHALK MOUNTAIN TX US	350.5	32.15	-97.93333	20040204	9999	9999	89	0	0
GHCND:USC00411625	CHALK MOUNTAIN TX US	350.5	32.15	-97.93333	20040205	9999	9999	0	0	0
GHCND:USC00411625	CHALK MOUNTAIN TX US	350.5	32.15	-97.93333	20040206	9999	9999	0	0	0
GHCND:USC00411625	CHALK MOUNTAIN TX US	350.5	32.15	-97.93333	20040207	9999	9999	0	0	0
GHCND:USC00411625	CHALK MOUNTAIN TX US	350.5	32.15	-97.93333	20040208	9999	9999	0	0	0
GHCND:USC00411625	CHALK MOUNTAIN TX US	350.5	32.15	-97.93333	20040209	9999	9999	0	0	0
GHCND:USC00411625	CHALK MOUNTAIN TX US	350.5	32.15	-97.93333	20040210	9999	9999	0	0	0
GHCND:USC00411625	CHALK MOUNTAIN TX US	350.5	32.15	-97.93333	20040211	9999	9999	165	0	0
GHCND:USC00411625	CHALK MOUNTAIN TX US	350.5	32.15	-97.93333	20040212	9999	9999	0	0	0
GHCND:USC00411625	CHALK MOUNTAIN TX US	350.5	32.15	-97.93333	20040213	9999	9999	0	0	0
GHCND:USC00411625	CHALK MOUNTAIN TX US	350.5	32.15	-97.93333	20040214	9999	9999	9999	76	9999
GHCND:USC00411625	CHALK MOUNTAIN TX US	350.5	32.15	-97.93333	20040215	9999	9999	0	0	9999
GHCND:USC00411625	CHALK MOUNTAIN TX US	350.5	32.15	-97.93333	20040216	9999	9999	0	0	9999
GHCND:USC00411625	CHALK MOUNTAIN TX US	350.5	32.15	-97.93333	20040217	9999	9999	0	0	0
GHCND:USC00411625	CHALK MOUNTAIN TX US	350.5	32.15	-97.93333	20040218	9999	9999	0	0	0
GHCND:USC00411625	CHALK MOUNTAIN TX US	350.5	32.15	-97.93333	20040219	9999	9999	0	0	0
GHCND:USC00411625	CHALK MOUNTAIN TX US	350.5	32.15	-97.93333	20040220	9999	9999	0	0	0
GHCND:USC00411625	CHALK MOUNTAIN TX US	350.5	32.15	-97.93333	20040221	9999	9999	0	0	0
GHCND:USC00411625	CHALK MOUNTAIN TX US	350.5	32.15	-97.93333	20040222	9999	9999	0	0	0
GHCND:USC00411625	CHALK MOUNTAIN TX US	350.5	32.15	-97.93333	20040223	9999	9999	152	0	0
GHCND:USC00411625	CHALK MOUNTAIN TX US	350.5	32.15	-97.93333	20040224	9999	9999	599	0	0





STATION	STATION_NAME	ELEVATION	LATITUDE	LONGITUDE	DATE	DAPR	MDPR	PRCP	SNOW	SNWD
GHCND:USC00411625	CHALK MOUNTAIN TX US	350.5	32.15	-97.93333	20040519	9999	9999	0	0	0
GHCND:USC00411625	CHALK MOUNTAIN TX US	350.5	32.15	-97.93333	20040520	9999	9999	0	0	0
GHCND:USC00411625	CHALK MOUNTAIN TX US	350.5	32.15	-97.93333	20040521	9999	9999	0	0	0
GHCND:USC00411625	CHALK MOUNTAIN TX US	350.5	32.15	-97.93333	20040522	9999	9999	0	0	0
GHCND:USC00411625	CHALK MOUNTAIN TX US	350.5	32.15	-97.93333	20040523	9999	9999	0	0	0
GHCND:USC00411625	CHALK MOUNTAIN TX US	350.5	32.15	-97.93333	20040524	9999	9999	0	0	0
GHCND:USC00411625	CHALK MOUNTAIN TX US	350.5	32.15	-97.93333	20040525	9999	9999	0	0	0
GHCND:USC00411625	CHALK MOUNTAIN TX US	350.5	32.15	-97.93333	20040526	9999	9999	0	0	0
GHCND:USC00411625	CHALK MOUNTAIN TX US	350.5	32.15	-97.93333	20040527	9999	9999	411	0	0
GHCND:USC00411625	CHALK MOUNTAIN TX US	350.5	32.15	-97.93333	20040528	9999	9999	0	0	0
GHCND:USC00411625	CHALK MOUNTAIN TX US	350.5	32.15	-97.93333	20040529	9999	9999	0	0	0
GHCND:USC00411625	CHALK MOUNTAIN TX US	350.5	32.15	-97.93333	20040530	9999	9999	0	0	0
GHCND:USC00411625	CHALK MOUNTAIN TX US	350.5	32.15	-97.93333	20040531	9999	9999	0	0	0
GHCND:USC00411625	CHALK MOUNTAIN TX US	350.5	32.15	-97.93333	20040601	9999	9999	0	0	0
GHCND:USC00411625	CHALK MOUNTAIN TX US	350.5	32.15	-97.93333	20040602	9999	9999	244	0	0
GHCND:USC00411625	CHALK MOUNTAIN TX US	350.5	32.15	-97.93333	20040603	9999	9999	0	0	0
GHCND:USC00411625	CHALK MOUNTAIN TX US	350.5	32.15	-97.93333	20040604	9999	9999	0	0	0
GHCND:USC00411625	CHALK MOUNTAIN TX US	350.5	32.15	-97.93333	20040605	9999	9999	0	0	0
GHCND:USC00411625	CHALK MOUNTAIN TX US	350.5	32.15	-97.93333	20040606	9999	9999	0	0	0
GHCND:USC00411625	CHALK MOUNTAIN TX US	350.5	32.15	-97.93333	20040607	9999	9999	0	0	0
GHCND:USC00411625	CHALK MOUNTAIN TX US	350.5	32.15	-97.93333	20040608	9999	9999	229	0	0
GHCND:USC00411625	CHALK MOUNTAIN TX US	350.5	32.15	-97.93333	20040609	9999	9999	1016	0	0
GHCND:USC00411625	CHALK MOUNTAIN TX US	350.5	32.15	-97.93333	20040610	9999	9999	0	0	0
GHCND:USC00411625	CHALK MOUNTAIN TX US	350.5	32.15	-97.93333	20040611	9999	9999	0	0	0
GHCND:USC00411625	CHALK MOUNTAIN TX US	350.5	32.15	-97.93333	20040612	9999	9999	0	0	0
GHCND:USC00411625	CHALK MOUNTAIN TX US	350.5	32.15	-97.93333	20040613	9999	9999	0	0	0
GHCND:USC00411625	CHALK MOUNTAIN TX US	350.5	32.15	-97.93333	20040614	9999	9999	0	0	0
GHCND:USC00411625	CHALK MOUNTAIN TX US	350.5	32.15	-97.93333	20040615	9999	9999	114	0	0
GHCND:USC00411625	CHALK MOUNTAIN TX US	350.5	32.15	-97.93333	20040616	9999	9999	0	0	0
GHCND:USC00411625	CHALK MOUNTAIN TX US	350.5	32.15	-97.93333	20040617	9999	9999	0	0	0
GHCND:USC00411625	CHALK MOUNTAIN TX US	350.5	32.15	-97.93333	20040618	9999	9999	0	0	0
GHCND:USC00411625	CHALK MOUNTAIN TX US	350.5	32.15	-97.93333	20040619	9999	9999	0	0	0
GHCND:USC00411625	CHALK MOUNTAIN TX US	350.5	32.15	-97.93333	20040620	9999	9999	0	0	0
GHCND:USC00411625	CHALK MOUNTAIN TX US	350.5	32.15	-97.93333	20040621	9999	9999	0	0	0
GHCND:USC00411625	CHALK MOUNTAIN TX US	350.5	32.15	-97.93333	20040622	9999	9999	0	0	0
GHCND:USC00411625	CHALK MOUNTAIN TX US	350.5	32.15	-97.93333	20040623	9999	9999	0	0	0
GHCND:USC00411625	CHALK MOUNTAIN TX US	350.5	32.15	-97.93333	20040624	9999	9999	0	0	0
GHCND:USC00411625	CHALK MOUNTAIN TX US	350.5	32.15	-97.93333	20040625	9999	9999	378	0	0
GHCND:USC00411625	CHALK MOUNTAIN TX US	350.5	32.15	-97.93333	20040626	9999	9999	0	0	0
GHCND:USC00411625	CHALK MOUNTAIN TX US	350.5	32.15	-97.93333	20040627	9999	9999	183	0	0
GHCND:USC00411625	CHALK MOUNTAIN TX US	350.5	32.15	-97.93333	20040628	9999	9999	112	0	0
GHCND:USC00411625	CHALK MOUNTAIN TX US	350.5	32.15	-97.93333	20040629	9999	9999	147	0	0







STATION	STATION_NAME	ELEVATION	LATITUDE	LONGITUDE	DATE	DAPR	MDPR	PRCP	SNOW	SNWD
GHCND:USC00411625	CHALK MOUNTAIN TX US	350.5	32.15	-97.93333	20040922	9999	9999	0	0	0
GHCND:USC00411625	CHALK MOUNTAIN TX US	350.5	32.15	-97.93333	20040923	9999	9999	0	0	0
GHCND:USC00411625	CHALK MOUNTAIN TX US	350.5	32.15	-97.93333	20040924	9999	9999	0	0	0
GHCND:USC00411625	CHALK MOUNTAIN TX US	350.5	32.15	-97.93333	20040925	9999	9999	0	0	0
GHCND:USC00411625	CHALK MOUNTAIN TX US	350.5	32.15	-97.93333	20040926	9999	9999	0	0	0
GHCND:USC00411625	CHALK MOUNTAIN TX US	350.5	32.15	-97.93333	20040927	9999	9999	0	0	0
GHCND:USC00411625	CHALK MOUNTAIN TX US	350.5	32.15	-97.93333	20040928	9999	9999	0	0	0
GHCND:USC00411625	CHALK MOUNTAIN TX US	350.5	32.15	-97.93333	20040929	9999	9999	0	0	0
GHCND:USC00411625	CHALK MOUNTAIN TX US	350.5	32.15	-97.93333	20040930	9999	9999	0	0	0
GHCND:USC00411625	CHALK MOUNTAIN TX US	350.5	32.15	-97.93333	20041001	9999	9999	20	0	0
GHCND:USC00411625	CHALK MOUNTAIN TX US	350.5	32.15	-97.93333	20041002	9999	9999	0	0	0
GHCND:USC00411625	CHALK MOUNTAIN TX US	350.5	32.15	-97.93333	20041003	9999	9999	132	0	0
GHCND:USC00411625	CHALK MOUNTAIN TX US	350.5	32.15	-97.93333	20041004	9999	9999	399	0	0
GHCND:USC00411625	CHALK MOUNTAIN TX US	350.5	32.15	-97.93333	20041005	9999	9999	51	0	0
GHCND:USC00411625	CHALK MOUNTAIN TX US	350.5	32.15	-97.93333	20041006	9999	9999	0	0	0
GHCND:USC00411625	CHALK MOUNTAIN TX US	350.5	32.15	-97.93333	20041007	9999	9999	0	0	0
GHCND:USC00411625	CHALK MOUNTAIN TX US	350.5	32.15	-97.93333	20041008	9999	9999	0	0	0
GHCND:USC00411625	CHALK MOUNTAIN TX US	350.5	32.15	-97.93333	20041009	9999	9999	0	0	0
GHCND:USC00411625	CHALK MOUNTAIN TX US	350.5	32.15	-97.93333	20041010	9999	9999	0	0	0
GHCND:USC00411625	CHALK MOUNTAIN TX US	350.5	32.15	-97.93333	20041011	9999	9999	0	0	0
GHCND:USC00411625	CHALK MOUNTAIN TX US	350.5	32.15	-97.93333	20041012	9999	9999	0	0	0
GHCND:USC00411625	CHALK MOUNTAIN TX US	350.5	32.15	-97.93333	20041013	9999	9999	0	0	0
GHCND:USC00411625	CHALK MOUNTAIN TX US	350.5	32.15	-97.93333	20041014	9999	9999	0	0	0
GHCND:USC00411625	CHALK MOUNTAIN TX US	350.5	32.15	-97.93333	20041015	9999	9999	0	0	0
GHCND:USC00411625	CHALK MOUNTAIN TX US	350.5	32.15	-97.93333	20041016	9999	9999	0	0	0
GHCND:USC00411625	CHALK MOUNTAIN TX US	350.5	32.15	-97.93333	20041017	9999	9999	0	0	0
GHCND:USC00411625	CHALK MOUNTAIN TX US	350.5	32.15	-97.93333	20041018	9999	9999	0	0	0
GHCND:USC00411625	CHALK MOUNTAIN TX US	350.5	32.15	-97.93333	20041019	9999	9999	0	0	0
GHCND:USC00411625	CHALK MOUNTAIN TX US	350.5	32.15	-97.93333	20041020	9999	9999	0	0	0
GHCND:USC00411625	CHALK MOUNTAIN TX US	350.5	32.15	-97.93333	20041021	9999	9999	0	0	0
GHCND:USC00411625	CHALK MOUNTAIN TX US	350.5	32.15	-97.93333	20041022	9999	9999	196	0	0
GHCND:USC00411625	CHALK MOUNTAIN TX US	350.5	32.15	-97.93333	20041023	9999	9999	0	0	0
GHCND:USC00411625	CHALK MOUNTAIN TX US	350.5	32.15	-97.93333	20041024	9999	9999	97	0	0
GHCND:USC00411625	CHALK MOUNTAIN TX US	350.5	32.15	-97.93333	20041025	9999	9999	0	0	0
GHCND:USC00411625	CHALK MOUNTAIN TX US	350.5	32.15	-97.93333	20041026	9999	9999	0	0	0
GHCND:USC00411625	CHALK MOUNTAIN TX US	350.5	32.15	-97.93333	20041027	9999	9999	46	0	0
GHCND:USC00411625	CHALK MOUNTAIN TX US	350.5	32.15	-97.93333	20041028	9999	9999	0	0	0
GHCND:USC00411625	CHALK MOUNTAIN TX US	350.5	32.15	-97.93333	20041029	9999	9999	0	0	0
GHCND:USC00411625	CHALK MOUNTAIN TX US	350.5	32.15	-97.93333	20041030	9999	9999	0	0	0
GHCND:USC00411625	CHALK MOUNTAIN TX US	350.5	32.15	-97.93333	20041031	9999	9999	0	0	0
GHCND:USC00411625	CHALK MOUNTAIN TX US	350.5	32.15	-97.93333	20041101	9999	9999	234	0	0
GHCND:USC00411625	CHALK MOUNTAIN TX US	350.5	32.15	-97.93333	20041102	9999	9999	221	0	0





STATION	STATION_NAME	ELEVATION	LATITUDE	LONGITUDE	DATE	DAPR	MDPR	PRCP	SNOW	SNWD
GHCND:USC00411625	CHALK MOUNTAIN TX US	350.5	32.15	-97.93333	20050126	9999	9999	0	0	0
GHCND:USC00411625	CHALK MOUNTAIN TX US	350.5	32.15	-97.93333	20050127	9999	9999	203	0	0
GHCND:USC00411625	CHALK MOUNTAIN TX US	350.5	32.15	-97.93333	20050128	9999	9999	0	0	0
GHCND:USC00411625	CHALK MOUNTAIN TX US	350.5	32.15	-97.93333	20050129	9999	9999	0	0	0
GHCND:USC00411625	CHALK MOUNTAIN TX US	350.5	32.15	-97.93333	20050130	9999	9999	76	0	0
GHCND:USC00411625	CHALK MOUNTAIN TX US	350.5	32.15	-97.93333	20050131	9999	9999	0	0	0
GHCND:USC00411625	CHALK MOUNTAIN TX US	350.5	32.15	-97.93333	20050201	9999	9999	117	0	0
GHCND:USC00411625	CHALK MOUNTAIN TX US	350.5	32.15	-97.93333	20050202	9999	9999	0	0	0
GHCND:USC00411625	CHALK MOUNTAIN TX US	350.5	32.15	-97.93333	20050203	9999	9999	0	0	0
GHCND:USC00411625	CHALK MOUNTAIN TX US	350.5	32.15	-97.93333	20050204	9999	9999	0	0	0
GHCND:USC00411625	CHALK MOUNTAIN TX US	350.5	32.15	-97.93333	20050205	9999	9999	0	0	0
GHCND:USC00411625	CHALK MOUNTAIN TX US	350.5	32.15	-97.93333	20050206	9999	9999	38	0	0
GHCND:USC00411625	CHALK MOUNTAIN TX US	350.5	32.15	-97.93333	20050207	9999	9999	0	0	0
GHCND:USC00411625	CHALK MOUNTAIN TX US	350.5	32.15	-97.93333	20050208	9999	9999	0	0	0
GHCND:USC00411625	CHALK MOUNTAIN TX US	350.5	32.15	-97.93333	20050209	9999	9999	0	0	0
GHCND:USC00411625	CHALK MOUNTAIN TX US	350.5	32.15	-97.93333	20050210	9999	9999	0	0	0
GHCND:USC00411625	CHALK MOUNTAIN TX US	350.5	32.15	-97.93333	20050211	9999	9999	0	0	0
GHCND:USC00411625	CHALK MOUNTAIN TX US	350.5	32.15	-97.93333	20050212	9999	9999	76	0	0
GHCND:USC00411625	CHALK MOUNTAIN TX US	350.5	32.15	-97.93333	20050213	9999	9999	0	0	0
GHCND:USC00411625	CHALK MOUNTAIN TX US	350.5	32.15	-97.93333	20050214	9999	9999	0	0	0
GHCND:USC00411625	CHALK MOUNTAIN TX US	350.5	32.15	-97.93333	20050215	9999	9999	0	0	0
GHCND:USC00411625	CHALK MOUNTAIN TX US	350.5	32.15	-97.93333	20050216	9999	9999	0	0	0
GHCND:USC00411625	CHALK MOUNTAIN TX US	350.5	32.15	-97.93333	20050217	9999	9999	0	0	0
GHCND:USC00411625	CHALK MOUNTAIN TX US	350.5	32.15	-97.93333	20050218	9999	9999	0	0	0
GHCND:USC00411625	CHALK MOUNTAIN TX US	350.5	32.15	-97.93333	20050219	9999	9999	0	0	0
GHCND:USC00411625	CHALK MOUNTAIN TX US	350.5	32.15	-97.93333	20050220	9999	9999	0	0	0
GHCND:USC00411625	CHALK MOUNTAIN TX US	350.5	32.15	-97.93333	20050221	9999	9999	0	0	0
GHCND:USC00411625	CHALK MOUNTAIN TX US	350.5	32.15	-97.93333	20050222	9999	9999	0	0	0
GHCND:USC00411625	CHALK MOUNTAIN TX US	350.5	32.15	-97.93333	20050223	9999	9999	378	0	0
GHCND:USC00411625	CHALK MOUNTAIN TX US	350.5	32.15	-97.93333	20050224	9999	9999	137	0	0
GHCND:USC00411625	CHALK MOUNTAIN TX US	350.5	32.15	-97.93333	20050225	9999	9999	0	0	0
GHCND:USC00411625	CHALK MOUNTAIN TX US	350.5	32.15	-97.93333	20050226	9999	9999	193	0	0
GHCND:USC00411625	CHALK MOUNTAIN TX US	350.5	32.15	-97.93333	20050227	9999	9999	0	0	0
GHCND:USC00411625	CHALK MOUNTAIN TX US	350.5	32.15	-97.93333	20050228	9999	9999	0	0	0
GHCND:USC00411625	CHALK MOUNTAIN TX US	350.5	32.15	-97.93333	20050301	9999	9999	0	0	0
GHCND:USC00411625	CHALK MOUNTAIN TX US	350.5	32.15	-97.93333	20050302	9999	9999	102	0	0
GHCND:USC00411625	CHALK MOUNTAIN TX US	350.5	32.15	-97.93333	20050303	9999	9999	0	0	0
GHCND:USC00411625	CHALK MOUNTAIN TX US	350.5	32.15	-97.93333	20050304	9999	9999	0	0	0
GHCND:USC00411625	CHALK MOUNTAIN TX US	350.5	32.15	-97.93333	20050305	9999	9999	0	0	0
GHCND:USC00411625	CHALK MOUNTAIN TX US	350.5	32.15	-97.93333	20050306	9999	9999	0	0	0
GHCND:USC00411625	CHALK MOUNTAIN TX US	350.5	32.15	-97.93333	20050307	9999	9999	0	0	0
GHCND:USC00411625	CHALK MOUNTAIN TX US	350.5	32.15	-97.93333	20050308	9999	9999	0	0	0

































STATION	STATION_NAME	ELEVATION	LATITUDE	LONGITUDE	DATE	DAPR	MDPR	PRCP	SNOW	SNWD
GHCND:USC00411625	CHALK MOUNTAIN TX US	345.3	32.15583	-97.93667	20061018	9999	9999	0	0	0
GHCND:USC00411625	CHALK MOUNTAIN TX US	345.3	32.15583	-97.93667	20061019	9999	9999	0	0	0
GHCND:USC00411625	CHALK MOUNTAIN TX US	345.3	32.15583	-97.93667	20061020	9999	9999	0	0	0
GHCND:USC00411625	CHALK MOUNTAIN TX US	345.3	32.15583	-97.93667	20061021	9999	9999	0	0	0
GHCND:USC00411625	CHALK MOUNTAIN TX US	345.3	32.15583	-97.93667	20061022	9999	9999	0	0	0
GHCND:USC00411625	CHALK MOUNTAIN TX US	345.3	32.15583	-97.93667	20061023	9999	9999	0	0	0
GHCND:USC00411625	CHALK MOUNTAIN TX US	345.3	32.15583	-97.93667	20061024	9999	9999	114	0	0
GHCND:USC00411625	CHALK MOUNTAIN TX US	345.3	32.15583	-97.93667	20061025	9999	9999	15	0	0
GHCND:USC00411625	CHALK MOUNTAIN TX US	345.3	32.15583	-97.93667	20061026	9999	9999	0	0	0
GHCND:USC00411625	CHALK MOUNTAIN TX US	345.3	32.15583	-97.93667	20061027	9999	9999	0	0	0
GHCND:USC00411625	CHALK MOUNTAIN TX US	345.3	32.15583	-97.93667	20061028	9999	9999	0	0	0
GHCND:USC00411625	CHALK MOUNTAIN TX US	345.3	32.15583	-97.93667	20061029	9999	9999	0	0	0
GHCND:USC00411625	CHALK MOUNTAIN TX US	345.3	32.15583	-97.93667	20061030	9999	9999	0	0	0
GHCND:USC00411625	CHALK MOUNTAIN TX US	345.3	32.15583	-97.93667	20061031	9999	9999	0	0	0
GHCND:USC00411625	CHALK MOUNTAIN TX US	345.3	32.15583	-97.93667	20061101	9999	9999	0	0	0
GHCND:USC00411625	CHALK MOUNTAIN TX US	345.3	32.1561	-97.9369	20061102	9999	9999	0	0	0
GHCND:USC00411625	CHALK MOUNTAIN TX US	345.3	32.1561	-97.9369	20061103	9999	9999	0	0	0
GHCND:USC00411625	CHALK MOUNTAIN TX US	345.3	32.1561	-97.9369	20061104	9999	9999	0	0	0
GHCND:USC00411625	CHALK MOUNTAIN TX US	345.3	32.1561	-97.9369	20061105	9999	9999	0	0	0
GHCND:USC00411625	CHALK MOUNTAIN TX US	345.3	32.1561	-97.9369	20061106	9999	9999	356	0	0
GHCND:USC00411625	CHALK MOUNTAIN TX US	345.3	32.1561	-97.9369	20061107	9999	9999	0	0	0
GHCND:USC00411625	CHALK MOUNTAIN TX US	345.3	32.1561	-97.9369	20061108	9999	9999	0	0	0
GHCND:USC00411625	CHALK MOUNTAIN TX US	345.3	32.1561	-97.9369	20061109	9999	9999	0	0	0
GHCND:USC00411625	CHALK MOUNTAIN TX US	345.3	32.1561	-97.9369	20061110	9999	9999	0	0	0
GHCND:USC00411625	CHALK MOUNTAIN TX US	345.3	32.1561	-97.9369	20061111	9999	9999	0	0	0
GHCND:USC00411625	CHALK MOUNTAIN TX US	345.3	32.1561	-97.9369	20061112	9999	9999	0	0	0
GHCND:USC00411625	CHALK MOUNTAIN TX US	345.3	32.1561	-97.9369	20061113	9999	9999	0	0	0
GHCND:USC00411625	CHALK MOUNTAIN TX US	345.3	32.1561	-97.9369	20061114	9999	9999	0	0	0
GHCND:USC00411625	CHALK MOUNTAIN TX US	345.3	32.1561	-97.9369	20061115	9999	9999	0	0	0
GHCND:USC00411625	CHALK MOUNTAIN TX US	345.3	32.1561	-97.9369	20061116	9999	9999	0	0	0
GHCND:USC00411625	CHALK MOUNTAIN TX US	345.3	32.1561	-97.9369	20061117	9999	9999	0	0	0
GHCND:USC00411625	CHALK MOUNTAIN TX US	345.3	32.1561	-97.9369	20061118	9999	9999	0	0	0
GHCND:USC00411625	CHALK MOUNTAIN TX US	345.3	32.1561	-97.9369	20061119	9999	9999	0	0	0
GHCND:USC00411625	CHALK MOUNTAIN TX US	345.3	32.1561	-97.9369	20061120	9999	9999	0	0	0
GHCND:USC00411625	CHALK MOUNTAIN TX US	345.3	32.1561	-97.9369	20061121	9999	9999	0	0	0
GHCND:USC00411625	CHALK MOUNTAIN TX US	345.3	32.1561	-97.9369	20061122	9999	9999	0	0	0
GHCND:USC00411625	CHALK MOUNTAIN TX US	345.3	32.1561	-97.9369	20061123	9999	9999	0	0	0
GHCND:USC00411625	CHALK MOUNTAIN TX US	345.3	32.1561	-97.9369	20061124	9999	9999	0	0	0
GHCND:USC00411625	CHALK MOUNTAIN TX US	345.3	32.1561	-97.9369	20061125	9999	9999	0	0	0
GHCND:USC00411625	CHALK MOUNTAIN TX US	345.3	32.1561	-97.9369	20061126	9999	9999	0	0	0
GHCND:USC00411625	CHALK MOUNTAIN TX US	345.3	32.1561	-97.9369	20061127	9999	9999	0	0	0
GHCND:USC00411625	CHALK MOUNTAIN TX US	345.3	32.1561	-97.9369	20061128	9999	9999	0	0	0









STATION	STATION_NAME	ELEVATION	LATITUDE	LONGITUDE	DATE	DAPR	MDPR	PRCP	SNOW	SNWD
GHCND:USC00411625	CHALK MOUNTAIN TX US	345.3	32.1561	-97.9369	20070404	9999	9999	0	0	0
GHCND:USC00411625	CHALK MOUNTAIN TX US	345.3	32.1561	-97.9369	20070405	9999	9999	0	0	0
GHCND:USC00411625	CHALK MOUNTAIN TX US	345.3	32.1561	-97.9369	20070406	9999	9999	0	0	0
GHCND:USC00411625	CHALK MOUNTAIN TX US	345.3	32.1561	-97.9369	20070407	9999	9999	64	25	0
GHCND:USC00411625	CHALK MOUNTAIN TX US	345.3	32.1561	-97.9369	20070408	9999	9999	0	0	0
GHCND:USC00411625	CHALK MOUNTAIN TX US	345.3	32.1561	-97.9369	20070409	9999	9999	0	0	0
GHCND:USC00411625	CHALK MOUNTAIN TX US	345.3	32.1561	-97.9369	20070410	9999	9999	0	0	0
GHCND:USC00411625	CHALK MOUNTAIN TX US	345.3	32.1561	-97.9369	20070411	9999	9999	0	0	0
GHCND:USC00411625	CHALK MOUNTAIN TX US	345.3	32.1561	-97.9369	20070412	9999	9999	0	0	0
GHCND:USC00411625	CHALK MOUNTAIN TX US	345.3	32.1561	-97.9369	20070413	9999	9999	89	0	0
GHCND:USC00411625	CHALK MOUNTAIN TX US	345.3	32.1561	-97.9369	20070414	9999	9999	0	0	0
GHCND:USC00411625	CHALK MOUNTAIN TX US	345.3	32.1561	-97.9369	20070415	9999	9999	0	0	0
GHCND:USC00411625	CHALK MOUNTAIN TX US	345.3	32.1561	-97.9369	20070416	9999	9999	0	0	0
GHCND:USC00411625	CHALK MOUNTAIN TX US	345.3	32.1561	-97.9369	20070417	9999	9999	86	0	0
GHCND:USC00411625	CHALK MOUNTAIN TX US	345.3	32.1561	-97.9369	20070418	9999	9999	0	0	0
GHCND:USC00411625	CHALK MOUNTAIN TX US	345.3	32.1561	-97.9369	20070419	9999	9999	0	0	0
GHCND:USC00411625	CHALK MOUNTAIN TX US	345.3	32.1561	-97.9369	20070420	9999	9999	0	0	0
GHCND:USC00411625	CHALK MOUNTAIN TX US	345.3	32.1561	-97.9369	20070421	9999	9999	0	0	0
GHCND:USC00411625	CHALK MOUNTAIN TX US	345.3	32.1561	-97.9369	20070422	9999	9999	0	0	0
GHCND:USC00411625	CHALK MOUNTAIN TX US	345.3	32.1561	-97.9369	20070423	9999	9999	0	0	0
GHCND:USC00411625	CHALK MOUNTAIN TX US	345.3	32.1561	-97.9369	20070424	9999	9999	356	0	0
GHCND:USC00411625	CHALK MOUNTAIN TX US	345.3	32.1561	-97.9369	20070425	9999	9999	0	0	0
GHCND:USC00411625	CHALK MOUNTAIN TX US	345.3	32.1561	-97.9369	20070426	9999	9999	0	0	0
GHCND:USC00411625	CHALK MOUNTAIN TX US	345.3	32.1561	-97.9369	20070427	9999	9999	0	0	0
GHCND:USC00411625	CHALK MOUNTAIN TX US	345.3	32.1561	-97.9369	20070428	9999	9999	0	0	0
GHCND:USC00411625	CHALK MOUNTAIN TX US	345.3	32.1561	-97.9369	20070429	9999	9999	0	0	0
GHCND:USC00411625	CHALK MOUNTAIN TX US	345.3	32.1561	-97.9369	20070430	9999	9999	803	0	0
GHCND:USC00411625	CHALK MOUNTAIN TX US	345.3	32.1561	-97.9369	20070501	9999	9999	917	0	0
GHCND:USC00411625	CHALK MOUNTAIN TX US	345.3	32.1561	-97.9369	20070502	9999	9999	180	0	0
GHCND:USC00411625	CHALK MOUNTAIN TX US	345.3	32.1561	-97.9369	20070503	9999	9999	409	0	0
GHCND:USC00411625	CHALK MOUNTAIN TX US	345.3	32.1561	-97.9369	20070504	9999	9999	0	0	0
GHCND:USC00411625	CHALK MOUNTAIN TX US	345.3	32.1561	-97.9369	20070505	9999	9999	0	0	0
GHCND:USC00411625	CHALK MOUNTAIN TX US	345.3	32.1561	-97.9369	20070506	9999	9999	0	0	0
GHCND:USC00411625	CHALK MOUNTAIN TX US	345.3	32.1561	-97.9369	20070507	9999	9999	0	0	0
GHCND:USC00411625	CHALK MOUNTAIN TX US	345.3	32.1561	-97.9369	20070508	9999	9999	0	0	0
GHCND:USC00411625	CHALK MOUNTAIN TX US	345.3	32.1561	-97.9369	20070509	9999	9999	0	0	0
GHCND:USC00411625	CHALK MOUNTAIN TX US	345.3	32.1561	-97.9369	20070510	9999	9999	152	0	0
GHCND:USC00411625	CHALK MOUNTAIN TX US	345.3	32.1561	-97.9369	20070511	9999	9999	18	0	0
GHCND:USC00411625	CHALK MOUNTAIN TX US	345.3	32.1561	-97.9369	20070512	9999	9999	0	0	0
GHCND:USC00411625	CHALK MOUNTAIN TX US	345.3	32.1561	-97.9369	20070513	9999	9999	351	0	0
GHCND:USC00411625	CHALK MOUNTAIN TX US	345.3	32.1561	-97.9369	20070514	9999	9999	0	0	0
GHCND:USC00411625	CHALK MOUNTAIN TX US	345.3	32.1561	-97.9369	20070515	9999	9999	0	0	0

STATION	STATION_NAME	ELEVATION	LATITUDE	LONGITUDE	DATE	DAPR	MDPR	PRCP	SNOW	SNWD
GHCND:USC00411625	CHALK MOUNTAIN TX US	345.3	32.1561	-97.9369	20070516	9999	9999	0	0	0
GHCND:USC00411625	CHALK MOUNTAIN TX US	345.3	32.1561	-97.9369	20070517	9999	9999	0	0	0
GHCND:USC00411625	CHALK MOUNTAIN TX US	345.3	32.1561	-97.9369	20070518	9999	9999	0	0	0
GHCND:USC00411625	CHALK MOUNTAIN TX US	345.3	32.1561	-97.9369	20070519	9999	9999	0	0	0
GHCND:USC00411625	CHALK MOUNTAIN TX US	345.3	32.1561	-97.9369	20070520	9999	9999	0	0	0
GHCND:USC00411625	CHALK MOUNTAIN TX US	345.3	32.1561	-97.9369	20070521	9999	9999	0	0	0
GHCND:USC00411625	CHALK MOUNTAIN TX US	345.3	32.1561	-97.9369	20070522	9999	9999	0	0	0
GHCND:USC00411625	CHALK MOUNTAIN TX US	345.3	32.1561	-97.9369	20070523	9999	9999	0	0	0
GHCND:USC00411625	CHALK MOUNTAIN TX US	345.3	32.1561	-97.9369	20070524	9999	9999	0	0	0
GHCND:USC00411625	CHALK MOUNTAIN TX US	345.3	32.1561	-97.9369	20070525	9999	9999	193	0	0
GHCND:USC00411625	CHALK MOUNTAIN TX US	345.3	32.1561	-97.9369	20070526	9999	9999	498	0	0
GHCND:USC00411625	CHALK MOUNTAIN TX US	345.3	32.1561	-97.9369	20070527	9999	9999	64	0	0
GHCND:USC00411625	CHALK MOUNTAIN TX US	345.3	32.1561	-97.9369	20070528	9999	9999	0	0	0
GHCND:USC00411625	CHALK MOUNTAIN TX US	345.3	32.1561	-97.9369	20070529	9999	9999	0	0	0
GHCND:USC00411625	CHALK MOUNTAIN TX US	345.3	32.1561	-97.9369	20070530	9999	9999	432	0	0
GHCND:USC00411625	CHALK MOUNTAIN TX US	345.3	32.1561	-97.9369	20070531	9999	9999	25	0	0
GHCND:USC00411625	CHALK MOUNTAIN TX US	345.3	32.1561	-97.9369	20070601	9999	9999	0	0	0
GHCND:USC00411625	CHALK MOUNTAIN TX US	345.3	32.1561	-97.9369	20070602	9999	9999	320	0	0
GHCND:USC00411625	CHALK MOUNTAIN TX US	345.3	32.1561	-97.9369	20070603	9999	9999	117	0	0
GHCND:USC00411625	CHALK MOUNTAIN TX US	345.3	32.1561	-97.9369	20070604	9999	9999	0	0	0
GHCND:USC00411625	CHALK MOUNTAIN TX US	345.3	32.1561	-97.9369	20070605	9999	9999	0	0	0
GHCND:USC00411625	CHALK MOUNTAIN TX US	345.3	32.1561	-97.9369	20070606	9999	9999	0	0	0
GHCND:USC00411625	CHALK MOUNTAIN TX US	345.3	32.1561	-97.9369	20070607	9999	9999	0	0	0
GHCND:USC00411625	CHALK MOUNTAIN TX US	345.3	32.1561	-97.9369	20070608	9999	9999	0	0	0
GHCND:USC00411625	CHALK MOUNTAIN TX US	345.3	32.1561	-97.9369	20070609	9999	9999	0	0	0
GHCND:USC00411625	CHALK MOUNTAIN TX US	345.3	32.1561	-97.9369	20070610	9999	9999	0	0	0
GHCND:USC00411625	CHALK MOUNTAIN TX US	345.3	32.1561	-97.9369	20070611	9999	9999	0	0	0
GHCND:USC00411625	CHALK MOUNTAIN TX US	345.3	32.1561	-97.9369	20070612	9999	9999	0	0	0
GHCND:USC00411625	CHALK MOUNTAIN TX US	345.3	32.1561	-97.9369	20070613	9999	9999	0	0	0
GHCND:USC00411625	CHALK MOUNTAIN TX US	345.3	32.1561	-97.9369	20070614	9999	9999	152	0	0
GHCND:USC00411625	CHALK MOUNTAIN TX US	345.3	32.1561	-97.9369	20070615	9999	9999	0	0	0
GHCND:USC00411625	CHALK MOUNTAIN TX US	345.3	32.1561	-97.9369	20070616	9999	9999	97	0	0
GHCND:USC00411625	CHALK MOUNTAIN TX US	345.3	32.1561	-97.9369	20070617	9999	9999	411	0	0
GHCND:USC00411625	CHALK MOUNTAIN TX US	345.3	32.1561	-97.9369	20070618	9999	9999	0	0	0
GHCND:USC00411625	CHALK MOUNTAIN TX US	345.3	32.1561	-97.9369	20070619	9999	9999	0	0	0
GHCND:USC00411625	CHALK MOUNTAIN TX US	345.3	32.1561	-97.9369	20070620	9999	9999	173	0	0
GHCND:USC00411625	CHALK MOUNTAIN TX US	345.3	32.1561	-97.9369	20070621	9999	9999	0	0	0
GHCND:USC00411625	CHALK MOUNTAIN TX US	345.3	32.1561	-97.9369	20070622	9999	9999	0	0	0
GHCND:USC00411625	CHALK MOUNTAIN TX US	345.3	32.1561	-97.9369	20070623	9999	9999	0	0	0
GHCND:USC00411625	CHALK MOUNTAIN TX US	345.3	32.1561	-97.9369	20070624	9999	9999	0	0	0
GHCND:USC00411625	CHALK MOUNTAIN TX US	345.3	32.1561	-97.9369	20070625	9999	9999	142	0	0
GHCND:USC00411625	CHALK MOUNTAIN TX US	345.3	32.1561	-97.9369	20070626	9999	9999	1257	0	0

STATION	STATION_NAME	ELEVATION	LATITUDE	LONGITUDE	DATE	DAPR	MDPR	PRCP	SNOW	SNWD
GHCND:USC00411625	CHALK MOUNTAIN TX US	345.3	32.1561	-97.9369	20070627	9999	9999	196	0	0
GHCND:USC00411625	CHALK MOUNTAIN TX US	345.3	32.1561	-97.9369	20070628	9999	9999	127	0	0
GHCND:USC00411625	CHALK MOUNTAIN TX US	345.3	32.1561	-97.9369	20070629	9999	9999	216	0	0
GHCND:USC00411625	CHALK MOUNTAIN TX US	345.3	32.1561	-97.9369	20070630	9999	9999	198	0	0
GHCND:USC00411625	CHALK MOUNTAIN TX US	345.3	32.1561	-97.9369	20070701	9999	9999	262	0	0
GHCND:USC00411625	CHALK MOUNTAIN TX US	345.3	32.1561	-97.9369	20070702	9999	9999	284	0	0
GHCND:USC00411625	CHALK MOUNTAIN TX US	345.3	32.1561	-97.9369	20070703	9999	9999	391	0	0
GHCND:USC00411625	CHALK MOUNTAIN TX US	345.3	32.1561	-97.9369	20070704	9999	9999	81	0	0
GHCND:USC00411625	CHALK MOUNTAIN TX US	345.3	32.1561	-97.9369	20070705	9999	9999	107	0	0
GHCND:USC00411625	CHALK MOUNTAIN TX US	345.3	32.1561	-97.9369	20070706	9999	9999	0	0	0
GHCND:USC00411625	CHALK MOUNTAIN TX US	345.3	32.1561	-97.9369	20070707	9999	9999	0	0	0
GHCND:USC00411625	CHALK MOUNTAIN TX US	345.3	32.1561	-97.9369	20070708	9999	9999	348	0	0
GHCND:USC00411625	CHALK MOUNTAIN TX US	345.3	32.1561	-97.9369	20070709	9999	9999	0	0	0
GHCND:USC00411625	CHALK MOUNTAIN TX US	345.3	32.1561	-97.9369	20070710	9999	9999	0	0	0
GHCND:USC00411625	CHALK MOUNTAIN TX US	345.3	32.1561	-97.9369	20070711	9999	9999	0	0	0
GHCND:USC00411625	CHALK MOUNTAIN TX US	345.3	32.1561	-97.9369	20070712	9999	9999	0	0	0
GHCND:USC00411625	CHALK MOUNTAIN TX US	345.3	32.1561	-97.9369	20070713	9999	9999	0	0	0
GHCND:USC00411625	CHALK MOUNTAIN TX US	345.3	32.1561	-97.9369	20070714	9999	9999	0	0	0
GHCND:USC00411625	CHALK MOUNTAIN TX US	345.3	32.1561	-97.9369	20070715	9999	9999	0	0	0
GHCND:USC00411625	CHALK MOUNTAIN TX US	345.3	32.1561	-97.9369	20070716	9999	9999	0	0	0
GHCND:USC00411625	CHALK MOUNTAIN TX US	345.3	32.1561	-97.9369	20070717	9999	9999	0	0	0
GHCND:USC00411625	CHALK MOUNTAIN TX US	345.3	32.1561	-97.9369	20070718	9999	9999	0	0	0
GHCND:USC00411625	CHALK MOUNTAIN TX US	345.3	32.1561	-97.9369	20070719	9999	9999	0	0	0
GHCND:USC00411625	CHALK MOUNTAIN TX US	345.3	32.1561	-97.9369	20070720	9999	9999	30	0	0
GHCND:USC00411625	CHALK MOUNTAIN TX US	345.3	32.1561	-97.9369	20070721	9999	9999	13	0	0
GHCND:USC00411625	CHALK MOUNTAIN TX US	345.3	32.1561	-97.9369	20070722	9999	9999	0	0	0
GHCND:USC00411625	CHALK MOUNTAIN TX US	345.3	32.1561	-97.9369	20070723	9999	9999	279	0	0
GHCND:USC00411625	CHALK MOUNTAIN TX US	345.3	32.1561	-97.9369	20070724	9999	9999	0	0	0
GHCND:USC00411625	CHALK MOUNTAIN TX US	345.3	32.1561	-97.9369	20070725	9999	9999	0	0	0
GHCND:USC00411625	CHALK MOUNTAIN TX US	345.3	32.1561	-97.9369	20070726	9999	9999	18	0	0
GHCND:USC00411625	CHALK MOUNTAIN TX US	345.3	32.1561	-97.9369	20070727	9999	9999	0	0	0
GHCND:USC00411625	CHALK MOUNTAIN TX US	345.3	32.1561	-97.9369	20070728	9999	9999	0	0	0
GHCND:USC00411625	CHALK MOUNTAIN TX US	345.3	32.1561	-97.9369	20070729	9999	9999	0	0	0
GHCND:USC00411625	CHALK MOUNTAIN TX US	345.3	32.1561	-97.9369	20070730	9999	9999	91	0	0
GHCND:USC00411625	CHALK MOUNTAIN TX US	345.3	32.1561	-97.9369	20070731	9999	9999	0	0	0
GHCND:USC00411625	CHALK MOUNTAIN TX US	345.3	32.1561	-97.9369	20070801	9999	9999	0	0	0
GHCND:USC00411625	CHALK MOUNTAIN TX US	345.3	32.1561	-97.9369	20070802	9999	9999	234	0	0
GHCND:USC00411625	CHALK MOUNTAIN TX US	345.3	32.1561	-97.9369	20070803	9999	9999	0	0	0
GHCND:USC00411625	CHALK MOUNTAIN TX US	345.3	32.1561	-97.9369	20070804	9999	9999	0	0	0
GHCND:USC00411625	CHALK MOUNTAIN TX US	345.3	32.1561	-97.9369	20070805	9999	9999	0	0	0
GHCND:USC00411625	CHALK MOUNTAIN TX US	345.3	32.1561	-97.9369	20070806	9999	9999	0	0	0
GHCND:USC00411625	CHALK MOUNTAIN TX US	345.3	32.1561	-97.9369	20070807	9999	9999	0	0	0









































STATION	STATION_NAME	ELEVATION	LATITUDE	LONGITUDE	DATE	DAPR	MDPR	PRCP	SNOW	SNWD
GHCND:USC00411625	CHALK MOUNTAIN TX US	345.3	32.1561	-97.9369	20090902	9999	9999	0	0	0
GHCND:USC00411625	CHALK MOUNTAIN TX US	345.3	32.1561	-97.9369	20090903	9999	9999	0	0	0
GHCND:USC00411625	CHALK MOUNTAIN TX US	345.3	32.1561	-97.9369	20090904	9999	9999	15	0	0
GHCND:USC00411625	CHALK MOUNTAIN TX US	345.3	32.1561	-97.9369	20090905	9999	9999	0	0	0
GHCND:USC00411625	CHALK MOUNTAIN TX US	345.3	32.1561	-97.9369	20090906	9999	9999	0	0	0
GHCND:USC00411625	CHALK MOUNTAIN TX US	345.3	32.1561	-97.9369	20090907	9999	9999	0	0	0
GHCND:USC00411625	CHALK MOUNTAIN TX US	345.3	32.1561	-97.9369	20090908	9999	9999	0	0	0
GHCND:USC00411625	CHALK MOUNTAIN TX US	345.3	32.1561	-97.9369	20090909	9999	9999	0	0	0
GHCND:USC00411625	CHALK MOUNTAIN TX US	345.3	32.1561	-97.9369	20090910	9999	9999	0	0	0
GHCND:USC00411625	CHALK MOUNTAIN TX US	345.3	32.1561	-97.9369	20090911	9999	9999	127	0	0
GHCND:USC00411625	CHALK MOUNTAIN TX US	345.3	32.1561	-97.9369	20090912	9999	9999	533	0	0
GHCND:USC00411625	CHALK MOUNTAIN TX US	345.3	32.1561	-97.9369	20090913	9999	9999	533	0	0
GHCND:USC00411625	CHALK MOUNTAIN TX US	345.3	32.1561	-97.9369	20090914	9999	9999	340	0	0
GHCND:USC00411625	CHALK MOUNTAIN TX US	345.3	32.1561	-97.9369	20090915	9999	9999	8	0	0
GHCND:USC00411625	CHALK MOUNTAIN TX US	345.3	32.1561	-97.9369	20090916	9999	9999	0	0	0
GHCND:USC00411625	CHALK MOUNTAIN TX US	345.3	32.1561	-97.9369	20090917	9999	9999	51	0	0
GHCND:USC00411625	CHALK MOUNTAIN TX US	345.3	32.1561	-97.9369	20090918	9999	9999	0	0	0
GHCND:USC00411625	CHALK MOUNTAIN TX US	345.3	32.1561	-97.9369	20090919	9999	9999	0	0	0
GHCND:USC00411625	CHALK MOUNTAIN TX US	345.3	32.1561	-97.9369	20090920	9999	9999	0	0	0
GHCND:USC00411625	CHALK MOUNTAIN TX US	345.3	32.1561	-97.9369	20090921	9999	9999	282	0	0
GHCND:USC00411625	CHALK MOUNTAIN TX US	345.3	32.1561	-97.9369	20090922	9999	9999	0	0	0
GHCND:USC00411625	CHALK MOUNTAIN TX US	345.3	32.1561	-97.9369	20090923	9999	9999	0	0	0
GHCND:USC00411625	CHALK MOUNTAIN TX US	345.3	32.1561	-97.9369	20090924	9999	9999	0	0	0
GHCND:USC00411625	CHALK MOUNTAIN TX US	345.3	32.1561	-97.9369	20090925	9999	9999	0	0	0
GHCND:USC00411625	CHALK MOUNTAIN TX US	345.3	32.1561	-97.9369	20090926	9999	9999	0	0	0
GHCND:USC00411625	CHALK MOUNTAIN TX US	345.3	32.1561	-97.9369	20090927	9999	9999	0	0	0
GHCND:USC00411625	CHALK MOUNTAIN TX US	345.3	32.1561	-97.9369	20090928	9999	9999	0	0	0
GHCND:USC00411625	CHALK MOUNTAIN TX US	345.3	32.1561	-97.9369	20090929	9999	9999	0	0	0
GHCND:USC00411625	CHALK MOUNTAIN TX US	345.3	32.1561	-97.9369	20090930	9999	9999	0	0	0
GHCND:USC00411625	CHALK MOUNTAIN TX US	345.3	32.1561	-97.9369	20091001	9999	9999	0	0	0
GHCND:USC00411625	CHALK MOUNTAIN TX US	345.3	32.1561	-97.9369	20091002	9999	9999	0	0	0
GHCND:USC00411625	CHALK MOUNTAIN TX US	345.3	32.1561	-97.9369	20091003	9999	9999	201	0	0
GHCND:USC00411625	CHALK MOUNTAIN TX US	345.3	32.1561	-97.9369	20091004	9999	9999	58	0	0
GHCND:USC00411625	CHALK MOUNTAIN TX US	345.3	32.1561	-97.9369	20091005	9999	9999	58	0	0
GHCND:USC00411625	CHALK MOUNTAIN TX US	345.3	32.1561	-97.9369	20091006	9999	9999	0	0	0
GHCND:USC00411625	CHALK MOUNTAIN TX US	345.3	32.1561	-97.9369	20091007	9999	9999	0	0	0
GHCND:USC00411625	CHALK MOUNTAIN TX US	345.3	32.1561	-97.9369	20091008	9999	9999	0	0	0
GHCND:USC00411625	CHALK MOUNTAIN TX US	345.3	32.1561	-97.9369	20091009	9999	9999	254	0	0
GHCND:USC00411625	CHALK MOUNTAIN TX US	345.3	32.1561	-97.9369	20091010	9999	9999	28	0	0
GHCND:USC00411625	CHALK MOUNTAIN TX US	345.3	32.1561	-97.9369	20091011	9999	9999	33	0	0
GHCND:USC00411625	CHALK MOUNTAIN TX US	345.3	32.1561	-97.9369	20091012	9999	9999	51	0	0
GHCND:USC00411625	CHALK MOUNTAIN TX US	345.3	32.1561	-97.9369	20091013	9999	9999	56	0	0

STATION	STATION_NAME	ELEVATION	LATITUDE	LONGITUDE	DATE	DAPR	MDPR	PRCP	SNOW	SNWD
GHCND:USC00411625	CHALK MOUNTAIN TX US	345.3	32.1561	-97.9369	20091014	9999	9999	0	0	0
GHCND:USC00411625	CHALK MOUNTAIN TX US	345.3	32.1561	-97.9369	20091015	9999	9999	0	0	0
GHCND:USC00411625	CHALK MOUNTAIN TX US	345.3	32.1561	-97.9369	20091016	9999	9999	0	0	0
GHCND:USC00411625	CHALK MOUNTAIN TX US	345.3	32.1561	-97.9369	20091017	9999	9999	0	0	0
GHCND:USC00411625	CHALK MOUNTAIN TX US	345.3	32.1561	-97.9369	20091018	9999	9999	0	0	0
GHCND:USC00411625	CHALK MOUNTAIN TX US	345.3	32.1561	-97.9369	20091019	9999	9999	0	0	0
GHCND:USC00411625	CHALK MOUNTAIN TX US	345.3	32.1561	-97.9369	20091020	9999	9999	0	0	0
GHCND:USC00411625	CHALK MOUNTAIN TX US	345.3	32.1561	-97.9369	20091021	9999	9999	236	0	0
GHCND:USC00411625	CHALK MOUNTAIN TX US	345.3	32.1561	-97.9369	20091022	9999	9999	483	0	0
GHCND:USC00411625	CHALK MOUNTAIN TX US	345.3	32.1561	-97.9369	20091023	9999	9999	0	0	0
GHCND:USC00411625	CHALK MOUNTAIN TX US	345.3	32.1561	-97.9369	20091024	9999	9999	0	0	0
GHCND:USC00411625	CHALK MOUNTAIN TX US	345.3	32.1561	-97.9369	20091025	9999	9999	196	0	0
GHCND:USC00411625	CHALK MOUNTAIN TX US	345.3	32.1561	-97.9369	20091026	9999	9999	0	0	0
GHCND:USC00411625	CHALK MOUNTAIN TX US	345.3	32.1561	-97.9369	20091027	9999	9999	0	0	0
GHCND:USC00411625	CHALK MOUNTAIN TX US	345.3	32.1561	-97.9369	20091028	9999	9999	0	0	0
GHCND:USC00411625	CHALK MOUNTAIN TX US	345.3	32.1561	-97.9369	20091029	9999	9999	66	0	0
GHCND:USC00411625	CHALK MOUNTAIN TX US	345.3	32.1561	-97.9369	20091030	9999	9999	0	0	0
GHCND:USC00411625	CHALK MOUNTAIN TX US	345.3	32.1561	-97.9369	20091031	9999	9999	0	0	0
GHCND:USC00411625	CHALK MOUNTAIN TX US	345.3	32.1561	-97.9369	20091101	9999	9999	0	0	0
GHCND:USC00411625	CHALK MOUNTAIN TX US	345.3	32.1561	-97.9369	20091102	9999	9999	0	0	0
GHCND:USC00411625	CHALK MOUNTAIN TX US	345.3	32.1561	-97.9369	20091103	9999	9999	0	0	0
GHCND:USC00411625	CHALK MOUNTAIN TX US	345.3	32.1561	-97.9369	20091104	9999	9999	0	0	0
GHCND:USC00411625	CHALK MOUNTAIN TX US	345.3	32.1561	-97.9369	20091105	9999	9999	0	0	0
GHCND:USC00411625	CHALK MOUNTAIN TX US	345.3	32.1561	-97.9369	20091106	9999	9999	0	0	0
GHCND:USC00411625	CHALK MOUNTAIN TX US	345.3	32.1561	-97.9369	20091107	9999	9999	0	0	0
GHCND:USC00411625	CHALK MOUNTAIN TX US	345.3	32.1561	-97.9369	20091108	9999	9999	0	0	0
GHCND:USC00411625	CHALK MOUNTAIN TX US	345.3	32.1561	-97.9369	20091109	9999	9999	18	0	0
GHCND:USC00411625	CHALK MOUNTAIN TX US	345.3	32.1561	-97.9369	20091110	9999	9999	0	0	0
GHCND:USC00411625	CHALK MOUNTAIN TX US	345.3	32.1561	-97.9369	20091111	9999	9999	0	0	0
GHCND:USC00411625	CHALK MOUNTAIN TX US	345.3	32.1561	-97.9369	20091112	9999	9999	0	0	0
GHCND:USC00411625	CHALK MOUNTAIN TX US	345.3	32.1561	-97.9369	20091113	9999	9999	0	0	0
GHCND:USC00411625	CHALK MOUNTAIN TX US	345.3	32.1561	-97.9369	20091114	9999	9999	0	0	0
GHCND:USC00411625	CHALK MOUNTAIN TX US	345.3	32.1561	-97.9369	20091115	9999	9999	30	0	0
GHCND:USC00411625	CHALK MOUNTAIN TX US	345.3	32.1561	-97.9369	20091116	9999	9999	0	0	0
GHCND:USC00411625	CHALK MOUNTAIN TX US	345.3	32.1561	-97.9369	20091117	9999	9999	0	0	0
GHCND:USC00411625	CHALK MOUNTAIN TX US	345.3	32.1561	-97.9369	20091118	9999	9999	0	0	0
GHCND:USC00411625	CHALK MOUNTAIN TX US	345.3	32.1561	-97.9369	20091119	9999	9999	0	0	0
GHCND:USC00411625	CHALK MOUNTAIN TX US	345.3	32.1561	-97.9369	20091120	9999	9999	414	0	0
GHCND:USC00411625	CHALK MOUNTAIN TX US	345.3	32.1561	-97.9369	20091121	9999	9999	15	0	0
GHCND:USC00411625	CHALK MOUNTAIN TX US	345.3	32.1561	-97.9369	20091122	9999	9999	0	0	0
GHCND:USC00411625	CHALK MOUNTAIN TX US	345.3	32.1561	-97.9369	20091123	9999	9999	0	0	0
GHCND:USC00411625	CHALK MOUNTAIN TX US	345.3	32.1561	-97.9369	20091124	9999	9999	0	0	0

STATION	STATION_NAME	ELEVATION	LATITUDE	LONGITUDE	DATE	DAPR	MDPR	PRCP	SNOW	SNWD	
GHCND:USC00411625	CHALK MOUNTAIN TX US	345.3	32.1561	-97.9369	20091125	9999	9999	0	0	0	
GHCND:USC00411625	CHALK MOUNTAIN TX US	345.3	32.1561	-97.9369	20091126	9999	9999	0	0	0	
GHCND:USC00411625	CHALK MOUNTAIN TX US	345.3	32.1561	-97.9369	20091127	9999	9999	0	0	0	
GHCND:USC00411625	CHALK MOUNTAIN TX US	345.3	32.1561	-97.9369	20091128	9999	9999	0	0	0	
GHCND:USC00411625	CHALK MOUNTAIN TX US	345.3	32.1561	-97.9369	20091129	9999	9999	0	0	0	
GHCND:USC00411625	CHALK MOUNTAIN TX US	345.3	32.1561	-97.9369	20091130	9999	9999	0	0	0	
GHCND:USC00411625	CHALK MOUNTAIN TX US	345.3	32.1561	-97.9369	20091201	9999	9999	127	0	0	
GHCND:USC00411625	CHALK MOUNTAIN TX US	345.3	32.1561	-97.9369	20091202	9999	9999	0	0	0	
GHCND:USC00411625	CHALK MOUNTAIN TX US	345.3	32.1561	-97.9369	20091203	9999	9999	0	0	0	
GHCND:USC00411625	CHALK MOUNTAIN TX US	345.3	32.1561	-97.9369	20091204	9999	9999	0	0	0	
GHCND:USC00411625	CHALK MOUNTAIN TX US	345.3	32.1561	-97.9369	20091205	9999	9999	0	0	0	
GHCND:USC00411625	CHALK MOUNTAIN TX US	345.3	32.1561	-97.9369	20091206	9999	9999	0	0	0	
GHCND:USC00411625	CHALK MOUNTAIN TX US	345.3	32.1561	-97.9369	20091207	9999	9999	0	0	0	
GHCND:USC00411625	CHALK MOUNTAIN TX US	345.3	32.1561	-97.9369	20091208	9999	9999	25	0	0	
GHCND:USC00411625	CHALK MOUNTAIN TX US	345.3	32.1561	-97.9369	20091209	9999	9999	0	0	0	
GHCND:USC00411625	CHALK MOUNTAIN TX US	345.3	32.1561	-97.9369	20091210	9999	9999	0	0	0	
GHCND:USC00411625	CHALK MOUNTAIN TX US	345.3	32.1561	-97.9369	20091211	9999	9999	0	0	0	
GHCND:USC00411625	CHALK MOUNTAIN TX US	345.3	32.1561	-97.9369	20091212	9999	9999	0	0	0	
GHCND:USC00411625	CHALK MOUNTAIN TX US	345.3	32.1561	-97.9369	20091213	9999	9999	0	0	0	
GHCND:USC00411625	CHALK MOUNTAIN TX US	345.3	32.1561	-97.9369	20091214	9999	9999	0	0	0	
GHCND:USC00411625	CHALK MOUNTAIN TX US	345.3	32.1561	-97.9369	20091215	9999	9999	0	0	0	
GHCND:USC00411625	CHALK MOUNTAIN TX US	345.3	32.1561	-97.9369	20091216	9999	9999	0	0	0	
GHCND:USC00411625	CHALK MOUNTAIN TX US	345.3	32.1561	-97.9369	20091217	9999	9999	0	0	0	
GHCND:USC00411625	CHALK MOUNTAIN TX US	345.3	32.1561	-97.9369	20091218	9999	9999	0	0	0	
GHCND:USC00411625	CHALK MOUNTAIN TX US	345.3	32.1561	-97.9369	20091219	9999	9999	0	0	0	
GHCND:USC00411625	CHALK MOUNTAIN TX US	345.3	32.1561	-97.9369	20091220	9999	9999	0	0	0	
GHCND:USC00411625	CHALK MOUNTAIN TX US	345.3	32.1561	-97.9369	20091221	9999	9999	0	0	0	
GHCND:USC00411625	CHALK MOUNTAIN TX US	345.3	32.1561	-97.9369	20091222	9999	9999	0	0	0	
GHCND:USC00411625	CHALK MOUNTAIN TX US	345.3	32.1561	-97.9369	20091223	9999	9999	0	0	0	
GHCND:USC00411625	CHALK MOUNTAIN TX US	345.3	32.1561	-97.9369	20091224	9999	9999	56	66	9999	
GHCND:USC00411625	CHALK MOUNTAIN TX US	345.3	32.1561	-97.9369	20091225	9999	9999	0	0	9999	
GHCND:USC00411625	CHALK MOUNTAIN TX US	345.3	32.1561	-97.9369	20091226	9999	9999	0	0	9999	
GHCND:USC00411625	CHALK MOUNTAIN TX US	345.3	32.1561	-97.9369	20091227	9999	9999	0	0	0	
GHCND:USC00411625	CHALK MOUNTAIN TX US	345.3	32.1561	-97.9369	20091228	9999	9999	0	0	0	
GHCND:USC00411625	CHALK MOUNTAIN TX US	345.3	32.1561	-97.9369	20091229	9999	9999	58	38	9999	
GHCND:USC00411625	CHALK MOUNTAIN TX US	345.3	32.1561	-97.9369	20091230	9999	9999	0	0	9999	
GHCND:USC00411625	CHALK MOUNTAIN TX US	345.3	32.1561	-97.9369	20091231	9999	9999	5	0	0	
GHCND:USC00411625	CHALK MOUNTAIN TX US	345.3	32.1561	-97.9369	20100101	9999	9999	0	0	0	
GHCND:USC00411625	CHALK MOUNTAIN TX US	345.3	32.1561	-97.9369	20100102	9999	9999	0	0	0	
GHCND:USC00411625	CHALK MOUNTAIN TX US	345.3	32.1561	-97.9369	20100103	9999	9999	0	0	0	
GHCND:USC00411625	CHALK MOUNTAIN TX US	345.3	32.1561	-97.9369	20100104	9999	9999	0	0	0	
GHCND:USC00411625	CHALK MOUNTAIN TX US	345.3	32.1561	-97.9369	20100105	9999	9999	0	0	0	



















































STATION	STATION_NAME	ELEVATION	LATITUDE	LONGITUDE	DATE	DAPR	MDPR	PRCP	SNOW	SNWD
GHCND:USC00411625	CHALK MOUNTAIN TX US	345.3	32.1561	-97.9369	20120722	9999	9999	0	9999	9999
GHCND:USC00411625	CHALK MOUNTAIN TX US	345.3	32.1561	-97.9369	20120723	9999	9999	0	9999	9999
GHCND:USC00411625	CHALK MOUNTAIN TX US	345.3	32.1561	-97.9369	20120724	9999	9999	0	9999	9999
GHCND:USC00411625	CHALK MOUNTAIN TX US	345.3	32.1561	-97.9369	20120725	9999	9999	0	9999	9999
GHCND:USC00411625	CHALK MOUNTAIN TX US	345.3	32.1561	-97.9369	20120726	9999	9999	0	9999	9999
GHCND:USC00411625	CHALK MOUNTAIN TX US	345.3	32.1561	-97.9369	20120727	9999	9999	0	9999	9999
GHCND:USC00411625	CHALK MOUNTAIN TX US	345.3	32.1561	-97.9369	20120728	9999	9999	0	9999	9999
GHCND:USC00411625	CHALK MOUNTAIN TX US	345.3	32.1561	-97.9369	20120729	9999	9999	0	9999	9999
GHCND:USC00411625	CHALK MOUNTAIN TX US	345.3	32.1561	-97.9369	20120730	9999	9999	0	9999	9999
GHCND:USC00411625	CHALK MOUNTAIN TX US	345.3	32.1561	-97.9369	20120813	9999	9999	13	9999	9999
GHCND:USC00411625	CHALK MOUNTAIN TX US	345.3	32.1561	-97.9369	20120818	9999	9999	13	9999	9999
GHCND:USC00411625	CHALK MOUNTAIN TX US	345.3	32.1561	-97.9369	20120819	9999	9999	84	9999	9999
GHCND:USC00411625	CHALK MOUNTAIN TX US	345.3	32.1561	-97.9369	20120822	2	130	9999	9999	9999
GHCND:USC00411625	CHALK MOUNTAIN TX US	345.3	32.1561	-97.9369	20120827	9999	9999	137	9999	9999
GHCND:USC00411625	CHALK MOUNTAIN TX US	345.3	32.1561	-97.9369	20120915	2	56	9999	9999	9999
GHCND:USC00411625	CHALK MOUNTAIN TX US	345.3	32.1561	-97.9369	20120917	9999	9999	94	9999	9999
GHCND:USC00411625	CHALK MOUNTAIN TX US	345.3	32.1561	-97.9369	20120929	9999	9999	216	9999	9999
GHCND:USC00411625	CHALK MOUNTAIN TX US	345.3	32.1561	-97.9369	20120930	2	546	9999	9999	9999
GHCND:USC00411625	CHALK MOUNTAIN TX US	345.3	32.1561	-97.9369	20121014	9999	9999	132	9999	9999

## **Appendix F**

RFI HYD-12 Response and FSAR Table 2.4.12-209



**Comanche Peak Nuclear Power Plant, Units 3 & 4  
COL Application  
Part 2, FSAR**

**Table 2.4.12-209 (Sheet 1 of 3)  
Groundwater and Surface Water Elevation Measurements**

CP COL 2.4(1)

Monitoring Point	2006				2007								
	11/29	12/27	1/23	2/20	3/19	4/10	5/16	6/13	7/16	8/13	9/13	10/16	11/15
MW-1200b	Dry	Dry	Dry	Dry	794.34	794.80	795.56	796.08	796.55	796.87	797.22	797.47	797.66
MW-1200c	Dry	Dry	Dry	Dry	Dry	Dry	Dry	754.00	754.07	754.06	754.06	754.06	754.04
MW-1201a	845.34	849.60	850.58	849.89	854.22	855.66	856.23	857.50	858.64	857.57	856.86	856.01	855.42
MW-1201b	813.31	830.41	830.63	830.77	830.93	831.12	830.70	830.95	830.95	830.32	830.75	830.9	830.35
MW-1201c	778.13	778.14	778.14	778.58	779.11	779.54	780.23	780.75	781.37	781.85	782.38	782.96	783.45
MW-1202b	788.69	788.74	789.16	789.74	790.36	790.84	791.62	792.27	792.97	793.56	795.21	794.84	795.52
MW-1202c	Dry	Dry	Dry	Dry	Dry	Dry	Dry	Dry	Dry	Dry	Dry	Dry	Dry
MW-1203a	846.36	848.08	849.03	849.63	851.43	854.84	855.01	855.18	857.18	856.26	854.64	853.12	852.95
MW-1203b	Dry	813.23	816.09	819.29	822.47	825.16	828.23	830.10	832.20	833.64	834.43	835.11	835.57
MW-1203c	Dry	Dry	Dry	Dry	788.35	788.96	789.94	790.71	791.65	792.45	793.32	794.19	794.96
MW-1204a	819.96	822.86	823.35	823.58	823.41	824.15	824.17	825.01	825.04	824.96	824.69	824.38	824.17
MW-1204b	789.68	789.74	790.07	790.63	791.16	791.65	792.54	793.25	794.20	794.93	795.65	796.57	797.23
MW-1204c	Dry	752.33	752.44	752.63	752.75	752.84	753.08	753.30	753.68	754.07	754.33	754.54	754.74
MW-1205a	845.03	845.23	845.22	845.15	845.09	845.07	845.52	847.53	850.13	850.09	850.16	849.54	848.40
MW-1205b	Dry	Dry	Dry	798.24	798.58	798.84	799.26	799.57	799.98	800.28	800.6	800.95	801.25
MW-1205c	Dry	Dry	Dry	Dry	Dry	Dry	Dry	Dry	Dry	Dry	Dry	Dry	Dry
MW-1206a	808.40	808.49	808.56	808.57	808.58	808.58	808.56	808.59	815.07	814.80	814.61	814.46	814.34
MW-1206b	Dry	Dry	Dry	Dry	Dry	Dry	Dry	Dry	Dry	783.16	783.32	783.47	783.58
MW-1206c	Dry	747.16	747.15	747.15	747.15	Dry	747.97	748.23	748.53	748.80	749.1	749.41	749.70
MW-1207a	835.00	837.24	841.20	840.08	840.34	840.99	840.33	840.34	840.54	839.89	839.95	839.75	839.61
MW-1207b	809.15	828.68	830.16	829.17	829.35	831.55	828.29	829.45	830.48	828.01	827.66	826.95	826.49
MW-1207c	Dry	779.27	780.53	781.91	783.23	784.34	786.08	787.44	788.89	790.05	791.34	792.62	793.74
MW-1208a	781.82	780.85	781.89	781.93	781.92	781.97	781.94	783.48	785.35	785.56	784.95	784.34	783.88

**Comanche Peak Nuclear Power Plant, Units 3 & 4  
COL Application  
Part 2, FSAR**

CP COL 2.4(1)

**Table 2.4.12-209 (Sheet 2 of 3)  
Groundwater and Surface Water Elevation Measurements**

Monitoring Point	2006						2007						
	11/29	12/27	1/23	2/20	3/19	4/10	5/16	6/13	7/16	8/13	9/13	10/16	11/15
MW-1209a	Dry	Dry	769.39	770.47	771.62	772.51	774.12	783.28	785.45	785.58	784.93	784.3	783.79
MW-1209b	750.61	773.18	774.68	775.16	775.36	775.37	775.19	775.14	775.09	774.97	775.13	775.17	775.11
MW-1209c	Dry	709.85	711.91	714.05	716.16	717.89	720.64	722.70	725.05	726.92	729.24	731.96	734.24
MW-1210b	Dry	Dry	Dry	783.38	784.05	784.50	785.08	785.44	785.74	785.95	786.09	786.19	786.25
MW-1210c	Dry	748.31	748.31	748.33	748.33	748.33	748.34	748.34	748.36	748.38	748.38	748.37	748.37
MW-1211a	775.33	775.09	775.36	775.25	775.28	775.27	775.17	775.07	775.06	775.03	775.12	775.21	775.16
MW-1211b	775.31	774.06	775.35	775.23	775.25	775.24	775.14	775.05	775.03	775.02	775.1	775.19	775.13
MW-1212a	785.79	787.11	787.34	787.55	787.48	787.75	787.29	787.89	788.49	787.33	787.27	787.21	786.86
MW-1212b	785.22	785.04	785.27	784.85	784.54	784.94	785.09	784.50	784.55	784.08	784.75	785.33	783.73
MW-1212c	735.07	735.65	736.08	736.55	736.99	737.34	737.88	738.29	738.78	739.18	739.64	740.16	740.59
MW-1213b	Dry	Dry	Dry	781.40	782.27	783.02	784.21	785.22	786.42	787.44	788.52	789.61	790.58
MW-1213c	756.60	756.36	756.37	756.41	756.41	756.45	756.48	756.51	756.54	756.56	756.59	756.63	756.66
MW-1214a	777.79	777.95	779.90	780.72	779.32	782.06	783.37	784.14	783.81	782.51	780.37	778.47	777.80
MW-1215a	834.26	833.79	835.25	835.93	836.21	837.27	837.26	839.70	841.18	841.41	841.89	841.81	841.42
MW-1215b	808.52	831.35	831.27	831.64	831.60	832.10	831.80	832.91	833.74	833.55	833.54	833.84	833.12
MW-1215c	Dry	Dry	Dry	Dry	Dry	777.46	777.99	778.40	778.89	779.28	779.69	780.14	780.52
MW-1216a	827.19	827.79	828.10	828.57	828.35	828.59	828.99	829.62	830.69	830.82	830.47	830.18	829.87
MW-1216b	Dry	800.52	802.43	804.16	805.51	806.37	807.42	808.10	808.83	809.62	810.71	812.11	813.73
MW-1216c	Dry	Dry	Dry	Dry	Dry	Dry	778.73	778.96	779.20	779.37	779.6	779.82	780.00
MW-1217a	830.28	829.52	829.45	829.45	829.45	829.45	829.45	829.44	830.31	829.70	829.57	829.54	829.54
MW-1217b	800.55	810.94	820.76	824.72	825.06	823.82	820.08	820.38	821.13	822.28	823.83	825.64	827.00
MW-1217c	Dry	Dry	Dry	Dry	Dry	Dry	Dry	Dry	Dry	774.04	774.36	774.58	774.75
MW-1218a	823.41	824.06	827.35	826.24	825.62	830.78	830.97	831.32	831.23	828.84	826.36	823.96	823.53

**Comanche Peak Nuclear Power Plant, Units 3 & 4  
COL Application  
Part 2, FSAR**

**Table 2.4.12-209 (Sheet 3 of 3)  
Groundwater and Surface Water Elevation Measurements**

CP COL 2.4(1)

Monitoring Point	2006					2007							
	11/29	12/27	1/23	2/20	3/19	4/10	5/16	6/13	7/16	8/13	9/13	10/16	11/15
MW-1219a	788.91	788.99	789.22	789.47	789.52	790.96	791.58	793.14	794.04	793.50	792.25	790.66	789.73
RW-1	--	--	--	--	775.18	775.17	775.07	774.97	774.97	774.94	775.03	775.10	775.05
OW-1	--	--	--	--	775.23	775.21	775.12	775.01	775.01	774.97	775.07	775.16	775.10
OW-2	--	--	--	--	775.18	775.16	775.07	774.98	774.97	774.94	775.03	775.13	775.06
OW-3	--	--	--	--	775.60	775.59	775.50	775.40	775.39	775.37	775.46	775.56	775.48
Brazos River Glen Rose Station (USGS 08091000 <sup>(a)</sup> )	569.37	569.34	569.68	569.37	569.40	572.33	574.01	573.03	574.41	571.54	572.51	571.35	570.58
SCR (USGS 08091730 <sup>(a)</sup> )	775.40	775.23	775.42	775.19	--	775.36	775.39	775.31	775.33	775.40	775.46	775.48	775.38
Lake Granbury (USGS 08090900 <sup>(a)</sup> )	691.14	691.53	692.15	692.32	692.37	692.37	692.54	692.48	692.30	692.38	692.29	692.44	691.90

a) Provisional Data

NOTES:

Elevations provided are in ft msl  
-- No Data Available

Source: Water Data for Texas. U.S. Geological Survey, National Water Information System. USGS Surface Water Data for the Nation. <http://waterdata.usgs.gov/tx/nwis/>. Accessed June 2007.

## HYD-12 Response

### HYD-12 Information Needs:

Please make available for reference and demonstration hydrographs constructed showing groundwater levels in wells screened.

### Action:

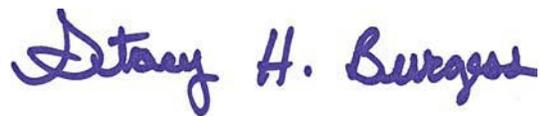
Groundwater elevation data from December 2006 to May 2008 will be provided in the hydrogeology package. An explanation of the data will be included with the information.

### Response:

Groundwater elevation measurements included in the ER were collected during well gauging activities from November of 2006 to November 2007 (13 months) and are presented in ER Table 2.3-30. November 2006 groundwater levels were determined to be anomalous, because groundwater gauging data showed evidence of non-equilibrium conditions in the majority of the groundwater monitoring wells. The circumstance was apparently due to insufficient time for groundwater equilibration after well development.

As a result of the very slow groundwater recharge observed in many of the wells and to ensure reliable groundwater elevation measurement data across the Unit 3 and 4 site, groundwater elevation measurements were extended to 18 months. The additional monthly groundwater elevation measurements from December 2007 through May 2008 included in this response were not necessary to support the ER.

The attached CPNPP Water Level Chart includes 18 months of groundwater elevation measurements collected from November 2006 to May 2008 for the 47 groundwater monitoring wells located in the CPNPP Units 3 and 4 area.



4/22/09

---

Signature

---

Date



April 23, 2009

## CPNPP HYDRO Package

NRC Needs List: HYD-12

Subject: CPNPP Water Level Chart (extended)

A handwritten signature in black ink, appearing to read "J. P. Manelli", is written over a horizontal line.

Signature

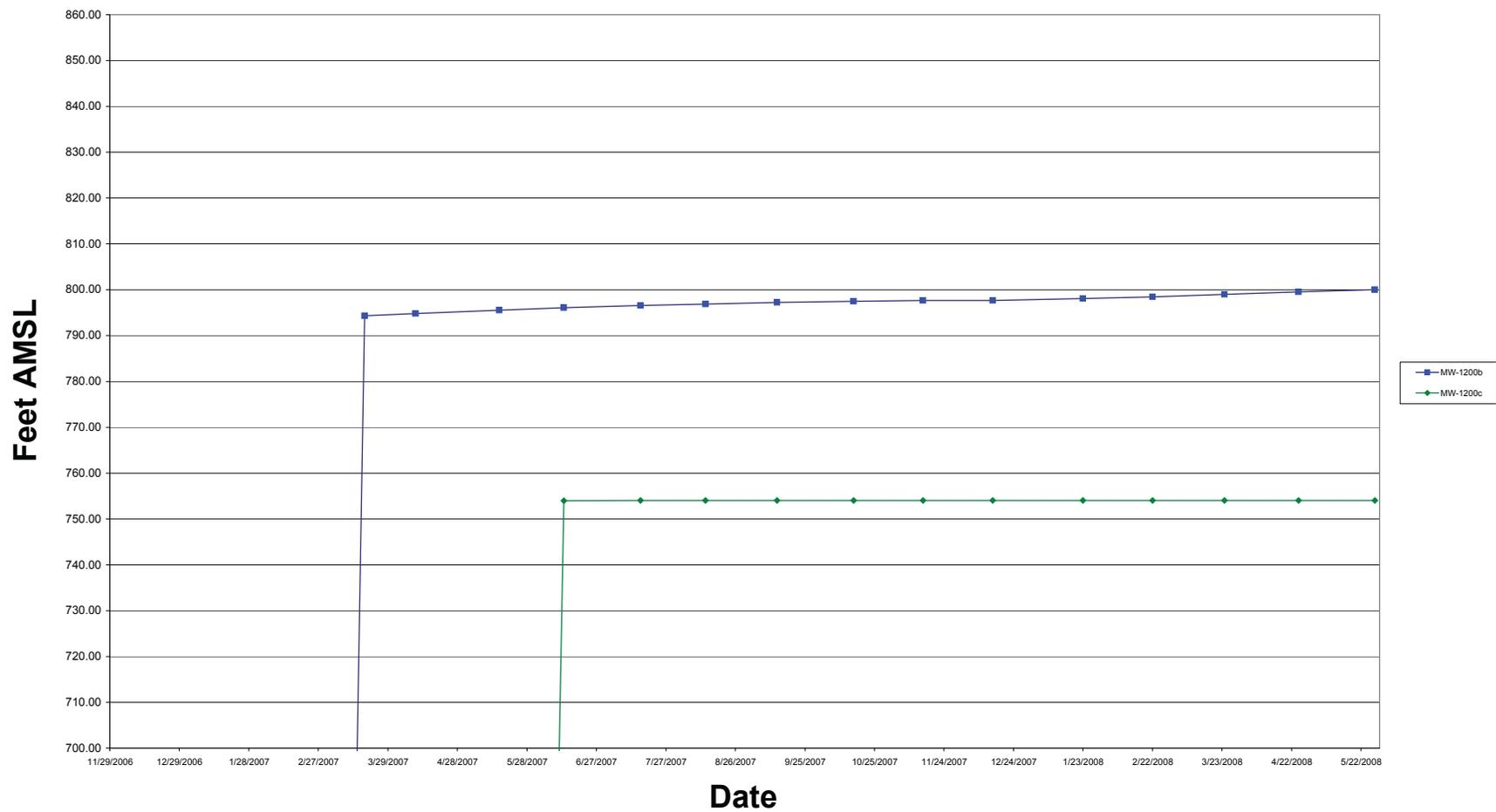
April 23, 2009

Date

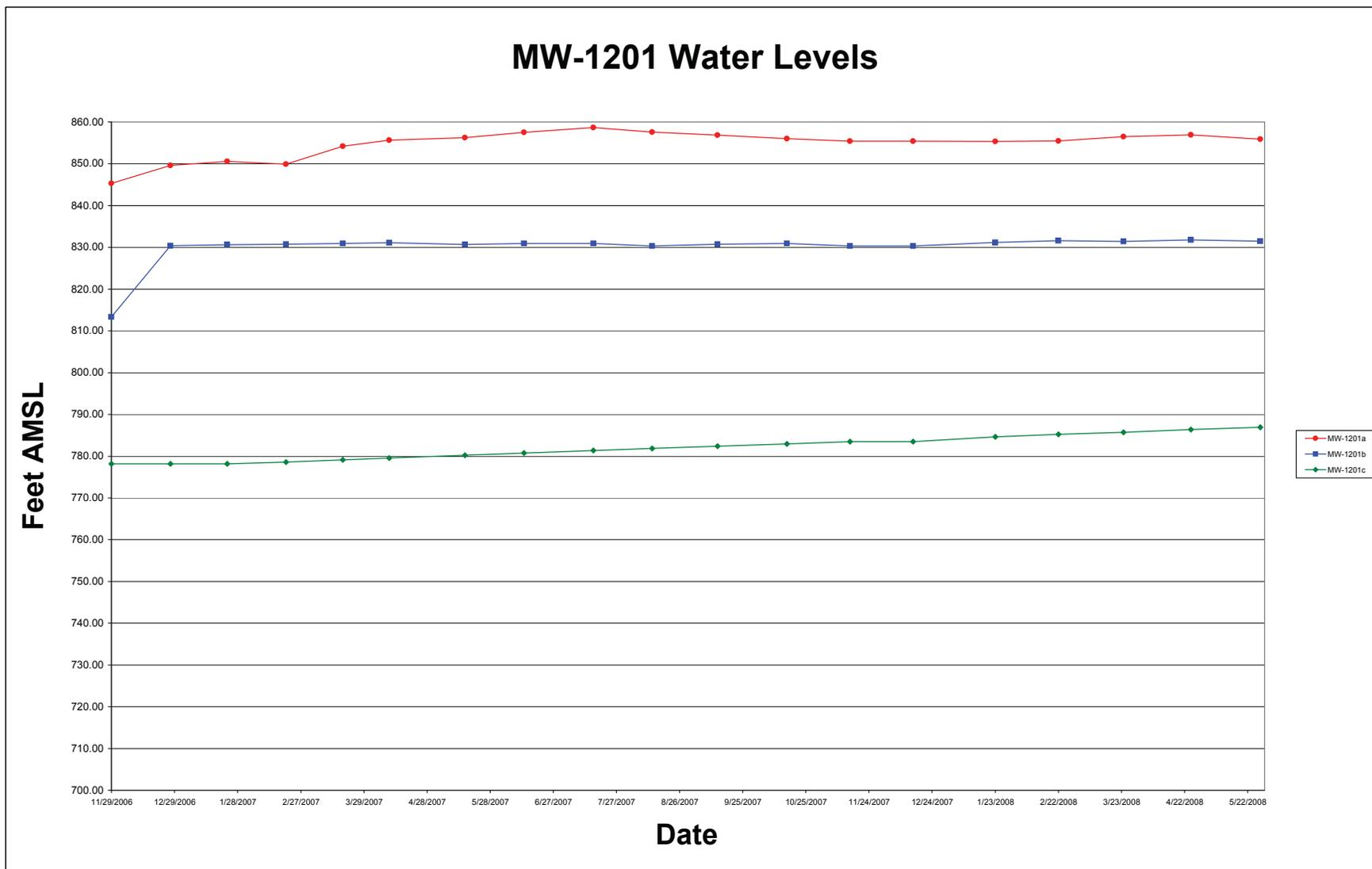
Monitoring Point	11/29/06	12/27/06	1/23/07	2/20/07	3/19/07	4/10/07	5/16/07	6/13/07	7/16/07	8/13/07	9/13/07	10/16/07	11/15/07	12/15/07	1/23/08
MW-1200b	Dry	Dry	Dry	Dry	794.34	794.80	795.56	796.08	796.55	796.87	797.22	797.47	797.66	797.66	798.09
MW-1200c	Dry	Dry	Dry	Dry	Dry	Dry	Dry	<b>754.00</b>	<b>754.07</b>	<b>754.06</b>	<b>754.06</b>	<b>754.06</b>	754.04	754.04	754.04
MW-1201a	845.34	849.60	850.58	849.89	854.22	855.66	856.23	857.50	858.64	857.57	856.86	856.01	855.42	855.42	855.33
MW-1201b	813.31	830.41	830.63	830.77	830.93	831.12	830.70	830.95	830.95	830.32	830.75	830.90	830.35	830.35	831.19
MW-1201c	<b>778.13</b>	<b>778.14</b>	<b>778.14</b>	<b>778.58</b>	<b>779.11</b>	<b>779.54</b>	<b>780.23</b>	<b>780.75</b>	<b>781.37</b>	<b>781.85</b>	<b>782.38</b>	<b>782.96</b>	783.45	783.45	784.64
MW-1202b	788.69	788.74	789.16	789.74	790.36	790.84	791.62	792.27	792.97	793.56	795.21	794.84	795.52	795.52	797.10
MW-1202c	Dry	Dry	Dry	Dry	Dry	Dry	Dry	Dry	Dry	Dry	Dry	Dry	Dry	Dry	Dry
MW-1203a	846.36	848.08	849.03	849.63	851.43	854.84	855.01	855.18	857.18	856.26	854.64	853.12	852.95	852.95	853.99
MW-1203b	Dry	813.23	816.09	819.29	822.47	825.16	828.23	830.10	832.20	833.64	834.43	835.11	835.57	835.57	836.69
MW-1203c	Dry	Dry	Dry	Dry	<b>788.35</b>	<b>788.96</b>	<b>789.94</b>	<b>790.71</b>	<b>791.65</b>	<b>792.45</b>	<b>793.32</b>	<b>794.19</b>	794.96	794.96	796.67
MW-1204a	819.96	822.86	823.35	823.58	823.41	824.15	824.17	825.01	825.04	824.96	824.69	824.38	824.17	824.17	823.91
MW-1204b	789.68	789.74	790.07	790.63	791.16	791.65	792.54	793.25	794.20	794.93	795.65	796.57	797.23	797.23	798.78
MW-1204c	Dry	<b>752.33</b>	<b>752.44</b>	<b>752.63</b>	<b>752.75</b>	<b>752.84</b>	<b>753.08</b>	<b>753.30</b>	<b>753.68</b>	<b>754.07</b>	<b>754.33</b>	<b>754.54</b>	754.74	754.74	755.19
MW-1205a	845.03	845.23	845.22	845.15	845.09	845.07	845.52	847.53	850.13	850.09	850.16	849.54	848.40	848.40	846.06
MW-1205b	Dry	Dry	Dry	798.24	798.58	798.84	799.26	799.57	799.98	800.28	800.60	800.95	801.25	801.25	802.26
MW-1205c	Dry	Dry	Dry	Dry	Dry	Dry	Dry	Dry	Dry	Dry	Dry	Dry	Dry	Dry	Dry
MW-1206a	808.40	808.49	808.56	808.57	808.58	808.58	808.56	808.59	815.07	814.80	814.61	814.46	814.34	814.34	814.05
MW-1206b	Dry	Dry	Dry	Dry	Dry	Dry	Dry	Dry	Dry	783.16	783.32	783.47	783.58	783.58	783.83
MW-1206c	Dry	<b>747.16</b>	<b>747.15</b>	<b>747.15</b>	<b>747.15</b>	Dry	<b>747.97</b>	<b>748.23</b>	<b>748.53</b>	<b>748.80</b>	<b>749.10</b>	<b>749.41</b>	749.70	749.70	750.33
MW-1207a	835.00	837.24	841.20	840.08	840.34	840.99	840.33	840.34	840.54	839.89	839.95	839.75	839.61	839.61	839.53
MW-1207b	809.15	828.68	830.16	829.17	829.35	831.55	828.29	829.45	830.48	828.01	827.66	826.95	826.49	826.49	828.72
MW-1207c	Dry	779.27	780.53	781.91	783.23	784.34	786.08	787.44	788.89	790.05	791.34	792.62	793.74	793.74	796.43
MW-1208a	781.82	780.85	781.89	781.93	781.92	781.97	781.94	783.48	785.35	785.56	784.95	784.34	783.88	783.88	783.56
MW-1209a	Dry	Dry	769.39	770.47	771.62	772.51	774.12	783.28	785.45	785.58	784.93	784.30	783.79	783.79	783.55
MW-1209b	750.61	773.18	774.68	775.16	775.36	775.37	775.19	775.14	775.09	774.97	775.13	775.17	775.11	775.11	774.76
MW-1209c	Dry	<b>709.85</b>	<b>711.91</b>	<b>714.05</b>	<b>716.16</b>	<b>717.89</b>	<b>720.64</b>	<b>722.70</b>	<b>725.05</b>	<b>726.92</b>	<b>729.24</b>	<b>731.96</b>	734.24	734.24	739.28
MW-1210b	Dry	Dry	Dry	783.38	784.05	784.50	785.08	785.44	785.74	785.95	786.09	786.19	786.25	786.25	786.64
MW-1210c	Dry	<b>748.31</b>	<b>748.31</b>	<b>748.33</b>	<b>748.33</b>	<b>748.33</b>	<b>748.34</b>	<b>748.34</b>	<b>748.36</b>	<b>748.38</b>	<b>748.38</b>	<b>748.37</b>	748.37	748.37	748.34
MW-1211a	775.33	775.09	775.36	775.25	775.28	775.27	775.17	775.07	775.06	775.03	775.12	775.21	775.16	775.16	774.78
MW-1211b	<b>775.31</b>	<b>774.06</b>	<b>775.35</b>	<b>775.23</b>	<b>775.25</b>	<b>775.24</b>	<b>775.14</b>	<b>775.05</b>	<b>775.03</b>	<b>775.02</b>	<b>775.10</b>	<b>775.19</b>	775.13	775.13	774.76
MW-1212a	785.79	787.11	787.34	787.55	787.48	787.75	787.29	787.89	788.49	787.33	787.27	787.21	786.86	786.86	787.39
MW-1212b	785.22	785.04	785.27	784.85	784.54	784.94	785.09	784.50	784.55	784.08	784.75	785.33	783.73	783.73	784.24
MW-1212c	<b>735.07</b>	<b>735.65</b>	<b>736.08</b>	<b>736.55</b>	<b>736.99</b>	<b>737.34</b>	<b>737.88</b>	<b>738.29</b>	<b>738.78</b>	<b>739.18</b>	<b>739.64</b>	<b>740.16</b>	740.59	740.59	741.53
MW-1213b	Dry	Dry	Dry	781.40	782.27	783.02	784.21	785.22	786.42	787.44	788.52	789.61	790.58	790.58	792.74
MW-1213c	<b>756.60</b>	<b>756.36</b>	<b>756.37</b>	<b>756.41</b>	<b>756.41</b>	<b>756.45</b>	<b>756.48</b>	<b>756.51</b>	<b>756.54</b>	<b>756.56</b>	<b>756.59</b>	<b>756.63</b>	756.66	756.66	756.86
MW-1214a	<b>777.79</b>	<b>777.95</b>	<b>779.90</b>	<b>780.72</b>	<b>779.32</b>	<b>782.06</b>	<b>783.37</b>	<b>784.14</b>	<b>783.81</b>	<b>782.51</b>	<b>780.37</b>	<b>778.47</b>	777.80	777.80	777.81
MW-1215a	834.26	833.79	835.25	835.93	836.21	837.27	837.26	839.70	841.18	841.41	841.89	841.81	841.42	841.42	839.57
MW-1215b	808.52	831.35	831.27	831.64	831.60	832.10	831.80	832.91	833.74	833.55	833.54	833.84	833.12	833.12	833.24
MW-1215c	Dry	Dry	Dry	Dry	Dry	<b>777.46</b>	<b>777.99</b>	<b>778.40</b>	<b>778.89</b>	<b>779.28</b>	<b>779.69</b>	<b>780.14</b>	780.52	780.52	781.45
MW-1216a	827.19	827.79	828.10	828.57	828.35	828.59	828.99	829.62	830.69	830.82	830.47	830.18	829.87	829.87	829.13
MW-1216b	Dry	800.52	802.43	804.16	805.51	806.37	807.42	808.10	808.83	809.62	810.71	812.11	813.73	813.73	817.82
MW-1216c	Dry	Dry	Dry	Dry	Dry	Dry	<b>778.73</b>	<b>778.96</b>	<b>779.20</b>	<b>779.37</b>	<b>779.60</b>	<b>779.82</b>	780.00	780.00	780.45
MW-1217a	830.28	829.52	829.45	829.45	829.45	829.45	829.45	829.44	830.31	829.70	829.57	829.54	829.54	829.54	829.52
MW-1217b	800.55	810.94	820.76	824.72	825.06	823.82	820.08	820.38	821.13	822.28	823.83	825.64	827.00	827.00	827.02
MW-1217c	Dry	Dry	Dry	Dry	Dry	Dry	Dry	Dry	Dry	<b>774.04</b>	<b>774.36</b>	<b>774.58</b>	774.75	774.75	775.10
MW-1218a	823.41	824.06	827.35	826.24	825.62	830.78	830.97	831.32	831.23	828.84	826.36	823.96	823.53	823.53	823.52
MW-1219a	788.91	788.99	789.22	789.47	789.52	790.96	791.58	793.14	794.04	793.50	792.25	790.66	789.73	789.73	790.31

Monitoring Point	2/22/08	3/24/08	4/25/08	5/28/08
MW-1200b	798.45	798.98	799.54	800.04
MW-1200c	754.07	754.07	754.07	754.07
MW-1201a	855.48	856.47	856.92	855.88
MW-1201b	831.60	831.42	831.75	831.46
MW-1201c	785.20	785.74	786.37	786.94
MW-1202b	797.71	798.35	798.96	799.52
MW-1202c	754.13	754.25	754.36	754.46
MW-1203a	854.13	856.04	856.43	855.88
MW-1203b	837.17	837.26	837.21	836.77
MW-1203c	797.37	798.12	798.85	799.57
MW-1204a	823.80	824.09	824.45	824.49
MW-1204b	799.38	800.04	800.73	801.36
MW-1204c	755.54	755.85	756.21	756.49
MW-1205a	845.76	845.60	845.65	846.30
MW-1205b	802.75	803.31	803.82	804.29
MW-1205c	Dry	Dry	Dry	Dry
MW-1206a	813.95	813.79	813.67	813.62
MW-1206b	783.97	784.15	784.66	785.04
MW-1206c	750.64	750.91	751.25	751.51
MW-1207a	840.09	841.52	841.68	839.81
MW-1207b	828.93	831.37	831.16	829.40
MW-1207c	797.66	799.10	800.82	802.28
MW-1208a	783.52	783.35	783.64	783.54
MW-1209a	783.45	783.26	783.58	783.46
MW-1209b	774.96	775.25	775.37	774.84
MW-1209c	741.32	743.23	745.26	747.11
MW-1210b	787.00	787.27	787.50	787.53
MW-1210c	748.34	748.37	748.37	748.44
MW-1211a	775.12	774.31	775.48	774.87
MW-1211b	775.05	774.29	775.45	774.85
MW-1212a	787.42	787.36	787.71	787.56
MW-1212b	784.65	784.94	785.31	784.37
MW-1212c	741.86	742.37	742.75	743.24
MW-1213b	793.71	794.59	795.58	796.45
MW-1213c	757.00	757.00	757.31	757.43
MW-1214a	778.52	781.74	781.83	781.05
MW-1215a	839.11	839.35	839.70	839.87
MW-1215b	833.09	832.65	833.51	833.31
MW-1215c	781.89	782.31	782.79	783.25
MW-1216a	828.71	828.76	829.26	829.49
MW-1216b	820.19	822.09	823.15	823.31
MW-1216c	780.64	780.85	781.09	781.30
MW-1217a	829.53	829.54	829.53	829.52
MW-1217b	825.28	823.08	821.33	820.17
MW-1217c	775.28	775.45	775.63	775.79
MW-1218a	825.72	829.54	830.20	826.56
MW-1219a	791.01	791.92	792.53	792.59

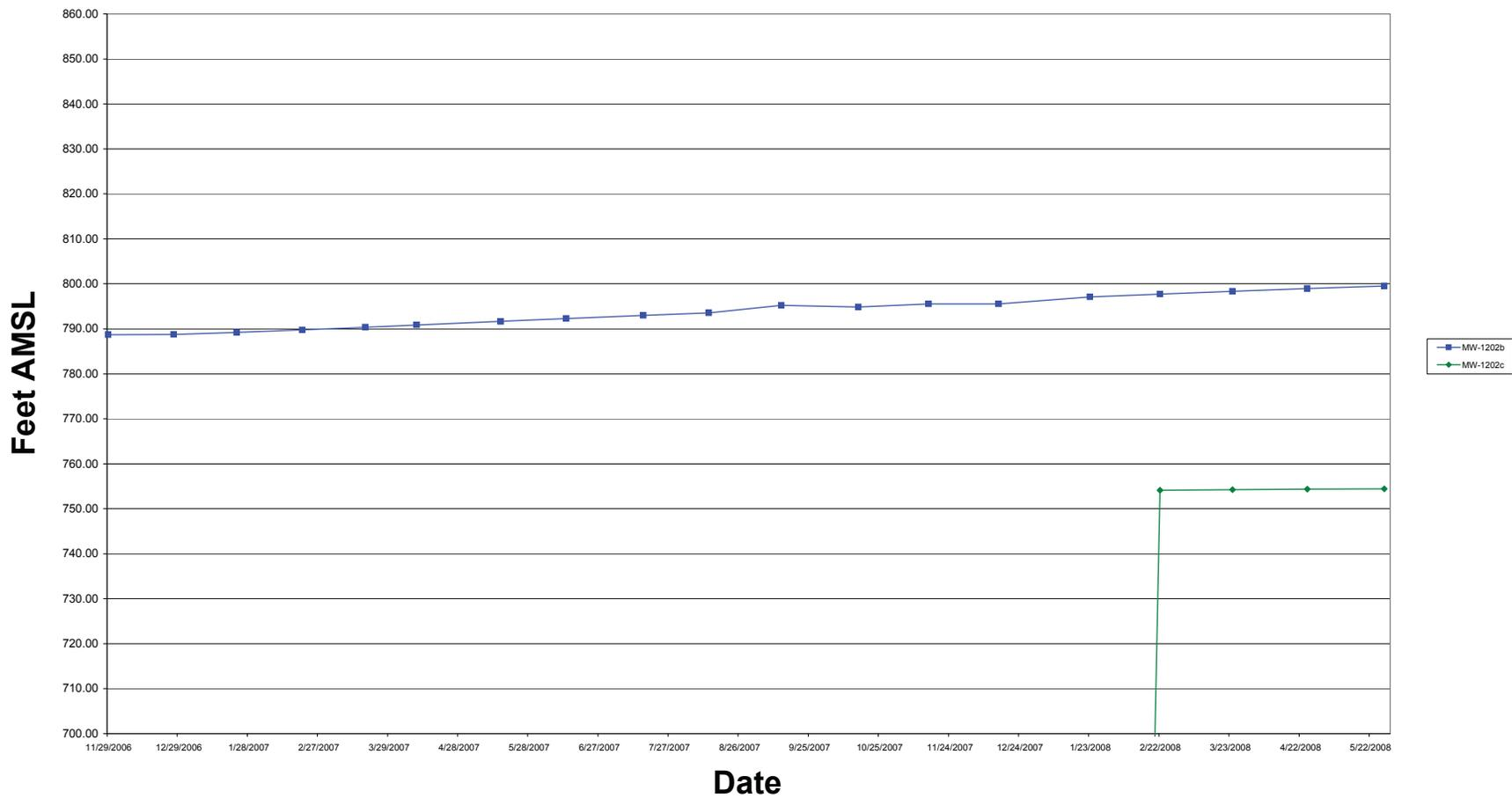
### MW-1200 Water Levels



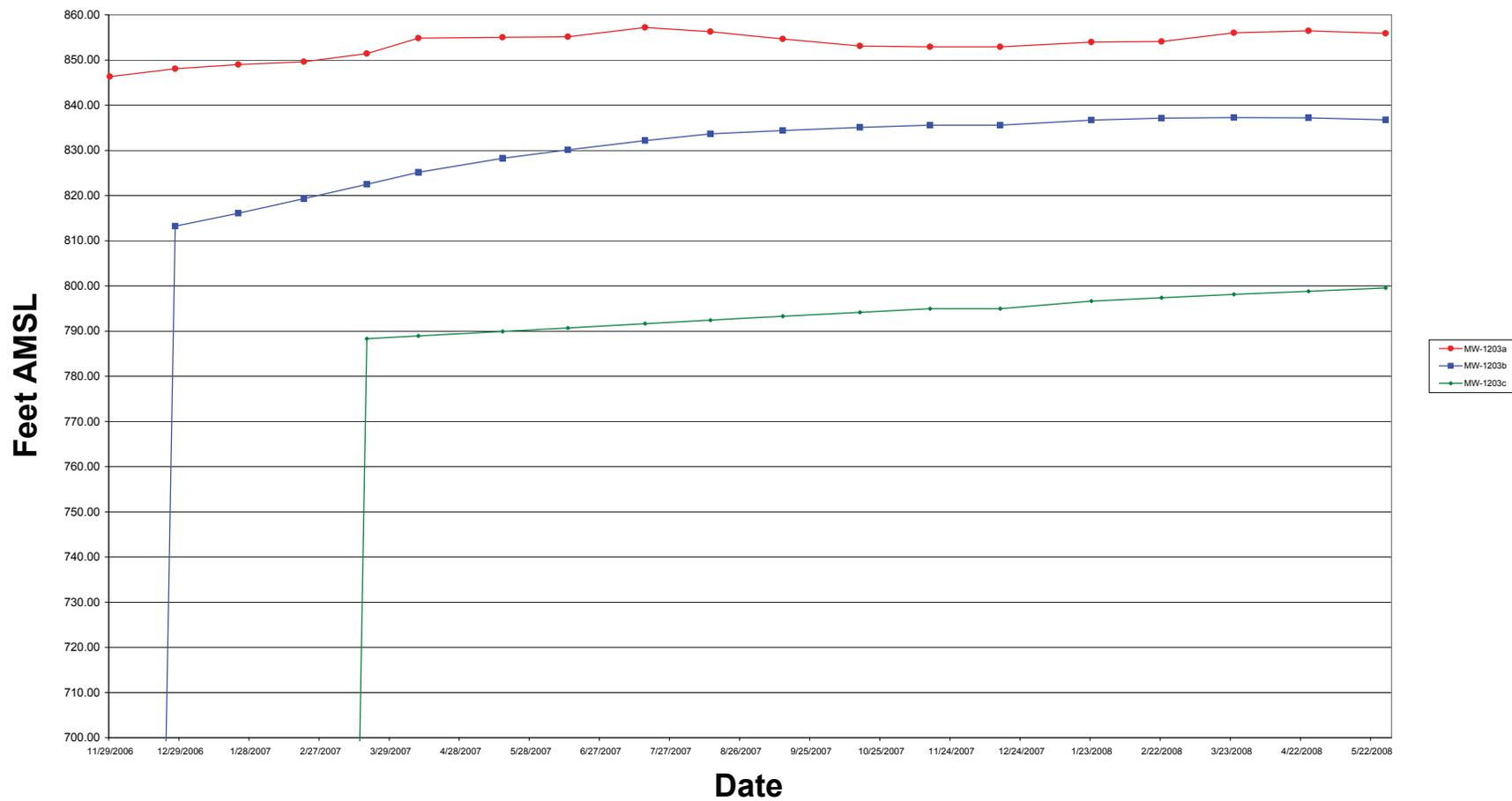




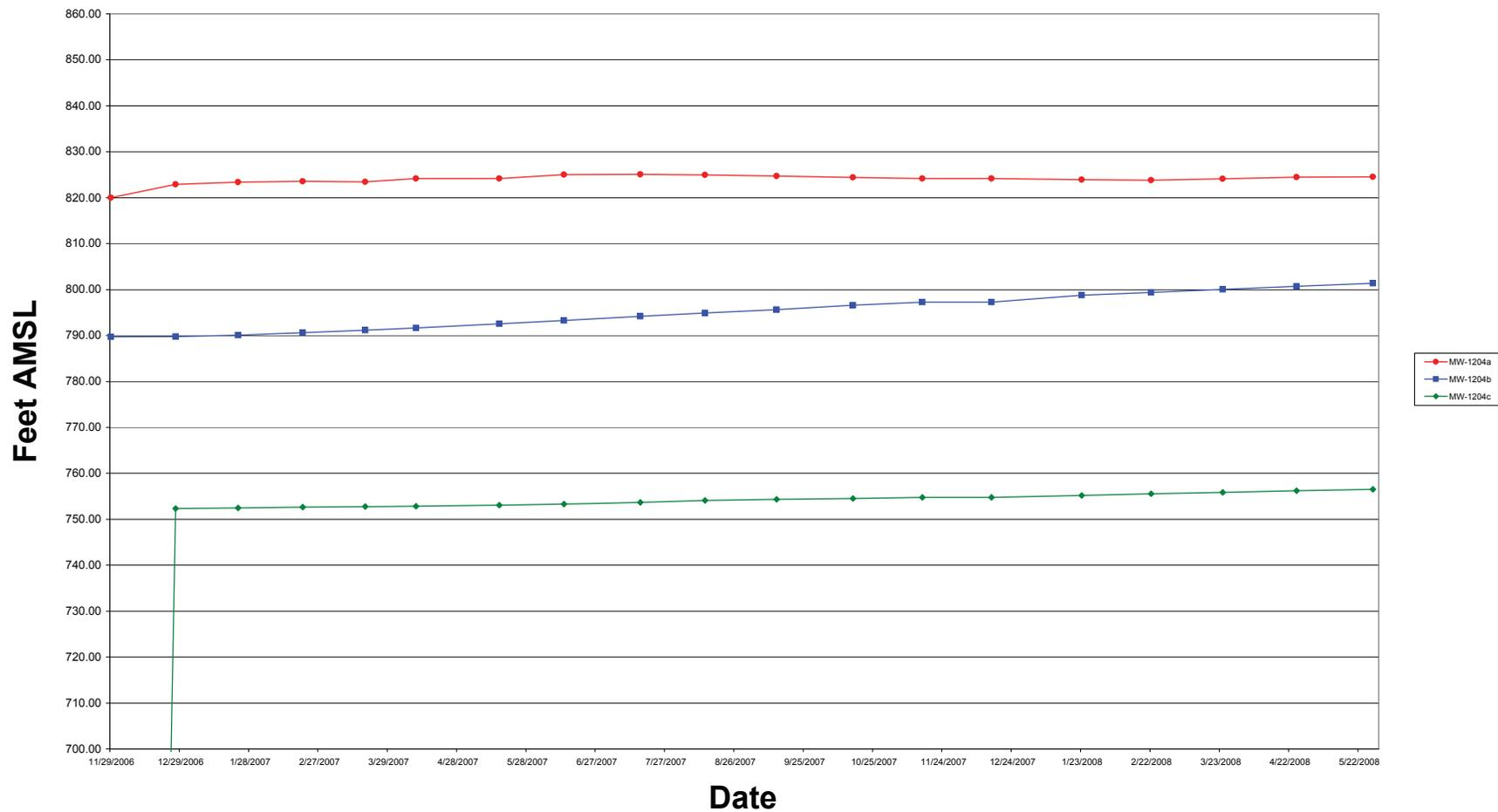
### MW-1202 Water Levels



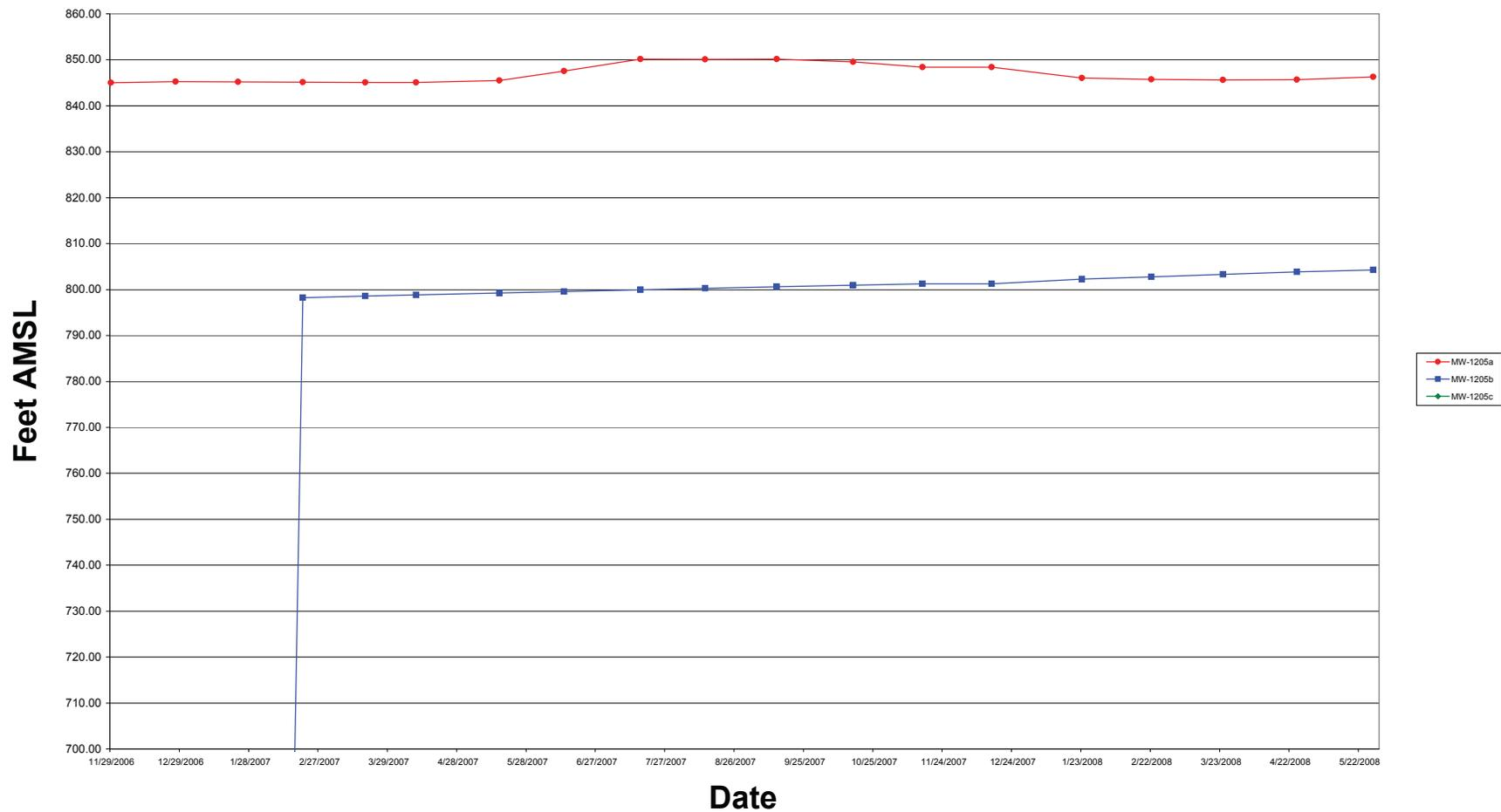
# MW-1203



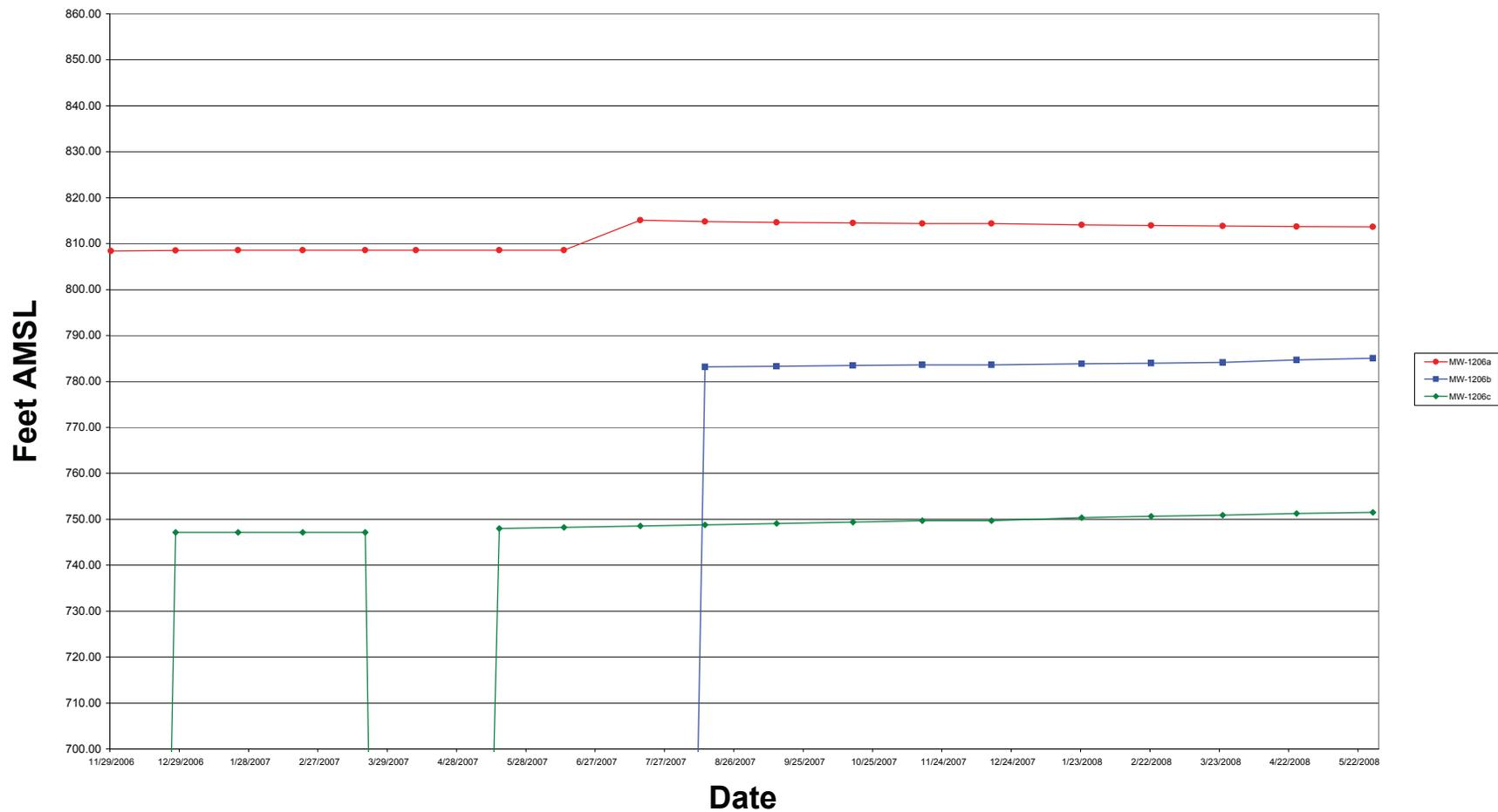
### MW-1204 Water Levels



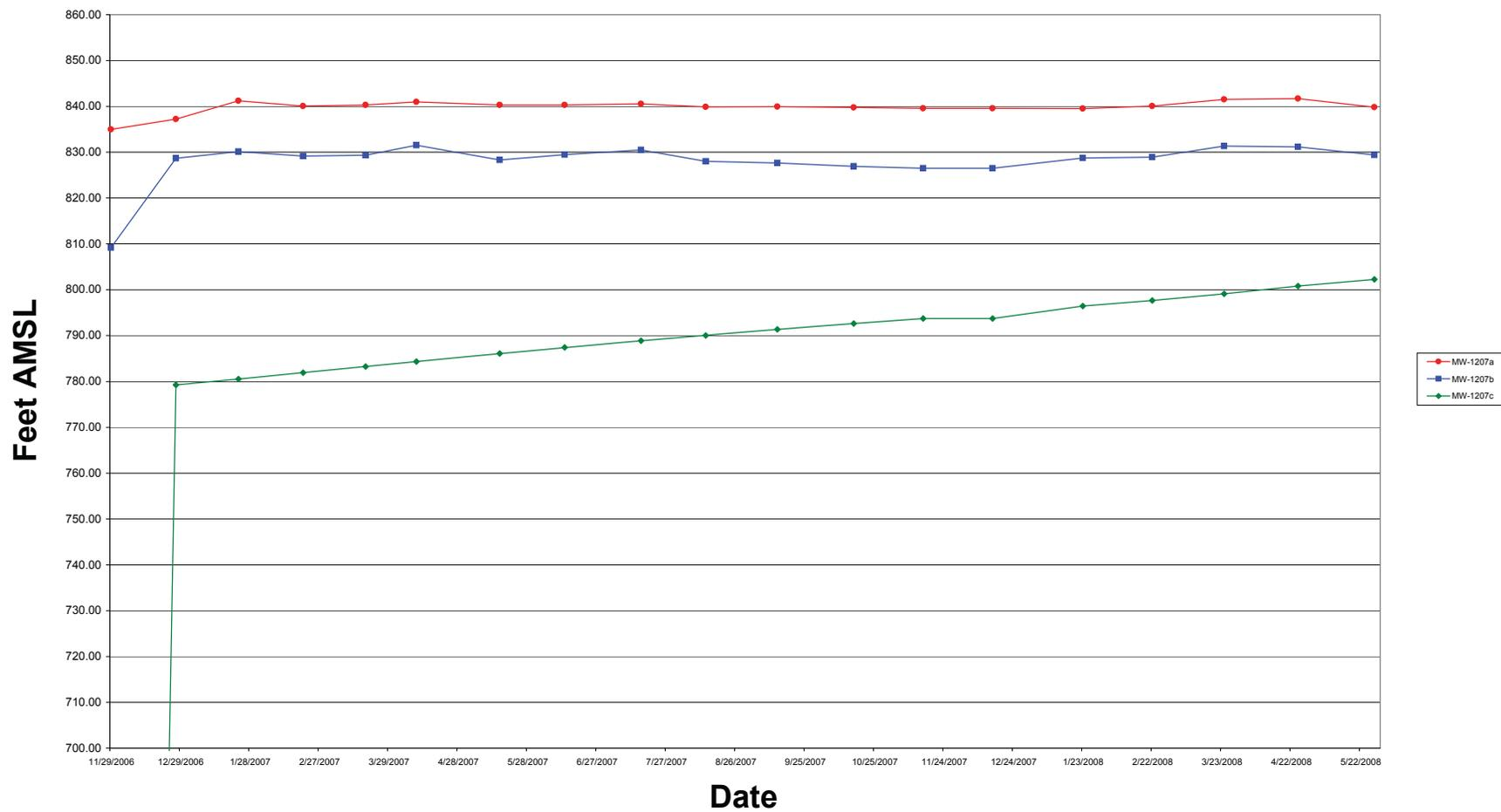
### MW-1205 Water Levels



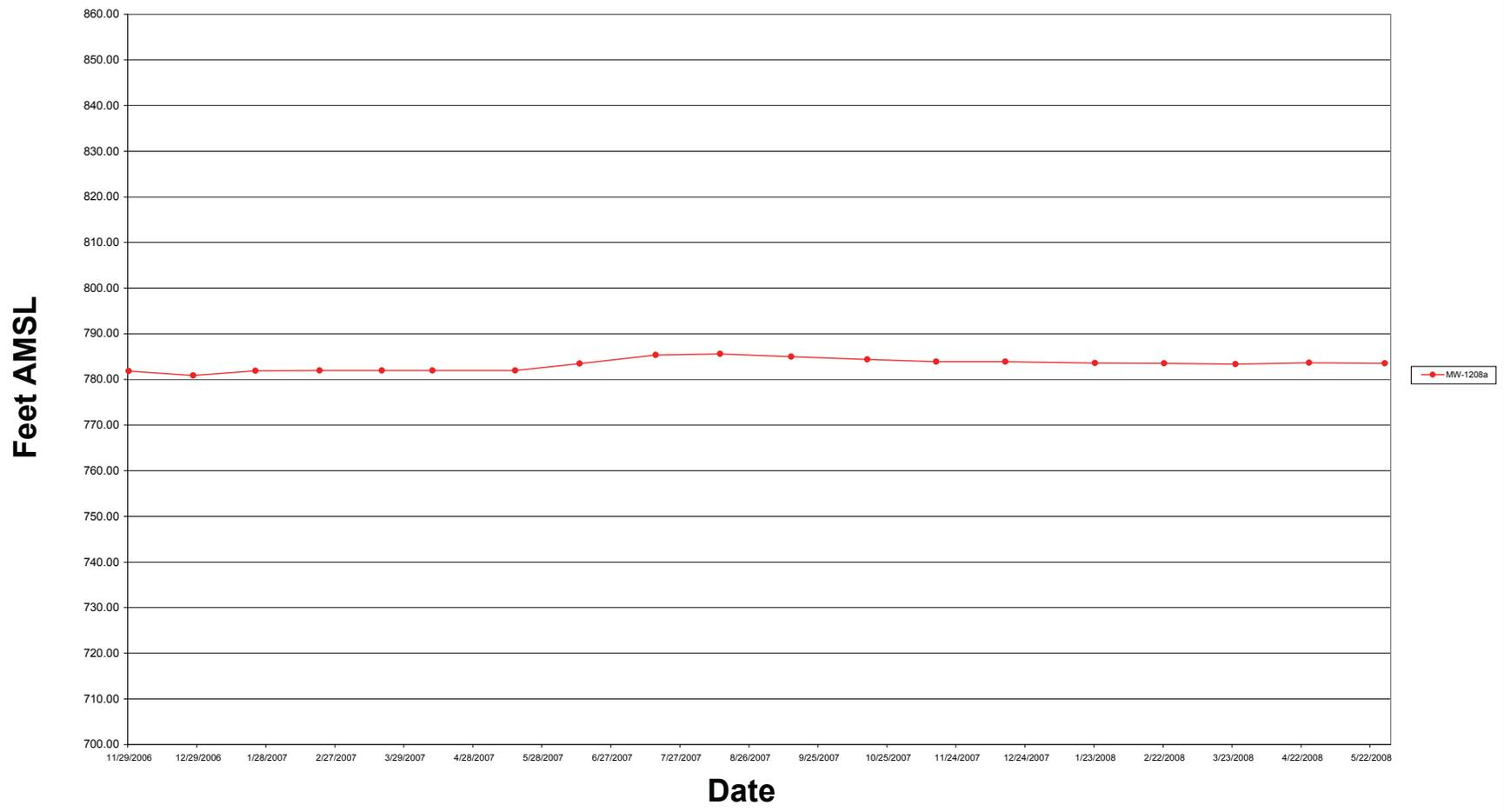
### MW-1206 Water Levels



### MW-1207 Water Levels

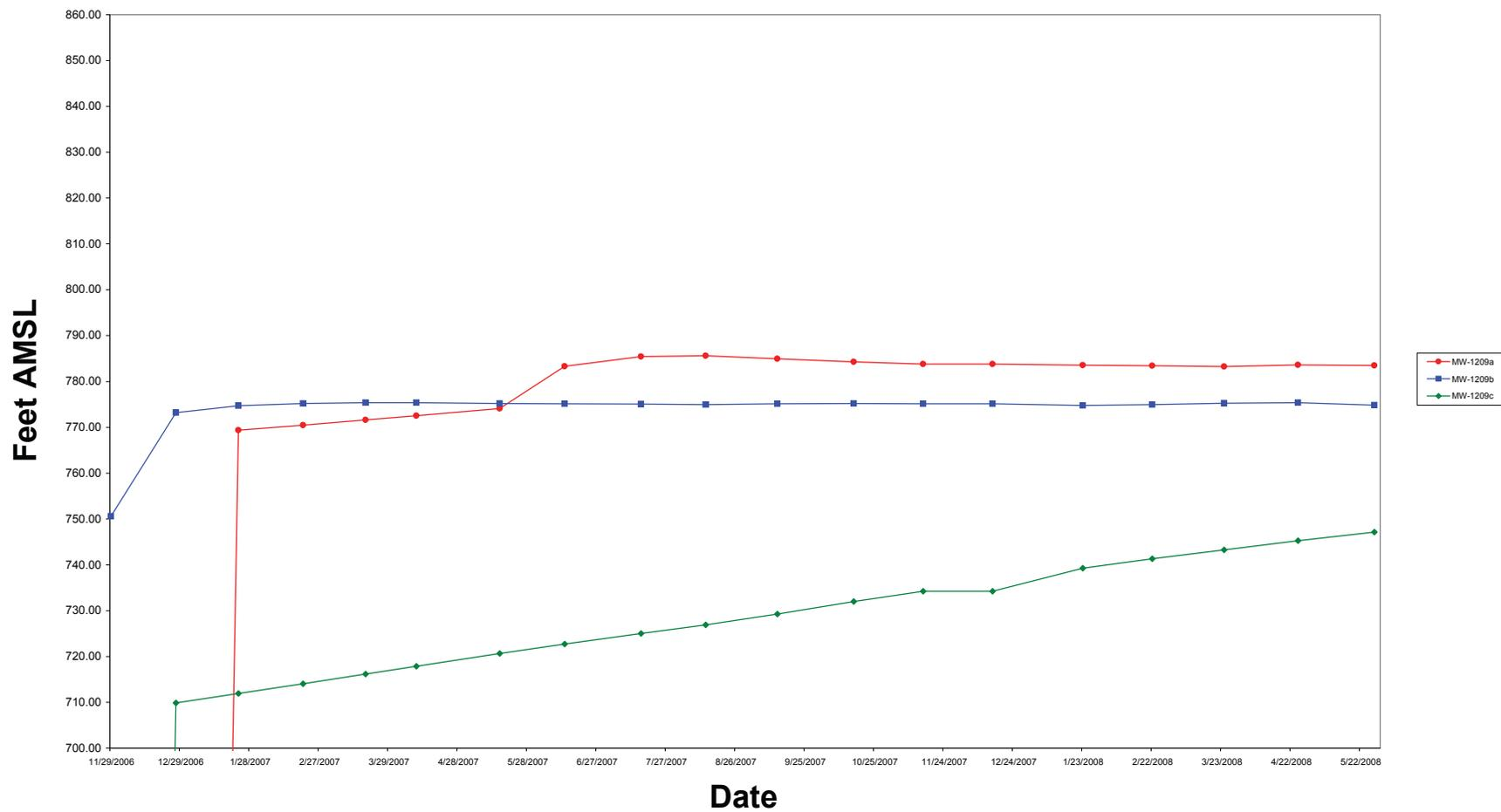


### MW-1208 Water Levels

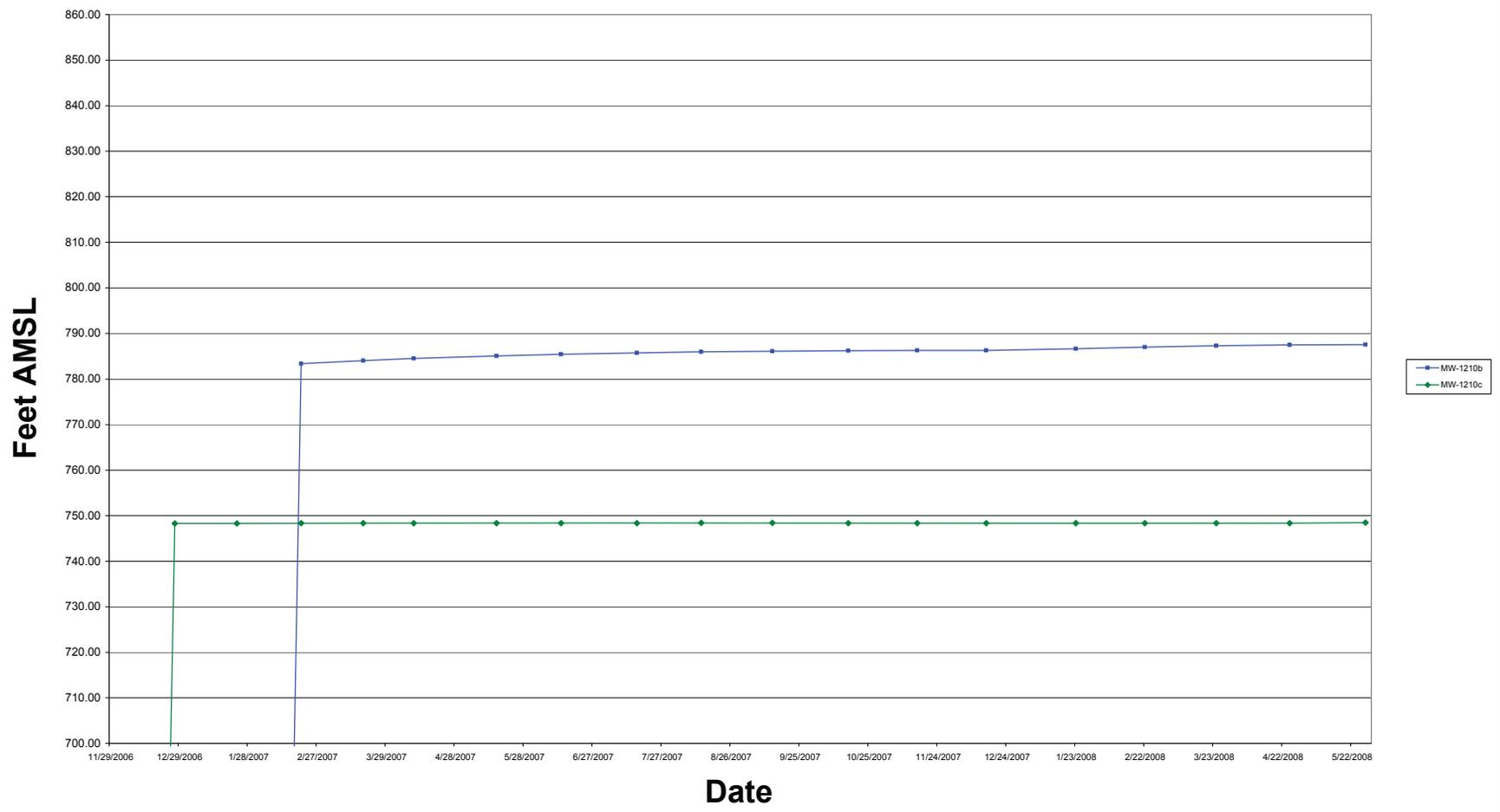




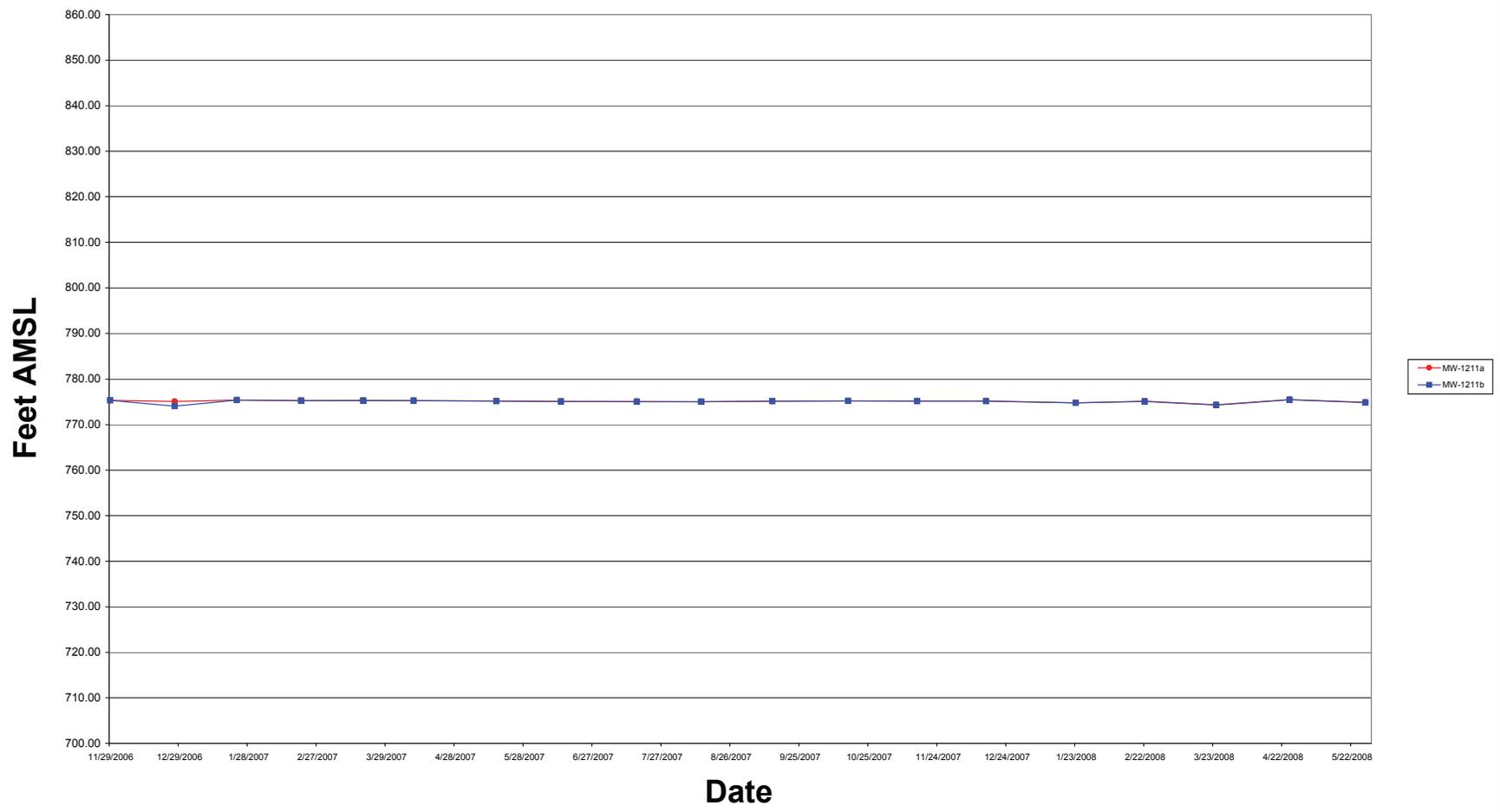
### MW-1209 Water Levels



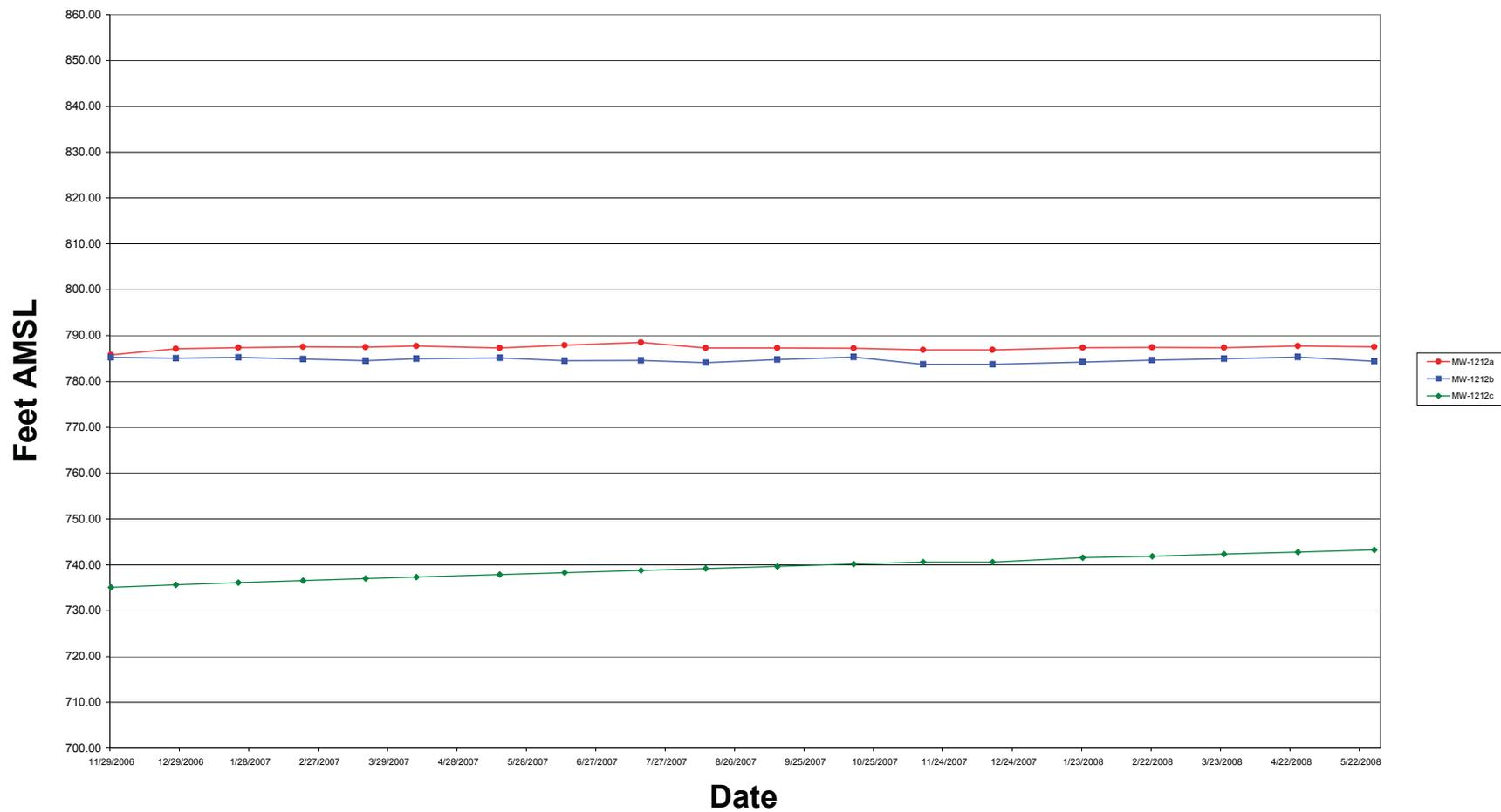
### MW-1210 Water Levels



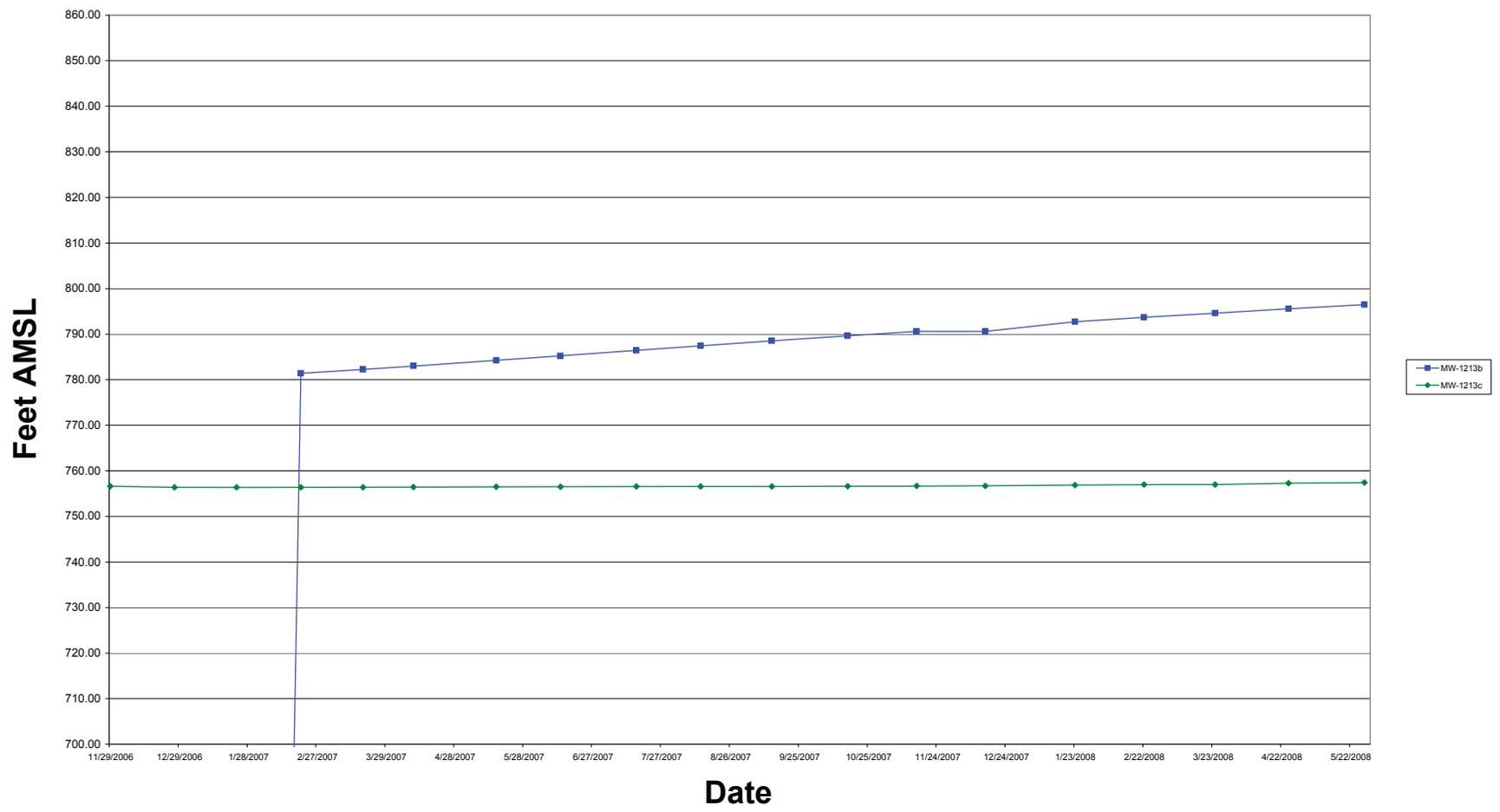
### MW-1211 Water Levels



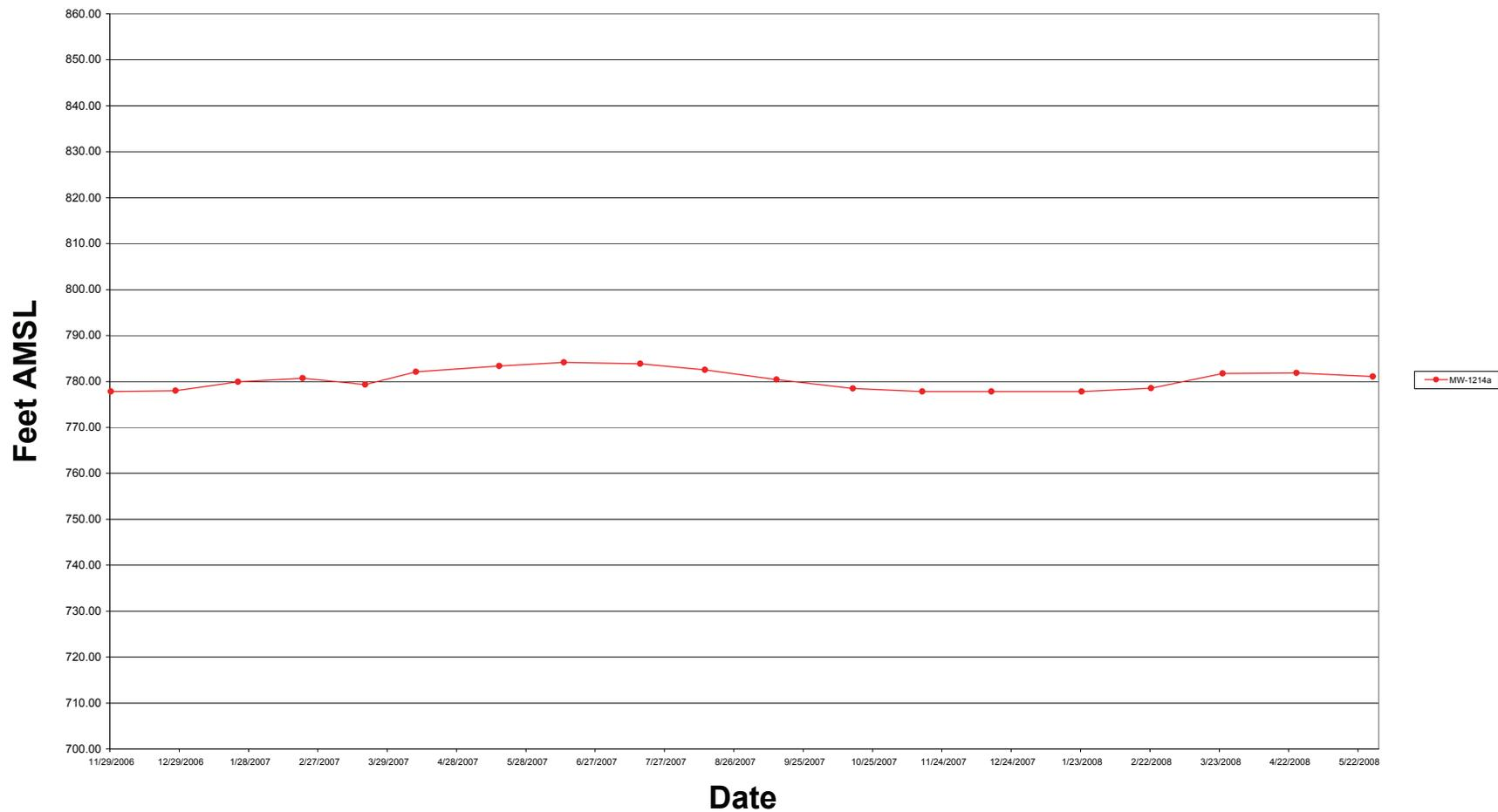
### MW-1212 Water Levels



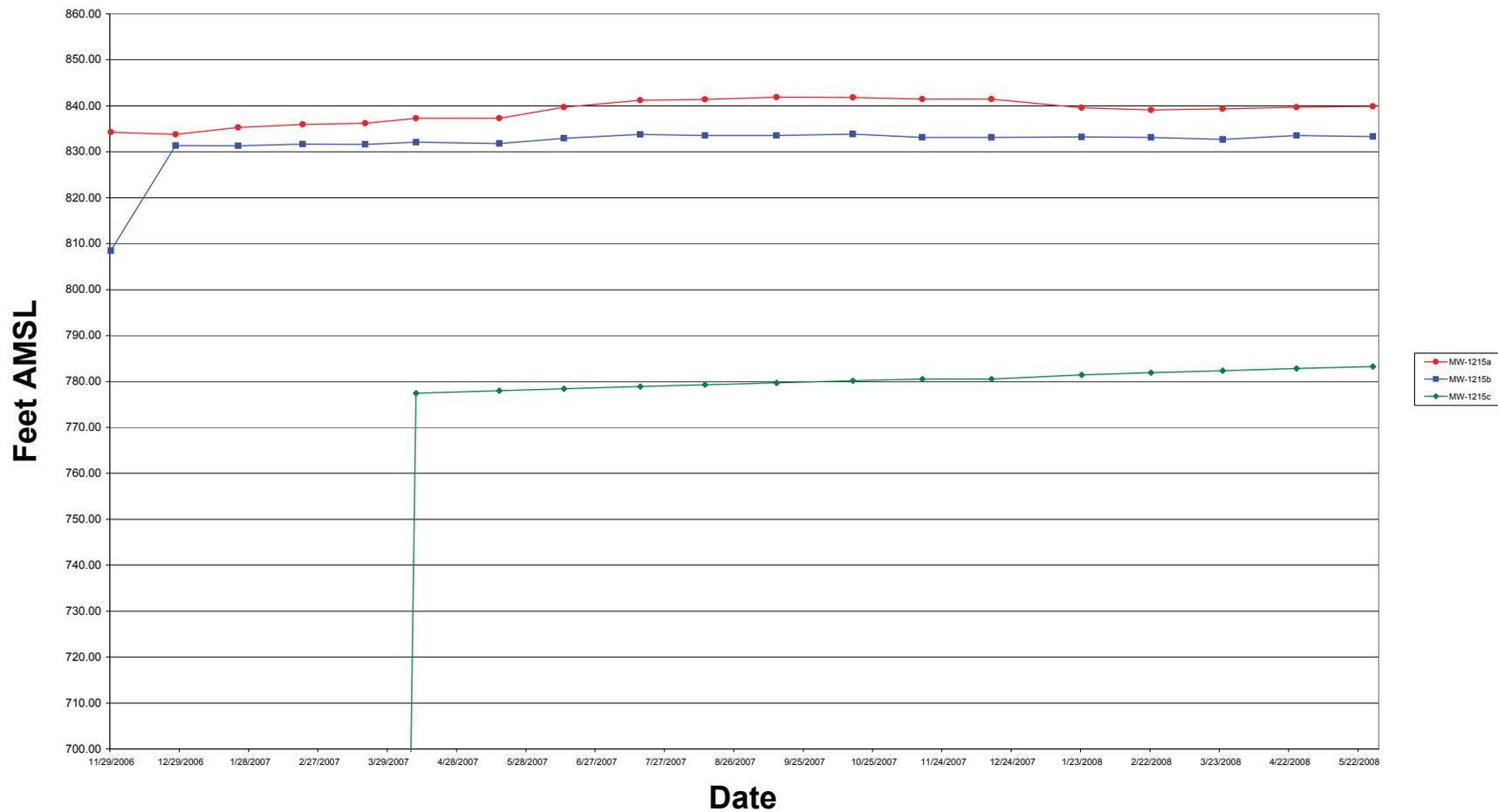
### MW-1213 Water Levels



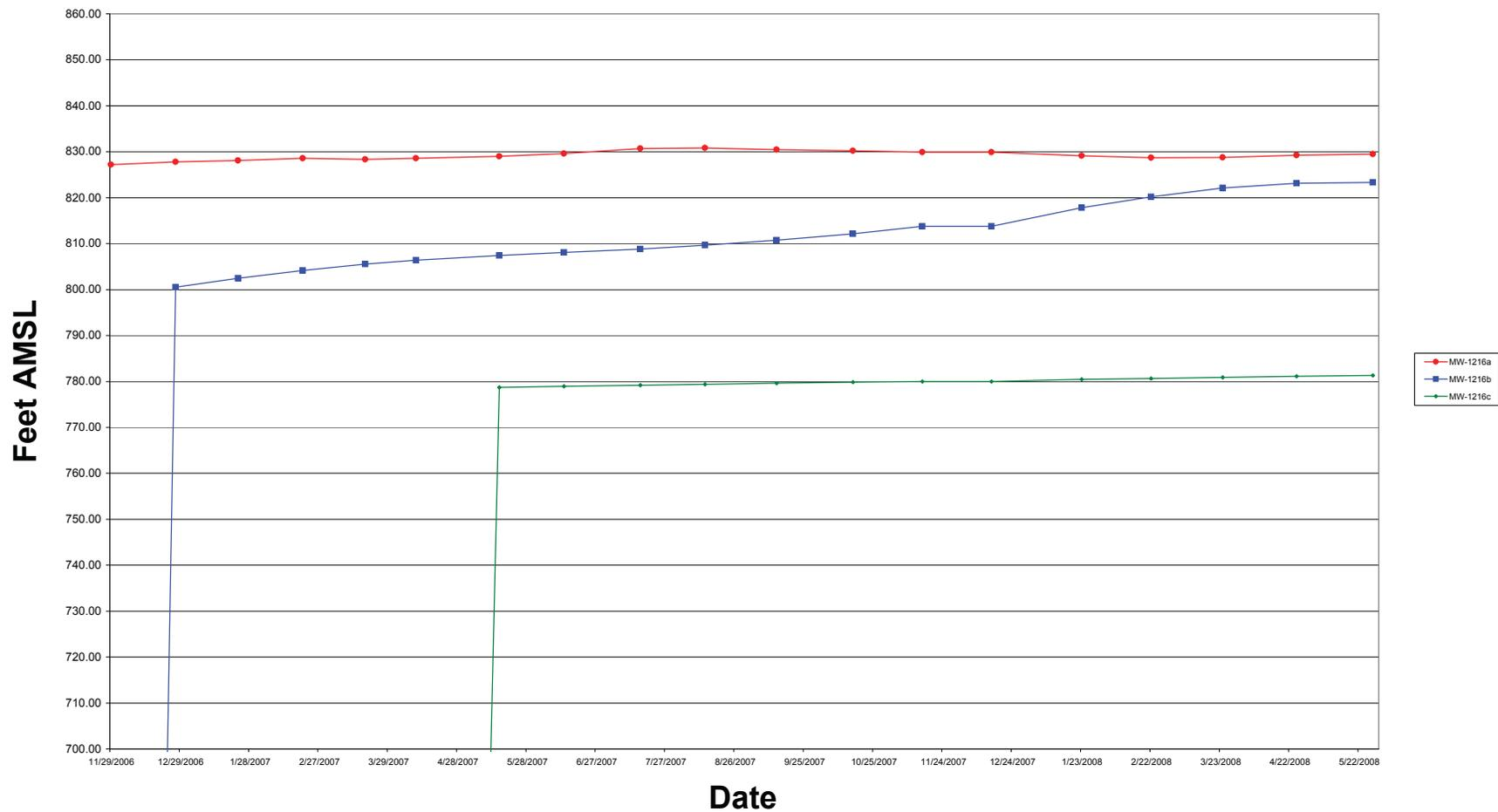
### MW-1214 Water Levels



### MW-1215 Water Levels

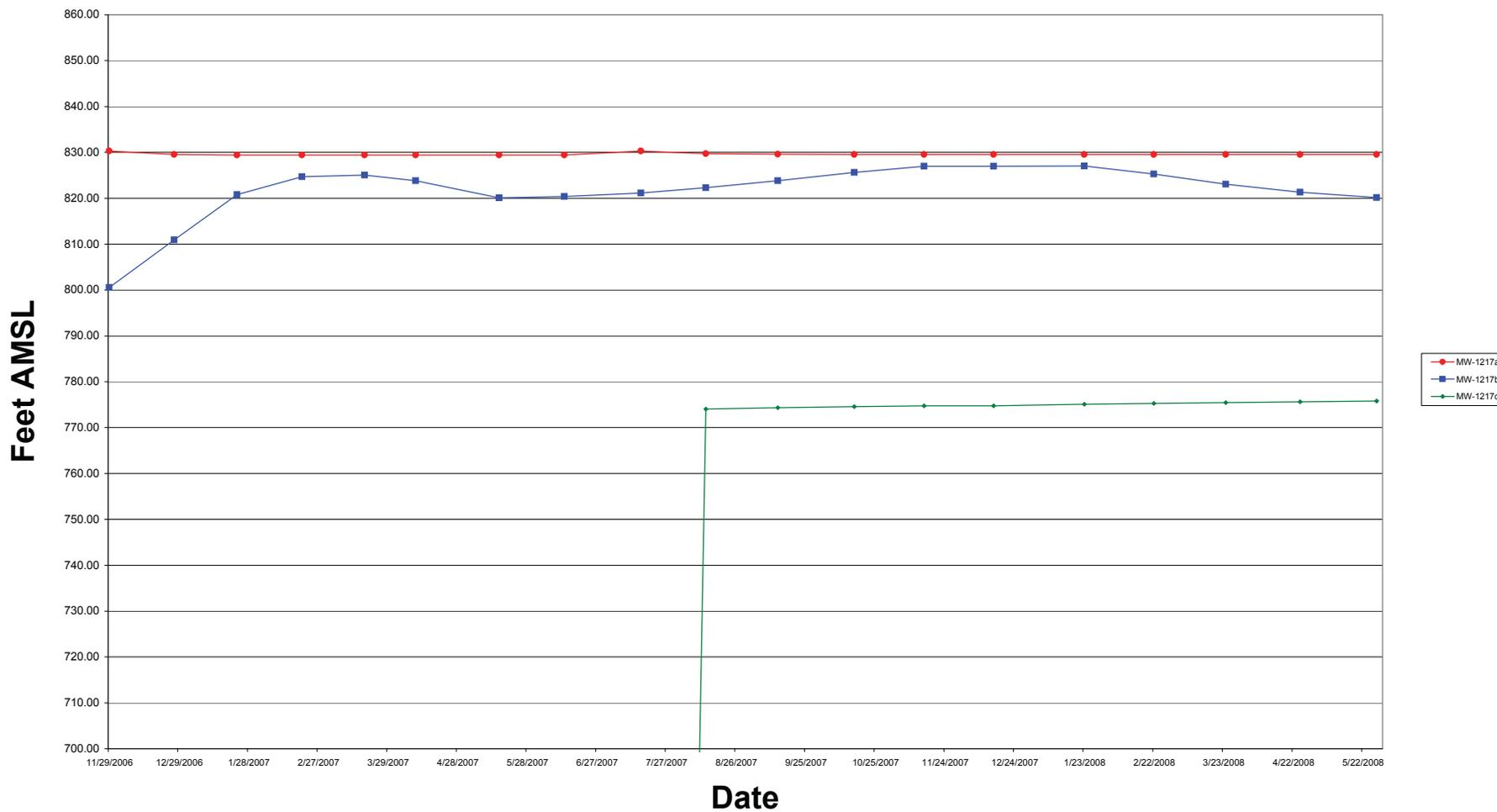


### MW-1216 Water Levels

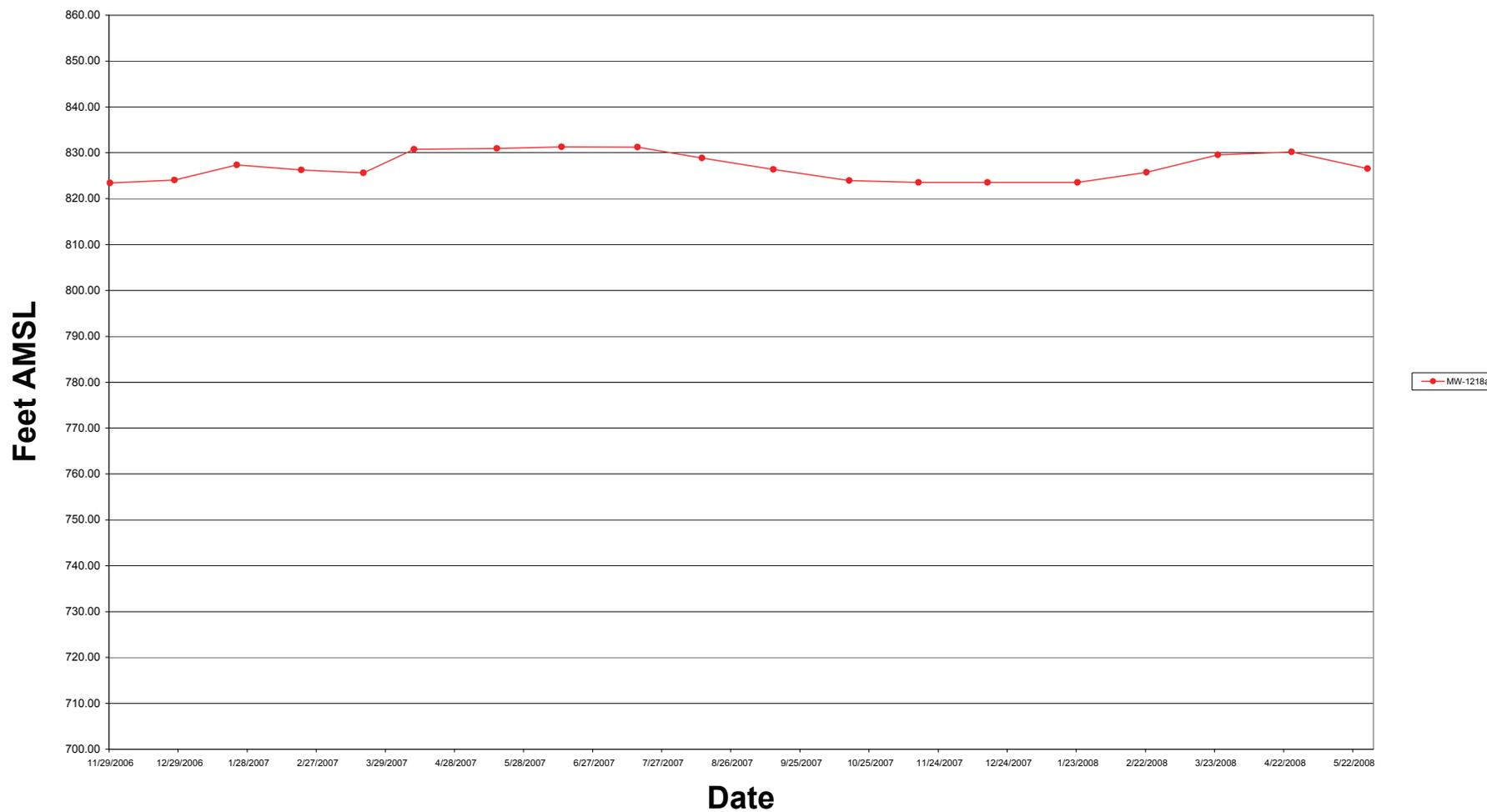




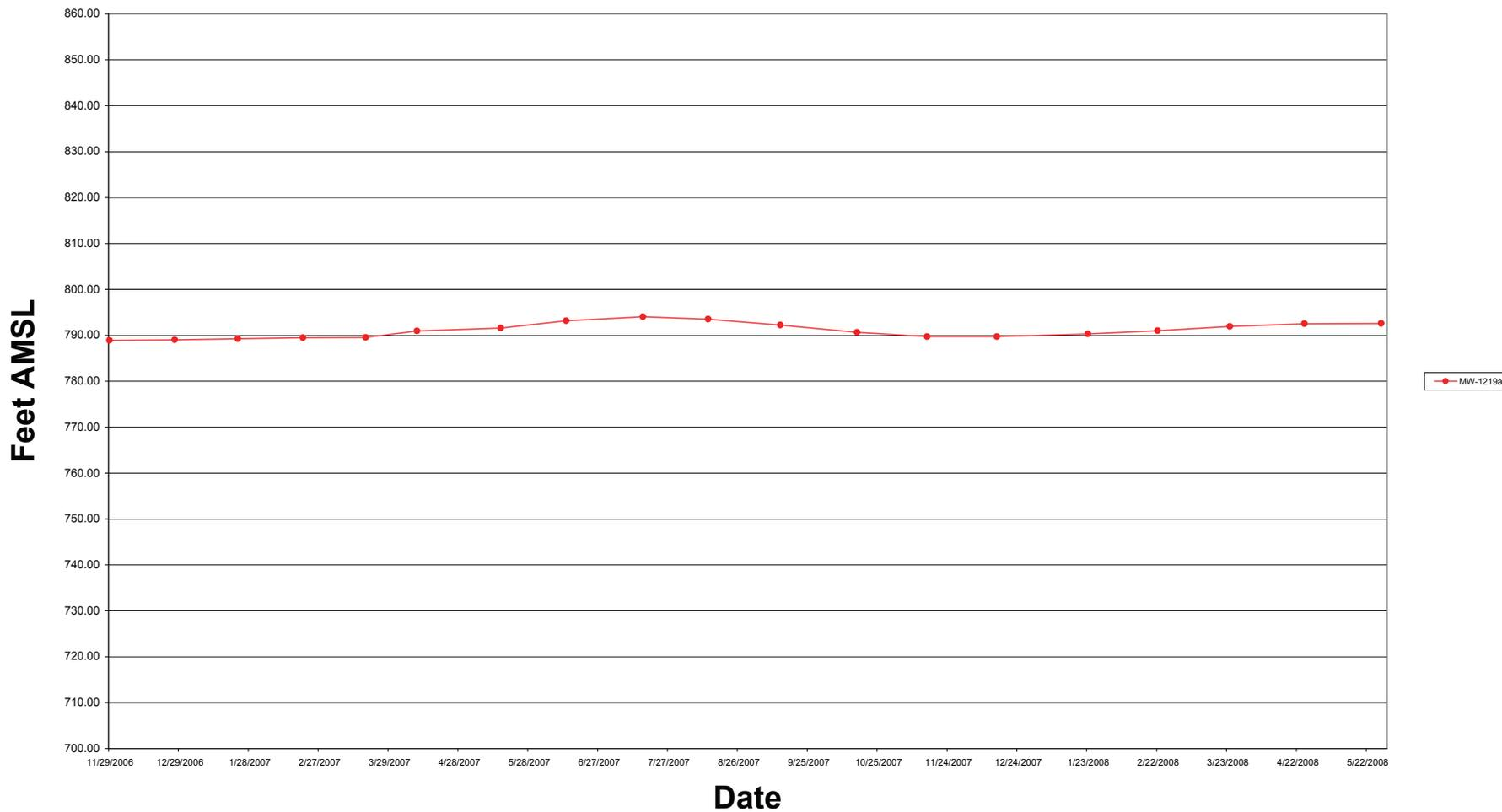
### MW-1217 Water Levels



### MW-1218 Water Levels



## MW-1219 Water Levels



Monitoring Point	TOC Elevation	Reference	Well Depth	Screen Length	Top of Screen	Btm of Screen*	Boring Depth
	(ft amsl)	(ft amsl)	(ft TOC)	(ft)	(ft amsl)	(ft amsl)	(ft bgs)
MW-1200b	851.44	848.91	57.92	20.00	813.97	793.97	55.39
MW-1200c	851.32	848.97	97.39	20.00	774.38	754.38	95.04
MW-1201a	866.02	863.19	21.78	10.00	854.69	844.69	18.95
MW-1201b	865.91	863.15	57.97	20.00	828.39	808.39	55.21
MW-1201c	865.76	863.08	87.89	20.00	798.32	778.32	85.21
MW-1202b	855.62	853.57	67.41	20.00	808.66	788.66	65.36
MW-1202c	856.17	853.86	102.64	20.00	773.98	753.98	100.33
MW-1203a	862.18	862.44	16.69	5.00	850.94	845.94	16.95
MW-1203b	861.87	862.08	50.51	20.00	831.81	811.81	50.72
MW-1203c	862.16	862.42	75.67	20.00	806.94	786.94	75.93
MW-1204a	844.31	841.87	27.77	10.00	826.99	816.99	25.33
MW-1204b	845.35	841.87	57.18	25.00	813.62	788.62	53.70
MW-1204c	844.68	842.18	93.06	20.00	772.07	752.07	90.56
MW-1205a	860.07	857.61	15.71	5.00	849.81	844.81	13.25
MW-1205b	860.25	857.97	62.71	20.00	817.99	797.99	60.43
MW-1205c	859.73	857.45	93.03	20.00	787.15	767.15	90.75
MW-1206a	835.37	833.12	27.65	10.00	818.17	808.17	25.40
MW-1206b	835.40	833.20	52.70	20.00	803.15	783.15	50.50
MW-1206c	836.05	833.08	88.95	20.00	767.55	747.55	85.98
MW-1207a	851.30	848.95	17.69	15.00	849.06	834.06	15.34
MW-1207b	851.00	848.40	48.44	20.00	823.01	803.01	45.84
MW-1207c	851.16	848.57	73.25	20.00	798.36	778.36	70.66
MW-1208a	820.08	817.43	47.60	20.00	792.93	772.93	44.95
MW-1209a	811.88	809.21	42.93	20.00	789.40	769.40	40.26
MW-1209b	811.69	808.66	68.59	20.00	763.55	743.55	65.56
MW-1209c	811.41	808.45	103.32	20.00	728.54	708.54	100.36
MW-1210b	830.64	827.97	48.18	20.00	802.91	782.91	45.51
MW-1210c	830.58	827.92	82.73	20.00	768.30	748.30	80.07
MW-1211a	813.03	810.38	52.93	20.00	780.55	760.55	50.28
MW-1211b	813.24	810.57	77.23	25.00	761.46	736.46	74.56
MW-1212a	822.59	820.04	38.24	15.00	799.80	784.80	35.69
MW-1212b	822.96	820.27	58.23	15.00	780.18	765.18	55.54
MW-1212c	822.57	819.93	88.25	20.00	754.77	734.77	85.61
MW-1213b	848.63	845.92	67.97	20.00	801.11	781.11	65.26
MW-1213c	848.31	845.55	92.92	20.00	775.84	755.84	90.16
MW-1214a	824.16	821.36	47.78	15.00	791.83	776.83	44.98
MW-1215a	850.63	847.97	18.69	5.00	837.39	832.39	16.03
MW-1215b	851.05	848.47	42.89	20.00	828.61	808.61	40.31
MW-1215c	850.34	847.77	73.33	20.00	797.46	777.46	70.76
MW-1216a	846.39	843.74	20.63	5.00	831.21	826.21	17.98
MW-1216b	846.92	844.36	48.20	20.00	819.17	799.17	45.64
MW-1216c	846.65	844.04	68.39	20.00	798.71	778.71	65.78
MW-1217a	846.98	844.35	17.75	5.00	834.68	829.68	15.12
MW-1217b	847.38	844.83	48.21	20.00	819.62	799.62	45.66
MW-1217c	846.89	844.30	72.99	20.00	794.35	774.35	70.40
MW-1218a	838.06	835.48	18.05	5.00	825.46	820.46	15.47
MW-1219a	838.72	836.35	55.74	25.00	808.43	783.43	53.37
RW-1	818.69	816.19	64.23	30.00	784.91	754.91	61.73
OW-1	819.07	816.57	60.10	25.00	784.42	759.42	57.60
OW-2	818.88	816.33	54.21	20.00	785.12	765.12	51.66
OW-3	818.30	815.80	66.50	30.00	782.25	752.25	64.00

\*Bottom of screen includes 0.45 foot (5.4 inches) for bottom cap and threads.

Bottom of Screen Elevation = Reference Elevation - Well Depth + 0.45 ft

Monitoring Point	TOC Elevation	Reference	Well Depth	Screen Length	Top of Screen	Btm of Screen*	Boring Depth
	(ft amsl)	(ft amsl)	(ft TOC)	(ft)	(ft amsl)	(ft amsl)	(ft bgs)
bre - below reference elevation							
bgs - below ground surface							
amsl - above mean sea level							
ft - feet							

**TABLE (TBDa)**  
**FIRST QUARTER CPSES WATER LEVEL MEASUREMENT TABLE**

Monitoring Point	Reference Elevation	Well Depth	11/29/2006		12/27/2006		1/23/2007	
	(ft TOC)	(ft TOC)	(ft TOC)	(ft amsl)	(ft TOC)	(ft amsl)	(ft TOC)	(ft amsl)
MW-1200b	851.44	57.92	Dry	Dry	Dry	Dry	Dry	Dry
MW-1200c	851.32	97.39	Dry	Dry	Dry	Dry	Dry	Dry
MW-1201a	866.02	21.78	20.68	845.34	16.42	849.60	15.44	850.58
MW-1201b	865.91	57.97	52.60	813.31	35.50	830.41	35.28	830.63
MW-1201c	865.76	87.89	87.63	778.13	87.62	778.14	87.62	778.14
MW-1202b	855.62	67.41	66.93	788.69	66.88	788.74	66.46	789.16
MW-1202c	856.17	102.64	Dry	Dry	Dry	Dry	Dry	Dry
MW-1203a	862.18	16.69	15.82	846.36	14.10	848.08	13.15	849.03
MW-1203b	861.87	50.51	Dry	Dry	48.64	813.23	45.78	816.09
MW-1203c	862.16	75.67	Dry	Dry	Dry	Dry	Dry	Dry
MW-1204a	844.31	27.77	24.35	819.96	21.45	822.86	20.96	823.35
MW-1204b	845.35	57.18	55.67	789.68	55.61	789.74	55.28	790.07
MW-1204c	844.68	93.06	Dry	Dry	92.35	752.33	92.24	752.44
MW-1205a	860.07	15.71	15.04	845.03	14.84	845.23	14.85	845.22
MW-1205b	860.25	62.71	Dry	Dry	Dry	Dry	Dry	Dry
MW-1205c	859.73	93.03	Dry	Dry	Dry	Dry	Dry	Dry
MW-1206a	835.37	27.65	26.97	808.40	26.88	808.49	26.81	808.56
MW-1206b	835.40	52.70	Dry	Dry	Dry	Dry	Dry	Dry
MW-1206c	836.05	88.95	Dry	Dry	88.89	747.16	88.90	747.15
MW-1207a	851.30	17.69	16.30	835.00	14.06	837.24	10.10	841.20
MW-1207b	851.00	48.44	41.85	809.15	22.32	828.68	20.84	830.16
MW-1207c	851.16	73.25	Dry	Dry	71.89	779.27	70.63	780.53
MW-1208a	820.08	47.60	38.26	781.82	39.23	780.85	38.19	781.89
MW-1209a	811.88	42.93	Dry	Dry	Dry	Dry	42.49	769.39
MW-1209b	811.69	68.59	61.08	750.61	38.51	773.18	37.01	774.68
MW-1209c	811.41	103.32	Dry	Dry	101.56	709.85	99.50	711.91
MW-1210b	830.64	48.18	Dry	Dry	Dry	Dry	Dry	Dry
MW-1210c	830.58	82.73	Dry	Dry	82.27	748.31	82.27	748.31
MW-1211a	813.03	52.93	37.70	775.33	37.94	775.09	37.67	775.36
MW-1211b	813.24	77.23	37.93	775.31	39.18	774.06	37.89	775.35
MW-1212a	822.59	38.24	36.80	785.79	35.48	787.11	35.25	787.34
MW-1212b	822.96	58.23	37.74	785.22	37.92	785.04	37.69	785.27
MW-1212c	822.57	88.25	87.50	735.07	86.92	735.65	86.49	736.08
MW-1213b	848.63	67.97	Dry	Dry	Dry	Dry	Dry	Dry
MW-1213c	848.31	92.92	91.71	756.60	91.95	756.36	91.94	756.37
MW-1214a	824.16	47.78	46.37	777.79	46.21	777.95	44.26	779.90
MW-1215a	850.63	18.69	16.37	834.26	16.84	833.79	15.38	835.25
MW-1215b	851.05	42.89	42.53	808.52	19.70	831.35	19.78	831.27
MW-1215c	850.34	73.33	Dry	Dry	Dry	Dry	Dry	Dry

Reference elevation for groundwater monitoring wells is the Top of Casing (TOC) elevation.

amsl - above mean sea level

bre - below reference elevation

**TABLE (TBDa)**  
**FIRST QUARTER CPSES WATER LEVEL MEASUREMENT TABLE**

Monitoring Point	Reference Elevation	Well Depth	11/29/2006		12/27/2006		1/23/2007	
	(ft TOC)	(ft TOC)	(ft TOC)	(ft amsl)	(ft TOC)	(ft amsl)	(ft TOC)	(ft amsl)
<b>MW-1216a</b>	846.39	20.63	19.20	<b>827.19</b>	18.60	<b>827.79</b>	18.29	<b>828.10</b>
<b>MW-1216b</b>	846.92	48.20	Dry	<b>Dry</b>	46.40	<b>800.52</b>	44.49	<b>802.43</b>
<b>MW-1216c</b>	846.65	68.39	Dry	<b>Dry</b>	Dry	<b>Dry</b>	Dry	<b>Dry</b>
<b>MW-1217a</b>	846.98	17.75	16.70	<b>830.28</b>	17.46	<b>829.52</b>	17.53	<b>829.45</b>
<b>MW-1217b</b>	847.38	48.21	46.83	<b>800.55</b>	36.44	<b>810.94</b>	26.62	<b>820.76</b>
<b>MW-1217c</b>	846.89	72.99	Dry	<b>Dry</b>	Dry	<b>Dry</b>	Dry	<b>Dry</b>
<b>MW-1218a</b>	838.06	18.05	14.65	<b>823.41</b>	14.00	<b>824.06</b>	10.71	<b>827.35</b>
<b>MW-1219a</b>	838.72	55.74	49.81	<b>788.91</b>	49.73	<b>788.99</b>	49.50	<b>789.22</b>

Reference elevation for groundwater monitoring wells is the Top of Casing (TOC) elevation.

amsl - above mean sea level

bre - below reference elevation

**TABLE (TBDb)**  
**SECOND QUARTER CPSES WATER LEVEL MEASUREMENT TABLE**

Monitoring Point	Reference Elevation	Well Depth	2/20/2007		3/19/2007		4/10/2007	
	(ft amsl)		(ft bre)	(ft TOC)	(ft amsl)	(ft TOC)	(ft amsl)	(ft bre)
MW-1200b	851.44	57.92	Dry	Dry	57.10	<b>794.34</b>	56.64	<b>794.80</b>
MW-1200c	851.32	97.39	Dry	Dry	Dry	Dry	Dry	Dry
MW-1201a	866.02	21.78	16.13	<b>849.89</b>	11.80	<b>854.22</b>	10.36	<b>855.66</b>
MW-1201b	865.91	57.97	35.14	<b>830.77</b>	34.98	<b>830.93</b>	34.79	<b>831.12</b>
MW-1201c	865.76	87.89	87.18	<b>778.58</b>	86.65	<b>779.11</b>	86.22	<b>779.54</b>
MW-1202b	855.62	67.41	65.88	<b>789.74</b>	65.26	<b>790.36</b>	64.78	<b>790.84</b>
MW-1202c	856.17	102.64	Dry	Dry	Dry	Dry	Dry	Dry
MW-1203a	862.18	16.69	12.55	<b>849.63</b>	10.75	<b>851.43</b>	7.34	<b>854.84</b>
MW-1203b	861.87	50.51	42.58	<b>819.29</b>	39.40	<b>822.47</b>	36.71	<b>825.16</b>
MW-1203c	862.16	75.67	Dry	Dry	73.81	<b>788.35</b>	73.20	<b>788.96</b>
MW-1204a	844.31	27.77	20.73	<b>823.58</b>	20.90	<b>823.41</b>	20.16	<b>824.15</b>
MW-1204b	845.35	57.18	54.72	<b>790.63</b>	54.19	<b>791.16</b>	53.70	<b>791.65</b>
MW-1204c	844.68	93.06	92.05	<b>752.63</b>	91.93	<b>752.75</b>	91.84	<b>752.84</b>
MW-1205a	860.07	15.71	14.92	<b>845.15</b>	14.98	<b>845.09</b>	15.00	<b>845.07</b>
MW-1205b	860.25	62.71	62.01	<b>798.24</b>	61.67	<b>798.58</b>	61.41	<b>798.84</b>
MW-1205c	859.73	93.03	Dry	Dry	Dry	Dry	Dry	Dry
MW-1206a	835.37	27.65	26.80	<b>808.57</b>	26.79	<b>808.58</b>	26.79	<b>808.58</b>
MW-1206b	835.40	52.70	Dry	Dry	Dry	Dry	Dry	Dry
MW-1206c	836.05	88.95	88.90	<b>747.15</b>	88.90	<b>747.15</b>	Dry	Dry
MW-1207a	851.30	17.69	11.22	<b>840.08</b>	10.96	<b>840.34</b>	10.31	<b>840.99</b>
MW-1207b	851.00	48.44	21.83	<b>829.17</b>	21.65	<b>829.35</b>	19.45	<b>831.55</b>
MW-1207c	851.16	73.25	69.25	<b>781.91</b>	67.93	<b>783.23</b>	66.82	<b>784.34</b>
MW-1208a	820.08	47.60	38.15	<b>781.93</b>	38.16	<b>781.92</b>	38.11	<b>781.97</b>
MW-1209a	811.88	42.93	41.41	<b>770.47</b>	40.26	<b>771.62</b>	39.37	<b>772.51</b>
MW-1209b	811.69	68.59	36.53	<b>775.16</b>	36.33	<b>775.36</b>	36.32	<b>775.37</b>
MW-1209c	811.41	103.32	97.36	<b>714.05</b>	95.25	<b>716.16</b>	93.52	<b>717.89</b>
MW-1210b	830.64	48.18	47.26	<b>783.38</b>	46.59	<b>784.05</b>	46.14	<b>784.50</b>
MW-1210c	830.58	82.73	82.25	<b>748.33</b>	82.25	<b>748.33</b>	82.25	<b>748.33</b>
MW-1211a	813.03	52.93	37.78	<b>775.25</b>	37.75	<b>775.28</b>	37.76	<b>775.27</b>
MW-1211b	813.24	77.23	38.01	<b>775.23</b>	37.99	<b>775.25</b>	38.00	<b>775.24</b>
MW-1212a	822.59	38.24	35.04	<b>787.55</b>	35.11	<b>787.48</b>	34.84	<b>787.75</b>
MW-1212b	822.96	58.23	38.11	<b>784.85</b>	38.42	<b>784.54</b>	38.02	<b>784.94</b>
MW-1212c	822.57	88.25	86.02	<b>736.55</b>	85.58	<b>736.99</b>	85.23	<b>737.34</b>
MW-1213b	848.63	67.97	67.23	<b>781.40</b>	66.36	<b>782.27</b>	65.61	<b>783.02</b>
MW-1213c	848.31	92.92	91.90	<b>756.41</b>	91.90	<b>756.41</b>	91.86	<b>756.45</b>
MW-1214a	824.16	47.78	43.44	<b>780.72</b>	44.84	<b>779.32</b>	42.10	<b>782.06</b>
MW-1215a	850.63	18.69	14.70	<b>835.93</b>	14.42	<b>836.21</b>	13.36	<b>837.27</b>
MW-1215b	851.05	42.89	19.41	<b>831.64</b>	19.45	<b>831.60</b>	18.95	<b>832.10</b>
MW-1215c	850.34	73.33	Dry	Dry	Dry	Dry	72.88	<b>777.46</b>

Reference elevation for groundwater monitoring wells is the Top of Casing (TOC) elevation.  
amsl - above mean sea level  
bre - below reference elevation



**TABLE (TBDb)**  
**SECOND QUARTER CPSES WATER LEVEL MEASUREMENT TABLE**

Monitoring Point	Reference Elevation	Well Depth	2/20/2007		3/19/2007		4/10/2007	
	(ft amsl)		(ft bre)	(ft TOC)	(ft amsl)	(ft TOC)	(ft amsl)	(ft bre)
<b>MW-1216a</b>	846.39	20.63	17.82	<b>828.57</b>	18.04	<b>828.35</b>	17.80	<b>828.59</b>
<b>MW-1216b</b>	846.92	48.20	42.76	<b>804.16</b>	41.41	<b>805.51</b>	40.55	<b>806.37</b>
<b>MW-1216c</b>	846.65	68.39	Dry	<b>Dry</b>	Dry	<b>Dry</b>	Dry	<b>Dry</b>
<b>MW-1217a</b>	846.98	17.75	17.53	<b>829.45</b>	17.53	<b>829.45</b>	17.53	<b>829.45</b>
<b>MW-1217b</b>	847.38	48.21	22.66	<b>824.72</b>	22.32	<b>825.06</b>	23.56	<b>823.82</b>
<b>MW-1217c</b>	846.89	72.99	Dry	<b>Dry</b>	Dry	<b>Dry</b>	Dry	<b>Dry</b>
<b>MW-1218a</b>	838.06	18.05	11.82	<b>826.24</b>	12.44	<b>825.62</b>	7.28	<b>830.78</b>
<b>MW-1219a</b>	838.72	55.74	49.25	<b>789.47</b>	49.20	<b>789.52</b>	47.76	<b>790.96</b>

Reference elevation for groundwater monitoring wells is the Top of Casing (TOC) elevation.  
amsl - above mean sea level  
bre - below reference elevation

**TABLE (TBDA)  
THIRD QUARTER CPSES WATER LEVEL MEASUREMENT TABLE**

Monitoring Point	Reference Elevation	Well Depth	5/16/2007		6/13/2007		7/16/2007	
	(ft amsl)		(ft bre)	(ft bre)	(ft amsl)	(ft bre)	(ft amsl)	(ft bre)
MW-1200b	851.44	57.92	55.88	<b>795.56</b>	55.36	<b>796.08</b>	54.89	<b>796.55</b>
MW-1200c	851.32	97.39	Dry	<b>Dry</b>	97.32	<b>754.00</b>	97.25	<b>754.07</b>
MW-1201a	866.02	21.78	9.79	<b>856.23</b>	8.52	<b>857.50</b>	7.38	<b>858.64</b>
MW-1201b	865.91	57.97	35.21	<b>830.70</b>	34.96	<b>830.95</b>	34.96	<b>830.95</b>
MW-1201c	865.76	87.89	85.53	<b>780.23</b>	85.01	<b>780.75</b>	84.39	<b>781.37</b>
MW-1202b	855.62	67.41	64.00	<b>791.62</b>	63.35	<b>792.27</b>	62.65	<b>792.97</b>
MW-1202c	856.17	102.64	Dry	<b>Dry</b>	Dry	<b>Dry</b>	Dry	<b>Dry</b>
MW-1203a	862.18	16.69	7.17	<b>855.01</b>	7.00	<b>855.18</b>	5.00	<b>857.18</b>
MW-1203b	861.87	50.51	33.64	<b>828.23</b>	31.77	<b>830.10</b>	29.67	<b>832.20</b>
MW-1203c	862.16	75.67	72.22	<b>789.94</b>	71.45	<b>790.71</b>	70.51	<b>791.65</b>
MW-1204a	844.31	27.77	20.14	<b>824.17</b>	19.30	<b>825.01</b>	19.27	<b>825.04</b>
MW-1204b	845.35	57.18	52.81	<b>792.54</b>	52.10	<b>793.25</b>	51.15	<b>794.20</b>
MW-1204c	844.68	93.06	91.60	<b>753.08</b>	91.38	<b>753.30</b>	91.00	<b>753.68</b>
MW-1205a	860.07	15.71	14.55	<b>845.52</b>	12.54	<b>847.53</b>	9.94	<b>850.13</b>
MW-1205b	860.25	62.71	60.99	<b>799.26</b>	60.68	<b>799.57</b>	60.27	<b>799.98</b>
MW-1205c	859.73	93.03	Dry	<b>Dry</b>	Dry	<b>Dry</b>	Dry	<b>Dry</b>
MW-1206a	835.37	27.65	26.81	<b>808.56</b>	26.78	<b>808.59</b>	20.30	<b>815.07</b>
MW-1206b	835.40	52.70	Dry	<b>Dry</b>	Dry	<b>Dry</b>	Dry	<b>Dry</b>
MW-1206c	836.05	88.95	88.08	<b>747.97</b>	87.82	<b>748.23</b>	87.52	<b>748.53</b>
MW-1207a	851.30	17.69	10.97	<b>840.33</b>	10.96	<b>840.34</b>	10.76	<b>840.54</b>
MW-1207b	851.00	48.44	22.71	<b>828.29</b>	21.55	<b>829.45</b>	20.52	<b>830.48</b>
MW-1207c	851.16	73.25	65.08	<b>786.08</b>	63.72	<b>787.44</b>	62.27	<b>788.89</b>
MW-1208a	820.08	47.60	38.14	<b>781.94</b>	36.60	<b>783.48</b>	34.73	<b>785.35</b>
MW-1209a	811.88	42.93	37.76	<b>774.12</b>	28.60	<b>783.28</b>	26.43	<b>785.45</b>
MW-1209b	811.69	68.59	36.50	<b>775.19</b>	36.55	<b>775.14</b>	36.60	<b>775.09</b>
MW-1209c	811.41	103.32	90.77	<b>720.64</b>	88.71	<b>722.70</b>	86.36	<b>725.05</b>
MW-1210b	830.64	48.18	45.56	<b>785.08</b>	45.20	<b>785.44</b>	44.90	<b>785.74</b>
MW-1210c	830.58	82.73	82.24	<b>748.34</b>	82.24	<b>748.34</b>	82.22	<b>748.36</b>
MW-1211a	813.03	52.93	37.86	<b>775.17</b>	37.96	<b>775.07</b>	37.97	<b>775.06</b>
MW-1211b	813.24	77.23	38.10	<b>775.14</b>	38.19	<b>775.05</b>	38.21	<b>775.03</b>
MW-1212a	822.59	38.24	35.30	<b>787.29</b>	34.70	<b>787.89</b>	34.10	<b>788.49</b>
MW-1212b	822.96	58.23	37.87	<b>785.09</b>	38.46	<b>784.50</b>	38.41	<b>784.55</b>
MW-1212c	822.57	88.25	84.69	<b>737.88</b>	84.28	<b>738.29</b>	83.79	<b>738.78</b>
MW-1213b	848.63	67.97	64.42	<b>784.21</b>	63.41	<b>785.22</b>	62.21	<b>786.42</b>
MW-1213c	848.31	92.92	91.83	<b>756.48</b>	91.80	<b>756.51</b>	91.77	<b>756.54</b>
MW-1214a	824.16	47.78	40.79	<b>783.37</b>	40.02	<b>784.14</b>	40.35	<b>783.81</b>
MW-1215a	850.63	18.69	13.37	<b>837.26</b>	10.93	<b>839.70</b>	9.45	<b>841.18</b>

Reference elevation for groundwater monitoring wells is the Top of Casing (TOC) elevation.

amsl - above mean sea level

bre - below reference elevation

**TABLE (TBDA)  
THIRD QUARTER CPSES WATER LEVEL MEASUREMENT TABLE**

Monitoring Point	Reference Elevation	Well Depth	5/16/2007		6/13/2007		7/16/2007	
	(ft amsl)	(ft bre)	(ft bre)	(ft amsl)	(ft bre)	(ft amsl)	(ft bre)	(ft amsl)
MW-1215b	851.05	42.89	19.25	<b>831.80</b>	18.14	<b>832.91</b>	17.31	<b>833.74</b>
MW-1215c	850.34	73.33	72.35	<b>777.99</b>	71.94	<b>778.40</b>	71.45	<b>778.89</b>
MW-1216a	846.39	20.63	17.40	<b>828.99</b>	16.77	<b>829.62</b>	15.70	<b>830.69</b>
MW-1216b	846.92	48.20	39.50	<b>807.42</b>	38.82	<b>808.10</b>	38.09	<b>808.83</b>
MW-1216c	846.65	68.39	67.92	<b>778.73</b>	67.69	<b>778.96</b>	67.45	<b>779.20</b>
MW-1217a	846.98	17.75	17.53	<b>829.45</b>	17.54	<b>829.44</b>	16.67	<b>830.31</b>
MW-1217b	847.38	48.21	27.30	<b>820.08</b>	27.00	<b>820.38</b>	26.25	<b>821.13</b>
MW-1217c	846.89	72.99	Dry	<b>Dry</b>	Dry	<b>Dry</b>	Dry	<b>Dry</b>
MW-1218a	838.06	18.05	7.09	<b>830.97</b>	6.74	<b>831.32</b>	6.83	<b>831.23</b>
MW-1219a	838.72	55.74	47.14	<b>791.58</b>	45.58	<b>793.14</b>	44.68	<b>794.04</b>

Reference elevation for groundwater monitoring wells is the Top of Casing (TOC) elevation.  
amsl - above mean sea level  
bre - below reference elevation

**TABLE (TBDA)  
FOURTH QUARTER CPSES WATER LEVEL MEASUREMENT TABLE**

Monitoring Point	Reference Elevation	Well Depth (ft bre)	8/13/2007		9/13/2007		10/16/2007		11/15/2007		Dec '07		1/23/2008	
	(ft amsl)		(ft bre)	(ft bre)	(ft amsl)	(ft bre)	(ft amsl)	(ft bre)	(ft amsl)	(ft bre)	(ft amsl)	(ft bre)	(ft amsl)	(ft bre)
MW-1200b	851.44	57.92	54.57	<b>796.87</b>	54.22	<b>797.22</b>	53.97	<b>797.47</b>	53.78	<b>797.66</b>	53.78	<b>797.66</b>	53.35	<b>798.09</b>
MW-1200c	851.32	97.39	97.26	<b>754.06</b>	97.26	<b>754.06</b>	97.26	<b>754.06</b>	97.28	<b>754.04</b>	97.28	<b>754.04</b>	97.28	<b>754.04</b>
MW-1201a	866.02	21.78	8.45	<b>857.57</b>	9.16	<b>856.86</b>	10.01	<b>856.01</b>	10.60	<b>855.42</b>	10.60	<b>855.42</b>	10.69	<b>855.33</b>
MW-1201b	865.91	57.97	35.59	<b>830.32</b>	35.16	<b>830.75</b>	35.01	<b>830.90</b>	35.56	<b>830.35</b>	35.56	<b>830.35</b>	34.72	<b>831.19</b>
MW-1201c	865.76	87.89	83.91	<b>781.85</b>	83.38	<b>782.38</b>	82.80	<b>782.96</b>	82.31	<b>783.45</b>	82.31	<b>783.45</b>	81.12	<b>784.64</b>
MW-1202b	855.62	67.41	62.06	<b>793.56</b>	60.41	<b>795.21</b>	60.78	<b>794.84</b>	60.10	<b>795.52</b>	60.10	<b>795.52</b>	58.52	<b>797.10</b>
MW-1202c	856.17	102.64	Dry	<b>Dry</b>	Dry	<b>Dry</b>	Dry	<b>Dry</b>	Dry	<b>Dry</b>	Dry	<b>Dry</b>	Dry	<b>Dry</b>
MW-1203a	862.18	16.69	5.92	<b>856.26</b>	7.54	<b>854.64</b>	9.06	<b>853.12</b>	9.23	<b>852.95</b>	9.23	<b>852.95</b>	8.19	<b>853.99</b>
MW-1203b	861.87	50.51	28.23	<b>833.64</b>	27.44	<b>834.43</b>	26.76	<b>835.11</b>	26.30	<b>835.57</b>	26.30	<b>835.57</b>	25.18	<b>836.69</b>
MW-1203c	862.16	75.67	69.71	<b>792.45</b>	68.84	<b>793.32</b>	67.97	<b>794.19</b>	67.20	<b>794.96</b>	67.20	<b>794.96</b>	65.49	<b>796.67</b>
MW-1204a	844.31	27.77	19.35	<b>824.96</b>	19.62	<b>824.69</b>	19.93	<b>824.38</b>	20.14	<b>824.17</b>	20.14	<b>824.17</b>	20.40	<b>823.91</b>
MW-1204b	845.35	57.18	50.42	<b>794.93</b>	49.70	<b>795.65</b>	48.78	<b>796.57</b>	48.12	<b>797.23</b>	48.12	<b>797.23</b>	46.57	<b>798.78</b>
MW-1204c	844.68	93.06	90.61	<b>754.07</b>	90.35	<b>754.33</b>	90.14	<b>754.54</b>	89.94	<b>754.74</b>	89.94	<b>754.74</b>	89.49	<b>755.19</b>
MW-1205a	860.07	15.71	9.98	<b>850.09</b>	9.91	<b>850.16</b>	10.53	<b>849.54</b>	11.67	<b>848.40</b>	11.67	<b>848.40</b>	14.01	<b>846.06</b>
MW-1205b	860.25	62.71	59.97	<b>800.28</b>	59.65	<b>800.60</b>	59.30	<b>800.95</b>	59.00	<b>801.25</b>	59.00	<b>801.25</b>	57.99	<b>802.26</b>
MW-1205c	859.73	93.03	Dry	<b>Dry</b>	Dry	<b>Dry</b>	Dry	<b>Dry</b>	Dry	<b>Dry</b>	Dry	<b>Dry</b>	Dry	<b>Dry</b>
MW-1206a	835.37	27.65	20.57	<b>814.80</b>	20.76	<b>814.61</b>	20.91	<b>814.46</b>	21.03	<b>814.34</b>	21.03	<b>814.34</b>	21.32	<b>814.05</b>
MW-1206b	835.40	52.70	52.24	<b>783.16</b>	52.08	<b>783.32</b>	51.93	<b>783.47</b>	51.82	<b>783.58</b>	51.82	<b>783.58</b>	51.57	<b>783.83</b>
MW-1206c	836.05	88.95	87.25	<b>748.80</b>	86.95	<b>749.10</b>	86.64	<b>749.41</b>	86.35	<b>749.70</b>	86.35	<b>749.70</b>	85.72	<b>750.33</b>
MW-1207a	851.30	17.69	11.41	<b>839.89</b>	11.35	<b>839.95</b>	11.55	<b>839.75</b>	11.69	<b>839.61</b>	11.69	<b>839.61</b>	11.77	<b>839.53</b>
MW-1207b	851.00	48.44	22.99	<b>828.01</b>	23.34	<b>827.66</b>	24.05	<b>826.95</b>	24.51	<b>826.49</b>	24.51	<b>826.49</b>	22.28	<b>828.72</b>
MW-1207c	851.16	73.25	61.11	<b>790.05</b>	59.82	<b>791.34</b>	58.54	<b>792.62</b>	57.42	<b>793.74</b>	57.42	<b>793.74</b>	54.73	<b>796.43</b>
MW-1208a	820.08	47.60	34.52	<b>785.56</b>	35.13	<b>784.95</b>	35.74	<b>784.34</b>	36.20	<b>783.88</b>	36.20	<b>783.88</b>	36.52	<b>783.56</b>
MW-1209a	811.88	42.93	26.30	<b>785.58</b>	26.95	<b>784.93</b>	27.58	<b>784.30</b>	28.09	<b>783.79</b>	28.09	<b>783.79</b>	28.33	<b>783.55</b>
MW-1209b	811.69	68.59	36.72	<b>774.97</b>	36.56	<b>775.13</b>	36.52	<b>775.17</b>	36.58	<b>775.11</b>	36.58	<b>775.11</b>	36.93	<b>774.76</b>
MW-1209c	811.41	103.32	84.49	<b>726.92</b>	82.17	<b>729.24</b>	79.45	<b>731.96</b>	77.17	<b>734.24</b>	77.17	<b>734.24</b>	72.13	<b>739.28</b>
MW-1210b	830.64	48.18	44.69	<b>785.95</b>	44.55	<b>786.09</b>	44.45	<b>786.19</b>	44.39	<b>786.25</b>	44.39	<b>786.25</b>	44.00	<b>786.64</b>
MW-1210c	830.58	82.73	82.20	<b>748.38</b>	82.20	<b>748.38</b>	82.21	<b>748.37</b>	82.21	<b>748.37</b>	82.21	<b>748.37</b>	82.24	<b>748.34</b>
MW-1211a	813.03	52.93	38.00	<b>775.03</b>	37.91	<b>775.12</b>	37.82	<b>775.21</b>	37.87	<b>775.16</b>	37.87	<b>775.16</b>	38.25	<b>774.78</b>
MW-1211b	813.24	77.23	38.22	<b>775.02</b>	38.14	<b>775.10</b>	38.05	<b>775.19</b>	38.11	<b>775.13</b>	38.11	<b>775.13</b>	38.48	<b>774.76</b>
MW-1212a	822.59	38.24	35.26	<b>787.33</b>	35.32	<b>787.27</b>	35.38	<b>787.21</b>	35.73	<b>786.86</b>	35.73	<b>786.86</b>	35.20	<b>787.39</b>
MW-1212b	822.96	58.23	38.88	<b>784.08</b>	38.21	<b>784.75</b>	37.63	<b>785.33</b>	39.23	<b>783.73</b>	39.23	<b>783.73</b>	38.72	<b>784.24</b>
MW-1212c	822.57	88.25	83.39	<b>739.18</b>	82.93	<b>739.64</b>	82.41	<b>740.16</b>	81.98	<b>740.59</b>	81.98	<b>740.59</b>	81.04	<b>741.53</b>
MW-1213b	848.63	67.97	61.19	<b>787.44</b>	60.11	<b>788.52</b>	59.02	<b>789.61</b>	58.05	<b>790.58</b>	58.05	<b>790.58</b>	55.89	<b>792.74</b>
MW-1213c	848.31	92.92	91.75	<b>756.56</b>	91.72	<b>756.59</b>	91.68	<b>756.63</b>	91.65	<b>756.66</b>	91.65	<b>756.66</b>	91.45	<b>756.86</b>
MW-1214a	824.16	47.78	41.65	<b>782.51</b>	43.79	<b>780.37</b>	45.69	<b>778.47</b>	46.36	<b>777.80</b>	46.36	<b>777.80</b>	46.35	<b>777.81</b>
MW-1215a	850.63	18.69	9.22	<b>841.41</b>	8.74	<b>841.89</b>	8.82	<b>841.81</b>	9.21	<b>841.42</b>	9.21	<b>841.42</b>	11.06	<b>839.57</b>

Reference elevation for groundwater monitoring wells is the Top of Casing (TOC) elevation.

amsl - above mean sea level

bre - below reference elevation

**TABLE (TBDA)  
FOURTH QUARTER CPSES WATER LEVEL MEASUREMENT TABLE**

Monitoring Point	Reference Elevation	Well Depth	8/13/2007		9/13/2007		10/16/2007		11/15/2007		Dec '07		1/23/2008	
	(ft amsl)		(ft bre)	(ft bre)	(ft amsl)	(ft bre)	(ft amsl)	(ft bre)	(ft amsl)	(ft bre)	(ft amsl)	(ft bre)	(ft amsl)	(ft bre)
MW-1215b	851.05	42.89	17.50	<b>833.55</b>	17.51	<b>833.54</b>	17.21	<b>833.84</b>	17.93	<b>833.12</b>	17.93	<b>833.12</b>	17.81	<b>833.24</b>
MW-1215c	850.34	73.33	71.06	<b>779.28</b>	70.65	<b>779.69</b>	70.20	<b>780.14</b>	69.82	<b>780.52</b>	69.82	<b>780.52</b>	68.89	<b>781.45</b>
MW-1216a	846.39	20.63	15.57	<b>830.82</b>	15.92	<b>830.47</b>	16.21	<b>830.18</b>	16.52	<b>829.87</b>	16.52	<b>829.87</b>	17.26	<b>829.13</b>
MW-1216b	846.92	48.20	37.30	<b>809.62</b>	36.21	<b>810.71</b>	34.81	<b>812.11</b>	33.19	<b>813.73</b>	33.19	<b>813.73</b>	29.10	<b>817.82</b>
MW-1216c	846.65	68.39	67.28	<b>779.37</b>	67.05	<b>779.60</b>	66.83	<b>779.82</b>	66.65	<b>780.00</b>	66.65	<b>780.00</b>	66.20	<b>780.45</b>
MW-1217a	846.98	17.75	17.28	<b>829.70</b>	17.41	<b>829.57</b>	17.44	<b>829.54</b>	17.44	<b>829.54</b>	17.44	<b>829.54</b>	17.46	<b>829.52</b>
MW-1217b	847.38	48.21	25.10	<b>822.28</b>	23.55	<b>823.83</b>	21.74	<b>825.64</b>	20.38	<b>827.00</b>	20.38	<b>827.00</b>	20.36	<b>827.02</b>
MW-1217c	846.89	72.99	72.85	<b>774.04</b>	72.53	<b>774.36</b>	72.31	<b>774.58</b>	72.14	<b>774.75</b>	72.14	<b>774.75</b>	71.79	<b>775.10</b>
MW-1218a	838.06	18.05	9.22	<b>828.84</b>	11.70	<b>826.36</b>	14.10	<b>823.96</b>	14.53	<b>823.53</b>	14.53	<b>823.53</b>	14.54	<b>823.52</b>
MW-1219a	838.72	55.74	45.22	<b>793.50</b>	46.47	<b>792.25</b>	48.06	<b>790.66</b>	48.99	<b>789.73</b>	48.99	<b>789.73</b>	48.41	<b>790.31</b>
Groundwater levels not measured in December 2007. Measurements from November 2007 were used for December 2007 as placeholders														

Reference elevation for groundwater monitoring wells is the Top of Casing (TOC) elevation.  
amsl - above mean sea level  
bre - below reference elevation

**TABLE (TBDA)  
FOURTH QUARTER CPSES WATER LEVEL MEASUREMENT TABLE**

Monitoring Point	Reference Elevation	2/22/2008		3/24/2008		4/25/2008		5/28/2008	
	(ft amsl)	(ft bre)	(ft amsl)	(ft bre)	(ft amsl)	(ft bre)	(ft amsl)	(ft bre)	(ft amsl)
MW-1200b	851.44	52.99	<b>798.45</b>	52.46	<b>798.98</b>	51.90	<b>799.54</b>	51.40	<b>800.04</b>
MW-1200c	851.32	97.25	<b>754.07</b>	97.25	<b>754.07</b>	97.25	<b>754.07</b>	97.25	<b>754.07</b>
MW-1201a	866.02	10.54	<b>855.48</b>	9.55	<b>856.47</b>	9.10	<b>856.92</b>	10.14	<b>855.88</b>
MW-1201b	865.91	34.31	<b>831.60</b>	34.49	<b>831.42</b>	34.16	<b>831.75</b>	34.45	<b>831.46</b>
MW-1201c	865.76	80.56	<b>785.20</b>	80.02	<b>785.74</b>	79.39	<b>786.37</b>	78.82	<b>786.94</b>
MW-1202b	855.62	57.91	<b>797.71</b>	57.27	<b>798.35</b>	56.66	<b>798.96</b>	56.10	<b>799.52</b>
MW-1202c	856.17	102.04	<b>754.13</b>	101.92	<b>754.25</b>	101.81	<b>754.36</b>	101.71	<b>754.46</b>
MW-1203a	862.18	8.05	<b>854.13</b>	6.14	<b>856.04</b>	5.75	<b>856.43</b>	6.30	<b>855.88</b>
MW-1203b	861.87	24.70	<b>837.17</b>	24.61	<b>837.26</b>	24.66	<b>837.21</b>	25.10	<b>836.77</b>
MW-1203c	862.16	64.79	<b>797.37</b>	64.04	<b>798.12</b>	63.31	<b>798.85</b>	62.59	<b>799.57</b>
MW-1204a	844.31	20.51	<b>823.80</b>	20.22	<b>824.09</b>	19.86	<b>824.45</b>	19.82	<b>824.49</b>
MW-1204b	845.35	45.97	<b>799.38</b>	45.31	<b>800.04</b>	44.62	<b>800.73</b>	43.99	<b>801.36</b>
MW-1204c	844.68	89.14	<b>755.54</b>	88.83	<b>755.85</b>	88.47	<b>756.21</b>	88.19	<b>756.49</b>
MW-1205a	860.07	14.31	<b>845.76</b>	14.47	<b>845.60</b>	14.42	<b>845.65</b>	13.77	<b>846.30</b>
MW-1205b	860.25	57.50	<b>802.75</b>	56.94	<b>803.31</b>	56.43	<b>803.82</b>	55.96	<b>804.29</b>
MW-1205c	859.73	Dry	<b>Dry</b>	Dry	<b>Dry</b>	Dry	<b>Dry</b>	Dry	<b>Dry</b>
MW-1206a	835.37	21.42	<b>813.95</b>	21.58	<b>813.79</b>	21.70	<b>813.67</b>	21.75	<b>813.62</b>
MW-1206b	835.40	51.43	<b>783.97</b>	51.25	<b>784.15</b>	50.74	<b>784.66</b>	50.36	<b>785.04</b>
MW-1206c	836.05	85.41	<b>750.64</b>	85.14	<b>750.91</b>	84.80	<b>751.25</b>	84.54	<b>751.51</b>
MW-1207a	851.30	11.21	<b>840.09</b>	9.78	<b>841.52</b>	9.62	<b>841.68</b>	11.49	<b>839.81</b>
MW-1207b	851.00	22.07	<b>828.93</b>	19.63	<b>831.37</b>	19.84	<b>831.16</b>	21.60	<b>829.40</b>
MW-1207c	851.16	53.50	<b>797.66</b>	52.06	<b>799.10</b>	50.34	<b>800.82</b>	48.88	<b>802.28</b>
MW-1208a	820.08	36.56	<b>783.52</b>	36.73	<b>783.35</b>	36.44	<b>783.64</b>	36.54	<b>783.54</b>
MW-1209a	811.88	28.43	<b>783.45</b>	28.62	<b>783.26</b>	28.30	<b>783.58</b>	28.42	<b>783.46</b>
MW-1209b	811.69	36.73	<b>774.96</b>	36.44	<b>775.25</b>	36.32	<b>775.37</b>	36.85	<b>774.84</b>
MW-1209c	811.41	70.09	<b>741.32</b>	68.18	<b>743.23</b>	66.15	<b>745.26</b>	64.30	<b>747.11</b>
MW-1210b	830.64	43.64	<b>787.00</b>	43.37	<b>787.27</b>	43.14	<b>787.50</b>	43.11	<b>787.53</b>
MW-1210c	830.58	82.24	<b>748.34</b>	82.21	<b>748.37</b>	82.21	<b>748.37</b>	82.14	<b>748.44</b>
MW-1211a	813.03	37.91	<b>775.12</b>	38.72	<b>774.31</b>	37.55	<b>775.48</b>	38.16	<b>774.87</b>
MW-1211b	813.24	38.19	<b>775.05</b>	38.95	<b>774.29</b>	37.79	<b>775.45</b>	38.39	<b>774.85</b>
MW-1212a	822.59	35.17	<b>787.42</b>	35.23	<b>787.36</b>	34.88	<b>787.71</b>	35.03	<b>787.56</b>
MW-1212b	822.96	38.31	<b>784.65</b>	38.02	<b>784.94</b>	37.65	<b>785.31</b>	38.59	<b>784.37</b>
MW-1212c	822.57	80.71	<b>741.86</b>	80.20	<b>742.37</b>	79.82	<b>742.75</b>	79.33	<b>743.24</b>
MW-1213b	848.63	54.92	<b>793.71</b>	54.04	<b>794.59</b>	53.05	<b>795.58</b>	52.18	<b>796.45</b>
MW-1213c	848.31	91.31	<b>757.00</b>	91.31	<b>757.00</b>	91.00	<b>757.31</b>	90.88	<b>757.43</b>
MW-1214a	824.16	45.64	<b>778.52</b>	42.42	<b>781.74</b>	42.33	<b>781.83</b>	43.11	<b>781.05</b>
MW-1215a	850.63	11.52	<b>839.11</b>	11.28	<b>839.35</b>	10.93	<b>839.70</b>	10.76	<b>839.87</b>

Reference elevation for groundwater monitoring wells is the Top of Casing (TOC) elevation.

amsl - above mean sea level

bre - below reference elevation

