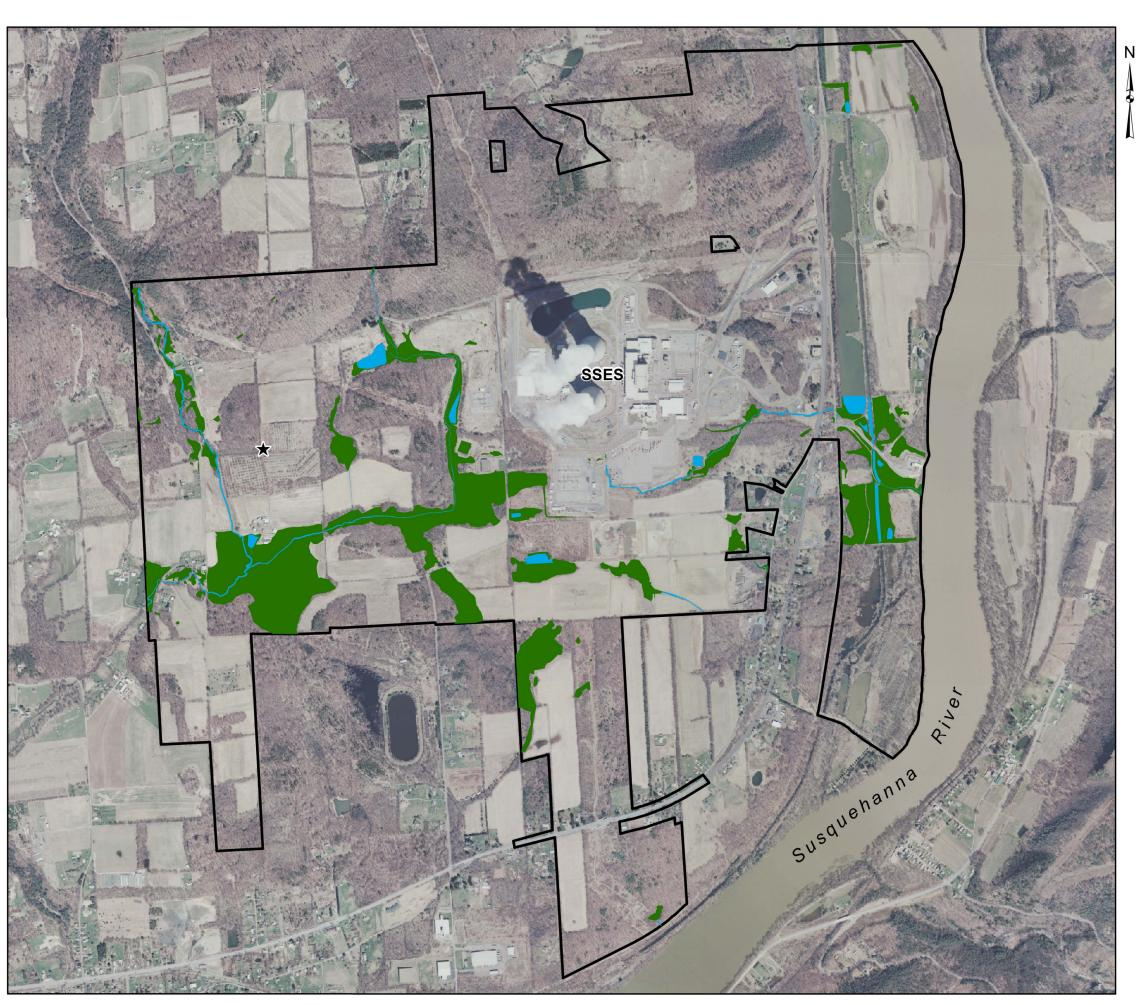
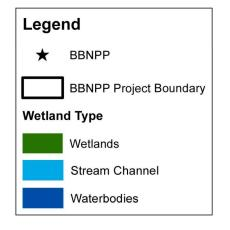
Controlled Document





Note

Aerial Photography from PAMAP Program, PA DCNR, Bureau of Topographic and Geologic Survey, 2005

Wetlands delineated by Normandeau Associates, Inc. and surveyed by Peters Consultants, Inc.

Beginning January 2010, all wetland coordinates were located by Normandeau Associates, Inc. with a sub-meter GPS unit.

This figure illustrates wetlands delineated within the wetlands survey area as shown in Figure 2. The survey area captures potential areas of disturbance within the BBNPP Project Boundary displayed in Figure 1. Presence of wetlands outside of the survey area have not been determined.

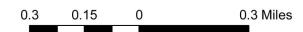


Figure 5. **Bell Bend NPP Wetlands Map**



NORMANDEAU ASSOCIATES ENVIRONMENTAL CONSULTANTS 400 Old Reading Pike, Bldg A, Suite 101 Stowe, PA 19464

date: 07/28/10 prepared by: s.sherman project: 21766.004

rev. date: 10/01/10, 11/12/10 checked by: k.maurice file name: Figure5.BBNPP_Wetlands