ACCELERATED DISTRIBUTION DEMONSTRATION SYSTEM

REGULATORY INFORMATION DISTRIBUTION SYSTEM (RIDS)

ACCESSION NBR:8805060317 DOC.DATE: 88/04/29 NOTARIZED: NO DOCKET # FACIL:50-331 Duane Arnold Energy Center, Iowa Electric Light & Pow 05000331 AUTH.NAME AUTHOR AFFILIATION ROTHERT,W.C. Iowa Electric Light & Power Co. RECIP.NAME RECIPIENT AFFILIATION

RECIPIENT AFFILIATION Region 3, Ofc of the Director

SUBJECT: Forwards info re FEMA identified inadequacies in offsite emergency planning in response to 880442 ltr request.

DISTRIBUTION CODE: A045D COPIES RECEIVED:LTR / ENCL / SIZE:)) TITLE: OR Submittal: Emergency Preparedness Plans, Implement'g Procedures, C

NOTES:

DAVIS, A.B.

RECIPIENT ID CODE/NAM PD3-3 PD	COPIES E LTTR ENCL 1 1	RECIPIENT ID CODE/NAME HALL,J.R.	COPIES LTTR ENCL 1 1	
INTERNAL: AEOD/DOA/IRB		NRR/DREP/EPB 10	1 1	·
EXTERNAL: LPDR NSIC	1 1 1 1	NRC PDR	1 1	

TOTAL NUMBER OF COPIES REQUIRED: LTTR

8 ENCL

8

ROB

R

I

D

S

A

D

Ð

S

R

I

D

S

D

D

S

Iowa Electric Light and Power Company

April 29, 1988 NG-88-1424

Mr. A. Bert Davis Regional Administrator Region III U. S. Nuclear Regulatory Commission 799 Roosevelt Road Glen Ellyn IL 60137

> Subject: Duane Arnold Energy Center Docket No: 50-331 Op. License No: DPR-49 FEMA Identified Inadequacies in Offsite Emergency Planning Reference: 1) C.E. Norelius letter to L. Liu dated 4/12/88 File: A-102, A-221, A-230

Dear Mr. Davis:

Attached to this letter is the information requested in the letter from Mr. C. E. Norelius to Mr. L. Liu dated April 12, 1988 (reference 1). This information, which summarizes Iowa Electric's ongoing response to FEMA identified inadequacies in offsite emergency preparedness for the Duane Arnold Energy Center (DAEC), supplements our presentation made to you and members of your staff during a meeting held at your offices on April 7, 1988.

Please contact this office if there are any questions concerning this matter.

Very truly yours,

William C. Rothert

Manager, Nuclear Division

WCR/GGH/pjv* Attachments:

Proposed actions to assist the State of Iowa
Proposed milestone completion dates
Status of FEMA identified inadequacies impacting public


- health and safety
- 4) Complete Listing of FEMA identified inadequacies
- cc: G. Harper

8805060317 880429 PDR ADOCK 05000331

DCD

L. Liu L. Root R. McGaughy E. Gordon, IA DSD J. R. Hall (NRC-NRR) J. Overstreet, FEMA VII NRC Document Control Desk (Original) NRC Resident Office Commitment Control No. 880121

A045



ATTACHMENT 1

Proposed Actions to Assist the State Of Iowa and Benton and Linn Counties In Responding to the FEMA Identified Inadequacies

Following FEMA's identification of inadequacies regarding offsite emergency preparedness for the DAEC, Iowa Electric Light and Power Company has supported the State of Iowa in responding to those inadequacies in the following ways:

- 1) Commencing on March 4, 1988, Iowa Electric has retained adequate levels of contractor support to research and resolve each of the FEMA concerns. This has included direct manpower support to the State of Iowa Disaster Services Division, Linn County Civil Defense, and Benton County Civil Defense to assist in resolution of those issues attendant to their specific emergency plans;
- 2) Prepared revised school evacuation plans for the State's submission to FEMA on April 8, 1988.

Ongoing and future support to the State of Iowa will be provided by Iowa Electric to:

- 1) Assist the State of Iowa in the research and production of draft revisions to the following documents: Linn County Radiological Emergency Response Plan (RERP); Benton County RERP; State RERP; and the DAEC Host County Plans for Buchanan, Johnson, Dubuque, Marshall, and Scott Counties in Iowa. These revisions will incorporate resolution of FEMA's concerns listed in Attachments 3 and 4, and will be reviewed by the State of Iowa during the week of May 2, 1988. The State of Iowa will submit these draft plan revisions to FEMA Region VII on May 6, 1988.
- 2) Develop Standard Operating Procedures (SOPs) to facilitate timely and efficient emergency response by facilities such as Host County Reception Centers, Host County Congregate Care Facilities, Temporary Relocation Centers for evacuated schools, and SOPs for schools within the DAEC Emergency Planning Zone;
- 3) Develop and provide training for emergency workers to permit the issuance and use of dosimetry during emergency conditions;
- 4) Provide training as necessary for emergency responders regarding plan amendments;
- 5) Complete a new Evacuation Time Study for the DAEC;
- 6) Negotiate and secure necessary plan approvals and sign-offs by State and local authorities;
- 7) Provide assistance to ensure ongoing interface with local emergency responders and adequately maintain the level of offsite emergency preparedness for the DAEC.

Attachment 2 to NG-88-1424

ATTACHMENT 2

Proposed Milestone Completion Dates

The following milestone dates embody completion of all FEMA identified concerns delineated in Attachments 3 and 4 to this letter. An * after the date denotes the item has been completed.

School Evacuation/Relocation Plans

Draft submission to FEMA	04/08/88*
Identify relocation space for 100% student	
and faculty	04/19/88*
Incorporate 100% relocation factors	04/19/88*
Receive local Gov't and School comments	04/22/88*
Receive FEMA comments	04/22/88*
State of Iowa review	05/02/88
Resubmit draft to FEMA	05/06/88
Commence SOP development	05/20/88
Receive final FEMA comments	05/27/88
Secure final District approvals	06/03/88
Secure final Temporary Relocation Center approvals	06/03/88
Submit final approved School plans to FEMA	06/22/88
Complete SOP development	07/11/88

Host County Plans

Э

Begin Host County survey	04/13/88*
Establish 20% evacuee population	04/25/88*
Commence facility verification	04/25/88*
State of Iowa review	05/02/88
Submit draft to FEMA	05/06/88
Receive FEMA comments	05/27/88
Commence SOP development	05/30/88
Final Shelter Profiles prepared and signed	06/10/88
Produce final signature copy	06/13/88
Submit final approved Hosting plans to FEMA	06/22/88
Complete SOP development	07/11/88

Evacuation Time Study (ETS)

Road network survey finished	04/22/88*
Road network computer modeling complete	04/29/88*
Evacuation modeling complete	05/09/88
Preliminary summary of analysis	05/20/88
State of Iowa review	06 /17 /88
Submit draft ETS for FEMA review	06/29/88
Receive FEMA comments	07/15/88
Produce final ETS document	07/29/88
Submit final ETS document to FEMA	08/05/88

ATTACHMENT 2 (continued) Proposed Milestone Completion Dates

Benton and Linn County Radiological Emergency Response Plans

State of Iowa review	05/02/88
Submit draft plan amendments to FEMA	05/06/88
Receive FEMA comments	05/27/88
Receive local reviewer comments	05/27/88
Commence SOP development	05/30/88
Produce final signature copy	06/08/88
Submit final approved County plans to FEMA	06/22/88
Complete SOP development	07/11/88

State of Iowa Radiological Emergency Response Plan

1

J

۲

'n

Submit draft	plan amendments	to	FEMA	05/06/88
Receive FEMA	Comments			05/27/88
Submit final	plan amendments	to	FEMA	06/22/88

Attachment 3 to NG-88-1424

ATTACHMENT 3

Inadequacies identified by FEMA as Impacting Public Health and Safety

The attached list provides a description and status of the eighteen issues identified in FEMA's March 30, 1988 letter to Mr. Stello as impacting the health and safety of the public. While we are aggressively seeking resolution to all issues cited by FEMA, these are receiving our primary attention. These issues will be resolved with submission of draft amended plans to FEMA on May 6, 1988. Following draft submittals, we will work closely with FEMA, State and local officials to resolve any questions which arise from FEMA's review. Final approval for the revised offsite plans will be secured by June 22, 1988.

Attachment Legend:

ITEM ID# - Unique number assigned to facilitate IELP/State of Iowa tracking SOURCE - Reference to FEMA Memo - date and item AFFECTED AREAS (Code) -

- AN = Alert and Notification System Design Report
- BC = Benton County
- ET = Evacuation Time Study
- HC = Host County
- HS = Health and Safety Issue
- LN = Linn County
- MP = Multiple Plan Impact
- SC = School Evacuation Plans
- ST = State Plan
- TR = Transportation

TO BE SUBMITTED BY: Date requested by FEMA

COMMENTS/STATUS - as noted

ATTACHMENT 1 TO NG-88-1424.

13:22 FRIDAY, ALL 29, 1988

****EMERGENCY PLANNING ISSUES****

SAS

ITEM ID# SOURCE AFFECTED AREAS

FM-3/16-2

79

LN HS

DESCRIPTION:

Page I-F-8, item F.12, describes the mission statement for reception centers. However, the statement does not include radiological monitoring and decontamination of evacuees. The plans must be appropriately amended to reflect this responsibility.

80

FM-3/16-3 LN HS

DESCRIPTION:

Page 1-G-3, item G.5.b.5, indicates that off-site radiological monitoring may be performed by the county during the ALERT emergency classification level. However, the Linn County Plans do not document that the county has the resources or capabilities to perform this function. Modify the plans to resolve the inconsistency.

82

FM-3/16-5 LN HS

DESCRIPTION:

Page 11-H-5, last paragraph, states that "adequate storage of KI tablets are available." However, the plans do not indicate where the KI is actually stored, the distribution procedures to assure that inventories are managed to account for shelf life. The plans must be appropriately modified.

85 FM-3/16-8 LN HS

DESCRIPTION:

Page II-M-1, paragraph M.1, states that radiation surveys will be performed by the Linn County Health Department. However, the plans do not document that the county has the resources or capabilities to perform this function. The plans must be appropriately modified to resolve this inconsistecy.

86 FM-3/16-9 MP LN ST HS

DESCRIPTION:

The UHL is referenced in the Linn County Plans and the State Plan as providing assistance for monitoring & decontamination. The UHL does not have the staff to perform these functions. Therefore the Linn County Plans and State Plan must be reviewed to eliminate these references and substitute organization(s) must be identified.

TO BE SUBMITTED BY: MAY 6

<u>STATUS/COMMENTS:</u> COMPLETE - Statement corrected

TO BE SUBMITTED BY: MAY 6

STATUS/COMMENTS: IN PROGRESS - Eliminate G.5.b.5

TO BE SUBMITTED BY: MAY 6

STATUS/COMMENTS: IN PROGRESS - Information gathered, S.O.P. requirement; procedures for distribution and inventory needed

TO BE SUBMITTED BY: MAY 6

STATUS/COMMENTS: IN PROGRESS - Resolution pending, kits identified

TO BE SUBMITTED BY: MAY 6

STATUS/COMMENTS: IN PROGRESS - Utilize Fire Department Personnel

ATTACHMENT 1 TO NG-88-1424.		SAS	13:22 FRIDAY, IL 29, 1988 2 G ISSUES**
ITEM ID#	SOURCE	AFFECTED AREAS	•
89	FM-3/16-12	LN HS	
made to show the	section (high and)	opriate changes which is to be distributed ow range dosimetry and	<u>TO BE SUBMITTED BY:</u> MAY 6 <u>STATUS/COMMENTS:</u> COMPLETE - Present dosimetry resources identified
establish ingress areas but the Sta evacuees, b) Stat	te Plan only provide e Plan provides supp	TR ST MP LN HS County Plans security patrol for evacuated s traffic control for returning ort for blocking routes to ns do not reflect this.	<u>TO BE SUBMITTED BY:</u> MAY 6 <u>STATUS/COMMENTS:</u> IN PROGRESS *
states that the li surveys in the ev allowed back into	acuated areas to det the affected areas.	MP LN ST HS County Plan alth will perform radiation ermine if evacuees may be However, this is not consistency must be resolved.	<u>TO BE SUBMITTED BY:</u> MAY 6 <u>STATUS/COMMENTS:</u> IN PROGRESS - State Plan to be appropriately modified
allow space to ind located and the a simply instructs	ppropriate evacuation residents to refer to	LN HS 10B-6) does not eption/relocation centers are n routes. The EBS message o the Emergency Action Plan. ssage must be modified.	<u>TO BE SUBMITTED BY:</u> MAY 6 <u>STATUS/COMMENTS:</u> IN PROGRESS
the actual procedu	FM-3/16-22 ne Linn County Plan o ures utilized to broa s must be appropriate	LN HS does not specify adcast the EBS messages to the ely modified to clearly state	TO BE SUBMITTED BY: MAY 6 STATUS/COMMENTS: IN PROGRESS

		SAS	13:22 FRIDAY, VIL 29, 1988 3
ATTACHMENT 1 TO NG-88-1424.		**EMERGENCY PLANNIN	
ITEM ID#	SOURCE	AFFECTED_AREAS	
103	FM-3/16-26	TR LN HS	
Actions for Mobil number of individ amendment must be	uals who are in this made to indicate th	Protective uals, does not indicate the category. The appropriate is number so that the necessary sportation resources required.	TO BE SUBMITTED BY: MAY 6 STATUS/COMMENTS: IN PROGRESS
108	FM-3/16-31	LN SC HS	
Plan indicates the protective action system. This sys	s to the schools uti tem cannot be accesse	of Linn County ict superintendent can direct lizing the indoor warning ed by the school superintendent. ndicate the procedure.	TO BE SUBMITTED BY: MAY 6 <u>STATUS/COMMENTS:</u> COMPLETE - School Appendix, par. 1B-1, 1C-1, 1D-1, etc., (previously responded to on 4/8/88)
109	FM-3/16-32	LN HS	
Emergency Medical thus, must be prov visions for KI. L	vided with dosimetry, inn County Plans shou	ar Rapids Central are emergency workers and, , training in its use, and pro- uld be modified to reflect this o stay in the evacuated area.	<u>TO BE SUBMITTED BY:</u> MAY 6 <u>STATUS/COMMENTS:</u> COMPLETE - Linn County Plan, Table 2-0-2, Workers 1-F-6
115	FM-3/16-38	TR LN HS	
Linn County Plans: protective recomme of Cedar Rapids an	endations is given to nd Marion (Page I-E-1	riate changes in r approving implementation of o the Mayor/City Council Members 7), Linn County Board of Super- of lowa (Page I-F-2).	TO BE SUBMITTED BY: MAY 6 <u>STATUS/COMMENTS:</u> IN PROGRESS - Resolve in accordance with State Code; reflect in State Plan
117	FM-3/16-40	TR MP LN ST HS	
state that approva However, the State	e Plans, page iV∽2, s	County Plans s required for evacuation. State that the Governor can only screpancy must be resolved.	<u>TO BE SUBMITTED BY:</u> MAY 6 <u>STATUS/COMMENTS:</u> IN PROGRESS - Resolve in accordance with State Code; reflect in County Plans

ATTACHMENT 1 TO NG-88-1424.		SAS		13:22 FRIDAY, 1L 29,
10 00 1424.		**EMERGENCY PLANNIN	<u>G ISSUES**</u>	
ITEM ID#	SOURCE	AFFECTED AREAS		
125	FM-3/16-48	HC HS		
plan for the The actual fac	ility floor plan and	e same generic floor , and decontamination functions. layout utilized for these the Host County Plans.	<u>TO BE SUBMITTED BY:</u> <u>STATUS/COMMENTS:</u> IN PROGRESS	MAY 6
126	FM-3/16-49	нс нѕ		

FM-3/16-55 HC HS

DESCRIPTION:

All five Host County Plans do not address NUREG-0654 element K.5.b. Specifically, the plans do not document the means for decontamination of emergency workers, supplies, instruments, and equipment. The plans must be appropriately modified. TO BE SUBMITTED BY: MAY 6

STATUS/COMMENTS:

IN PROGRESS - Receive State input; clarify in Host County Plans

1988

Attachment 4 to NG-88-1424

ATTACHMENT 4

FEMA Identified Inadequacies

The attached list includes all issues identified by FEMA requiring resolution. These issues, with the exception of the Evacuation Time Study (ETS) specific issues (Item ID#s 36-46) will be resolved and completed with submission of draft plan amendments to FEMA on May 6, 1988. Final approval for revised offsite plans will be secured by June 22, 1988.

Attachment Legend:

ITEM ID# - Unique number assigned to facilitate IELP/State of Iowa tracking - Reference to FEMA Memo - date and item SOURCE AFFECTED AREAS (Code) -

- AN = Alert and Notification System Design Report
- BC = Benton County
- ET = Evacuation Time Study
- HC = Host County HS = Health and Safety Issue
- LN = Linn County
- MP = Multiple Plan Impact
- SC = School Evacuation Plans
- ST = State Plan
- TR = Transportation

TO BE SUBMITTED BY: Dates as requested by FEMA

COMMENTS/STATUS - as noted

ATTACHMENT 2 TO NG-88-1424.

SAS

13:55 FRIDAY, KIL 29, 4988

##EMERGENCY PLANNING ISSUES##

ITEM ID# SOURCE AFFECTED AREAS

FM-1/19-2

1

FM-1/19-1

DESCRIPTION:

Total school population must be identified in the revised Linn County Emergency Plans. Justification must be provided to support the basis used to determine that sixty percent of the students would be picked up by parents/guardians prior to evacuation since the evacuation may occur during the ALERT classification.

SC

SC

SC

2

DESCRIPTION:

Spaces to be used for temporary relocation centers must be identified to accommodate the total students and staff to be evacuated, including: Facility type, size, capacity for evacuees (noting enrollment, if facility is a school) and criteria for determining capacity. Inform primary & alt. contacts of responsibilities.

3

FM-1/19-3 SC MP LN BC

DESCRIPTION:

Clarify when the school children will be evacuated. Page II-G-3 indicates the alert and notification system will be activated at SITE AREA EMERCENCY or GENERAL EMERGENCY classification. IELP memo of 12-29-87 indicates these actions may occur at either the ALERT or SITE AREA EMERGENCY classification.

4

FM-1/19-4

DESCRIPTION:

Four of the seven temporary relocation centers identified in Appendices 12-16 are within five miles of the designated plume exposure pathway EPZ and are not in compliance with NUREG-0654. Documentation must be submitted to justify use of these facilities.

5

FM-1/19-5 SC TR

DESCRIPTION:

Revised Linn County Emergency Plans must be amended to indicate the procedures and resources for providing transportation to reception/relocation centers for students not picked up by their parents/guardians at temporary relocation centers.

TO BE SUBMITTED BY: MAY 6

STATUS/COMMENTS:

COMPLETE - 100% evacuate at SAE, total school population identified

TO BE SUBMITTED BY: MAY 6

STATUS/COMMENTS: IN PROCRESS - Adequate TRC's identified, contacts being informed

TO BE SUBMITTED BY: MAY 6

STATUS/COMMENTS: COMPLETE - Evacuate at SAE, page 1A-1, par. 5B, School Appendix

TO BE SUBMITTED BY: MAY 6

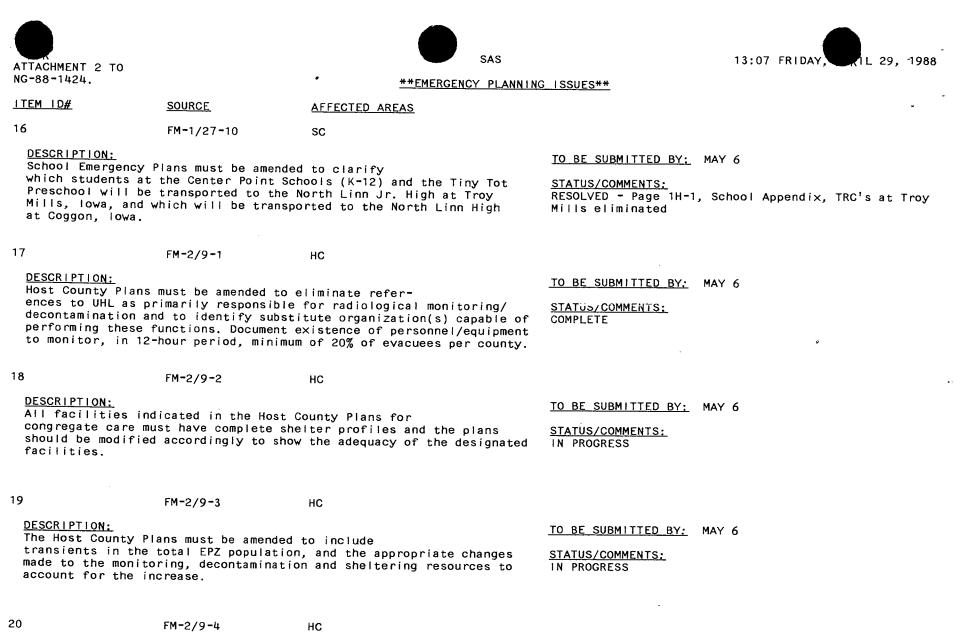
<u>STATUS/COMMENTS:</u> COMPLETE - No facilities within 5 miles

TO BE SUBMITTED BY: MAY 6

STATUS/COMMENTS: COMPLETE - Exhibit provided to FEMA

ATTACHMENT 2 TO	0	SAS	13:07 FRIDAY, L 29, 1988
NG-88-1424.	,	**EMERGENCY_PLANNIN	NG ISSUES**
TEM ID#	SOURCE	AFFECTED AREAS	-
6	FM-1/19-6	SC	
students may and the capat extended peri	must be performed to de be required to stay at bilities of those cente iod of time. Analysis	letermine how long It the temporary relocation centers ers to accommodate students for an s must include estimated time priate basis for the estimates.	<u>TO BE SUBMITTED BY:</u> MAY 6 <u>STATUS/COMMENTS:</u> COMPLETE - Exhibit provided to FEMA
7	F M- 1/27-1	SC	
DESCRIPTION:			TO BE SUBMITTED BY: MAY 6
a) that bus c	ency Plans must be amen drivers (including lowa	a National Guard) will be provided	STATUS/COMMENTS:
with dosimetr	ry and appropriate trai or distribution.	ining in its use, and b) the	a) COMPLETE - Par. 6A-3, School Appendix, b) S.O.P. requirement
3	FM-1/27-2	SC	
DESCRIPTION:			TO BE SUBMITTED BY: MAY 6
amended to sh of Coe Colleg and the ratio	ge, Mount Mercy College	ncy Plans must be f population (students and faculty) e, and Kirkwood Community College the amount of students/faculty	<u>STATUS/COMMENTS:</u> RESOLVED – College students eliminated, Exhibit 3, School Appendix
9	F M- 1/27-3	SC TR	
DESCRIPTION: School Emerge	ency Plans incorporate:	···	TO BE SUBMITTED BY: MAY 6
of transporta fication of a prior to Gove	ation assets/capacities ability/authority to mo ernor's Declaration of	s of the National Guard, b) clari- obilize Guard if evacuation occurs Emergency and time estimates for with Guard regarding its duties.	<u>STATUS/COMMENTS:</u> RESOLVED – NG no longer involved, Exhibit 1, page 1A- ⁻ School Appendix
10	FM-1/27-4	SC	
DESCRIPTION:	repancies on the follow	· · ·	TO BE SUBMITTED BY: MAY 6

ATTACHMENT 2 TO		SAS	13:07 FRIDAY, TIL 29, 1988
NG-88-1424.		**EMERGENCY PLANN!	NG_ISSUES**
ITEM ID#	SOURCE	AFFECTED AREAS	
11	FM-1/27-5	SC	
student popul	the School Emergency ation at College Comm 187. This discrepancy	Unity schools of 973 The footed	<u>TO BE SUBMITTED BY:</u> MAY 6 <u>STATUS/COMMENTS:</u> COMPLETE - Current figures are now in plan
12	FM-1/27-6	SC	
superintenden	GM EV-2, the method that its of Schools will use ivers must be shown in	at the District a for contacting and activating n the School Emergency Plans.	<u>TO BE SUBMITTED BY:</u> MAY 6 <u>STATUS/COMMENTS:</u> RESOLVED - Exhibit provided to FEMA, FM-3/14
centers) veri coordinate pl	TYING the specified roans for radiological e	e schools (preschool and day care ble they must take to prepare and	<u>TO BE SUBMITTED BY:</u> MAY 6 <u>STATUS/COMMENTS:</u> RESOLVED - FM-3/14
(including sh	eltering or evacuatior FM-1/27-8	of students, staff, and faculty).	
the Linn Coun	ty LOC receive such a	nded to identify transportation assistance should request from college, private, tors during an emergency.	<u>TO BE SUBMITTED BY:</u> MAY 6 <u>STATUS/COMMENTS:</u> RESOLVED - Par. 2, 1B-1, 1C-1, 1D-1, etc., School Appendix, FM-3/14
15	FM-1/27-9	SC	
Which organiza	ncy Plans must be amen ations will be contact indoor warning system	ded to specify ed by Linn County Civil Defense and which will be contacted by	<u>TO BE SUBMITTED BY:</u> MAY 6 <u>STATUS/COMMENTS:</u> RESOLVED - Par. 2, 1B-1, 1C-1, 1D-1, etc., School Appendix

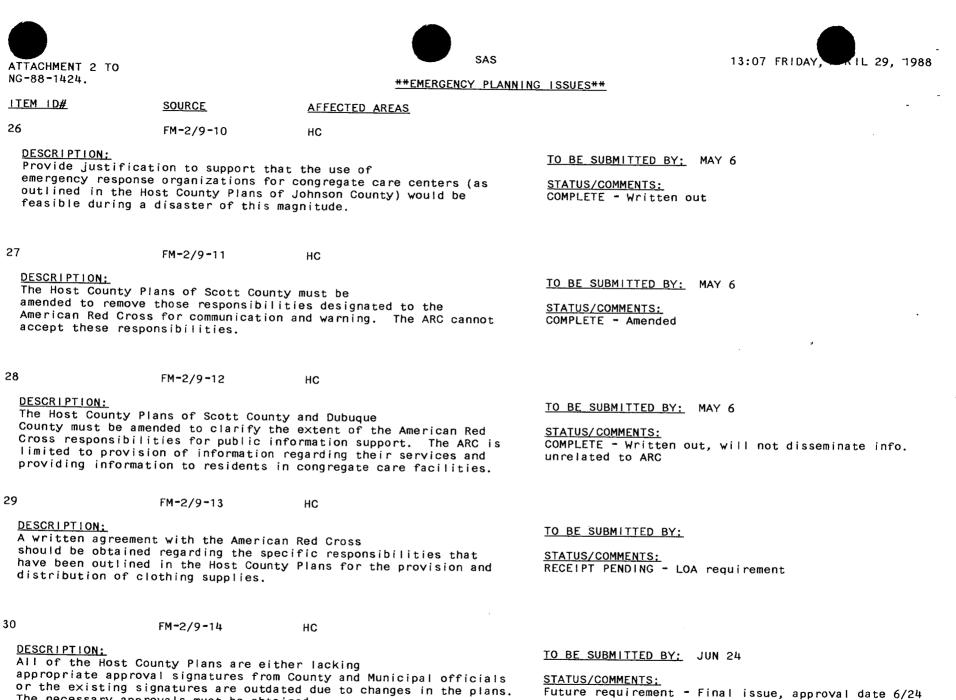


DESCRIPTION:

Written agreements with the owner/operator of each congregate care facility should be obtained regarding the specific responsibilities that have been outlined in the Host County Plans for their emergency role. TO BE SUBMITTED BY: MAY 6

STATUS/COMMENTS: RECEIPT PENDING - LOA requirement

ATTACHMENT 2 TO NG-88-1424. <u>ITEM ID#</u> 21	<u>Source</u> FM-2/9-5	SAS <u>**EMERGENCY_PLANNIN</u> AFFECTED_AREAS HC	13:07 FRIDAY, 11 29, 1988
be obtained regar	with the American R ding the specific re ost County Plans for	ed Cross should sponsibilities that have been the provision of shelter.	<u>TO BE SUBMITTED BY:</u> <u>STATUS/COMMENTS:</u> RECEIPT PENDING - LOA requirement
Scott Counties mu evacuees from the identify resource	reception centers to s for accomplishing	HC TR ue, Marshall, and lude procedures for transporting o the congregate care centers. this task and, if appropriate, zations providing assistance.	<u>TO BE SUBMITTED BY:</u> <u>STATUS/COMMENTS:</u> IN PROGRESS - Support role for Marshall and Scott Counties
Agency and lowa C the specific resp County Plan of Joi	onsibilities that hav	ed should be obtained regarding ve been outlined in the Host asportation of evacuees from the	<u>TO BE SUBMITTED BY:</u> <u>STATUS/COMMENTS:</u> RECEIPT PENDING - LOA requirement
public welfare set	rvices. In disasters	HC to clarify the arican Red Cross regarding s with owner liability impli- care and medical and nursing	<u>TO BE SUBMITTED BY:</u> <u>STATUS/COMMENTS:</u> RECEIPT PENDING - LOA requirement
private, for-profi list and, if neces	ssary, additional spa	HC to remove the congregate care resource tices must be identified. The ongregate care at these	TO BE SUBMITTED BY: MAY 6 STATUS/COMMENTS: COMPLETE



The necessary approvals must be obtained.



SAS

13:07 FRIDAY, KIL 29, 1988

****EMERGENCY PLANNING ISSUES****

ITEM ID# SOURCE AFFECTED AREAS

31

FM-2/9-15

DESCRIPTION:

Resolve the following: The State does not support Host County Plans statements that lowa Disaster Services Div. will advise: a) the risk county of the affected areas to evacuate, b) the Dept. of Public Safety of evacuation routes and host areas, c) Civil Defense and American Red Cross representatives, who will open shelters.

HC

HC

HC

HC

HC

32

FM-2/9-16

DESCRIPTION:

A written agreement with the State Mental Health Institute should be obtained regarding the specific responsibilities that have been outlined in the Host County Plan of Buchanan County for operation of the reception center, assistance to the ARC, and customary agency services to evacuees.

33

FM-2/9-17

DESCRIPTION:

The Host County Plans of Marshall, Johnson, Buchanan, and Dubuque Counties must be amended to remove references to the 10-mile EPZ. The EPZ includes all of the Cedar Rapids and Marion metropolitan area.

34

FM-2/9-18

FM-2/9-19

DESCRIPTION:

The Host County Plans (Page D-1) must be amended to state that reception centers must be at least 5 miles beyond the boundaries of the plume EPZ. The existing statement only indicates that they should be outside the plume EPZ.

35

DESCRIPTION:

The Host County Plans Table 11-M-2 must be revised in accordance with FDA guidance published 10-12-82. Correct the inaccurate numerical values and the erroneous units of measurement.

TO BE SUBMITTED BY: MAY 6

STATUS/COMMENTS: IN PROGRESS - LOA requirement

TO BE SUBMITTED BY:

STATUS/COMMENTS: RECEIPT PENDING - LOA requirement

TO BE SUBMITTED BY: MAY 6

STATUS/COMMENTS: COMPLETE

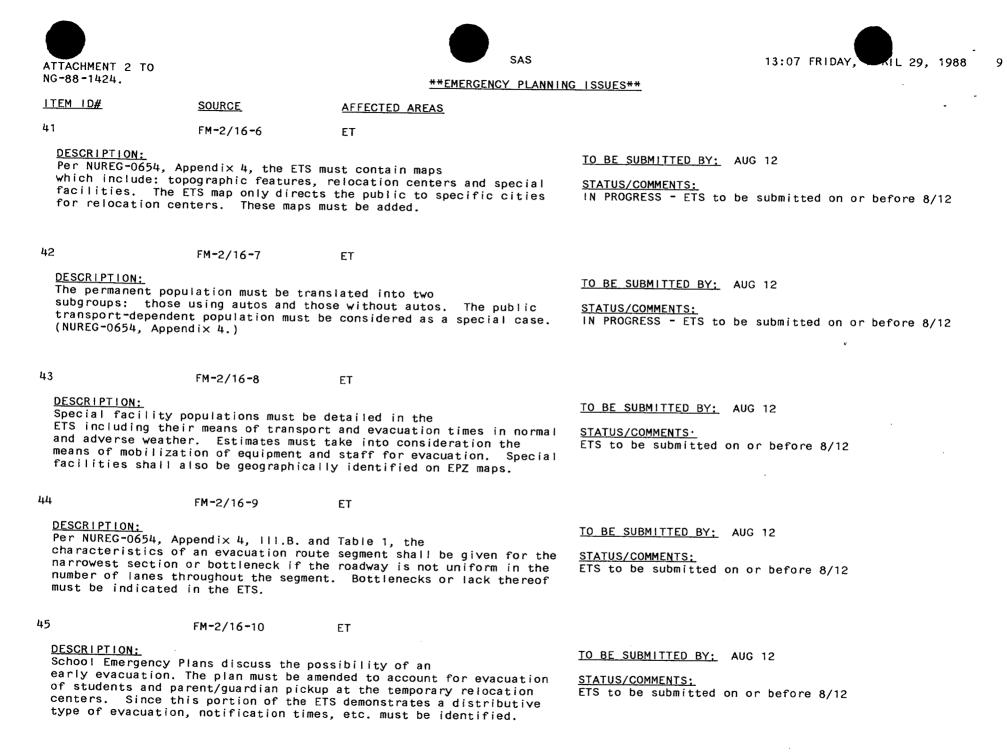
TO BE SUBMITTED BY: MAY 6

STATUS/COMMENTS: COMPLETE

TO BE SUBMITTED BY; MAY 6

<u>STATUS/COMMENTS:</u> IN PROGRESS - State issue

ATTACHMENT 2 T	0	SAS	13:07 FRIDAY, KIL 29, 1
NG-88-1424.		**EMERGENCY_PLANNIN	IG ISSUES##
ITEM ID#	SOURCE	AFFECTED AREAS	
36	FM-2/16-1	ET TR	
DESCRIPTION:			TO BE SUBMITTED BY:
given in the	ification to support t ETS for the Pleasant	Creek recreational area or modify	STATUS/COMMENTS:
the study to	reflect current stati	istics regarding visitor usage.	IN PROGRESS - ETS to be submitted on or before 8/ figures have been received
37	FM-2/16-2	TR MP LN HC	
DESCRIPTION: The FTS, Lin	n County Plan and Host		TO BE SUBMITTED BY: MAY 6
amended to c	larify full impact of	the transient population including.	STATUS/COMMENTS:
a) preakdown	of transient pop. int	to subareas, b) reception planning transients in each area.	IN PROGRESS - Host County component submitted 5/6
			*
38	FM-2/16-3	TR MP LN ET	
DESCRIPTION:			TO BE SUBMITTED BY: MAY 6
materials mus	n County Plan and publ st be updated to inclu	Ide maps that are consistent and	STATUS/COMMENTS:
ification of	arding: a) the marking	of all evacuation routes, b) clar-	IN PROGRESS - ETS and Public Information componen be submitted after 5/6
39	FM-2/16-4	TR MP LN BC	
DESCRIPTION: The FTS Lin	n County Plans, Benton		TO BE SUBMITTED BY: MAY 6
relocation n	lans and public information	ation materials must be revised to	STATUS/COMMENTS:
	onsistent permanent pop e population consistent	it with designated relocation areas routes and d) 1986 census data.	IN PROGRESS - ETS and Public Information componenties be submitted after 5/6
vision of the			
vision of the	F M- 2/16-5	ET	
vision of the c) impact of 40 <u>DESCRIPTION:</u>	, . <u>.</u>		TO BE SUBMITTED BY: AUG 12
Uision of the c) impact of 40 <u>DESCRIPTION:</u> The calculate the 10 mile c	ed evacuation times in circle. These calculat		<u>TO BE SUBMITTED BY:</u> AUG 12 <u>STATUS/COMMENTS:</u> IN PROGRESS - ETS to be submitted on or before 8/





****EMERGENCY PLANNING ISSUES****

SAS

ITEM ID# SOURCE AFFECTED AREAS

46

FM-2/16-11

ET

AN

AN

AN

AN

DESCRIPTION:

Time estimates must be provided for evacuation confirmation, per NUREG-0654, Appendix 4.

FM-3/9-1

TO BE SUBMITTED BY:

STATUS/COMMENTS:

ETS to be submitted on or before 8/12

47

DESCRIPTION:

1987 ANS Design Report must be clarified regarding the emergency sirens existing since the addition of the Cedar Rapids-Marion metro area to the EPZ. Clarify which sirens were additions to the system per Appendix B, which were added per Appendix D, which were simply relocated, and include operability data accordingly.

48

FM-3/9-2

FM-3/9-4

DESCRIPTION:

Eight sirens in 1987 ANS Design Report could not be cross-matched to the October 1986 design report. Four sirens from the October 1986 design report could not be located within the December 1987 submission. Clarify the status of these sirens.

49

FM-3/9-3

DESCRIPTION:

According to the 1987 ANS Design Report, mounting heights have been adjusted for 16 of the emergency sirens. Indicate if the sirens were actually repositioned or if the changes were corrections to typing errors.

50

DESCRIPTION:

Siren 19-G(45) in the 1987 ANS Design Report is identified as a Federal Signal 1003, 122dB(C), at 39 feet. This siren was unidentified in the October 1987 report but no revision has been indicated.

TO BE SUBMITTED BY:

STATUS/COMMENTS: IELP - ETA; incorporated into revised Siren Design Report

TO BE SUBMITTED BY: MAY 6

STATUS/COMMENTS: IELP - ETA; incorporated into revised Siren Design Report

TO BE SUBMITTED BY: MAY 6

STATUS/COMMENTS: IELP - ETA; incorporated into revised Siren Design Report

TO BE SUBMITTED BY: MAY 6

STATUS/COMMENTS: IELP - ETA; incorporated into revised Siren Design Report

ATTACHMENT 2 TO NG-88-1424. <u>ITEM ID#</u> 51	<u>Source</u> FM-3/9-5	SAS <u>**EMERGENCY</u> PLANNING AFFECTED AREAS AN	G ISSUES**	13:07	FRIDAY,	R1L 29, 1	1988 1	3
The current refer	lestion concerning si ence in the 1987 ANS report stated route N	ren 3-L(VV). Design Report is to route W24. Clarify the discrepancy.	TO BE SUBMITTED BY: MAY STATUS/COMMENTS: IELP - ETA; incorporated Report		revised Sira	ən Desigi	n	
must be submitted	FM-3/9-6 iren specific locatio to the FEMA Region tal to ensure design	AN on information in addition to the FEMA report review consistency.	<u>TO BE SUBMITTED BY:</u> MAY <u>STATUS/COMMENTS:</u> IELP - ETA; incorporated Report	-	revised Sire	en Desig	n	
appendices F-G): an SD10A. If so,	anechoic chamber dat statement should be	AN ns (Page 2-12 and eral Signal SD10 differs from ta must be provided for this added to the report to indicate	<u>TO BE SUBMITTED BY:</u> MAY <u>STATUS/COMMENTS:</u> IELP - ETA; incorporated Report		evised Sire	ən Desigi	n	
appendices F-G): ences to this sire	en should be removed to indicate if it is	AN ns (Page 2-12 and al 5 is not being used, refer- from the report. If it is used, the same as the 5A (single	<u>TO BE SUBMITTED BY:</u> MAY <u>STATUS/GOMMENTS:</u> IELP - ETA; incorporated Report		revised Sire	ən Desigi	n	
appendices F-G): between the Federa anechoic chamber 1	al Signal 1003 and th test results for this	AN ns (Page 2-12 and not there is a distinction ne 1003 Thunderbolt. Provide s siren or make a notation in kisting test results apply.	<u>TO BE SUBMITTED BY:</u> MAY <u>STATUS/COMMENTS:</u> IELP - ETA; incorporated Report		revised Sire	an Design	n	

•

ATTACHMENT 2 TO		SAS		13:07 FRIDAY,	RIL 29,	1988	12
NG-88-1424.		**EMERGENCY PLANNING	G ISSUES**				
ITEM ID#	SOURCE	AFFECTED AREAS				•	
56 _.	FM-3/9-10	AN					
appendices F-G): provided as to typ height, and includ	e, siren rating at 1 led in page changes t	as (Page 2-12 and sirens 3-B & 3-Q must be 00 feet dB(c), and mounting so the design report. The s with other changes.	<u>TO BE SUBMITTED BY:</u> MAY <u>STATUS/COMMENTS:</u> IELP - ETA; incorporated Report		iren Desig	n	
57	FM-3/9-11	LN					k .
which sirens are a for distinguishing be activated simul	these c) provide fo taneously d) provide	e: a) clarify d which by telephone b) provide or sirens activated by radio to procedures/responsibilities e engineering study of same.	<u>TO BE SUBMITTED BY:</u> MAY <u>STATUS/COMMENTS:</u> IELP - ETA; incorporated Report; a) all sirens ac	into revised S	iren Desig , b) N/A,	n c−e) E	ТА
58	FM-3/9-12	AN					
Design Report. Th signs, content of	ust be appended to t is must include the the message, procedu intenance and accoun	size(s) and locations of the res and individuals	<u>TO BE SUBMITTED BY:</u> MAY <u>STATUS/COMMENTS:</u> IELP - ETA; incorporated Report		iren Desig	n	
59	FM-3/9-13	AN					
reveals areas in b provided siren cov officials certifyi	erage. New letters	Counties which are not must be submitted by the local ansient population for those	<u>TO BE SUBMITTED BY:</u> MAY <u>STATUS/COMMENTS:</u> IELP - ETA; incorporated Report	-	iren Desig	n	

FM-3/14-1

DESCRIPTION:

Regarding corrective actions for the Linn County Plans agreed upon in meeting of 3-8-88: The plans will be amended to show 100% of the school population. Justification to support the basis used to determine that 60% of the students would be picked up by parents/guardians will also be provided in the plans.

SC

TO BE SUBMITTED BY: MAY 6

STATUS/COMMENTS:

COMPLETE - elimination of 60/40 concept, numbers obtained

ATTAGHMENT 2 TO NG-88-1424.		SAS **EMERGENCY_PLANNIN	13:07 FRIDAY, WRIL 29, 1988
ITEM ID#	SOURGE	AFFECTED AREAS	<u>6 1330E3**</u>
61	FM-3/14-2	SC	
agreed upon in me temporary relocat for students. Sp	ion centers to deter ace will be identifi	County Plans analysis will be performed on mine the actual space available ed for all students/staff who sible space will be identified.	<u>TO BE SUBMITTED BY:</u> MAY 6 <u>STATUS/COMMENTS:</u> COMPLETE - Same as item #2
agreed upon in me a) proposal that tionary authority	school children may of School Superinte	SC LN County Plans plans will be amended to remove be evacuated at ALERT b) discre- ndents to evacuate schools. Plan acuation at SITE AREA EMERGENCY.	<u>TO BE SUBMITTED BY:</u> MAY 6 <u>STATUS/COMMENTS:</u> COMPLETE - Same as item #3
agreed upon in me document justific:	FM-3/14-4 ive actions for Linn eting of 3-8-88: The ation for the use of of the plume exposu	plans will be amended to temporary relocation centers	<u>TO BE SUBMITTED BY:</u> MAY 6 <u>STATUS/COMMENTS:</u> COMPLETE - No longer have TRG's within 5 miles
agreed upon in mee include procedures	s and resources to t	SC County Plans plans will be amended to ransport students and staff to the relocation/reception	<u>TO BE SUBMITTED BY:</u> MAY 6 <u>STATUS/COMMENTS:</u> COMPLETE - Par. 5B, page 1A-2, School Appendix
agreed upon in mee ermine/justify how temporary relocat	Iong the students i ion centers. If nece	SC County Plans lysis will be performed to det- may be required to stay at the ssary, the capability of centers ed time will be provided.	<u>TO BE SUBMITTED BY:</u> MAY 6 <u>STATUS/COMMENTS:</u> COMPLETE - Exhibit provided to FEMA, Exhibit 2, Rev. 1, School Appendix

-13

-			
ATTACHMENT 2 TO		SAS	13:07 FRIDAY, 129, 1988 14
NG-88-1424.		**EMERGENCY PLANNIN	G ISSUES**
<u>ITEM ID#</u>	SOURCE	AFFEGTED AREAS	•
66	FM-3/14-7	LN	
agreed upon in m include provisio which is self-re	on to bus drivers and ading and permanent.	nn County Plans ne plans will be amended to d the National Guard dosimetry training in its use, and proced- or use of KI will be included.	TO BE SUBMITTED BY: JUL 11 <u>STATUS/COMMENTS:</u> SOPs to be developed by 7/11
67	FM-3/14-8	LN	
agreed upon in m nine inadequacie	tive actions for Lin weeting of 3-8-88: The s listed in FM-2/27 ions will be submitte	ne responses given 2-16-88 to Will be incorporated into the	<u>TO BE SUBMITTED BY:</u> <u>STATUS/COMMENTS:</u> SUMMARY STATEMENT - Review and incorporate as needed
68	FM-3/14-9	ET HG	
Inadequacies in I	ents reached in meet FM-2/9 and FM-2/16 c ime Study will be ap	ing of 3-8-88: concerning Host County Plans propriately corrected.	<u>TO BE SUBMITTED BY:</u> <u>STATUS/COMMENTS:</u> SUMMARY STATEMENT - Review and incorporate as needed
69	FM-3/14-10	TR	
Additional inadeo messages, mobilit design report (Aa	ty impaired evacuation	y RAC and FEMA concerning EBS on, the alert and notification sistencies will be responded	<u>TO BE SUBMITTED BY:</u> <u>STATUS/COMMENTS:</u> SUMMARY STATEMENT - Review and incorporate as needed
70	FM-3/14-11	AN	

DESCRIPTION:

Regarding agreements reached in meeting of 3-8-88: Draft plan amendments to correct inadequacies identified in FM-10/13/87 will be provided to FEMA. TO BE SUBMITTED BY:

<u>STATUS/COMMENTS:</u> SUMMARY STATEMENT - Review and incorporate as needed ATTAGHMENT 2 TO NG-88-1424. ****EMERGENCY PLANNING ISSUES**** ITEM ID# SOURCE AFFECTED AREAS

TO BE SUBMITTED BY:

STATUS/COMMENTS: SUMMARY STATEMENT - Review and incorporate as needed

72

71

FM-3/14-13

Regarding agreements reached in meeting of 3-8-88:

DESCRIPTION:

Regarding agreements reached in meeting of 3-8-88: Draft school evacuation plans to correct concerns identified in FM-1/19 and FM-1/27 will be submitted by 4-8-88.

TO BE SUBMITTED BY:

STATUS/COMMENTS: SUMMARY STATEMENT - Review and incorporate as needed

73

FM-3/14-14

DESCRIPTION: Regarding agreements reached in meeting of 3-8-88: Draft amendments to the Benton County Plan to correct concerns identified in FM-10/13/87 will be submitted by 4-8-88.

TO BE SUBMITTED BY:

STATUS/COMMENTS: SUMMARY STATEMENT - Review and incorporate as needed

74 FM-3/14-15

DESCRIPTION:

Regarding agreements reached in meeting of 3-8-88: Draft Host County Plans to correct concerns identified in FM-2/9 will be submitted by 5-6-88. This would also include Inadequacy Number 1 from FM-2/16, concerning the transient population figure utilized in the ETS.

75 FM-3/14-16

DESCRIPTION:

Regarding agreements reached in meeting of 3-8-88: Draft plans to correct concerns regarding EBS messages, mobility impaired evacuation, the A&NS design report, and related inconsistencies provided after FM-3/14 will be submitted by 5-6-88.

TO BE SUBMITTED BY:

STATUS/COMMENTS:

TO BE SUBMITTED BY:

STATUS/COMMENTS: SUMMARY STATEMENT - Review and incorporate as needed

SUMMARY STATEMENT - Review and incorporate as needed

13:07 FRIDAY L 29. 1988

SAS

Adequate plan amendments will be submitted to correct concerns addressed in meeting before the due date for State and local exercise objectives. If the amendments are not approved by the due date, FEMA Region will not provide resources for evaluation of exercise.

DESCRIPTION:

FM-3/14-12

AN

SG

BG

HG

TR

ATTACHMENT 2 NG-88-1424.	то



13:07 FRIDAY, 11 29, 1988 16

****EMERGENCY PLANNING ISSUES****

ITEM ID# SOURCE AFFECTED AREAS

76 FM-3/14-17

DESCRIPTION:

Regarding agreements reached in meeting of 3-8-88: Due date for final approval of all plan amendments is 7-1-88.

ND

FT

LN

TO BE SUBMITTED BY:

STATUS/GOMMENTS: SUMMARY STATEMENT - Review and incorporate as needed

77

FM-3/14-18

DESCRIPTION:

Regarding agreements reached in meeting of 3-8-88: Revised ETS to correct concerns identified in FM-2/16 (with the exception of Inadequacy Number 1 which will be addressed by 5-6-88). Will be submitted by 8-12-88. TO BE SUBMITTED BY:

STATUS/COMMENTS: SUMMARY STATEMENT - Review and incorporate as needed

78

FM-3/16-1

DESCRIPTION: Page I-E-7, item E.28, has a redundant sentence, which is self evident, within the paragraph. The plans must be

TO BE SUBMITTED BY: MAY 6

STATUS/COMMENTS: COMPLETE

79 FM-3/16-2 LN HS

DESCRIPTION:

appropriately amended.

Page 1-F-8, item F.12, describes the mission statement for reception centers. However, the statement does not include radiological monitoring and decontamination of evacuees. The plans must be appropriately amended to reflect this responsibility.

80

FM-3/16-3 LN HS

DESCRIPTION:

Page 1-G-3, item G.5.b.5, indicates that off-site radiological monitoring may be performed by the county during the ALERT emergency classification level. However, the Linn County Plans do not document that the county has the resources or capabilities to perform this function. Modify the plans to resolve the inconsistency.

TO BE SUBMITTED BY: MAY 6 STATUS/COMMENTS:

COMPLETE - Statement corrected

TO BE SUBMITTED BY: MAY 6

STATUS/COMMENTS: IN PROGRESS - Eliminate G.5.b.5

		SAS	13:07 FRIDAY, TIL 29, 1988 17
ATTACHMENT 2 TO NG-88-1424.		**EMERGENCY PLANNIN	
ITEM ID#	SOURGE	AFFECTED AREAS	· · ·
81	F M- 3/16-4	LN	
inconsistent. T	hat both low range an	the plans are iewed and appropriate amendments nd high range dosimetry will be	<u>TO BE SUBMITTED BY:</u> MAY 6 <u>STATUS/GOMMENTS:</u> COMPLETE
82	FM-3/16-5	LN HS	
storage of KI ta indicate where t procedures to as	he KI is actually sto	' However, the plans do not pred, the distribution s are managed to account for	<u>TO BE SUBMITTED BY:</u> MAY 6 <u>STATUS/GOMMENTS:</u> IN PROGRESS - Information gathered, S.O.P. requirement; procedures for distribution and inventory needed
radiological mon	FM-3/16-6 II-I-4, are maps of itoring points. Howe ng points cannot be o	LN predesignated ever, the maps are not legible letermined. Legible maps must	<u>TO BE SUBMITTED BY:</u> MAY 6 <u>STATUS/COMMENTS:</u> IN PROGRESS - Provide full size maps
nave redundant si	FM-3/16-7 II-K-2, paragraphs, tatements concerning propriately amended.	LN K.2 and K.3, dosimetry readings. The	<u>TO BE SUBMITTED BY:</u> MAY 6 <u>STATUS/COMMENTS:</u> COMPLETE - Paragraphs K.2 and K.3 reviewed/rewritten
85	FM-3/16-8	LN HS	
DESCRIPTION: Page II-M-1, para	agraph M.1, states th	at radiation	TO BE SUBMITTED BY: MAY 6

,

.

surveys will be performed by the Linn County Health Department. However, the plans do not document that the county has the resources or capabilities to perform this function. The plans must be appropriately modified to resolve this inconsistecy.

<u>STATUS/COMMENTS:</u> IN PROGRESS - Resolution pending, kits identified

ATTACHMENT 2 T	го	SAS	13:07 FRIDAY, 129, 1988
NG-88-1424.	-	**EMERGENGY_PLANNIN	IG_ISSUES**
ITEM ID#	SOURCE	AFFEGTED AREAS	-
86	FM-3/16-9	MP LN ST HS	
The UHL does	referenced in the Linn as providing assistance s not have the staff to unty Plans and State Pla	County Plans and the e for monitoring & decontamination. o perform these functions. Therefore an must be reviewed to eliminate ganization(s) must be identified.	<u>TO BE SUBMITTED BY:</u> MAY 6 <u>STATUS/COMMENTS:</u> IN PROCRESS - Utilize Fire Department Personnel
37	FM-3/16-10	LN	
DESCRIPTION:	<u> </u>		TO BE SUBMITTED BY: MAY 6
Appenaix 2, j The missing (page 2-1, is not includ dccument or page corred	ded in the plans. Action must be submitted.	<u>STATUS/COMMENTS:</u> COMPLETE - Missing page is now in plan
38	FM-3/16-11	LN	
the contents	pages 3-2 and 3-4, show ilable for the Linn Cou	unty Health Department. However,	<u>TO BE SUBMITTED BY:</u> MAY 6 <u>STATUS/COMMENTS:</u> IN PROGRESS - Kit contents identified
9	FM-3/16-12	LN HS	
made to show according to	must be reviewed and ap the acceptable dosimet	ppropriate changes try which is to be distributed d low range dosimetry and	<u>TO BE SUBMITTED BY:</u> MAY 6 <u>STATUS/COMMENTS:</u> COMPLETE - Present dosimetry resources identified
90	FM-3/16-13	LN	
DESCRIPTION:			TO BE_SUBMITTED BY: MAY 6
of the linn (um of Understanding (Ap County Plans) must be a	ppendix 2, page 2-1	

of the Linn County Plans) must be amended to clearly state the actual plume exposure EPZ (Cedar Rapids and Marion city limits) and the second page of the document should be included.

. .

<u>STATUS/COMMENTS:</u> COMPLETE - New copy has been provided

ATTAGHMENT 2 T		SAS	13:07 FRIDAY, 1L 29, 1988 19
NG-88-1424.	U	**EMERGENGY PLANNII	NG ISSUES**
ITEM ID#	SOURCE	AFFECTED_AREAS	
91	FM-3/16-14	TR ST MP LN HS	
establish in areas but th evacuees, b)	e discrepancies: a) Li gress control points a e State Plan only prov State Plan provides s	nn County Plans nd security patrol for evacuated ides traffic control for returning upport for blocking routes to plans do not reflect this.	TO BE SUBMITTED BY: MAY 6 STATUS/COMMENTS: IN PROCRESS
92	FM-3/16-15	LN	
DESCRIPTION:			TO BE SUBMITTED BY: MAY 6
conduct an a Supervisors mention that	and other Linn County agreements the county	hat the county will the LCRERP for the Board of response agencies. There is no has with other organizations will s must be appropriately modified.	STATUS/COMMENTS: COMPLETE
93	FM-3/16-16	MP LN ST HS	
states that surveys in the allowed back	section M.1, of the L the lowa Department of he evacuated areas to (into the affected area	inn County Plan Health will perform radiation determine if evacuees may be as. However, this is not inconsistency must be resolved.	<u>TO BE SUBMITTED BY:</u> MAY 6 <u>STATUS/COMMENTS:</u> IN PROGRESS - State Plan to be appropriately modified
94	FM-3/16-17	LN	x
such as, bags	Resource Summaries, doe contents of emergency s, tags, check sources,	es not adequately kits. Minimum supply items, rubber gloves, maps, batteries, st be appropriately modified.	<u>TO BE SUBMITTED BY:</u> MAY 6 <u>STATUS/COMMENTS:</u> IN PROGRESS - Kits will be developed, obtain kits by 6/24
95	FM-3/16-18	LN	
DESCRIPTION:			TO BE SUBMITTED BY: MAY 6
10B-2 and 10E	, "B-1" and "C-1" (Appe 3-3), incorrectly refer	r to the 10 mile EPZ. These	STATUS/COMMENTS:

10B-2 and 10B-3), incorrectly refer to the 10 mile EPZ. TheseSTATUS/COMMENTS:EBS messages must be amended to clearly state the actual plumeCOMPLETE - Messages amendedexposure pathway.COMPLETE - Messages amended

.



****EMERGENCY PLANNING ISSUES****

SAS

LTEM ID# SOURCE AFFEGTED AREAS

96

FM-3/16-19

DESGRIPTION:

EBS message "H-1A" (Appendix 10, page 10B-11) is not formatted to allow space for listing which schools are to be evacuated. In addition, it does not indicate where parents/ guardians may pick up their children. The message must be appropriately modified.

LN

LN HS

LN

97

FM-3/16-20

DESCRIPTION:

EBS message "E-1" (Appendix 10, page 10B-6) does not allow space to indicate where the reception/relocation centers are located and the appropriate evacuation routes. The EBS message simply instructs residents to refer to the Emergency Action Plan. This is not acceptable and the EBS message must be modified.

98

FM-3/16-21

DESCRIPTION:

Page II-A-3, second paragraph, of the Linn County Plan states "sample press releases are shown in Appendix 10." However, Appendix 10 does not contain sample press releases. A similar reference is made on page 11-G-6. The plans must be appropriately modified to include the sample press releases.

99 FM-3/16-22 LN HS

DESCRIPTION:

Page II-G-1, of the Linn County Plan does not specify the actual procedures utilized to broadcast the EBS messages to the public. The plans must be appropriately modified to clearly state this process.

100

FM-3/16-23 LN

DESCRIPTION:

Pages II-G-3 and II-G-4 of the Linn County Plan

(Public Alerting) state that an EBS message will be prepared & issued and, secondly, the prompt alert and notification system (A&NS) will will be activated. The plans must be amended to clearly indicate the EBS message is issued and released subsequent to activation of A&NS.

TO BE SUBMITTED BY: MAY 6

STATUS/COMMENTS: IN PROGRESS - Review/Revise EBS messages

TO BE SUBMITTED BY: MAY 6

STATUS/COMMENTS: IN PROGRESS

TO BE SUBMITTED BY: MAY 6

STATUS/COMMENTS: COMPLETE

TO BE SUBMITTED BY: MAY 6

STATUS/COMMENTS: IN PROGRESS

TO BE SUBMITTED BY: MAY 6

STATUS/COMMENTS: IN PROGRESS

ATTACHMENT 2 TO NC-88-1424.		SAS		13:07 FRIDAY, OIL 29,	, 1988 21
ITEM ID#	SOURCE	AFFECTED AREAS			•
101	FM-3/16-24	LN			
Linn County Plan) school in Linn Cou	unty will be evacuate for multiple school e	10B-10 of the way to indicate that only one ed. The EBS message must be evacuations and the respective	<u>TO BE SUBMITTED BY:</u> MAY <u>STATUS/COMMENTS:</u> IN PROGRESS	6	
102	FM-3/16-25	LN			
the EPZ. The app	ge II-A-5 is incorrec a 10 mile EPZ and sh ropriate amendment mu includes all of Maric	nows the Linn County EOC outside	<u>TO BE SUBMITTED BY:</u> MAY <u>STATUS/COMMENTS:</u> IN PROGRESS - Will include		
103 <u>DESCRIPTION:</u> Appendix 17 of the Actions for Mobili	FM-3/16-26 e Linn County Plan, F ity-Impaired Individu	TR LN HS Protective Wals, does not indicate the	TO BE SUBMITTED BY: MAY (6	
number of individu amendment must be	uals who are in this made to indicate thi	category. The appropriate is number so that the necessary sportation resources required.	IN PROGRESS		
104	FM-3/16-27	MP LN ST			
Hospital and the 1 1987, is not inclu	eement between the Un lowa Disaster Service uded in the Linn Coun included in both plan	es Division, dated January 20,	<u>TO_BE_SUBMITTED_BY:</u> MAY (<u>STATUS/COMMENTS:</u> COMPLETE - State provided		INS
105	FM-3/16-28	TR LN			
are letters of agr October 9, 1985 an	nd August 15, 1986, r	Linn County Plan Ambulance Service dated espectively. If appropriate, er 9, 1985, must be deleted from	<u>TO BE SUBMITTED BY:</u> MAY O <u>STATUS/COMMENTS:</u> RESOLVED - Both agreement:		

		SAS	13:07 FRIDAY, 129, 1988 22
ATTACHMENT 2 TO NG-88-1424.		**EMERGENCY_PLANNIN	NG ISSUES**
ITEM ID#	SOURCE	AFFECTED AREAS	•
106	FM-3/16-29	MP LN BC	
Service will prov However, a letter The appropriate l	of agreement does n	ton Ambulance o the Area Ambulance Service. ot exist with this organization. ust be obtained and included	<u>TO BE SUBMITTED BY:</u> MAY 6 <u>STATUS/COMMENTS:</u> IN PROGRESS - Eleanor has
Emergency Medical logical accidents provided. Plan m	to medical faciliti ust be modified to c	LN that the Central s transporting victims of radio- es; no further explanation is larify that Central Emergency Area Ambulance Service.	<u>TO BE SUBMITTED BY:</u> MAY 6 <u>STATUS/COMMENTS:</u> GOMPLETE - Minor word change
protective action system. This sys	s to the schools uti tem cannot be access	LN SC HS of Linn County ict superintendent can direct lizing the indoor warning ed by the school superintendent. ndicate the procedure.	<u>TO BE SUBMITTED BY:</u> MAY 6 <u>STATUS/COMMENTS:</u> COMPLETE - School Appendix, par. 1B-1, 1C-1, 1D-1, etc., (previously responded to on 4/8/88)
thus, must be pro visions for KI. L	vided with dosimetry, inn County Plans show	LN HS ar Rapids Central are emergency workers and, training in its use, and pro- uld be modified to reflect this stay in the evacuated area.	<u>TO BE SUBMITTED BY:</u> MAY 6 <u>STATUS/COMMENTS:</u> COMPLETE - Linn County Plan, Table 2-0-2, Workers 1-F-6
does not indicate training. As the	University of lowa must receive the pro	LN training matrix) owa Hospital as a recipient for is the backup hospital, the oper training. The plans must	<u>TO BE SUBMITTED BY:</u> MAY 6 <u>STATUS/COMMENTS:</u> IN PROGRESS - State issue

ATTACHMENT 2 TO NG-88-1424.

SAS

##EMERCENCY PLANNINC ISSUES##

ITEM ID# SOURCE AFFECTED AREAS

111

FM-3/16-34

LN

LN

LN

LN

DESCRIPTION:

Page 11-N-1, section N-1, of the Linn County Plan outlines exercise requirements and frequencies. This section must be amended to be consistent with the exercise criteria as set forth in GMs PR-1, Section A, Planning and Standards and Evaluation Criterion/Exercises and Drills and IN-1, Section N, Exercises and Drills.

112

FM-3/16-35

DESCRIPTION:

Pages II-0-1 and II-0-2 do not account for the initial training of personnel with emergency response responsibilities as required in NUREC-0654, 0.5. The plans must be amended to reflect this requirement.

113

FM-3/16-36

DESCRIPTION:

Page II-N-1, section N-1, does not contain the criteria for conducting an exercise as set forth in NUREC-0654, N.1.a. The plans must be amended to indicate that an exercise shall simulate an emergency that results in off-site radiological releases which would require response by off-site authorities.

114

FM-3/16-37

DESCRIPTION:

Page 1-A-2, section A.2.c., of the Linn County Plan states "Other Federal Emergency Response Plan (FERP)...". FERP is incorrect and should be the Federal Radiological Emergency Response Plan (FRERP). The plans must be appropriately amended.

115

FM-3/16-38 TR LN HS

DESCRIPTION:

Resolve inconsistency and make appropriate changes in Linn County Plans: Responsibility for approving implementation of protective recommendations is given to the Mayor/City Council Members of Cedar Rapids and Marion (Page 1-E-7), Linn County Board of Supervisors (Page 1-F-1), and the Governor of lowa (Page 1-F-2).

TO BE SUBMITTED BY: MAY 6

STATUS/COMMENTS:

IN PROGRESS - Received GM-PR-1, IN-1; incorporate in plan

TO BE SUBMITTED BY: MAY 6

STATUS/COMMENTS: IN PROGRESS - Minor word change

TO BE SUBMITTED BY: MAY 6

STATUS/COMMENTS: IN PROGRESS - Minor word change

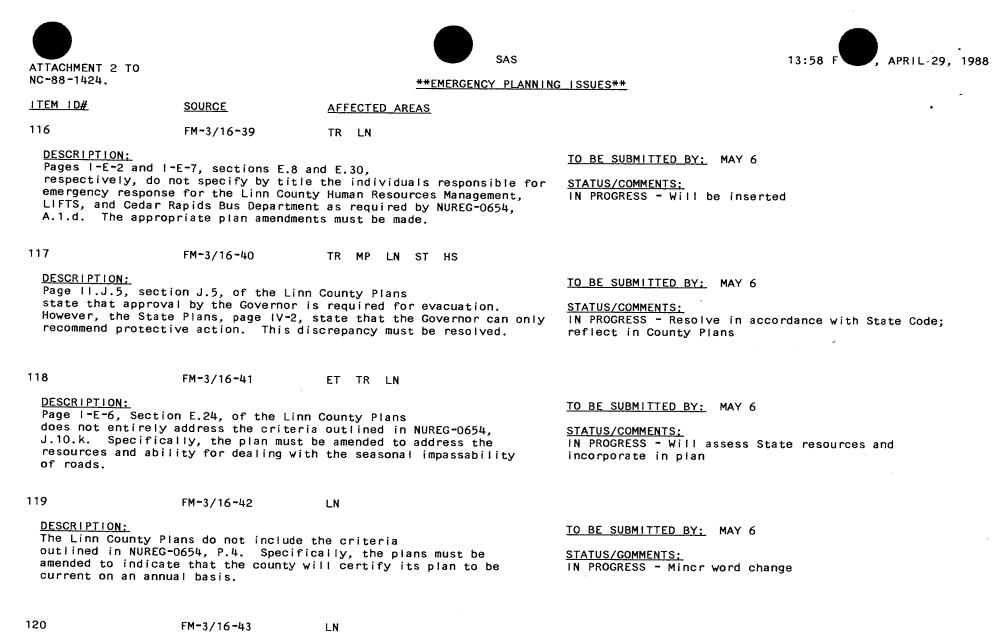
TO BE SUBMITTED BY: MAY 6

STATUS/COMMENTS: IN PROGRESS - Minor word change

TO BE SUBMITTED BY: MAY 6

STATUS/COMMENTS:

IN PROGRESS - Resolve in accordance with State Code; reflect in State Plan



DESCRIPTION:

The public information brochure distributed in the telephone directory to residents within the EPZ does not account for individuals without telephones. Plans must be amended to indicate that brochures will be provided to residences without telephones and also the means used to identify and distribute to this segment. TO BE SUBMITTED BY: AUC 12

STATUS/COMMENTS: Brochure issuance 8/12

ATTACHMENT 2 NC-88-1424.	то

****EMERGENCY PLANNING ISSUES****

SAS

ITEM_ID# SOURCE AFFECTED AREAS

121 FM-3/16-44

>-44

LN

LN

LN

LN

DESCRIPTION:

The plans do not state that advance materials will be provided to official observers per NUREC-0654, N.3.f. The Linn County Plans must be appropriately modified.

TO BE SUBMITTED BY: MAY 6

STATUS/COMMENTS: IN PROGRESS - Minor word change

122

FM-3/16-45

DESCRIPTION:

The table of contents of the plans must be more specific and include a listing of LOA's and school districts which are included in the appendices per NUREG-0654, P.8.

TO BE SUBMITTED BY:

STATUS/COMMENTS: RECEIPT PENDING - Will be done with completion of LOA's

123

FM-3/16-46

DESCRIPTION:

The cross-reference document must be reviewed and revised to indicate the correct current plan references. For example, errors were found in, but not necessarily limited to, NUREG-0654, references A.1.c, A.1.a, A.2.a, C.4, E.1, E.2, and E.6.

124 FI

FM-3/16-47

DESCRIPTION:

Appendix 4 (Notification Systems) has not been updated to reflect the current number of sirens in the EPZ, Plectron FM receives and updated design report. The plan must be appropriately amended.

TO BE SUBMITTED BY: MAY 6

TO BE SUBMITTED BY: MAY 6

IN PROGRESS - Reference review

STATUS/COMMENTS:

STATUS/COMMENTS: IN PROCRESS - IELP - ETA, incorporated into revised Siren Design Report

125

FM-3/16-48 HC HS

DESCRIPTION:

All five Host County Plans show the same generic floor plan for the reception, monitoring, and decontamination functions. The actual facility floor plan and layout utilized for these functions must be shown in each of the Host County Plans. TO BE SUBMITTED BY: MAY 6

STATUS/COMMENTS: IN PROGRESS

		SAS	13:07 FRIDAY, 129, 1988 26
ATTACHMENT 2 TO NG-88-1424.		**EMERCENCY_PLANNIN	IG ISSUES**
ITEM_ID#	SOURCE	AFFECTED_AREAS	· · ·
126	FM-3/16-49	HC HS	
Staffing) specify requires that the monitor within a	e plans document th 12-hr period, a mi	x D, Operational e monitor will be needed." FEMA at personnel/equipment exist to nimum of 20% of estimated evacuees ctual number of monitors needed.	<u>TO BE SUBMITTED BY:</u> MAY 6 <u>STATUS/COMMENTS:</u> COMPLETE
127	FM-3/16-50	нс	
and consistently ation. Appendix	D, Operational Con erning the decision	amended to clearly n level for determining contamin- cepts, uses vague terminology for to decontaminate and the decision	<u>TO BE SUBMITTED BY:</u> MAY 6 <u>STATUS/COMMENTS;</u> IN PROGRESS - Receive State input
Monitoring and De	tamination for equi	HC × D, Equipment edures) do not indicate the action pment. The plans must be	<u>TO BE SUBMITTED BY:</u> MAY 6 <u>STATUS/COMMENTS:</u> IN PROCRESS - Receive State input
Monitoring and De vehicles, specia wheels and front	l attention must be grill. The plans w	HC x D, Equipment edures) state that when monitoring paid to the windshield edges, must be modified to include ls and air filters.	TO BE SUBMITTED BY: MAY 6 STATUS/COMMENTS: COMPLETE
tion Records/Form 5.OR should be re Plan states that	when exposure react	MP LN HC x D, Decontamina- posures of emergency workers above " Page II-K-2 of the Linn County hes 1R the emergency worker shall ency and make appropriate changes.	<u>TO BE SUBMITTED BY:</u> MAY 6 <u>STATUS/COMMENTS:</u> COMPLETE - 1R for emergency workers

ATTAGHMENT 2 TO		SAS	13:07 FRIDAY, IL 29, 1988 27
NG-88-1424.		**EMERGENCY PLANN	INC_ISSUES**
ITEM ID#	SOURCE	AFFECTED_AREAS	:
131	FM-3/16-54	нс	
"contamination"	ost County Plans mu	s "radiation" and Because of differences in their st be reviewed and this	<u>TO BE SUBMITTED BY:</u> MAY 6 <u>STATUS/COMMENTS:</u> COMPLETE
element K.5.b. for decontaminat	Specifically, the tion of emergency w	HC HS address NUREG-0654 plans do not document the means orkers, supplies, instruments, appropriately modified.	<u>TO BE SUBMITTED BY:</u> MAY 6 <u>STATUS/COMMENTS:</u> IN PROGRESS - Receive State input; clarify in Host County Plans
evacuees and the	FM-3/16-56 mal chart, in each bes not address res air vehicles. The y this responsibili	ponsiblilty for monitoring of plans must be appropriately	<u>TO BE SUBMITTED BY:</u> MAY 6 <u>STATUS/COMMENTS:</u> COMPLETE
134 <u>DESCRIPTION:</u> The State Plan d	FM-3/24-5 loes not reference	ST the use of USDA.	<u>TO BE SUBMITTED BY:</u> <u>STATUS/COMMENTS:</u> CLOSED - FEMA 3/24/88 - Exhibit 1 from State

DESCRIPTION:

The Linn County Plan has not been signed by all interested parties, nor have all the Letters of Agreement been signed. A.3. Item readdressed in FM-3/16.

TO BE SUBMITTED BY:

STATUS/COMMENTS: RECEIPT PENDING - LOA issue; contained in response to FM-3/16

ATTACHMENT 2 NG-88-1424.	то

****EMERGENCY PLANNING ISSUES****

SAS

<u>ITEM_ID#</u>	SOURCE	AFFECTED AREAS
-----------------	--------	----------------

136 FM-3/24-17

DESCRIPTION: The Linn County Plan does not indicate the availability of the USDA Emergency Board. E.1.

TO BE SUBMITTED BY:

STATUS/COMMENTS: CLOSED - FEMA 3/24/88 - Exhibit 1 from State

137 FM-3/24-20

DESCRIPTION: The Benton County Plan does not list the correct phone numbers for the Agriculture Extension Agents. E.1.

TO BE SUBMITTED BY:

STATUS/COMMENTS: CLOSED - FEMA 3/24/88 - Exhibit 1 from State

138 FM-3/24-23 MP LN ST

DESCRIPTION:

There are no written messages other than the State "canned" messages in the Linn County Plan. E.7. Item readdressed in FM-3/16.

LN

BC

TO BE SUBMITTED BY: MAY 6

STATUS/COMMENTS: COMPLETE - EBS messages do not belong in the plan; contained in response to FM-3/16

139 FM-3/24-28 ST

DESCRIPTION: The State Plan does not reference where the medical support resources can be found in the county plans. F.2.

TO BE SUBMITTED BY:

STATUS/COMMENTS: CLOSED - FEMA 3/24/88 - Exhibit 1 from State

140

FM-3/24-30

LN

DESCRIPTION:

No provision is made for transient population not residing in area hotels and motels. G.2. Item remains open until specific annexes are completed. TO BE SUBMITTED BY: MAY 6

STATUS/COMMENTS: IN PROGRESS

ATTACHMENT 2 TO		SAS	13:07 FRIDAY, IL 29, 1988
NG-88-1424.		**EMERGENCY_PLANNIN	C_ISSUES**
ITEM ID#	SOURCE	AFFECTED AREAS	•
141	FM-3/24-42	BC	
be performed by	nty Plan states that y DAEC, the UHL and t t with the State Plar	he IDEQ. (currently WAWM) This	<u>TO BE SUBMITTED BY:</u> <u>STATUS/COMMENTS:</u> CLOSED - FEMA 3/24/88 - Exhibit 1 from State
142	FM-3/24-44	ST	
notification p page 2, states page 10, state	notification will co	nsistent in the plan. Chapter V, ome from ISDH and Chapter II, vill come from the Director,	<u>TO BE SUBMITTED BY:</u> <u>STATUS/COMMENTS:</u> CLOSED - FEMA 3/24/88 - Exhibit 1 from State
143	FM-3/24-46	ST	
DESCRIPTION: The charcoal a the State Plan equipment. I.		ca gel sited in cceptable standards for monitoring	<u>TO BE SUBMITTED BY:</u> <u>STATUS/COMMENTS:</u> CLOSED - FEMA 3/24/88 - Exhibit 1 from State
144	FM-3/24-47	ST	
the State Plan	ocedures are given or for relating all mea ivity measurements.	isured parameters to dose rates and	<u>TO BE SUBMITTED BY:</u> <u>STATUS/COMMENTS:</u> CLOSED - FEMA 3/24/88 - Exhibit 1 from State
145	FM-3/24-50	LN	
DESCRIPTION		t identified in the	TO BE SUBMITTED BY: MAY 6
Linn County PL	shelter areas are no an. J.10.a. This it	em was readdressed in FM-2/9 and	STATUS/COMMENTS:

STATUS/COMMENTS: IN PROGRESS - Contained in response to FM-2/9 and FM-3/16

FM-3/16.

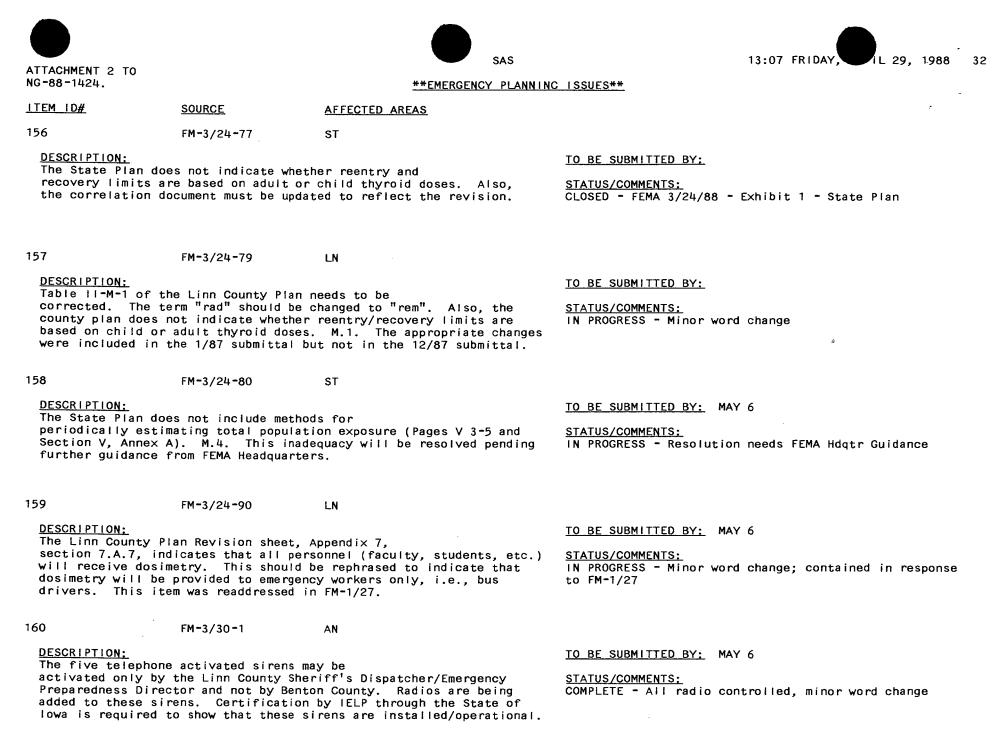
ATTACHMENT 2 TO		SAS	13:07 FRIDAY, 129, 1988 30
NG-88-1424.		**EMERGENCY PLANNIN	G_ISSUES**
<u>ITEM ID#</u>	SOURCE	AFFECTED_AREAS	•
146	FM-3/24-52	ST	
county plans that	at concern transien Nitial response do	the sections in the t notification. J.10.c. Annexes not contain details for protective	TO BE SUBMITTED BY: MAY 6 STATUS/COMMENTS: IN PROGRESS
mobile and hard how may people f how many vehicle	fall under these ca	(p. 11.J-126) but should also state tegories, how they will be moved, whether they have agreements with	<u>TO BE SUBMITTED BY:</u> MAY 6 <u>STATUS/COMMENTS:</u> IN PROGRESS - Contained in response to FM-2/9 °
tained by the co describe the res the mobility imp	sources available t paired. The plan mu	TR BC uals are not main- e initial plan amendment does not o provide evacuation assistance to st be amended to show the number of es available for their evacuation.	TO BE SUBMITTED BY: MAY 6 STATUS/COMMENTS: IN PROGRESS
149 <u>DESCRIPTION:</u> Davenport has no area per the Lir readdressed in F	FM-3/24-58 ot been established on County Plan. J. M-3/16.	LN as a reception 10.h. This item has been	<u>TO BE SUBMITTED BY:</u> <u>STATUS/COMMENTS:</u> CLOSED - Scott County to fulfill a support role; contained in response to FM-3/16
150	FM-3/24-62	ST	

<u>DESCRIPTION:</u> Detailed procedures for estimation of exposure with field measurements are needed for the State Plan. J.11.

TO BE SUBMITTED BY:

<u>STATUS/COMMENTS:</u> CLOSED - FEMA 3/24/88

ATTACHMENT 2 TO		SAS	13:07 FRIDAY, 1L 29,
NG-88-1424.		**EMERGENCY PLANNI	NG ISSUES**
<u>ITEM ID#</u>	SOURCE	AFFECTED_AREAS	
151	FM-3/24-63	LN	
DESCRIPTION:	y Plan should include		TO BE SUBMITTED BY: MAY 6
Resource infor	mation or references	to where the information can be rovided in response are not	<u>STATUS/COMMENTS:</u> IN PROGRESS - Will include statement referring t State Ag. Plan
152	FM-3/24-64	ST .	
<u>DESCRIPTION:</u> The State Plan	a does not reference a	the county plans	TO BE SUBMITTED BY: MAY 6
for specific p	procedures for registent nters. J.12. The ref	ering and monitoring evacuees at ferences provided in response	<u>STATUS/COMMENTS:</u> IN PROGRESS - State issue
153	FM-3/24-65	LN	
<u>DESCRIPTION:</u> The Linn Couny relocation pla	' Plan does not includ Ins for Independence.		<u>TO BE SUBMITTED BY:</u> MAY 6 <u>STATUS/COMMENTS:</u> IN PROGRESS - Contained in response to FM-2/9 an FM-3/16
<u>DESCRIPTION:</u> The Linn Couny relocation pla	' Plan does not includ Ins for Independence.	de the reception/ Dubuque, Davenport, Marshalltown	<u>STATUS/COMMENTS:</u> IN PROGRESS - Contained in response to FM-2/9 an
DESCRIPTION: The Linn Couny relocation pla or lowa City. 154 DESCRIPTION:	Plan does not incluc ns for Independence, J.12. This item was FM-3/24-66	de the reception/ Dubuque, Davenport, Marshalltown readdressed in FM-2/9 and FM-3/16. BC	<u>STATUS/COMMENTS:</u> IN PROGRESS - Contained in response to FM-2/9 an
DESCRIPTION: The Linn Couny relocation pla or lowa City. 154 DESCRIPTION: The Benton Cou	/ Plan does not includ ns for Independence, J.12. This item was FM-3/24-66 Inty Plan does not ind ns for Marshalltown.	de the reception/ Dubuque, Davenport, Marshalltown readdressed in FM-2/9 and FM-3/16. BC	<u>STATUS/COMMENTS:</u> IN PROGRESS - Contained in response to FM-2/9 an FM-3/16 <u>TO BE SUBMITTED BY:</u> MAY 6 <u>STATUS/COMMENTS:</u>
DESCRIPTION: The Linn Couny relocation pla or lowa City. 154 <u>DESCRIPTION:</u> The Benton Cou relocation pla	/ Plan does not includ ns for Independence, J.12. This item was FM-3/24-66 Inty Plan does not ind ns for Marshalltown.	de the reception/ Dubuque, Davenport, Marshalltown readdressed in FM-2/9 and FM-3/16. BC BC	STATUS/COMMENTS: IN PROGRESS - Contained in response to FM-2/9 an FM-3/16 <u>TO BE SUBMITTED BY:</u> MAY 6 <u>STATUS/COMMENTS:</u> IN PROGRESS - Contained in response to FM-2/9 an
DESCRIPTION: The Linn Couny relocation pla or lowa City. 154 DESCRIPTION: The Benton Cou relocation pla in FM-2/9 and 155 DESCRIPTION:	FM-3/24-66 FM-3/24-66 This item was FM-3/24-66 FM-3/10 does not inc ns for Marshalltown. FM-3/16.	LN	STATUS/COMMENTS: IN PROGRESS - Contained in response to FM-2/9 an FM-3/16 <u>TO BE SUBMITTED BY:</u> MAY 6 <u>STATUS/COMMENTS:</u> IN PROGRESS - Contained in response to FM-2/9 an



,



SAS

13:07 FRIDAY, 12 129, 1988 33

##EMERGENCY PLANNING ISSUES##

ITEM ID# SOURCE AFFECTED AREAS

FM-4/1-A1

161

LN

DESCRIPTION:

Reference continues to be made to the 10 mile EPZ, when this EPZ has, in fact, been expanded to include all of Cedar Rapids and Marion. Amendments must be made to reflect this change in the plans, Memorandum of Understanding with Linn County, and the EBS messages.

162

FM-4/1-B1

DESCRIPTION:

There is no indication in the School Plans if there are, or are not, any preschool/day care centers or colleges within the Benton County portion of the EPZ. If not, the plan should include a statement to that effect. If such organizations do exist, provision must be made for them.

SC

SC

SC

SC

163

FM-4/1-B2

DESCRIPTION:

A map showing the limits of the school districts' jurisdictions must be included in the School Plans to ensure appropriate notification to avoid problems resulting from instances where school is located in an unaffected sector, but is responsible for students who reside in affected sector(s). Map on J-23 is inadequate.

164

FM-4/1-B3

DESCRIPTION:

The School Plans must indicate basic information for temporary relocation centers: facility size, capacity for evacuees (taking enrollment into consideration, if facility is a school), criteria used to determine capacity figures. Primary/alternate contacts must be identified and made aware of all responsibilities.

165

FM-4/1-B4

DESCRIPTION:

School Plans for both Linn and Benton Counties must state clearly and consistently: a) when schools will be notified for standby or evacuation, b) the title of the person responsible for notification, c) the official and timely means of notification (primary & backup) d) when schools will actually initiate evacuation.

TO BE SUBMITTED BY: MAY 6

STATUS/COMMENTS: COMPLETE - Minor word change

TO BE SUBMITTED BY: MAY 6

STATUS/COMMENTS:

COMPLETE - Oak Grove School will be entered

TO BE SUBMITTED BY: MAY 6

STATUS/COMMENTS: COMPLETE

TO BE SUBMITTED BY: MAY 6

STATUS/COMMENTS: IN PROGRESS - Changes made in School Appendix, apprise contacts (SOP development)

TO BE SUBMITTED BY: MAY 6

STATUS/COMMENTS: COMPLETE - Exhibit 1, School Appendix

	SAS	13:07 FRIDAY, L 29, 1988 34
	EMERGENCY PLANNIN	G ISSUES
SOURCE	AFFECTED AREAS	
FM-4/1-B5	SC	
cation centers wi	thin five miles of the plume	<u>TO_BE_SUBMITTED_BY:</u> MAY 6 <u>STATUS/COMMENTS:</u> COMPLETE - No_TRC's within 5 miles of EPZ
FM-4/1-B6	SC	
analiad from the s		TO BE SUBMITTED BY: MAY 6
emporary relocatio e. This would for to depart from th	n centers for school children ce evacuees that have been assigned eir route to pick up children in	<u>STATUS/COMMENTS:</u> COMPLETE - No TRC's in Vinton
FM-4/1-B7	SC LN BC	
the temporary re iso address how s	location center. As with Linn tudents, not picked up by parents/	<u>TO BE SUBMITTED BY:</u> MAY 6 <u>STATUS/COMMENTS:</u> COMPLETE - Exhibit 2, Rev. 1, School Appendix
FM-4/1-B8	SC	
		TO BE SUBMITTED BY: MAY 6
dents may be requi abilities of the c the estimated tim	red to stay at temporary relocation enters to accommodate them for an e required for evacuation, and the	<u>STATUS/COMMENTS;</u> COMPLETE - Exhibit provided to FEMA; Exhibit 2, Rev. 1, School Appendix
FM-4/1-B9	SC	
		TO BE SUBMITTED BY: MAY 6
dosimetry and the s for distribution	appropriate training in its use, . Clarify the question of whether	<u>STATUS/COMMENTS:</u> a) COMPLETE - Page 1A-3, School Appendix, b) S.O.P. to be developed
	FM-4/1-B5 FM-4/1-B5 FM-4/1-B6 FM-4/1-B6 FM-4/1-B6 FM-4/1-B6 FM-4/1-B7 FM-4/1-B7 FM-4/1-B7 FM-4/1-B7 FM-4/1-B7 FM-4/1-B7 FM-4/1-B8 must include an a dents may be requi abilities of the c the estimated times FM-4/1-B9 must state that a dosimetry and the s for distribution	H##EMERGENCY PLANNING SOURCE AFFECTED AREAS FM-4/1-B5 SC St be submitted to justify the use boation centers within five miles of the plume EPZ or new centers must be identified and accounted plan. FM-4/1-B6 SC removed from the plan as a reception semporary relocation centers for school children a. This would force evacues that have been assigned to depart from their route to pick up children in the use of Vinton as a temporary relocation center. FM-4/1-B7 SC LN BC Y Plan provides only for students to the temporary relocation center. As with Linn also address how students, not picked up by parents/be transported to the reception centers. FM-4/1-B8 SC must include an analysis to determine for an the centers to accommodate them for an the estimated time required for evacuation, and the sutilized for the estimates.

ATTACHMENT 2 TO NG-88-1424.		SAS **EMERGENCY_PLANNIN	13:07 FRIDAY, 11L 29, 1988 35
<u> 1 TEM I D#</u>	SOURCE	AFFECTED AREAS	•
Benton Community Schools in Vinto	n, but does not docu	SC TR use of buses from e and the Vinton Community ment the transportation assets iately modified in the School	<u>TO BE SUBMITTED BY:</u> MAY 6 <u>STATUS/COMMENTS:</u> COMPLETE
in the School Pl. consistent with referenced to th	the total evacuation	zation and travel time are time. Page J-34 should be cross ne two must be consistent. This	<u>TO BE SUBMITTED BY:</u> MAY 6 <u>STATUS/COMMENTS:</u> IN PROGRESS - Exhibit provided, will need to be adjusted for 100%
Marshall County County Plan and a	are undergoing revis	BC chanan and currently part of the Linn ion. As these plans are , they are also inadequate for	<u>TO BE SUBMITTED BY:</u> <u>STATUS/COMMENTS:</u> SUMMARY STATEMENT - Reviewed for•plan impact
Vinton as a host to that city have cussed, or Marsha	e been reassigned to alltown. Plan must be	BC till refers to f evacuees originally assigned either Independence, not dis- e amended to delete the reference be with the number of evacuees.	<u>TO BE SUBMITTED BY:</u> MAY 6 <u>STATUS/COMMENTS:</u> COMPLETE
number of evacues not account for e	evacuees formerly ass flect the current tot	HC ists the same blan for Marshalltown. It does signed to Vinton. The plan must cal as delineated by the new	<u>TO BE SUBMITTED BY:</u> MAY 6 <u>STATUS/COMMENTS:</u> IN PROGRESS - Population issue - Resolve with ETE pop. data

ATTACHMENT 2 TO NG-88-1424.		SAS **EMERGENCY PLANNING	G_1SSUES**	13:07 FRIDAY,	n L 29, 198	836
ITEM ID#	SOURCE	AFFECTED AREAS			•	-
not identify HACA intended to be pa	rt of the overall res g Zones, per NUREG-00	BC respectively, do as organizations that are sponse organization for 9654 element A.1.a. The plan must	<u>TO BE SUBMITTED BY:</u> MAY <u>STATUS/COMMENTS:</u> COMPLETE	6		
177 <u>DESCRIPTION:</u> Pages A-2 to 10 de for the position of appropriately.	FM-4/1-D2 o not include a conce of County Auditor. 1	BC cept of operations The plans must be modified	<u>TO BE SUBMITTED BY:</u> MAY <u>STATUS/COMMENTS:</u> COMPLETE	6		
specific individua in advance, for th A.1.d. This perso	he Virginia Gay Hospi	in charge of emergency response, ital, per NUREG-0654 element to be assigned on an ad hoc	<u>TO BE SUBMITTED BY:</u> MAY <u>STATUS/COMMENTS:</u> COMPLETE - Change has bee			
responsibilities f described on page impaired/medically	A-21, Section 49, re y ill. No sections h	BC Functions and d Sanitation beyond those referring to the physically have addressed the issues of modified appropriately.	<u>TO BE SUBMITTED BY:</u> MAY <u>STATUS/COMMENTS:</u> COMPLETE - Change has bee			
written agreements Benton County Amat on pages A-1, date	teur Radio Club, or t ed 1/88, and A-2, dat	BC , there are no unty Ministerial Association, the Civil Air Patrol, identified ted 1-86, as emergency response if they will be so designated.	<u>TO BE SUBMITTED BY:</u> <u>STATUS/COMMENTS:</u> RECEIPT PENDING - LOA iss	sue		

ATTACHMENT 2 TO		SAS	13:07 FRIDAY, 11L 29, 1988 3
NG-88-1424.		**EMERGENCY PLANNIN	IG ISSUES**
ITEM ID#	SOURCE	AFFECTED AREAS	•
181	FM-4/1-D6	BC	
DESCRIPTION:			TO BE SUBMITTED BY: MAY 6
contact point or emergency respon	nse organization, a e discrepancies mu	lentified as a 1/88 but is not listed as an and written agreement is not st be resolved and the plans	<u>STATUS/COMMENTS:</u> COMPLETE - Deleted
182	FM-4/1-D7	MP LN BC	
be amended for a officials at the The plans sugges	e GE concerning pla	ing action of State and/or local acing milk animals on stored feed. or extending the 10 mile "distance"	<u>TO BE SUBMITTED BY:</u> MAY 6 <u>STATUS/COMMENTS:</u> COMPLETE - Change to "distance" in Linn County Plan
183	FM-4/1-D8	LN	
notification sys declaration of a establish a time	a SAE and a GE. The for Benton County	the alert and need within 15 minutes of the ne Benton County Plan does not v to issue these initial messages in np for Linn County. Amend the plans.	<u>TO BE SUBMITTED BY:</u> MAY 6 <u>STATUS/COMMENTS:</u> COMPLETE - Change is made
184	FM-4/1-D9	BC	
DESCRIPTION:			TO BE SUBMITTED BY: MAY 6
be accomplished Linn County Plar	ו states that Bento	en activation can h Benton County serving as backup. m County Civil Defence and Marion	<u>STATUS/COMMENTS:</u> COMPLETE - All 3 can back up each other

Linn County Plan states that Benton County Civil Defence and Marion Fire Department have backup capabilities. Resolve the inconsistencies and determine the extent of Marion Fire Departments capabilities.

185

.

FM-4/1-D10 MP LN BC

DESCRIPTION:

EBS messages for both the general public evacuation and school evacuation should be modified to place less reliance on telephone directories. If ALL Benton County residents are supplied with telephone directories, the plan must so state and public must be informed to retain the books. Requires Linn Plan documentation also.

TO BE SUBMITTED BY; MAY 6

STATUS/COMMENTS: COMPLETE - Changes made



SAS

##EMERGENCY PLANNING ISSUES##

ITEM ID# SOURCE AFFECTED AREAS FM-4/1-D11

186

MP LN BC

BC

BC

BC

EΤ

DESCRIPTION:

The plans must be modified to clearly state the procedures utilized to broadcast the EBS messages to the public. In previous exercises, EBS stations maintained copies of messages and landmark descriptions. To issue the message, the county EOC telephones the responsible individual and provide instructions.

187

DESCRIPTION:

The description of the educational package: a) still

FM-4/1-D12

refers to 10 mile EPZ, b) does not provide for distribution to residents without telephones and c) acknowledges that the telephone book insert and handout are reviewed and updated on an annual basis, but does not state that it is disseminated annually. Resolve this.

188

FM-4/1-D13

DESCRIPTION:

Benton County Plan: a) does not include maps of preselected radiological sampling and monitoring points, b) does not include map on G-7 in cross reference c) does not include or account for traffic capacities of 150 segment north to Independence(p.J-31-1) d) does not make clear the purpose of map on J-29. Resolve this.

189

FM-4/1-D14

DESCRIPTION:

The Map on page J-18 indicates 100 people utilize the Pleasant Creek State Park on weekdays, the table indicates 200. This discrepancy must be resolved and coordinated with FEMA evacuation time study memo dated February 16, 1988 to reflect the actual usage of this facility.

190

FM-4/1-D15

DESCRIPTION:

In accordance with FEMA Evacuation Time Study (ETS) memo, dates February 16, 1988, population maps, per NUREG-0654 element J.10.b, and all attendant plan text, must be amended to account for the population reflected in the Census Bureau's 1986 Estimates of Population.

TO BE SUBMITTED BY: MAY 6

STATUS/COMMENTS: COMPLETE - Changes made

TO BE SUBMITTED BY: MAY 6

STATUS/COMMENTS: COMPLETE - Change is made

TO BE SUBMITTED BY: MAY 6

STATUS/COMMENTS: IN PROGRESS

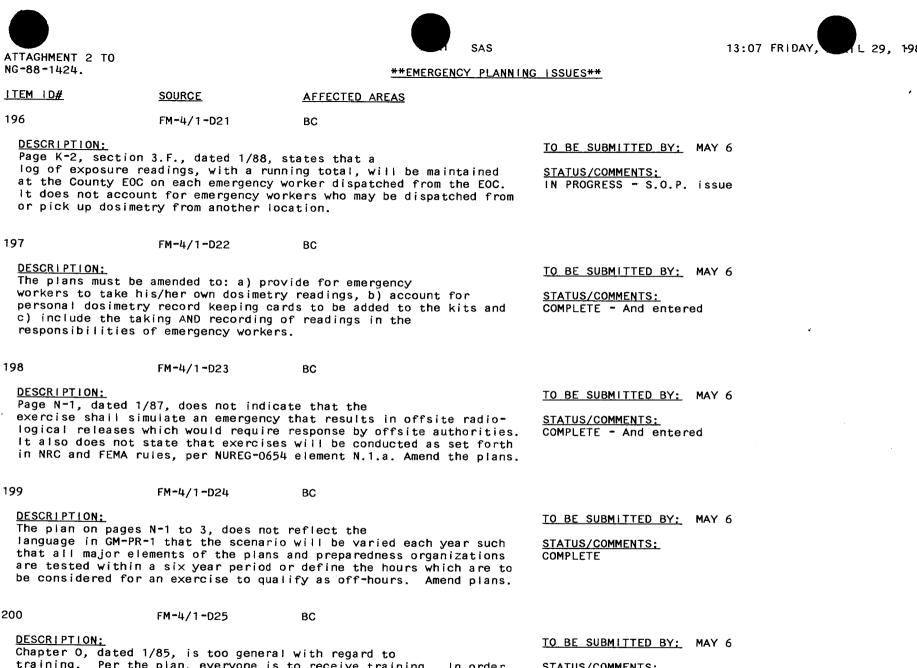
TO BE SUBMITTED BY: MAY 6

STATUS/COMMENTS: IN PROGRESS - Data has been received

TO BE SUBMITTED BY: MAY 6

STATUS/COMMENTS: IN PROGRESS

ATTACHMENT 2 1	.0	SAS	13:07 FRIDAY, 129,
NG-88-1424.		**EMERGENCY_PLANNI	ING ISSUES**
ITEM ID#	SOURCE	AFFECTED AREAS	
191	FM-4/1-D16	BC	
of persons w other confin to account f	y Plan must: a) state a whose mobility may be in mement b) cross reference	mpaired due to institutional or we table on p. J-17 to this element micles c) include p. A-10. sect. 29.	<u>TO BE SUBMITTED BY:</u> MAY 6 <u>STATUS/COMMENTS:</u> COMPLETE - Entered in plan
192	FM-4/1-D17	BC	
DESCRIPTION:			TO BE SUBMITTED BY: MAY 6
do not discu	ferenced for NUREG-065 iss the means of reloca The plan must be ame	tion for transportation dependent	<u>STATUS/COMMENTS:</u> IN PROCRESS - Receive county input and incorpora plans
193	FM-4/1-D18	MP ET LN BC	
DESCRIPTION:	_		TO BE SUBMITTED BY: MAY 6
DESCRIPTION: As with the for the DAEC County in FM	Host County Plans, the Site specific inform		<u>TO BE SUBMITTED BY:</u> MAY 6 <u>STATUS/COMMENTS:</u> IN PROGRESS
DESCRIPTION: As with the for the DAEC County in FM August 12, 1	Host County Plans, the Site specific inform 1-2/16 must also be add 988 submission.	ETS is inadequate mation identified for Linn ressed for Benton County in the	STATUS/COMMENTS:
DESCRIPTION: As with the for the DAEC County in FM August 12, 1	Host County Plans, the Site specific infom 1-2/16 must also be add 988 submission. FM-4/1-D19	ETS is inadequate mation identified for Linn	STATUS/COMMENTS: IN PROGRESS
DESCRIPTION: As with the for the DAEC County in FM August 12, 1 194 DESCRIPTION: Amend the Li	Host County Plans, the Site specific inform -2/16 must also be add 988 submission. FM-4/1-D19 nn County Plan, Benton	ETS is inadequate mation identified for Linn ressed for Benton County in the TR MP LN BC ST County Plan, and	STATUS/COMMENTS: IN PROGRESS TO BE SUBMITTED BY: MAY 6
DESCRIPTION: As with the for the DAEC County in FM August 12, 1 194 DESCRIPTION: Amend the Li the State PI	Host County Plans, the Site specific inform -2/16 must also be add 988 submission. FM-4/1-D19 nn County Plan, Benton	ETS is inadequate mation identified for Linn ressed for Benton County in the TR MP LN BC ST County Plan, and the Governor's role in	<u>STATUS/COMMENTS:</u> IN PROGRESS <u>TO BE SUBMITTED BY:</u> MAY 6 <u>STATUS/COMMENTS:</u>
DESCRIPTION: As with the for the DAEC County in FM August 12, 1 194 DESCRIPTION: Amend the Li the State PI	Host County Plans, the Site specific inform 1-2/16 must also be add 988 submission. FM-4/1-D19 nn County Plan, Benton an for consistency on	ETS is inadequate mation identified for Linn ressed for Benton County in the TR MP LN BC ST County Plan, and the Governor's role in	<u>STATUS/COMMENTS:</u> IN PROGRESS <u>TO BE SUBMITTED BY:</u> MAY 6 <u>STATUS/COMMENTS:</u> IN PROGRESS - Review State Code and resolve with
DESCRIPTION: As with the for the DAEC County in FM August 12, 1 194 DESCRIPTION: Amend the Li the State PI recommending	Host County Plans, the Site specific infom 2/16 must also be add 988 submission. FM-4/1-D19 nn County Plan, Benton an for consistency on or approving the evact FM-4/1-D20	ETS is inadequate mation identified for Linn ressed for Benton County in the TR MP LN BC ST County Plan, and the Governor's role in uation order. BC	<u>STATUS/COMMENTS:</u> IN PROGRESS <u>TO BE SUBMITTED BY:</u> MAY 6 <u>STATUS/COMMENTS:</u> IN PROGRESS - Review State Code and resolve with



training. Per the plan, everyone is to receive training. In order to ensure that certain emergency workers are not overlooked inadvertently, a matrix must be added to show which emergency workers will receive specific training. <u>STATUS/COMMENTS:</u> COMPLETE

ATTACHMENT 2 TO NG-88-1424.		SAS **EMERGENCY_PLANNIN	NC 15511F5##	13:07	7 FRIDAY,	. 29, 1988	41
ITEM ID#	SOURCE	AFFECTED AREAS				¢	
201	FM-4/1-D26	BC			,		
that is provided Office of Emergen Not specified. T	by IELP in coordin ncy Management. This same training	identifies training ination with the Benton County The frequency of this training is g is provided on an annual basis in ty Plan must also cite frequency.	<u>TO BE SUBMITTED BY:</u> M <u>STATUS/COMMENTS:</u> COMPLETE	1AY 6			
initial training bilities as requi	FM-4/1-D27 dated 1-85, do not of personnel with ired in NUREG-0654 ct this requirement	n emergency response responsi- 4 element 0.5. The plans must be	<u>TO BE SUBMITTED BY:</u> M <u>STATUS/COMMENTS:</u> COMPLETE	1AY 6			
the plans are "co NUREG-0654, eleme plan is reviewed/	oordinated" with of ent P.3. Currently /signed by Benton (BC ended to reflect that other response organizations per ly, the plan only states that the County Supervisors and County to adhere as closely as possible.	<u>TO BE SUBMITTED BY:</u> M <u>STATUS/COMMENTS:</u> COMPLETE	1AY 6			

204

.

FM-4/1-D29

DESCRIPTION:

Pages J-24, section 21, and J-28, section 30, both dated 1/88, refer to the original 7 areas rather than the updated 9. The plans must be amended accordingly.

BC

205 FM-4/1-D30

-D30 TR BC

DESCRIPTION:

Page G-3, section 14, dated 1/88, must be clarified and amended to indicate the meaning of evacuate. Currently, plan indicates evacuation of a given radius of DAEC. Accepted practice of determining protective action recommendations adheres to the keyhole concept, i.e. the affected area. TO BE SUBMITTED BY: MAY 6

TO BE SUBMITTED BY: MAY 6

STATUS/COMMENTS: COMPLETE

STATUS/COMMENTS:

COMPLETE

ATTACHMENT 2 TO		SAS	13:07 FRIDAY, 11 29, 1988 42
NG-88-1424.		**EMERGENCY PLANNIN	G ISSUES**
ITEM ID#	SOURCE	AFFECTED AREAS	· ·
206	FM-4/1-D31	MP LN BC	
County Plan and Li PNSS and PANS. Th sirens having PA c	ney also contain a di Sapabilities. Resolv	n the Benton ssigned two different names screpancy on the number of e these inconsistencies. The n the ANS Design Report.	<u>TO BE SUBMITTED BY:</u> MAY 6 <u>STATUS/COMMENTS:</u> COMPLETE - PANS is correct
emergency access f potential number c dosimetry and KI.	of dairy farmers affe	he plan does not indicate the cted, nor the provision of in same, for farmers for	TO BE SUBMITTED BY: MAY 6 STATUS/COMMENTS: COMPLETE
equipped to handle logical contaminat Hospital. LOA wit	ion, these persons w h Mercy in Linn Coun	MP LN BC hospital Is that have sustained radio- ill be transported to Mercy ty Plan must include entire EPZ be added to both County Plans.	TO BE SUBMITTED BY: STATUS/COMMENTS: RECEIPT PENDING - LOA to be obtained
Hospital as the of includes this faci prioritizations ar	lity among a list of e made nor LOA's pro	MP LN BC ST ity of lowa al. The Benton County Plan, alternative sites for which no vided. Reference is made to the nt & include appropriate LOA's.	<u>TO BE SUBMITTED BY:</u> <u>STATUS/COMMENTS:</u> RECEIPT PENDING - LOA to be obtained
air ambulances fro ments, b) identify in the plan, c) cl	, by name, these hel	owa City in mutual aid agree- icopter air ambulance services opters are to be used by Linn	TO BE SUBMITTED BY: MAY 6 STATUS/COMMENTS: COMPLETE

-

ATTACHMENT 2 TO NG-88-1424.	

****EMERGENCY PLANNING ISSUES****

SAS

ITEM ID# SOURCE AFFECTED AREAS FM-4/1-D36

211

BC

DESCRIPTION: Benton County Plan must be amended to indicate: a) the quantity of the limited supply of KI in order to determine adequacy, ie., quantity required by X number of emergency workers for Y number of days, b) the procedures to assure that inventories are managed to account for shelf life. or c) a source for additional supplies.

212

FM-4/1-D37 MP BC ST

DESCRIPTION:

Regarding establishment of ingress-control points and security patrols in evacuated areas, plans must include: a) provision for lowa State Patrol support to keep personnel out or to form security patrols of evacuated areas b) consistency on the support provided by the lowa Dept. of Transportation for blocking routes into area.

213

FM-4/1-D38 BC

DESCRIPTION:

Appendix 10. Emergency Equipment Inventory, does not adequately describe the contents of emergency kits. Minimum supply items, such as, bags, tags, check sources, rubber gloves, maps, batteries, etc. are not shown. The plans must be modified appropriately.

214

FM-4/1-D39

DESCRIPTION:

Plan must be amended to include: a) identification of local response groups, including personnel & equipment resources. b) consistency throughout the plan regarding these groups and radiological field survey responsibility, c) clarification of references to both the Benton County Public Health and Benton County Health.

BC

LN

215

FM-4/1-D40

DESCRIPTION:

Linn County Plan accounts for the activation of the Prompt Alert & Notification System by the Linn County/Municipal Civil Defense (daytime)/Linn County Sheriff's communication center (offhours) (or Linn County EOC, if activated). Benton County must provide a means of prompt activation off-hours and prior to EOC activation.

TO BE SUBMITTED BY: MAY 6

STATUS/COMMENTS:

a) COMPLETE - Change is made in Benton Plan

TO BE SUBMITTED BY: MAY 6

STATUS/COMMENTS: IN PROGRESS - State issue

TO BE SUBMITTED BY: MAY 6

STATUS/COMMENTS: COMPLETE

TO BE SUBMITTED BY: MAY 6

STATUS/COMMENTS: COMPLETE

TO BE SUBMITTED BY: MAY 6

STATUS/COMMENTS: NO ACTION REQUIRED - per M. Carroll 4/29/88



SAS

****EMERCENCY PLANNING ISSUES****

ITEM ID# SOURCE AFFECTED AREAS

216 FM-4/1-D41

which by the County.

DESCRIPTION:

TO BE SUBMITTED BY: MAY 6

Pages D-2 through 7 describe various actions by IELP and the State and local governments at the 4 ECLs. Distinction must be made between which actions will be taken by the State and

STATUS/COMMENTS: COMPLETE

217

FM-4/1-E

DESCRIPTION:

TO BE SUBMITTED BY: MAY 6

Benton County Plan still needs to a) delete carry over references to the Vinton Reception Center and former sector designations, b) cite bus capacities for Benton County Transportation Service, c) provide assurance that these bus drivers will also receive training in dosimetry as well as their role in the plan.

BC

BC

STATUS/COMMENTS: COMPLETE