



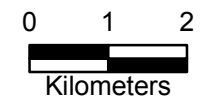
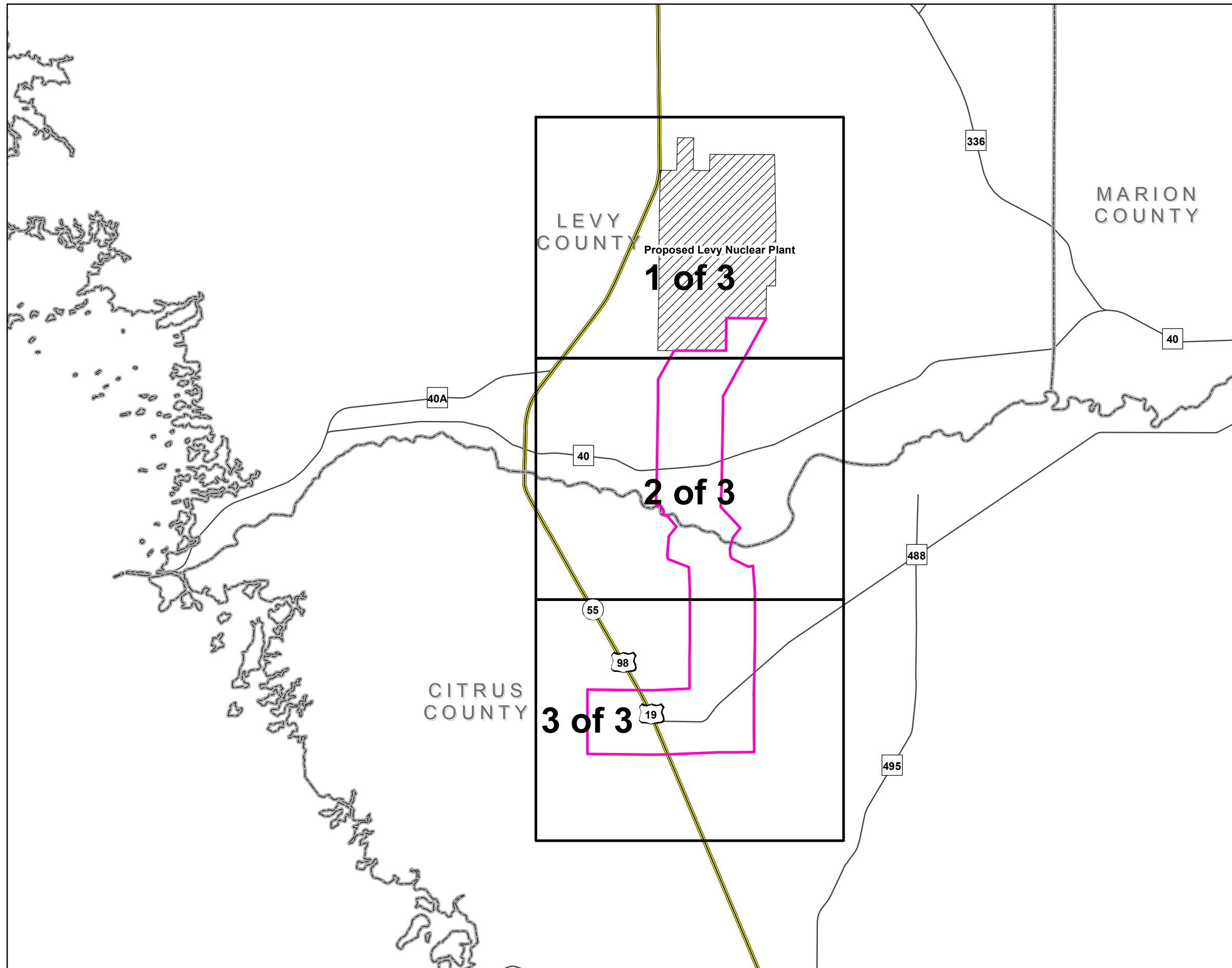




**LEGEND**

-  Map index
-  Corridor boundary
-  Proposed LNP
-  County boundary
-  Interstate
-  US road
-  State road
-  Toll road
-  County road



Progress Energy Florida  
**Levy Nuclear Plant  
Units 1 and 2  
Part 3, Environmental Report**

---

LNP to Proposed Citrus Substation  
Map Key  
FIGURE 2.2-7  
Rev 0