APPENDIX C REFERENCES

American National Standards Institute (ANSI)

March 10, 1982.
—————, ANSI N45.2-1977, "Quality Assurance Program Requirements for Nuclear Facilities." 1977.
—————, ANSI N45.2.6, "Qualifications of Inspection, Examination, and Testing Personnel for Nuclear Power Plants." 1973.
—————, ANSI N45.2.9-1979, "Requirements for Collection, Storage, and Maintenance of Quality Assurance Records for Nuclear Power Plants." 1979.
—————, ANSI N45.2.12, "Requirements for Auditing of Quality Assurance Programs for Nuclear Power Plants." 1977.
—————, ANSI NQA-1-1983, "Quality Assurance Program Requirements for Nuclear Power Plants." 1983.
American National Standards Institute and American Nuclear Society (ANSI/ANS)
—————, ANSI/ANS-2.8-1992, "Determining Design Basis Flooding at Power Reactor Sites." 1992.
American Society of Civil Engineers and Structural Engineering Institute (SEI/ASCE)
—————, SEI/ASCE 7-02, "Minimum Design Loads for Buildings and Other Structures." 2002.
American Society of Heating, Refrigerating and Air-Conditioning Engineers (ASHRAE)
————, "2001 ASHRAE Handbook—Fundamentals." July 2001.
American Society for Nondestructive Testing (ASNT)
—————, ASNT-TC-1A, "Recommended Practice, Personnel Qualification and Certification in Nondestructive Testing." January 1, 2001.
American Society for Testing and Standards (ASTM)
—————, ASTM D1586-84, "Standard Test Method for Penetration Test and Split-barrel Sampling of Soils." 1992.

—————, AS Soils." March 200	STM D1587-94, "Standard Practice for Thin-walled Geotechnical Sampling of 00.
—————. AS Purposes," March	STM D2487, "Test Method for Classification of Soils for Engineering 10, 2000.
—————, AS Procedure)." Feb	STM D2488, "Practice for Description and Identification of Soils (Visual-Manual ruary 10, 2000.
	rm D3740, "Standard Practice for Minimum Requirements for Agencies ng and/or Inspection of Soil and Rock as Used in Engineering Design and
—————, AS Samples." Janua	STM D4220-95, "Standard Practices for Preserving and Transporting Soil ry 1, 2000.
—————, AS Core Samples." I	STM D5079-90, "Standard Practices for Preserving and Transporting Rock May 1, 1990.
	STM D-5778-95, "Standard Test Method for Performing Electronic Friction one Penetration Testing of Soils." January 1, 2000.
Electric Power R	esearch Institute (EPRI)
	eismic Hazard Methodology for the Central and Eastern United States." EPRI: Palo Alto, California. July 1986.
	08910, Revision 1, "CEUS Ground Motion Project - Model Development and Palo Alto, California. August 2003.
Research Project	oppersmith, K.J., Johnston, A.C., Metzeger, A.G., and Abrabasz, W.J. 2556-12, "Methods for Assessing Maximum Earthquakes in the Central and Ites." EPRI: Palo Alto, California. 1987.
	hnston, A.C., et al. TR-102261-VI, "The Earthquakes of Stable Continental Palo Alto, California. 1994.
	R-102261, "Engineering Characterization of Earthquake Strong Ground Motion Sites." Palo Alto, California. 1994.
————, TF Palo Alto, Californ	R-102293, "Guidelines for Determining Design-Basis Ground Motions." EPRI: nia. 1993.
Mississippi Code	
————, Tit	tle 33, Chapter 15, Mississippi Code of 1972.
————, <i>Tit</i> 1972, Annotated.	tle 33, Chapter 15, Emergency Management Law of 1980, Mississippi Code 1980.
Draft	C2

— — — —, Title 45, Section 14, Radiation Protection Law of 1978, Mississippi Code 1972,
Annotated. 1978.
National Climatic Data Center (NCDC)
, "Cooperative Summary of the Day TD 3200 POR—2001 Data CDROM, Eastern United States, Puerto Rico, and Virgin Islands." NCDC: Asheville, North Carolina. November 2002.
—————, "Cooperative Summary of the Day TD 3200 POR—2001 Data CDROM, Central United States." NCDC: Asheville, North Carolina. November 2002.
—————, "Jackson, Mississippi, 2003 Local Climatological Data, Annual Summary with Comparative Data." NCDC: Asheville, North Carolina. 2004.
————, "Solar and Meteorological Surface Observational Network (SAMSON) for Eastern U.S. CDROM." NCDC: Asheville, North Carolina. September 1993.
—————, Storm Event Database, "Storm Events for Mississippi, Query Results, Hail Event(s) Reported in Claiborne County, Mississippi Between 01/01/1950 and 09/30/2004." http://www4.ncdc.noaa.gov/cgi-win/wwcgi.dll?wwevent~storms (December 20, 2004). (ADAMS Accession No. ML050130527).
—————, Storm Event Database, "Storm Events for Mississippi, Query Results, Snow & Ice Event(s) Reported in Claiborne County, Mississippi Between 01/01/1950 and 09/30/2004." http://www4.ncdc.noaa.gov/cgi-win/wwcgi.dll?wwevent~storms (December 20, 2004). (ADAMS Accession No. ML050130524).
—————, "Southeast Mississippi Divisional Normals—Precipitation, Period 1971–2000." Climatography of the United States. No. 85. NCDC: Asheville, North Carolina. June 15, 2002.
—————, "Southeast Mississippi Divisional Normals—Temperature, Period 1971–2000." Climatography of the United States. No. 85. NCDC: Asheville, North Carolina. June 15, 2002.
National Oceanic and Atmospheric Administration (NOAA)
——————————————————————————————————————
——————————————————————————————————————
—————, Hydrometeorological Report No. 53, "Seasonal Variation of 10-Square-Mile Probable Maximum Precipitation Estimates. United States East of the 105th Meridian." NOAA: Washington, DC. April 1980.

Final C3 October 2005

—————, Technical Paper 16, "Maximum 24-Hour Precipitation in the United States." U.S. Weather Bureau: Washington, DC. January 1952.
————, "Tsunami, The Great Waves." http://www.prh.noaa.gov/itic/library/pubs/greatwaves/tsunami_great_waves.html (December 17, 2004).
National Severe Storms Laboratory (NSSL)
————, "Severe Thunderstorm Climatology, Total Threat." National Severe Storms Laboratory. August 29, 2003. http://www.nssl.noaa.gov/hazard/totalthreat.html (January 16, 2005). (ADAMS Accession No. ML050180187).
National Weather Service (NWS)
————, "Hydrometeorological Design Studies Center." http://www.nws.noaa.gov/oh/hdsc/max_precip/pmp.html (December 16, 2004).
————, "NWS Jackson, MS Climate Zone." http://www.srh.noaa.gov/jan/temp-hi-lohtml (December 16, 2004). (ADAMS Accession No. ML043520084).
————, "NWS Jackson, MS—St. Joseph 3N Climate." http://www.srh.noaa.gov/jan/climate/climate_saintjoseph3n.htm (January 12, 2005). (ADAMS Accession No. ML050130513).
Southern Regional Climate Center (SRCC)
————, "Monthly Total Snowfall, Jackson WSFO Airport, Mississippi." http://cirrus.dnr.state.sc.us/cgi-bin/sercc/cliMONtsnf.pl?ms4472 (January 16, 2005). (ADAMS Accession No. ML051950526).
————, "Climate Synopsis for Mississippi." http://www.srcc.lsu.edu/southernClimate/atlas/msdescription (December 16, 2004). (ADAMS Accession No. ML043520091).
————, "Monthly Precipitation, Port Gibson 1 NW, Mississippi." http://cirrus.dnr.state.sc.us/cgi-bin/sercc/cliMAIN.pl?ms7132 (January 12, 2005). (ADAMS Accession No. ML050130516).
————, "Monthly Total Snowfall, Jackson 4 NW, Mississippi." http://cirrus.dnr.state.sc.us/cgi-bin/sercc/cliMAIN.pl?ms4467 (January 16, 2005). (ADAMS Accession No. ML050180180).
————, "Monthly Total Snowfall, Port Gibson 1 NW, Mississippi." http://cirrus.dnr.state.sc.us/cgi-bin/sercc/cliMAIN.pl?ms7132 (January 12, 2005). (ADAMS Accession No. ML050130509).

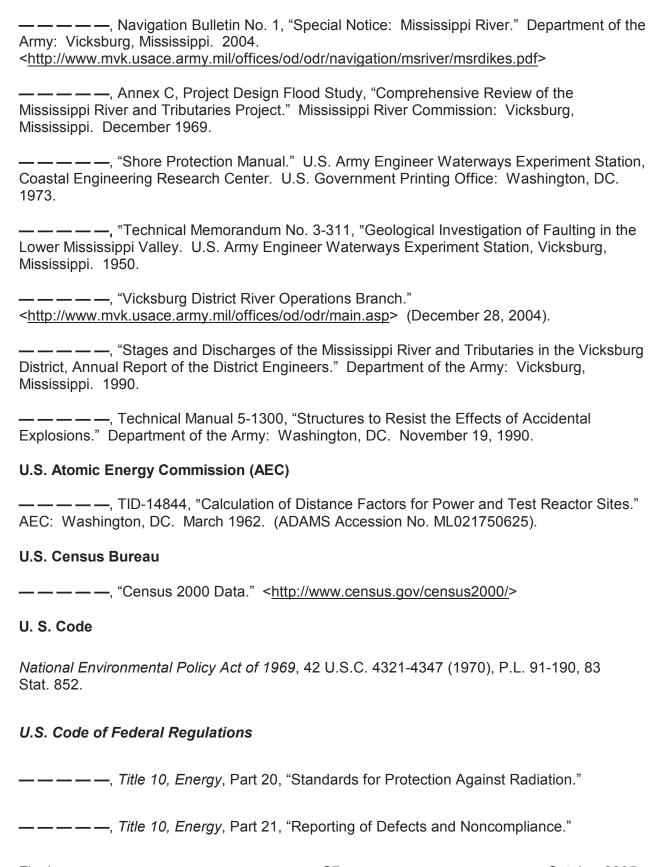
Final C4 October 2005

————, "Vicksburg Military Park, Mississippi Period of Record General Climate Summary—Temperature." http://cirrus.dnr.state.sc.us/cgi-bin/sercc/cliMAIN.pl?ms9216 (January 11, 2005). (ADAMS Accession No. ML050130520).
State of Louisiana
————, "Emergency Operations Plan (LEOP)." State of Louisiana, Office of Emergency Preparedness: Baton Rouge, Louisiana. March 2002.
————, Executive Reorganization Act, LA. R.S. 36:358(E) and 408(F). 1975.
————, Louisiana Disaster Act of 1974, LA. R.S. 29:701 et seq. 1974.
————, Louisiana Environmental Affairs Act, LA. R.S. 30:1051 et seq. 1979.
—————, Louisiana Environmental Quality Act, Acts 1983, No. 97. (L.R.S. 30:2001 et seq.). Effective. February 1, 1984.
—————, "Louisiana Peacetime Radiological Response Plan." Revision 9. State of Louisiana, Radiological Emergency Planning & Response: Baton Rouge, Louisiana. December 2000.
——————————————————————————————————————
— — — —, Radiological Emergency Response Operational Procedure 2, "Notification and Headquarters Activation." Louisiana Department of Environmental Quality: Baton Rouge, Louisiana.
—————, Radiological Emergency Response Operational Procedure 4, "Radiation Exposure Control. Louisiana Department of Environmental Quality: Baton Rouge, Louisiana.
State of Mississippi
————, The Constitution of the State of Mississippi. 1890.
————, Executive Order 653. November 16, 1990.
—————, Mississippi Comprehensive Emergency Management Plan, Volume III, Revision 6, "Mississippi Radiological Emergency Preparedness Plan." Mississippi Emergency Management Agency, Radiological Emergency Preparedness Section: Jackson, Mississippi. July 2001.
System Energy Resources, Inc. (SERI)
——————————————————————————————————————

Final C5 October 2005

——————————————————————————————————————
—————. Early Site Permit for the Grand Gulf Nuclear Station Site—Part 3, Revision 0, "Environmental Report." SERI: Jackson, Mississippi. October 2003.
—————, Early Site Permit for the Grand Gulf Nuclear Station Site—Part 4, Revision 0, "Emergency Planning Information." SERI: Jackson, Mississippi. October 2003.
——————————————————————————————————————
——————————————————————————————————————
—————, December 10, 2004, Letter from George A. Zinke, System Energy Resources, Inc., to NRC. Subject: Response to Request for Additional Information Letter No. 5 - System Energy Resources, Inc., Early Site Permit Application for Grand Gulf ESP Site. (ADAMS Accession No. ML05038174).
U.S. Army Corps of Engineers (USACE)
—————, 1994 Flood Control and Navigation Maps—Mississippi River. USACE, Mississippi Valley Division: Vicksburg, Mississippi. 1994.
—————, EM-1110-2-1100 (Revision 1), "Coastal Engineering Manual." Department of the Army: Washington, DC. July, 2003.
—————, EM-1110-2-1411, "Standard Project Flood Determinations." Department of the Army: Washington, DC. 1965
————, "Geological Investigation of the Alluvial Valley of the Lower Mississippi River." Mississippi River Comm. Vicksburg, Mississippi, 1944.
————, "Geomorphology and Quaternary Geologic History of the Lower Mississippi Valley," U.S. Army Engineer Waterways Experiment Station, Vicksburg, Miss., 1994.
—————, "HEC-1 Download." U.S. Army Corps of Engineers Hydrologic Engineering Center. 1998. http://www.hec.usace.army.mil/software/legacysoftware/hec1/hec1-download.htm >
————, "Ice Jam Database." < http://www.crrel.usace.army.mil/ierd/ijdb/ (December 28, 2004).
————, "National Inventory of Dams." < http://crunch.tec.army.mil/nid/webpages/nid.cfm (January 4, 2005).

Final C6 October 2005



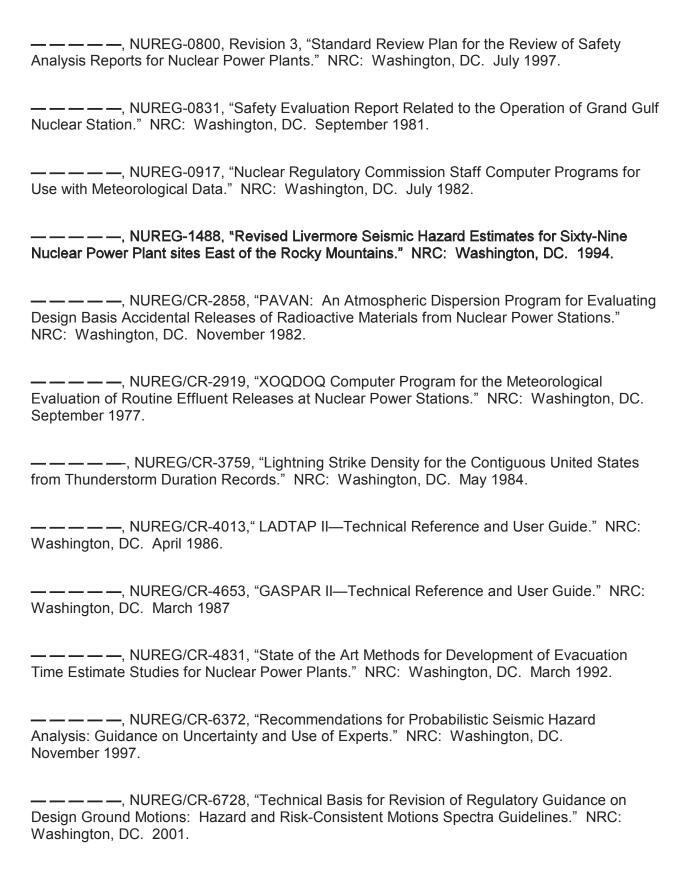
Final C7 October 2005

————, Title 10, I Facilities."	Energy, Part 50, "Domestic Licensing of Production and Utilization
————, Title 10, Licensing and Related R	Energy, Part 51, "Environmental Protection Regulations for Domestic Regulatory Functions."
	Energy, Part 52, "Early Site Permits; Standard Design Certifications; s for Nuclear Power Plants."
————, Title 10, I	Energy, Part 71, "Packaging and Transportation of Radioactive
————, Title 10, L	Energy, Part 73, "Physical Protection of Plants and Materials."
————, Title 10, L	Energy, Part 100, "Reactor Site Criteria."
————, 49 CFR F Packagings."	Part 173, "Shippers—General Requirements for Shipments and
U.S. Environmental Pro	otection Agency (EPA)
	I-R-92-001, "Manual of Protective Action Guides and Protective Actions EPA: Washington, DC. May 1992.
U.S. Geological Survey	<i>'</i>
————, "Ground V Survey: Reston, Virginia	Water Atlas of the United States." Ed. J.A. Miller. U.S. Geological a. 2004.
	Stream Water Quality Accounting Network." nasqan/progdocs/statables.html> (January 4, 2005).
————, "National	Water Information System." < http://nwis.waterdata.usgs.gov/nwis/>.
http://nwis.waterdata.usscale_y=1&format=rdb&	Water Information System." sgs.gov/nwis/discharge/?site_no=07289000&agencycd=USGS&set_lo date_format=YYYY-MM- value&submitted_form=brief_list> (January 4, 2005).

Final C8 October 2005

—————, "Peak Streamflow for the Nation—USGS 07289000 Mississippi River at
Vicksburg, Mississippi." http://nwis.waterdata.usgs.gov/nwis/peak?site_no=07289000&agency_cd=USGS&format=htm
!> (November 15, 2004.)
————, Water Supply Paper 1870-D, "Summary of Floods in the United States during
1966." U.S. Geological Survey: Reston, Virginia. 1971.
————, Water Supply Paper 2030, "Summary of Floods in the United States during
1969." U.S. Geological Survey: Reston, Virginia. 1975.
—————, Final Technical Report No. 01HQGR0052. Cox, R.T. "Investigation of Seismically-Induced Liquefaction in the Southern Mississippi Embayment." National
Earthquake Hazards Reduction Program. Reston, Virginia. 2002
U.S. Nuclear Regulatory Commission (NRC)
NUREG-Series Reports
————, NUREG/CR-4461, Revision 1, "Tornado Climatology of the Contiguous United
States." NRC: Washington, DC April 2005.
—————, NUREG-0654/FEMA-REP-1, Revision 1, "Criteria for Preparation and Evaluation
of Radiological Emergency Response Plans and Preparedness in Support of Nuclear Power Plants." Washington, DC. November 1980.
— — — —, NUREG-0654/FEMA-REP-1, Revision 1, Supplement 2, "Criteria for Preparation
and Evaluation of Radiological Emergency Response Plans and Preparedness in Support of
Nuclear Power Plants—Criteria for Emergency Planning in an Early Site Permit Application—Draft Report for Comment." NRC: Washington, DC. April 1996.
Application—Draft Report for Comment. NRC. Washington, DC. April 1990.
————, NUREG-0654/FEMA-REP-1, Revision 1, Supplement 3, "Criteria for Preparation
and Evaluation of Radiological Emergency Response Plans and Preparedness in Support of
Nuclear Power Plants—Criteria for Protective Action Recommendations for Severe
Accidents—Draft Report for Interim Use and Comment." NRC: Washington, DC. July 1996.
NUIDEO 0000 "Eurational Oritoria () Eurapia December 1971
— — — —, NUREG-0696, "Functional Criteria for Emergency Response Facilities—Final Report." NRC: Washington, DC, February 1981.

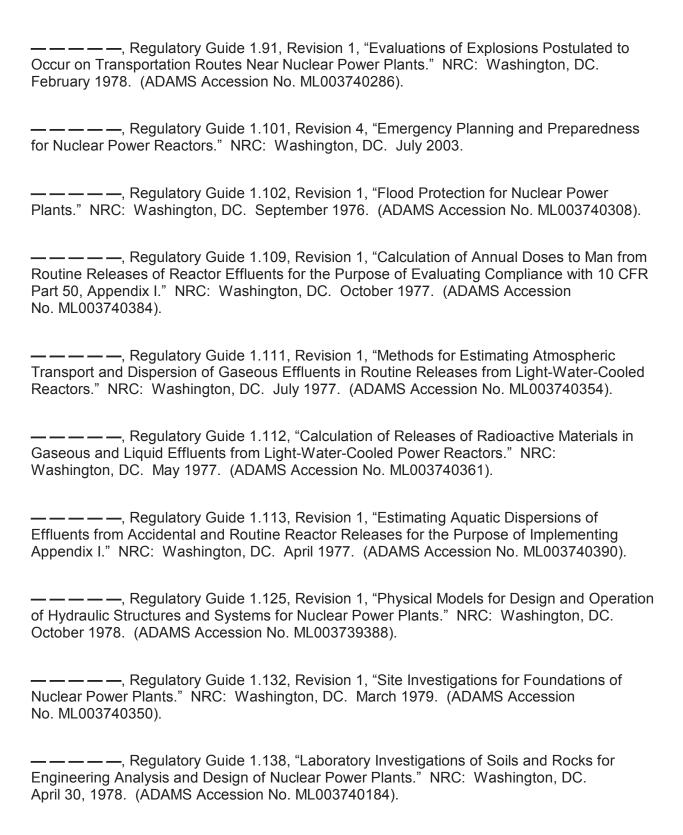
Final C9 October 2005



Final C10 October 2005

Regulatory Guides
————, Draft Guide DG-1101, "Site Investigations for Foundations of Nuclear Power Plants." NRCWashington, DC. February 2001. (ADAMS Accession No. ML010510162).
————, Draft Guide DG-1109, "Laboratory Investigations of Soils and Rocks for Engineering Analyses and Design of Nuclear Power Plants." NRC Washington, DC. August 2001. (ADAMS Accession No. ML012420328).
—————, Regulatory Guide 1.3, Revision 2, "Assumptions Used for Evaluating the Potential Radiological Consequences of a Loss of Coolant Accident for Boiling Water Reactors." NRC: Washington, DC. June 1974. (ADAMS Accession No. ML003739601).
—————, Safety Guide 23, Proposed Revision 1, "Onsite Meteorological Programs." NRC: Washington, DC. September 1980.
—————, Safety Guide 25, "Assumptions Used for Evaluating the Potential Radiological Consequences of a Fuel Handling Accident in the Fuel Handling and Storage Facility for Boiling and Pressurized Water Reactors." NRC: Washington, DC. March 1972. (ADAMS Accession No. ML003769781).
—————, Regulatory Guide 1.27, "Ultimate Heat Sink for Nuclear Power Plants." NRC: Washington, DC. January 1976. (ADAMS Accession No. ML003739969).
—————, Regulatory Guide 1.29, Revision 3, "Seismic Design Classification." NRC: Washington, DC. September 1978. (ADAMS Accession No. ML003739983).
—————, Regulatory Guide 1.59, Revision 2, "Design Basis Floods for Nuclear Power Plants." NRC: Washington, DC. August 1977. (ADAMS Accession No. ML003740388).
————, Regulatory Guide 1.60, Revision 1, "Design Response Spectra for Seismic Design of Nuclear Power Plants," December 1973.
—————, Regulatory Guide 1.70, Revision 3, "Standard Format and Content of Safety Analysis Reports for Nuclear Power Plants—LWR Edition." NRC: Washington, DC. November 1978. (ADAMS Accession Nos. ML003740072, ML003740108, and ML003740116).
—————, Regulatory Guide 1.78, Revision 1, "Evaluating the Habitability of a Nuclear Power Plant Control Room During a Postulated Hazardous Chemical Release." NRC: Washington, DC. December 2001. (ADAMS Accession No. ML013100014).

Final C11 October 2005



Final C12 October 2005

—————, Regulatory Guide 1.145, "Atmospheric Dispersion Models for Potential Accident Consequence Assessments at Nuclear Power Plants." NRC: Washington, DC. November 1982.
—————, Regulatory Guide 1.165, "Identification and Characterization of Seismic Sources and Determination of Safe Shutdown Earthquake Ground Motion." NRC: Washington, DC. March 1997. (ADAMS Accession No. ML003740084).
—————, Regulatory Guide 1.183, "Alternative Radiological Source Terms for Evaluating Design Basis Accidents at Nuclear Power Reactors." NRC: Washington, DC. July 2000. (ADAMS Accession No. ML003716792).
—————, Regulatory Guide 1.198, "Procedures and Criteria for Assessing Seismic Soil Liquefaction at Nuclear Power Plant Sites." November 2003.
—————, Regulatory Guide 4.4, "Reporting Procedure for Mathematical Models Select to Predict Heated Effluent Dispersion in Natural Water Bodies." NRC: Washington, DC. May 1974. (ADAMS Accession No. ML003739535).
—————, Regulatory Guide 4.7, Revision 2, "General Site Suitability Criteria for Nuclear Power Stations." NRC: Washington, DC. April 1998. (ADAMS Accession No. ML003739894).
NRC Letters
—————, March 25, 1988, Letter from L.S. Rubinstein, USNRC to E.E. Kintner, ALWR Utility Steering Committee, Subject: ALWR Design Basis Tornado. (ADAMS Accession No. ML031270370).
Other NRC Documents
————, NRR Review Standard, RS-002, "Processing Applications for Early Site Permits." NRC: Washington, DC. May 3, 2004. (ADAMS Accession No. ML040700236).
————, "Pre-application Site Visit to Grand Gulf Nuclear Station for Familiarization with Geotechnical Data Gathering Processes for Early Site Permit." NRC Memorandum from C.J. Paulk to J.E. Lyons. August 19, 2002. (ADAMS Accession No. ML022320222).
————, "Site Analysis Branch Position—Winter Precipitation Loads." NRC Memorandum from H.R. Denton to R.R. Maccary. March 24, 1975. (ADAMS Accession No. ML050630277).

Final C13 October 2005

—————, "System Energy Resources, Inc.,—NRC Inspection of Applicant and Contractor Quality Assurance Activities Involved with Preparation of the Application for an Early Site Permit, NRC Inspection Report 052000009/2004001." March 19, 2004. (ADAMS Accession No. ML040830045).

Other References

Corporate Authors

Enercon Services, Inc., Project No. ENTO-002, Revision 5, "Quality Assurance Project Planning Document for Entergy Nuclear Potomac Early Site Permitting Project, Grand Gulf Nuclear Station Site." Enercon Services, Inc. October 6, 2003.

Mississippi Power & Light Company. "Evacuation Time Estimates for the Grand Gulf Nuclear Station Plume Exposure Pathway Emergency Planning Zone." Grand Gulf Nuclear Station Emergency Plan, Appendix E. Mississippi Power & Light Company: Jackson, Mississippi. March 1986.

Port Gibson/Claiborne County Civil Defense. "Port Gibson/Claiborne County Radiological Emergency Preparedness Plan." Revision 5. PGCCD: Port Gibson, Mississippi. August 2003.

Individual Authors

Atkinson, G.M. and Boone, D.M. "Ground-Motion Relations for Eastern North America." *Bulletin of Seismological Society of America*. Vol. 85, No. 1, pp. 17-30. 1995.

Ambraseys, N.N. "Engineering Seismology: Earthquake Engineering and Structural Dynamics." *Elsevier Science*. Vol. 17, pp. 1-105. 1988.

Anderson, J.G. and S.E. Hough, "A Model for the Shape of the Fourier Amplitude Spectrum of Acceleration at High Frequencies," *Bulletin of the Seismological Society of America*. 1984.

Bakun, W.H. And M.G. Hopper, "Magnitude and Locations of the 1811–1812 New Madrid, Missouri, and the 1886 Charleston, South Carolina Earthquake." *Bulletin of Seismological Society of America*. Vol. 94, No. 1. 2004.

Chow, V.T., Bulletin 462, "Hydrologic Determination of Waterway Areas for the Design of Drainage Structures in Small Drainage Basins." University of Illinois, Experimental Station: Urbana, Illinois. 1962.

Chow, V.T. Open Channel Hydraulics. McGraw-Hill: New York. 1959.

Final C-14 October 2005

Cox, R.T., Larsen, D., Forman, S.L., Woods, J., Morat, J., and Galluzzi, J. "Preliminary Assessment of Sand Blows in the Southern Mississippi Embayment." *Bulletin of the Seismological Society of America*. Vol. 94, No. 3, pp. 1125-1142. 2004.

Dockery, D.T. III, and Marble, J.C. "Seismic Stratigraphy of the Jackson Dome." Mississippi Geology. Vol. 19, No. 3, pp. 29-43. 1998

Feddes, R.G., R.A. Clark, and R.C. Runnels. Technical Report 28, "A Hydrometeorological Study Related to the Distribution of Precipitation and Runoff over Small Drainage Basins–Urban Versus Rural Areas." Texas A&M University Water Resources Institute: College Station, Texas. 1970.

Fujita, T.T. SMRP Research Paper 162, "Areal Survey of Grand Gulf Plant and Vicinity After the April 17, 1978 Tornado." Department of the Geophysical Sciences, The University of Chicago: Chicago, Illinois. May 1978.

Hudlow, M.D. Technical Report 3, "Techniques for Hydrograph Synthesis Based on Analysis of Data from Small Drainage Basins in Texas." Texas A&M University, Water Resources Institute: College Station, Texas. 1966.

Jarrell, J.D., et al., NOAA Technical Memorandum NWS TPC-1, "The Deadliest, Costliest, and Most Intense United States Hurricanes from 1900 to 2000 (And Other Frequently Requested Hurricane Facts)." NOAA Atlantic Oceanographic and Meteorological Laboratory Hurricane Research Division: Miami, Florida, October 2001. (ADAMS Accession No. ML050130530).

Johnston, A.C. "Seismic Moment Assessment of Earthquakes in Stable Continental Regions: III. New Madrid 1811-1812, Charleston 1886 and Lisbon 1755." *Geophysical Journal International*. Vol. 126, pp. 314-344. 1996.

Jones, K., et al., Technical Report 2002-01, "The Development of a U.S. Climatology of Extreme Ice Loads." National Climatic Data Center: Asheville, North Carolina. December 2002.

Korshover, J., NOAA Technical Memorandum ERL ARL-55, "Climatology of Stagnating Anticyclones East of the Rocky Mountains, 1936–1975." NOAA Environmental Research Laboratories: Silver Spring, Maryland. March 1976.

Kulwahy, F.H. and P.W. Mayne. Electric Power Research Institute Report EL 6800, Research Project 1493-6, "Manual on Estimating Soil Properties for Foundation Design." EPRI: Palo Alto, California. 1990.

Final C-15 October 2005

Lockridge, P.A., L.S. Whiteside and J.F. Lander. "Tsunamis and Tsunami-Like Waves of the Eastern United States." *The International Journal of the Tsunami Society.* Vol. 20, No. 3. 2002. http://epubs.lanl.gov/tsunami/ts203.pdf

McDonald, J.R. "Assessment of Tornado Damage to the Grand Gulf Nuclear Generating Station." Institute for Disaster Research, Texas Tech University: Lubbock, Texas. June 1978. (ADAMS Accession No. 7811210046).

Ramsdell, Jr., V.A. "Technical Evaluation Report on Design Basis Tornadoes for the Grand Gulf ESP Site." Pacific Northwest National Laboratories: Richland, Washington. November 9, 2004. (ADAMS Accession No. ML050050234).

Schweig, E.S., R.B. VanArsdale, and R.K. Burroughs. "Subsurface Structure in the Vicinity of an Intraplate Earthquake Swarm." 1991.

Silva, W.J., Technical Report NCEER-97-0010. "Characteristics of Vertical Strong Ground Motions for Applications to Engineering Design." 1997.

Silva, W.J., N. Abrahamson, G. Toro, and C. Costantino. "Description and Validation of the Stochastic Ground Motion Model." Report Submitted to Brookhaven National Laboratory, Associated Universities, Inc., Upton, New York. 1997.

Silva, W.J. N. Gregor, and R. Darragh. "Development of Regional Hard Rock Attenuation Relations for Central and Eastern North American, Pacific Engineering and Analysis." 2002.

Simpson, R.H., et al. "The Atlantic Hurricane Season of 1969." *Monthly Weather Review*. pp. 293–306. April 1970.

Savy, J.B. et al. UCRL-ID-115111, "Eastern Seismic Hazard Characterization Update." Lawrence Livermore National Laboratory: Livermore, California. June 1993.

Temple, J.M. "Evaluation of Existing Evacuation Time Estimates and Analysis of Potential Impediments to Protective Actions, Grand Gulf Nuclear Station." Black Diamond Consultants, Inc. May 2003.

Temple, J.M. "Evaluation of Existing Evacuation Time Estimates and Analysis of Potential Impediments to Protective Actions, Grand Gulf Nuclear Station." Revision 1. Black Diamond Consultants, Inc. January 2005.

Final C-16 October 2005

This page intentionally blank