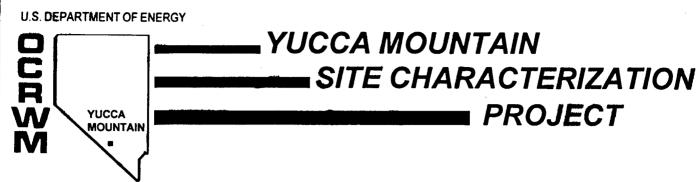


PROJECT



YUCCA MOUNTAIN SITE CHARACTERIZATION PROJECT

TECHNICAL DATA CATALOG (QUARTERLY SUPPLEMENT)



162.8

DECEMBER 31, 1993

UNITED STATES DEPARTMENT OF ENERGY

YUCCA MOUNTAIN SITE CHARACTERIZATION PROJECT

TECHNICAL DATA CATALOG (QUARTERLY SUPPLEMENT)

DECEMBER 31, 1993

TABLE OF CONTENTS

		PAGE
INTRODUCTION .		. 1
ENVIRONMENTAL I	MONITORING AND MITIGATION PLAN	. 4
METEOROLOGICAL	MONITORING PLAN	. 7
SITE CHARACTER	IZATION PROGRAM BASELINE	. 8
SITE CHARACTER	IZATION PROGRAM BASELINE-PROTOTYPE	.54
SOCIOECONOMIC	PLAN	.55
APPENDIX A:	SITE CHARACTERIZATION PROGRAM BASELINE ACTIVITY NUMBERS AND NAMES	A-1
APPENDIX B:	GEOLOGIC AND ENGINEERING MATERIALS: BIBLIOGRAPHY OF CHEMICAL SPECIES (GEMBOCHS) SPECIES AND DATA TYPES	B-1
APPENDIX C:	GEMBOCHS MODIFICATIONS AND ADDITIONS: 1st QUARTER, FY 1994	C-1
APPENDIX D:	GEOGRAPHIC NODAL INFORMATION STUDY AND EVALUATION SYSTEM (GENISES) ADDITIONS: 1st QUARTER, FY 1994	D-1

INTRODUCTION

The March 21, 1993, Department of Energy (DOE)/Nuclear Regulatory Commission (NRC) Site-Specific Procedural Agreement for Geologic Repository Site Investigation and Characterization Program requires the DOE to develop and maintain a catalog of data which will be updated and provided to the NRC at least quarterly. This catalog is to include a description of the data; the time (date), place, and method of acquisition; and where it may be examined. The Yucca Mountain Site Characterization Project (YMP) Technical Data Catalog is published and distributed in accordance with the requirements of the Site-Specific Agreement.

The YMP Technical Data Catalog is a report based on reference information contained in the YMP Automated Technical Data Tracking System (ATDT). The reference information is provided by Participants for data acquired or developed in support of the YMP. The Technical Data Catalog is updated quarterly and published in the month following the end of each quarter. A complete revision to the Catalog is published at the end of each fiscal year. Supplements to the end-of-year edition are published each quarter. These supplements provide information related to new data items not included in previous quarterly updates and data items affected by changes to previously published reference information. The Technical Data Catalog, dated September 30, 1993, should be retained as the baseline document for the supplements until the end-of-year revision is published and distributed in October 1994.

Requests for technical data referenced in the Data Catalog must be submitted in writing to the YMP Project Manager, Robert M. Nelson, Jr., at the following address:

> U.S. Department of Energy Yucca Mountain Site Characterization Project Office P.O. Box 98608 Las Vegas, NV 89193-8608

Requests should reference the Data Tracking Number (DTN) used to identify each data item included in the Data Catalog and should include the following information: the requester's name, organization, address, and telephone number; the scope of the data requested; a description of the intended use of the data; and any special format preferences. In response to specific requests, the YMP will provide the solicited technical data or information regarding where the data may be examined.

The information contained in the Technical Data Catalog is organized by the governing plan under which the referenced technical data were acquired or developed. The applicable governing plans are identified in the Table of Contents. Site Characterization Program Baseline (SCPB) data items referenced in the Catalog are further grouped by SCPB Activity Number.

The Technical Data Catalog format includes the following information for each referenced data item:

- (1) <u>Data Tracking Number</u> Unique identifier for the referenced data item.
- (2) <u>Data Title/Description</u> A brief description of the referenced data item.
- (3) <u>Acquisition/Development Period</u> The date or range of dates during which the referenced data item was acquired or developed.
- (4) <u>Acquisition/Development Location</u> The field or laboratory location where the referenced data item was acquired or developed.

(NOTE: Locations are identified by unique names/identifiers or coordinates. Locations identified by coordinates may be expressed in geographic, Nevada state plane, or Universal Transverse Mercator (UTM). Nevada state plane coordinates are indicated by an "(N)" at the end of each coordinate; UTM coordinates are indicated by a "(U)".)

- (5) <u>Acquisition/Development Method</u> A brief description of the method used and/or the procedure followed to acquire or develop the referenced data item.
- (6) <u>Data Type</u> An "A" for acquired data or a "D" for developed data.
- (7) <u>Qualified</u> A "Y" for Yes or an "N" for No indicating whether or not the referenced data item was acquired or developed in accordance with an NRC accepted quality assurance program or qualified in accordance with appropriate YMP procedures.

(NOTE: Developed data items derived from other data sources are not classified as "Qualified" unless the data sources are also qualified.)

(8) <u>Data Location</u> - A "P" indicates that the data reside in, and may be examined only at, a Participant Data Archive. A "T" indicates that the data are in the Technical Data Base (TDB) and may be examined there or at the Central Records Facility (CRF). A "C" indicates that the data are in, and may be examined at, the CRF.

New data items, which were not included in a previous quarterly edition of the Technical Data Catalog, are identified by an asterisk (*) preceding the DTN. Changes to reference information published in a previous edition of the Catalog are identified by a double asterisk (**) preceding the DTN for each affected data item.

Appendix A of this document lists the activity numbers and titles of all SCPB related data items referenced in the Catalog. Appendix B outlines the types of data that are available in the Geologic and Engineering Materials Bibliography of Chemical Species (GEMBOCHS) component of the TDB. Appendix C identifies additions or modifications that were incorporated into the GEMBOCHS data base during the current quarter. Appendix D identifies additions or modifications that were incorporated into the Geographic Nodal Information Study and Evaluation System (GENISES)-data base during the current quarter.

	ENVIRONMENTAL MONITO	RING AND MITIGATION	PLAN	T Q D U L I A O F L C I A T F T Y I I P E O
DATA TRACKING NO.	TITLE/DESCRIPTION	ACQN/DEVL PERIOD	ACQN/DEVL METHOD	E D N
**GS920300012548.001	DATA ON GROUND-WATER LEVELS AND SPRING FLOWS, INCLUDING WELL DEPTHS, CASING INFORMATION, DISCHARGE MEASUREMENTS, WELL AND SPRING LOCATIONS.	02/01/90-05/09/91	DATA WERE COLLECTED USING STANDARD USGS PRACTICES.	ANP
	ACQN/DEVL LOCATION : 36 00'00"N 117 00'00"	W ;37 00'00"N 116 0	0100.M	
**GS920500012548.002	DATA ON GROUND-WATER LEVELS AND SPRINGFLOWS, INCLUDING WELL DEPTHS, CASING INFORMATION, DISCHARGE MEASUREMENTS, AND WELL AND SPRING LOCATIONS.	05/10/91-12/31/91	DATA WERE COLLECTED USING HP-54, HP-61, HP-99, AND HP-166.	ANP
	ACQN/DEVL LOCATION : 36 00'00"N 117 00'00	W ;37 00'00"N 116 0	0'00"W	
**GS920500012548.003	QUARTERLY DATA COLLECTED FOR FIRST QUARTER OF 1992 FOR REPORT "DATA ON GROUND-WATER LEVELS AND SPRINGFLOWS IN THE YUCCA MOUNTAIN REGION OF SOUTHERN NEVADA AND CALIFORNIA, JANUARY - MARCH 1992.	03/21/92-04/30/92	USGS STANDARD METHODS	DNP
	ACQN/DEVL LOCATION : USGS WRD, LAS VEGAS			
**GS920600012548.004	RAW DATA ON WATER-LEVEL MEASUREMENTS, QW AND SPRING DISCHARGES FOR JANUARY THRU MARCH 1992.	01/01/92-03/31/92	DATA WERE COLLECTED USING HP-54, RO, WATER-FLOW MEASUREMENTS USING WEIRS, FLUMES, AND BARRELS; HP-61, RO, USE OF HAND-HELD STEEL TAPES (IN VERTICAL BOREHOLES); HP-99, R1, INSTRUCTION FOR OPERATION OF A WELL SOUNDER FOR MEASURING WATER LEVELS; AND HP-166, RO, STREAM DISCHARGE MEASUREMENTS USING A PYGMY METER.	A N P
	ACQN/DEVL LOCATION : 36 00'N 117 00'W ;37	00'N 116 00'W]	

					T Q D U L I A O
	ENVIRONMENTAL MONITO	RING AND MITIGATION	PLAN		FLC IA TFT YII
DATA TRACKING NO.	TITLE/DESCRIPTION	ACQN/DEVL PERIOD	ACQN/DEVL METHOD	·	P E O E D N
		07/01/02-10/21/93	FIFLD DATA COLLECTED	BETWEEN 7/1/93 TO	АУР

.

*GS931000121347.006 QUARTERLY DATA REPORT ON PRELIMINARY DATA OF GROUND-WATER LEVELS AND SPRING FLOWS IN THE YUCCA MOUNTAIN REGION FOR THE PERIOD JULY THROUGH SEPTEMBER, 1993 DATA COLLECTED IN COOPERATION WITH THE U.S. DEPT. OF ENERGY AND USGS WATER-RESOURCES MONITORING PROGRAM

07/01/93-10/21/93 FIELD DATA COLLECTED BETWEEN 7/1/93 TO 9/30/93 ACCORDING TO HP-26, R1, METHOD FOR CALIBRATING WATER-LEVEL MEASUREMENT EQUIPMENT USING THE REFERENCE STEEL TAPE; HP-54, R1, WATER-FLOW MEASUREMENTS USING 90 DEGREE V-NOTCH WEIRS, FLUMES AND BARRELS, HP-61, RO, USE OF HAND-HELD STEEL TAPES (IN VERTICAL BOREHOLES); HP-99, R1, INSTRUCTION FOR OPERATION OF A WELL SOUNDER FOR MEASURING WATER LEVELS; AND HP-166, R1, STREAM DISCHARGE MEASUREMENTS USING A PYGMY CURRENT METER

ACON/DEVL	LOCATION	:	36666666666666666666666666666666666666	18, 17"N 19, 54"N 20, 14"N 22, 29"N 22, 30"N 22, 52"N 24, 11"N 25, 25"N 25, 25"N 25, 25"N 25, 32"N 25, 32"N 25, 32"N 25, 32"N 27, 55"N 28, 48"N	116 116 116 116 116 116 116 116 116 116	39'29"W 42'53"W 16'33"W 16'57"W 19'27"W 27'43"W 17'11"W 17'27"W 20'53"W 50'11"W 19'04"W 26'46"W
			36	27'28"N	116	50'11"W
						26'46"W
			36	28' 58"N	116	19′53"W
			36		116	20'28"W
			36	29'29"N	116	08′57"W
			36	30' 0 9" N		30'27"W
			36	32'13"N		13′38"W
			36	33'10"N	116	29′40"W
			36	34'28"N		-
			36			
			36	34'56"N	116	
			36			02'14"W
			36			17'59"W
			36			24'33"W
			36	38'35"N	116	23'40"W

FLC ΙΑ ENVIRONMENTAL MONITORING AND MITIGATION PLAN TFT YII PEO ACQN/DEVL METHOD EDN ACON/DEVL PERIOD TITLE/DESCRIPTION DATA TRACKING NO. _____ ______ _____ 36 41'30"N 116 41'12"W 36 45'28"N 116 23'22"W 36 54'45"N 116 38'39"W 36 55'20"N 116 37'03"W J-11 J-12 J-13 UE-25 WT #13 UE-25 WT #15 UE-25P #1 USW VH-1 06/01/93-09/30/93 DATA WAS CHECKED FOR ACCURACY AND DNP *GS931100121347.007 SELECTED GROUND-WATER DATA FOR YUCCA REASONABLENESS AND DEVELOPED ACCORDING TO MOUNTAIN REGION, SOUTHERN NEVADA AND EASTERN CALIFORNIA, THROUGH DECEMBER

ACQN/DEVL LOCATION : USGS-WRD, LAS VEGAS, NV

1992, BY R.J. LACAMERA AND C.L.

WESTENBURG.

STANDARD USGS PROCEDURE.

ТΩ DUL IAO

				T Q D U L I A O F L C
	METEOROLOGICA	AL MONITORING PLAN		I A T F T Y I I
DATA TRACKING NO.	TITLE/DESCRIPTION	ACQN/DEVL PERIOD	ACQN/DEVL METHOD	P E O E D N
*TM00000000001.044	AMBIENT AIR MONITORING REPORT, APRIL - JUNE 1993	04/01/93-06/30/93	REFORMATTING OF DATA ACQUIRED BY DATALOGGERS	DΥΡ
	ACON/DEVL LOCATION : YUCCA MOUNTAIN SITE A	AREA		
*TM00000000001.045	AMBIENT AIR MONITORING DATA, JANUARY - JUNE 1993	01/01/93-06/30/93	DATA ACQUIRED BY DATALOGGERS	АУР
	ACQN/DEVL LOCATION : YUCCA MOUNTAIN SITE A	AREA		
*TM00000000001.046	AMBIENT AIR MONITORING DATA, JULY - SEPTEMBER 1993	07/01/93-09/30/93	DATA ACQUIRED BY DATALOGGERS	АҮР
	ACQN/DEVL LOCATION : YUCCA MOUNTAIN SITE A	AREA		
*TM00000000001.047	AMBIENT AIR MONITORING REPORT, JULY - SEPTEMBER 1993	07/01/93-09/30/93	REFORMATTING OF DATA ACQUIRED BY DATALOGGERS	DΥΡ
	A THE TARABLE AND A WHORE MOUNTAIN STEE I	ADF A		

.

7

ACQN/DEVL LOCATION : YUCCA MOUNTAIN SITE AREA

.

	SITE CHARACTER	RIZATION PLAN BASELIN	T Q D U I A F L T F Y I P E	O C A T I
DATA TRACKING NO.	TITLE/DESCRIPTION	ACQN/DEVL PERIOD	ACQN/DEVL METHOD E D	N -
Activity - 8.3.1.2.	1.2.1			
*GS921108312121.001	SURFACE WATER DISCHARGE DATA INCLUDING COPIES OF RECORDER CHARTS AND PRECIPITATION DATA COLLECTED DURING THE 1992 WATER YEAR FOR YUCCA MOUNTAIN AND VICINITY, NYE COUNTY, NV, AND INYO COUNTY CA.	10/01/91-09/30/92	THESE DATA WERE COLLECTED UNDER HP#'S A Y HP-43,R1&R2, INSTALL., OPER., & INSPECT OF TWO TYPES OF NON-RECORDING RAIN GAGES, HP-54,R0&R1, WATER-FLOW MEAS USING 90 DEG V-NOTCH WEIRS, FLUMES, & BARRELS, HP-91, R3, COLLECT & FIELD ANALY OF SURFACE-WATER SAMPLES, HP-100,R0,R1, STREAM DISCHARGE MEAS USING A TYPE-AA PRICE CURRENT METER, HP-114,R0&R1, EST OF STREAMFLOW DISCHARGE, HP-115,R1, DETER OF PEAK STREAMFLOW DISCHARGE USING CULVERTS, HP-116,R0&R1, METHOD TO INSTALL, OPER, & EXAMINE A REC-STREAMFLOW GAGE THAT USES A STILL-WELL SYSTEM (WITH A CONT GRAPHIC RECORDER), HP-117,R0&R1, INSTALL, INSPECT & MAINT OF SCOUR CHAINS AT STREAMFLOW GAGING SITES, HP-166,R0&R1, STREAM DISCHARGE MEAS USING A PYGMY CURRENT METER, HP169,R1, DETER OF PEAK STREAMFLOW DISCHARGE BY THE SLOPE-AREA METHOD, & HP-219,R0, METHOD TO INSTALL, OPER & EXAM A RECORDING STREAMFLOW GAGE USING THE FLUID DATA G-II MANOMETER SYSTEM.	Ρ

8

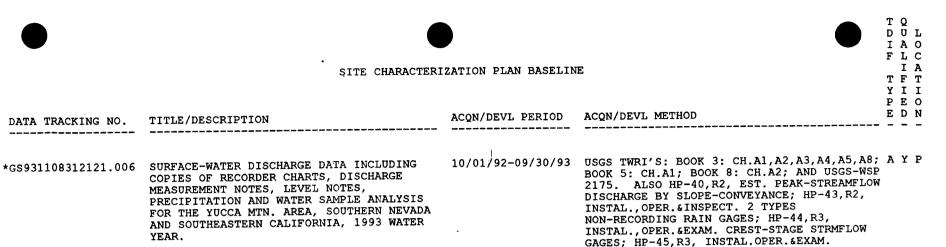
.

ACQN/DEVL LOCATION : 34 50'55"N 117 00'00"W 37 30'00"N 116 13'45"W

*GS930908312121.005 STREAMFLOW AND SELECTED PRECIPITATION 11/01/92-08/27/93 ACQUIRED DATA WERE COMPILED INTO AN OPEN D N P DATA FOR YUCCA MOUNTAIN AND VICINITY, NYE COUNTY, NEVADA, WATER YEARS 1986-90, BY T.G. KANE, D.J. BAUER, AND C.M. MARTINEZ.

ACQN/DEVL LOCATION : USGS, CARSON CITY, NV USGS, LAS VEGAS, NV

.



RECORDING STRMFLOW GAGE USING BUBBLE-GAGE

OPER.&EXAM. RECORDING STRMFLOW GAGE THAT USES STILLING-WELL SYSTEM WITH CONT. GRAPHIC RECORDER; HP-117,R2, INSTAL., INSPECT.&MAINT. SCOUR CHAINS AT STRMFLOW GAGING SITES; HP-166,R1, STREAM DISCHG. MEAS. USING PYGMY CURRENT METER; HP-169, R2, DETER. PEAK STRMFLOW DISCHG. BY

STACOM MANOMETER SYSTEM; HP-91,R3, COLLECT.& FIELD ANALY. SURFACE-WATER SAMPLES; HP-100,R1, STREAM DISCHG. MEAS. USING TYPE-AA PRICE CURRENT METER; HP-114, R1, EST. STRMFLOW DISCHG.; HP-115,R1, DETER. PEAK STRMFLOW DISCHG. USING CULVERTS; HP-116,R1&R2, INSTAL.,

SLOPE-AREA.

LUCATION	24	45 TO N	T T O	20 02
	35	50'55"N	116	13′45"W
	36	11'48"N	116	22′06"W
	36	23'12"N	116	25′22"W
	36	26'09"N	116	04'28"W
	36	27' 36"N	116	06'28"W
	36	33'40"N	116	06'00"W
	36	34'00"N	115	48′40"W
	36	37' 35"N	116	08′31"W
	36	40'18"N	116	26′03"W
	36	41'08"N	116	08′52"W
	36	44'17"N		13′58"W
	36	46'06"N		19′23"W
	36	47'35"N		24′29"W
	36	48'27"N		05′41"W
	36	48'27"N	116	24′01"W
	36	50'36"N		
	36	50′57"N	116	27′07"W

ACQN/DEVL LOCATION : 34 49'13"N 116 23'52"W 35 50'55"N 116 13'45"W

SITE CHARACTERIZATION PLAN BASELINE

SITE CHARACTERIZATION PLAN BASELINE					
DATA TRACKING NO.	TITLE/DESCRIPTION	ACQN/DEVL PERIOD	ACQN/DEVL METHOD	P E O E D N	
Activity - 8.3.1.2. *GS930908312132.018	<pre>36 51'06"N 116 25'44 36 51'16"N 116 27'07 36 51'39"N 116 26'08 36 51'58"N 116 23'38 36 52'06"N 116 45'04 36 52'06"N 116 45'04 36 52'06"N 116 45'04 36 53'13"N 116 22'50 36 57'37"N 116 20'23 37 04'19"N 116 20'23 37 04'19"N 116 20'50 37 04'21"N 116 20'50 37 04'21"N 116 20'50 37 09'51"N 116 12'11 37 10'57"N 116 15'19 1.3.2 WATER LEVEL MEASUREMENTS IN WELLS OF AMARGOSA DESERT PERFORMED BETWEEN 3/22/92 & 9/30/93. THE FOLLOWING LIST IDENTIFIES THE WELL, NUMBER OF MEASUREMENTS IN 1992, & NUMBER OF MEASUREMENTS IN 1992, & NUMBER OF MEASUREMENTS IN 1993: GS-1,1,3; GS-3 STEEL,0,4; GS-3 PVC,0,5; GS-3 (FLP),1,0; GS-4,1,0; GS-10,1,0; GS-6,1,0; GS-7,1,0; GS-9,1,0; GS-10,1,0; GS-6,1,0; GS-7,1,0; GS-14,1,1; GS-16,2,6; GS-17 PVC,2,6; GS-18,1,2; GS-20(FLP),0,1; AM-1 STEEL,1, 3; AM-1 PVC,1,2; AM-2 STEEL,1,4; AM-2 PVC,1,4; BJ,0,3; BT-4,1,1; N25 E5 15,3, 3; JC-5,1,0; LC-262 PVC,1,3; LC-262 STEEL,1,3; NA-2,1,1; NA-4(BGWM-2),0,2; NA-6 STEEL,0,2; NA-6 PVC,0,3; NA-7 STEEL,1,3; NA-9 PVC,2,5; NA-10 STEEL,0, 8; NA-10 PVC,0,8; S-1 STEEL,1,4; S-1 PVC,1,5; S-2,1,0; ST-1 STEEL,0,16; ST-2 STEEL,0,14, ST-2 PVC,0,25; WELL FL,0,8; WELL #5,0,2; WELL-13,1,0; CINDER LAKE B, 0,1. ACON/DEVL LOCATION : 36 00'00"N 117 00'00</pre>	"W "W "W "W "W "W "W "W "W "W 03/22/92-09/30/93	HP-99, R1, INSTRUCTION FOR OPERATION OF A WELL SOUNDER FOR MEASURING WATER LEVELS.	A Y P	

.

10

.

T Q D U L

то DUL IAO FLC ΙΑ SITE CHARACTERIZATION PLAN BASELINE тгт YII PEO ACQN/DEVL PERIOD ACQN/DEVL METHOD EDN DATA TRACKING NO. TITLE/DESCRIPTION _____ _____ _____ 04/15/92-09/29/93 STANDARD NWQL METHODS AND HP-23, R2, AYP *GS931008312132.003 HYDROCHEMICAL DATA OF SAMPLES COLLECTED COLLECTION AND FIELD ANALYSIS OF FROM SMALL DIAMETER WELLS GROUND-WATER SAMPLES FROM SATURATED ZONE. ACQN/DEVL LOCATION : USGS NWQL, DENVER, CO 02/10/91-12/15/92 COMPILATION PRIMARILY FROM USGS NATIONAL DNP *GS931008312132.004 GROUND-WATER ALTITUDES AND WELL DATA, WATER INFORMATION SYSTEM (NWIS) AND FROM NYE COUNTY, NEVADA, AND INYO COUNTY, OTHER PUBLISHED PAPERS. CALIFORNIA, COMPILED BY MAREK CIESNIK. ACON/DEVL LOCATION : USGS, DENVER, CO 08/21/93-11/15/93 PH AND SPECIFIC CONDUCTANCE DATA COMPILED, D Y P *GS931108312132.019 SPREADSHEETS OF HYDROCHEMICAL ANALYSES, FORMATTED AS SPREADSHEET AND PRESENTED AS BY JOHN B. CZARNECKI: DATA FROM WELLS POSTER. USW UZ-14 AND NA-7, NEVADA. ACON/DEVL LOCATION : USGS, DENVER, CO Activity - 8.3.1.2.1.3.3 . *GS931208312133.002 DEPTH-TO-WATER DATA FOR UE-29A #1 AND #2 10/01/91-09/30/92 DATA COLLECTED ACCORDING TO HP-99,R1, AYP INSTRUCTION FOR OPERATION OF A WELL COLLECTED IN WATER YEAR 1992 SOUNDER FOR MEASURING WATER LEVELS, AND HP-61, RO, USE OF HAND-HELD STEEL TAPES (IN VERTICAL BOREHOLES).

ACQN/DEVL LOCATION : UE-29 UZN-91

UE-29A #1 UE-29A #2

SITE CHARACTERIZATION PLAN BASELINE					Q L L C L C L C L C L L C L L C L L C L C L C L C L C L C L C L C L C L C L C L C L C C L C C L C C L C C L C	•
DATA TRACKING NO.	TITLE/DESCRIPTION	ACQN/DEVL PERIOD	ACQN/DEVL METHOD	P E	ΕŌ	
*GS931208312133.003	DEPTH-TO-WATER DATA FOR UE-29A #1 AND #2 AND UE-29 UZN #91 COLLECTED IN WATER YEAR 1993	10/01/92-09/30/93	DATA COLLECTED ACCORDING TO HP-99,R1, INSTRUCTION FOR OPERATION OF, A WELL SOUNDER FOR MEASURING WATER LEVELS, AND HP-61,R0, USE OF HAND-HELD STEEL TAPES (IN VERTICAL BOREHOLES).	AY	ΥP	
	ACQN/DEVL LOCATION : UE-29 U2N #91 UE-29A #1 UE-29A #2					
Activity - 8.3.1.2.	.2.3.1					
*GS930808312231.005	SPATIAL VARIABILITY IN HYDROLOGIC PROPERTIES OF A VOLCANIC TUFF, BY J.D. ISTOK, C.A. RAUTMAN, L.E. FLINT, AND A.L. FLINT.	09/01/92-12/01/92	STANDARD LAB DATA (POROSITY, BULK DENSITY, PARTICLE DENSITY, SATURATED HYDRAULIC CONDUCTIVITY AND SORPTIVITY) WERE USED WITH STANDARD STATISTICAL AND GEOSTATISTICAL METHODS TO EVALUATE SPATIAL VARIABILITY AND CORRELATIONS OF PROPERTIES TO OBSERVED LITHOLOGY.	,	N P	
	ACQN/DEVL LOCATION : HYDROLOGIC RESEARCH	FACILITY, AREA 25, N	MERCURY, NV			

Activity - 8.3.1.2.2.7.1

ATMOSPHERIC CONTAMINATION IN A DRY-DRILLED

BOREHOLE.

ACQN/DEVL LOCATION : UE-25 NRG#1 UE-25 NRG#2 UE-25 NRG#3 UE-25 UZ#16



SITE CHARACTERIZATION PLAN BASELINE

DUL IAO FLC ΙΑ тғт YII PEO EDN

то

1

TITLE/DESCRIPTION DATA TRACKING NO. _____

ACON/DEVL PERIOD ACON/DEVL METHOD

USW NRG-6

Activity - 8.3.1.2.2.9.1

*GS930908312291.005 ESTIMATION OF UNSATURATED ZONE LIQUID WATER FLUX AT BOREHOLES UE-25 UZ#4, UE-25 UZ#5, USW UZ-7, AND USW UZ-13, YUCCA MOUNTAIN, NEVADA, FROM SATURATION AND WATER POTENTIAL PROFILES BY EDWARD M. KWICKLIS, ALAN L. FLINT, AND R.W. HEALY.

ACON/DEVL LOCATION : USGS, DENVER, CO

Activity - 8.3.1.2.3.1.2

**GS930208312312.004 1992 CONTINUOUS NETWORK TRANSDUCER AND RELATED DATA. DATA IN THE FORM OF LOGBOOKS, STRIPCHARTS, AND ELECTRONIC DATA (AS STORED ON THE NWIS/ADAPS SYSTEM).

- 09/01/92-05/30/93 ESTIMATES WERE MADE OF LIQUID FLUX AT 4 DNP BOREHOLE LOCATIONS USING MEASURED WATER POTENTIALS AND CONSTRUCTED SATURATION PROFILES AND ESTIMATES OF EFFECTIVE HYDRAULIC CONDUCTIVITY PROVIDED BY THE VAN GENUCHTEN HYDRAULIC FUNCTIONS. SATURATION AND FLUX CALCULATIONS PERFORMED USING LOTUS 1-2-3.
- AYP 01/01/92-12/31/92 TRANSDUCER AND RELATED DATA COLLECTED USING TRANSDUCERS/21X SYSTEMS OR TRANSDUCER/DCP SYSTEMS. REFERENCE HP-196, R1, METHOD FOR COLLECTING WATER LEVEL DATA USING DATA COLLECTION PLATFORMS; HP-60, R2 METHOD FOR MONITORING WATER LEVEL CHANGES USING PRESSURE TRANSDUCERS AND PRESSURE TRANSMITTERS; HP-71, R0, METHOD FOR MONITORING WATER-LEVEL CHANGES USING A CAMPBELL SCIENTIFIC 21X MICROLOGGER.

ACQN/DEVL	LOCATION	:	UE-25 WT #13 UE-25 WT #16 UE-25 WT #3 UE-25 WT #6 UE-25B #1 UE-25P #1 USW G-3 USW H-1 USW H-1 USW H-3
			USW H-3
			USW H-4
			USW H-5
			USW H-6
			USW WT-11
			usw wt-2

	SITE CHARACTERI	ZATION PLAN BASELIN	E	T Q D I F I Y P		0 C A T I
DATA TRACKING NO.	TITLE/DESCRIPTION	ACQN/DEVL PERIOD	ACQN/DEVL METHOD	E 	D 1 _ ·	N
*GS931008312312.022	WATER-LEVEL DATA FROM THE PERIODIC NETWORK, 3RD QUARTER 1993 ONLY.	07/01/93-10/01/93	DATA COLLECTED ACCORDING TO HP-75,R1, METHOD FOR MEASURING WATER-LEVELS IN WELLS USING REELED (2600 FT AND 2800 FT) STEEL TAPES.	A	YI	P
	ACQN/DEVL LOCATION : UE-25 WT #3 UE-25C #1 UE-25C #2 UE-25C #3 USW H-3 USW H-4 USW H-5 USW H-6 USW UZ-14 USW VH-1 USW WT-10 USW WT-2 USW WT-7					
*GS931008312312.023	RAW TRANSDUCER CALIBRATION DATA, WELLS UE-25P #1 AND UE-25 WT #13, 3RD QUARTER 1993 ONLY.	07/01/93-10/01/93	DATA COLLECTED ACCORDING TO HP-60,R3, METHOD FOR MONITORING WATER LEVEL CHANGES USING PRESSURE TRANSDUCERS AND PRESSURE TRANSMITTERS, AND HP-196,R1, METHOD FOR COLLECTING WATER LEVEL DATA USING DATA COLLECTION PLATFORMS.	A	Y	P

ACQN/DEVL LOCATION : UE-25 WT #13 UE-25P #1

SITE CHARACTERIZATION PLAN BASELINE

TQ DUL IAO FLC

•

		ERIZATION PLAN BASELINE		T Y P	I F I E D	A T I O
DATA TRACKING NO.	TITLE/DESCRIPTION	ACQN/DEVL PERIOD		-	-	-
*GS931008312312.024	DEVELOPED WATER LEVEL DATA CONSISTING OF WATER-LEVEL WORKSHEETS AND CALIBRATION REGRESSIONS FOR DATA COLLECTED AT SELECTED WELLS IN THE YUCCA MOUNTAIN AREA, NEVADA. THIRD QUARTER ONLY, 1993.	10/01/93-10/07/93	WATER LEVEL DATA DEVELOPED USING STANDARD STATISTICAL TECHNIQUES.	D	Y	P
	ACQN/DEVL LOCATION : USGS, DENVER, CO					
*GS931108312312.026	SCIENTIFIC NOTEBOOK SN-0049, SPECIFIC CAPACITY TESTS AT WELL USW UZ-14. THE SCIENTIFIC NOTEBOOK CONTAINS RAW CHEMICAL ANALYSIS DATA AND WATER-LEVEL DATA.	08/09/93-08/20/93	DATA COLLECTED ACCORDING TO THE PROCEDURES OUTLINED IN THE SCIENTIFIC NOTEBOOK: SN-0049,R0, SPECIFIC CAPACITY TESTS AT WELL UZ-14.	A	Y	P
	ACQN/DEVL LOCATION : USW UZ-14					
Activity - 8.3.1.2.	3.2.3					
*GS930908312323.003	HYDROCHEMICAL DATA FROM ANALYSES OF 23 WATER SAMPLES COLLECTED AT FIELD STATIONS: J-13/20, J-13/40, J-13/60, ARMY1/4.7, ARMY1/5.5, J-12/20, J-12/40, J-12/60, VH-1, VIRGIN SPRING 8/19/92, NEVARES SPRING 8/20/92, UZN#91, JF-3, NEVAREZ SPRING 8/20/92, UZN#91, JF-3, NEVAREZ SPRING 3/15/93, MCLEAN SPRING (SALT CREEK), WOODCAMP SPRING, STAININGER SPRING, VIRGIN SPRING 3/17/93, SARATOGA SPRING, GRAPEVINE RANCH SPRING #1, GRAPEVINE RANCH SPRING #3, KLARE SPRING, AND UZ-14-1282.	12/17/91-08/25/93	STANDARD USGS NWQL PROCEDURE	A	Y	Ρ

ACQN/DEVL LOCATION : USGS NWQL, DENVER, CO

	SITE CHARACTERI	ZATION PLAN BASELIN	Е	T Q D U L I A O F L C I A T F T Y I I P E O
DATA TRACKING NO.	TITLE/DESCRIPTION	ACQN/DEVL PERIOD	ACQN/DEVL METHOD	E D N
Activity - 8.3.1.2.	3.3.1			
*GS921108312331.001	REVISED PRELIMINARY POTENTIOMETRIC SURFACE MAP OF YUCCA MOUNTAIN AND VICINITY, NEVADA, BY E.M. ERVIN, R.R. LUCKEY & D.J. BURKHARDT	,	WATER-LEVEL DATA WERE ANALYZED TO DETERMINE POSSIBLE TRENDS IN THE POTENTIOMETRIC SURFACE. MAP WAS PLOTTED FROM WATER LEVEL DATA AND TREND ANALYSIS.	DNP
	ACQN/DEVL LOCATION : USGS, DENVER, CO			
*GS931008312331.001	SUMMARY OF REVISED POTENTIOMETRIC SURFACE MAP, YUCCA MOUNTAIN AND VICINITY, NEVADA, BY E.M. ERVIN, R.R. LUCKEY AND D.J. BURKHAROT	08/31/92-11/30/92	SUMMARY OF SOURCE DATA.	DNP
	ACON/DEVL LOCATION : USGS, DENVER, CO			
Activity - 8.3.1.2.	3.3.2			
*GS930808312332.003	POROSITIES OF CORE SAMPLES FROM BULLFROG MEMBER FORMATION (EAST OF LITTLE SKULL MOUNTAIN)	07/22/93-07/27/93	HP-229,R1, DETERMINATION OF WATER CONTENT AND PHYSICAL PROPERTIES FOR LABORATORY ROCK SAMPLES	АҮР
	ACON/DEVL LOCATION : HRF, AREA 25, NTS			

ı.

SITE CHARACTERIZATION PLAN BASELINE		TQ DU IA FL TF YI		
DATA TRACKING NO.	TITLE/DESCRIPTION	ACQN/DEVL PERIOD	ACQN/DEVL METHOD	P E E D
Activity - 8.3.1.3.	2.1.2			
*LA00000000071.001	CHEMISTRY OF DIAGENETICALLY ALTERED TUFFS AT YUCCA MOUNTAIN	01/01/82-08/30/86	X-RAY FLUORESCENCE, ELECTRON MICROPROBE, AND ATOMIC ABSORPTION SPECTROPHOTOMETRY	A N
	ACQN/DEVL LOCATION : LANL			
*LA00000000071.002	CHEMISTRY OF DIAGENETICALLY ALTERED TUFFS AT A POTENTIAL NUCLEAR WASTE REPOSITORY, YUCCA MOUNTAIN, NYE COUNTY, NEVADA	01/01/86-09/30/86	WHOLE ROCK MAJOR ELEMENT CHEMISTRY AND ELECTRON MICROPROBE DATA ON AUTHIGENIC MINERALS	DN
	ACQN/DEVL LOCATION : LANL			
Activity - 8.3.1.3.	2.2.1			
*LA00000000023.002	MINERALOGY AND CLINOPTILOLITE K/AR RESULTS FROM YUCCA MOUNTAIN, NEVADA, USA; A POTENTIAL HIGH-LEVEL RADIOACTIVE WASTE REPOSITORY SITE	11/01/91-12/10/92	SECONDARY MINERALS SEPARATED BY SEDIMENTATION AND HEAVY LIQUIDS AND IDENTIFIED BY X-RAY DIFFRACTION AND SCANNING ELECTRON MICROSCOPY. POTASSIUM AND ARGON CONTENTS OF CLINOPTILOLITES DETERMINED BY FLAME PHOTOMETER AND MASS SPECTROMETER, RESPECTIVELY (TWS-EES-1-10-91-4). APPARENT AGES CALCULATED FROM POTASSIUM AND ARGON DATA.	DУ

•

.

.

ACQN/DEVL LOCATION : CASE WESTERN RESERVE UNIVERSITY LANL

	SITE CHARACTER:	IZATION PLAN BASELIN	E	I F	Ū A L I	O C A
DATA TRACKING NO.	TITLE/DESCRIPTION	ACQN/DEVL PERIOD	ACQN/DEVL METHOD	Y P	F I D I	1 0
Activity - 8.3.1.3.	2.2.2					
**LA00000000017.002	DEHYDRATION AND REHYDRATION OF A TUFF VITROPHYRE	05/01/92-03/19/93	HEATING, WEIGHING, X-RAY DIFFRACTION THERMOGRAVIMETRIC ANALYSIS, FOURIER-TRANSFORM INFRARED SPECTROGRAPHY, MOISTURE-EVOLUTION AND ATOMIC ABSORPTION.	D	N	r
	ACQN/DEVL LOCATION : LANL					
*LA00000000060.001	THERMAL BEHAVIOR OF NATURAL ZEOLITES	11/01/92-06/30/93	A REVIEW OF THE LITERATURE ON THE STABILITY OF NATURAL ZEOLITES WAS MADE, AND RESULTS OBTAINED BY THE LANL YMP EFFORT WERE INCLUDED. THESE YMP RESULTS WERE EITHER PREVIOUSLY PUBLISHED OR ARE IN PREPARATION FOR PUBLICATION.		N	₽
	ACQN/DEVL LOCATION : LANL					
*LA00000000060.002	X-RAY POWDER DIFFRACTION DATA ON NATURAL ZEOLITES	07/01/86-01/30/90	X-RAY DIFFRACTION DATA	A	N	P
	ACQN/DEVL LOCATION : LANL					
*LA00000000068.001	ZEOLITE STABILITY CONSTRAINTS ON RADIOACTIVE WASTE ISOLATION IN ZEOLITE-BEARING VOLCANIC ROCKS	04/15/80-04/15/81	A REVIEW OF THE LITERATURE OF THE STABILITY OF ZEOLITES WAS MADE AND CONCLUSIONS WERE REACHED ON POSSIBLE CONSTRAINTS FOR RADIOACTIVE WASTE ISOLATION.	D	N	P

ACQN/DEVL LOCATION : LANL

				Ił	U L A O L C
	SITE CHARACTER	IZATION PLAN BASELIN	E]	IA
		ACON/DEVL PERIOD	ACON/DEVI. METHOD	Y J P F	FT II EO DN
DATA TRACKING NO.	TITLE/DESCRIPTION	ACQN/DEVE FERIOD			
LA00000000074.001	EFFECTS OF EXCHANGEABLE CATION COMPOSITION ON THE THERMAL EXPANSION/CONTRACTION OF CLINOPTILOLITE	08/01/83-01/30/84	' THE LATTICE PARAMETERS OF NATURAL AND CATION-EXCHANGED CLINOPTILOLITES WERE STUDIED AS A FUNCTION OF TEMPERATURE USING A HIGH-TEMPERATURE X-RAY POWDER DIFFRACTOMETER.	-	NP
	ACQN/DEVL LOCATION : LANL	•			
Activity - 8.3.1.3.	5.1.1				
*LA00000000053.001	ACTINIDE (IV) AND ACTINIDE (VI) CARBONATE SPECIATION STUDIES BY PAS AND NMR SPECTROSCOPIES.	07/09/90-01/07/93 '	PULSED-LASER PHOTOACOUSTIC SPECTROSCOPY (PAS) AND FOURIER-TRANSFORM NUCLEARMAGNETIC RESONANCE (NMR) SPECTROSCOPY HAVE BEEN EMPLOYED TO STUDY THE SPECIATION OF ACTINIDE (IV) AND (VI) IONS.	D	ΥT
	ACQN/DEVL LOCATION : LANL				
Activity - 8.3.1.3.	6.2.1		1		
*LA00000000034.002	DIFFUSION OF SORBING AND NON-SORBING	11/25/91-03/25/92	DIFFUSION MEASUREMENTS IN ROCK BEAKERS.	D	ΥT

.

ī

ACQN/DEVL LOCATION : LANL

1

ł

	CITE CUNDACTED	ZATION PLAN BASELIN	F		L O
			_	T F Y I P E	T I O
DATA TRACKING NO.	TITLE/DESCRIPTION	ACQN/DEVL PERIOD	ACQN/DEVL METHOD	E D) N
Activity - 8.3.1.4.	2.1.1				
**GS930708314211.040	BEDROCK GEOLOGIC MAP OF THE LONE MOUNTAIN PLUTON AREA, ESMERALDA COUNTY, NEVADA, BY FLORIAN MALDONADO.	01/01/83-01/01/84	MAP IS A COMPILATION OF FIELD DATA AND AERIAL PHOTO ANALYSIS INTEGRATED WITH PREVIOUSLY PUBLISHED DATA. CHARACTERIZATION OF MAJOR STRUCTURAL FEATURES INCLUDE HOMOGENEITY, JOINT FREQUENCY, JOINT AND BEDDING ATTITUDES, DIKE TRENDS, AND AEROMAGNETICS. FOLIATION DIRECTIONS, JOINT STRIKES, AND JOINT DIPS CHARACTERIZED BY MODAL ANALYSES AND ROSE DIAGRAMS.	DN	P
	ACQN/DEVL LOCATION : USGS, DENVER, CO				
*GS931008314211.034	PRELIMINARY LITHOLOGY WELL REPORT FOR UE-25WT#14	02/01/84-04/23/88	ANALYSIS OF CORE DRILLED PRIOR TO FEBRUARY 1984. GEOPHYSICAL LOGS WERE MADE FROM SCIENTIFIC OBSERVATIONS OF BIT CUTTING SAMPLES.	AN	1 5
	ACQN/DEVL LOCATION : USGS, DENVER, CO				
*GS931008314211.035	GRAPHICAL LITHOLOGIC LOG OF DRILL HOLE RF-8 (UE-25 RF #8), VERSION 1.0	08/01/93-09/02/93	THESE DATA WERE ACQUIRED FROM ANALYSES OF CORE USING SN-0001, STRATIGRAPHIC STUDIES FROM GEOLOGIC DESCRIPTION OF CORE, BIT CUTTINGS, AND OUTCROP.	АУ	(P

ACQN/DEVL LOCATION : SAMPLE MANAGEMENT FACILITY, NTS

				TQ DUL IAO FLC
	SITE CHARACTERI	ZATION PLAN BASELIN	IE	I A TFT YII PEO
DATA TRACKING NO.	TITLE/DESCRIPTION	ACQN/DEVL PERIOD	ACQN/DEVL METHOD	E D N
*GS931008314211.036	GRAPHICAL LITHOLOGIC LOG OF BOREHOLE RF-3 (UE-25 RF #3), VERSION 1.0	08/01/93-09/06/93	THESE DATA WERE ACQUIRED FROM ANALYSES OF CORE USING SN-0001, STRATIGRAPHIC STUDIES FROM GEOLOGIC DESCRIPTION OF CORE, BIT CUTTINGS, AND OUTCROP.	АУР
	ACQN/DEVL LOCATION : SAMPLE MANAGEMENT FAC	IĻITY, NTS		
*GS931008314211.037	GRAPHICAL LITHOLOGIC LOG OF BOREHOLE NRG-3 (UE-25 NRG#3), VERSION 1.0	08/01/93-09/17/93	THESE DATA WERE ACQUIRED FROM ANALYSES OF CORE USING SN-0001, STRATIGRAPHIC STUDIES FROM GEOLOGIC DESCRIPTION OF CORE, BIT CUTTINGS, AND OUTCROP.	АҮР
	ACQN/DEVL LOCATION : SAMPLE MANAGEMENT FAC	ILITY, NTS		
*GS931008314211.038	GRAPHICAL LITHOLOGIC LOG OF BOREHOLE NRG-2A (UE-25 NRG#2A), VERSION 1.0	08/01/93-09/06/93	THESE DATA WERE ACQUIRED FROM ANALYSES OF CORE USING SN-0001, STRATIGRAPHIC STUDIES FROM GEOLOGIC DESCRIPTION OF CORE, BIT CUTTINGS, AND OUTCROP.	АУР
	ACQN/DEVL LOCATION : SAMPLE MANAGEMENT FAC	ILITY, NTS		
*GS931008314211.039	GRAPHICAL LITHOLOGIC LOG OF BOREHOLE NRG-2 (UE-25 NRG#2), YUCCA MOUNTAIN, NEVADA: VERSION 1.0	08/01/93-09/24/93	THESE DATA WERE ACQUIRED FROM ANALYSES OF CORE USING SN-0001, STRATIGRAPHIC STUDIES FROM GEOLOGIC DESCRIPTION OF CORE, BIT CUTTINGS, AND OUTCROP.	АҮР

ACQN/DEVL LOCATION : SAMPLE MANAGEMENT FACILITY, NTS

				T Q D U L I A O F L C
	SITE CHARACTER	RIZATION PLAN BASELIN	E	IA TFT YII PEO
DATA TRACKING NO.	TITLE/DESCRIPTION	ACQN/DEVL PERIOD	ACQN/DEVL METHOD	
*GS931008314211.045	GRAPHICAL LITHOLOGIC LOG OF BORE HOLE USW NRG-6, VERSION 1.0.	08/01/93-09/02/93	THESE DATA WERE ACQUIRED FROM ANALYSES OF CORE USING SN-0001, STRATIGRAPHIC STUDIES FROM GEOLOGIC DESCRIPTION OF CORE, BIT CUTTINGS, AND OUTCROP.	АҮР
	ACQN/DEVL LOCATION : SAMPLE MANAGEMENT F.	ACILITY, NTS		
*GS931108314211.041	GRAPHICAL LITHOLOGIC LOG OF BOREHOLE NRG-2B (UE-25 NRG#2B), YUCCA MOUNTAIN, NEVADA: VERSION 1.0	08/01/93-10/01/93	THESE DATA WERE ACQUIRED FROM ANALYSES OF CORE USING SN-0001, STRATIGRAPHIC STUDIES FROM GEOLOGIC DESCRIPTION OF CORE, BIT CUTTINGS, AND OUTCROP.	АҮР
	ACQN/DEVL LOCATION : SAMPLE MANAGEMENT F	ACILITY, NTS		
*GS931108314211.042	GRAPHICAL LITHOLOGIC LOG OF BOREHOLE NRG-4 (UE-25 NRG#4), VERSION 1.0	08/01/93-09/30/93	THESE DATA WERE ACQUIRED FROM ANALYSES OF CORE USING SN-0001, STRATIGRAPHIC STUDIES FROM GEOLOGIC DESCRIPTION OF CORE, BIT CUTTINGS, AND OUTCROP.	АУР
	ACQN/DEVL LOCATION : SAMPLE MANAGEMENT F	ACILITY, NTS		
*GS931108314211.043	GRAPHICAL LITHOLOGIC LOG OF EOREHOLE NRG-5 (UE-25 NRG#5), VERSION 1.0	08/01/93-09/30/93	THESE DATA WERE ACQUIRED FROM ANALYSES OF CORE USING SN-0001, STRATIGRAPHIC STUDIES FROM GEOLOGIC DESCRIPTION OF CORE, BIT CUTTINGS, AND OUTCROP.	АУР
	ACON/DEVL LOCATION : SAMPLE MANAGEMENT I	FACILITY, NTS		

22

•

1

.

				TQ DUL IAO FLC	
SITE CHARACTERIZATION PLAN BASELINE			I A TFT YII PEO		
DATA TRACKING NO.	TITLE/DESCRIPTION	ACQN/DEVL PERIOD	ACQN/DEVL METHOD	E D N	
*GS931108314211.044	SUMMARY LITHOLOGIC DESCRIPTION OF THE UPPER TIVA CANYON FORMATION AND TUFF UNIT "X" IN THE NORTH RAMP AREA, BY THOMAS MOYER, JEFFREY GESLIN AND DAVID BUESCH		EXAMINATION OF GEOLOGIC DESCRIPTION OF CORE INFORMATION COLLECTED IN FY'93 TO SUMMARIZE AND PROVIDE EXPLANATIONS TO ACCOMPANY SOURCE DATA.	DYP	
	ACQN/DEVL LOCATION : USGS, LAS VEGAS, NV				
*GS931208314211.046	GRAPHICAL LITHOLOGIC LOG OF BOREHOLE UE-25 NRG#1, VERSION 1.0	01/01/93-11/18/93	THESE DATA WERE ACQUIRED FROM ANALYSES OF CORE USING SN-0001, STRATIGRAPHIC STUDIES FROM GEOLOGIC DESCRIPTION OF CORE, BIT CUTTINGS, AND OUTCROP.	АХР	
	ACQN/DEVL LOCATION : SAMPLE MANAGEMENT FAC	ILITY, NTS			
*GS931208314211.047	GRAPHICAL LITHOLOGIC LOG OF BOREHOLE USW UZ-16, VERSION 1.0	01/01/93-11/18/93	THESE DATA WERE ACQUIRED FROM ANALYSES OF CORE USING SN-0001, STRATIGRAPHIC STUDIES FROM GEOLOGIC DESCRIPTION OF CORE, BIT CUTTINGS, AND OUTCROP.	АҮР	
	ACQN/DEVL LOCATION : SAMPLE MANAGEMENT FAC	ILITY, NTS			
*GS931208314211.048	GRAPHICAL LITHOLOGIC LOG OF BOREHOLE USW UZ-14, VERSION 1.0	01/01/93-11/18/93	THESE DATA WERE ACQUIRED FROM ANALYSES OF CORE USING SN-0001, STRATIGRAPHIC STUDIES FROM GEOLOGIC DESCRIPTION OF CORE, BIT CUTTINGS, AND OUTCROP.	АУР	

ACQN/DEVL LOCATION : SAMPLE MANAGEMENT FACILITY, NTS

.

23

:

i.

DATA TRACKING NO.		ZATION PLAN BASELIN ACQN/DEVL PERIOD		T Q D U L I A O F L C I A T F T Y I I P E O E D N	
GS931208314211.049	REVISED STRATIGRAPHIC NOMENCLATURE AND MACROSCOPIC IDENTIFICATION OF LITHOSTRATIGRAPHIC UNITS EXPOSED AT YUCCA MOUNTAIN, NEVADA, BY D.C. BUESCH, R.W. SPENGLER, T. MOYER, AND J. GESLIN.		MACROSCOPIC AND MICROSCOPIC OBSERVATIONS INCLUDING PHENOCRYST ASSEMBLAGES, DEPOSITION TEXTURES AND STRUCTURES, ZONES OF WELDING, ZONES OF CRYSTALLIZATION, AND SURFACE ROUGHNESS AND ORIENTATION OF FRACTURES	DYP	
	ACQN/DEVL LOCATION : USGS, LAS VEGAS, NV				
*GS931208314211.050	INTEGRATED GEOLOGY ALONG THE NORTH RAMP EXPLORATORY STUDIES FACILITY, YUCCA MOUNTAIN, NEVADA, BY D.C. BUESCH, R.P. DICKERSON, R.M. DRAKE, AND R.W. SPENGLER	09/15/93-12/20/93	ANALYSIS AND INTEGRATION OF SURFACE MAPPING RELATIONSHIPS, LITHOLOGIC LOGS OF CORE FROM DRILL HOLES, AND SURFACE AND DOWN HOLE GEOPHYSICS.	DNP	
	ACON/DEVL LOCATION : USGS, LAS VEGAS, NV				
*GS931208314211.051	X-RAY FLUORESCENCE ELEMENTAL COMPOSITIONS, 3/9/93 - 3/14/93	03/09/93-03/14/93	USGS TECHNICAL PROCEDURE GCP-25,R0, DETERMINATION OF CHEMICAL COMPOSITION BY ENERGY DISPERSIVE X-RAY FLUORESCENCE SPECTROMETRY	АҮР	

ACQN/DEVL LOCATION : USGS, DENVER, CO

.

ł

24

	SITE CHARACTERI	ZATION PLAN BASELIN	E	TQ DUL IAO FLC IA
	1		_	T F T Y I I
DATA TRACKING NO.	TITLE/DESCRIPTION	ACQN/DEVL PERIOD	ACQN/DEVL METHOD	PEO EDN
Activity - 8.3.1.4.	2.1.2		1	
*GS930808314212.010	GRAVITY AND MAGNETIC DATA OF MIDWAY VALLEY, SOUTHWEST NEVADA, BY D.A. PONCE, V.E. LANGENHEIM, AND R.F. SIKORA	09/30/92-08/30/93	COMPILATION AND ANALYSIS OF THE SOURCE DATA '	DYP
	ACQN/DEVL LOCATION : USGS, MENLO PARK, CA	-		
*GS930808314212.011	GRAVITY AND MAGNETIC STUDY OF YUCCA WASH, SOUTHWEST NEVADA, BY V.E. LANGENHEIM, D.A. PONCE, H.W. OLIVER, AND R.F. SIKORA	09/30/92-08/30/93	COMPILATION AND ANALYSIS OF THE SOURCE DATA	DYP
	ACQN/DEVL LOCATION : USGS, MENLO PARK, CA			
Activity - 8.3.1.4.	2.1.3			
**GS930708314213.009	MAGNETIC SUSCEPTIBILITY (MS_SI) AND MAGNETIC FIELD (TOTAL FIELD TM, HORIZONTAL FIELD HM, VERTICAL FIELD ZD) LOGS. SUSCEPTIBILITY REPORTED IN MICRO-SI UNITS, MAGNETIC FIELD COMPONENTS IN MICROTESLAS.	04/14/93-06/26/93	USGS TECHNICAL PROCEDURES GPP-15,R1 AND GPP-17,R1; MAGNETIC SUSCEPTIBILITY BOREHOLE LOGGING OPERATIONS AND MAGNETOMETER BOREHOLE LOGGING OPERATIONS.	АҮР
	ACQN/DEVL LOCATION : NRG-6 USW UZ-16		,	
*GS931108314213.010	WATER PERMEABILITY AND SELECTED PROPERTIES MEASURED ON CORE SAMPLES FROM THE YUCCA MOUNTAIN USW GU-3/G-3 AND USW G-4 BOREHOLES, NEVADA TEST SITE, BY L.A. ANDERSON.	01/01/91-10/15/93	CORE SAMPLES FROM THE YM-USW GU-3/USW G-3 AND USW G-4 BOREHOLES WERE MEASURED FOR BULK DENSITY, GRAIN DENSITY, POROSITY, RESISTIVITY, AND WATER PERMEABILITY TO DETERMINE RELATIVE LEVELS OF FLUID CONDUCTIVITY ATTRIBUTABLE TO THE MATRIX OF THE TUFFS ENCOUNTERED WITHIN THE RESPECTIVE BOREHOLES.	
	ACQN/DEVL LOCATION : USGS, DENVER, CO			

.

t

				I F	Ū L A O L C
DATA TRACKING NO.		IZATION PLAN BASELIN ACQN/DEVL PERIOD	_	T Y P	I A F T I I E O D N
*GS931208314213.011	SATURATION LEVELS AND TRENDS IN THE UNSATURATED ZONE, YUCCA MOUNTAIN, NEVADA, BY P. NELSON.	08/01/93-12/15/93	CALIPER, DENSITY, AND EPITHERMAL NEUTRON LOGS WERE EXAMINED; WATER CONTENT AND POROSITY WERE COMPUTED TO ANALYZE TRENDS. LOGS FROM 15 "WT" BOREHOLES DRILLED TO THE DEPTH OF THE STATIC WATER LEVEL ARE PRESENTED.		NP
	ACQN/DEVL LOCATION : USGS, DENVER, CO				
Activity - 8.3.1.4.	2.2				
*SNSAND877081A0.000	SAND87-7081A: "STYLES OF EXTENSION IN THE NEVADA TEST SITE REGION, SOUTHERN WALKER LANE BELT; AN INTEGRATION OF VOLCANO-TECTONIC AND DETACHMENT FAULT MODELS"		DETAILED GEOLOGICAL INFORMATION, SUPPORTED BY GEOPHYSICAL DATA AND DRILL HOLES, INDICATES THAT SEVERAL DEFORMATIONAL STYLES CHARACTERIZE THE WALKER LANE BELT OF THE SOUTH-CENTRAL GREAT BASIN AND NEVADA TEST SITE REGION. (SEE SAND87-7081A FOR A DETAILED DESCRIPTION).	D	NC
	ACQN/DEVL LOCATION : SNL				
Activity - 8.3.1.4.	2.2.1				
*GS931008314221.011	STRUCTURAL CHARACTER OF THE NORTHERN SEGMENT OF THE PAINTBRUSH CANYON FAULT, YUCCA MOUNTAIN, NEVADA, BY R.P. DICKERSON AND R.W. SPENGLER	05/01/93-09/30/93	TECHNICAL PROCEDURE GP-01, R2 GEOLOGIC MAPPING.	D	NP

ACQN/DEVL LOCATION : USGS, DENVER, CO

.

j.

	SITE CHARACTERI	ZATION PLAN BASELIN	Æ	T Q D U L I A O F L C I A T F T
DATA TRACKING NO.	TITLE/DESCRIPTION	ACQN/DEVL PERIOD	ACQN/DEVL METHOD	Y I I P E O E D N
*GS931208314221.012	FAULT ATTITUDE DATA OF THE PAINTBRUSH CANYON FAULT SYSTEM.	05/01/92-11/05/93	NWM-USGS GP-01,R2, GEOLOGIC MAPPING.	АҮР
	ACQN/DEVL LOCATION : N770270(N) E570900(N)	;N793000(N) E57900	0 (N)	
*GS931208314221.013	FIELD DATA AND PETROGRAPHIC DATA FOR WELDED TUFF IN THE RHYOLITE OF CALICO HILLS, IN FORTYMILE WASH.	04/01/93-12/03/93	TECHNICAL PROCEDURE GP-01,R2, GEOLOGIC MAPPING, AND GP-18,R1, PETROGRAPHIC ANALYSIS OF VOLCANIC ROCKS.	АҮР
	ACON/DEVL LOCATION : USGS, DENVER, CO			
*GS931208314221.014	PETROGRAPHIC EVIDENCE FOR A WELDED TUFF IN THE RYHOLITE OF CALICO HILLS, BY DICKERSON, R P AND HUNTER C W.	09/01/93-12/31/93	REPORT WAS DEVELOPED BY ANALYZING AND INTERPRETING FIELD MAPPING AND PETROGRAPHIC ANALYSIS OF THIN SECTIONS DATA.	DYP
	ACQN/DEVL LOCATION : USGS, DENVER, CO		·	
*GS931208314221.015	PHOTOMICROGRAPHS OF THIN SECTIONS FROM ANTLER RIDGE	05/01/93-12/06/93	GP-18,R1, PETROGRAPHIC ANALYSIS OF VOLCANIC ROCKS	АҮР
	ACQN/DEVL LOCATION : USGS, DENVER, CO			
*GS931208314221.016	PETROGRAPHIC AND GEOCHEMICAL CHARACTERISTICS OF TIVA CANYON TUFF, ANTLER RIDGE, YUCCA MOUNTAIN, NEVADA, BY F. SINGER, F.J. BYERS, JR., B.L. WIDMAN AND R.P. DICKERSON	10/01/93-12/06/93	DETAILED PETROGRAPHIC EXAMINATION OF AN ANTLER RIDGE THIN SECTION SUITE DESCRIBING POST DEPOSITIONAL MINERAL CHANGES RELATED TO COOLING OF TIVA CANYON TUFF WELDED ASH-FLOW UNITS (E.G. DEVITRIFICATION AND VAPOR PHASE MINERALOGY) AIDED BY CHEMICAL ANALYSIS	DYP

ACQN/DEVL LOCATION : USGS, DENVER, CO

!

				TQ DUL IAO FLC		
	SITE CHARACTERIZATION PLAN BASELINE					
DATA TRACKING NO.	TITLE/DESCRIPTION	ACQN/DEVL PERIOD	ACQN/DEVL METHOD	Y I I P E O E D N		
*GS931283117452.005	GEOLOGIC MAPPING IN CRATER FLAT, IN AND AROUND FOUR 7.5 MINUTE QUADRANGLES: 1) EAST OF BEATTY MOUNTAIN, 2) BEATTY MOUNTAIN, 3) CRATER FLAT, 4) BIG DUNE.	03/14/93-05/15/93	TECHNICAL PROCEDURE GP-01,R2, GEOLOGIC MAPPING.	АҮР		
	ACQN/DEVL LOCATION : 36 52'30"N 116 37'30'	W ;37 00'00"N 116 3	0° 00"W			
Activity - 8.3.1.4.	2.2.2					
*GS931008314222.006	FRACTURE DATA FOR P2001 PAVEMENT AT FRAN RIDGE, DATED 02/09/93, 3/16-17/93, AND 4/9/93.	02/09/93-04/09/93	TECHNICAL PROCEDURE NWM-USGS GP-12,R1, MAPPING FRACTURES ON PAVEMENTS, OUTCROPS, AND ALONG TRAVERSES.	АҮР		
	ACQN/DEVL LOCATION : P2001 PAVEMENT					
Activity - 8.3.1.4.2.2.4						
*GS931008314224.006	GEOLOGIC FIELD MAPPING NOTEBOOKS AND LINE SURVEY COMPILATIONS FOR EXPLORATORY STUDIES FACILITY.	04/14/93-09/10/93	SN-0041,R0, UNDERGROUND MAPPING OF THE NORTH RAMP STARTER TUNNEL AND APPURTENANCES	АҮР		
ACQN/DEVL LOCATION : NORTH RAMP OF ESF, AREA 25, NTS						
*GS931008314224.007	FULL-PERIPHERY MAPS, NORTH RAMP OF THE EXPLORATORY STUDIES FACILITY, THROUGH OCTOBER, 1993.	04/14/93-09/10/93	SN-0041,R0, UNDERGROUND MAPPING OF THE NORTH RAMP STARTER TUNNEL AND APPURTENANCES	АҮР		
	ACQN/DEVL LOCATION : NORTH RAMP OF ESF, AREA 25, NTS					

SITE CHARACTERIZATION PLAN BASELINE

•

DATA TRACKING NO. TITLE/DESCRIPTION ACQN/DEVL PERIOD ACQN/DEVL METHOD				T Q D U L I A O F L C I F T F T Y I I P E O E D N
Activity - 8.3.1.4.	2.2.5			·
*GS931208314225.001	VSP DATA FROM USW NRG-6 AND USW WT	-2 01/01/93-12/09/93	SP-13,R1, VSP AND CROSSHOLE TOMOGRAPHIC SURVEYS	АҮР
	N760596.53374 N760613.91922 N760617.72844 N760635.22251 N760660.54000 N760674.34866 N760709.03529 N760709.03529 N760743.42170 N760789.85461 N760789.85461 N760802.13060 N760812.43019 N760812.43019 N760812.43019 N760812.32512 N760823.01716 N760823.72724 N760823.72724 N760824.51338 N76667.45545 N76667.45545 N766649.33809 N766726.02468	(N) $E562111.65543$ (N) (N) $E562159.11495$ (N) (N) $E562260.00276$ (N) (N) $E562209.96883$ (N) (N) $E562016.83945$ (N) (N) $E561971.61496$ (N) (N) $E561923.56000$ (N) (N) $E562248.65178$ (N) (N) $E562266.07975$ (N) (N) $E562362.38096$ (N) (N) $E562362.79929$ (N) (N) $E562406.87925$ (N) (N) $E562406.87925$ (N) (N) $E562402.77385$ (N) (N) $E562402.77385$ (N) (N) $E562540.73690$ (N) (N) $E562836.77942$ (N) (N) $E562836.77942$ (N) (N) $E562836.77942$ (N) (N) $E562787.52201$ (N) (N) $E562739.71504$ (N) (N) $E564161.39669$ (N) (N) $E564161.39669$ (N) (N) $E564186.92569$ (N) (N) $E564186.92569$ (N) (N) $E564552.00920$ (N)		

· · ·

:

i.

1	SITE CHARACTERI	ZATION PLAN BASELIN	E	T Q D U L I A O F L C I A T F T Y I I
DATA TRACKING NO.	TITLE/DESCRIPTION	ACQN/DEVL PERIOD	ACQN/DEVL METHOD '	PEO EDN
Activity - 8.3.1.4. *TM0000000000CL.003	3.1.1 PRELIMINARY COMPOSITE BOREHOLE LOG AND SHIFT DRILLING SUMMARIES FOR UE-25NRG#4.	06/17/93-07/21/93	GRAPHICAL REPRESENTATION OF BOREHOLES LITHOLOGY AND RELATED DRILLING INFORMATION. CORE RUN INTERVALS PROVIDED ON THE SHIFT DRILLING SUMMARIES.	ΑΝΡ
	ACQN/DEVL LOCATION : N767080.2(N) E566820	0 (N)		
Activity - 8.3.1.5.	1.2.1			
*GS931208315121.002	STABLE ISOTOPE ANALYSES OF GASTROPODS, 10/93-11/93.	10/01/93-11/30/93	NWM-USGS GCP-16,R3, CARBONATE CARBON AND OXYGEN ISOTOPE ANALYSES.	АТР
	ACQN/DEVL LOCATION : USGS, DENVER, CO			
*GS931208315121.003	PRELIMINARY RESULTS OF STABLE ISOTOPE AND SPECIES ANALYSIS, BY S.E. SHARPE, J.F. WHELAN, R.M. FORESTER, AND T. MCCONNAUGHEY		EVALUATION OF THE USE OF ISOTOPE SIGNATUR ANALYSIS OF MOLLUSCS WITHIN A SAMPLE TO DETERMINE THE CLIMATE VARIABILITY ASSOCIATED WITH THE SAMPLE'S TIMESPAN	EDYP
	ACQN/DEVL LOCATION : DESERT RESEARCH INST	ITUTE, RENO, NV		

30

ł.

			\bullet	I F	U L A O L C
SITE CHARACTERIZATION PLAN BASELINE			T Y	IA FT II EO	
DATA TRACKING NO.	TITLE/DESCRIPTION	ACQN/DEVL PERIOD	ACQN/DEVL METHOD	E -	D N
Activity - 8.3.1.5.	1.2.2				
*GS931208315122.003	FOSSIL OSTRACODE SPECIMENS FROM MARSH DEPOSITS IN LAS VEGAS ALLEY	01/20/93-12/01/93	SAMPLE COLLECTION FOLLOWED GP-27,R2, TRENCH WALL AND NATURAL OUTCROP SAMPLING FOR COORDINATED STUDIES, SAMPLE PROCESSING FOLLOWED HP-78,R1, NONMARINE CALCEREOUS MICROFOSSIL SAMPLE PREPARATION AND DATA ACQUISITION.		ΥP
	ACQN/DEVL LOCATION : USGS, DENVER, CO				
*GS931208315122.004	LEVELS AND STYLES OF PRECIPITATION DURING THE LATE GLACIAL IN SOUTHERN NEVADA RECONSTRUCTED FROM THE FOSSIL OSTRACODE RECORD, BY R.M. FORESTER AND A.J. SMITH.	09/30/93-11/30/93	THE OSTRACODE CONTENTS OF SEVERAL SAMPLES COLLECTED FROM NEAR THE TOP OF UNIT D AND NEAR THE BASE OF UNIT E (QUADE 1986, QUADE AND PRATT, 1989) WHERE THE UNIT D/E BOUNDARY IS ABOUT 13 TO 14 KA, WERE USED TO PROVIDE PRELIMINARY PALEOHYDROLOGICAL RECONSTRUCTIONS FROM OSTRACODES.		ΥP
	ACQN/DEVL LOCATION : USGS, DENVER, CO				

Activity - 8.3.1.5.1.4.1

01/01/86-07/07/87 SAMPLES WERE ANALYZED BY GAS DNP *GS931008315141.006 SEASONAL VARIATIONS OF CARBON DIOXIDE CHROMOTOGRAPHY TO MEASURE CO2 CONCENTRATIONS IN STONY, COARSE-TEXTURED CONCENTRATION. AVERAGE PEAK AREA OF FREE DESERT SOILS OF SOUTHERN NEVADA, U.S.A., ATMOSPHERE SAMPLES SUBTRACTED FROM PEAK BY C.L. TERHUNE AND J.W. HARDEN AREA OF A KNOWN STANDARD CONCENTRATION WAS USED TO OBTAIN THE CONSTANT BY WHICH THE PEAK AREAS WERE CONVERTED INTO PERCENTAGE OF CO2.

ACQN/DEVL LOCATION : USGS, MENLO PARK, CA

SITE CHARACTERIZATION PLAN BASELINE				DUL IAO FLC IA TFT YII PEO
DATA TRACKING NO.	TITLE/DESCRIPTION	ACQN/DEVL PERIOD	ACQN/DEVL METHOD	E D N
Activity - 8.3.1.5.	1.4.3			
*GS931108315143.001	THERMOLUMINESCENCE AGE DATING FOR MIDWAY VALLEY TRENCHES 4, 5A, AND 14D, STAGECOACH ROAD TRENCH 1, AND BUSTED BUTTE WALL 4	11/19/92-11/16/93	NWM-USGS GCP-29,R0, THERMOLUMINESCENCE DATING	АҮР
	ACQN/DEVL LOCATION : TL LAB, USGS, DENVER			
Activity - 8.3.1.5.	2.1.3			
*GS930908315213.020	USGS NWQL WATER CHEMISTRIES DERIVED FROM SAMPLES COLLECTED 6-1-93 TO 6-8-93.	06/01/93-09/12/93	STANDARD USGS NATIONAL WATER QUALITY LAB METHODS AND PROCEDURES.	АҮР
	ACQN/DEVL LOCATION : USGS NWQL, ARVADA, CO		,	
*G\$930908315213.021	PHYSICAL WATER PROPERTIES OBTAINED IN FIELD DURING SAMPLING TRIPS FROM 1988 THROUGH 5/2/89. DATA RECORDED ON SAMPLE COLLECTION FORMS.	01/01/88-05/02/89	YMP-USGS TECHNICAL PROCEDURES HP-59,R0, METHOD FOR CALIBRATING DIGITAL THERMOMETERS; HP-23,R0, COLLECTION AND FIELD ANALYSIS OF GROUND-WATER SAMPLES FROM SATURATED ZONE; AND HP-91,R0, COLLECTION AND FIELD ANALYSIS OF SURFACE-WATER SAMPLES	ANP

I.

ACQN/DEVL LOCATION : 35 00'00"N 118 00'00"W ;38 00'00"N 115 00'00"W

,

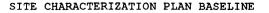
1

SITE CHARACTERIZATION PLAN BASELINE

·

	SITE CHARACTER	IZATION PLAN BASELIN	E	T F Y I	
DATA TRACKING NO.	TITLE/DESCRIPTION	ACQN/DEVL PERIOD	ACQN/DEVL METHOD	PE EC	
Activity - 8.3.1.5.	2.1.4				
*GS930908315214.015	METEOROLOGICAL DATA FROM A STATION AT ORGAN PIPE CACTUS NAT'L MONUMENT, ARIZONA: BAROMETRIC PRESSURE, SOLAR RADIATION, AIR TEMPERATURE, WIND SPEED, WIND DIRECTION.	08/03/92-07/18/93	SCIENTIFIC NOTEBOOK PLAN NWM-USGS HP-211T, R0, LONG TERM METEOROLOGICAL DATA COLLECTION. AFTER APPROVAL OF THE ACSR NO. YMP-USGS-ACS G1236221-1,R0 THE DATA COLLECTION HAS BEEN CONTINUED IN A SIMILAR MANNER BUT WITHOUT USING A CONTROLLED SNP.	AN	P
	ACQN/DEVL LOCATION : 32 05'24"N 112 44'21	"W			
*GS930908315214.030	CHEMICAL ANALYSIS OF SURFACE-WATER, SPRING, AND PRECIPITATION SAMPLES COLLECTED FROM KAWICH AND STEWART CREEK BASINS FROM FEBRUARY, 1992, TO SEPTEMBER, 1992. SAMPLES ANALYZED FOR ANIONS, CATIONS, STABLE ISOTOPES, AND PHYSICAL PARAMETERS.	02/18/92-09/17/92	STANDARD USGS CENTRAL LABORATORY ANALYSIS PROCEDURES.	ΑY	P
	ACON/DEVL LOCATION : USGS CENTRAL LAB, AR	VADA, CO			
*GS931008315214.031	FIELD NOTES FOR THE ANALOG RECHARGE PROJECT FROM JUNE, 1992, TO SEPTEMBER, 1992.	06/09/92-09/30/92	DATA ACQUIRED USING THE FOLLOWING PROCEDURES: HP-16,R3, COLLECTION OF ATM PRECIP SAMPLES FOR H-2 AND O-18 ANALYSIS; HP-54,R1, WATER-FLOW MMT USING WEIRS, FLUMES, AND BARRELS; HP-57,R1, USING WATER-LEVEL RECORDERS; HP-91,R3, COLLECTION AND ANALYSIS OF SURFACE-WATER SAMPLES; HP-97,R1, MMT OF TEMP AND RH USING A CSI 207 PROBE; HP-165,R0, MEASURING SNOW WATER CONTENT; HP-166,R1, STREAM DISCHARGE MEASUREMENT USING A PYGMY CURRENT METER; HP-167,R0, PRECIP MMT USING A BELFORT WEIGHING RAIN GAGE; HP-168,R0, MMT OF ENERGY FLUX DENSITY BY A PYRANOMETER; HP-170,R1, MEASURING TEMP USING A CSI 107 PROBE; HP-171,R1, LOW TENSION VADOSE MOISTURE SAMPLING; HP-172, R0, WATER LEVEL MMT USING A TEN-TURN POT; HP-184,R1, COLLECTION OF ATM PRECIP SAMPLES FOR CHEMICAL ANALYSIS; AND HP-198, R1, MMT OF WIND SPEED AND DIRECTION USING	АУ	Ρ
		33			

	SITE CHARACTER	ZATION PLAN BASELIN		T Q D U L I A O F L C I A T F T Y I I	
DATA TRACKING NO.	TITLE/DESCRIPTION	ACQN/DEVL PERIOD		PEO EDN	
			AN RM YOUNG WIND MONITOR.		
	ACQN/DEVL LOCATION : 37 57'19"N 117 21'37	'W ;38 53'23"N 116 2	5′23"W		
*G8931008315214.032	METEOROLOGICAL, DISCHARGE, AND WATER-QUALITY DATA FOR 1992 FROM TWO BASINS IN CENTRAL NEVADA, BY P.W. MCKINLEY AND THOMAS OLIVER	12/01/92-10/08/93	DATA WERE DEVELOPED INTO DAILY VALUE TABLES USING THE NATIONAL WATER INFORMATION SYSTEM (NWIS) DATABASE. MISSING DATA WERE ESTIMATED BY REGRESSION TO OTHER METEOROLOGICAL DATA USING MINITAB RELEASE 7.2 OR WERE ESTIMATED BY INTERPOLATION.		
	ACON/DEVL LOCATION : USGS, DENVER, CO				
Activity - 8.3.1.5.	.2.1.5				
**GS910608315215.010	TABLE OF STRONTIUM ISOTOPE DATA IN SUPPORT OF PUBLICATION.	12/01/90-12/31/90	USGS STANDARD COLLECTION METHODS.	DYT	
	ACQN/DEVL LOCATION : CRATER FLAT, NTS				
*GS930908315215.027	86SR/87SR MASS SPECTROMETER DATA FOR SAMPLES RUN 3/2/92 - 11/18/92.	03/02/92-11/18/92	GCP-12,R3, RB-SR ISOTOPE GEOCHEMISTRY.	АҮР	,
	ACQN/DEVL LOCATION : SOLID MASS SPECTROME	TER BAY, USGS, DENVE	R, CO		
*GS931008315215.028	SPECIMEN DESCRIPTIONS WITH PHOTOS FOR CALCITE-SILICA STUDIES, APRIL - SEPT. 1993.	04/10/93-09/30/93	USGS TECH PROCEDURE GCP-02,R2, LABELING, IDENTIFICATION, AND CONTROL OF SAMPLES FOF GEOCHEMISTRY & ISOTOPE GEOLOGY.	АУР	,
	ACON/DEVL LOCATION : USGS, DENVER, CO				



T Q D U L

I A O F L C I A

TFT YII

DATA TRACKING NO.	TITLE/DESCRIPTION	ACQN/DEVL PERIOD	ACQN/DEVL METHOD	PEO EDN
*GS931008315215.030	CARBON AND OXYGEN ISOTOPE ANALYSES OF CAVITY- AND FRACTURE-COATING CALCITE AND SOIL CARBONATE FROM DRILL HOLES AND OUTCROPS, MAY '89 - OCT. '93.	05/15/89-10/31/93	NWM-USGS GCP-16,R3, CARBONATE CARBON AND OXYGEN ISOTOPE ANALYSES.	АҮР
	ACQN/DEVL LOCATION : USGS, DENVER, CO			
*GS931108315215.031	STRONTIUM ISOTOPES IN CARBONATE DEPOSITS AT CRATER FLAT, NV, BY B.D. MARSHALL, K. FUTA, Z.E. PETERMAN, AND J.S. STUCKLESS.	01/01/90-12/31/90	TO HELP CHARACTERIZE THE ORIGINS AND ESTIMATE THE AGES OF SOME HYDROGENIC DEPOSITS, DATA FROM STRONTIUM ISOTOPE ANALYSES OF CARBONATES ARE COMPARED. SAMPLE DATA FROM SOILS, VEINS, EOLIAN DUST, AND PALEOZOIC BASEMENT TAKEN SOUTH AND WEST OF YM ARE COMPARED TO SIMILAR SAMPLE DATA FROM EAST OF YM AND TO TERTIARY AQUIFER WATER. SR ISOTOPE RATIOS VS FREQUENCY ARE PRESENTED IN HISTOGRAMS.	
	ACQN/DEVL LOCATION : USGS, DENVER, CO.			
*GS931108315215.033	FLUID INCLUSION TEMPERATURES FROM DRILL HOLES USW G-1 AND G-2, OCT. 92 - SEPT. 93.	10/01/92-09/30/93	NWM-USGS GCP-27,R0, DETERMINATION OF TEMPERATURE AND SALINITY FROM MINERAL-HOSTED FLUID INCLUSIONS.	АҮР
	ACQN/DEVL LOCATION : HARVARD UNIV., CAMBRI	DGE, MA		
*GS931108315215.034	CARBON 14 AGES FROM DRILL HOLES USW G-1, G-2, GU-3, AND G-4, APRIL 92 - JAN. 93.	04/01/92-01/31/93	DATA WERE ACQUIRED BY DR. T. STAFFORD OF THE UNIVERSITY OF COLORADO. CARBONATE CARBON WAS EXTRACTED BY STANDARD 14C PROCEDURES AND THE 14C CONTENT WAS DETERMINED BY AMS AT LAWRENCE LIVERMORE	АҮР

ACQN/DEVL LOCATION : LLNL, LIVERMORE, CA UNIV. OF COLORADO, BOULDER, CO

.

35

NATIONAL LABORATORIES.

i

SITE CHARACTERIZATION PLAN BASELINE			T D I F T Y			
DATA TRACKING NO.	TITLE/DESCRIPTION	ACQN/DEVL PERIOD	ACQN/DEVL METHOD	P I E I	ΕC	С
*GS931108315215.035	OXYGEN STABLE ISOTOPE ANALYSES OF OPAL FROM DRILL HOLES AND OUTCROPS, JUNE 92 - AUG. 92.	06/01/92-08/31/92	DATA WERE ACQUIRED BY DR. L. KNAUTH OF ARIZONA STATE UNIV. DR. KNAUTH IS AN APPROVED QA VENDOR. DATA ACQUIRED BY STEPWISE FLUORINATION OF OPALINE SILICA TO REMOVE EXTRANEOUS WATER PRIOR TO EXTRACTION OF THE SILICATE OXYGEN.	A	ΥF	2
	ACQN/DEVL LOCATION : ASU, TEMPE, AZ					
*GS931208315215.036	STABLE ISOTOPE COMPOSITION OF SOIL CO2, MARCH 93 - SEPT. 93.	03/01/93-09/30/93	NWM-USGS GCP-33,R0, EXTRACTION OF SOIL GAS CO2 FOR STABLE ISOTOPE ANALYSIS AND GCP-16,R3, CARBONATE CARBON AND OXYGEN STABLE ISOTOPE ANALYSES.	A	YI	₽
	ACQN/DEVL LOCATION : USGS, DENVER, CO					
*GS931208315215.037	ISOTOPIC STUDIES OF YUCCA MOUNTAIN SOIL FLUIDS AND CARBONATE PEDOGENESIS, BY T. MCCONNAUGHEY, K. WICKLAND, AND J. WHELAN.	09/01/93-12/17/93	STUDY OF ISOTOPIC COMPOSITIONS OF SECONDARY MINERALS PRECIPITATED FROM FLUIDS PERCOLATING THROUGH SOILS, FRACTURES, AND FAULTS, AND ORGANISMS LIVING IN THOSE FLUIDS, TO INFER THE ISOTOPIC COMPOSITIONS OF THE PARENT FLUIDS. TO INCREASE ACCURACY OF THIS PROCESS ISOTOPIC COMPOSITIONS OF MODERN SOIL FLUIDS ARE COMPARED, WHERE POSSIBLE, WITH MODERN CARBONATE PRECIPITATES.	D	ΥI	Ð

ACQN/DEVL LOCATION : USGS, DENVER, CO

.

DATA TRACKING NO. TITLE/DESCRIPTION ACQN/DEVL PERIOD ACQN/DEVL METHOD				
Activity - 8.3.1.8.			PALEOMAGNETIC AND 40AR/39AR ANALYSES WERE	
*GS931008318512.009	40AR/39AR AGE OF THE LATHROP WELLS VOLCANIC CENTER, YUCCA MOUNTAIN, NEVADA, BY BRENT D. TURRIN, DUANE CHAMPION, AND ROBERT J. FLECK		USED TO PRODUCE ISOCHRON AND INVERSE-ISOCHRON PLOTS AND IDEOGRAMS SHOWING INTEGRATED PROBABILITY DISTRIBUTION OF 40AR/39AR.	
	ACQN/DEVL LOCATION : USGS, DENVER, CO			
Activity - 8.3.1.9.	2.1.1			
*GS930908319211.001	NEW RADIOMETRIC AGES RELATED TO ALTERATION AND MINERALIZATION IN THE VICINITY OF YUCCA MOUNTAIN, NYE COUNTY, NEVADA, BY EDWIN H. MCKEE AND JOEL R. BERGQUIST.	01/01/86-12/31/90	AGE ANALYSIS OF K-AR AND 40AR/39AR DATA AND DESCRIPTION OF THE GEOLOGIC SETTING.	DNP
	ACQN/DEVL LOCATION : USGS, MENLO PARK, CA			
Activity - 8.3.1.9.	2.1.4			
*GS931208319214.002	OIL AND GAS EXPLORATION NEAR YUCCA MOUNTAIN, SOUTHERN NEVADA, BY J. GROW, C. BARKER, AND A. HARRIS.	10/01/92-12/15/93	NON-YMP INFORMATION WAS REVIEWED INCLUDING INFORMATION OBTAINED FROM WILDCAT WELLS DRILLED IN 1991 IN THE AMARGOSA VALLEY, CONODONT ALTERATION INDICES, THERMAL MATURITY, AND ORGANIC GEOCHEMICAL ASSESSMENTS, TO COMPARE THE OIL AND GAS POTENTIAL OF YUCCA MOUNTAIN WITH THE PRODUCING AREA IN RAILROAD VALLEY.	DNP
	ACQN/DEVL LOCATION : USGS, DENVER, CO			

ł

		עַר ט ס	
		IA	
		F L	С
		SITE CHARACTERIZATION PLAN BASELINE I	Α
		T F	Т
		Y I	I
		PE	0
DATA TRACKING NO.	TITLE/DESCRIPTION	ACQN/DEVL PERIOD ACQN/DEVL METHOD E D	N
			-
Activity - 8.3.1.14	.2.2.1		

ACON/DEVL LOCATION : NER, INC., WHITE RIVER JUNCTION, VERMONT

*SNL02030193001.013 MECHANICAL PROPERTIES DATA (ULTRASONIC 09 VELOCITIES, STATIC ELASTIC PROPERTIES, UNCONFINED STRENGTH, TENSILE STRENGTH, & POROSITY) FOR DRILLHOLE UE25 NRG-2B SAMPLES FROM DEPTH 2.7 FT. TO 87.6 FT.

09/23/93-11/30/93 STANDARD LABORATORY ROCK MECHANICS A Y P PROCEDURES AS PER TP-219: "UNCONFINED COMPRESSION EXPERIMENTS AT 22 DEGREES C AND A STRAIN RATE OF 10E-5 S-1.", ASTM STM D3967-92: "SPLITTING TENSILE STRENGTH OF INTACT ROCK CORE SPECIMENS.", ASTM STM D2845-90: "LABORATORY DETERMINATION OF PULSE VELOCITIES AND ULTRASONIC ELASTIC CONSTANTS OF ROCK.", & ASTM STM D854-92: "TEST METHOD FOR SPECIFIC GRAVITY OF SOILS."

ACON/DEVL LOCATION : NER, INC., WHITE RIVER JUNCTION, VERMONT

igodol)		TQ DUL IAO FLC
	SITE CHARACTERIZATION PLAN BASELINE			I A TFT
DATA TRACKING NO.	TITLE/DESCRIPTION	ACQN/DEVL PERIOD	ACQN/DEVL METHOD	
Activity - 8.3.1.14	.2.2.2			
**SNL02030193001.001	MECHANICAL PROPERTIES DATA (ULTRASONIC VELOCITIES, STATIC ELASTIC PROPERTIES, & UNCONFINED STRENGTH) FOR DRILLHOLE USW NRG-6 SAMPLES FROM DEPTH 22.2 FT. TO 328.7 FT.		STANDARD LABORATORY ROCK MECHANICS PROCEDURES AS PER TP-219 "UNCONFINED COMPRESSION EXPERIMENTS AT 22 DEGREES C AND A STRAIN RATE OF 10E-5 S-1."	АҮС
	ACQN/DEVL LOCATION : NER INC., WHITE RIVER	JUNCTION, VERMONT		
**SNL02030193001.002	MECHANICAL PROPERTIES DATA (ULTRASONIC VELOCITIES, STATIC ELASTIC PROPERTIES, UNCONFINED STRENGTH, TRIAXIAL STRENGTH, TENSILE STRENGTH, & AVERAGE GRAIN DENSITY) FOR DRILLHOLE USW NRG-6 SAMPLES FROM DEPTH 22.2 FT TO 427.0 FT.		STANDARD LABORATORY ROCK MECHANICS PROCEDURES AS PER TP-219 "UNCONFINED COMPRESSION EXPERIMENTS AT 22 DEGREES C AND A STRAIN RATE OF 10E-5 S-1.", ASTM STM D3967-92 "SPLITTING TENSILE STRENGTH OF INTACT ROCK CORE SPECIMENS", ASTM STM D2845-90 "LABORATORY DETERMINATION OF PULSE VELOCITIES AND ULTRASONIC ELASTIC CONSTANTS OF ROCK".	АҮС
	ACQN/DEVL LOCATION : NER INC., WHITE RIVER	JUNCTION, VERMONT		
**SNL02030193001.003	MECHANICAL PROPERTIES DATA (ULTRASONIC VELOCITIES, STATIC ELASTIC PROPERTIES, UNCONFINED STRENGTH, TENSILE STRENGTH, & AVERAGE GRAIN DENSITY) FOR DRILLHOLE UE-25NRG#2 SAMPLES FROM DEPTH 170.4 FT. TO 200.0 FT.	04/01/93-07/07/93	STANDARD LABORATORY ROCK MECHANICS PROCEDURES AS PER TP-219: "UNCONFINED COMPRESSION EXPERIMENTS AT 22 DEGREES C AND A STRAIN RATE OF 10E-5 S-1.", ASTM STM D3967-92: "SPLITTING TENSILE STRENGTH OF INTACT ROCK CORE SPECIMENS", ASTM STM D2845-90: "LABORATORY DETERMINATION OF PULSE VELOCITIES AND ULTRASONIC ELASTIC CONSTANTS OF ROCK".	АҮС

.

ACQN/DEVL LOCATION : NER, INC., WHITE RIVER JUNCTION, VERMONT

.

DUL IAO FLC SITE CHARACTERIZATION PLAN BASELINE IA TFT YII PEO DATA TRACKING NO. TITLE/DESCRIPTION ACON/DEVL PERIOD ACON/DEVL METHOD EDN ____ **SNL02030193001.005 MECHANICAL PROPERTIES DATA (ULTRASONIC 06/18/93-09/13/93 STANDARD LABORATORY ROCK MECHANICS AYC VELOCITIES, STATIC ELASTIC PROPERTIES, PROCEDURES AS PER TP-219: "UNCONFINED UNCONFINED STRENGTH, TENSILE STRENGTH, & COMPRESSION EXPERIMENTS AT 22 DEGREES C AND A STRAIN RATE OF 10E-5 S-1.", ASTM AVERAGE GRAIN DENSITY)' FOR DRILLHOLE UE-25NRG#3 SAMPLES FROM DEPTH 15.4 FT. STM D3967-92: "SPLITTING TENSILE STRENGTH OF INTACT ROCK CORE SPECIMENS", ASTM STM TO 297.1 FT. D2845-90: "LABORATORY DETERMINATION OF PULSE VELOCITIES AND ULTRASONIC ELASTIC CONSTANTS OF ROCK." ACON/DEVL LOCATION : NER, INC., WHITE RIVER JUNCTION, VERMONT

*SNL02030193001.006 MECHANICAL PROPERTIES DATA (ULTRASONIC 08 VELOCITIES, STATIC ELASTIC PROPERTIES, UNCONFINED STRENGTH, TENSILE STRENGTH, & AVERAGE GRAIN DENSITY) FOR DRILL HOLE UE-25NRG#2A SAMPLES FROM DEPTH 90.0 FT. TO 254.5 FT.

08/13/93-10/08/93 STANDARD LABORATORY ROCK MECHANICS A Y C PROCEDURES AS PER TP-219: "UNCONFINED EXPERIMENTS AT 22 DEGREES C AND A STRAIN RATE OF 10E-5 S-1.", ASTM STM D3967-92: "SPLITTING TENSILE STRENGTH OF INTACT ROCK CORE SPECIMENS.", ASTM STM D2845-90: "LABORATORY DETERMINATION OF PULSE VELOCITIES AND ULTRASONIC ELASTIC CONSTANTS OF ROCK."

то

ACQN/DEVL LOCATION : NER, INC., WHITE RIVER JUNCTION, VERMONT

*SNL02030193001.007 MECHANICAL PROPERTIES DATA (ULTRASONIC VELOCITIES, STATIC ELASTIC PROPERTIES, TRIAXIAL STRENGTH, & AVERAGE GRAIN DENSITY) FOR DRILL HOLE UE-25NRG#3 SAMPLES FROM DEPTH 263.3 FT. TO 265.7 FT. *SNL02030193001.007 MECHANICAL PROPERTIES DATA (ULTRASONIC 06/18/93-09/20/93 ASTM STM D2845-90: "LABORATORY A Y C DETERMINATION OF PULSE VELOCITIES AND ULTRASONIC ELASTIC CONSTANTS OF ROCK.", ISRM "SUGGESTED METHODS FOR DETERMINING THE STRENGTH OF ROCK MATERIALS IN TRIAXIAL COMPRESSION: REVISED VERSION", 1983

ACON/DEVL LOCATION : NER, INC., WHITE RIVER JUNCTION, VERMONT

				TQ DUL IAO FLC
	SITE CHARACTERI	ZATION PLAN BASELIN	IE	I A T F T Y I I P E O
DATA TRACKING NO.	TITLE/DESCRIPTION	ACQN/DEVL PERIOD	ACQN/DEVL METHOD	E D N
*SNL02030193001.008	MECHANICAL PROPERTIES DATA (ULTRASONIC VELOCITIES, STATIC ELASTIC PROPERTIES, TRIAXIAL STRENGTH, & AVERAGE GRAIN DENSITY) FOR DRILL HOLE USW NRG-6 SAMPLE 416.0 FT.		ASTM STM D2845-90: "LABORATORY DETERMINATION OF PULSE VELOCITIES AND ULTRASONIC ELASTIC CONSTANTS OF ROCK.", ISRM "SUGGESTED METHODS FOR DETERMINING THE STRENGTH OF ROCK MATERIALS IN TRIAXIAL COMPRESSION: REVISED VERSION", 1983	
	ACQN/DEVL LOCATION : NER, INC., WHITE RIVE	R JUNCTION, VERMONT	2	
*SNL02030193001.009	MECHANICAL PROPERTIES DATA (TENSILE STRENGTH, AVERAGE GRAIN DENSITY, & POROSITY) FOR DRILLHOLE UE25 NRG-5 SAMPLES FROM DEPTH 781.0 FT. TO 991.9 FT.	08/13/93-11/04/93	ASTM STM D3967-92: "SPLITTING TENSILE STRENGTH OF INTACT ROCK CORE SPECIMENS.", AND ASTM STM D854-92: "TEST METHOD FOR SPECIFIC GRAVITY OF SOILS."	АҮР
	ACQN/DEVL LOCATION : NER, INC., WHITE RIVE	R JUNCTION, VERMONT		
*SNL02030193001.010	MECHANICAL PROPERTIES DATA (AVERAGE GRAIN DENSITY) FOR DRILLHOLE UE25 NRG-2B SAMPLES FROM DEPTH 2.7 FT. TO 87.6 FT.	09/23/93-11/02/93	ASTM STM D854-92: "TEST METHOD FOR SPECIFIC GRAVITY OF SOILS."	АҮР
	ACQN/DEVL LOCATION : NER, INC., WHITE RIVE	R JUNCTION, VERMONT	2	
*SNL02030193001.011	MECHANICAL PROPERTIES DATA (POROSITY) FOR DRILLHOLE UE25 NRG-2A SAMPLES FROM DEPTH 135.3 FT. TO 166.5 FT.	08/13/93-11/02/93	ASTM STM D854-92: "TEST METHOD FOR SPECIFIC GRAVITY OF SOILS."	AYP

ACQN/DEVL LOCATION : NER, INC., WHITE RIVER JUNCTION, VERMONT

	SITE CHARACTERI	ZATION PLAN BASELIN	JE ·	T Q D U L I A O F L C I A
DATA TRACKING NO.	TITLE/DESCRIPTION	ACON/DEVL PERIOD	ACQN/DEVL METHOD	T F T Y I I P E O E D N
*SNL02030193001.012	MECHANICAL PROPERTIES DATA (ULTRASONIC VELOCITIES, STATIC ELASTIC PROPERTIES, & UNCONFINED STRENGTH) FOR DRILLHOLE UE25 NRG-5 SAMPLES FROM DEPTH 847.2 FT. TO 896.5 FT.	08/13/93-11/30/93	STANDARD LABORATORY ROCK MECHANICS PROCEDURES AS PER TP-219: "UNCONFINED COMPRESSION EXPERIMENTS AT 22 DEGREES C AND A STRAIN RATE OF 10E-5 S-1.", ASTM STM D2845-90: "LABORATORY DETERMINATION OF PULSE VELOCITIES AND ULTRASONIC CONSTANTS OF ROCK."	АҮР
	ACON/DEVL LOCATION : NER, INC., WHITE RIVE	R JUNCTION, VERMONI		

CONSTANTS OF ROCK.", & ASTM STM D854-92: "TEST METHOD FOR SPECIFIC GRAVITY OF

SOILS."

ACQN/DEVL LOCATION : NER, INC., WHITE RIVER JUNCTION, VERMONT

				TQ DUL IAO FLC
	SITE CHARACTERI	ZATION PLAN BASELIN	E	IA
DATA TRACKING NO.	TITLE/DESCRIPTION	ACQN/DEVL PERIOD	ACQN/DEVL METHOD	TFT YII PEO EDN
Activity - 8.3.1.14	.2.3			
*SNF29041993002.002	YUCCA MOUNTAIN SITE CHARACTERIZATION PROJECT GEOLOGY AND ROCK STRUCTURE LOG FOR DRILLHOLE RF #8.	06/01/93-06/30/93	SCIENTIFIC NOTEBOOK FOR GEOTECHNICAL LOGGING OF CORE BY EXAMINATION OF CORE AND VIDEO RECORDS FROM NRG HOLES AND INSTRUCTIONS FOR ESTABLISHING QA RECORDS BASED UPON T&MSS ROCK STRUCTURE LOGS.	ANP
	ACQN/DEVL LOCATION : YMP SAMPLE MANAGEMENT	FACILITY		
*SNF29041993002.003	YUCCA MOUNTAIN SITE CHARACTERIZATION PROJECT GEOLOGY AND ROCK STRUCTURE LOG FOR DRILLHOLE UE25 NRG-1.	05/01/93-05/30/93	GEOTECHNICAL CORE LOGGING OF UE25 NRG-1. SCIENTIFIC NOTEBOOK FOR GEOTECHNICAL LOGGING OF CORE BY EXAMINATION OF CORE AND VIDEO RECORDS FROM NRG HOLES AND INSTRUCTIONS FOR ESTABLISHING QA RECORDS BASED UPON T&MSS ROCK STRUCTURAL LOGS.	
	ACQN/DEVL LOCATION : YMP SAMPLE MANAGEMENT	FACILITY		
*SNF29041993002.004	YUCCA MOUNTAIN SITE CHARACTERIZATION PROJECT GEOLOGY AND ROCK STRUCTURE LOG FOR DRILLHOLE UE25 NRG-2A.	08/01/93-08/31/93	GEOTECHNICAL CORE LOGGING OF UE25 NRG-2A. SCIENTIFIC NOTEBOOK FOR GEOTECHNICAL CORE LOGGING BY EXAMINATION OF CORE AND VIDEO RECORDS FROM NRG HOLES AND INSTRUCTIONS FOR ESTABLISHING QA RECORDS BASED UPON T&MSS ROCK STRUCTURAL LOGS.	АҮР
1	ACQN/DEVL LOCATION : YMP SAMPLE MANAGEMENT	FACILITY		
*SNF29041993002.005	YUCCA MOUNTAIN SITE CHARACTERIZATION PROJECT GEOLOGY AND ROCK STRUCTURE LOG FOR DRILLHOLE UE25 NRG-3.		GEOTECHNICAL CORE LOGGING OF UE25 NRG-3. SCIENTIFIC NOTEBOOK FOR GEOTECHNICAL LOGGING OF CORE BY EXAMINATION OF CORE AND VIDEO RECORDS FROM NRG HOLES AND INSTRUCTIONS FOR ESTABLISHING QA RECORDS BASED UPON T&MSS ROCK STRUCTURAL LOGS.	АҮР
	ACON/DEVI LOCATION : YMP SAMPLE MANAGEMENT	FACILITY		

·

				TQ DUL IAO FLC
	, SITE CHARACTERI	ZATION PLAN BASELIN	E	IA
				T F T Y I I P E O
DATA TRACKING NO.	TITLE/DESCRIPTION	ACQN/DEVL PERIOD	ACQN/DEVL METROD	E D N
*SNF29041993002.006	YUCCA MOUNTAIN SITE CHARACTERIZATION PROJECT GEOLOGY AND ROCK STRUCTURE LOG FOR DRILLHOLE USW NRG-6.	05/01/93-05/30/93	GEOTECHNICAL CORE LOGGING OF USW NRG-6. SCIENTIFIC NOTEBOOK FOR GEOTECHNICAL LOGGING OF CORE BY EXAMINATION OF CORE AND VIDEO RECORDS FROM NRG HOLES AND INSTRUCTIONS FOR ESTABLISHING QA RECORDS BASED UPON T&MSS ROCK STRUCTURAL LOGS.	АУР
	ACQN/DEVL LOCATION : YMP SAMPLE MANAGEMENT	FACILITY		
*SNF29041993002.007	YUCCA MOUNTAIN SITE CHARACTERIZATION PROJECT GEOLOGY AND ROCK STRUCTURE LOG FOR DRILLHOLE UE25 NRG-5.	08/01/93-08/30/93	GEOTECHNICAL CORE LOGGING OF UE25 NRG-5. PREPARED IN ACCORDANCE WITH SCIENTIFIC NOTEBOOK FOR GEOTECHNICAL LOGGING OF CORE BY EXAMINATION OF CORE AND VIDEO RECORDS FROM NRG HOLES AND INSTRUCTIONS FOR ESTABLISHING QA RECORDS BASED UPON T&MSS ROCK STRUCTURE LOGS.	АҮР
	ACQN/DEVL LOCATION : YMP SAMPLE MANAGEMENT	FACILITY AND JFT A	AGAPITO I	
*SNF29041993002.008	YUCCA MOUNTAIN SITE CHARACTERIZATION PROJECT GEOLOGY AND ROCK STRUCTURE LOG FOR DRILLHOLE UE25 NRG-4.		GEOTECHNICAL CORE LOGGING OF UE25 NRG-4. PREPARED IN ACCORDANCE WITH SCIENTIFIC NOTEBOOK FOR GEOTECHNICAL LOGGING OF CORE BY EXAMINATION OF CORE AND VIDEO RECORDS FROM NRG HOLES AND INSTRUCTIONS FOR ESTABLISHING QA RECORDS BASED UPON T&MSS ROCK STRUCTURE LOGS.	АУР
	ACON/DEVL LOCATION : YMP SAMPLE MANAGEMENT	FACILITY AND JFT A	AGAPITO	

.

				I Z F Z	Ũ L A O L C
SITE CHARACTERIZATION PLAN BASELINE			ΤJ	IA FT II	
DATA TRACKING NO.	TITLE/DESCRIPTION	ACQN/DEVL PERIOD	ACQN/DEVL METHOD	PI	
*SNF29041993002.009	YUCCA MOUNTAIN SITE CHARACTERIZATION PROJECT CORE HOLE ROCK STRUCTURAL DATA SUMMARY FOR HOLE UE25 NRG-1, UE25 NRG-2, UE25 NRG-2A, UE25 NRG-3, UE25 NRG-4, UE25 NRG-5, USW NRG-6, & RF #8.		GEOTECHNICAL CORE LOGGING OF NRG-1, NRG-2, NRG-2A, NRG-3, NRG-4, NRG-5 & NRG-6. PREPARED IN ACCORDANCE WITH SCIENTIFIC NOTEBOOK FOR GEOTECHNICAL LOGGING OF CORE BY EXAMINATION OF CORE AND VIDEO RECORDS FROM NRG HOLES AND INSTRUCTIONS FOR ESTABLISHING QA RECORDS BASED UPON T&MSS ROCK STRUCTURE LOGS.	D	ΥP
	ACQN/DEVL LOCATION : J. F. T. AGAPITO				
Activity - 8.3.1.15	.1.1.3				
*SNL01A05059301.001	THERMAL CONDUCTIVITY DATA FROM USW NRG-6 DRILLHOLE FROM DEPTH OF 28.8 FT. TO 416.0 FT.	05/01/93-11/01/93	GUARDED-HEAT-FLOW-METER METHOD.	A	ΥP
	ACQN/DEVL LOCATION : HOLOMETRIX, BEDFORD,	MASS.			
Activity - 8.3.1.15	.1.2.1				
*SNL01B05059301.002	THERMAL EXPANSION DATA FROM USW NRG-6 DRILLHOLE FROM DEPTH OF 28.8 FT. TO 416.0 FT.	05/21/93-11/11/93	SINGLE PUSH-ROD DILATOMETER.	Α	YP

ACQN/DEVL LOCATION : HOLOMETRIX, BEDFORD, MASS.

			TQ DUL
			IAO
			FLC
		SITE CHARACTERIZATION PLAN BASELINE	IA
			TFT
			YII
			PEO
DATA TRACKING NO.	TITLE/DESCRIPTION	ACQN/DEVL PERIOD ACQN/DEVL METHOD	EDN
Activity - 8.3.1.15	5.1.3.1		

ACON/DEVL LOCATION : SNL

Activity - 8.3.1.15.1.4.1

**SNSAND80145300.000 SAND80-1453: "ROCK MECHANICS PROPERTIES OF VOLCANIC TUFFS FROM THE NEVADA TEST SITE." NNA.870406.0497

11/01/78-07/01/80 UNIAXIAL AND TRIAXIAL COMPRESSION TEST AT D N T CONSTANT STRAIN-RATE WERE RUN ON SAMPLES OF VOLCANIC TUFF FROM HOLE UE25A#1 AND G-TUNNEL, BOTH LOCATED ON THE NEVADA TEST SITE. TESTING IS ACCOMPLISHED IN A 1.8 GN ULTRA-STIFF, ELECTRO-HYDRAULIC, SERVO-CONTROLLED COMPRESSION TESTING MACHINE. RAM DISPLACEMENT IS USED AS THE PROGRAMMED FEEDBACK VARIABLE. (FOR MORE DETAIL SEE SAND80-1453)

DETAIL SEE SAND80-1453)

ACON/DEVL LOCATION : SNL

			T Q D U L I A O	
		SITE CHARACTERIZATION PLAN BASELINE	F L C I A	
			TFT	
	•		YII	
			PEO	
DATA TRACKING NO.	TITLE/DESCRIPTION	ACQN/DEVL PERIOD ACQN/DEVL METHOD	EDN	
Activity - 8.3.1.15	.1.8.1	•		

*SNF28021693001.001 SLTR93-7001, ESTIMATION OF ROCK MASS OUALITY OF THE NORTH RAMP STARTER TUNNEL. (ROCK MASS CLASSIFICATION USING THE "O" SYSTEM).

04/15/93-07/16/93 PRELIMINARY ROCK MASS QUALITY WAS ASSESSED A Y C BASED ON EXAMINATION OF THE TUNNEL USING THE "Q" SYSTEM. (SEE SNL WA-0065 FOR A MORE DETAILED DESCRIPTION).

ACON/DEVL LOCATION : TOP HEADING OF THE NORTH RAMP STARTER TUNNEL

Activity - 8.3.1.16.1.1.1

06/07/91-05/24/92 DEVELOPED USING PROBABLE MAXIMUM FLOOD DNP *GS931183116111.002 NEVADA TEST SITE FLOOD INUNDATION STUDY TECHNIQUE AND METHOD DEFINED IN - PART OF U.S. GEOLOGICAL SURVEY FLOOD RECLAMATION TECHNICAL PROCEDURE YMP-USBR POTENTIAL AND DEBRIS HAZARD STUDY, YUCCA HP-03, R0, SPECIAL PROCESS FOR DETERMINING MOUNTAIN SITE, BY JAMES O. BLANTON III. WATER SURFACE PROFILES AND FLOOD INUNDATED SURFACE AREAS.

ACQN/DEVL LOCATION : USBR, DENVER, CO

06/07/91-05/24/92 DEVELOPED USING PROBABLE MAXIMUM FLOOD *GS931183116111.003 NEVADA TEST SITE PROBABLE MAXIMUM FLOOD DNP TECHNIQUE WHICH COMPLIES WITH ANSI STUDY - PART OF U.S. GEOLOGICAL SURVEY STANDARD FOR DETERMINING DESIGN BASIS FLOOD POTENTIAL AND DEBRIS HAZARD STUDY, FLOODING AT POWER REACTOR SITES. YUCCA MOUNTAIN SITE, BY KENNETH L. BULLARD. .

ACON/DEVL LOCATION : USBR, DENVER, CO

r.

ł

1

DATA TRACKING NO.		ZATION PLAN BASELIN ACQN/DEVL PERIOD		I. F	Ū 1 A (I 1 F 7 E (0 C A T I 0
Activity - 8.3.1.17	2.4.1.2					
*GS931083117412.002	SGB LOCAL EARTHQUAKE ARCHIVE TAPES CONTAINING DATA FROM JUNE 1993 THROUGH SEPTEMBER 1993, TAPES L1247 THROUGH L1256.	06/01/93-09/30/93	SP-11,R3, OPERATION AND CALIBRATION OF REMOTE TELEMETERED SEISMIC ARRAY	A	YJ	P
	ACQN/DEVL LOCATION : SOUTHERN GREAT BASIN	SEISMIC NETWORK				
*GS931083117412.003	PRELIMINARY SEISMICITY AND FOCAL MECHANISMS FOR THE SOUTHERN GREAT BASIN OF NEVADA AND CALIFORNIA: JANUARY 1992 THROUGH SEPTEMBER 1992, BY S.C. HARMSEN	05/01/93-10/13/93	REDUCTION OF SEISMOGRAMS OBTAINED FROM THE SGBSN USING COMPUTER MODEL HYPO71.	ΞD	Y	P
	ACQN/DEVL LOCATION : USGS BELH, GOLDEN, CO	D	•			
Activity - 8.3.1.17	7.4.2.1					
*GS930883117421.002	MAPPING AND CHARACTERIZING THE SURFICIAL PROPERTIES OF THE QUATERNARY DEPOSITS OF MIDWAY VALLEY USING AIRPHOTOS AND FIELD RECONNAISSANCE. SUBSURFACE SOIL DATA WERE RECORDED FROM SOIL PITS MWV-P1 THROUGH MWV-P10, MWV-P12 THROUGH MWV-P17, MWV-P19 THROUGH MWV-P26, AND MWV-P28 THROUGH MWV-P31 ON THESE DIFFERENT QUATERNARY DEPOSITS.		PROCEDURE GP-17, R1, DESCRIBING AND SAMPLING SOILS IN THE FIELD, WAS FOLLOWED DESCRIBING AND SAMPLING SOIL TEST PITS. PROCEDURE GP-01, R2, GEOLOGIC MAPPING, WAS FOLLOWED FOR MAPPING GEOLOGICAL DEPOSITS IN MIDWAY VALLEY.		Y	Ð

:

.

ACQN/DEVL LOCATION : N754750(N) E579000(N) ;N780250(N) E596000(N)

48

.

	SITE CHARACTERI	ZATION PLAN BASELIN	E	TQ DUL IAO FLC IA TFT YII PEO
DATA TRACKING NO.	TITLE/DESCRIPTION	ACQN/DEVL PERIOD	ACQN/DEVL METHOD	E D N
Activity - 8.3.1.17	.4.3.2		,	
*GS930783117432.012	COMPILATION OF KNOWN AND SUSPECTED QUATERNARY FAULTS WITHIN 100 KM OF YUCCA MOUNTAIN, BY L.A. PIETY.	10/01/92-06/01/93	COMPILATION OF PUBLISHED LITERATURE AND READILY AVAILABLE DATA.	DNP
	ACQN/DEVL LOCATION : USBR, DENVER, COLORAD	0.		
*GS931083117432.001	TOPOGRAPHIC PROFILES OF THE BEATTY SCARP	06/17/93-06/19/93	GP-52,R0, TOPOGRAPHIC PROFILING OF GEOMORPHIC FEATURES FIELD MEASUREMENT	АҮР
	ACQN/DEVL LOCATION : 36 48'00"N 116 45'00"	Ŵ ;36 52'30"N 116 4	2'00"W	
Activity - 8.3.1.17	.4.5.2			
*GS931283117452.005	GEOLOGIC MAPPING IN CRATER FLAT, IN AND AROUND FOUR 7.5 MINUTE QUADRANGLES: 1) EAST OF BEATTY MOUNTAIN, 2) BEATTY MOUNTAIN, 3) CRATER FLAT, 4) BIG DUNE.	03/14/93-05/15/93	TECHNICAL PROCEDURE GP-01,R2, GEOLOGIC MAPPING.	АҮР
	ACQN/DEVL LOCATION : 36 52'30"N 116 37'30"	W ;37 00'00"N 116 3	0′00"W	
*GS931283117452.006	GEOLOGIC MAP OF THE EAST OF BEATTY MOUNTAIN 7.5 MINUTE QUADRANGLE, NYE COUNTY, NEVADA, BY C.J. FRIDRICH, P.P. ORKILD, M. MURRAY, J.R. PRICE, R.L. CHRISTIANSEN, P.W. LIPMAN, W.J. CARR, W.D. QUINLIVAN, AND R.B. SCOTT.	05/15/93-10/12/93	USGS GP-01,R2, GEOLOGIC MAPPING	DΥΡ
	ACQN/DEVL LOCATION : USGS, DENVER, CO			

,

	, SITE CHARACTERI	ZATION PLAN BASELIN	IE	T Q D U L I A O F L C I A T F T
DATA TRACKING NO.	TITLE/DESCRIPTION	ACQN/DEVL PERIOD	ACQN/DEVL METHOD	Y I I P E O E D N
Activity - 8.3.1.17	7.4.6.1		, , , , , , , , , , , , , , , , , , , ,	
GS931183117461.003	GEOLOGIC MAPPING AND FIELD OBSERVATIONS PERTAINING TO QUATERNARY FAULTING	03/29/91-07/22/93	THE DATA WERE COLLECTED UNDER NWM-USGS GP-01,R1 AND R2, GEOLOGIC MAPPING.	АУР
	ACQN/DEVL LOCATION : 36 41'15"N 116 33'45" 36 56'15"N 116 22'30"			
GS931183117461.004	PRELIMINARY QUATERNARY FAULT MAP OF THE YUCCA MOUNTAIN REGION, BY F. SIMONDS, J. WHITNEY, K. FOX, A. RAMELLI, J. YOUNT, M. CARR, C. MENGES, R. DICKERSON AND R. SCOTT.	07/01/93-08/31/93 '	MAP WAS PLOTTED FROM THE INFORMATION OBTAINED THROUGH FIELD OBSERVATIONS.	DYP
	ACON/DEVL LOCATION : USGS, DENVER, CO			
Activity - 8.3.1.17	7.4.6.2			
\$\$931283117462.006	PRELIMINARY TRENCH LOG, AND ACCOMPANYING DESCRIPTIONS AND DATA SHEETS FOR LITHOLOGIC UNITS, SOILS, AND DEFORMATION, FOR TRENCHES SCR-T1 AND SCR-T3 (PARTS OF BOTH NORTH AND SOUTH WALLS IN EACH TRENCH). LOGS AND DATA PREPARED BY C. MENGES; J. OSWALD AND J. COE. EACH LOG INCLUDES CEILING MAPPED PHOTOGRAMMETRICALLY AND MANUALLY (WITH CONVENTIONAL METHOD).	05/01/93-10/31/93	TECHNICAL PROCEDURE: NWM-USGS GP-07, R1, CONVENTIONAL GEOLOGIC MAPPING OF TRENCH WALLS, AND TECHNICAL PROCEDURES NWM-USGS GP-39, R0, GEOPHOTOGRAMMETRIC MAPPING OF TRENCH WALLS: FIELDWORK; AND NWM-USGS GP-40, R0, GEOPHOTOGRAMMETRIC MAPPING OF TRENCH WALLS - LABORATORY METHODS.	АУР
	ACQN/DEVL LOCATION : N718620(N) E556680(N) N721790(N) E559700(N)			
	· · · · · · · · · · · · · · · · · · ·			

SITE CHARACTERIZATION PLAN BASELINE			T Q D U L I A O F L C I A T F T Y I I	
DATA TRACKING NO.	TITLE/DESCRIPTION	ACQN/DEVL PERIOD	ACQN/DEVL METHOD	PEO EDN
*GS931283117462.007	U-TH ISOTOPIC DATA FOR U-SERIES DISEQUILIBRIUM DATING OF PEDOGENIC CARBONATE ASSOCIATED WITH QUATERNARY FAULTING ON THE EAST SIDE OF YUCCA MOUNTAIN. DATA INCLUDE SAMPLE AND SPIKE WEIGHTS, AND CUMULATIVE ALPHA DECAY COUNTS FOR 238U, 236U, 232TH, 230TH, AND 229TH AS WELL AS CALCULATED U AND TH CONCENTRATIONS, ACTIVITY RATIOS AND CORRELATION COEFFICIENTS.	11/01/93-12/15/93	YMP-USGS GCP-03,R2, U-SERIES DATING	АҮР
	ACQN/DEVL LOCATION : USGS U-SERIES LABS,	DENVER, CO		
*GS931283117462.008	AGE CALCULATED FROM ACQUIRED U-TH ISOTOPIC DATA.	11/01/93-12/15/93	230TH/238U CALCULATIONS DETERMINED BY MIXING LINE REGRESSION USING MAXIMUM LIKELIHOOD ESTIMATION ALGORITHMS (LUDWIG AND TITTERINGTON, MAXIMUM LIKELIHOOD ESTIMATION OF U-TH ERRORS, IN REVIEW FOR PUB. IN GEOCHEMICA ET COSMOCHEMICA ACTA)	קצם
	ACQN/DEVL LOCATION : USGS U-SERIES LABS,	DENVER, CO		
Activity - 8.3.1.17	7.4.7.1			

**GS920283117471.004 COMPARISON OF VIBROSEIS AND EXPLOSIVE SOURCE METHODS FOR DEEP CRUSTAL SEISMIC REFLECTION PROFILING IN THE BASIN AND RANGE PROVINCE, BY T.M. BROCHER AND P.E. HART.

1

1

ACQN/DEVL LOCATION : USGS, MENLO PARK, CA

	SITE CHARACTERI	ZATION PLAN BASELIN	E	T Q D U L I A O F L C I A T F T
DATA TRACKING NO.	TITLE/DESCRIPTION	ACQN/DEVL PERIOD	ACQN/DEVL METHOD '	Y I I P E O E D N
Activity - 8.3.1.17	.4.10.2			
*GS931031174102.001	STRAIN ACCUMULATION NEAR YUCCA MOUNTAIN, NEVADA, 1983 - 1993, BY J.C. SAVAGE, M. LISOWSKI, W.K. GROSS, N.E. KING, AND J.L. SVARC.	07/01/93-07/30/93	DATA WERE DEVELOPED ACCORDING TO THE AUTHORS' EDUCATIONAL AND TECHNICAL EXPERIENCE.	DNP
	ACQN/DEVL LOCATION : USGS, MENLO PARK, CA			
*GS931031174102.002	SURVEY OF DEFORMATION OF 50-KM-APERTURE TRILATERATION NETWORK USING A GEODOLITE, CENTERED ON YUCCA MOUNTAIN, 1983-1984.		THE PROCEDURES USED AND THE ACCURACY ATTAINED FOR THESE SURVEYS ARE DESCRIBED IN SAVAGE AND PRESCOTT (1973), PRECISION OF GEODOLITE DISTANCE MEASUREMENTS FOR DETERMINING FAULT MOVEMENTS, J. GEOPHYS. RES., 78, 6001-6008.	ANP
	ACQN/DEVL LOCATION : USGS, MENLO PARK, CA			
*GS931031174102.003	SURVEY OF DEFORMATION OF 50-KM-APERTURE TRILATERATION NETWORK USING GPS AND A GEODOLITE, CENTERED ON YUCCA MOUNTAIN, 1993	04/01/93-05/30/93	TECHNICAL PROCEDURE NWM-USGS GP-43,R0, GEODETIC TRILATERATION AND GLOBAL POSITIONING SYSTEM (GPS) SURVEYS.	АҮР

ACQN/DEVL LOCATION : USGS, MENLO PARK, CA

)

,

1

52

.

	,	SITE CHARACTERIZATION PLAN BASELINE	F L C I A T F T Y I I
DATA TRACKING NO.	TITLE/DESCRIPTION	ACQN/DEVL PERIOD ACQN/DEVL METHO	PEO

Activity - 8.3.2.4.1.1

*SNSAND92185300.000 SAND92-1853: "EFFECT OF BOUNDARY CONDITIONS ON THE STRENGTH AND DEFORMABILITY OF REPLICAS OF NATURAL FRACTURES IN WELDED TUFF: DATA REPORT" 06/19/92-08/01/93 EP-44, "NORMAL COMPRESSION AND SHEAR TESTS D N C ON ROCK JOINTS." FOUR SERIES OF CYCLIC DIRECT-SHEAR EXPERIMENTS WERE CONDUCTED ON SEVERAL REPLICAS OF THREE NATURAL FRACTURES AND A TENSILE FRACTURE OF WELDED TUFF FROM YUCCA MOUNTAIN. OBJECTIVE WAS TO EXAMINE THE EFFECT OF CYCLIC LOADING ON JOINT SHEAR BEHAVIOR UNDER DIFFERENT BOUNDARY CONDITIONS. SHEAR TESTS WERE PERFORMED UNDER EITHER DIFFERENT LEVELS OF CONSTANT NORMAL LOAD RANGING BETWEEN 0.6 AND 25.6 KIPS OR CONSTANT NORMAL STIFFNESS RANGING BETWEEN 14.8 AND 187.5 KIPS/IN. (FOR MORE DETAIL SEE SAND92-1853)

t

ACON/DEVL LOCATION : UNIVERSITY OF COLORADO AT BOULDER

.

	SITE CHARACTERIZATION	PLAN BASELINE - PRO	DTOTYPE	T Q D U I A F L T F Y I	O C A T
DATA TRACKING NO.	TITLE/DESCRIPTION	ACQN/DEVL PERIOD		PE ED	ō
*SNF30050393001.002	SNL NORTH RAMP STARTER TUNNEL ROCK-MASS MONITORING DATA: PLOTS OF DRIFT CONVERGENCE AND CONVERGENCE RATE FOR ESF STARTER TUNNEL; AND PLOTS OF ROCK BOLT LOAD CELLS.		MAKE DISPLACEMENT MEASUREMENTS USING A TAPE EXTENSOMETER; CHECK ROCK BOLT LOAD CELL DATA BY READINGS WITH A VOLTMETER.	A N	с
	ACQN/DEVL LOCATION : NEVADA TEST SITE-NORTH	H PORTAL/ESF STARTED	R TUNNEL		
*SNL12011393001.003	NICKEL SORPTION ONTO DIFFERENT SUBSTRATE. SUBSTRATES USED WERE WEDRON 510 SAND, SYNTHETIC GOETHITE, AND ACID-WASHED MIN-U-SIL QUARTZ.		DATA OBTAINED BY BATCH SORPTION METHODS; NICKEL ANAYLZED BY ATOMIC ABSORPTION; DATA REDUCED USING EXCEL SPREAD SHEET.	AN	P
	ACQN/DEVL LOCATION : SNL, ALBUQUERQUE, NM				
*SNL12072193001.001	OF "DEVELOPMENT OF METHODS TO EVALUATE URANIUM DISTRIBUTION COEFFICIENTS IN UNSATURATED MEDIA".	12/01/92-10/01/93	UNSATURATED SORPTION MEASUREMENTS USING TURBULA MIXER, ANALYSIS BY ICP.	A N	P
	ACQN/DEVL LOCATION : MIT, CAMBRIDGE, MASS.				

				T Q D U L I A O
	SOCIOEC	CONOMIC PLAN		F L C I A T F T Y I I
DATA TRACKING NO.	TITLE/DESCRIPTION	ACQN/DEVL PERIOD	ACQN/DEVL METHOD	P E O E D N
*TM00121361T1DB.005	YUCCA MOUNTAIN SITE CHARACTERIZATION PROJECT SOCIOECONOMIC MONITORING PROGRAM 1993 EMPLOYEE SURVEY DATA REPORT, STATE & COUNTY DATA, SEPTEMBER 1993	01/01/93-09/30/93	MONITORING OF YUCCA MOUNTAIN SITE CHARACTERIZATION PROJECT CHARACTERISTICS AS DESCRIBED IN REVISION 0 OF THE SOCIOECONOMIC PLAN	АҮС
	ACQN/DEVL LOCATION : T&MSS			
*TM00121361T1EB.001	YUCCA MOUNTAIN SITE CHARACTERIZATION PROJECT SOCIOECONOMIC MONITORING PROGRAM QUARTERLY EMPLOYMENT DATA REPORT, JULY 1993 THROUGH SEPTEMBER 1993	07/01/93-09/30/93	MONITORING OF YUCCA MOUNTAIN SITE CHARACTERIZATION PROJECT CHARACTERISTICS AS DESCRIBED IN REVISION 0 OF THE SOCIOECONOMIC PLAN	АҮР
	ACQN/DEVL LOCATION : T&MSS			

•

; ; ;

APPENDIX A

SITE CHARACTERIZATION PROGRAM BASELINE ACTIVITY NUMBERS AND NAMES

ACTIVITY NO.	ACTIVITY NAME
8.3.1.2.1.1.1	Precipitation and meteorological monitoring
8.3.1.2.1.2.1	Surface-water runoff monitoring
8.3.1.2.1.2.2	Transport of debris by severe runoff
8.3.1.2.1.3.1	Assessment of the regional hydrogeologic data needs in the saturated zones
8.3.1.2.1.3.2	Regional potentiometric-level distribution and hydrogeologic framework studies
8.3.1.2.1.3.3	Fortymile Wash recharge study
8.3.1.2.1.3.4	Evapotranspiration studies
8.3.1.2.1.4.1	Conceptualization of regional hydrologic flow models
8.3.1.2.1.4.2	Subregional two-dimensional area hydrologic modeling
8.3.1.2.2.1.1	Characterization of hydrological properties of surficial materials
8.3.1.2.2.1.2	Evaluation of natural infiltration
8.3.1.2.2.2.1	Chloride and chlorine-36 measurements of percolation at Yucca Mountain
8.3.1.2.2.3.1	Matrix hydrologic properties testing
8.3.1.2.2.3.2	Site vertical borehole studies
8.3.1.2.2.4.2	Percolation tests in the Exploratory Studies Facility
8.3.1.2.2.4.8	Hydrochemistry tests in the Exploratory Studies Facility
8.3.1.2.2.4.9	Multipurpose-borehole testing
8.3.1.2.2.6.1	Gaseous-phase circulation study

ACTIVITY NO.	ACTIVITY NAME
8.3.1.2.2.7.1	Gaseous - phase chemical investigations
8.3.1.2.2.7.2	Aqueous-phase chemical investigations
8.3.1.2.2.8.1	Development of conceptual and numerical models of fluid flow in unsaturated, fractured rock
8.3.1.2.2.9.1	Conceptualization of the unsaturated-zone hydrogeologic system
8.3.1.2.2.9.3	Simulation of the natural hydrogeologic system
8.3.1.2.3.1.2	Site potentiometric-level evaluation
8.3.1.2.3.1.3	Analysis of single- and multiple-well hydraulic-stress tests
8.3.1.2.3.1.4	Multiple-well interference testing
8.3.1.2.3.1.6	Well testing with conservative tracers throughout the site
8.3.1.2.3.1.7	Testing of the C-hole sites with conservative tracers
8.3.1.2.3.2.1	Assessment of saturated-zone hydrochemical data availability and needs
8.3.1.2.3.2.2	Hydrochemical characterization of water in the upper part of the saturated zone
8.3.1.2.3.2.3	Regional hydrochemical tests and analyses
8.3.1.2.3.3.1	Conceptualization of saturated-zone flow models within the boundaries of the accessible environment
8.3.1.2.3.3.2	Development of fracture network model
8.3.1.3.1.1	Ground-water chemistry model
8.3.1.3.2.1	Mineralogy, petrology, and chemistry of transport pathways
8.3.1.3.2.1.1	Petrologic stratigraphy of the Topopah Spring Member

ACTIVITY NO.	ACTIVITY NAME
8.3.1.3.2.1.2	Mineral distributions between the host rock and the accessible environment
8.3.1.3.2.1.3	Fracture mineralogy
8.3.1.3.2.2.1	History of mineralogic and geochemical alteration of Yucca Mountain
8.3.1.3.2.2.2	Smectite, zeolite, manganese minerals, glass dehydration, and transformation
8.3.1.3.4.1	Batch sorption studies
8.3.1.3.4.1.1	Batch sorption measurements as a function of solid phase composition
8.3.1.3.4.2	Biological sorption and transport
8.3.1.3.5.1.1	Solubility measurements
8.3.1.3.6.1.1	Crushed tuff column experiments
8.3.1.3.6.2.1	Uptake of radionuclides on rock beakers in a saturated system
8.3.1.3.6.2.2	Diffusion through a saturated tuff slab
8.3.1.4.1.2	Integration of geophysical activities
8.3.1.4.2.1.1	Surface and subsurface stratigraphic studies of the host rock and surrounding units
8.3.1.4.2.1.2	Surface-based geophysical surveys
8.3.1.4.2.1.3	Borehole geophysical surveys
8.3.1.4.2.1.4	Petrophysical properties testing
8.3.1.4.2.1.5	Magnetic properties and stratigraphic correlations
8.3.1.4.2.1.6	Integration of geophysical activities
8.3.1.4.2.2	Characterization of the structural features within the site area
8.3.1.4.2.2.1	Geologic mapping of zonal features in the Paintbrush Tuff

_

ACTIVITY NO.	ACTIVITY NAME
8.3.1.4.2.2.2	Surface-fracture network studies
8.3.1.4.2.2.3	Borehole evaluation of faults and fractures
8.3.1.4.2.2.4	Geologic mapping of the Exploratory Studies Facility
8.3.1.4.2.2.5	Seismic tomography/vertical seismic profiling
8.3.1.4.2.3.1	Development of a three-dimensional geologic model of the site area
8.3.1.4.3.1	Systematic acquisition of site-specific subsurface information
8.3.1.4.3.1.1	Systematic drilling program
8.3.1.5.1.1.1	Synoptic characterization of regional climate
8.3.1.5.1.2.1	Paleontologic analyses
8.3.1.5.1.2.2	Analysis of the stratigraphy-sedimentology of marsh lacustrine, and playa deposits
8.3.1.5.1.3.1	Analysis of pack rat middens
8.3.1.5.1.3.3	Determination of vegetation-climate relationships
8.3.1.5.1.4.1	Modeling of soil properties in the Yucca Mountain region
8.3.1.5.1.4.2	Surficial deposits mapping of the Yucca Mountain area
8.3.1.5.1.4.3	Eolian history of the Yucca Mountain region
8.3.1.5.1.5.1	Paleoclimate-paleoenvironmental synthesis
8.3.1.5.2.1.1	Regional paleoflood evaluation
8.3.1.5.2.1.2	Quaternary unsaturated zone hydrochemical analysis
8.3.1.5.2.1.3	Evaluation of past discharge areas
8.3.1.5.2.1.4	Analog recharge studies

.

ACTIVITY NO.	ACTIVITY NAME
8.3.1.5.2.1.5	Studies of calcite and opaline silica vein deposits
8.3.1.6.1.1.1	Development of a geomorphic map of Yucca Mountain
8.3.1.6.1.1.2	Analysis of the downcutting history of Fortymile Wash and its tributaries
8.3.1.6.1.1.3	An analysis of hillslope erosion at Yucca Mountain
8.3.1.6.2.1.1	Synthesis and data evaluation of impact of future climatic conditions on locations and rates of erosion
8.3.1.6.3.1.1	Synthesis and data evaluation of the impact of future uplift or subsidence and faulting on erosion at Yucca Mountain and vicinity
8.3.1.8.1.1.3	Presence of magma bodies in the vicinity of the site
8.3.1.8.1.2.1	Eruptive effects
8.3.1.8.3.2.2	Assessment of the effects of igneous intrusions on water-table elevations
8.3.1.8.3.2.5	Effects of faulting on water-table elevation
8.3.1.8.5.1.2	Geochronology studies
8.3.1.8.5.1.3	Field geologic studies
8.3.1.8.5.1.4	Geochemistry of scoria sequences
8.3.1.8.5.1.5	Geochemical cycles of basaltic volcanic fields
8.3.1.8.5.2.1	Evaluation of depth of curie temperature isotherm
8.3.1.8.5.2.3	Heat flow at Yucca Mountain and evaluation of regional ambient heat flow and local heat flow anomalies
8.3.1.9.2.1.1	Geochemical assessment of Yucca Mountain in relation to the potential for mineralization
8.3.1.9.2.1.4	Assessment of hydrocarbon resources at and near the site

ACTIVITY NAME

8.3.1.9.2.2.1	Projected trends in local and regional ground- water development, and estimated withdrawal rates in southern Nevada, proximal to Yucca Mountain
8.3.1.12.2.1.1	Site meteorological monitoring program
8.3.1.14.2.1.1	Site reconnaissance
8.3.1.14.2.1.2	Preliminary and detailed exploration
8.3.1.14.2.2.1	Physical property and index laboratory tests
8.3.1.14.2.2.2	Mechanical and dynamic laboratory property tests
8.3.1.14.2.3	Field tests and characterization measurements
8.3.1.14.2.3.1	Physical property field tests and characterization measurements
8.3.1.14.2.3.2	Mechanical property field tests
8.3.1.14.2.3.3	Geophysical field measurements
8.3.1.15.1.1.1	Density and porosity characterization
8.3.1.15.1.1.3	Thermal conductivity characterization
8.3.1.15.1.2.1	Thermal expansion characterization
8.3.1.15.1.3	Laboratory determination of mechanical properties of intact rock
8.3.1.15.1.3.1	Compressive mechanical properties of intact rock at baseline experiment conditions
8.3.1.15.1.3.2	Effects of variable environmental conditions on mechanical properties
8.3.1.15.1.4	Laboratory determination of the mechanical properties of fractures
8.3.1.15.1.7.1	Plate loading tests
8.3.1.15.1.8.1	Evaluation of mining methods
8.3.1.15.2.1.2	Overcore stress experiments in the exploratory studies facility

ACTIVITY NO.	ACTIVITY NAME
8.3.1.15.2.2.1	Surface-based evaluation of ambient thermal conditions
8.3.1.16.1.1.1	Site flood and debris hazards studies
8.3.1.16.2.1.4	Identification and evaluation of potential effects of repository related withdrawals on the local flow system at Yucca Mountain, Nevada
8.3.1.17.2.1.2	Assess the potential for displacement on faults that intersect underground facilities
8.3.1.17.3.3.2	Select or develop empirical models for ground motion from underground nuclear explosions
8.3.1.17.3.5.1	Identify controlling seismic events
8.3.1.17.3.5.2	Characterize ground motion from the controlling seismic events
8.3.1.17.3.6.2	Evaluate ground motion probabilities
8.3.1.17.4.1.1	Compile historical earthquake record
8.3.1.17.4.1.2	Monitor current seismicity
8.3.1.17.4.1.3	Evaluate potential for induced seismicity at the site
8.3.1.17.4.2	Location and recency of faulting near prospective surface facilities
8.3.1.17.4.2.1	Identify appropriate trench locations in Midway Valley
8.3.1.17.4.3.1	Conduct and evaluate deep geophysical surveys in an east-west transect crossing the Furnace Creek fault zone, Yucca Mountain, and the Walker Lane
8.3.1.17.4.3.2	Evaluate Quaternary faults within 100 km of Yucca Mountain
8.3.1.17.4.3.4	Evaluate the Bare Mountain fault zone
8.3.1.17.4.3.5	Evaluate structural domains and characterize the Yucca Mountain region with respect to regional patterns of faults and fractures

ACTIVITY NO.

ACTIVITY NAME

8.3.1.17.4.4.1 Evaluate the Rock Valley fault system

- 8.3.1.17.4.5.1 Evaluate the significance of the Miocene-Paleozoic contact in the Calico Hills area to detachment faulting within the site area
- 8.3.1.17.4.5.2 Evaluate postulated detachment faults in the Beatty-Bare Mountain area
- 8.3.1.17.4.6.1 Evaluate Quaternary geology and potential Quaternary faults at Yucca Mountain
- 8.3.1.17.4.6.2 Evaluate age and recurrence of movement on suspected and known Quaternary faults
- 8.3.1.17.4.7.1 Evaluate intermediate depth (2 to 3 km) reflection and refraction methods and plan potential application of these methods within the site area
- 8.3.1.17.4.7.2 Detailed gravity survey of the site area
- 8.3.1.17.4.7.3 Detailed aeromagnetic survey of the site area
- 8.3.1.17.4.7.4 Detailed ground magnetic survey of specific features within the site area
- 8.3.1.17.4.7.5 Evaluate surface geoelectric methods and plan potential application of these methods within the site area
- 8.3.1.17.4.7.8 Evaluate shallow seismic reflection (mini-sosie) methods and, if appropriate, conduct surveys of selected structures at and proximal to the site area
- 8.3.1.17.4.8.1 Evaluate present stress field within site area
- 8.3.1.17.4.8.2 Evaluate and test shallow borehole hydrofrac and triaxial strain recovery methods for the determination of in situ stress and, if appropriate, plan potential application of these methods within and proximal to the site
- 8.3.1.17.4.9.1 Evaluate age and extent of tectonically stable areas at and near Yucca Mountain
- 8.3.1.17.4.10.1 Relevel base-station network, Yucca Mountain and vicinity

ACTIVITY NO.

.

ACTIVITY NAME

8.3.1.17.4.10.	2 Survey selected base stations, Yucca Mountain and vicinity, using global positioning satellite
8.3.1.17.4.10.	3 Analyze existing releveling data, Yucca Mountain and vicinity
8.3.1.17.4.12.	1 Evaluate tectonic processes and tectonic stability at the site
8.3.2.4.1.1	Design activity to verify access and drift usability
8.3.5.4.1.1	Refinement of site data parameters required for Issue 2.2
8.3.5.12.1.1	Application of results
8.3.5.10.2.1	Characterization of the spent fuel waste form
8.3.5.10.2.2	Characterization of the glass waste form
8.3.5.10.3.2	Develop geochemical speciation and reaction model
8.3.5.10.5.1	Determine radionuclide transport parameters
8.3.5.10.5.2	Radionuclide transport modeling in the near-field waste package environment
8.3.5.12.2.1	Model development
8.3.5.12.2.1.1	Development of a theoretical framework for calculational models
8.3.5.12.2.2	Verification and validation

APPENDIX B

GEOLOGIC AND ENGINEERING MATERIALS: BIBLIOGRAPHY OF CHEMICAL SPECIES (GEMBOCHS) SPECIES AND DATA TYPES

COMPOSITIONAL DATA FOR MINERALS, GASES, OR AQUEOUS SPECIES

Elemental Composition Common Name

REACTION DATA FOR AQUEOUS DISSOCIATION OF MINERALS, GASES, OR AQUEOUS SPECIES

Reaction Stoichiometry Equilibrium Constants Pressure, Temperature Conditions Standard Molal Gibbs Free Energies of Reaction Standard Molal Enthalpies of Reaction Standard Molal Entropies of Reaction Standard Molal Volumes of Reaction Standard Molal Heat Capacities of Reaction Parameter Units Literature References

THERMODYNAMIC DATA FOR MINERALS

Standard Molal Gibbs Free Energy of Formation
Standard Molal Enthalpy of Formation
Standard Molal Entropy at Reference Pressure (Pr) and
Temperature (Tr)
Standard Molal Volume at Pr, Tr
Standard Molal Heat Capacity at Pr, Tr
Molecular Weight
Heat Capacity Coefficients
Temperature Limits on Heat Capacity Coefficients
Standard Molal Enthalpy of Transition
Standard Molal Entropy of Transition
Standard Molal Volume of Transition
Clapeyron Slope
Parameter Units
Literature References

THERMODYNAMIC DATA FOR GASES

Standard Molal Gibbs Free Energy of Formation Standard Molal Enthalpy of Formation Standard Molal Entropy at Pr, Tr Standard Molal Volume at Pr, Tr Standard Molal Heat Capacity at Pr, Tr Molecular Weight Heat Capacity Coefficients Temperature Limits on Heat Capacity Coefficients Parameter Units Literature References

THERMODYNAMIC DATA FOR AQUEOUS SPECIES

Standard Molal Gibbs Free Energy of Formation Standard Molal Enthalpy of Formation Standard Molal Entropy at Pr, Tr Standard Molal Volume at Pr, Tr Standard Molal Heat Capacity at Pr, Tr Molecular Weight Equation-of-State Coefficients Debye-Huckel Parameters Ionic Charge Electronic Entropy Parameter Units Literature References

APPENDIX C

GEMBOCHS MODIFICATIONS AND ADDITIONS: 1st QUARTER, FY 1994

During the first quarter of FY 1994, several important additions and modifications were made to the GEMBOCHS thermodynamic data base, and significant progress was realized in developing the next-generation GEMBOCHS software library.

Recent updates to the data base itself have focused on improving its flexibility with regard to representing organic systems, and enhancing its breadth to provide improved representation of actinide-bearing systems. These updates include:

- Complete revision of the set of basis and auxiliary-basis carbon, nitrogen, and sulfur species used to represent aqueous dissociation of organic compounds and aqueous species. This update has improved significantly the accuracy and flexibility of EQ3/6 speciation and mass transfer models of organic and inorganic/organic systems.
- Initiation of a reconnaissance and review of recently published thermodynamic data for Technetium, Neptunium, Plutonium, and Americium species. As needed and where appropriate, these data are being used to augment those already in GEMBOCHS until publication of the NEA-TDB critical reviews of the chemical thermodynamics of these species. (These reviews, which will appear as separate volumes in the series begun by the corresponding Uranium compilation [Grenthe et al., 1992], are in progress, but even the most advanced of these is unlikely to reach publication before 1996.) During the first quarter of FY 1994, an extensive literature search was initiated, and aqueous dissociation constants reported by Palmer, Silva, and Miller (1992) for approximately 300 aqueous Np, Pu, and Am complexes were incorporated.
- Incorporation of additional thermodynamic data for antimony compounds and aqueous species, reported from a variety of literature sources. This update improves considerably the ability to represent the thermodynamic behavior of antimonybearing systems.

C-1

Recent work on the GEMBOCHS software library has focused on developing mouse-driven (Ingres Windows/4GL) application codes that will ultimately replace the existing function-key-driven (FORTRAN77-EQUEL) analogs, facet and jewel, which represent the two fundamental user interfaces with GEMBOCHS data. In addition, the entire GEMBOCHS system is currently being ported to an upgraded hardware platform. Specifically, this included:

Continuing the development of a Windows/4GL version of *jewel*. In essence, this program interfaces user specifications, GEMBOCHS data, and various thermodynamic extrapolation algorithms to facilitate point-and-click generation of customized thermodynamic data files on the basis of pre-existing data sets, species subsets, or bulk composition of the chemical system to be modeled. During the first quarter of FY 1994, continued local use of and numerous refinements to the program rendered its predecessor (the function-key driven version) nearly obsolete. During the second quarter of FY 1994, the user's manual will be completed, and the mouse-driven *jewel* will be used exclusively.

- Initiating the development of a Window/4GL version of facet. This program facilitates point-and-click review, revision, deletion, and addition of GEMBOCHS data. During the first quarter of FY 1994, most top-level routines (and many primitives) were completed, as was a significant amount of testing.
- Initiating the transfer of the GEMBOCHS data base and software library from its dedicated Sun SPARCstation2 to a new dedicated SPARCstation10/41. This hardware upgrade will result in dramatically improved performance for each data base and software module of the GEMBOCHS system. During December 1993, the new SPARC10/41 was set-up and Ingres 6.4104, jewel, facet, and cngbochs were all ported to this platform.

APPENDIX D

GENISES ADDITIONS: 1st QUARTER, FY 1994

DATA TRACKING NO.DATA ITEM DESCRIPTIONLA00000000053.001ACTINIDE (IV) AND ACTINIDE (VI) CARBONATE
SPECIATION STUDIES BY PAS AND NMR
SPECTROSCOPIESLA00000000023.002MINERALOGY AND CLINOPTILOLITE K/AR RESULTS
FROM YUCCA MOUNTAIN, NEVADA, USA: A POTENTIAL
HIGH-LEVEL RADIOACTIVE WASTE REPOSITORY SITESNSAND80145300.000ROCK MECHANICS PROPERTIES OF VOLCANIC TUFFS
FROM THE NEVADA TEST SITE

LA00000000017.002 DEHYDRATION AND REHYDRATION OF A TUFF VITROPHYRE

LA0000000034.002 DIFFUSION OF SORBING AND NON-SORBING RADIONUCLIDES

den i